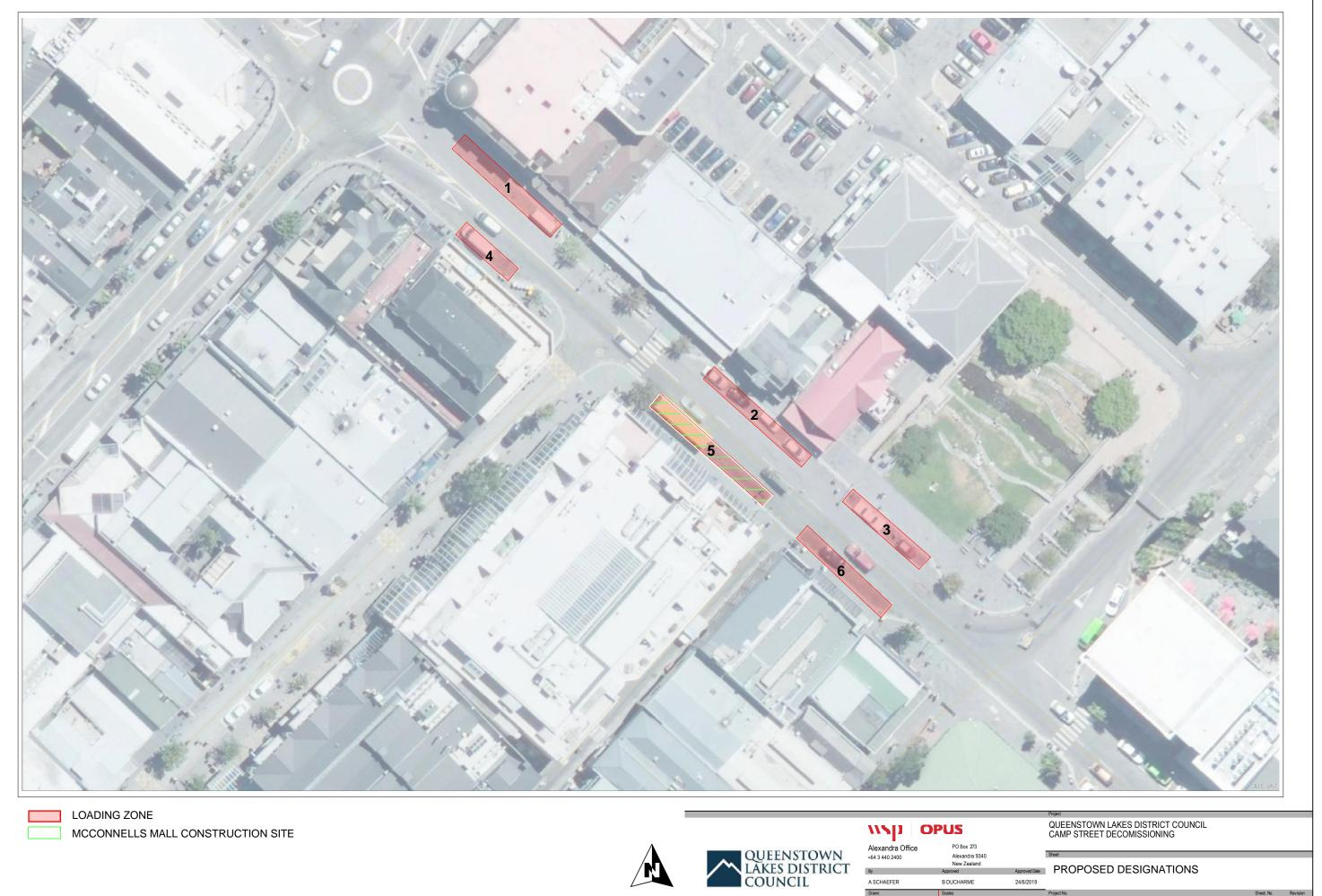
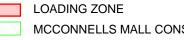
## **Attachment A** - Amendments to parking and traffic restrictions applying to Queenstown Lakes District from 12 August 2019 as of 14 October 2019. <sup>15</sup>

Street	Restriction	Vehicle Restriction	Maximum Stay	Start Position	End Position	Length (m)	Restriction Direction	Hours of Operation	Days of Operation
Camp Street (retain existing signs)	Loading Zone at all times with arrows	All Vehicles	5 minutes	Camp Street EB Corner of Shotover Street (1) CAMP STREET(EAST)/0.018	CAMP STREET(EAST)/0.038	20	Between two signs	All times	All times
Camp Street (new restriction)	Loading Zone at all times with arrows	All Vehicles	5 minutes	Camp Street EB Mid- stretch between Shotover and Ballarat Street Nearest to KFC (2) CAMP STREET(EAST)/0.081	CAMP STREET(EAST)/0.098	17	Between two signs	All times	All times
Camp Street (new restriction)	Loading Zone at all times with arrows	All Vehicles	5 minutes	Camp Street EB Corner of Ballarat Street (3) CAMP STREET(EAST)/0.105	CAMP STREET(EAST)/0.121	16	Between two signs	All times	All times
Camp Street (amend existing signs)	Loading Zone at all times with arrows	All Vehicles	5 minutes	Camp Street WB Corner of Shotover Street (4) CAMP STREET(EAST)/0.026	STREET(EAST)/0.039	13	Between two signs	All times	All times
Camp Street (new restriction)	Loading Zone at all times with arrows	All Vehicles	5 minutes	Camp Street WB Mid- stretch between Shotover and Ballarat Street Nearest to O'Connells Shopping Centre (5) CAMP STREET(EAST)/0.072	CAMP STREET(EAST)/0.099	27	Between two signs	All times	All times
Camp Street (new restriction)	Loading Zone at all times with arrows	All Vehicles	5 minutes	Camp Street WB Corner of Ballarat Street (6) CAMP STREET(EAST)/0.110	CAMP STREET(EAST)/0.122	12	Between two signs	All times	All times







200

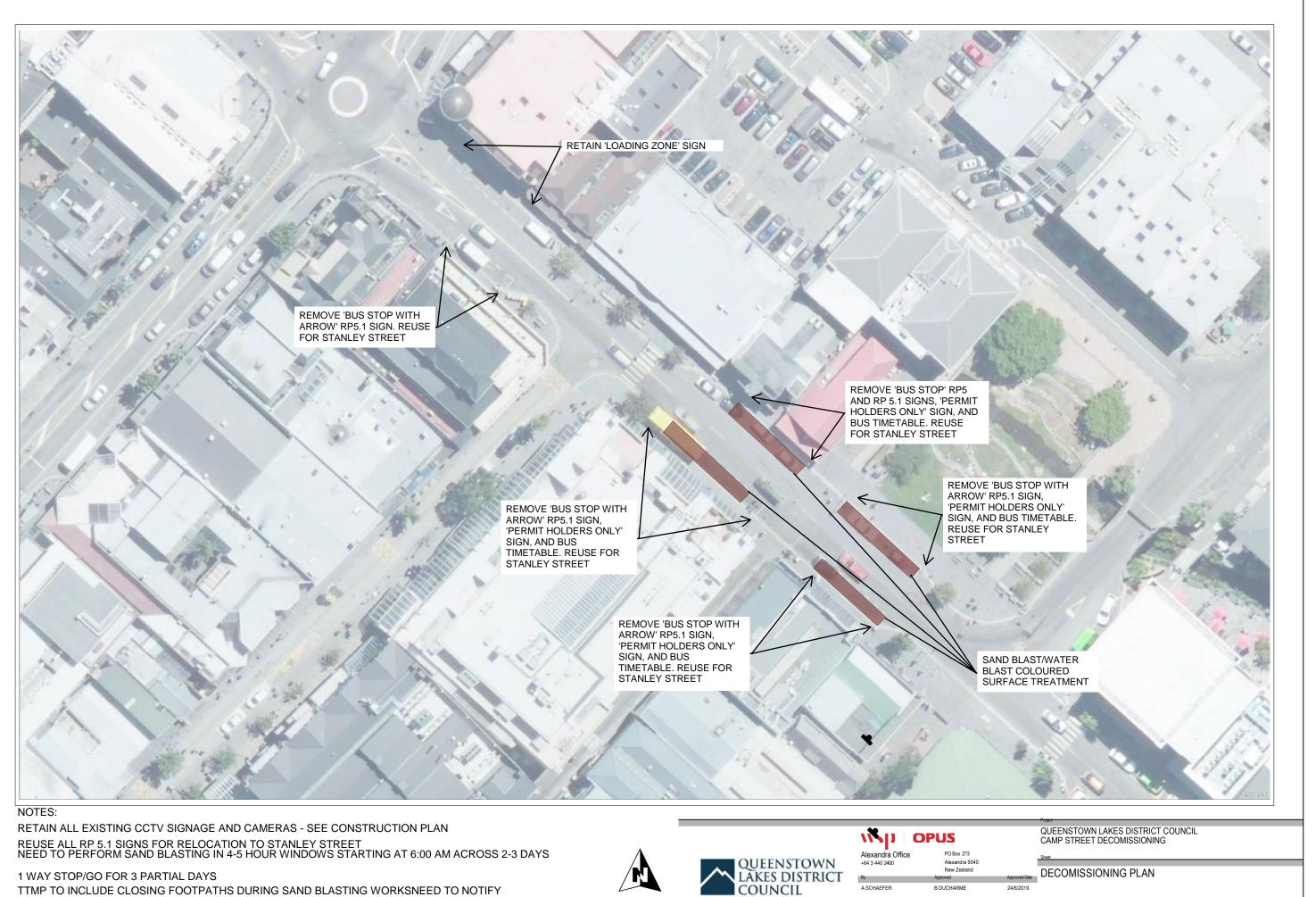
100

50

10 mm

6-XQ081.00

1 1



8

0 mm

BUSINESSES OF CONSTRUCTION ACTIVITY

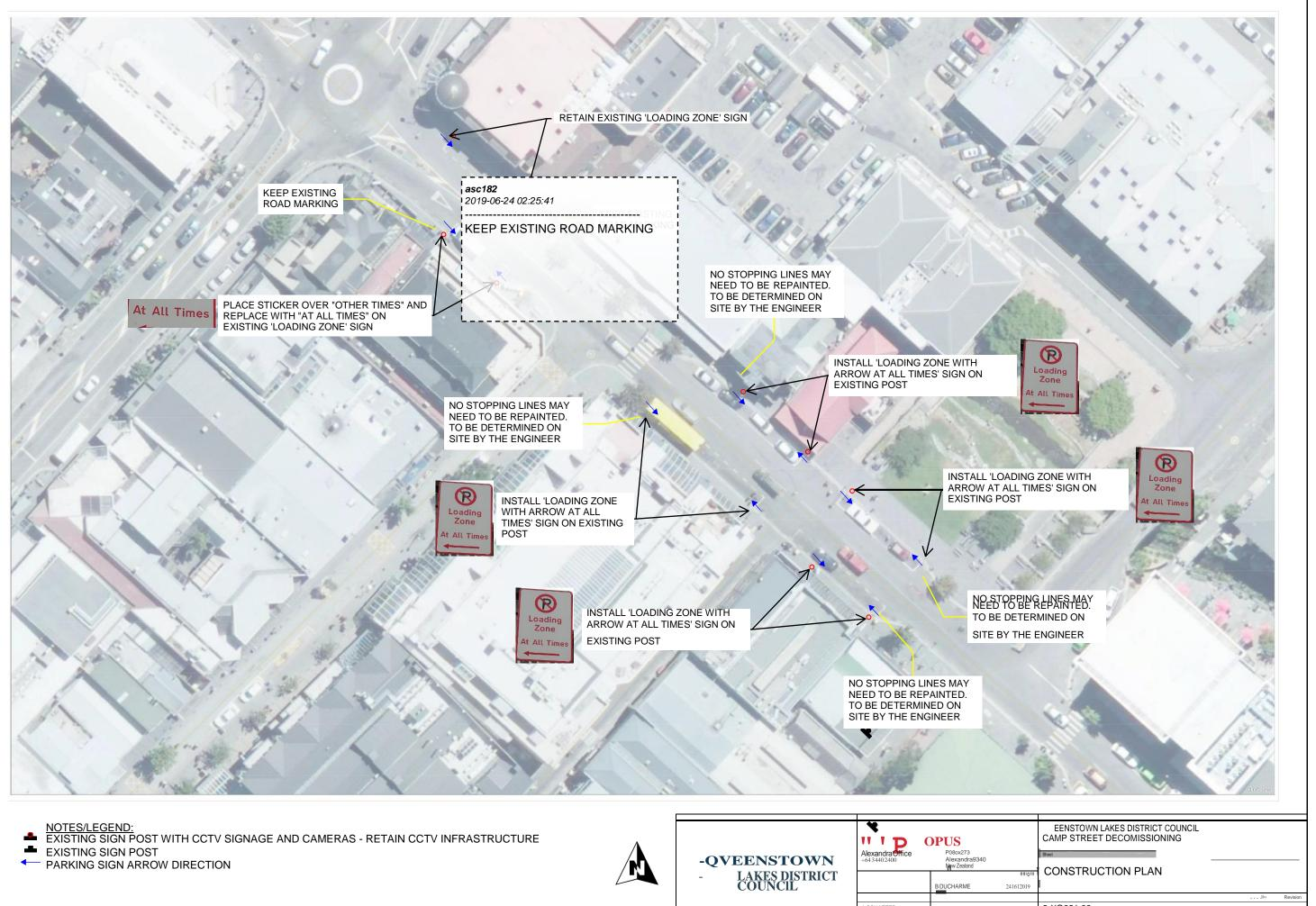
Original Sheet Size A1 [841x594] Plot Date 2019-06-24 at 10:15:28 AM Path G:QLDCI6-XQ081.00 - Mode Shift Improvements - PT Minor InfrastructureIStanley Street(Camp Street Decomissioning/Decomission DWG.dwg Layout1



17

6-XQ081.00

1 1

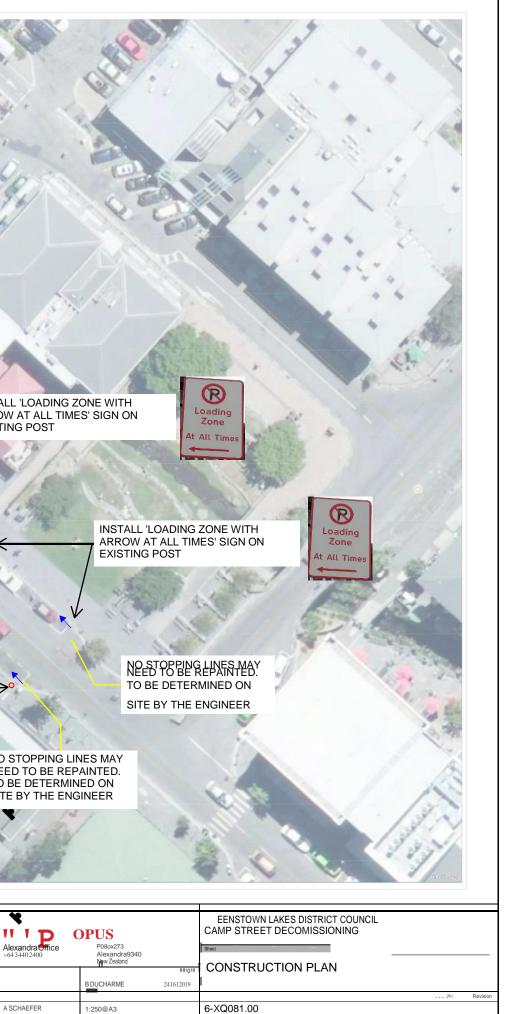


T MinorInfrastructure\Stanley Street\Camp Street Decomissioning\DecomissionDWG.dwg Lavou

g

Plot Date 2019-06-24at 10:15:28AM Path G:\QLDC\6-XQ081.00 \*Mode Shift Improvements\* F





18