#### Cardrona: Alluvial Fan ORC & Regional Scale, Liquefaction Risk



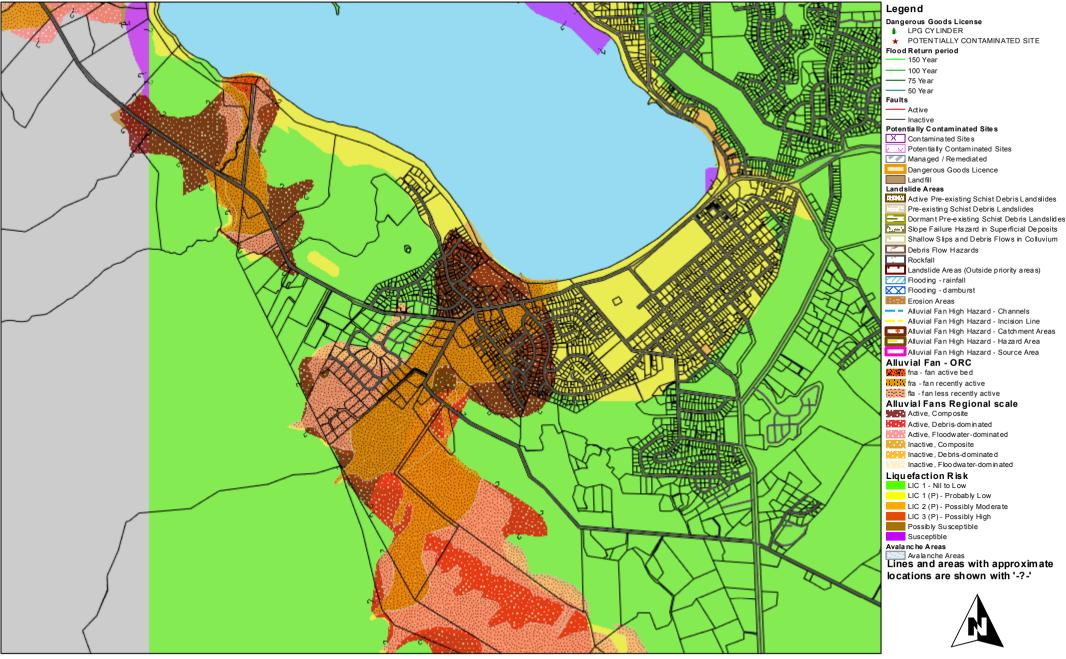


# Cardrona: Landslide Areas - Alluvial Fan High Hazard Investigation, Flooding, Seismic Hazards - Faults





# Central Wanaka: Alluvial Fan ORC & Regional Scale, Liquefaction Risk



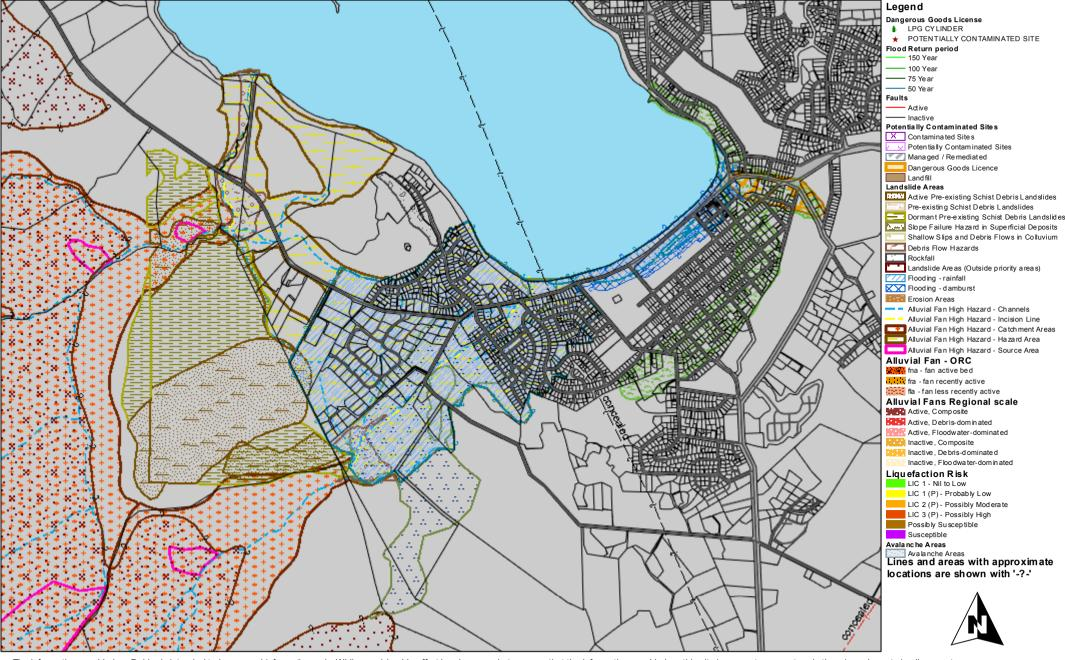
The information provided on Dekho is intended to be general information only. While considerable effort has been made to ensure that the information provided on this site is accurate, current and otherwise adequate in all respects. Queenstown Lakes District Council does not accept any responsibility for content and shall not be responsible for, and excludes all liability, with relation to any claims whatsoever arising from the use of this site and data held within.



0 1,200 2,400 Metres

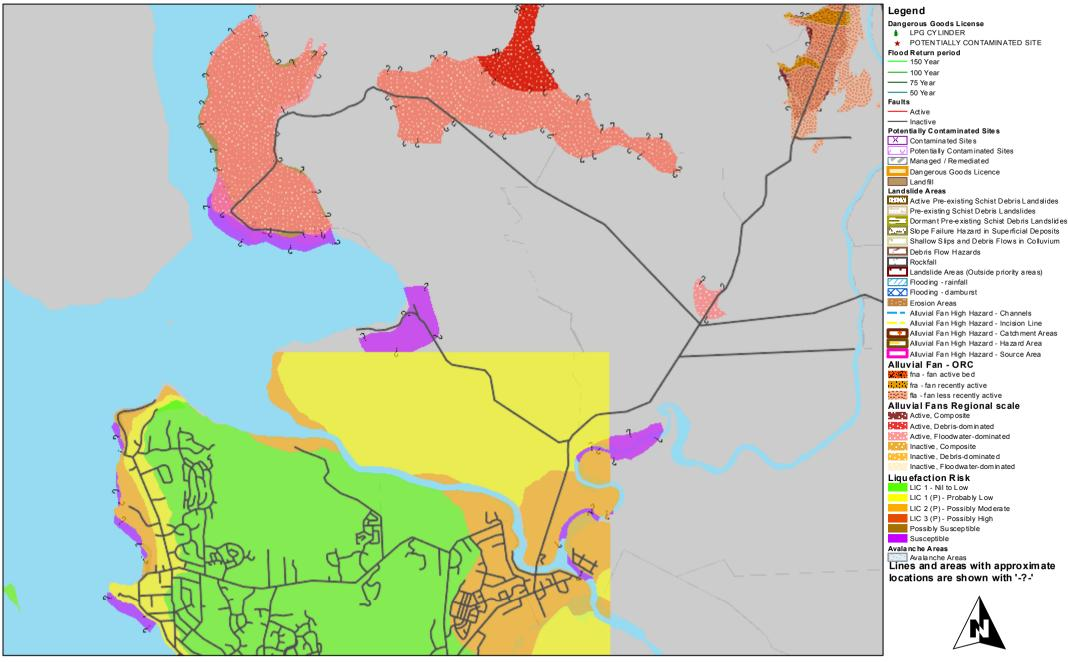
Map produced by Queenstown Lakes District Council's Dekho GIS viewer

#### Central Wanaka: Landslide Areas - Alluvial Fan High Hazard Investigation, Flooding, Seismic Hazards - Faults



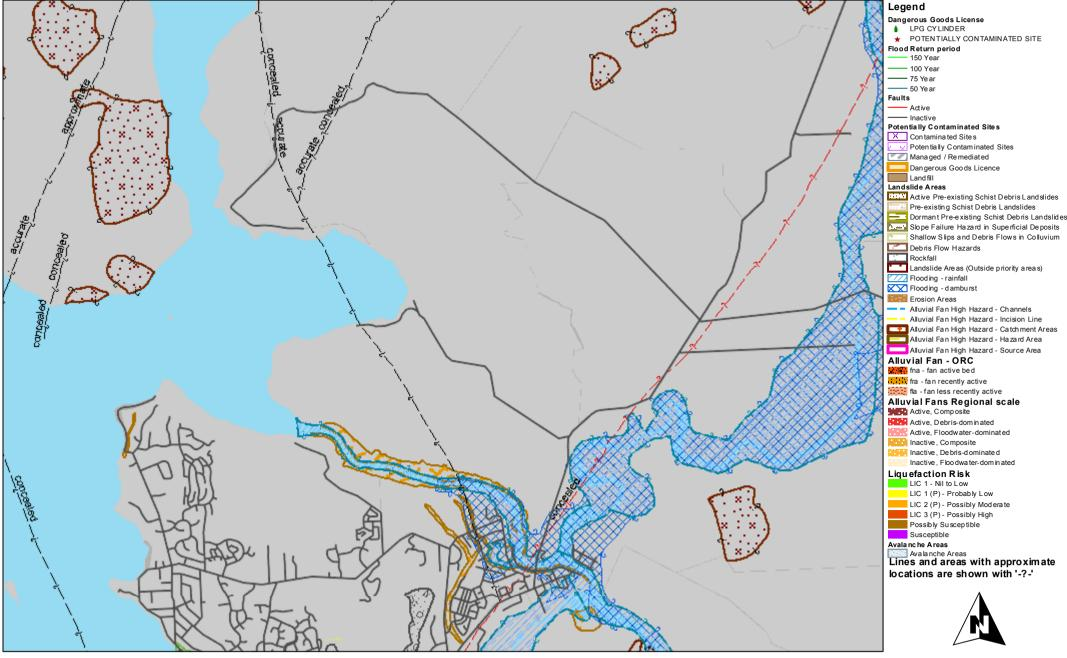


# Dublin Bay: Alluvial Fan ORC & Regional Scale, Liquefaction Risk



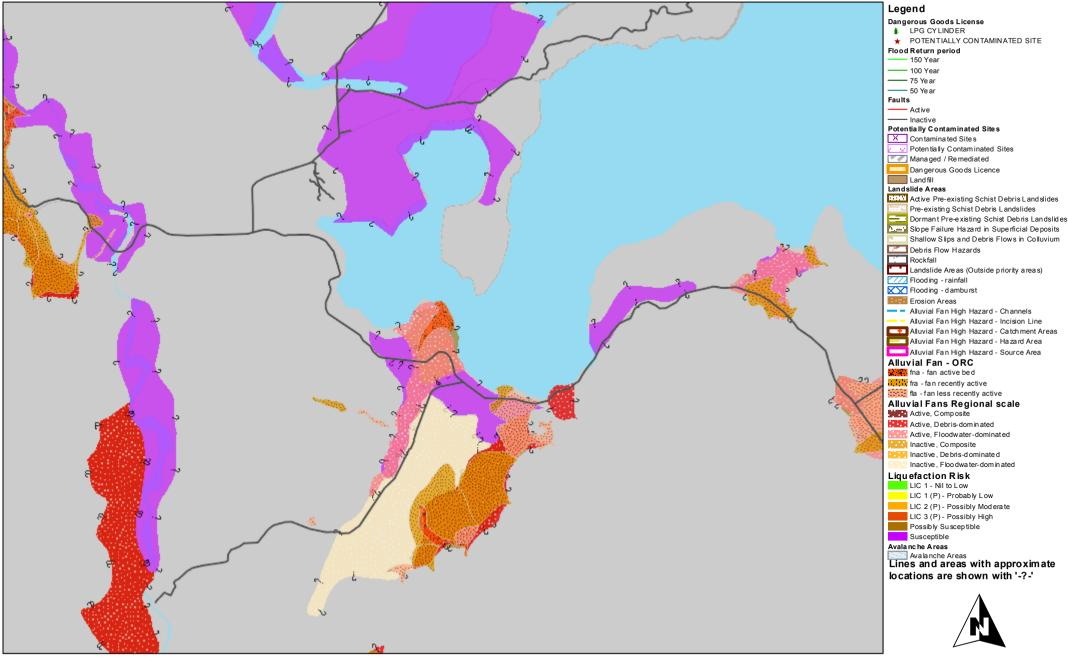


# Dublin Bay: Landslide Areas - Alluvial Fan High Hazard Investigation, Flooding, Seismic Hazards - Faults



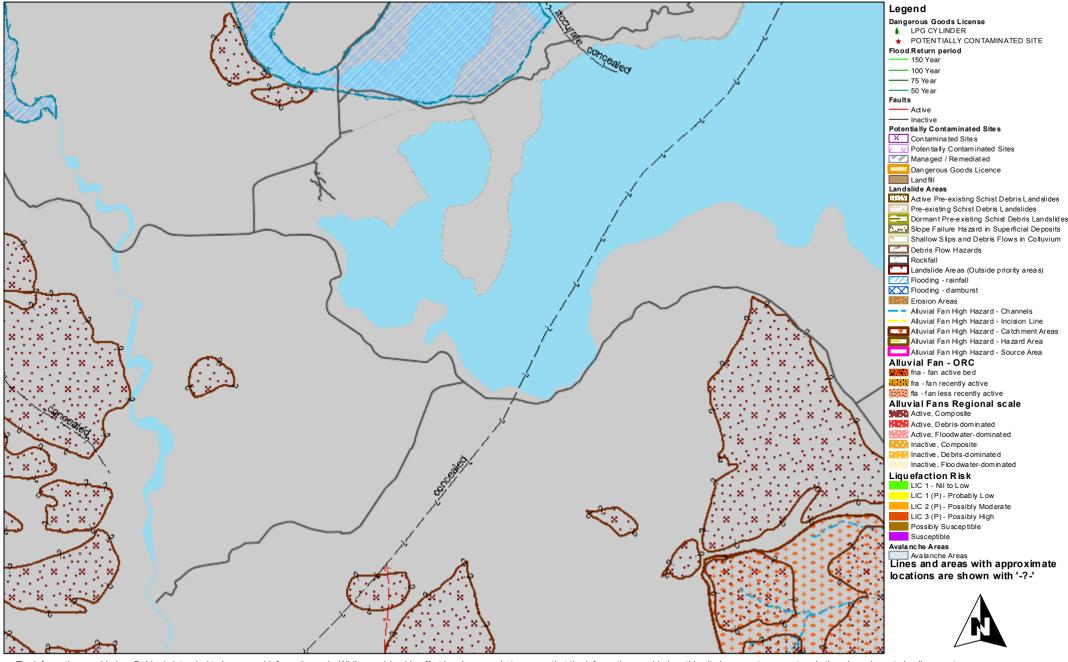


#### Glendhu Bay: Alluvial Fan ORC & Regional Scale, Liquefaction Risk



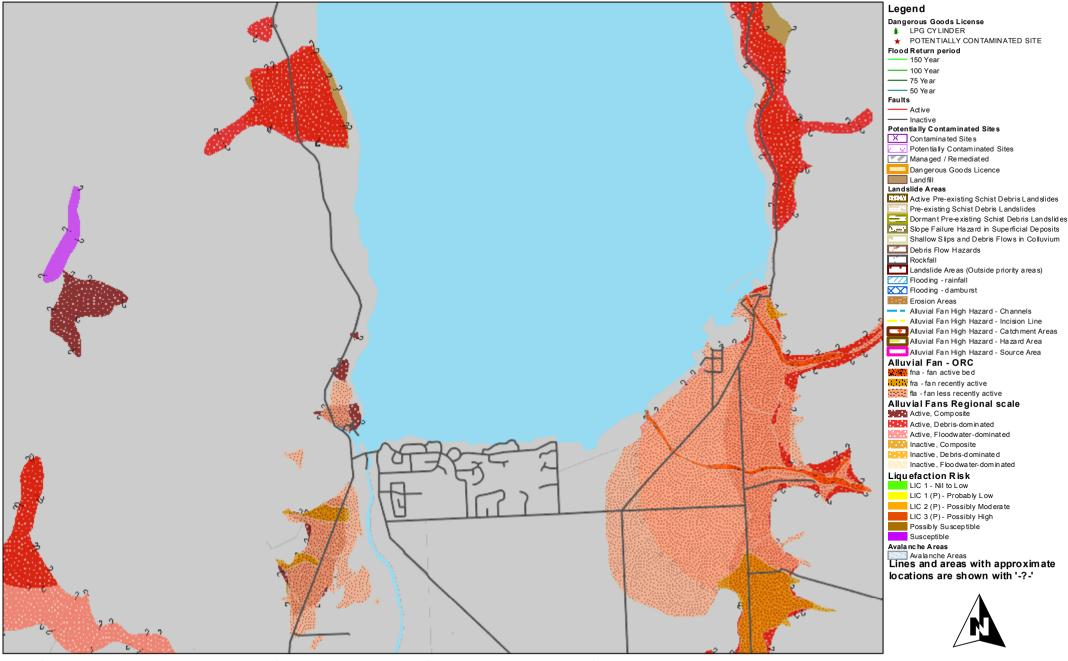


#### Glendhu Bay: Landslide Areas - Alluvial Fan High Hazard Investigation, Flooding, Seismic Hazards - Faults





#### Lake Hawea: Alluvial Fan ORC & Regional Scale, Liquefaction Risk



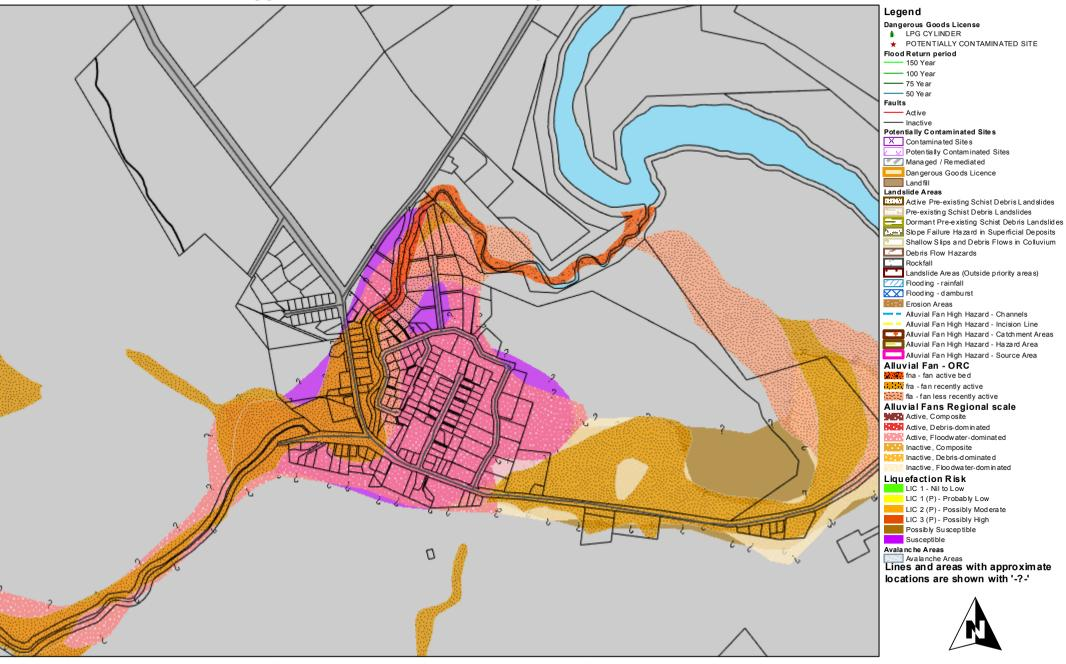


#### Lake Hawea: Landslide Areas - Alluvial Fan High Hazard Investigation, Flooding, Seismic Hazards - Faults





#### Luggate: Alluvial Fan ORC & Regional Scale, Liquefaction Risk





#### Luggate: Landslide Areas - Alluvial Fan High Hazard Investigation, Flooding, Seismic Hazards - Faults



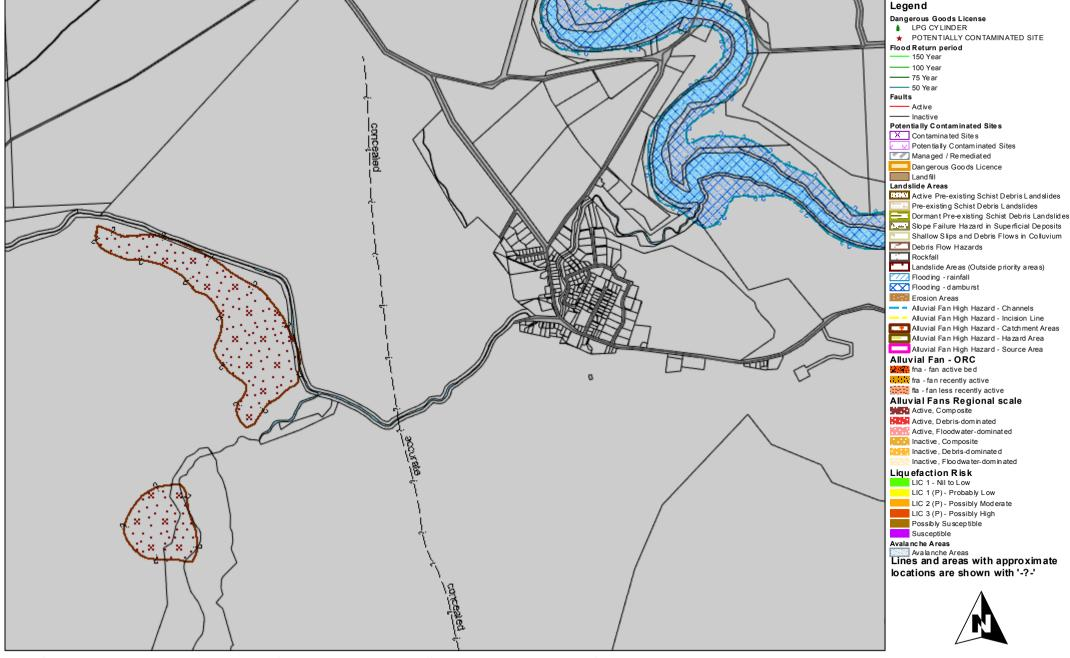


# Luggate and Surrounds: Alluvial Fan ORC & Regional Scale, Liquefaction Risk



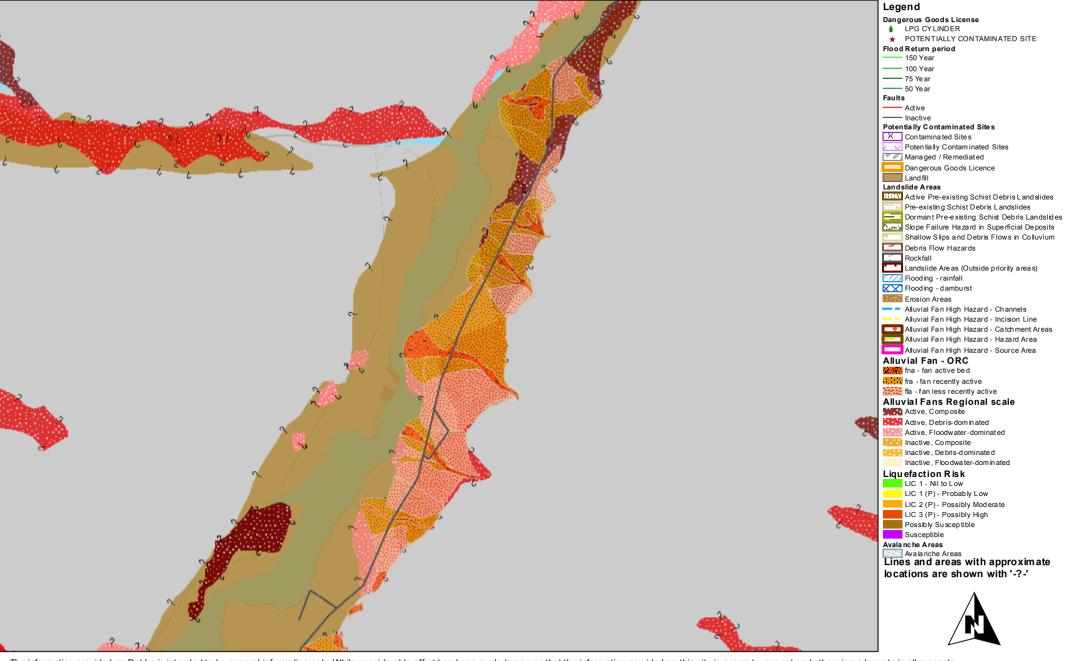


Luggate & Surrounds: Landslide Areas - Alluvial Fan High Hazard Investigation, Flooding, Seismic Hazards - Faults



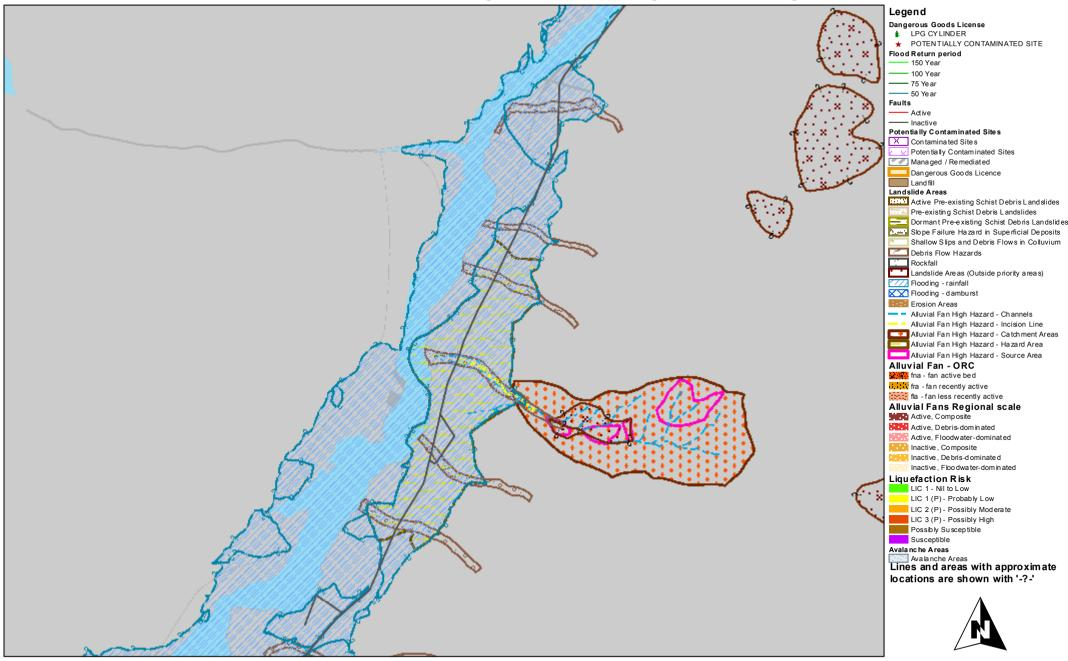


#### Makarora North: Alluvial Fan ORC & Regional Scale, Liquefaction Risk



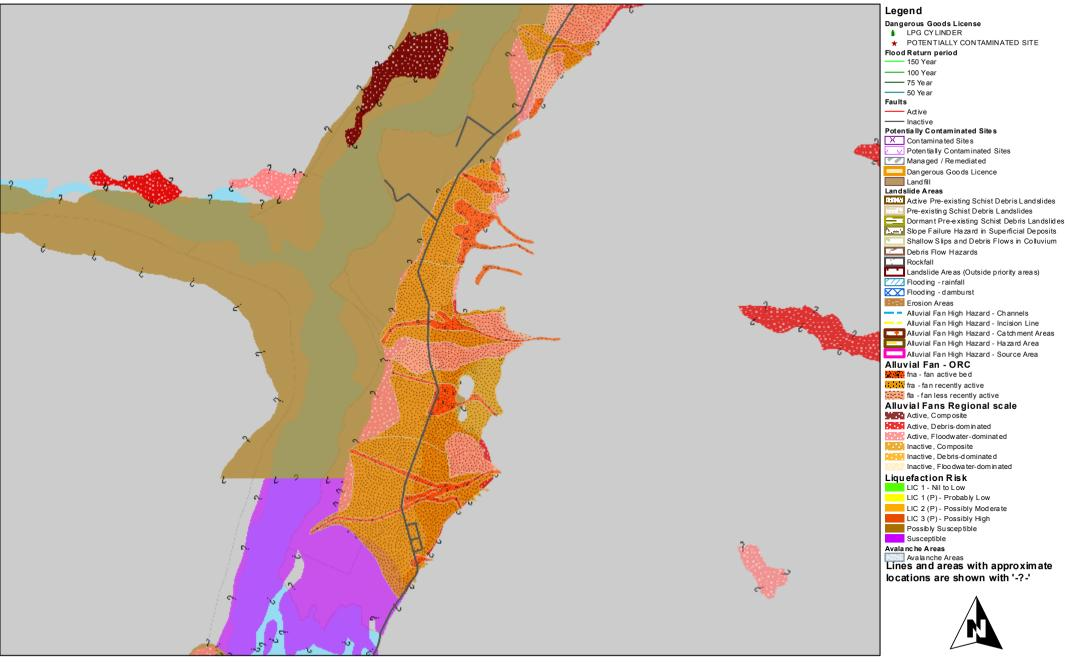


#### Makarora North: Landslide Areas - Alluvial Fan High Hazard Investigation, Flooding, Seismic Hazards - Faults



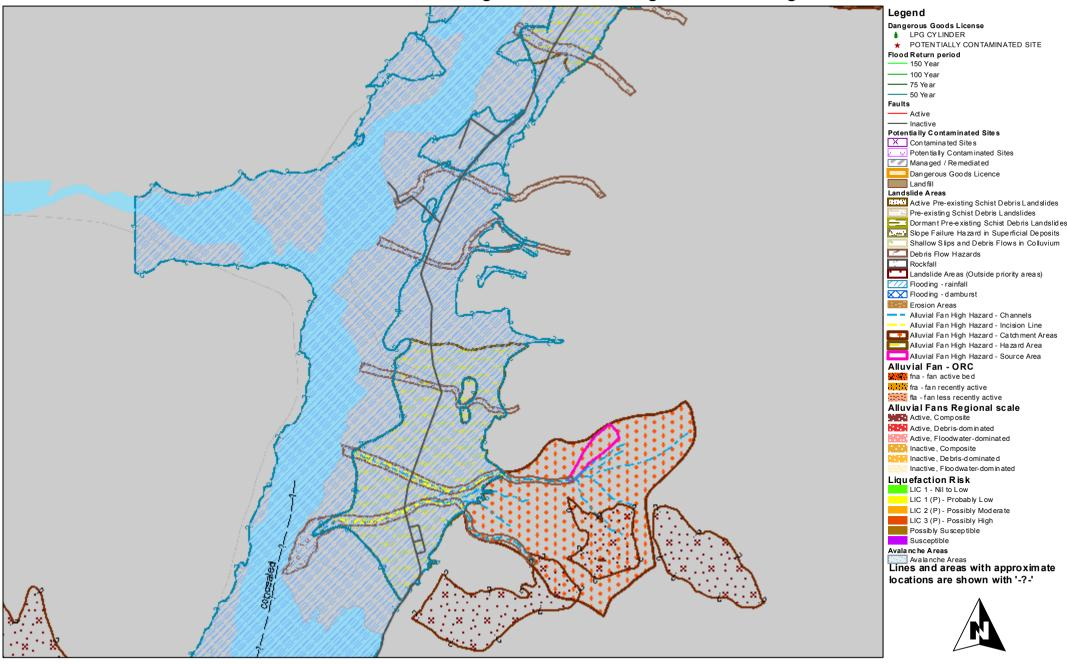


#### Makarora South: Alluvial Fan ORC & Regional Scale, Liquefaction Risk





#### Makarora South: Landslide Areas - Alluvial Fan High Hazard Investigation, Flooding, Seismic Hazards - Faults



The information provided on Dekho is intended to be general information only. While considerable effort has been made to ensure that the information provided on this site is accurate, current and otherwise adequate in all respects. Queen stown Lakes District Council does not accept any responsibility for content and shall not be responsible for, and excludes all liability, with relation to any daims whatsoever arising from the use of this site and data held within.



# Mt Barker Road: Alluvial Fan ORC & Regional Scale, Liquefaction Risk



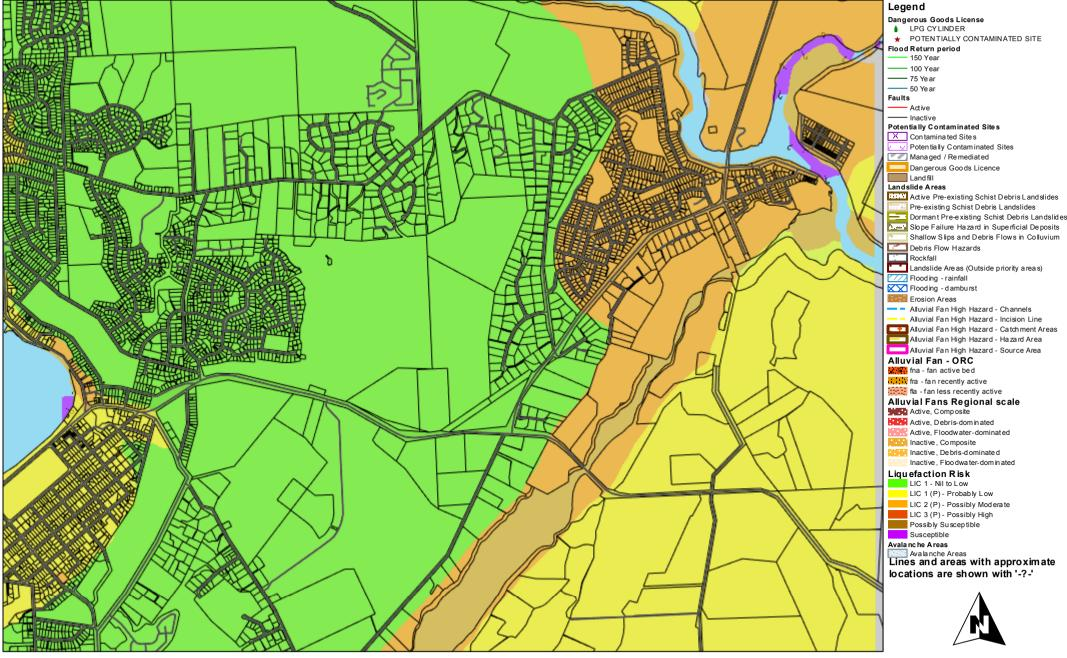


#### Mt Barker Road: Landslide Areas - Alluvial Fan High Hazard Investigation, Flooding, Seismic Hazards - Faults



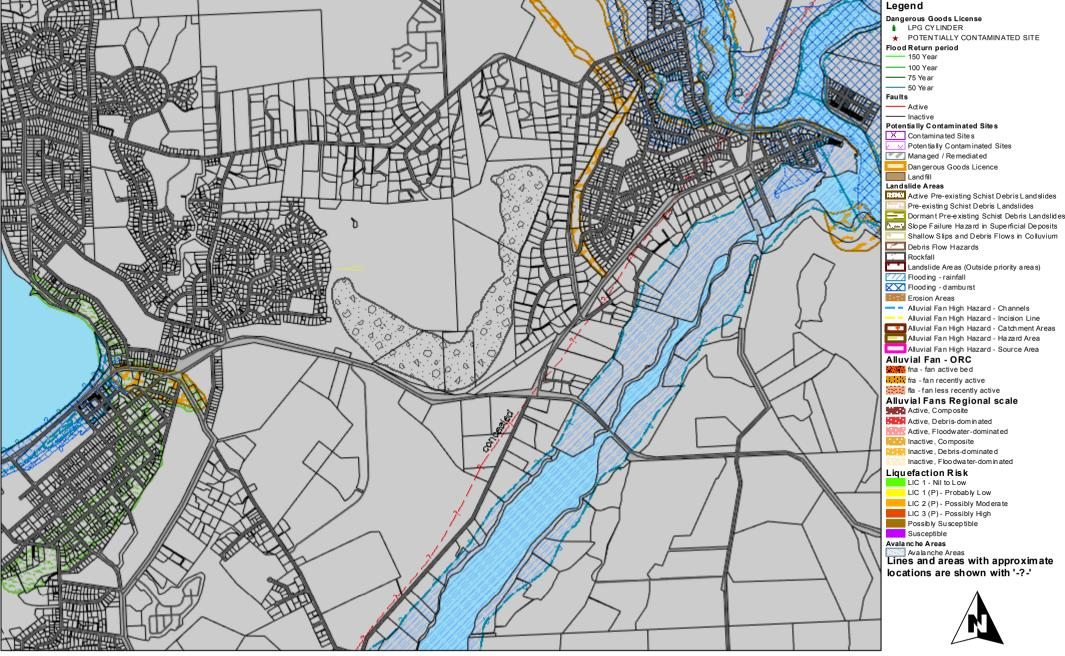


# Mt Iron: Alluvial Fan ORC & Regional Scale, Liquefaction Risk



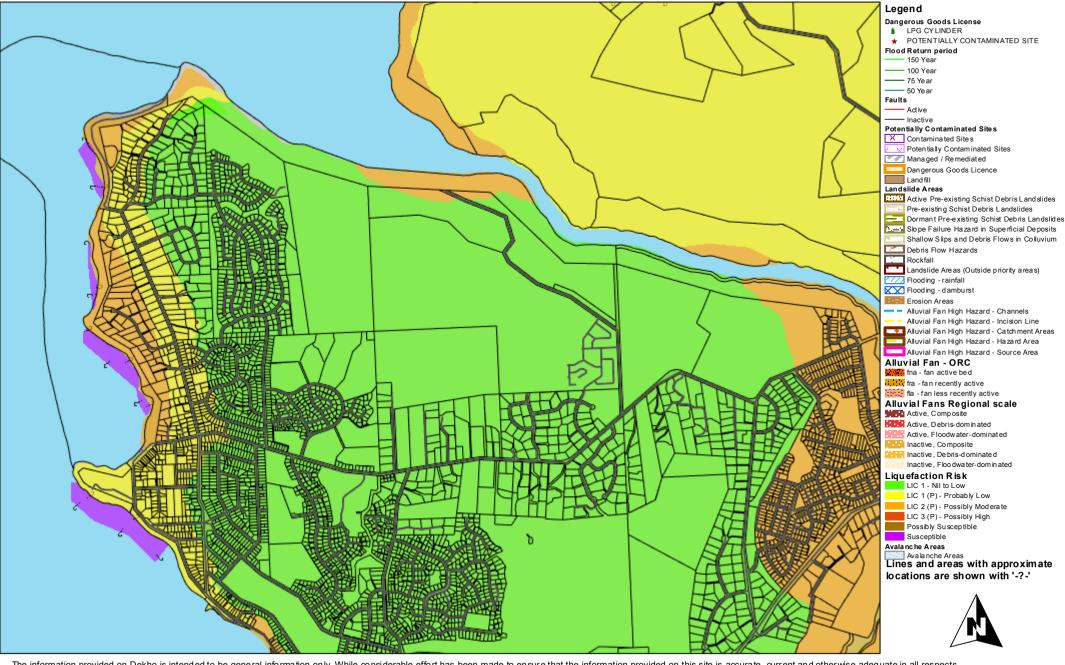


#### Mt Iron: Landslide Areas - Alluvial Fan High Hazard Investigation, Flooding, Seismic Hazards - Faults





# Peninsula Bay: Alluvial Fan ORC & Regional Scale, Liquefaction Risk





#### Peninsula Bay: Landslide Areas - Alluvial Fan High Hazard Investigation, Flooding, Seismic Hazards - Faults



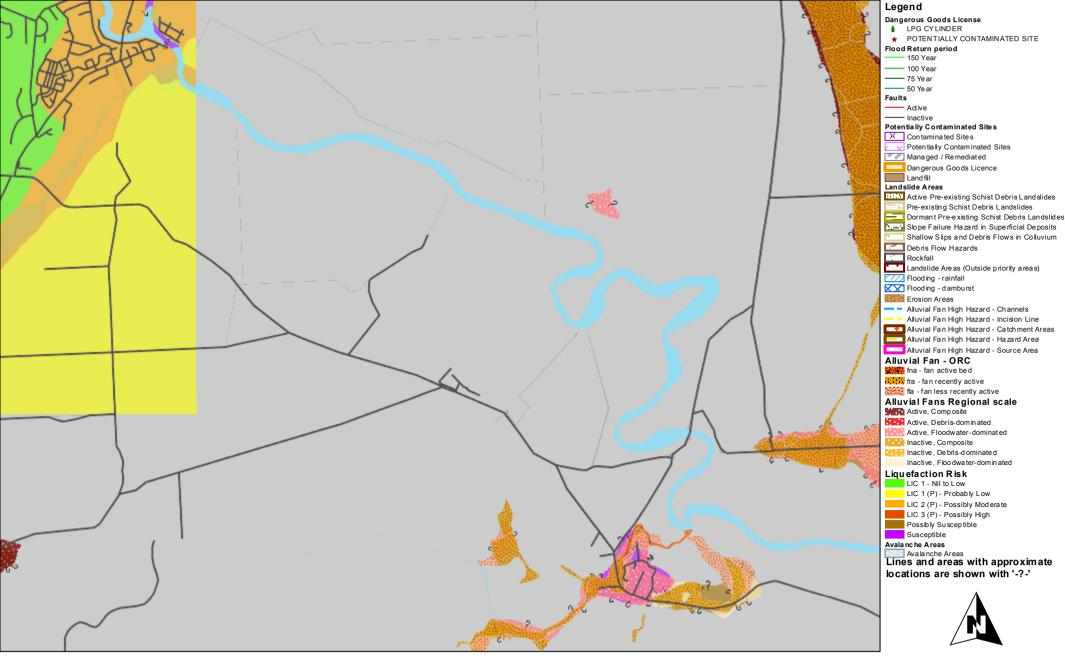
The information provided on Dekho is intended to be general information only. While considerable effort has been made to ensure that the information provided on this site is accurate, current and otherwise adequate in all respects. Queen stown Lakes District Council does not accept any responsibility for content and shall not be responsible for, and excludes all liability, with relation to any daims whatsoever arising from the use of this site and data held within.



0 1,200 2,400 Metres

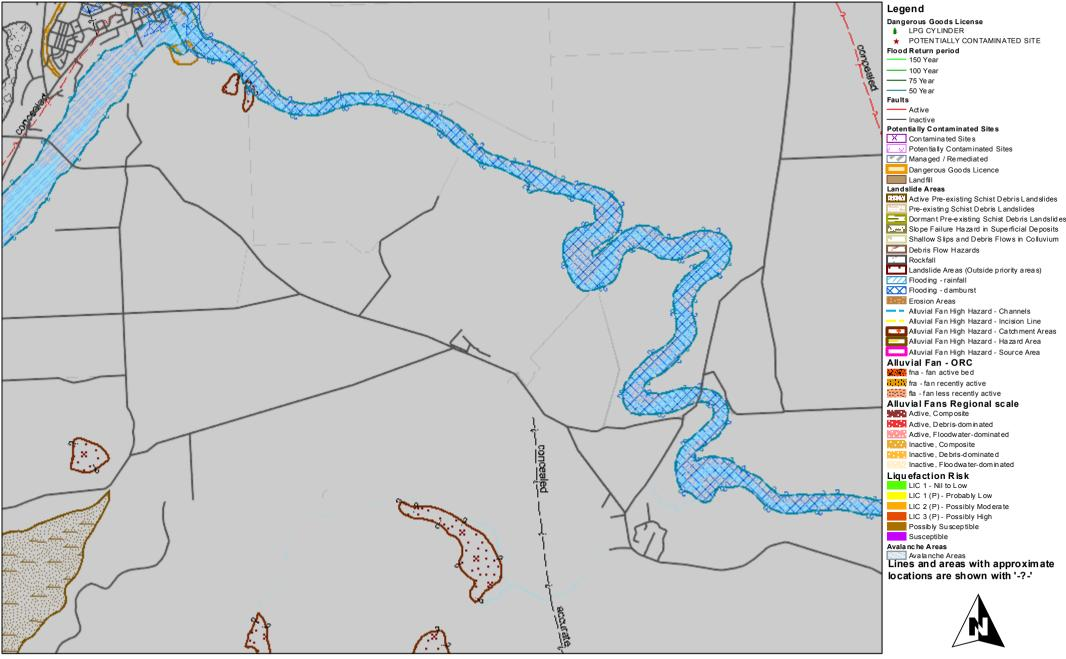
Map produced by Queenstown Lakes District Council's Dekho GIS viewer

# Wanaka Airport: Alluvial Fan ORC & Regional Scale, Liquefaction Risk



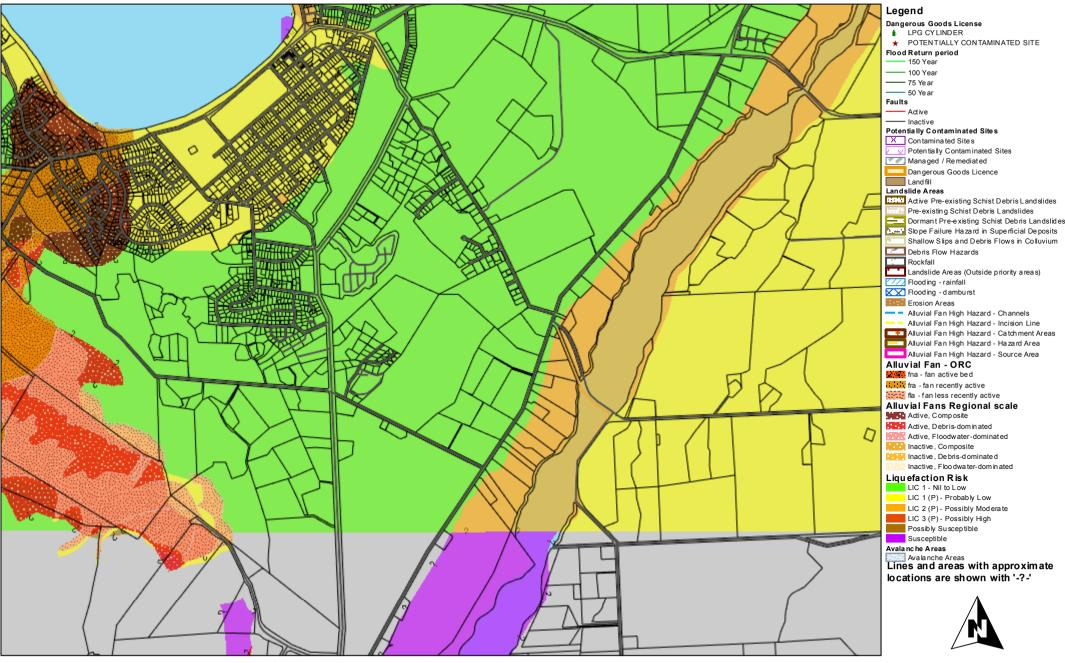


#### Wanaka Airport: Landslide Areas - Alluvial Fan High Hazard Investigation, Flooding, Seismic Hazards - Faults





# Wanaka Industrial: Alluvial Fan ORC & Regional Scale, Liquefaction Risk



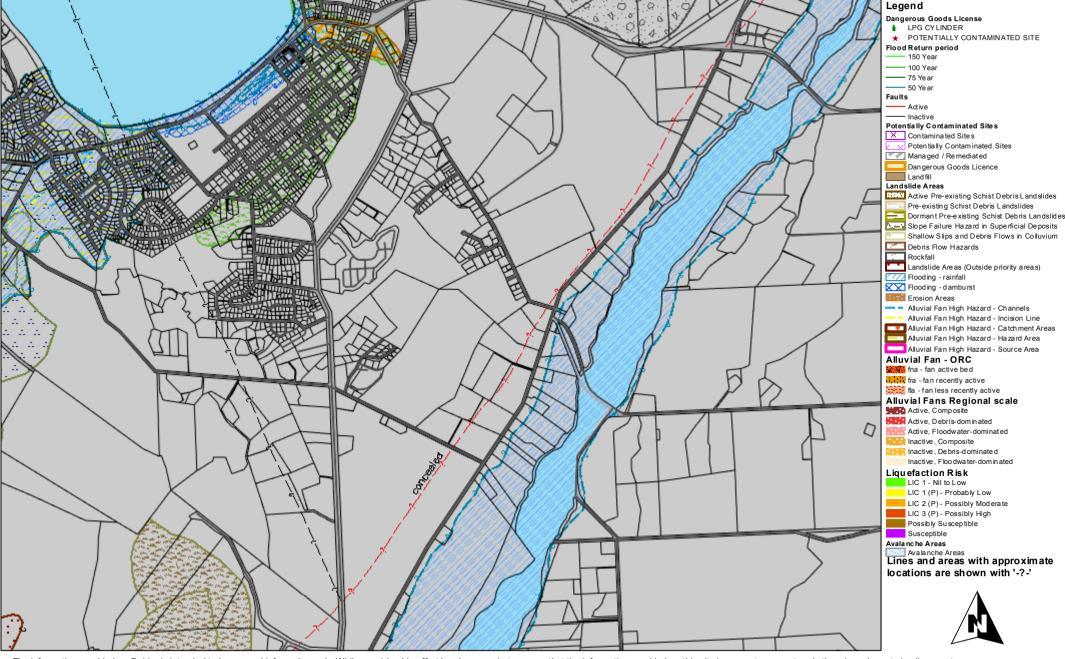
The information provided on Dekho is intended to be general information only. While considerable effort has been made to ensure that the information provided on this site is accurate, current and otherwise adequate in all respects. Queenstown Lakes District Council does not accept any responsibility for content and shall not be responsible for, and excludes all liability, with relation to any daims whatsoever arising from the use of this site and data held within.



0 1,200 2,400 Metres

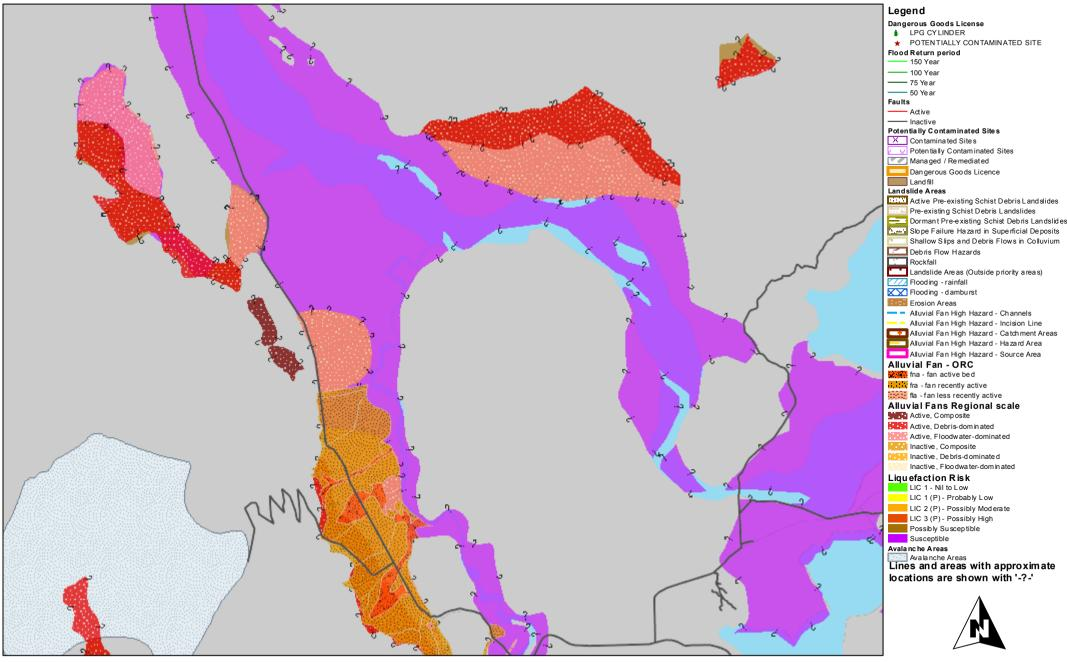
Map produced by Queenstown Lakes District Council's Dekho GIS viewer

#### Wanaka Industrial: Landslide Areas - Alluvial Fan High Hazard Investigation, Flooding, Seismic Hazards - Faults





#### West Wanaka: Alluvial Fan ORC & Regional Scale, Liquefaction Risk





#### West Wanaka: Landslide Areas - Alluvial Fan High Hazard Investigation, Flooding, Seismic Hazards - Faults

