Attachment A - Additional parking restrictions applying to Queenstown Lakes District in the Wānaka ward from 14 May 2020


Wanaka Off-Road/Carpark Restrictions										
Carpark	Restriction	Vehicle restrictions	Maximum stay	Location of restriction	General location	Days of operation	Hours of operation			
Brownston Street Carpark	Parking for QLDC vehicles Only	QLDC vehicles only	N/A	10 parking spaces south of the north- western corner of the Brownston Street car park	Western boundary of the Brownston St car park	All times	All Times			

Street	Restriction	Vehicle Restriction	Maximum Stay	Start Position	End Position	Length (m)	Restriction Direction	Days of Operation	Hours of Operation
Anderson Road	NSAAT	All Vehicles	N/A	Om at the southern kerb line of Link Road	6m south of the southern kerb line of Link Road	6m	southerly	All Times	All Times
Ardmore Street	P60	All Vehicles	60 minutes	88m west of the western kerb line of Brownston Street	107m west of the western kerb line of Brownston Street	19m	westerly (see image below)	Mon-Sun	8am-6pm
Aubrey Road	NSAAT	All Vehicles	N/A	Beacon Point Road to Rata Street. Restriction both sides at all intersections and on one side to ensure two way traffic at all times. (see images below)					All Times
Cliff Wilson Street	NSAAT	All Vehicles	N/A	110m north of the eastern kerb line of Plantation Road	121m north of the eastern kerb line of Plantation Road	11m	northerly (see image below)	All Times	All Times
Fredrick Street	NSAAT	All Vehicles	N/A	Ballantyne Road to cul-de-sac head. Both sides at intersections and cul-de-sac head. At driveways where no parking possible. (see images below)					All Times
Frye Crescent	NSAAT	All Vehicles	N/A	73m east of the south eastern kerb line of Finch Street	105m east of the south eastern kerb line of Finch Street	32m	easterly (see image below)	All Times	All Times
Kingfisher Crescent	NSAAT	All Vehicles	N/A	Om at the southern kerb line of Sherwin Avenue	42m south of the southern kerb line of Sherwin Avenue	42m	southerly, both sides	All Times	All Times
Mataraki Place	NSAAT	All Vehicles	N/A	Anderson Road to cul-de-sac head. Both sides at intersections and cul-de-sac head and on one side of the road to allow the passage of vehicles. (see images below)					All Times
Moraine Place	NSAAT	All Vehicles	N/A	67m south of Lakeview Terrace, eastern side	113m south of Lakeview Terrace, northern side	46m	northerly (see image below)	All Times	All Times
Mount Aspiring Road	NSAAT	All Vehicles, including verge up to 2m from edge of seal.	N/A	200m south of the northern side of the Roys Peak car park entrance	250m north of the northern side of the Roys Peak car park entrance	450m	Northerly, both sides	All Times	All Times

Wanaka On-Road Restrictions									
Plantation Road	NSAAT NSAAT	All Vehicles All Vehicles	N/A N/A	Cliff Wilson Street to Reece Crescent. Restriction at intersections and at driveways where required. (See image below)				All Times	All Times
Sunrise Bay Drive				218m northwest of the western kerb line of Sargood Dr	281m northwest of the eastern kerb line of Sargood Dr	62m	north-westerly to south-easterly (cul-de-sac head)	All Times	All Times
Totara Terrace	NSAAT	All Vehicles	N/A	Om at the eastern kerb line of Matai Road	57m north of the eastern kerb line of Matai Road	57m	Northerly, both sides (see image below)	All Times	All Times
Totara Terrace	NSAAT	All Vehicles	N/A	2m south of the southwestern Kerb line of Aubrey Road	39m south of the southwestern Kerb line of Aubrey Road	31m	southerly, both sides (see image below)	All Times	All Times
Upton Street	NSAAT	All Vehicles	N/A	46m northeast of the northern kerb line of Helwick Street	67m northeast of the southeastern kerb line of Helwick Street	69m	north easterly/ south westerly (cul-de-sac head) (see image below)	All Times	All Times

Street	Restriction	Vehicle	Maximum	Position	Length	Restriction	Days of	Hours of
		Restriction	Stay		(m)	Direction	Operation	Operation
All roads	NSAAT	All Vehicles	N/A	One side of the full length of all roads within Northlake	5,500	One side only	All Times	All Times
except:				except: the full length of Northlake Dr; the full length of				
Northlake Dr;				Mount Linton Ave; the full length of Nokomai; the full length				
Mount Linton				of Glenaray Cres; the full length of Northburn Rd.				
Ave;								
Nokomai St;								
Northburn								
Rd; Glenaray								
Cres.								

Ardmore St P60




NSAAT – No Stopping At All Times

Aubrey Rd



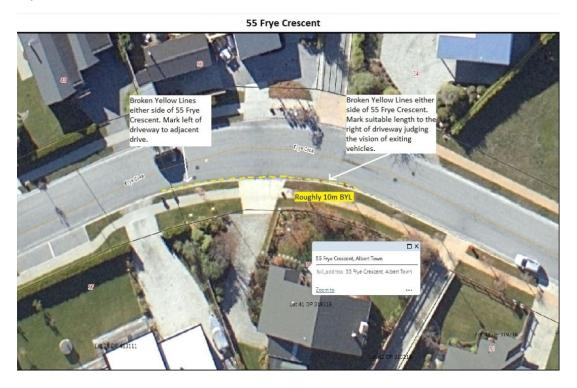
Cliff Wilson Street



Frederick Street



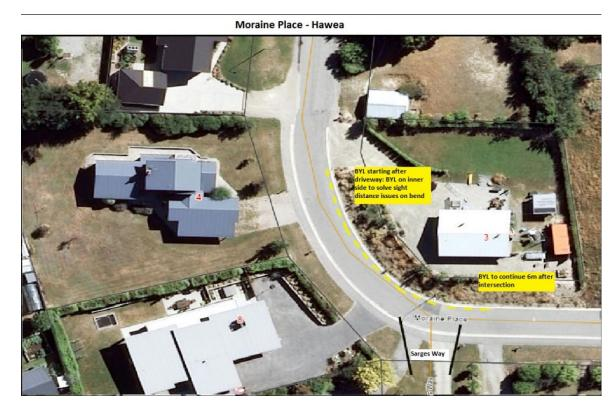
Frye Crescent



Mararaki Place



Moraine Place



NSAAT – No Stopping At All Times

Plantation Road



NSAAT – No Stopping At All Times

Totara Terrace north of Matai Road



Totara Terrace at Aubrey Rd



NSAAT – No Stopping At All Times

Upton Street

