## Masterplan Diagram C



Help shape the future of Te Pūtahi: Ladies Mile





Connected Bus Network




Transport Hub



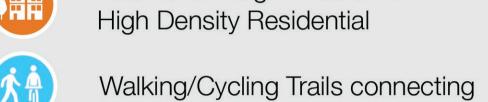
Rural Lifestyle

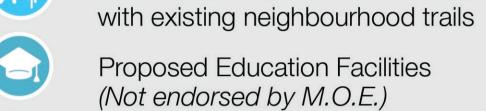


Medium / High Density Residential



Additional Height Medium / High Density Residential









Reserve Open Space & Stormwater Management



Sports Hub, Community Hall + Supporting Community Facilities



Local Centre/
Commercial Hub



Intersection (New)



Existing / Modified Intersection



— — Outstanding Natural Feature



Build Restriction Setbacks



100m 200m



