


PHOTOPOINT LOCATIONS MAP


Evidence of Stephen Brown October 2022 brown

Attachment 1.



LITTLES ROAD PHOTOS 29th June 2022

Evidence of Stephen Brown October 2022 brown





ARTHURS POINT ROAD PHOTO (LOOKING DOWN ATLEY ROAD) 29th June 2022

Evidence of Stephen Brown October 2022



Attachment 3.



NUGGET POINT PHOTO 29th June 2022

Evidence of Stephen Brown October 2022

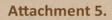


Attachment 4.



PHOTOS FROM LARKINS WAY (ABOVE) & LARCHMONT CLOSE (BELOW) 29th June 2022

Evidence of Stephen Brown October 2022 brown





PHOTOS FROM ATLEY ROAD (ABOVE) & HERRON PARK / MATTHIAS TERRACE (BELOW) 29th June 2022

Evidence of Stephen Brown October 2022



Attachment 6.




PHOTOS FROM MORNING STAR TERRACE (ABOVE & BELOW) 29th June 2022

Evidence of Stephen Brown October 2022



Attachment 7.



PHOTOS FROM LARCHMONT CLOSE (ABOVE) & HERRON PARK (BELOW) 14h October 2022

Evidence of Stephen Brown October 2022




Attachment 8.



PHOTO FROM THE INTERSECTION OF MATTHIAS TERRACE & LARKINS WAY 14h October 2022

Evidence of Stephen Brown October 2022





PHOTOS FROM THE GORGE ROAD CAR PARK (ABOVE) & EDITH CAVELL BRIDGE (BELOW) 29th June 2022

Evidence of Stephen Brown October 2022 brown

Attachment 10.



PHOTOS FROM THE GORGE ROAD CAR PARK (ABOVE & BELOW) 14th October 2022

Evidence of Stephen Brown October 2022 brown

Attachment 11.




PHOTOS FROM McCHESNEY ROAD & THE MOONLIGHT TRAIL (ABOVE) & THE SEAT ON CROWS NEST ROAD (BELOW) 29th June 2022

Evidence of Stephen Brown October 2022




Attachment 12.



PHOTOS FROM 5 ARTHURS ROAD (ABOVE) & McCHESNEY ROAD (BELOW) 14th October 2022

Evidence of Stephen Brown October 2022 brown

Attachment 13.



PHOTOS FROM THE SEAT ON CROWS NEST ROAD (ABOVE) & 3434 GORGE ROAD (BELOW) 14th October 2022

Evidence of Stephen Brown October 2022 brown

Attachment 14.



PHOTOS FROM THE DERY RESIDENCE (ABOVE) & THE CANYONS B&B (BELOW) 29th June 2022

Evidence of Stephen Brown October 2022



Attachment 15.



PHOTOS FROM THE DERY RESIDENCE (ABOVE) & THE CANYONS B&B (BELOW) 14th October 2022

Evidence of Stephen Brown October 2022 brown

Attachment 16.



PHOTOS FROM WATTIES TRACK (ABOVE & BELOW) 29th June 2022

Evidence of Stephen Brown October 2022



Attachment 17.

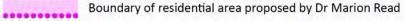


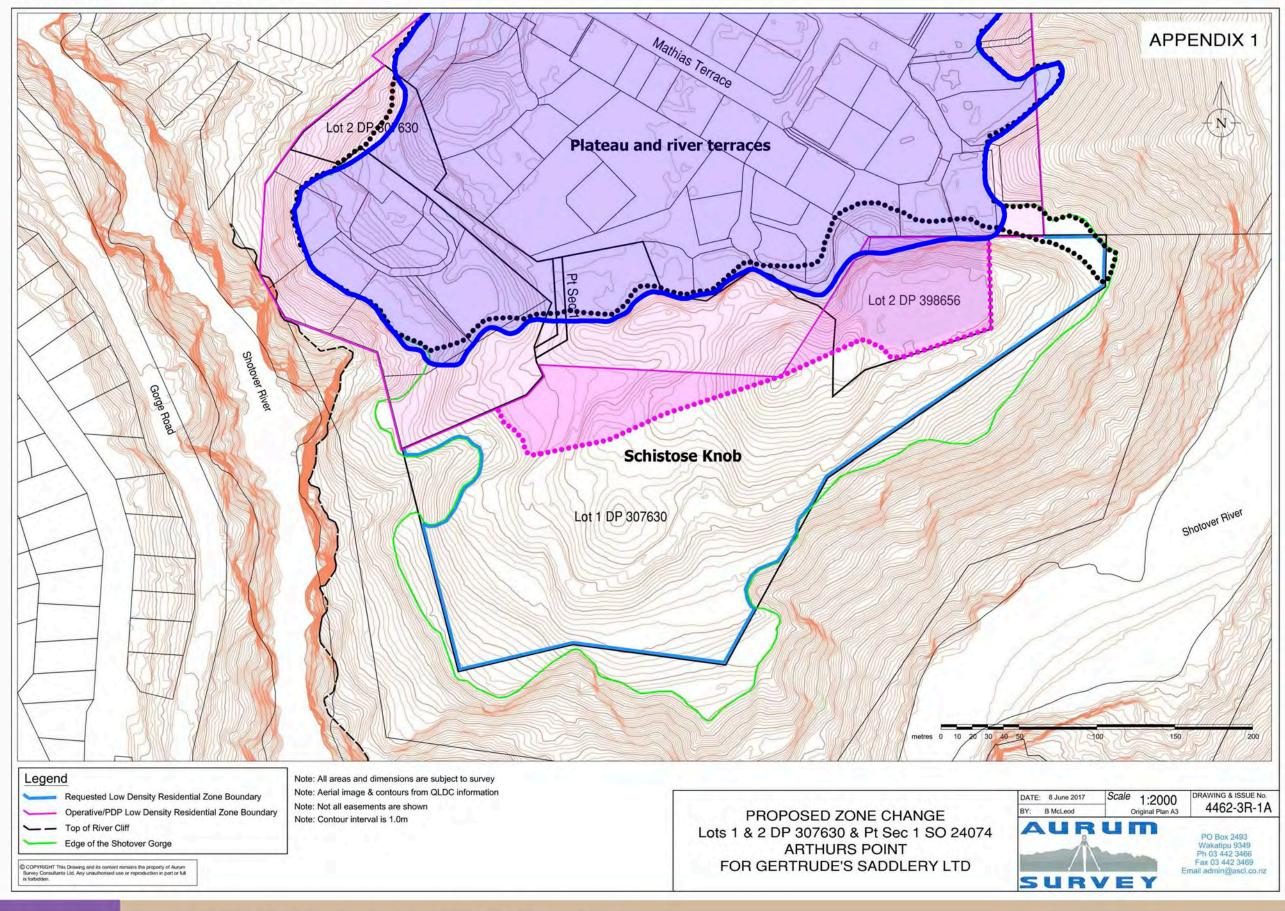
PHOTOS FROM WATTIES TRACK (ABOVE & BELOW) 14th October 2022

Evidence of Stephen Brown October 2022 brown



Boundary of residential area considered appropriate by S Brown





ATLEY ROAD SUBMISSIONS

PREFERRED BOUNDARY FOR RESIDENTIAL DEVELOPMENT

Evidence of Stephen Brown October 2022



Attachment 19.