

Surveying, Planning and Land Development Central Otago

8 July 2024

Our Ref: 6075

Queenstown Lakes District Council

RM210057 23-31 Chalmers Street, Wanaka **Application for Licence to Occupy (LTO)** 

We wish to apply to Council for licence to occupy Warren Street in order to provide access to a proposed subdivision of Lots 1-3 DP 6888.

This occupation will be in the form of a formed accessway. Preliminary design of this accessway has been completed and is included on the attached scheme plan (C1586). C1586 was completed for the resource consent application of the proposed subdivision. This design is preliminary only and detailed design drawings will be completed for the engineering acceptance process of the proposed subdivision.

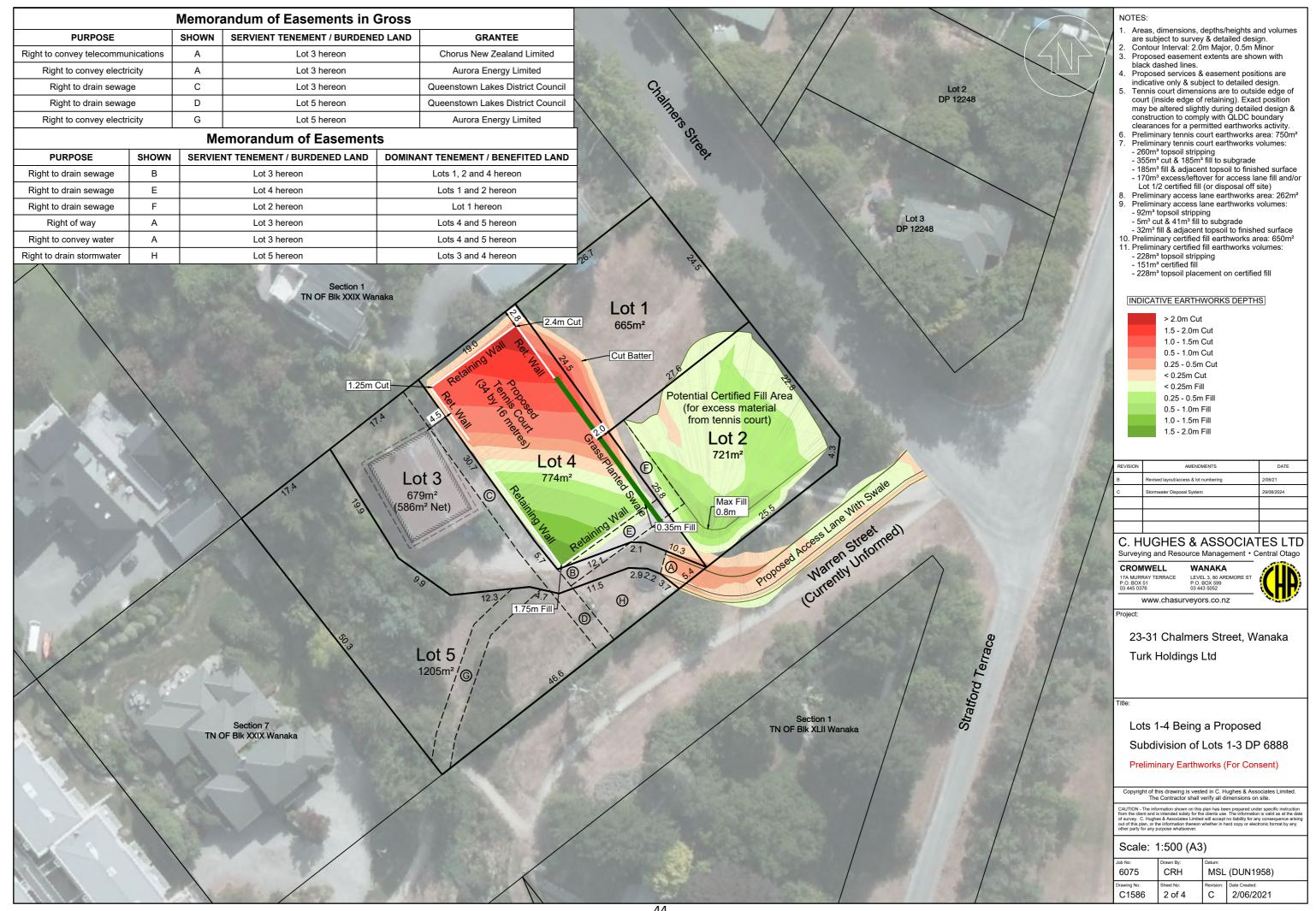
Please let us know if any further information is required to enable your processing of this application. We look forward to receiving the LTO in due course.

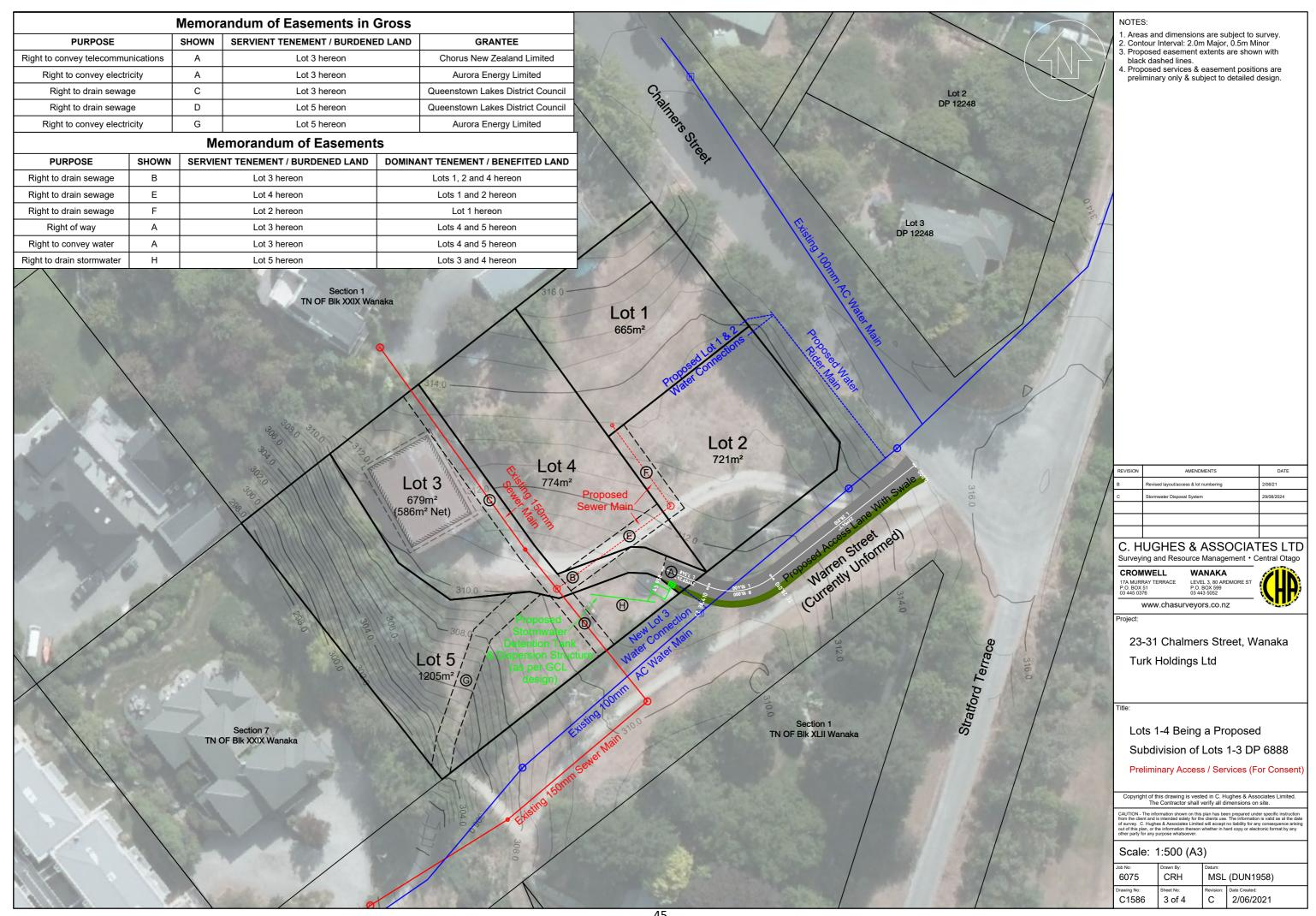
Kind regards,

Coterra Limited

WANAKA.

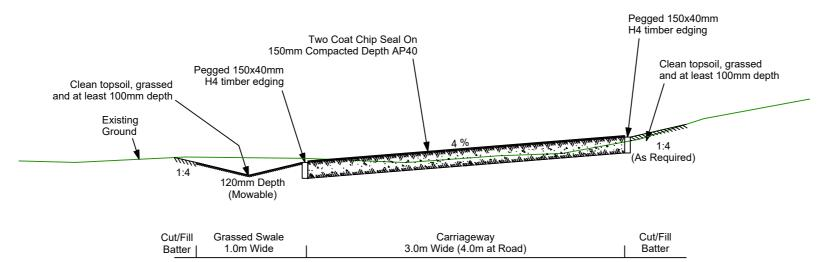
Attachment B: Revision to initial application plans **Memorandum of Easements in Gross** 1. Areas and dimensions are subject to survey. SHOWN SERVIENT TENEMENT / BURDENED LAND **GRANTEE** PURPOSE . Contour Interval: 2.0m Major, Ó.5m Minor 3. Proposed easement extents are shown with Lot 3 hereon Chorus New Zealand Limited Right to convey telecommunications Α black dashed lines. 1. Proposed services & easement positions are Right to convey electricity Lot 3 hereon Aurora Energy Limited Chalmers Street preliminary only & subject to detailed design. The following shall be registered with Land Information New Zealand (CSN XXXXX): Right to drain sewage С Lot 3 hereon Queenstown Lakes District Council Lot 2 DP 12248 "That Lots 4 & 5 hereon be held in the same Right to drain sewage D Lot 5 hereon Queenstown Lakes District Council Record of Title" Right to convey electricity G Lot 5 hereon Aurora Energy Limited **Memorandum of Easements** SERVIENT TENEMENT / BURDENED LAND DOMINANT TENEMENT / BENEFITED LAND **PURPOSE** SHOWN Right to drain sewage Lot 3 hereon Lots 1, 2 and 4 hereon Right to drain sewage Ε Lot 4 hereon Lots 1 and 2 hereon Right to drain sewage Lot 2 hereon Lot 1 hereon Lot 3 Lot 3 hereon Right of way Α Lots 4 and 5 hereon DP 12248 Lot 3 hereon Lots 4 and 5 hereon Right to convey water Α Right to drain stormwater Lot 5 hereon Lots 3 and 4 hereon Section 1 TN OF Blk XXIX Wanaka Lot 1 665m<sup>2</sup> Lot 2 721m<sup>2</sup> Lot 4 DATE Lot 3 774m<sup>2</sup> 9/08/2024 679m<sup>2</sup> (586m<sup>2</sup> Net) (Curently Unformed) C. HUGHES & ASSOCIATES LTD Surveying and Resource Management • Central Otago CROMWELL WANAKA  $\Theta$ www.chasurveyors.co.nz 23-31 Chalmers Street, Wanaka Lot 5 Turk Holdings Ltd 1205m²/© Section 1 TN OF Blk XLII Wanaka Lots 1-4 Being a Proposed Section 7 TN OF Blk XXIX Wanaka Subdivision of Lots 1-3 DP 6888 (For Consent) Copyright of this drawing is vested in C. Hughes & Associates Lim The Contractor shall verify all dimensions on site. CAUTION - The information shown on this plan has been prepared under specific instruction from the client and is intended solely for the clients use. The information is valid as at the dat of survey. C. Hughes & Associates Limited will accept no liability for any consequence arisin out of this plan, or the information thereon whether in hard copy or electronic format by any other party for any purpose whatsoever. Scale: 1:500 (A3) MSL (DUN1958) 6075 CRH C1586 1 of 4 С 2/06/2021



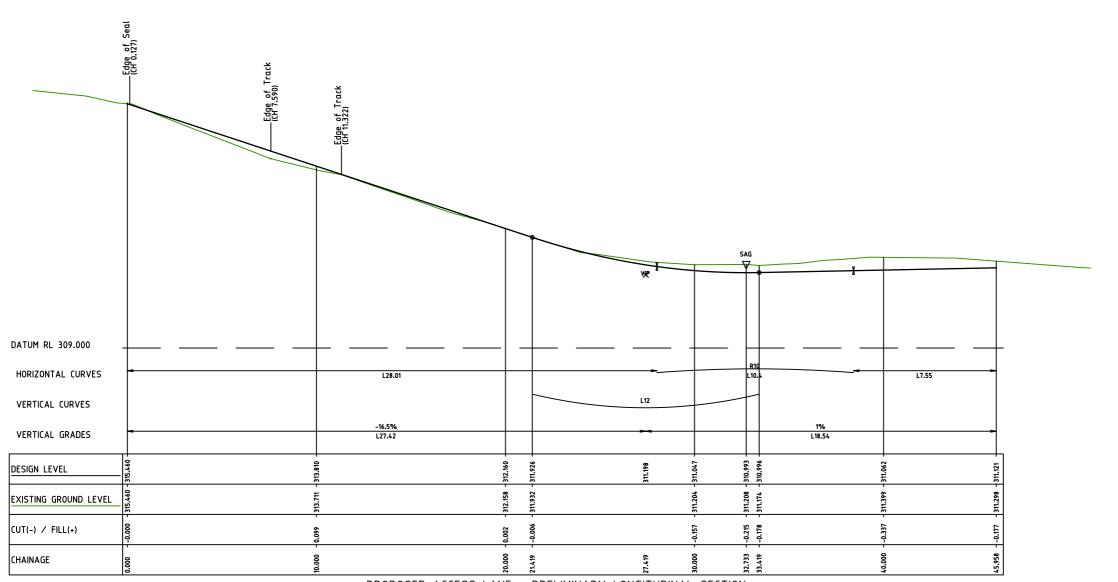


# Proposed Access Lane - Preliminary Typical Cross Section

(NOT TO SCALE)



1. Proposed alignments/widths and materials are preliminary only & subject to detailed design.



PROPOSED ACCESS LANE - PRELIMINARY LONGITUDINAL SECTION HORIZ. 1:200 VERT. 1:100

9/08/2024 C. HUGHES & ASSOCIATES LTD

AMENDMENTS

DATE

## Surveying and Resource Management • Central Otago

CROMWELL

www.chasurveyors.co.nz

23-31 Chalmers Street, Wanaka Turk Holdings Ltd

Lots 1-4 Being a Proposed Subdivision of Lots 1-3 DP 6888

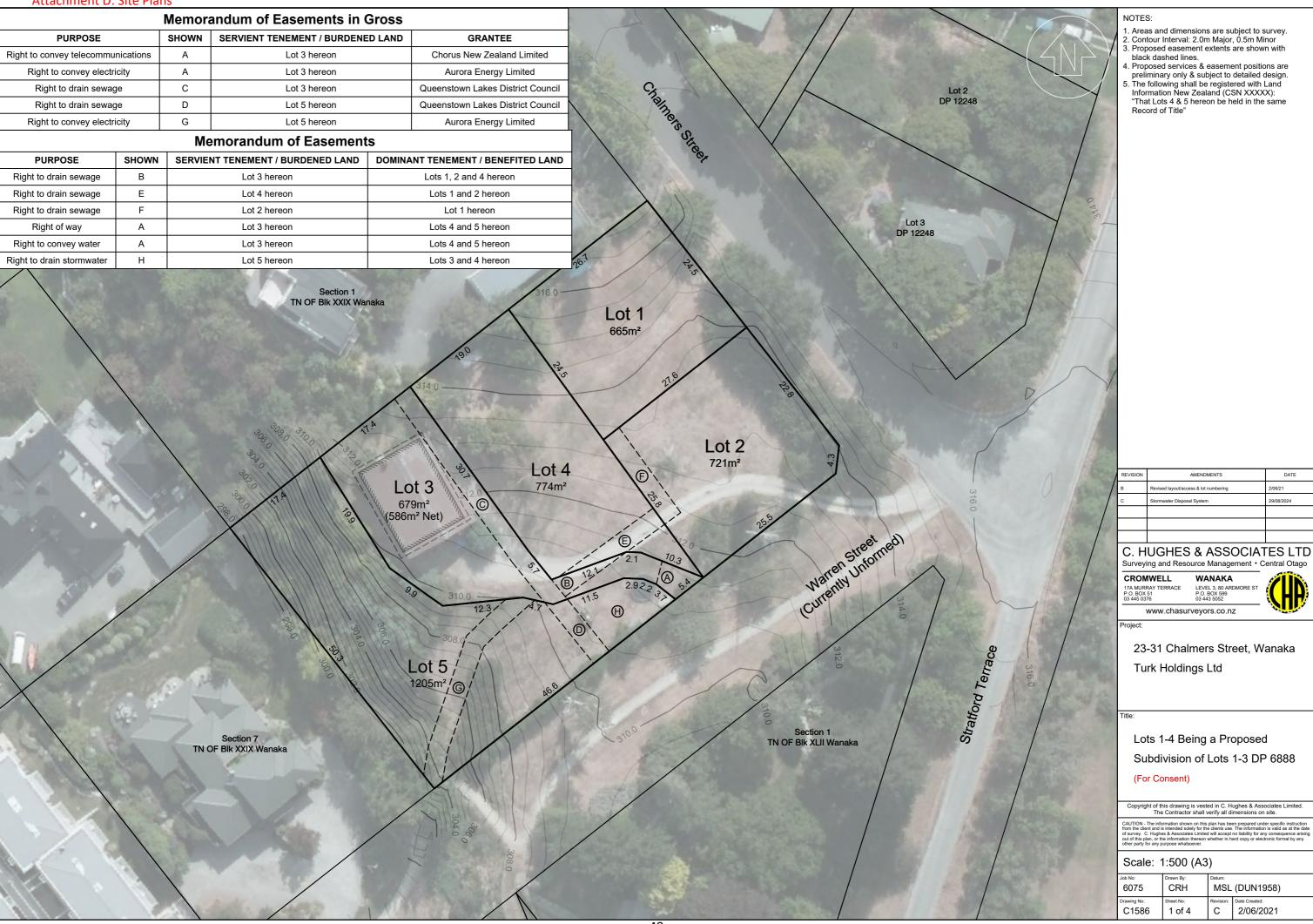
Preliminary Access Sections (For Consent)

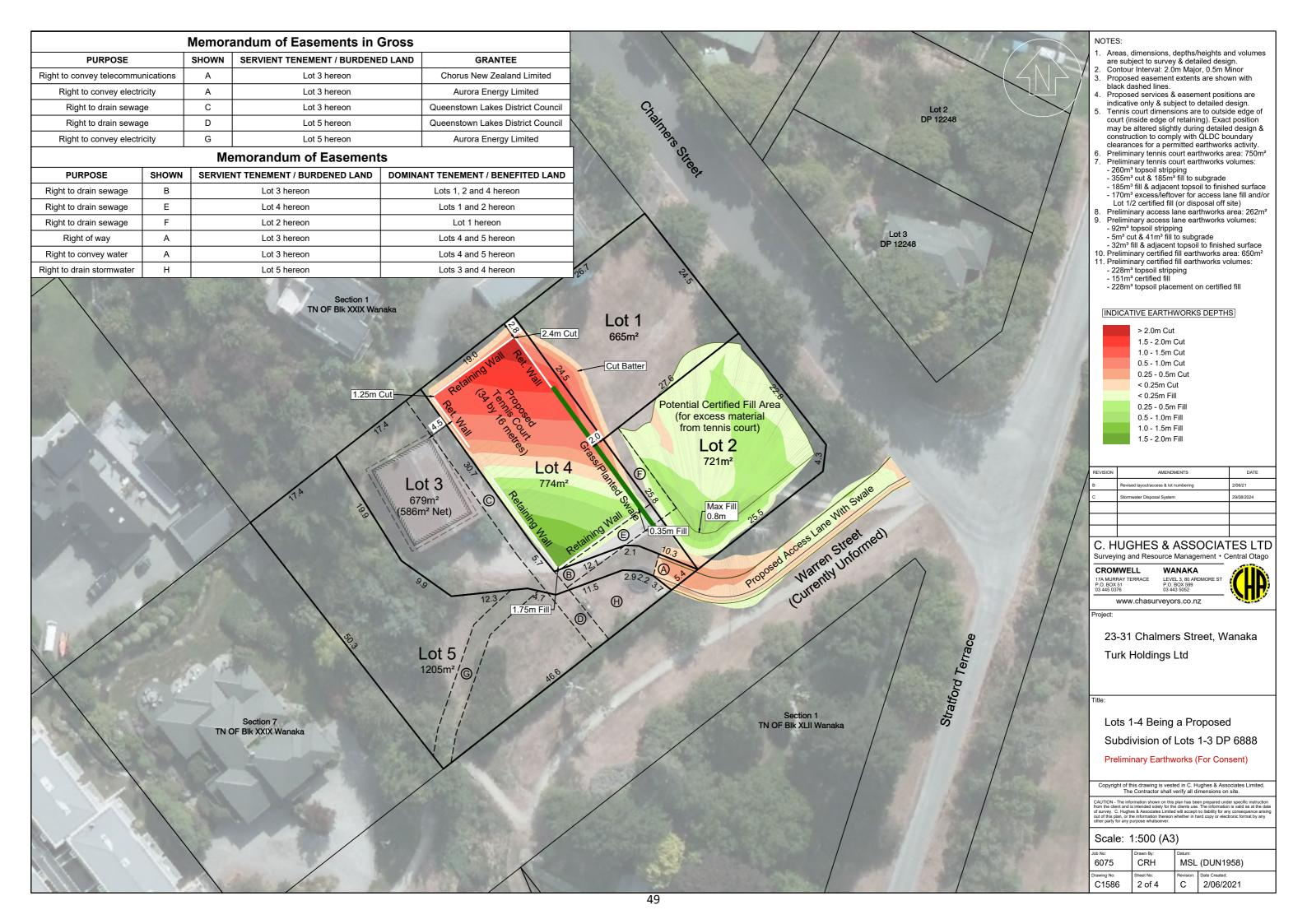
CAUTION - The information shown on this plan has been prepared under specific instruction from the client and is intended solely for the clients use. The information is valid as at the date of survey. C. Hughes & Associates Limited will accept no liability for any consequence arising out of this plan, or the information thereon whether in hard copy or electronic format by any other party for any purpose whatsbeever.

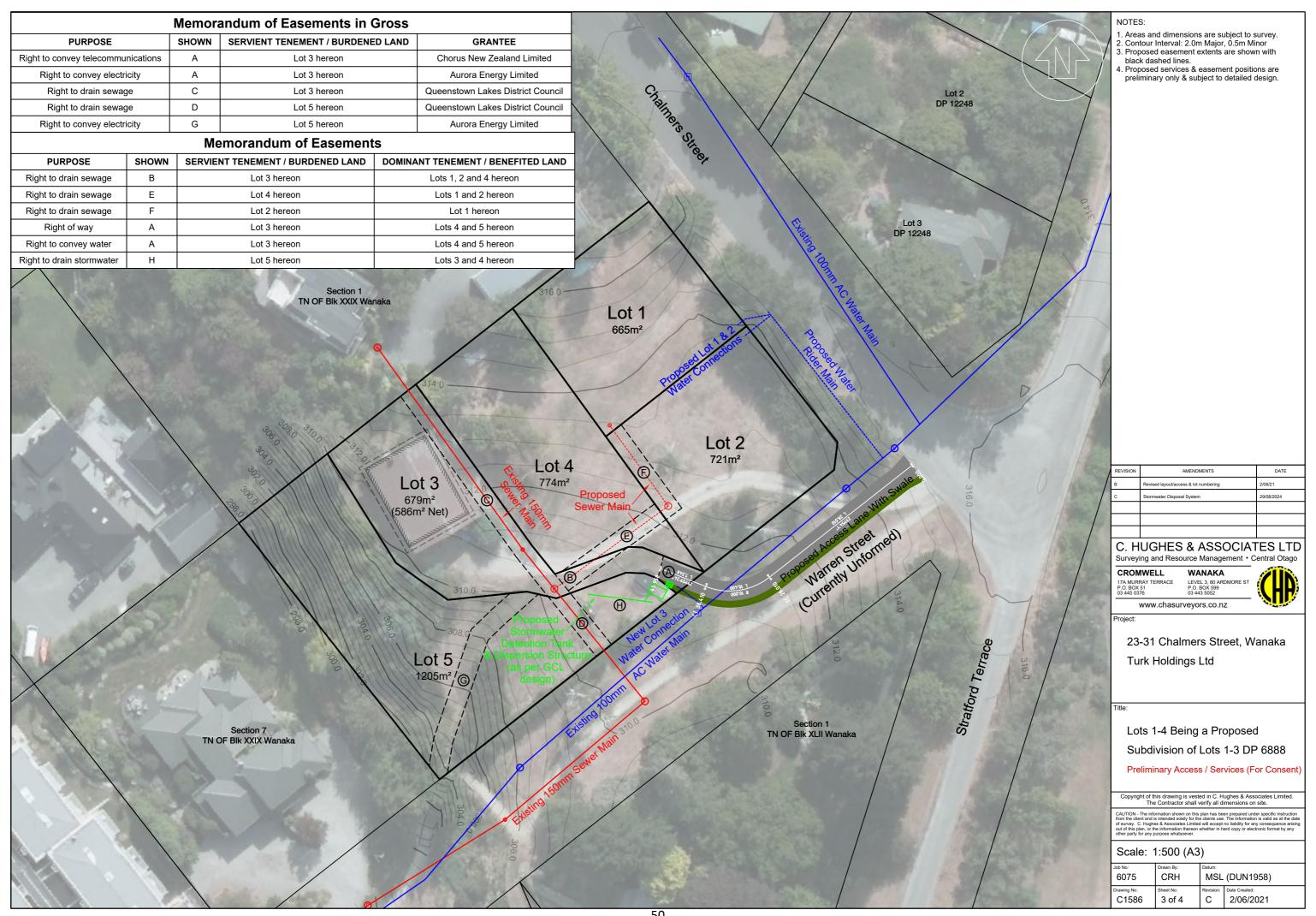
Scale:	AS SHOWN	(A3)

Job No: 6075	Drawn By:	Datum: MSL (DUN1958)	
Drawing No: C1586	Sheet No: 4 of 4	Revision:	Date Created: 2/06/2021

### Attachment D: Site Plans

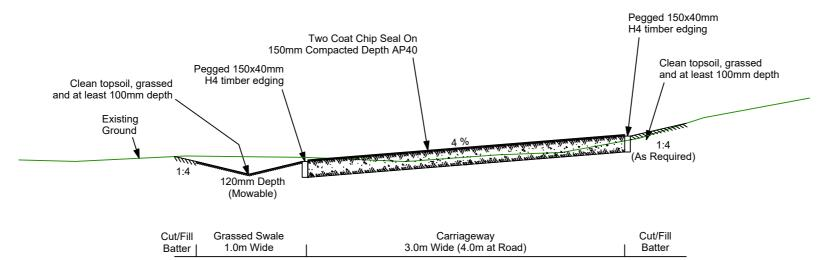




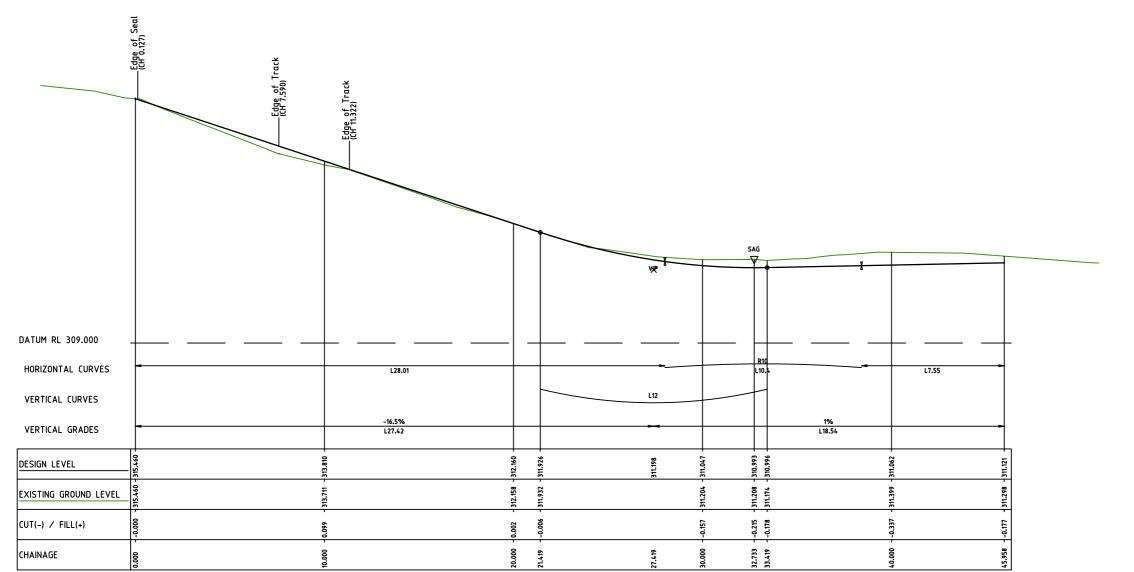


# Proposed Access Lane - Preliminary Typical Cross Section

(NOT TO SCALE)



1. Proposed alignments/widths and materials are preliminary only & subject to detailed design.



PROPOSED ACCESS LANE - PRELIMINARY LONGITUDINAL SECTION HORIZ. 1:200 VERT. 1:100

REVISION	AMENDMENTS	DATE
В	Revised access lane length	2/06/21
С	Stormwater Disposal System	29/08/2024

### C. HUGHES & ASSOCIATES LTD Surveying and Resource Management • Central Otago

CROMWELL

www.chasurveyors.co.nz

23-31 Chalmers Street, Wanaka Turk Holdings Ltd

Lots 1-4 Being a Proposed Subdivision of Lots 1-3 DP 6888

Preliminary Access Sections (For Consent)

CAUTION - The information shown on this plan has been prepared under specific instruction from the client and is intended solely for the clients use. The information is valid as at the date of survey. C. Hughes & Associates Limited will accept no liability for any consequence arising out of this plan, or the information thereon whether in hard copy or electronic format by any other party for any purpose whatsbeveir.

Scale:	AS	SHOWN	(A3

Job No:	Drawn By:	Datum:	
6075	CRH	MSL (DUN1958)	
Drawing No:	Sheet No:	Revision:	Date Created:
C1586	4 of 4	В	2/06/2021

