Appendix C - a copy of the relevant parts of the decision

Variation to Stage 1 Landscapes Chapter 6:

<u>Underlined</u> text for additions and strike through text for deletions.

Part 6.2 Values - Last paragraph: Delete.

Landscapes have been categorised into three classifications within the Rural Zone. These are Outstanding Natural Landscapes (ONL) and Outstanding Natural Features (ONF), where their use, development and protection are a matter of national importance under Section 6 of the RMA. The Rural Landscapes Classification (RLC) makes up the remaining Rural Zoned land and has varying types of landscape character and amenity values. Specific policy and assessment matters are provided to manage the potential effects of subdivision and development in these locations.

Insert in Section 6.3

- 6.3.3A Provide a separate regulatory regime for the Wakatipu Basin Rural Amenity Zone, within which the Outstanding Natural Feature, Outstanding Natural Landscape and Rural Character Landscape categories and the policies of this chapter related to those categories do not apply. (3.2.1.1, 3.2.1.7, 3.2.1.8, 3.2.5.2, 3.3.20-24, 3.3.32).
- 6.3.3B Classify the Open Space and Recreation zoned land located outside the Urban Growth Boundary as Outstanding Natural Landscape, Outstanding Natural Feature or Rural Character Landscape, and provide a separate regulatory framework for the Open Space and Recreation Zones within which the remaining policies of this chapter do not apply.

Part 6.4 Rules - Delete:

- **6.4.1.2** The landscape categories apply only to the Rural Zone. The Landscape Chapter and Strategic Direction Chapter's objectives and policies are relevant and applicable in all zones where landscape values are at issue.
- **6.4.1.3** The landscape categories <u>assessment matters</u> do not apply to the following within the Rural Zones:
- Ski Area Activities within the Ski Area Sub Zones.
- b. The area of the Frankton Arm located to the east of the Outstanding Natural Landscape line as shown on the District Plan maps.
- c. The Gibbston Character Zone.
- d. The Rural Lifestyle Zone.
- e. The Rural Residential Zone.

QUEENSTOWN LAKES DISTRICT COUNCIL

Hearing of Submissions on Proposed District Plan

Stream 15 Report

Report and Recommendations of Independent Commissioners Regarding Chapters 25, 29, 31, 38 and Visitor Accommodation

Report 19.6 – Chapter 38
Open Space and Recreation Zones

Commissioners
Denis Nugent (Chair)
Calum MacLeod
Sarah Dawson
Robert Nixon

PART B – AMENDMENTS TO STAGE 1 CHAPTERS

19. VARIATION TO STAGE 1 CHAPTER 6 LANDSCAPES

- 236. As part of Chapter 38 Open Space and Recreation, the PDP Stage 1 Chapter 6 Landscapes was varied to address issues arising with the application of the landscape provisions in Chapter 6 to zones other than Rural. With respect to Open Space and Recreation Zones introduced through Chapter 38, a difficulty arose as land outside the Urban Growth Boundary and within reserves was zoned Rural under Stage I of the PDP. Landscape provisions with respect to any land which was classified as Outstanding Natural Landscape (ONL) or Outstanding Natural Feature (ONF) only applied to land which was zoned Rural, and did not apply to former Rural zoned land now incorporated within the new Open Space and Recreation Zones introduced through Chapter 38 as part of Stage 2 of the PDP¹¹³.
- 237. Matters relating to this variation have however been addressed separately under the Stream 14 report relating to the Chapter 6 variation¹¹⁴. This reflects the fact that nearly all of the submissions relating to the variation to Chapter 6 lodged in Stage 2 were made with reference to Chapter 24 and other rural zones.
- 238. Ms Edgley addressed the background to this matter in some detail in her Section 42A Report on Chapter 38. She explained that there was a difficulty in making any amendments to policies in Chapter 6, as many of these were already subject to appeal. She recommended that the matter be resolved by the addition of the following new policy to Chapter 6:

6.3XX

Classify the Open Space and Recreation zones land located outside the Urban Growth Boundary as ONL, ONF or RCL, and provide a separate regulatory framework for the Open Space and Recreation Zones within which the remaining policies of this chapter do not apply.

- 239. We concur with this recommendation, and her recommendations with respect to the submissions on Chapter 38 relating to this matter. We recommend it be included as Policy 6.3.3B.
- 240. Stream 14 have recommended to us a further policy to include in Chapter 6 to give effect to the variation and respond to the submissions lodged on this variation. We accept the reasoning provided in Report 18.1 and recommend that the following Policy 6.3.3A be included in Chapter 6:

Provide a separate regulatory regime for the Wakatipu Basin Rural Amenity Zone, within which the Outstanding Natural Feature, Outstanding Natural Landscape and Rural Character Landscape categories and the policies of this chapter related to those categories do not apply. (3.2.1.1, 3.2.1.7, 3.2.1.8, 3.2.5.2, 3.3.20-24, 3.3.32).

43

¹¹³ C Edgley, Section 42A Report, paragraph 10.5

Refer Section 2.5, Report 18.1

QUEENSTOWN LAKES DISTRICT COUNCIL

Hearing of Submissions on Proposed District Plan

Report and Recommendations of Independent Commissioners Regarding Chapter 24 and Wakatipu Basin Planning Maps

Report 18.1

Commissioners
Denis Nugent (Chair)
Rachel Dimery
Trevor Robinson
Quentin Smith

- 163. There were also a number of general submissions focussing on the procedural underpinning for Chapter 24. A number of submissions sought, for instance that further assessments be undertaken prior to the hearings for Chapter 24²⁴⁴ or that the section 32 analysis be revised²⁴⁵.
- 164. Such submissions do not relate to matters within our jurisdiction and must necessarily be rejected.

2.5 Amendments to Chapters 3 and 6

- We have already discussed the significance of the 'Strategic Chapters' of the Proposed District 165. Plan²⁴⁶ in Section 2.1. In summary, those chapters provide higher level direction for the more detailed chapters of the Proposed District Plan that follow.
- 166. Apart from two sections of Chapter 6, the Proposed District Plan (Stage 2) did not include any additions or amendments to the strategic chapters.
- 167. We note that those two amendments were not listed for hearing as part of Stream 14, but they were the subject of evidence in Mr Barr's Section 42A Report.
- 168. Having initially submitted we should make no recommendation on those changes, because they were not properly before us, Ms Scott for the Council noted that most but not all of the submitters on the two Chapter 6 changes were parties to Stream 14. She therefore suggested that we might provide comments on those suggested changes for the benefit of the Stream 15 Hearing Panel. We understand that the Stream 15 Hearing Panel did not receive any additional evidence from submitters on this subject and so it may be helpful if we set out our views, as Ms Scott suggested. We will do after dealing with the submissions on other aspects of Chapters 3 and 6.
- 169. A number of submitters sought changes to both Chapter 3 and Chapter 6 that were not the subject of variation by the Proposed District Plan (Stage 2). Such submissions give rise to an initial legal issue, as to whether they are "on" the provisions notified so that we might consider their merits. Case law is clear that where the subject matter of a Plan Change or Variation is limited, submissions cannot provide jurisdiction to expand the scope of the Plan Change/Variation²⁴⁷.
- 170. In this particular case, there is the additional consideration that the appeals on the Proposed District Plan (Stage 1) put practically all of Chapters 3 and 6 in issue, so that the wording of provisions in those chapters is a matter for the Environment Court, and not for us.

²⁴⁴ See e.g. Submissions 2246, 2251 and 2332: Supported by FS2765 and FS2766; Opposed by FS2714 that sought that a housing and business development capacity assessment be completed and released, prior to the hearings

²⁴⁵ See Submission 2332; Opposed by FS2714

Chapters 3-6 inclusive

²⁴⁷ See e.g. Clearwater Resort Limited v Christchurch City Council High Court AP34/02; Palmerston North City Council v Motor Machinists Limited [2013] NZHC 1290. Compare Albany North Landowners and others v Auckland Council [2016] NZHC 138 per Whata J at [129]-[131] emphasising the difference when submissions are made on a full district plan review (in that case the Proposed Auckland Unitary Plan).

- 171. Ms Scott for the Council submitted to us that submissions might properly seek amendments to the strategic chapters by way of addition, provided those additions are specific to the areas of the Wakatipu Basin the subject of Chapter 24 and do not impact on the application of the existing provisions in those chapters to the balance of the District.
- 172. Ms Scott specifically took issue with amendments to the strategic chapters suggested by Mr Farrell in his evidence for Wakatipu Equities Limited and Slopehill Properties Limited on the basis that they would not satisfy that test.
- 173. Applying the approach suggested by Ms Scott, Mr Barr's Section 42A Report concluded that it was desirable to add a series of additional policies to Chapter 6 to ensure Chapter 24 implements Chapter 6 and achieves Chapter 3²⁴⁸.
- 174. We will discuss Mr Barr's recommendations shortly. First though we need to address the extent of our jurisdiction, because Counsel for Boxer Hills Trust and Trojan Helmet Limited, Ms Wolt, took issue with Ms Scott's submissions for Council. She argued that there was no scope to add additional provisions to Chapter 6 of the Proposed District Plan because, with the exceptions we have noted above, the higher order chapters were not addressed by the Proposed District Plan (Stage 2), and it would cause significant prejudice to submitters, including Trojan Helmet Limited if the Proposed Plan were amended by a "side wind". Counsel also recorded that it had been obvious to Trojan Helmet Limited that there was no clear connection between Chapter 24 and the higher order strategic chapters, but the submitter considered there was no jurisdiction to make a submission on these chapters.
- 175. We found that submission somewhat curious given that Boxer Hills Trust, which we understood to be a related entity to Trojan Helmet Limited and for whom counsel was also making legal submissions, was one of a number of submitters whose submission sought as relief that Chapters 3 and 6 be amended so that the Wakatipu Basin Rural Amenity Zone and the Wakatipu Basin Lifestyle Precinct "are integrated with and have higher order authority from those chapters". The submission noted specifically that that would include new objectives and policies within those chapters. Counsel did not explain how she was able to reconcile the conflicting positions between the parties for whom she was appearing²⁴⁹.
- 176. We agree with Ms Scott's submissions on the extent of our jurisdiction. Clearly, we have no ability to recommend amendments to provisions that are now before the Environment Court. To the extent that Mr Farrell sought to persuade us of the merits of different objectives and policies in the strategic chapters, we think that evidence was misconceived. It follows also that Submission 2244, which opposed Chapters 3 and 6, along with the Morven Ferry et al submissions that proposed amendments to a number of provisions in Chapters 3, 6 and 21 that were not the subject of variation, must necessarily be rejected as being out of scope²⁵⁰.
- 177. By the same token, however, we do not think that the fact that new provisions are located within Chapter 6 (or Chapter 3 for that matter) is decisive.

The position adopted for Trojan Helmet Ltd is also difficult to reconcile with its support in FS2796 for Submission 2505 which sought specified amendments to Chapter 3.

²⁴⁸ Refer paragraphs 38.19-38.21

See also the submission of Queenstown Trails Trust (#2575) repeating submissions made on the Proposed District Plan (Stage 1) that is out of scope for the same reason.

- 178. Ms Wolt accepted that we might have scope to put higher level provisions in Chapter 24 (depending on their wording). If additional provisions properly relate to the subject matter of Chapter 24, it does not seem to us that it should matter that those new provisions are located in other parts of the Proposed District Plan, if that better fits with the structure of the PDP.
- 179. Beyond that, however, to advance our consideration of Mr Barr's recommendations, we need to review the other submissions that might give jurisdiction for those additional policies.
- 180. There were a large number of submissions on this aspect of the PDP, but they fell into quite discrete groups.
- 181. The first group of submissions were either in exactly the same or substantially the same form as the Boxer Hills Trust submission quoted above and sought non-specific amendments to Chapters 3 and 6 so as to provide higher order policy support for Chapter 24, and in many cases also, integration of the Chapter 24 zones with Chapters 3 and 6²⁵¹.
- 182. A separate group of submissions²⁵² sought amendments to the provisions of Chapters 3 and Chapter 6:

"To provide appropriate objective and policy support for the zone [referring to the Rural Amenity Zone], to:

- Recognise that the Wakatipu Basin has landscape qualities distinct from the Rural Landscape Classification;
- Identify the characteristics and amenity values of the Wakatipu Basin through a proper and comprehensive mapping of the landscape character areas within it;
- Provide for areas of rural living within the Wakatipu Basin through identification of the lifestyle precinct;
- Recognise and provide for areas of commercial activities within the basin and provide for them through a new commercial precinct ("Lakes Hayes Cellar Precinct");
- Provide an appropriate policy structure in support of the proposed areas of landscape character and guidelines underpinning Chapter 24;
- Ensure that the landscape categories within Chapter 6 do not apply within the Lifestyle and Commercial Precincts."
- 183. Submissions 2377 and 2378 particularised that relief; they sought new policies in Chapter 3 reading as follows:

"Recognise the Wakatipu Basin as having landscape qualities distinct from the Rural Landscape Classification of the District;

See Submissions 2291, 2313, 2314, 2315, 2316, 2317, 2318, 2319, 2320 and 2389: supported by FS2708, FS2709, FS2725, FS2748, FS2750, FS2765, FS2766, FS2781, FS2783, FS2784, FS2787 and FS2792; opposed by FS 2794.

²⁵² Submissions 2376, 2377 and 2788: supported by FS2782, FS2783 and FS2784

Identify the characteristics and amenity values of the Wakatipu Basin through the mapping of areas of landscape character and the formulation of associated landscape quidelines.

Provide areas for rural living within the Wakatipu Basin through identification of a lifestyle precinct located within those parts of the landscape having higher capacity to absorb change.

Opportunities for low density housing are enabled within a rural setting to provide greater access to open space recreation, nature conservation and rural amenity values."

- 184. Submission 2307 sought the particularised relief quoted above, but not the more general relief.
- 185. A further group of submissions²⁵³ sought variously:
 - a. An amendment to notified Objective 3.2.5.5 so that it would read:

"The character of the district's landscapes is maintained by ongoing agricultural land use and land management where landscape character is derived from predominantly agricultural use."

b. A new policy in Chapter 3 worded as follows:

"Recognise and provide for the amenity, social, cultural and economic benefits of rural living development."

- c. Amendment to the Policy originally notified as 6.3.1.3 to delete any reference to the Wakatipu Basin.
- d. Amendment to the Policy originally notified at 6.3.1.6 to read:

"Encourage rural living subdivision and development where this occurs in areas where the landscape can accommodate change."

e. Insertion of a new Policy in Chapter 6 reading:

"Recognise the distinctive character of the Wakatipu Basin and the amenity benefits of rural living development in this area."

186. In his Section 42A Report, Mr Barr considered that no changes to Chapter 3 were necessary. In his view, the notified provisions of Chapter 24 achieve the Chapter 3 strategic directions²⁵⁴.

_

Submissions 2449, 2475, 2479, 2488, 2489, 2490, 2500, 2501, 2505, 2509, 2525, 2526, 2529, 2550,
 2553, 2562, 2577: supported by FS2708, FS2709, FS2711, FS2712, FS2721, FS2722, FS2734, FS2740,
 FS2743, FS2747, FS2749, FS2765, FS2770, FS2781, FS2782, FS2783, FS2784, FS2792, FS2795 and
 FS2796; opposed by FS 2715

Refer paragraph 38.18

He recommended, however, a new policy to be inserted in Chapter 6 after Policy 6.3.3 (numbered 6.3.XA), worded as follows:

"Provide a separate regulatory regime for the Wakatipu Basin Rural Amenity Zone, within which the Outstanding Natural Feature, Outstanding Natural Landscape and Rural Character Landscape categories and the policies of this chapter related to those categories do not apply." (3.2.1.1, 3.2.1.8, 3.3.20-24, 3.3.32)

- 187. The numbering at the end of Mr Barr's suggested policy follows the structure of the Decisions Version of the Chapter 6 policies, cross referencing the relevant provisions in Chapter 3.
- 188. Mr Barr recommended a new section be inserted in Chapter 6 to follow Policy 6.3.33, reading²⁵⁵ as follows:

"Managing Activities in the Wakatipu Basin Rural Amenity Zone.

- 6.3.34 Avoid urban development and subdivision to urban densities.
- 6.3.35 Enable continuation of the contribution low-intensity pastoral farming on large landholdings makes to the District's landscape character.
- 6.3.36 Avoid indigenous vegetation clearance where it would significantly degrade the visual character and qualities of the District's distinctive landscapes.
- 6.3.37 Encourage subdivision and development proposals to promote indigenous biodiversity protection and regeneration where the landscape and nature conservation values would be maintained or enhanced, particularly where the subdivision or development constitutes a change in the intensity of the land use or the retirement of productive farm land.
- 6.3.38 Ensure that subdivision and development adjacent to Outstanding Natural Features does not have more than minor adverse effects on the landscape quality, character and visual amenity of the relevant Outstanding Natural Feature(s).
- 6.3.39 Encourage any landscaping to be ecologically viable and consistent with the established character of the area.
- 6.3.40 Require the proposals for subdivision or development for rural living take into account existing and consented subdivisional development in assessing the potential for adverse cumulative effects.
- 6.3.41 Have particular regard to the potential adverse effects on landscape character and visual amenity values where further subdivision and development would constitute sprawl along roads.

-

The cross references to Chapter 3 provisions recommended by Mr Barr are omitted for convenience.

- 6.3.42 Ensure incremental changes from subdivision and development do not degrade landscape quality or character, or important views as a result of activities associated with mitigation of the visual effects of proposed developments such as screen planting, mounding and earthworks.
- 6.3.43 Locate, design, operate and maintain regionally significant infrastructure so as to seek to avoid significant adverse effects on the character of the landscape, while acknowledging that location constraints and/or the nature of the infrastructure may mean that this is not possible in all cases.
- 6.3.44 In cases where it is demonstrated that regionally significant infrastructure cannot avoid significant adverse effects on the character of the landscape, such adverse effects shall be minimised.
- 6.3.45 Avoid adverse effects on visual amenity from subdivision, use and development that:
 - a. Is highly visible from public places and other places which are frequented by members of the public generally (except any trail as defined in this Plan); or
 - b. forms the foreground for an Outstanding Natural Landscape or Outstanding Natural Feature when viewed from public roads.
- 6.3.46 Avoid planting and screening, particularly along roads and boundaries that would degrade openness where openness is an important part of its landscape quality or character.
- 6.3.37 Encourage development to utilise shared accesses and infrastructure and to locate within parts of the site where it will minimise disruption to natural land forms and to rural character".
- 189. As Mr Barr made clear, the origins of these 14 suggested new policies lay firmly in the Decisions Version of Chapter 6. Most of the suggested policies are identical to existing policies in that chapter and apply to Rural Character Landscape land. Where policies have been amended, this was only to delete inapplicable elements.
- 190. The rationale for reproducing all of these policies arises from the fact that Policy 6.3.1 states that the classification of Rural Character Landscape land occurs in "Rural Zoned" landscapes in the District. While the amendments to Chapter 6 forming part of the Proposed District Plan (Stage 2) deleted other provisions in the notified Chapter 6 reinforcing that the landscape classifications shown on the planning maps applied only in the Rural Zone, the Hearing Panel observed in Section 8.4 of its Stream 1B Report that Policy 6.3.1 (notified Policy 6.3.1.2) was not the subject of variation and has that end result in any event.
- 191. The effect of the Proposed District Plan (Stage 2) is to rezone almost all of the non-outstanding parts of the Wakatipu Basin as Rural Amenity. Accordingly, to the extent that the provisions of Chapters 3 and 6 provide guidance as to the management of activities occurring on Rural Character Landscape land, those provisions largely do not apply in the Wakatipu Basin.
- 192. It was that position that Mr Barr sought to address with his recommended additional policies. Mr Barr made it clear that his preference would have been to amend Chapter 6 to provide that the policies relevant to the Rural Character Landscape areas also applied within the Wakatipu

- Basin, but given the inability to do so in this process, he suggested a new section effectively mirroring those existing policies.
- 193. In the case presented to us for the Council, two lines of argument were advanced to support our ability to accept Mr Barr's recommendations. The first, from Mr Barr, referenced the submissions on the point that we have summarised above and suggested that if not expressly sought, the relief recommended by Mr Barr addressed the substance of the submissions.
- 194. The second line of argument was that the policies that Mr Barr recommended already applied to the Wakatipu Basin at notification of the Proposed District Plan (Stage 2), by virtue of the variations to Chapter 6 contained therein, but that the Hearing Panel's Stage 1 decisions altered that position. Accordingly, it was suggested that Mr Barr's recommendations merely take the Proposed District Plan back to the position it was in at the time the variation of Parts 6.2 and 6.4 were notified.
- 195. We do not accept the second point. The reasoning of the Hearing Panel considering submissions on the strategic chapters (Stream 1B) was that the limitation on the application of the (renamed) Rural Character Landscape to Rural Zoned land was contained in notified Policy 6.3.1.2. That policy was not the subject of variation as part of the Proposed District Plan (Stage 2) and no submissions sought that it be amended to have the result apparently sought by Council. It remained in Chapter 6, renumbered as Policy 6.3.1. From an answer Mr Barr gave to our questions, we rather understood that the Council deliberately chose not to amend Policy 6.3.1.2 by way of variation because of the difficulty that would have placed the Stream 1B Hearing Panel in seeking to arrive at recommendations in relation to the balance of Chapter 6. Be that as it may, the renumbered Policy 6.3.1 states when the landscape categories apply in terms that, as above, mean that the policies governing Rural Character Landscape land largely do not apply in the Wakatipu Basin. In our view, moving from that position is a substantive change that could only be achieved by way of a submission clearly seeking that relief.
- 196. Having said that, we agree with Mr Barr's view, and the submissions from a number of parties, that the end result is a disconnect between the higher-level provisions in the Strategic Chapters and the general approach taken in Chapter 24.
- 197. We disagree with the submissions (and the evidence of Mr Chris Ferguson) that that disconnect extends to Chapter 3. Policies 3.3.22-3.3.24 inclusive are framed in a way that is not specific to Rural Character Landscape land and provides policy direction that in our view, Chapter 24 sits neatly within. The disconnect arises rather with Chapter 6.
- 198. We find that Mr Barr's suggested Policy 6.3.XA would resolve the problem and fits fairly within the submissions seeking integration of the Chapter 24 Zones with Chapters 3 and 6 noted above. It sets Chapter 24 up as providing a standalone set of provisions, in much the same way as the Gibbston Character Zone.
- 199. We note that Mr Ferguson also supported that recommendation as providing necessary integration into Chapter 6. The position is not nearly so clear, however, as regards the other policies recommended by Mr Barr.

- 200. The suggested policies cover a range of issues. However, because they mirror the policies applying to Rural Character Landscape land, they clearly do not respond to Submissions 2377, 2378 and 2703, that sought to emphasise the differences between the Wakatipu Basin and land classified as Rural Character Landscape. Likewise, it difficult to reconcile the recommended relief with the relief sought by the group of submitters including Submission 2449 quoted above, for the same reason.
- 201. Nor do we think it would be appropriate to rely on the submissions such as 2291 seeking higher level policy guideline and/or integration. The suggested policies are not "higher-level", because they are not framed at a higher level of abstraction than the objectives and policies in Chapter 24. Rather, they provide more detailed policy guidance on a range of points, some of which overlap with objectives and policies in Chapter 24, and some covering discrete issues. Nor are they obviously required to integrate Chapters 6 and 24 in the way that is suggested by Policy 6.3.XA.
- 202. There is a second problem relying on these policies as a jurisdictional basis for extensive changes to Chapter 6. The relief sought is expressed very generally. While we do not accept the legal argument put to us by Trojan Helmet Limited that no amendments to Chapter 6 could be made based on submissions on the Proposed District Plan (Stage 2), we do agree that if amendments are to be made, they need to be made on the basis of submissions that are more specific as to the relief sought than such general relief. We do not think that an interested party reading a submission seeking higher level policy direction would contemplate that that might provide a basis for some 14 quite specific new policies overlaying Chapter 24. In summary, while we agree that Mr Barr's recommendation has merit, we do not consider that we have the scope to accept it.
- 203. Turning to the balance of the specific relief sought by submitters that is summarised above, we do not think that a policy inserted into Chapter 3 indicating that the Wakatipu Basin has landscape qualities distinct from Rural Character Landscape land adds much to Mr Barr's suggested Policy 6.3.XA. It would also introduce an inconsistency because other areas with 'special' provisions like Gibbston Valley are not the subject of policies in Chapter 3.
- 204. Of the three other policies suggested by Submissions 2307, 2377 and 2378, we do not consider that they are necessary having regard to the policy we have recommended already providing that the Rural Amenity Zone has a standalone regulatory regime. We consider also that the third policy referring to opportunities for low density housing is expressed too generally. To be within jurisdiction, it needs to be specific to the Wakatipu Basin. If it were made more specific, we do not think a policy stating that opportunities for Low Density Housing are enabled adds anything to notified Objective 24.2.5.
- 205. Looking at the more general relief sought by Submissions 2376, 2377 and 2378, specific reference to one new Commercial Precinct is the opposite of higher-level policy guidance. If recognition of such a new Commercial Precinct has merit (which we discuss further later in this Report) it can be done through specific policies in Chapter 24.
- 206. Turning then to the relief sought by the group of submissions including Submission 2449 quoted above, the suggested amendments to Chapter 3 supported by Mr Farrell are outside the scope of the hearing for the reasons discussed above. The same point could be made about the suggested amendment to notified Policy 6.3.1.3, but in any event, the submission

has been overtaken by the Stage 1 decisions on Chapter 6. The relevant policy (renumbered 6.3.12) does not refer to the Wakatipu Basin.

- 207. The suggested amendment to notified Policy 6.3.1.6 is expressed too generally to be within scope. We do not think it would add anything to Chapter 24 if made specific to the Wakatipu Basin.
- 208. Turning to the amendments to Chapter 6 forming part of the Proposed District Plan (Stage 2), three provisions were the subject of amendment.
- 209. The first amendment was to delete a paragraph formerly part of Part 6.2. When the Proposed District Plan (Stage 1) was notified, that paragraph read:

"Landscapes have been characterised into three classifications within the Rural Zone. These are Outstanding Natural Landscapes (ONL) and Outstanding Natural Features (ONF), where their use, development and protection are a matter of national importance under Section 6 of the RMA. The Rural Landscapes Classification (RLC) makes up the remaining Rural Zoned land and has varying types of landscape character and amenity values. Specific policy and assessment matters are provided to manage the potential effects of subdivision of development in these locations."

210. The second amendment was to delete the first sentence of a rule (Notified Rule 6.4.1.2) which read:

"The landscape categories apply only to the Rural Zone. The Landscape Character and Strategic Direction Chapter's objectives and policies are relevant and applicable in all zones where landscape values are at issue."

- 211. The third suggested amendment was to Notified Rule 6.4.1.3.
- 212. As notified, that rule read:

"The landscape categories do not apply to the following within the Rural Zones:

- a. Ski Area Activities within the Ski Area Sub Zones.
- b. The area of the Frankton Arm located to the east of the Outstanding Natural Landscape line as shown on the District Plan maps.
- c. The Gibbston Character Zone;
- d. The Rural Lifestyle Zone;
- e. The Rural Residential Zone."
- 213. The amendments to this Rule were to substitute "assessment matters" for "categories" in the first line, deletion of the "s" at the end of the first line so the rule refers to "Rural Zone", and deletion of c, d, and e.
- 214. These changes were the subject of a large number of submissions.
- 215. Addressing first the deletion of the paragraph quoted above from Part 6.2, Crown Investments et al sought that the paragraph be retained. Morven Ferry et al sought that it be retained but with reference inserted to make it clear that the Rural Residential, Rural Lifestyle, Rural

Amenity Zones, together with the Precinct, are excluded from the Rural Landscape Classification. We also note submission 805 that Transpower lodged as part of the Proposed District Plan (Stage 1), seeking that this particular paragraph include recognition of the national grid.

- 216. The submissions on the Proposed District Plan (Stage 1) are relevant by virtue of clause 16B(1) of the Act.
- 217. Crown Investments et al sought also that Rule 6.4.1.2 be returned to the position as notified save that reference be added to objectives and policies related to the landscape classifications applying only in the Rural Zone. We also note a number of submissions filed as part of the Proposed District Plan (Stage 1) process seeking clarification that the landscape classification objectives and policies do not apply to the Rural Lifestyle, Rural Residential and Millbrook Resort Zones²⁵⁶. The submission of Arcadian Triangle²⁵⁷ is also worthy of note; that submission suggested that reference to Chapter 3 (i.e. the Strategic Direction Chapter) might be deleted because its application across the district was, in the view of the submitter, obvious.
- 218. A number of submissions also sought that Rules 6.4.1.2 and 6.4.1.3 be combined. Specifically, the Morven Ferry et al submissions sought that a combined rule be restated to focus on the landscape categories, providing that those categories do not apply in the five listed zones, together with the Precinct.
- 219. Many of the Donaldson et al submissions sought that Rule 6.4.1.3 be amended to similar effect, but the way that the relief in the submission is formulated leaves it unclear as to whether it is suggested that it should relate to the landscape categories or to assessment matters, or both.
- 220. Crown Investments et al sought that Rule 6.4.1.3 focus on the landscape classifications together with the objectives, policies and assessment matters relevant to those classifications, specify the Gibbston Character Zone as a Rural Zone for this purpose and state, for the avoidance of doubt, that the Rural Zone does not include the Rural Amenity Zone, the Precinct, the Rural Lifestyle Zone or the Rural Residential Zone.
- 221. The submission of BSTGT Limited²⁵⁸ appears to have sought²⁵⁹ that Rule 6.4.1.3 include reference to the Rural Amenity Zone in the list of zones to which the Rule does not apply. The submission of Slopehill Properties Limited²⁶⁰ was to similar effect. Stage 1 submissions specifically related to Rule 6.4.1.3 included those of Contact Energy Limited²⁶¹ and Queenstown Trails Trust²⁶² seeking that the Hydro Generation Zone and any trail (respectively) be added to the list of specific exclusions.

²⁵⁶ See Submissions 669, 694, 696 and 712

Submission 836

Submission 2487: Supported by FS2782

The actual relief refers to Rule 6.4.5.1, which does not exist, either in the notified or the Decisions Version of Chapter 6

Submission 2484

²⁶¹ Submission 580

Submission 671

- 222. Mount Cardrona Station Limited²⁶³ and Arcadian Triangle Limited²⁶⁴ also sought that the exclusion in Rule 6.4.1.3(a) not be limited to Ski Area Activities.
- 223. In his Section 42A Report²⁶⁵, Mr Barr explained the rationale of the Chapter 6 variations as relating in part to the fact that the Proposed Open Space and Recreation Zone forming part of the Proposed District Plan (Stage 2) had been identified both on land classified as ONLs and ONFs in terms of Section 6 and on land classified as visual amenity in terms of Section 7, and in part because reference to rural assessment criteria not applying to the Gibbston Character Zone, the Rural Lifestyle Zone and the Rural Residential Zone was unnecessary; the assessment matters are contained in Chapter 21, which relates only to the Rural Zone. By contrast, Mr Barr advised that the varied provisions sought to make it clear that the landscape assessment criteria would apply to activities not classified as Ski Area Activities if undertaken within the Ski Area Sub-Zones (i.e. the opposite of the position sought by submissions 407 and 836).
- 224. Mr Barr, however, noted that the initial intention underlying the variations in this latter regard had been overtaken by the Stage 1 decisions which²⁶⁶ provide that the landscape categories, and the policies of Chapter 6 related to those categories, do not apply within the Ski Area Sub-Zones.
- 225. Having reviewed other aspects of the Decisions Version of Chapter 6, Mr Barr concluded²⁶⁷ that the variation text has been entirely overtaken. In his view, given that all of the relevant policies in the Decisions Version are the subject of appeal, there was no merit in discussing the text as varied further. Accordingly, the Chapter 6 text Mr Barr recommended was that as notified, together with the suggested additional policies discussed above.
- 226. Our reading of Decisions Version Policies 6.3.1-6.3.3 is that:
 - a. The landscape categories (and consequently the policies related to those categories) apply only in the Rural Zone;
 - b. Within the Rural Zone, the Ski Area Sub-Zone and the area of Frankton Arm identified in Policy 6.3.2 are not the subject of landscape classification and the policies of Chapter 6 do not apply to them, insofar as they relate to those categories;
 - c. The Gibbston Character Zone, the Rural Residential Zone, the Rural Lifestyle Zone and the various Special Zones are not subject to the landscape categories or to the policies of Chapter 6 related to those categories unless otherwise stated.
- 227. To those provisions should be added our recommended additional policy stating that the Rural Amenity Zone (including the Precinct) are in the same category as the zones listed in (c) above.
- 228. It follows, in our view, that the text proposed to be deleted in Part 6.2 is unnecessary. Were it to be retained, then consistently with the new policy we have recommended as above, then reference would need to be added to the Rural Amenity Zone. But we think the position is perfectly clear, as it is.

Submission 407

Submission 836

At Section 37

²⁶⁶ In Policy 6.3.2

²⁶⁷ At 37.20

- 229. The only reason one would retain that text would be if it were felt necessary to make the addition requested by Transpower, so that the text refers to the National Grid. However, we do not believe that that is necessary either. The context of Part 6.2 is one of a general introduction. If any provisions specifically related to the National Grid are required, they need to be addressed in the substantive provisions of the Chapter.
- 230. Mr Barr inferred from the Hearing Panel's report on Chapter 6 that that Hearing Panel would have deleted Rules 6.4.1.2 and 6.4.1.3 if they had not been the subject of variation. We think that is a fair inference.
- 231. We likewise consider that given the Decisions Version policies as they stand, together with the additional policy we propose, Rules 6.4.1.2 and 6.4.1.3 are unnecessary. The only additional element they provide is the statement that Chapter 3's objectives and policies are relevant and applicable in all zones. We agree with the Stage 1 submission of Arcadian Triangle that that is obvious on the face of the Plan and does not need to be stated. If it were to be stated, then we think that the existing text would need to be revised because Chapter 3 contains many provisions that are not related to landscape values.
- 232. In summary, we recommend to the Stream 15 Hearing Panel that:
 - a. The text of Part 6.2 the subject of variation be deleted as proposed;
 - b. Rules 6.4.1.2 and 6.4.1.3 (renumbered 6.4.1 and 6.4.2 in the Decisions Version) might be deleted.
- 233. Obviously, with the vast bulk of Chapter 6, including Policies 6.3.1-6.3.3 inclusive, the subject of appeal, the position we have described and on which we have based our recommendation might change. However, in our view, it is preferable to take that position as the starting point, and make the provisions affected by Stage 2 consistent with it, in order that the Environment Court might have a complete package of provisions to review and amend, as appropriate.
- 234. Summarising our conclusion on the matters that are within our jurisdiction under this heading, we recommend the addition of a new policy to follow 6.3.3, numbered 6.3.3A, and worded as follows:
 - "Provide a separate regulatory regime for the Wakatipu Basin Rural Amenity Zone, within which the Outstanding Natural Feature, Outstanding Natural Landscape and Rural Character Landscape categories and the policies of this chapter related to those categories do not apply." (3.2.1.1, 3.2.1.8, 3.2.5.2, 3.3.20-24, 3.3.32)
- 235. We believe that this additional policy is the most appropriate way to integrate Chapter 24 into the balance of the Proposed District Plan and thereby to achieve the objectives of the Proposed District Plan.

2.6 Scope Issues

236. One side effect of the staged Proposed District Plan process is that we had a number of submissions before us deferred from the Stage 1 process related to the location of ONL or ONF boundaries variously at Arthurs Point, Slope Hill, Crown Terrace and Morven Hill and which, if accepted, would leave areas of Rural Zoned land the subject of a Rural Character Landscape notation in the Proposed District Plan. This in turn raises the legal issue as to whether we have

25 Earthworks

25.1 Purpose

Earthworks are often a necessary component of the use and development of rural and urban land, and are often an integral part of the development, operation, maintenance and upgrading of infrastructure. Within urban areas, some modification of the landscape is inevitable in order to provide for development, including creating functional, safe and stable building sites, as well as roads and access ways with appropriate gradients. Within rural areas, some smaller scale earthworks are required to ensure the ongoing viability of rural land uses.

Within both rural and urban locations earthworks have the potential for adverse effects on landscape and visual amenity values and require management to ensure the District's Outstanding Natural Features, Landscapes, amenity values, cultural values, waterbodies and their margins are protected from inappropriate development.

Earthworks associated with construction, subdivision, land use and development can cause erosion of land and sedimentation of stormwater. Unless appropriately managed this could affect stormwater networks, or result in sediment entering wetlands, rivers and lakes. Earthworks can also create temporary nuisance effects from dust, noise and vibration that require management. The focus of Chapter 25 is therefore on ensuring the adverse effects of earthworks are appropriately managed and minimised. It does not seek to discourage or avoid earthworks in the District.

The volume, cut and fill limits in the Earthworks Chapter do not apply to earthworks associated subdivisions. All other rules in the Earthworks Chapter apply to subdivisions to manage potential adverse effects from for instance, earthworks near water bodies or cut and fill adjacent to neighbouring properties. Applications for subdivisions involving earthworks shall also be considered against the matters of discretion and assessment matters in this chapter.

Earthworks in this plan encompass the defined activities of earthworks but exclude cultivation, mineral prospecting, exploration and mining activity.

25.2 Objectives and Policies

25.2.1 Objective – Earthworks are undertaken in a manner that minimises adverse effects on the environment, protects people and communities, and maintains landscape and visual amenity values.

Policies

- 25.2.1.1 Ensure earthworks minimise erosion, land instability, and sediment generation and offsite discharge during construction activities associated with subdivision and development.
- 25.2.1.2 Manage the adverse effects of earthworks to avoid inappropriate adverse effects and minimise other adverse effects, in a way that:

- a. Protects the values of Outstanding Natural Features and Landscapes;
- b. Maintains the amenity values of Rural Character Landscapes
- c. Protects the values of Significant Natural Areas and the margins of lakes, rivers and wetlands;
- d. Minimises the exposure of aquifers, in particular the Wakatipu Basin, Hāwea Basin, Wanaka Basin and Cardrona alluvial ribbon aquifers;
 - Note: These aquifers are identified in the Otago Regional Plan: Water for Otago 2004.
- e. Protects Māori cultural values, including wāhi tapu and wāhi tūpuna and other sites of significance to Māori;
- f. Protects the values of heritage sites, precincts and landscape overlays from inappropriate subdivision, use and development; and
- g. Maintains public access to and along lakes and rivers.
- 25.2.1.3 Avoid, where practicable, or remedy or mitigate adverse visual effects of earthworks on visually prominent slopes, natural landforms and ridgelines.
- 25.2.1.4 Manage the scale and extent of earthworks to maintain the amenity values and quality of rural and urban areas.
- 25.2.1.5 Design earthworks to recognise the constraints and opportunities of the site and environment.
- 25.2.1.6 Ensure that earthworks are designed and undertaken in a manner that does not adversely affect infrastructure, buildings and the stability of adjoining sites.
- 25.2.1.7 Encourage limiting the area and volume of earthworks being undertaken on a site at any one time to minimise adverse effects on water bodies and nuisance effects of adverse construction noise, vibration, odour, dust and traffic effects.
- 25.2.1.8 Undertake processes to avoid adverse effects on cultural heritage, including wāhi tapu, wāhi tūpuna and other taonga, and archaeological sites, or where these cannot be avoided, effects are remedied or mitigated.
- 25.2.1.9 Manage the potential adverse effects arising from exposing or disturbing accidentally discovered material by following the Accidental Discovery Protocol in Schedule 25.10.
- 25.2.1.10 Ensure that earthworks that generate traffic movements maintain the safety of roads and accesses, and do not degrade the amenity and quality of surrounding land.
- 25.2.1.11 Ensure that earthworks minimise natural hazard risk to people, communities and property, in particular earthworks undertaken to facilitate land development or natural hazard mitigation.

25.2.2 Objective – The social, cultural and economic wellbeing of people and communities benefits from earthworks

Policies

- 25.2.2.1 Enable earthworks that are necessary to provide for people and communities wellbeing, having particular regard to the importance of:
 - a. Nationally and Regionally Significant Infrastructure;
 - tourism infrastructure and activities, including the continued operation, and provision for future sensitive development of recreation and tourism activities within the Ski Area Sub Zones and the vehicle testing facility within the Waiorau Ski Area Sub Zone;
 - c. minimising the risk of natural hazards;
 - d. enhancing the operational efficiency of farming including maintenance and improvement of track access and fencing; and
 - e. the use and enjoyment of land for recreation, including public walkways and trails.

25.3 Other Provisions and Rules

25.3.1 District Wide

Attention is drawn to the following District Wide chapters.

1 Introduction	2 Definitions	3 Strategic Direction
4 Urban Development	5 Tangata Whenua	6 Landscapes
26 Historic Heritage	27 Subdivision	28 Natural Hazards
29 Transport	30 Energy and Utilities	31 Signs
32 Protected Trees	33 Indigenous Vegetation and Biodiversity	34 Wilding Exotic Trees
35 Temporary Activities and Relocated Buildings	36 Noise	37 Designations
Planning Maps		

- 25.3.1.1 Refer to Chapter 33 Indigenous Vegetation and Biodiversity for earthworks within Significant Natural Areas. The provisions of this chapter apply in addition to the provisions in Chapter 33 Indigenous Vegetation and Biodiversity.
- 25.3.1.2 Earthworks are also managed as part of development activities and modifications to Historic Heritage items and settings identified on the Planning Maps and in Chapter 26 Historic Heritage. The provisions of this chapter apply in addition to the provisions in Chapter 26 Historic Heritage.

25.3.1.3 The rules relating to construction noise and vibration are managed in Chapter 36: Noise. Consideration of construction noise and vibration associated with earthworks are included as matters of discretion in Part 25.7 and assessment matters in Part 25.8 as a component of the management of the potential adverse effects of earthworks.

25.3.2 Interpreting and Applying the Rules

- 25.3.2.1 A permitted activity must comply with all the rules listed in the Activity and Standards tables, and any relevant district wide rules, otherwise a resource consent will be required.
- 25.3.2.2 Where an activity does not comply with a Standard listed in the Standards table, the activity status identified by the Non-Compliance Status column shall apply. Where an activity breaches more than one Standard, the most restrictive status shall apply to the Activity.
- 25.3.2.3 For restricted discretionary activities, the Council shall restrict the exercise of its discretion to the matters listed in 25.7 Matters of Discretion.
- 25.3.2.4 The rules for any zone include any subzone or overlay applicable to that zone, except where otherwise specified.
- 25.3.2.5 Earthworks associated with subdivisions under Chapter 27 are exempt from the following Rules:
 - a. Table 25.2 Maximum Volume;
 - b. Rule 25.5.15 Cut Standard; and
 - c. Rule 25.5.16 Fill Standard.

All other rules in the Earthworks Chapter apply to earthworks associated with a subdivision. Applications for earthworks that are associated with subdivision shall be considered against the matters of discretion for earthworks in Part 25.7 and assessment matters in Part 25.8.

Applications for subdivision involving any earthworks shall be considered against the matters of discretion for earthworks in Part 25.7 and assessment matters in Part 25.8.

- 25.3.2.6 Earthworks within the Ski Area Sub Zones and vehicle testing facilities within the Waoirau Ski Area Sub Zone are exempt from the earthworks rules, with the exception of the following rules that apply:
 - a. Rules 25.5.12 and 25.5.13 that control erosion and sediment and dust;
 - b. Rule 25.5.19 setbacks from waterbodies; and
 - c. Rule 25.5.20 exposing groundwater.

- 25.3.2.7 Earthworks within the Rural Zone, Gibbston Character Zone and Rural Lifestyle Zone to facilitate the construction of a building and landscaping authorised by resource consent within an approved building platform are exempt from the following rules:
 - a. Table 25.2 Maximum Volume;
 - b. Rule 25.5.15 Cut Standard; and
 - c. Rule 25.5.16 Fill Standard.
- 25.3.2.8 The provisions in this chapter to do not apply to the following activities in Chapter 30 Energy and Utilities:
 - a. Earthworks, buildings, structures and National Grid sensitive activities undertaken within the National Grid Yard;
 - b. Earthworks for the placement of underground electricity cables or lines.
 - c. Earthworks for the construction, alteration, or addition to underground lines.
- 25.3.2.9 Earthworks shall be calculated as follows:
 - a. The maximum volume and area of earthworks shall be calculated per site, within any consecutive 12 month period
 - b. Volume shall mean the sum of all earth that is moved within a site and includes the total of any combined cut and fill. Refer to Interpretive Diagrams 25.1 to 25.3 located within Schedule 25.9
- 25.3.2.10 Earthworks for the following shall be exempt from the rules in Tables 25.1 to 25.3:
 - a. Erosion and sediment control except where subject to Rule 25.5.19 setback from waterbodies.
 - b. The digging of holes for offal pits
 - c. Fence posts.
 - d. Drilling bores.
 - e. Mining Activity, Mineral Exploration or Mineral Prospecting.
 - f. Planting riparian vegetation.
 - g. Internments within legally established burial grounds.
 - h. Maintenance of existing vehicle and recreational accesses and tracks, excluding their expansion.
 - i. Deposition of spoil from drain clearance work within the site the drain crosses.

- j. Test pits or boreholes necessary as part of a geotechnical assessment or contaminated land assessment where the ground is reinstated to existing levels within 48 hours.
- k. Firebreaks not exceeding 10 metres width.
- I. Cultivation and cropping.
- m. Fencing in the Rural Zone, Wakatipu Basin Rural Amenity Zone (excluding the Precinct), Rural Lifestyle Zone and Gibbston Character Zone where any cut or fill does not exceed 1 metre in height or any earthworks does not exceed 1 metre in width.
- n. Earthworks where the following National Environmental Standards have regulations that prevail over the District Plan:
 - (i) Resource Management (National Environmental Standards for Electricity Transmission Activities) Regulations 2009.
 - (ii) Resource Management (National Environmental Standard for Assessing and Managing Contaminants in Soil to Protect Human Health) Regulations 2011.
 - (iii) Resource Management (National Environmental Standards for Telecommunication Facilities) Regulations 2016.
 - (iv) Resource Management (National Environmental Standards for Plantation Forestry) Regulations 2016.

25.3.2.11 The following abbreviations are used within this Chapter.

Р	Permitted	С	Controlled
RD	Restricted Discretionary	D	Discretionary
NC	Non Complying	PR	Prohibited

25.3.3 Advice Notes - Regional Council Provisions

- 25.3.3.1 Some earthworks activities including those that:
 - a. involve the diversion of water; including any earthworks structures used for flood hazard mitigation; or
 - b. discharge of stormwater with sediment; or
 - c. modification to water bodies including wetlands; or
 - d. result in the exposure of groundwater aquifers:
 are subject to the Otago Regional Council Regional Plan: Water for Otago 2004.
- 25.3.3.2 Cleanfill and Landfill activities are also subject to the Otago Regional Council Regional Plan: Waste for Otago 1997.

25.3.4 Advice Notes - General

25.3.4.1 Those who wish to undertake earthworks in the vicinity of Queenstown Airport or Wanaka Airport are referred to Figures 1 to 4 of the Planning Maps which identify the Airport Approach and Protection Measures, and Airport Protection Inner Horizontal and

Conical Surfaces for Queenstown Airport and Wanaka Airport. Land use restrictions within these areas are further described in Chapter 37: Designations, Parts D.3 and E.2. Persons who wish to undertake earthworks are advised to consult with the relevant requiring authority and the Civil Aviation Authority.

- 25.3.4.2 Part I of the Heritage New Zealand Pouhere Taonga Act 2014 states that no work may be undertaken on an archaeological site (whether recorded or unrecorded) until an archaeological authority to destroy, damage or modify a site has been granted by Heritage New Zealand Pouhere Taonga in accordance with that Act. Note: A recorded site is an archaeological site recorded via the New Zealand Archaeological Association's Site Recording Scheme and information is available at www.archsite.org.nz.
- 25.3.4.3 Attention is drawn to the following iwi management plans that should be taken into account of and given regard to when assessing resource consent applications:
 - a. Te Tangi a Tauira: The Cry of the People, the Ngāi Tahu ki Murihiku Iwi Management Plan for Natural Resources 2008.
 - b. Kāi Tahu ki Otago Natural Resource Management Plans 1995 and 2005.
- 25.3.4.4 Resource consent may be required for earthworks under the following National Environmental Standards:
 - a. Resource Management (National Environmental Standard for Assessing and Managing Contaminants in Soil to Protect Human Health) Regulations 2011. In particular for earthworks associated with the removal or replacement of fuel storage tanks, earthworks associated with sampling or disturbance of land identified in the Listed Land Use Register held by the Otago Regional Council. In these instances, the NES applies instead of the District Plan provisions.
 - b. The Resource Management (National Environmental Standards for Telecommunication Facilities) Regulations 2016. In particular for earthworks associated with antennas and cabinets. Refer to Chapter 30 Energy and Utilities for clarification as to whether the NES applies instead of the District Plan provisions.
 - c. The Resource Management (National Environmental Standards for Electricity Transmission Activities) Regulations 2009. Refer to Chapter 30 Energy and Utilities for clarification as to whether the NES applies instead of the District Plan provisions.
 - d. The Resource Management (National Environmental Standards for Plantation Forestry) Regulations 2017.

25.4 Rules – Activities

	Table 25.1 - Earthworks Activities	Activity Status
25.4.1	Earthworks that comply with all of the standards in Tables 25.2 and 25.3, except where listed in Table 25.1 as a restricted discretionary or discretionary activity.	P

	Table 25.1 - Earthworks Activities		Activity Status
25.4.2	Earthworks that do not comply with the standards for the maximum total volume of earthworks in Table 25.2.		RD
25.4.3	Earthworks f	Earthworks for the construction or operation of a Cleanfill Facility.	
25.4.4	Earthworks for the construction or operation of a Landfill.		D
25.4.5	Earthworks 25.4.5.1 25.4.5.2 25.4.5.3	that modify, damage or destroy a wāhi tapu, wāhi tūpuna or other site of significance to Māori whether identified on the Planning Maps or not; or that modify, damage or destroy a listed heritage feature, in Chapter 26.8 Historic Heritage; or within the setting or extent of place of a listed heritage feature in Chapter 26.8 – Historic Heritage.	D
25.4.6		within a Statutory Acknowledgment Area, Tōpuni or dentified on Planning Map 40.	D

25.5 Rules – Standards

	Table 25.2 - Maximum Volume	Maximum Total Volume
25.5.1	Arrowtown Residential Historic Management Zone	100m³
	Arrowtown Town Centre Zone Open Space and Recreation Zones	
25.5.2	Heritage Landscape Overlay Area Heritage Precinct	10m³
	Outstanding Natural Feature	
25.5.3	Low Density Residential Zone	300m ³
	Medium Density Residential Zone	
	High Density Residential Zone Waterfall Park Zone	

		Total
		Volume
25.5.4 l	Large Lot Residential Zone	400m³
F	Rural Residential Zone	
F	Rural Lifestyle Zone	
,	Wakatipu Basin Rural Amenity Zone and Precinct	
25.5.5	Queenstown Town Centre Zone	500m ³
\	Wanaka Town Centre Zone	
l	Local Shopping Centre Zone	
E	Business Mixed Use Zone	
<i> </i>	Airport Zone (Queenstown)	
ľ	Millbrook Resort Zone	
25.5.6 F	Rural Zone	1000m³
	Gibbston Character Zone	
A	Airport Zone (Wanaka)	
25.5.7	25.5.7.1 Roads	a. No limit
	25.5.7.2 Roads located within an Outstanding Natural Feature identified on the Planning Maps	b. 10m³
J	Jacks Point Zone	
25.5.8 F	Residential Activity Areas	500m³
	Open Space Horticulture	
	Open Space Residential	
	Open Space Foreshore	
F	Farm Buildings and Craft Activity Area	
E	Boating Facilities Area	
25.5.9	Open Space Landscape	1000m³
	Open Space Amenity	

	Table 25.2 - Maximum Volume	Maximum Total Volume
	Homesite	
25.5.10	Open Space Golf	No maximum
	Education Lodge	
	Village	
	Village Homestead Bay	

	Table 25.3 - Standards	Non- Compliance
	Nuisance effects, erosion, sediment generation and run-off	
25.5.11	Earthworks over a contiguous area of land shall not exceed the	RD
	following area:	
	25.5.11.1 2,500m ² where the slope is 10° or greater.	
	25.5.11.2 10,000m ² where the slope is less than 10°.	
25.5.12	Erosion and sediment control measures must be implemented and maintained during earthworks to minimise the amount of sediment exiting the site, entering water bodies, and stormwater networks.	RD
	Note:	
	Compliance with this standard is generally deemed to be	
	compliance with Erosion and Sediment Control Guide for Land	
	Disturbing Activities in the Auckland region. Auckland Council Guideline Document GD2016/005.	
25.5.13	Dust from earthworks shall be managed through appropriate dust control measures so that dust it does not cause nuisance effects beyond the boundary of the site	RD
	Note:	
	Compliance with this standard is generally deemed to be compliance with section 9 of Erosion and Sediment Control Guide for Land Disturbing Activities in the Auckland region. Auckland Council Guideline Document GD2016/005.	

	Table 25.3 - Standards		Non- Compliance
25.5.14	Earthworks that	t discovers any of the following:	RD
	25.5.14.1	kōiwi tangata (human skeletal remains), wāhi taoka (resources of importance), wāhi tapu (places or features of special significance) or other Māori artefact material, or	
	25.5.14.2	any feature or archaeological material that predates 1900, or	
	25.5.14.3	evidence of contaminated land (such as discolouration, vapours, landfill material, significant odours),	
	Environmental S Contaminants in any resource co	ded for by the Resource Management (National Standard for Assessing and Managing a Soil to Protect Human Health) Regulations 2011, insent or other statutory authority, shall comply rds and procedures in Schedule 25.10 'Accidental col'.	
	Height of cut an	d fill and slope	
25.5.15	The maximum d	epth of any cut shall not exceed 2.4 metres.	RD
	25.5.15.1 Th	nis rule shall not apply to roads.	
25.5.16	The maximum h	eight of any fill shall not exceed 2 metres.	RD
		nis rule shall not apply to roads and to the ackfilling of excavations.	

	Table 25.3 - Standards	Non- Compliance
25.5.17	Earthworks for farm tracks and access ways in the following Zones and Activity Areas shall comply with standards 25.5.18.1 to 25.5.18.3:	RD
	Rural Zone	
	Wakatipu Basin Rural Amenity Zone	
	Gibbston Character Zone	
	Jacks Point Zone Activity Areas:	
	- Open Space Landscape	
	- Open Space Golf	
	Open Space AmenityHomesiteEducationLodge	
	No farm track or access way shall have an upslope cut or batter greater than 1 metre in height.	
	25.5.17.2 All cuts and batters shall not be greater than 65 degrees.	
	25.5.17.3 The maximum height of any fill shall not exceed 2 metres.	
	This standard shall not apply to roads.	
	Setbacks from boundaries	

	Table 25.3 - Standards	Non- Compliance
25.5.18	Earthworks greater than 0.3 metres in height or depth shall be set back from the site boundary the following minimum distances:	RD
	25.5.18.1 Earthworks not supported by retaining walls:	
	a. a distance at least equal to the maximum height of the fill, as measured from the toe of the fill, with a maximum batter slope angle of 1:3 (vertical: horizontal); or	
	 b. 300mm plus a batter slope angle of a maximum of 1:3 (vertical: horizontal), as measured from the crest of the cut. 	
	Refer to Interpretive Diagrams 25.4 and 25.5 located within Schedule 25.9.	
	25.5.18.2 Earthworks supported by retaining walls:	
	 a. Cut or fill supported by a retaining wall must be setback a distance at least equal to the height of the retaining wall; 	
	 b. Cut and fill equal to or less than 0.5m in height is exempt from this rule. Refer to Interpretive Diagrams 25.6 and 25.7 located within Schedule 25.9. 	
	Water bodies	
25.5.19	Earthworks within 10m of the bed of any water body, or any drain or water race that flows to a lake or river, shall not exceed 5m³ in total volume, within any consecutive 12-month period.	RD
	This rule shall not apply to:	
	25.5.19.1 any artificial water body (watercourse, lake, pond or wetland) that does not flow to a lake or river, including Lake Tewa within the Jacks Point Zone; or	
	25.5.19.2 Maintenance and repairing of existing hazard protection structures in and around a water body.	
25.5.20	Earthworks shall not be undertaken below the water table of any groundwater aquifer, or cause artificial drainage of any groundwater aquifer.	RD

	Table 25.3 - Standards	Non- Compliance
	Cleanfill	
25.5.21	No more than 300m³ of Cleanfill shall be transported by road to or from an area subject to Earthworks.	RD

25.6 Non-Notification of Applications

All applications for resource consent for the following matters shall not require the written consent of other persons and shall not be notified or limited-notified:

25.6.1 Rule 25.5.11 for restricted discretionary activities that exceed the area (m²) standard.

25.7 Matters of Discretion

- 25.7.1 For all restricted discretionary activities discretion shall be restricted to the following matters. These matters may also be applicable to any discretionary or non-complying activity.
 - 25.7.1.1 Soil erosion, generation and run-off of sediment.
 - 25.7.1.2 Landscape and visual amenity.
 - 25.7.1.3 Effects on infrastructure, adjacent sites and public roads.
 - 25.7.1.4 Land stability.
 - 25.7.1.5 Effects on water bodies, ecosystem services and biodiversity.
 - 25.7.1.6 Cultural, heritage and archaeological sites.
 - 25.7.1.7 Nuisance effects.
 - 25.7.1.8 Natural Hazards.
 - 25.7.1.9 Functional aspects and positive effects.

25.8 Assessment Matters

- 25.8.1 In considering whether or not to grant consent or impose conditions on a resource consent, regard shall be had, but not be limited by the following assessment matters which are listed in the order of the matters of discretion.
- 25.8.2 Soil erosion and generation of sediments
 - 25.8.2.1 The extent to which the proposal achieves effective erosion and sediment management.

- 25.8.2.2 Whether earthworks will be completed within a short period, reducing the risk of actual and potential adverse effects.
- 25.8.2.3 Whether the extent or impacts of adverse effects from the earthworks can be mitigated by managing the season or staging of when such works occur.
- 25.8.2.4 Whether the proposal is supported with erosion and sediment management design that corresponds to the scale, area, duration of the works and the sensitivity of receiving environment. In particular where resource consent is required for non-compliance with Rule 25.5.11, this design is prepared by a suitably qualified person.

25.8.3 Landscape and visual amenity

- 25.8.3.1 Whether the design of the earthworks is sympathetic to natural topography.
- 25.8.3.2 Whether any rehabilitation is proposed and to what extent rehabilitation, revegetation or future buildings would mitigate adverse effects, including any re-vegetation or landscaping.
- 25.8.3.3 The duration of earthworks and any timeframes proposed for remedial works and revegetation.
- 25.8.3.4 Within Outstanding Natural Features and Landscapes and the Rural Character Landscapes, whether and to what extent earthworks avoid, remedy or mitigate adverse effects or improve landscape quality and character, taking into account:
 - a. physical attributes including geological, topographical features, waterbodies and formative processes of the landscape;
 - b. visual attributes including legibility, existing land management patterns, vegetation patterns, ridgelines or visually prominent areas; and
 - cultural attributes including Tangata whenua values, historic and heritage associations.
- 25.8.3.5 The sensitivity of the landscape to absorb change, and whether the earthworks will change the character or quality of the landscape.
- 25.8.3.6 The potential for cumulative effects on the natural form of the landscape.
- 25.8.3.7 Whether the design or location of any new tracks or roads can be modified in order to decrease the effects on the stability, visual quality and amenity values of the landscape.
- 25.8.3.8 The extent earthworks will affect visual amenity values including public or private views and whether the earthworks will be remediated, and the final form of the area affected is consistent with natural topography and land use patterns.

25.8.4 Effects on infrastructure, adjacent sites and public roads

- 25.8.4.1 Whether the earthworks will affect stormwater and overland flows, and the extent to which this creates adverse effects off-site and increases stormwater flows onto other properties, including whether this will exceed existing stormwater design or stormwater management of those properties.
- 25.8.4.2 Whether the earthworks or final ground levels will adversely affect existing infrastructure, utility services and assets.
- 25.8.4.3 Where there will need to be off-site disposal of excess material or cleanfill, traffic generation effects limited to access, road network performance and safety, damage to the carriageway and amenity effects.
- 25.8.4.4 Whether the use of legal instruments are necessary, such as a bond to ensure works are completed, the earthworks area is rehabilitated, or for damage to roads.
- 25.8.4.5 Any other measures employed to reduce the impact on other sensitive receivers such as aircraft operating in the Airport Protection Inner and Conical Surfaces for Queenstown and Wanaka Airports.

25.8.5 Land stability

- 25.8.5.1 The extent to which any proposal demonstrates that fill associated with buildings, retaining, accesses and parking areas comply with the QLDC Land Development and Subdivision Code of Practice, where these matters have not already been addressed through a subdivision consent or building consent pursuant to Building Act 2004.
- 25.8.5.2 Where earthworks are proposed on a site gradient greater than 18.5 degrees (1 in 3), whether advice from a suitably qualified person has been provided to address the stability of the earthworks.
- 25.8.5.3 Whether cut, fill and retaining are designed and undertaken in accordance with the QLDC Land Development and Subdivision Code of Practice.
- 25.8.5.4 Whether the earthworks and any associated retaining structures are designed and located to avoid adverse effects on the stability and safety of surrounding land, buildings, and structures.

25.8.6 Effects on water bodies, ecosystem services and biodiversity

- 25.8.6.1 The effectiveness of sediment control techniques to ensure sediment run-off does not leave the development site or enter water bodies.
- 25.8.6.2 Whether and to what extent any groundwater is likely to be affected, and mitigation measures are proposed to address likely effects.
- 25.8.6.3 The effects of earthworks on the natural character, ecosystem services and biodiversity values of wetlands, lakes and rivers and their margins.

25.8.6.4 The effects on significant natural areas.

25.8.7 Cultural, heritage and archaeological values

- 25.8.7.1 The extent to which the activity modifies or damages wāhi tapu or wāhi taonga, whether tangata whenua have been notified and the outcomes of any consultation.
- 25.8.7.2 The extent to which the activity affects Ngāi Tahu's cultural, spiritual, historic and traditional association with a Statutory Acknowledgment Area having regard to the relevant provisions of the iwi management plans identified in Advice Note 25.3.4.3.
- 25.8.7.3 The extent to which a protocol for the accidental discovery of kōiwi, archaeology and artefacts of Māori origin or other archaeological items has been provided and the effectiveness of the protocol in managing the impact on Mana Whenua cultural heritage if a discovery is made. Using the Accidental Discovery Protocol in Schedule 25.10 as a guide.
- 25.8.7.4 Whether the proposal protects the relationship of Mana Whenua with their cultural heritage.
- 25.8.7.5 Whether the area subject to earthworks contains a recorded archaeological site, and if so the extent to which the proposal would affect any such site and whether any necessary archaeological authority has been obtained from Heritage New Zealand Pouhere Taonga.
- 25.8.7.6 The extent to which earthworks and vibration adversely affect heritage items.

25.8.8 Nuisance effects

- 25.8.8.1 The extent to which earthworks will generate adverse noise, vibration, odour, dust, lighting and traffic effects on the surrounding environment and the effectiveness of proposed mitigation measures, including whether a management plan has ben submitted as part of the application.
- 25.8.8.2 Duration and hours of operation, including whether the activity will generate noise and vibration effects, which detract from the amenity values of the surrounding area to an extent greater than anticipated to accommodate development otherwise provided for by the District Plan.

25.8.9 Natural Hazards

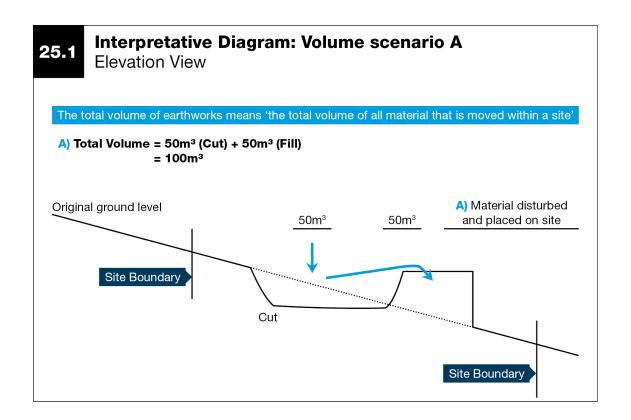
- 25.8.9.1 Whether the earthworks are necessary to avoid, remedy or mitigate the risk of any natural hazard.
- 25.8.9.2 Where the proposal is affected by, or potentially affected by, natural hazards as identified in the Council's natural hazards database, particular regard shall

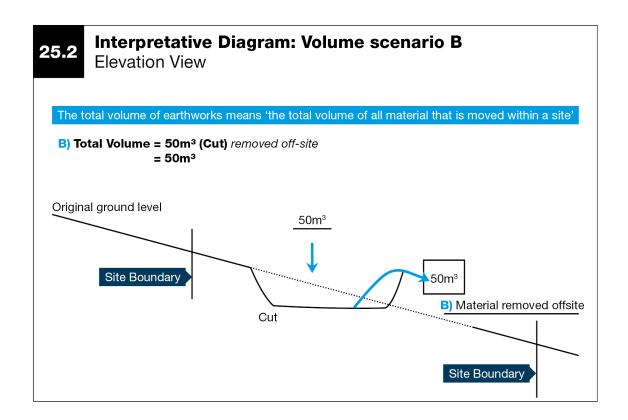
- be had to the Natural Hazards Chapter 28, in particular Policies 28.3.2.1, 28.3.2.2, 28.3.2.3.
- 25.8.9.3 Whether the earthworks and final ground levels will adversely affect an aquifer or an overland flow path or increase the potential risk of flooding within the site or surrounding sites.
- 25.8.9.4 The extent earthworks affect the risk of natural hazards and whether the risk is reduced or not increased.

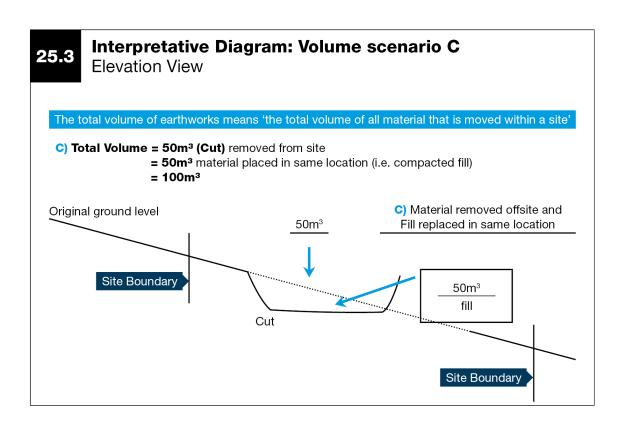
25.8.10 Functional aspects and positive effects

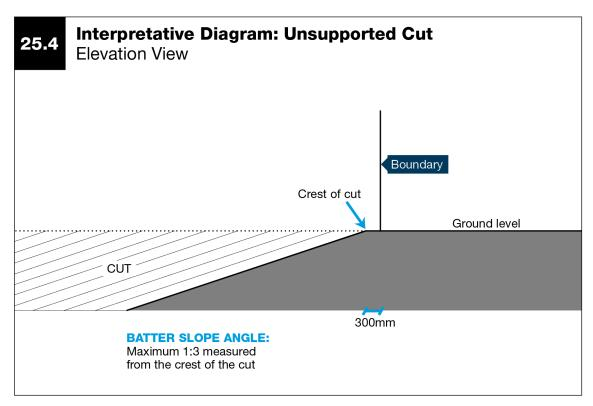
- 25.8.10.1 Whether the earthworks are necessary for the functional or operational requirements of infrastructure, including network utility installation, repair or maintenance.
- 25.8.10.2 The extent to which the earthworks are necessary to accommodate development otherwise provided for by the District Plan.
- 25.8.10.3 Whether the earthworks are associated with farming activities and will enhance operational efficiency including maintenance and improvement of track access, safety and fencing.
- 25.8.10.4 Whether the earthworks are for the purposes of a fire break and the extent of the fire break is necessary.
- 25.8.10.5 Whether the earthworks are for the purposes of public recreation trails that enhance recreational opportunities and access.
- 25.8.10.6 Whether the earthworks are necessary for the remediation of contaminated land and facilitate the efficient use of the land resource.

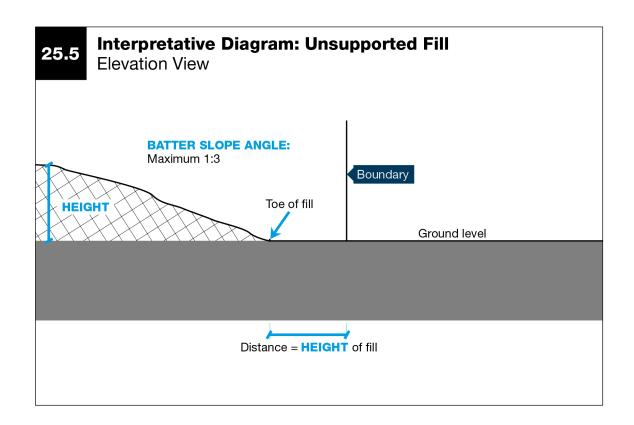
25.9 Schedule 25.9 Interpretive Diagrams

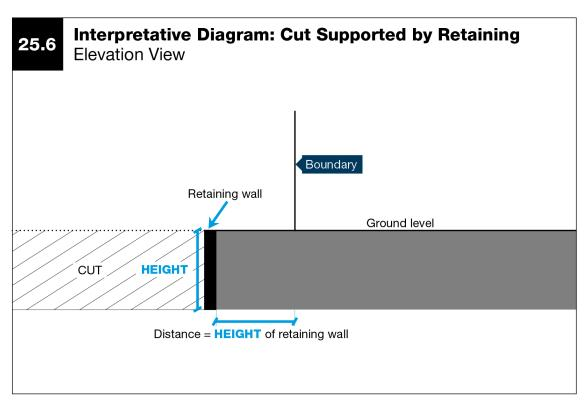


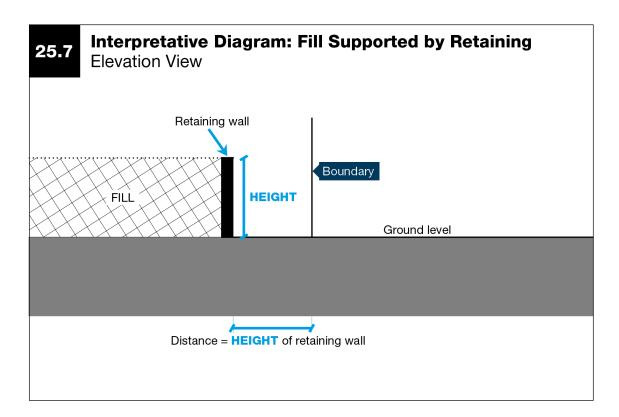












25.10 Schedule 25.10 Accidental Discovery Protocol

Earthworks shall be undertaken as follows:

Upon discovery of any material listed in Rule 25.5.14, the following steps shall be taken:

25.10.1 Cease works and secure the area

- 25.10.1.1 All works shall immediately cease within 20m of any part of the discovery, including shutting down all earth disturbing machinery and stopping all earth moving activities, and in the case of evidence of contaminated land applying controls to minimise discharge of contaminants into the environment.
- 25.10.1.2 The area of the discovery shall be secured, including a sufficient buffer area to ensure that all discovered material remains undisturbed.

25.10.2 Inform relevant authorities and agencies

- 25.10.2.1 The following parties shall be immediately informed of the discovery:
 - a. the New Zealand Police if the discovery is of human remains or kōiwi;
 - b. the Council in all cases;
 - Heritage New Zealand Pouhere Taonga if the discovery is an archaeological site,
 Māori cultural artefact, human remains or kōiwi;

 Mana Whenua if the discovery is an archaeological site, Māori cultural artefact, or kōiwi.

25.10.3 Wait for and enable inspection of the site

- 25.10.3.1 All works shall cease and provision shall be made to enable the site to be inspected by the relevant authority or agency:
 - a. if the discovery is human remains or kōiwi, the New Zealand Police are required to investigate the human remains to determine whether they are those of a missing person or are a crime scene. The remainder of this process shall not apply until the New Zealand Police confirm that they have no further interest in the discovery; or
 - b. if the discovery is of other than evidence of contaminants, a site inspection for the purpose of initial assessment and response shall be arranged by the Council in consultation with Heritage New Zealand Pouhere Taonga and appropriate Mana Whenua representatives; or
 - c. if the discovery is evidence of contaminants, a suitably qualified person shall complete an initial assessment and provide information to the Council on the assessment and response.

Following site inspection and consultation with all relevant parties, the directions of the Council, as to the area within which work must cease and any changes to controls on discharges of contaminants, shall be complied with, until the requirements of f. are met.

25.10.4 Recommencement of work

- 25.10.4.1 Work within the area determined by the Council at e. shall only recommence when all of the following requirements, so far as relevant to the discovery, have been met:
 - Heritage New Zealand has confirmed that an archaeological authority has been approved for the work or that none is required;
 - b. any required notification under the Protected Objects Act 1975 has been made to the Ministry for Culture and Heritage;
 - c. the requirements of the National Environmental Standards for Assessing and Managing Contaminants in Soil to Protect Human Health 2011 have been met;
 - d. any material of scientific or educational importance must be recorded and if appropriate recovered and preserved;
 - e. where the site is of Māori origin and an authority from Heritage New Zealand Pouhere Taonga is not required the Council will confirm, in consultation with Mana Whenua, that:
 - (i) any kōiwi have either been retained where discovered or removed in accordance with the appropriate tikanga; and

- (ii) any agreed revisions to the planned works to be/have been made in order to address adverse effects on Māori cultural values.
- f. any necessary resource consent has been granted to any alteration or amendment to the earthworks or land disturbance that may be necessary to avoid the sensitive materials and that is not otherwise permitted under the Plan or allowed by any existing resource consent.
- g. there are no requirements in the case of archaeological sites that are not of Māori origin and are not covered by Heritage New Zealand Pouhere Taonga Act 2014.

Variation to Stage 1 PDP Chapter 2 Definitions:

Underlined text for additions and strike through text for deletions.

Earthworks	Means the disturbance of land surfaces by the removal or deposition on or change to the profile of land. Earthworks includes excavation, filling, cuts, root raking and blading, firebreaks, batters and the formation of roads, access, driveways, tracks and the deposition and removal of cleanfill. depositing of material, excavation, filling or the formation of roads, banks, and tracks. Excludes the cultivation of land and the digging of holes for offal pits and the erection of posts or poles or the planting of trees.
Landfill	Means a site used for the deposit of solid wastes onto or into land. Means the use of land for the primary purpose of providing a disposal facility for the controlled deposit of solid wastes, household wastes and green waste onto or into land. Excludes offal pits, silage pits and silage stacks that are part of a farming activity.
Mining Activity	 Means the use of land and buildings for the primary purpose of the extraction, winning, quarrying, excavation, taking and associated processing of minerals and includes prospecting and exploration. Means operations in connection with mining for any mineral; and includes, when carried out at or near the site where the mining is undertaken: the extraction, transport, treatment, processing, and separation of any mineral or chemical substance from the mineral; and the construction, maintenance, and operation of any works, structures, and other land improvements, and of any related machinery and equipment connected with the operations; and the removal of overburden by mechanical or other means, and the stacking, deposit, storage, and treatment of any substance considered to contain any mineral; and the deposit or discharge of any mineral, material, debris, tailings, refuse, or wastewater produced from or consequent on the operations.

Mineral extraction, extraction or extractive activities shall have the same
meaning.

New Definitions Stage 2 PDP:

Cleanfill	Means material that, when buried, will have no adverse effects on people or the				
	environment. Cleanfill material includes virgin natural materials such as clay, soil				
	and r	and rock, and other inert materials, such as concrete or brick, that are free of:			
	(a)	combustible, putrescible, degradable or leachable components;			
	(b)	hazardous substances;			
	(c)	products or materials derived from hazardous waste treatment, hazardous			
		waste stabilisation, or hazardous waste disposal practices;			
	(d)	$\underline{\text{materials that may present a risk to human or animal health, such as medical}}$			
		and veterinary waste, asbestos or radioactive substances; or			
	(e)	liquid waste.			
Cleanfill Facility	Means land used solely for the disposal of cleanfill. A cleanfill facility may include				
	stock	oiling, rehabilitation and landscaping.			

Variation to Stage 1 Subdivision and Development Chapter 27:

<u>Underlined</u> text for additions and strike through text for deletions.

27.4.2 Earthworks associated with subdivision

27.4.2.1 Refer to Chapter 25 Earthworks, Rule 25.3.2.5. Earthworks associated with subdivisions are subject to the earthworks standards in Chapter 25 (except the maximum total volume, cut and fill standards). Applications for subdivision involving earthworks shall be assessed against the matters of discretion and assessment matters in Chapter 25. Earthworks undertaken for the development of land associated with any subdivision shall not require a separate resource consent under the rules of the District Wide Earthworks Chapter, but shall be considered against the matters of control or discretion of the District Wide Earthworks Chapter as part of any subdivision activity.

Variation to Stage 1 Jacks Point Zone Chapter 41:

Underlined text for additions and strike through text for deletions.

Page 41-3:

41.3.2.2 Earthworks undertaken for the development of land associated with any subdivision shall be governed by Chapter 27: Subdivision and Development.

Pages 41-13 to 41-15:

Rule 41.5.4 Delete in entirety.

Earth	Earthworks (excluding earthworks associated with a subdivision)			RD
41.5.4.1Volume of Earthworks				
	The maximum total volume of earthworks (m ³) shall not exceed that specified in the table below.			
a.	The maximum total volume of earthworks shall be calculated per site, within one consecutive 12 month period.			
b. Volume shall mean the sum of all earth that is moved within a site and includes any combination of cut and fill, removing fill off-site and replacing fill on site – refer Interpretive Diagrams 5 (a), (b) and (c) of the Earthworks Chapter of the Operative District Plan.				
Activity Area		Maximum		
		Total Volume		
Resi	dential Activity Areas	500 m³	1	
Village				
Village Homestead Bay				
Open Space Horticulture				
Open Space Residential				

Open Space Foreshore	
Farm Buildings and Craft Activity Area	
Boating Facilities Area	
Open Space Landscape	1,000 m³
Open Space Amenity	
Farm Preserve 1 and 2	
Homesite	
Open Space Golf	No maximum
Education	
Education Innovation Campus	
Lodge	

41.5.4.2 Height of cut and fill and slope

OSL, OSG, OSA, FP-1 and 2, HS, E, EIC and L Activity Areas:

- No road, track or access way shall have an upslope cut or batter greater than 1 metre in height, measured vertically.
- All cuts and batters shall be laid back such that their angle from the horizontal is no more than 65 degrees.
- The maximum height of any fill shall not exceed 2 metres.

c. All other Activity Areas:

- The maximum height of any cut shall not exceed 2.4 metres.
- The maximum height of any fill shall not exceed 2 metres.
- The vertical height of any cut or fill shall not be greater than the distance of the top of the cut or the toe of the fill from the site boundary (see Interpretative Diagram 6 of the Earthworks Chapter of the Operative District Plan), except where the cut or fill is retained, in which case it may be located up to the boundary, if less or equal to 0.5 metre in height.

41.5.4.3 Fill

All fill for residential building platforms and associated retaining walls is to be in accordance with the requirements of NZS 4404:2010 and/or NZS 4431:1989 as appropriate.

14.5.4.4 Environmental Protection Measures

Any person carrying out earthworks shall implement sediment and erosion control measures to avoid sediment effects beyond the boundary of the site.

d. Any person carrying out earthworks shall implement appropriate dust control measures to avoid nuisance effects of dust beyond the boundary of the site.

e. Areas of exposed soil are to be vegetated / re-vegetated within 12 months from the completion of works.

41.5.4.5 Water bodies

Earthworks within 7m of the bed of any water body shall not exceed 20m³ in total volume, within one consecutive 12 month period.

f. Any material associated with earthworks activity shall not be positioned within 7m of the bed of any water body or where it may dam, divert or contaminate water.

g. Earthworks shall not:

- cause artificial drainage of any groundwater aquifer;
- cause temporary ponding of any surface water.

41.5.4.6 Cultural heritage and archaeological sites

Earthworks shall not modify, damage or destroy any waahi tapu, waahi taonga or identified feature in Chapter 26, or any archaeological site.

Discretion is restricted to all of the following:

- The nature and scale of the earthworks
- Environmental protection measures
- Remedial works and revegetation
- The effects on landscape and visual amenity values
- The effects on land stability and flooding
- The effects on water bodies
- The effects on cultural and archaeological sites
- Noise

QUEENSTOWN LAKES DISTRICT COUNCIL

Hearing of Submissions on Proposed District Plan

Stream 15 Report

Report and Recommendations of Independent Commissioners Regarding Chapters 25, 29, 31, 38, and Visitor Accommodation

> Report 19.3 – Chapter 25 Earthworks

> > **Commissioners**

Denis Nugent (Chair)
Sarah Dawson
Calum MacLeod
Robert Nixon

CONTENTS

<u>1.</u>	PRELIMINARY	<u></u> 1
_		
1.1	Introduction	1
1.2		
1.3		
1.4		
		_
1.5	•	
1.6	CHANGES FROM PLAN CHANGE 49 TO THE ODP	11
<u>2.</u>	SECTION 25.1 - PURPOSE	<u> 13</u>
<u>3.</u>	SECTION 25.2 - OBJECTIVES AND POLICIES	<u> 14</u>
3.1	Introduction	14
3.2	OBJECTIVES - GENERAL	14
3.3	OBJECTIVE 25.2.1	16
3.4	POLICIES 25.2.1.1, 25.2.1.3, 25.2.1.4 & 25.2.1.5	17
3.5	<i>,</i>	18
3.6		
3.7		
3.8		
3.9	•	
•.•		
	CECTION OF C. OTHER PROVIDENCE AND DIVISION	
<u>4.</u>	SECTION 25.3 - OTHER PROVISIONS AND RULES	<u>23</u>
4.1		
4.2		
4.3	GENERAL EXEMPTIONS (OTHER THAN FOR SASZS)	24
4.3		
4.3	.2 EXEMPTIONS FOR FORESTRY EARTHWORKS IN OPEN SPACE AND RECREATION ZONES	25
4.3.	.3 OTHER EXEMPTIONS	27
4.4	EXEMPTIONS FOR EARTHWORKS IN SASZS	28
<u>5.</u>	SECTION 25.4 RULES – ACTIVITIES	31
<u>6.</u>	SECTION 25.5 RULES – STANDARDS	33
_		
6.1	TABLE 25.2 MAXIMUM VOLUME	33
6.1.	.1 Overview of Issues	33
6.1.		33
6.1		
-	.3 BEN LUMUND SUB-ZUNE	34
6.2		
6.2	TABLE 25.3 STANDARDS	38
6.2. 6.2.	TABLE 25.3 STANDARDS	 38 38

6.2.3	3 STANDARD 25.5.13 – DEPOSITION OF MATERIAL ON ROADS	40
6.2.4	STANDARD 25.5.14 – DUST CONTROL	40
6.2.5	5 STANDARD 25.5.19 – EARTHWORKS SETBACKS FROM SITE BOUNDARIES	41
6.2.6	STANDARD 25.5.20 – WATERBODIES	42
6.2.7	7 Standard 25.5.22 - Cleanfill	45
<u>7.</u> 9	SECTION 25.6 NON-NOTIFICATION OF APPLICATIONS	46
8.	SECTIONS 25.7 MATTERS OF DISCRETION AND 25.8 ASSESSMENT MATTERS	47
<u>9.</u>	SCHEDULE 25.9 INTERPRETATIVE DIAGRAMS	48
<u> </u>		<u> 10</u>
10.	SCHEDULE 25.10 ACCIDENTAL DISCOVERY PROTOCOL	10
<u>10.</u>	SCHEDOLE 25.10 ACCIDENTAL DISCOVERT PROTOCOL	40
11	WARIATION TO STACE 4 RDD CHARTER 2 DEFINITIONS	40
<u>11.</u>	VARIATION TO STAGE 1 PDP CHAPTER 2 DEFINITIONS	<u> 49</u>
<u>12.</u>	VARIATION TO STAGE 1 PDP CHAPTER 27 SUBDIVISION AND DEVELOPMENT	<u>50</u>
<u>13.</u>	VARIATION TO STAGE 1 CHAPTER 41 JACKS POINT ZONE	<u> 50</u>
<u> 14.</u>	RECOMMENDED AMENDMENTS PURSUANT TO CLAUSE 16(2)	50
<u>15.</u>	OVERALL RECOMMENDATION	51
Δnne	endix 1: Chapter 25 and Variations to Chapters 2, 27 and 41 as Recommended	
• •		
Appe	endix 2: Recommendations on Submissions and Further Submissions	

1. PRELIMINARY

1.1 Introduction

1. This report needs to be read in conjunction with Report 19.1. That report sets out the appearances and procedural matters for Stream 15. It also contains our recommendations on matters applicable generally to all the provisions covered by Stream 15.

1.2 Terminology in this Report

2. The majority of the abbreviations used in this report are set out in Report 19.1. In addition, throughout this report, we use the following abbreviations:

District Queenstown Lakes District

DoC Department of Conservation

Federated Farmers Federated Farmers of New Zealand Inc

Fish and Game Otago Fish and Game Council

HNZ Heritage New Zealand

Jacks Point Group Henley Downs Farm Holdings Limited and Henley Downs Land

Holdings Limited¹; and Darby Planning LP²

JPZ Jacks Point Zone

Kāi Tahu Te Rūnanga o Moeraki, Kāti Huirapa Rūnaka ki Puketeraki, Te

Rūnanga o Ōtākou, Hokonui Rūnanga, Te Rūnanga o Waihōpai,

Te Rūnanga o Awarua and Te Rūnanga o Ōraka-Aparima

Millbrook Country Club

MRZ Millbrook Resort Zone

NES-PF National Environmental Standards for Plantation Forestry

NZSki NZSki Limited

ONL Outstanding Natural Landscape as shown on the Planning Maps

of the PDP (Decisions Version)

ORC Otago Regional Council

PC49 Plan Change 49 to the ODP

Submission 2376

Submission 2381

PDP Proposed District Plan

Reply Version The version of Chapter 25 attached to the Reply Evidence of J

Wyeth

Skyline Skyline Enterprises Limited

Treble Cone Group Treble Cone Investments Limited³; Soho Ski Area Ltd and

Blackmans Creek No. 1 LP⁴; Darby Planning LP⁵

Water Plan Regional Plan: Water for Otago

WBRAZ Wakatipu Basin Rural Amenity Zone

ZJV ZJV (NZ) Limited

1.3 Background

3. This report deals with the submissions and further submissions lodged in respect of Chapter 25 Earthworks, the variation to Chapter 2 Definitions notified with Chapter 25, and the variations to Chapter 27 Subdivision and Development and Chapter 41 Jacks Point Zone notified with Chapter 25.

- 4. Mr Jerome Wyeth, a planning consultant engaged by the Council, prepared a Section 42A Report, rebuttal evidence and a reply statement. This was supported by expert evidence from Mr Trent Sunich, an environmental consultant engaged by the Council. We also had the benefit of evidence from several submitters. Mr Wyeth advised us that he had not had any prior direct involvement in the development of Chapter 25 as notified. His company had prepared a technical report for the Council, to inform the development of the chapter, which he had not been involved with.
- 5. The hearings proceeded as described in Report 19.1.
- 6. There were a large number of submissions received on Chapter 25 and the associated variations to Chapter 2, 27 and 41. As stated in Report 1⁶, it is not necessary for the Hearing Commissioners to address each submission individually, rather the Hearing Panel's report can address decisions by grouping submissions. This is the approach taken in this Report. When discussing each section and/or provision, not every aspect of the submissions, as categorised by Council staff, is mentioned. In addition, where the Council's evidence supports a submission and there is no conflicting evidence, we have not specifically referred to that matter in the Report. That is so the Report is not unnecessarily wordy. However, in each case the Hearing Panel has considered all the submissions and further submissions on Chapter 25 and the variations. We set out in Appendix 2 a list of the submissions and further submissions and our recommendation in respect of each one.

³ Submission 2373

⁴ Submission 2384

⁵ Submission 2376

⁶ Report 1 para [52]-[53]

1.4 General Submissions

- 7. As set out in Report 19.1, where a submission seeking a change to Chapter 25 was only considered in evidence from the Council, without the benefit of evidence from the submitter or from a submitter on a related submission, we have no basis in evidence to depart from the recommendation of the Council's witness and recommend accordingly.
- 8. Several submissions on PDP (Stage 1) were carried over to be heard in conjunction with Chapter 25 and the variation to Chapter 41 Jacks Point Zone notified with Chapter 25. These were listed and addressed under Issue 14 of the Section 42A Report prepared by Mr Wyeth. The submissions relate to the maximum earthworks volumes, cut and fill height restrictions and set-backs from artificial water bodies in the Jacks Point Zone. The evidence for the Jacks Point Group⁷ was that they generally supported the integration of all earthworks provisions into the standalone Chapter 25. In terms of the specific provisions in Chapter 25 for earthworks in the Jacks Point Zone, general agreement was reached between Mr Wyeth (through the amendments he recommended) and the evidence for the Jacks Point Group⁸. Accordingly, we have not needed to address these submissions further in this report.
- 9. Before discussing the provisions in Chapter 25 and the variations, and the submissions on those provisions, we will discuss two general matters raised in several submissions:
 - whether it is appropriate for earthworks to be managed through Chapter 25 of the PDP, when there are already adequately managed by ORC, DoC or through other chapters of the PDP; and
 - whether or not the PDP can, or should, include earthworks provisions that are more stringent than those in Plan Change 49 to the ODP (PC49).
- 10. Some submissions supported Chapter 25 generally⁹; in relation to specific zones¹⁰; or in relation to a broad range of provisions¹¹. As we are recommending some changes to the provisions, we recommend these submissions be accepted in part.
- 11. Some submissions opposed Chapter 25 and requested that the ODP earthworks provisions are retained¹², on the basis that they were recently made operative under PC49. The ODP is being replaced, in stages, by the PDP. Even if we were to recommend rejection of Chapter 25 in its entirety, the provisions for earthworks would not revert to those under the ODP. On this basis, we recommend that these submissions be rejected. However, we note that aspects of the approach under the ODP have been specifically requested as amendments to Chapter 25, including: exclusion of the Ski Area Sub-Zones (SASZs); retaining earthworks volume thresholds from the ODP; and deletion of some new standards included in notified Chapter 25. We address these aspects later in this Report, as we consider each Chapter 25 provision.
- 12. Some submitters suggested alternative approaches to dealing with impacts from earthworks in the District. These included Council website notification of locations and time of major earthworks to better inform the public¹³; not requiring earth bunds and mounds screening

⁷ R Henderson, EiC, paragraph 17

⁸ R Henderson, EiC, paragraph 106-108

⁹ For example: Submissions 2019 and 2495

Refer J Wyeth, Section 42A Report, paragraphs 6.2-6.5

¹¹ For example: Submissions 2455, 2618, 2446, 2484, 2540, 2242, 2194, 2195, 2478, 2538 and 2442

¹² For example: Submissions 2448, 2465, 2552, 2560 and 2549

Submission 2495

dwellings¹⁴; and regular water testing above and below site development boundaries as part of resource consent conditions¹⁵. We agree with Mr Wyeth¹⁶ that it is outside the scope of the PDP to require the Council to notify the public about earthworks. We note and accept Mr Wyeth's statement¹⁷ that there is no requirement in the PDP for screening dwellings with bunds. We also agree with Mr Wyeth's evidence that requirements for water quality monitoring for developments involving earthworks are best determined on a case-by-case basis through the resource consent processes required through Chapter 25, rather than generic requirements being specified in the PDP. We consider the Matters of Discretion and Assessment Matters included in 25.7 and 25.8 of Chapter 25 would enable such conditions to be imposed. On this basis, we recommend these submissions be rejected.

- 13. Glendhu Bay Trustees Limited¹⁸ requested that, in the event that the decisions on Stage 1 of the PDP agree to the creation of the Glendhu Station Zone, those provisions are incorporated into Chapter 25. The proposed Glendhu Station Zone was rejected through the PDP Stage 1 Decisions¹⁹. Trojan Helmet Limited²⁰ also requested specific earthworks provisions for its proposed The Hills Zone. This rezoning request has been considered in Hearing Stream 14 and it has been recommended that it be rejected²¹. Chapter 25 does not, therefore, include separate earthworks provisions for these areas. We recommend that these submissions be rejected.
- 14. ORC²² asked that Chapter 25 better recognises and gives effect to the relevant objectives and policies of the Proposed RPS, specifically Objectives 3.1 and 3.2. The submission stated that the Proposed RPS contains a number of objectives and policies related to recognising, protecting and enhancing areas of significant vegetation and habitats, and indigenous vegetation generally. ORC recognised that the notified Chapter 25 gives some effect to these issues in its assessment matters (25.8.6 (c)), but states that the assessment matters need to also cover terrestrial areas. We did not hear evidence on behalf of ORC at the hearing. Mr Jerome Wyeth²³ addressed this submission in his Section 42A Report, summarising the relevant Proposed RPS provisions and recommending amendments to better give effect to it. We accept Mr Wyeth's amendments and do not consider any additional amendments are required. We recommend the submission is accepted in part.
- 15. Mr Wyeth addressed the submission²⁴ from of Te Rūnanga o Moeraki, Kāti Huirapa Rūnaka ki Puketeraki, Te Rūnanga o Ōtākou, Hokonui Rūnanga, Te Rūnanga o Waihōpai, Te Rūnanga o Awarua and Te Rūnanga o Ōraka-Aparima (Kāi Tahu). This seeks a number of amendments to the PDP to better provide for the cultural values, rights and interests of Kāi Tahu and better achieve the purpose of the Act. The submission from Kāi Tahu was generally supported by three further submissions. Mr Wyeth summarised the amendments sought by Kāi Tahu and agreed that the PDP needs to recognise Kāi Tahu's cultural values and interests. He noted that Chapter 5 specifically relates to Kāi Tahu's values and interests and the strategic directives in

Submission 2133

Submission 2140

¹⁶ J Wyeth, Section 42A Report, paragraph 20.34

¹⁷ J Wyeth, Section 42A Report, paragraph 20.35

Submission 2382

¹⁹ Report 16.16

Submission 2387

²¹ Report 18.7

Submission 2497

²³ J Wyeth, Section 42A Report, paragraphs 6.8-6.9

J Wyeth, Section 42A Report, paragraphs 6.16-6.22

that chapter need to be given effect to throughout the PDP chapters, including Chapter 25. Although Mr Wyeth considered that Chapter 25 already includes a number of relevant provisions, he agreed that improvements could be made. He recommended improved linkages between Chapters 5 and 25, and greater consistency and specificity in the way sites of significance to Kāi Tahu are referred to. We did not hear evidence on behalf of Kāi Tahu at the hearing. We accept Mr Wyeth's amendments to the Purpose of Chapter 25, Policy 25.2.1.2, and Rule 25.4.5. We recommend the submission from Kāi Tahu is accepted in part.

16. A group of submitters²⁵ made general submissions seeking that SASZs be exempt from all earthworks rules in Chapter 25, particularly where the ski areas are located on conservation or public lands; or where there is overlap with controls from ORC²⁶. We address these submissions below in relation to duplication with controls over earthworks by ORC and/or DoC, as well as later in this Report where we consider each of the Chapter 25 provisions.

1.5 Duplication with Controls over Earthworks by ORC, DoC or other Chapters of the PDP

- 17. As stated above, a group of submitters with interests in the District's ski areas made submissions seeking that SASZs be exempt from the earthworks rules in Chapter 25, on the grounds that earthworks are already adequately controlled by the Department of Conservation (DoC) where the ski areas are on conservation land; by ORC through the Otago Regional Plan: Water (the Water Plan); or through other chapters of the PDP, such as Chapter 33. Before we consider submissions on the detailed provisions of Chapter 25 (including within SASZs), we will generally consider whether it is appropriate for earthworks to be managed through Chapter 25 of the PDP, rather than the alternatives of management by ORC, DoC or through other chapters of the PDP.
- 18. We received legal submissions on this matter from Maree Baker-Galloway on behalf of the group of submitters²⁷ (other than for NZSki Limited (NZSki) and Skyline Enterprises Limited (Skyline)). She submitted that it was generally less efficient, and unnecessary, to duplicate regulation in the District Plan where that is otherwise adequately managed through Regional Plans. In addition, it was her submission that other regulation over earthworks, as a result of the underlying nature or tenure of a landholding (such as licences or leases with Land Information New Zealand, or concessions from DoC), mean that earthworks in such areas should not be subject to additional, unnecessary regulation, unless there is evidence of the need to control specific effects. Ms Baker-Galloway referred us to section 75 of the Act, requiring the district plan to give effect to an RPS, and not be inconsistent with a regional plan, indicating that this would be ensured by avoiding duplication of controls.
- 19. Mr Wakefield also addressed us on these matters in his opening and reply representations / legal submissions for the Council²⁸.
- 20. Firstly, in relation to overlap with ORC functions, he stated the Council recognised the management of the effects on water quality (i.e. sedimentation) is a function that primarily rests with regional councils under section 30 of the Act. However, he submitted that the management of earthworks, and effects associated with earthworks (i.e. arising from land use activities), are a function of both the Council and ORC, engaging directly with the Council's

Notified Chapter 25 included an exemption from all except Rules 25.5.12 to 25.5.14, 25.5.20 and 25.5.21

²⁵ Submissions 2454, 2493, 2466, 2494, 2581, 2492, 2373, 2384 and 2376

Maree Baker-Galloway, Legal submissions for the Treble Cone Group and for the Real Journeys Group
 M Wakefield, Opening Representations / Legal Submissions for the Council, paragraphs 7.2-7.15; and
 Reply Representations / Legal Submissions for the Council, paragraphs 5.7-5.11

functions under section 31 of the Act. He stated that, while there may be overlaps between their respective functions, in certain cases duplication is an appropriate outcome to ensure proper regulation of activities.

- 21. Mr Wakefield's opening and reply submissions referred us to two decisions of the Environment Court²⁹ which identified the potential for such an overlap. He submitted the *Telecom* case recognised that there might be overlapping jurisdiction between regional and district councils provided each is acting within its respective functions under the Act; and this position was supported by the *Wanaka Landfills* case. He submitted the latter decision disagreed that "there is nothing in the Act that suggests the potential for overlap of the control of activities in a river bed in the manner contemplated by QLDC" and refused to make a declaration that QLDC has "no legal jurisdiction to consider and decide the effects of gravel extraction activities in the river bed". It was his submission that the Council was not striving to create unnecessary duplication, but provide for district-wide regulation where a matter is not being adequately managed elsewhere.
- 22. Mr Wakefield also referred us to the Proposed RPS which he submitted requires the Council to manage the potential effects of erosion and sedimentation from land use activities through its district plan. He referred us to Policies 3.1.7 (Soil Values) and 3.1.8 (Soil Erosion), and Method 4.1.4 which states that city and district plans "will set objectives, policies and methods to implement" those policies "by including provisions to manage the discharge of dust, and silt and sediment associated with earthworks and land use". Mr Wakefield submitted that it is reasonable and appropriate for the Council to seek to manage the effects of earthworks, particularly given the significance the PDP places on protecting amenity values associated with the District's lakes and rivers.
- 23. Secondly, in relation to duplication with the concessions process under the Conservation Act 1987, Mr Wakefield referred us to a previous Report of a separate PDP Hearings Panel regarding the clearance of indigenous vegetation within SASZ³⁰. It was Mr Wakefield's submission to us that the previous Panel found there was no evidence presented to it that gave it confidence any concession approval required from DoC would amount to a duplication of Resource Management Act processes. However, we think Mr Wakefield may have misunderstood what the Panel was saying in that report. The Panel stated that there was little to be gained from duplicating approval processes under the Conservation Act with consent requirements under the Resource Management Act. The Panel went on to state that it had no evidence that approvals under the Land Act or the Reserves Act would amount to duplication with resource consent processes³¹. In the case of earthworks, it was the Council's position that there is no evidence the DoC concession process will adequately assess the risks of sediment discharge from earthworks.
- 24. Evidence on the matter of duplication of functions was provided by Mr Sean Dent for NZSki and Skyline; Mr Ralph Henderson for the Treble Cone Group; and Mr Ben Farrell for the Real Journeys Group; and well as by Mr Wyeth for the Council.
- 25. It was Mr Dent's evidence³² that earthworks and the subsequent discharge of sediment are adequately controlled by the ORC through the Water Plan; and often controlled by DoC

Telecom New Zealand Limited v Environmental Protection for Children Trust C36/2003; and Wanaka Landfills Limited v Queenstown-Lakes District Council [2010] NZEnvC 299

Report 4A: Stream 2 Rural, dated 30 March 2018, paragraphs 1637-1648

ibid, at paragraph 1645

S Dent, EiC, paragraphs 48-65

through lease terms or concession requirements. He accepted the Council has relevant functions in terms of section 31 of the Act but, in his opinion, the processing of resource consents for earthworks by the Council would represent an expensive duplication of the concessions and approvals issued by DoC (and the ORC where consent is triggered under the Water Plan). Mr Dent referred us to the protocol developed between NZSki and DoC for the rehabilitation of natural alpine environments following ski area development. He also provided us with an example of a concession issued by DoC for works within ski areas. He informed us about a development proposal involving major earthworks within a ski area, that he was involved with, which he considered required unnecessary duplication of assessment and approvals from DoC, ORC and the Council. Mr Dent also referred us to the previous Panel's Report on Chapter 33, which accepted that, in the case of approvals for indigenous vegetation clearance granted by DoC on Public Conservation Land, exemptions from Council consenting requirements for the same activity may be appropriate.

- 26. Mr Henderson³³ agreed that the Council is able to regulate the effects of earthworks through the PDP, but he did not consider it is likely to be more effective than the existing regulation through the Water Plan, and the duplication will be less efficient. He did not, however, provide any evidence to support this opinion. In answer to the Panel's questions, he agreed that the standards in the PDP provide a more focussed and specific direction for managing earthworks than relying on the ORC Water Plan discharge rules. Mr Henderson also pointed us to the clearance of indigenous vegetation rules in Chapter 33 of the PDP. It was his opinion that any earthworks clearance in a SASZ would also require resource consent for indigenous vegetation clearance, and further regulation through the proposed earthworks rules would result in an inefficient duplication of process.
- 27. Mr Farrell³⁴ acknowledged that regional and district council are able to duplicate / overlap provisions and responsibilities, provided there is no conflict between them.
- 28. We also note the evidence we received from Mr Nigel Paragreen, from Otago Fish and Game Council (Fish and Game)³⁵. Fish and Game had supported the Council's stricter approach to earthworks management through Chapter 25. We will refer further to Mr Paragreen's evidence later in this Report. Here we pay particular attention to his recent examples of adverse effects from sediment discharges into waterways in the District³⁶, regardless of the ORC Water Plan and/or its enforcement. He expressed a wariness at the Council leaving the management to "someone else". In his opinion, management of the effects of earthworks is a key function of the Council and that, given his recent experiences, now is not the time to reduce regulatory involvement.
- 29. Mr Wyeth³⁷ also acknowledged the overlap in functions under the Act between regional and district councils, but considered this was unavoidable in order to manage earthworks and associated adverse effects. He noted that sediment entrained in stormwater runoff from an earthworks site can lead to a range of adverse effects, including on roads, neighbouring properties, stormwater networks, ecosystems and downstream waterbodies. In his view, there was no 'hard and fast' demarcation of the adverse effects from earthworks and the associated management responsibilities. Mr Wyeth also pointed to the District's highly valued lakes and rivers, with typically very high amenity, as articulated in the Strategic Directions of

R Henderson, EiC, paragraphs 88-91

B Farrell, EiC, paragraph 22

³⁵ Submission 2455

N Paragreen, Evidence, paragraphs 3-4, and answers to questions from the Panel

³⁷ J Wyeth, Section 42A Report, Section 7

Chapter 3, and the resulting need for a comprehensive management approach from both the ORC and the Council.

- 30. It was Mr Wyeth's firm opinion³⁸ that Method 4.1.4 of the Proposed RPS (combined with Policies 3.1.7 & 3.1.8) places an obligation on territorial authorities to manage the effects of erosion and sedimentation from land use activities through district plans. In the absence of a dedicated regional earthworks or soil conservation plan, it was Mr Wyeth's opinion that the Proposed RPS indicates it is intended that sediment associated with land use is to be managed primarily by district plans. He considered that Chapter 25 implements Method 4.1.4.
- 31. In relation to the Water Plan, it was Mr Wyeth's evidence that it does not manage land use activities for soil conservation or water quality purposes, but instead manages the discharge of sediment from disturbed land. He considered this differs from the approach taken by other regional councils in New Zealand which manage large scale earthworks (often through land plans)³⁹. He noted that the controls in the Water Plan focus on the point at which the sediment enters water, rather than the land disturbance activity itself, giving limited opportunity to proactively manage potential effects.
- 32. In relation to DoC approvals, in Mr Wyeth's opinion⁴⁰, the Conservation Act 1987 and the Act have different purposes and require different considerations through their approval processes. He considered there would need to be clear grounds to exempt activities from the Act's requirements on the basis that environmental effects would be adequately addressed through the concession process. In terms of the recommendation of the previous Hearing Panel relating to indigenous vegetation clearance, he noted that Panel concluded that there was little to be gained from duplicating the two processes. However, he did not have confidence or certainty that the same situation would apply with earthworks approvals.
- 33. Following receipt of the ski area concession example from Mr Dent, Mr Wyeth reviewed⁴¹ the DoC officer report and the concession (with its conditions). However, whilst it referred to sediment management, Mr Wyeth would have expected a more detailed set of conditions to manage erosion and sediment run-off from such large-scale earthworks. He did not consider Mr Dent's example provided sufficient evidence that adverse effects associated with earthworks would be appropriately managed through a DoC concession process. Mr Wyeth also pointed out that DoC supported the provisions in the notified PDP, with no evidence from DoC requesting that earthworks on public conservation land be exempt. He considered that, while there may be some duplication, this can be managed through the respective agencies working together to align their processes.
- 34. In relation to an overlap with the indigenous vegetation clearance rules in Chapter 33, Mr Wyeth⁴² considered that Chapter 33 has quite a distinct and separate focus from Chapter 25. Chapter 33 focuses on the protection, maintenance and enhancement of indigenous biodiversity values; whereas Chapter 25 focusses on the adverse effects and benefits of earthworks. He stated that Chapter 33 only regulates earthworks within identified Significant Natural Areas; and the rules for indigenous vegetation clearance in alpine environments specifically do not manage the effects of earthworks. In Mr Wyeth's opinion, there would be

J Wyeth, Section 42A Report, paragraph 4.26-4.27

Appendix 3 to the Section 32 Report reviewed approaches to managing earthworks in regional and district plans.

J Wyeth, Rebuttal Evidence, paragraphs 5.2-5.8

J Wyeth, Reply Evidence, paragraphs 6.1-6.6

J Wyeth, Rebuttal Evidence, paragraphs 3.5-3.10

limited duplication in the matters to consider when preparing and assessing applications for consent under each Chapter.

- 35. In considering this issue, we start by accepting the position of the parties that, in principle, the provisions of Chapter 25 that seek to manage adverse effects associated with earthworks (as land use activities) fall within the Council's functions under section 31. We agree with the submissions of Mr Wakefield that management of earthworks, and effects associated with earthworks (arising from land use activities), are a function of both the Council and ORC. This may result in an overlap of functions between the regional and district councils, but there is no jurisdictional barrier to that, provided each is acting within its respective functions under the Act. We also accept the submissions from Mr Wakefield that it is reasonable and appropriate for the Council to seek to ensure that the effects of earthworks are adequately managed, in particular given the significance the PDP places on protecting the values associated with the District's lakes and rivers.
- 36. We have then addressed consistency with the higher order statutory documents, in this case the Proposed RPS. As described in Report 19.1, Ms Scott, for the Council, provided the Panel with a memorandum⁴³ advising the status of the Proposed RPS, and providing us with relevant Environment Court consent orders and draft consent order documentation relating to Chapter 3. We understand there are also two outstanding appeals awaiting decisions from the Court. Having reviewed that information, we are satisfied that Policy 3.1.8, which relates to minimising soil erosion, is subject to only a minor change in the consent memorandum on Chapter 3 (yet to be signed off by the Court). Method 4.1.4 does not appear to be subject to appeal, and there are no proposals to modify it in the consent memorandum. Although we note that the Regional Council did not make this method operative on 14 January 2019.
- 37. We are satisfied that Policy 3.1.8 is a relevant policy in the Proposed RPS to be implemented through Chapter 25. Policy 3.1.8 reads as follows (the underlined words are subject to the consent memorandum):

Policy 3.1.8 Soil erosion

Minimise soil erosion resulting from activities, by undertaking all of the following:

- a) Using appropriate erosion controls <u>and soil conservation methods</u>;
- b) Maintaining vegetative cover on erosion prone land;
- c) Remediating land where significant soil erosion has occurred;
- d) Encouraging activities that enhance soil retention.

As Policy 3.1.8 is now beyond further challenge, we consider we must have sufficient regard to it to ensure the PDP will give effect to it once the RPS is operative.

38. Method 4.1.4, which applies to this policy, clearly requires territorial authorities to "set objectives, policies and methods to implement policies in the RPS as they relate to the ... District Council areas of responsibility.", and states that those objectives, policies and methods are to implement the following "Policies 3.1.7, 3.1.8 and 5.4.1: by including provisions to manage the discharge of dust, silt and sediment associated with earthworks and land use." Given the plain reading of these provisions, we agree with the evidence of Mr Wyeth that Method 4.1.4, combined with Policy 3.1.8, places an obligation on the Council to include objectives, policies and methods in the district plan to minimise soil erosion, through managing the effects of dust,

Memorandum of Counsel for Queenstown Lakes District Council Advising Panel and Submitters of PORPS Status, 22 August 2018

silt and sediment associated with earthworks and land use. We consider that, not to do so, would not give effect to, or implement, the Proposed RPS.

- 39. The Panel accepts that the methods in the district plan, as required by Method 4.1.4, are not limited to rules. The RPS gives some discretion to the Council as to how it gives effect to the policy and what methods it considers most appropriate. However, any alternative methods would need to give effect to Policy 3.1.8 and Method 4.1.4 and ensure that soil erosion from land use activities is minimised.
- 40. We have taken into account the policies set out by Mr Wyeth⁴⁴ from the two relevant iwi management plans⁴⁵. We agree with Mr Wyeth that these policies are relevant to district plans. They seek to maintain water in the best possible condition, and to discourage activities that increase the silt loading in waterways.
- 41. We referred above to the significance the PDP places on protecting the values associated with the District's lakes and rivers. Chapter 3 Strategic Directions includes numerous objectives and policies which seek to protect the District's natural environments, ecosystems, natural character and nature conservation values of waterways, outstanding natural landscapes and natural features, and Ngai Tāhu values⁴⁶. In particular, Strategic Policies 3.3.19 and 3.3.26, which must be implemented throughout the PDP, read as follows:
 - 3.3.19 Manage subdivision and / or development that may have adverse effects on the natural character and nature conservation values of the District's lakes, rivers, wetlands and their beds and margins so that their life-supporting capacity and natural character is maintained or enhanced.
 - 3.3.26 That subdivision and / or development be designed in accordance with best practice land use management so as to avoid or minimise adverse effects on the water quality of lakes, rivers and wetlands in the District.

We consider these Strategic Policies, in combination with the other Strategic Objectives and Policies identified by Mr Wyeth, give a strong direction to Chapter 25 in terms of the Council's obligation to ensure that earthworks are undertaken in a way that minimises soil erosion, sediment generation and other adverse effects, including on water quality, landscape and natural character.

42. We have considered the alternative methods put forward by Mr Henderson, Mr Dent and Mr Farrell, for giving effect to the RPS and implementing the Strategic Directions of the PDP, and Mr Wyeth's responses to those methods. We considered the provisions of the Water Plan and have reviewed the concession documentation provided by Mr Dent. We accept the evidence of Mr Wyeth in relation to the alternative of reliance on the ORC and its Water Plan, or on DoC approvals under the Conservation Act for public conservation land.

.

⁴⁴ J Wyeth, Section 42A Report, pages 12 & 13

The Cry of the People, Te Tangi a Tauira: Ngāi Tahu ki Murihiku Natural Resource and Environmental Iwi Management Plan 2008; and Kāi Tahu ki Otago Natural Resource Management Plan 2005

J Wyeth, Section 42A Report, pages 14 & 15, set out objectives and policies from Chapter 3 Strategic Directions which he considered particularly relevant to Chapter 25. We agree with the objectives and policies identified by Mr Wyeth and with his evidence that all other chapters in the PDP must align with, and help implement, the Strategic Directions.

- 43. We agree with Mr Wyeth that the Water Plan focusses on managing the discharge of sediment from disturbed land, at the point sediment enters a waterbody; but it does not directly manage the land disturbance activities themselves for soil conservation or water quality purposes. We consider this approach to be largely reactive and retrospective, in relation to unanticipated discharges to waterbodies from earthworks. It is limited in its ability to implement a proactive, anticipatory approach, to ensure that earthworks are managed in a way that such discharges, and their effects, are minimised. This appears to us to be the role of the district plan through land use controls, as required by Method 4.1.4. We do not consider the provisions of the Water Plan would be sufficient, or effective, to ensure that Policy 3.1.8 of the RPS is given effect to, or to implement the relevant Strategic directions of the PDP. We are satisfied that Chapter 25 (subject to our specific recommendations to follow), provides a more appropriate and effective method than reliance on the Water Plan for achieving these objectives. We do not consider that this results in duplication with ORC processes, but rather they complement one another.
- 44. We also agree with Mr Wyeth that the Conservation Act 1987 and the Act have different purposes and require different considerations through their approval processes. We do not have any confidence or certainty from the information provided to us that adverse effects associated with earthworks would be appropriately managed through a DoC concession process. While there may be some duplication, we consider this can be managed through the respective agencies working together to align their processes.
- 45. Finally, we agree with Mr Wyeth that the indigenous vegetation clearance provisions in Chapter 33 have a distinct and separate focus from Chapter 25. Chapter 33 focuses on the protection, maintenance and enhancement of indigenous biodiversity values; whereas Chapter 25 focusses on the adverse effects and benefits of earthworks. We do not consider that reliance on consents under Chapter 33 would be sufficient, or effective, to ensure that Policy 3.1.8 of the RPS is given effect to, or to implement the relevant Strategic directions of the PDP.
- 46. Having considered the alternative methods put before us, we are satisfied that Chapter 25 (subject to our specific recommendations to follow) provides the more appropriate and effective method for achieving these objectives. In terms of efficiency, we do not consider Chapter 25 results in unnecessary or undue duplication with ORC or DoC processes (or other requirements of the PDP), but rather they complement each other. We consider not including controls over earthworks in the PDP (and relying on these alternative processes) would be a significant risk in terms of adverse effects on water quality, landscape, natural character, biodiversity and amenity values (amongst other adverse effects).

1.6 Changes from Plan Change 49 to the ODP

- 47. It was put to us, by the group of submitters with interests in the ski areas, that a change from the exemptions for ski area earthworks in Plan Change 49 (PC49) to the ODP is not only contrary to case law, it is not justified. Before we consider submissions on the detailed provisions of Chapter 25 (including within SASZs), we will generally consider whether or not the PDP can, or should, include earthworks provisions that are more stringent than those in PC49.
- 48. The legal submissions from Ms Baker-Galloway⁴⁷, on behalf of the Treble Cone and Real Journeys Groups, submitted that subjecting earthworks within SASZs to greater regulation as

11

Legal submissions from Maree Baker-Galloway, for the Treble Cone Group, paragraphs 13-16. The legal submissions on behalf of the Real Journeys Group were the same

compared with the ODP (PC49) is contrary to case law which supports a less restrictive regime that meets the purpose of the Act and the objectives of a Plan⁴⁸. In addition, she submitted that such an approach is not justified in the sense that it represents a fundamental change to the (recently) approved Operative earthworks chapter. Ms Baker-Galloway pointed out that the Operative earthworks chapter was only made operative on 30 June 2016. She questioned the need for /efficiency of completely reviewing that chapter again, particularly as she considered it was not clear from the Section 32 Reports what effects have changed such as to justify the need to change the regulation.

- 49. Ms Baker-Galloway provided us with quotes from the Commissioner's Report on PC49 which accepted that earthworks in SASZs should be exempt from the PC49 provisions, carrying over this exemption from the previous plan provisions. She submitted that the situation has not changed in the last 2 years, and that we would be justified in coming to the same conclusion as the PC49 Commissioner. Having reviewed the Commissioner's Report on PC49, we considered Ms Baker-Galloway was selective in the interpretation she provided to us. She did not disclose the circumstances that led the Commissioner to make the recommendation he did, in particular that all parties involved agreed to exempt the SASZs from the PC49 earthworks provisions and there was no evidence before the Commissioner to enable him to consider the costs and benefits / effectiveness and efficiency of this approach compared with alternative approaches. However, in answer to questions from the Panel, Ms Baker-Galloway accepted that there is no legal bar to this Panel reconsidering the provisions in PC49. She also agreed that the district-wide audit of current earthworks management, undertaken for the Council by 4Sight Consulting⁴⁹ as part of the Council's Section 32 evaluation of alternative approaches for the PDP, is a relevant matter for us to consider when evaluating the PC49 provisions.
- 50. In his Reply representations / legal submissions for the Council⁵⁰, Mr Wakefield responded to the submissions from Ms Baker-Galloway on PC49. In its opening legal submissions for Stream 15, the Council had addressed a similar situation in relation to a recently approved plan change for signs (PC48). Mr Wakefield submitted that the same analysis applies in respect of PC49. The Council's opening submissions set out a number of factors that go to whether it is reasonable to have regard to, and place some weight on, a decision recently issued by the Court in relation to the same matter now being heard as part of a plan change hearing, including:
 - the relatively recent consideration by the Court of very similar issues;
 - the level of scrutiny by the Court in relation to the provisions and alternatives; and
 - the Council's intention to effectively integrate the plan change approach into the structure and style of the plan.
- 51. It was Mr Wakefield's submission that there are several reasons why placing reliance on PC49 should be approached with caution, namely:
 - Although PC49 was determined recently, it was determined by a Commissioner appointed by the Council and did not have Court scrutiny;
 - The Council has now notified and recommended a different planning approach for a range of matters across the PDP (both Stages 1 and 2), which it has justified in terms of Section 32 of the Act;

.

⁴⁸ Refer to Report 19.1, Section 2.1

^{49 4}Sight Consulting. Queenstown Lakes District Council Proposed District Plan: Assessment of Thresholds for Earthworks. September 2017

Reply Representations / Legal Submissions for the Council, dated 15 October 2018

• The proposed earthworks provisions in Chapter 25 do not "reinvent the wheel" for the entire approach to regulating earthworks. Instead, as noted by Mr Wyeth, the proposed provisions build on and seek to improve the operative earthworks provisions, in order to give effect to the new higher order directions included in Stage 1.

The Panel also notes here that the new higher order direction in the Proposed RPS has also become beyond challenge since PC49 was considered.

- 52. Mr Wakefield's legal submissions in reply were supported by reply evidence from Mr Wyeth⁵¹, who explained that the PDP has been developed in a different planning context to PC49. He considered it was timely for the Council to reconsider the earthworks provisions, including the exemption for SASZ in PC49, in the context of the Strategic Directions of the PDP. Mr Wyeth stated that the notified Chapter 25 provided considerable flexibility for ski areas, but he did not support a complete return to the approach in PC49.
- 53. We have considered the submissions from Ms Baker-Galloway and Mr Wakefield, and the evidence from Mr Wyeth. We agree that there is no legal bar to this Panel reconsidering the provisions in PC49. We accept the caution expressed by Mr Wakefield regarding relying heavily on the provisions of PC49, given it was decided by a Commissioner sitting alone, with little opposing evidence and, therefore, no need for the Commissioner to carefully weigh the evidence. We agree with Mr Wakefield that the evidence from Mr Wyeth and Mr Sunich set out the background research undertaken by the Council in preparing the notified Chapter 25, including a district-wide audit of earthworks management, and the Council's Section 32 evaluations of alternative approaches. On this basis, we are satisfied that the PDP can include earthworks provisions that are more stringent than those in PC49. Whether or not any particular provision is more appropriate than the equivalent in PC49 will be the subject of our evaluation of the evidence in terms of the statutory tests and Section 32 of the Act, as set out in the balance of this Report.

2. **SECTION 25.1 - PURPOSE**

- Other than from Mr Wyeth and Ms Kim Reilly from Federated Farmers of New Zealand Inc (Federated Farmers)⁵² (whom we refer to below), we did not hear any specific evidence on the amendments sought by submitters to the Chapter 25 Purpose. Mr Wyeth's evidence⁵³ addressed the specific amendments sought by some submitters⁵⁴. Resulting from his consideration of submissions, he recommended amendments and additions to the Chapter Purpose through the updated version attached to his Reply evidence (the Reply Version). He also included amendments resulting from his consideration of the Kāi Tahu submission that we have discussed earlier in this Report. We accept Mr Wyeth's evidence on these matters. We recommend his changes to the Chapter Purpose in the Reply Version be accepted, and the submissions accepted accordingly.
- 55. Ms Reilly lodged a statement of evidence in support of Federated Farmers' submission, although she was unable to attend the hearing to present this to us. Having read Mr Wyeth's evidence, Ms Reilly⁵⁵ supported the recommended addition from Mr Wyeth relating to smaller scale earthworks in rural areas. Federated Farmers' submission had also requested that reference to waterbodies be deleted from the Chapter Purpose. Ms Reilly's evidence

⁵¹ J Wyeth, Reply Evidence, section 14

⁵² Submission 2540

J Wyeth, EiC, paragraphs 20.21-20.29

⁵⁴ Submissions 2442, 2540 and 2457

⁵⁵ K Reilly, EiC

expressed concern at the Purpose referring to the impacts of earthworks on water quality. In her opinion, the ORC (through its Water Plan) sets out the water quality responsibilities of rural resource users, and she considered matters relating to water quality would be better addressed through the Water Plan alone. We have already discussed the inter-related roles of the ORC and the Council in managing the effects of earthworks activities. We have found this is a shared function and that Chapter 25 provides a more appropriate and effective method than reliance on the ORC's Water Plan alone for achieving the PDP's objectives. We do not consider this results in duplication with ORC processes, but rather they are complementary processes. We recommend that this aspect of the submission from Federated Farmers be rejected.

3. SECTION 25.2 - OBJECTIVES AND POLICIES

3.1 Introduction

- 56. The notified Chapter 25 included 2 objectives and twelve policies. Objective 25.2.1 and its five policies related to management of adverse effects from earthworks on the environment, landscape and amenity values. Objective 25.2.2 related to both recognising the benefits from earthworks for social, cultural and economic wellbeing of people and communities; as well as ensuring that people and communities are protected from adverse effects such as land stability and nuisance effects. Several of its seven policies referred to the latter aspect.
- 57. Mr Wyeth's evidence considered the amendments sought by submitters. He recommended⁵⁶ amendments to, and reconfiguring of, the notified objectives and policies through the updated versions of Chapter 25 attached to his evidence. We have considered his evidence, as well as the submissions themselves, and the evidence from submitters presented to us at the hearing. We have used the version attached to Mr Wyeth's Reply evidence as the basis for our consideration of the relevant submissions (the Reply Version).

3.2 Objectives - General

58. The notified Objectives 25.2.1 and 25.2.2 read as follows:

- 25.2.1 Objective Earthworks are undertaken in a manner that minimises adverse effects on the environment, and maintains landscape and visual amenity values.
- 25.2.2 Objective The social, cultural and economic well being of people and communities benefit from earthworks while being protected from adverse effects.
- 59. Mr Wyeth considered there would be benefits in terms of plan clarity from moving the direction in Objective 25.2.2, and its associated policies, relating to "protection of people and communities (and infrastructure)" to Objective 25.2.1. He considered this would assist with plan interpretation and implementation without changing the underlying intent and effect of the notified objectives and policies. Objective 25.2.2 and its remaining Policy 25.2.2.1, would then be clearly focussed on recognising the benefits of earthworks, addressing relief sought by several submitters⁵⁷. In the Reply Version, Objectives 25.2.1 and 25.2.2 read as follows:

-

J Wyeth, Section 42A Report, paragraphs 10.5-10.9

For example, the Real Journeys Group, the Treble Cone Group, and Submissions 2388, 2575, 2468 and 2462

25.2.1 Objective – Earthworks are undertaken in a manner that minimises adverse effects on the environment, protects people and communities, and maintains landscape and visual amenity values.

With eleven supporting policies, including relocated notified Policies 25.2.2.2 – 25.2.2.7.

25.2.2 Objective – The social, cultural and economic well being of people and communities benefit from earthworks.

With one remaining supporting Policy 25.2.2.1.

- 60. We accept Mr Wyeth's evidence on this reconfiguration. Subject to the specific wording amendments we discuss below, we recommend the reconfiguration of the objectives and policies included in the Reply Version of Chapter 25 be accepted and the submissions accepted accordingly.
- 61. Fish and Game⁵⁸ supported Objectives 25.2.1 and 25.2.2 and all supporting policies, requesting they be retained, on the basis that they provide an appropriate framework to protect environmental values, maintain landscape and visual amenity values, while also allowing people and communities to benefit from earthworks. We received evidence from Mr Paragreen on behalf of Fish and Game⁵⁹. We have previously referred to Mr Paragreen's evidence regarding recent examples of adverse effects from sediment discharges into waterways in the District from land development earthworks. It was his opinion that, at the moment, adverse effects on waterways from sediment discharge in Wanaka are not being "minimised" and are greater than they have ever been. He supported a strong approach to minimising adverse effects being taken through Chapter 25.
- 62. Support for both objectives and their policies also came from Queenstown Airport Corporation (QAC)⁶⁰ and Heritage New Zealand (HNZ)⁶¹. Mr John Kyle, on behalf of QAC, stated in his evidence⁶² that he generally supported the amendments suggested by Mr Wyeth and considered they would appropriately address the adverse effects of earthworks. Ms Denise Anderson gave evidence on behalf of HNZ. She expressed⁶³ general support for the revised chapter attached to Mr Wyeth's evidence. Her one outstanding matter did not relate to the objectives and policies. In her evidence for Federated Farmers, Ms Reilly also supported⁶⁴ Mr Wyeth's recommended amendments to Objectives 25.2.1 and 25.2.2.
- 63. The Oil Companies⁶⁵, Paterson Pitts⁶⁶ and Federated Famers⁶⁷ supported Objective 25.2.1 and requested it be retained. They considered it was appropriate for the objective to focus on minimising adverse effects of earthworks, rather than avoiding adverse effects, as this is not

Submission 2495

N Paragreen, Evidence, paragraphs 3-5

⁶⁰ Submission 2618

Submission 2446

J Kyle, EiC, paragraph 8.3.1

D Anderson, EiC, paragraph 5.2

⁶⁴ K Reilly, EiC, paragraphs 14 & 27

Submission 2484 lodged jointly by Z Energy Limited, BP Oil New Zealand Limited and Mobil Oil New Zealand Limited. The statement from Mr John McCall on behalf of the Oil Companies supported the recommendations of Mr Wyeth in relation to the objectives and policies.

⁶⁶ Submission 2457

⁶⁷ Submission 2540

possible in all instances. The New Zealand Transport Agency (NZTA)⁶⁸ supported Objective 25.2.2 and its policies (some of which Mr Wyeth transferred to Objective 25.2.1). Mr Anthony MacColl gave evidence for NZTA. He supported⁶⁹ Mr Wyeth's recommendations including his amendments.

On the basis that we generally recommend the objectives and policies contained in the Reply Version of Chapter 25 are accepted (subject to our specific considerations below), we recommend these submissions in support of the objectives and policies be accepted.

3.3 Objective 25.2.1

- 65. Remarkables Park Limited (RPL)⁷⁰ and Queenstown Park Limited (QPL)⁷¹ opposed the use of "minimise" in Objective 25.2.1 and requested that it be replaced with "avoid, remedy and mitigate". We have noted above the support for "minimise" from other submitters.
- 66. Legal submissions on behalf of RPL and QPL were presented by Ms Rachel Ward. It was her submission⁷² that the requirement to "minimise" adverse effects creates uncertainty for plan users, in that it requires a reduction of an adverse effects to an indeterminable level. Even a minor effect may be able to be minimised further. Council officers could challenge whether or not an effect is sufficiently minimised. She submitted that this provides a "quasi-avoidance" regime. Ms Ward supported the concept of "management" as being more appropriate, as it lies at the heart of the Act and involves weighing often conflicting considerations to determine, overall, an appropriate outcome in the circumstances.
- 67. Mr Timothy Williams gave evidence on behalf of RPL and QPL⁷³. In his opinion, the use of the words "minimise" and "protect" in Mr Wyeth's amended objective set too high a test, whereas "management" with "remediation or mitigation" would better reflect a practical and workable approach to earthworks. He acknowledged that "minimise" might be the most appropriate approach at a particular policy level, but not across the board at an objective level. He preferred the objective to refer to "manage effects on the environment ...".
- 68. Mr Wyeth responded to the legal submissions and the evidence of Mr Williams in both his Rebuttal and Reply evidence, in relation to both Objective 25.2.1 and Policy 25.2.1.2 (which we discuss later in this Report). Mr Wyeth disagreed⁷⁴ with Mr Williams that the word "minimise" precludes mitigation and remediation as management options for earthworks, as a range of actions to avoid, mitigate or remediate may be involved, so that the residual adverse effects are the smallest extent practical⁷⁵. It was Mr Wyeth's opinion⁷⁶ that the word "manages" does not provide sufficient clear direction as to how adverse effects of earthworks are intended to be managed. In his Reply evidence⁷⁷, Mr Wyeth noted that "minimise" is used in the Strategic Directions Chapters of the PDP, is supported by other submitters, and is used

⁶⁸ Submission 2538

⁶⁹ A MacColl. EiC, paragraphs 5.2-5.3

⁷⁰ Submission 2468

⁷¹ Submission 2462

Legal submissions from Rachel Ward, paragraphs 4.1-4.4

T Williams, EiC, paragraphs 5.1-5.6

⁷⁴ J Wyeth, Rebuttal Evidence, paragraph 6.3

J Wyeth, Section 42A Report, paragraph 9.10, where he provides the plain meaning of "minimise" being to reduce (something) to the smallest possible amount or degree.

J Wyeth, Rebuttal Evidence, paragraphs 6.4 & 6.7

⁷⁷ J Wyeth, Reply Evidence, section 15

in other national regional and district planning documents without (in his experience) creating the issues in practice suggested by Ms Ward and Mr Williams.

- 69. We have considered the evidence of Mr Williams and Mr Wyeth, and the legal submissions from Ms Ward, as to the use of the words "minimise" or "manage" in Objective 25.2.1. We agree with the evidence of Mr Wyeth that it is the role of an objective to express a clear direction or outcome, as to how adverse effects of earthworks are to be managed. We consider the use of the word "manage" does not provide this direction. It does not give any indication as to the purpose, outcome, extent or nature of the "management" required. We do not consider this is good practice wording for a plan objective.
- 70. In addition, we have considered the relevant Strategic Direction in Chapter 3. The relevant objectives and policies provide direction such as "avoid or minimise adverse effects on water quality"; "maintain/sustain/preserve or enhance life-supporting capacity and natural character (of waterbodies); "maintain or enhance water quality"; "protect Kāi Tahu values" Re consider these give a strong direction to Chapter 25 in relation to sediment generation and other adverse effects, including on water quality, landscape, natural character and Ngāi Tahu values. In order to implement the higher order strategic direction, we agree with Mr Wyeth that the objectives in Chapter 25 need to take this direction further by providing clarity as to the outcomes to be achieved. We do not consider that using the word "manage" in Objective 25.2.1 would achieve this direction, nor give sufficient certainty that the strategic direction in Chapter 3 would be achieved. We consider the wording recommended by Mr Wyeth to be more appropriate and more effective in achieving the higher order strategic objectives and policies of Chapter 3. We recommend it be accepted and the submissions from RPL and QPL be rejected.
- 71. Submissions from DoC⁷⁹ and the Real Journeys Group also sought wording amendments to Objective 25.2.1, however, we received no evidence from them on this matter. Accordingly, we accept Mr Wyeth's recommended wording for this objective in the Reply Version of Chapter 25, and recommend these submissions be rejected.

3.4 Policies 25.2.1.1, 25.2.1.3, 25.2.1.4 & 25.2.1.5

- 72. Submissions were received on these policies from a range of parties. However, apart from Mr Wyeth, we heard little evidence relating to them.
- 73. In her evidence for Federated Farmers, Ms Reilly supported⁸⁰ Policy 25.2.1.1. She supported its practical focus on minimising effects of earthworks, rather than avoidance, which she stated is not always achievable.
- 74. Ms Reilly also commented on Policy 25.2.1.3, which Federated Farmers sought to be deleted. She considered the wording of this policy "avoid, where practicable, or remedy or mitigate adverse visual effects of earthworks on visually prominent slopes, natural landforms and ridgelines", would entrap standard farming activities such as the maintenance or formation of farm tracks. She considered it would also require landowners to identify all "visually prominent slopes, natural landforms and ridgelines". As Ms Reilly was unable to attend the hearing, we were unable to question her further on this policy. Mr Wyeth responded to Ms Reilly in his Rebuttal evidence⁸¹. He noted that the policy only becomes a relevant

⁸⁰ K Reilly, EiC, paragraph 12-14

⁷⁸ Strategic Objectives 3.2.4.1, 3.2.4.3, 3.2.4.4, 3.2.5.1 & 3.2.7.1 and Strategic Policies 3.3.21 & 3.3.26

⁷⁹ Submission 2242

J Wyeth, Rebuttal Evidence, paragraphs 7.1-7,3

consideration when one of the earthworks standards is exceeded (for example: 1000m³ volume threshold in the Rural Zone) and a consent is required. We also note that the maintenance of existing tracks is specifically excluded from the application of the Chapter 25 by Rule 25.3.4.5g. It was Mr Wyeth's opinion that the assessment of effects required for a consent application would enable consideration of this policy without undue mapping or cost implications, or constraints on existing farming activities. We accept the evidence of Mr Wyeth. We agree this policy would not be relevant for farming activities that are exempt from consent requirements, such as maintenance of existing tracks, and earthworks less than 1000m³ in volume. We are not persuaded by Ms Reilly's evidence that it would result in unnecessary costs and consenting requirements for standard farming activities. We recommend that Federated Farmers' submission on Policy 25.2.1.3 be rejected.

75. Millbrook Country Club (Millbrook)⁸² requested that Policy 25.2.1.5 be amended to provide clarity and not repeat assessment matters. In his evidence for Millbrook, Mr John Edmonds stated⁸³ his view that the policy is unnecessary and provides no beneficial assistance or direction. Mr Wyeth agreed⁸⁴ in part that the policy is covered by the Assessment Matters in 25.8 or the other policies. However, he considered the policy still provides useful direction on the need to recognise both the constraints and opportunities of the site and surrounding environment when designing earthworks. We were not persuaded by Mr Edmonds' limited evidence on this policy and accept the evidence of Mr Wyeth that, although its usefulness is limited, it still provides helpful direction when considering resource consents for large-scale earthworks. We recommend this submission from Millbrook be rejected.

3.5 Policy 25.2.1.2

- 76. Policy 25.2.1.2 addresses management of the effects of earthworks on the valued resources of the District. From the Reply Version, it reads as follows:
 - 25.2.1.2 Manage the adverse effects of earthworks to avoid inappropriate adverse effects and minimise other adverse effects to:
 - a. Protect the values of Outstanding Natural Features and Landscapes;
 - b. Maintain the amenity values of Rural Landscapes;
 - c. Protect the values of Significant Natural Areas and the margins of lakes, rivers and wetlands;
 - d. Minimise the exposure of aquifers, in particular the Wakatipu Basin, Hāwea Basin, Wanaka Basin and Cardrona alluvial ribbon aquifers;

Advice note: These aquifers are identified in the Otago Regional Plan: Water for Otago 2004.

- e. Protect Māori cultural values, including wāhi tapu and wāhi tūpuna and other sites of significance to Māori;
- f. Protect the values of heritage sites, precincts and landscape overlays from inappropriate subdivision, use and development; and
- g. Maintain public access to and along lakes and rivers.
- 77. DoC⁸⁵ supported the policy and requested that it be retained as it would protect outstanding natural features and landscapes from adverse effects.

⁸² Submission 2295

J Edmonds, EiC, paragraph 14

J Wyeth, Section 42A Report, paragraphs 9.34-9.35

Submission 2242

- 78. The Real Journeys Group requested that the notified policy be amended to ensure the matters are identified as "values" rather than "resources", better reflecting the range of matters included in the policy. A number of submitters⁸⁶ requested that Policy 25.2.1.2 be amended to replace "protect" with "minimise" as they considered "protect" was overly restrictive. Similarly, Federated Farmers requested that "protect" be replaced with "maintain or enhance". Paterson Pitts requested that clause b. of the notified policy be amended by deleting the reference to other identified amenity landscapes, as it was unclear what landscapes were being referred to.
- 79. Having considered this group of submissions, Mr Wyeth agreed that the notified Policy 25.2.1.2 could be refined to better reflect the direction in Objective 25.2.1 and better align with sections 6 and 7 of the Act. He agreed with the suggestion from the Real Journeys Group to refer to the values of the resources, rather than the features themselves. He agreed with Paterson Pitts and amended the wording of clause b. to refer to Rural Landscapes which are mapped⁸⁷. In addition, Mr Wyeth recommended rewording the introductory lines of the policy to focus on managing adverse effects from earthworks, rather than protecting the identified valued resources themselves; and refining the first words of each clause to better align with the Act. Mr Wyeth's recommended amendments are included in the Reply Version set out above.
- 80. With the changes recommended by Mr Wyeth, Mr Henderson for the Treble Cone Group⁸⁸ and Ms Reilly for Federated Farmers⁸⁹ supported the amended wording of Policy 25.2.1.2.
- 81. As with his evidence on Objective 25.2.1, Mr Williams for RPL and QPL⁹⁰ supported restricting the wording of Policy 25. 2.1.2 to "Manage the adverse effects of earthworks.." (followed by the series of clauses) and removing the words referring to avoidance or minimising adverse effects. Mr Williams noted that the introductory wording of Policy 25.2.1.2 is followed by a number of sub-clauses dealing with specific identified valued resources, with varying degrees of management control for each. He considered the first part of the policy could be better worded to acknowledge the management of adverse effects, but then letting each of the sub-clauses address the particular degree of management. Mr Williams also pointed out that clause b. relating to amenity values of Rural Landscapes, and clause g. relating to public access, both included the words "maintain and enhance" in the notified policy. In his opinion, the use of "enhance" does not sit comfortably with a proposal for an earthworks activity, where typically it is the maintenance of amenity or public access that is to be achieved, and enhancement would be an unnecessary requirement. Mr Williams supported the deletion of the words "and enhance" from both of these clauses.
- 82. We have partly discussed Mr Wyeth's evidence in response to Mr Williams above, as it related to Objective 25.2.1. In that discussion, we agreed that the use of the word "manage" would not provide a clear direction or outcome as to how adverse effects of earthworks are to be managed. We also found that "manage" would not achieve the strong direction contained in the Strategic Objectives and Policies, nor give sufficient certainty that the strategic direction

Including the Treble Cone Group and associated Submissions 2377, 2381 & 2382; Submissions 2468and 2462)

We note that these are now mapped as Rural Character Landscapes in PDP (Decisions Version)

⁸⁸ R Henderson, EiC, paragraph 66

⁸⁹ K Reilly, EiC, paragraph 19

⁹⁰ T Williams, EiC, paragraphs 5.4-5.6

in Chapter 3 would be achieved. In addition, in relation to Policy 25.2.1.2, Mr Wyeth stated⁹¹ that the reference to "inappropriate adverse effects" (from the notified version of the policy) should be read in the context of the clauses that follow. In his view, these clauses provide added direction that inappropriate adverse effects are those effects that do not protect or maintain the values and areas referred to in those clauses, and that it is these adverse effects that should be avoided. Mr Wyeth considered this wording provides clearer direction than the wording recommended by Mr Williams. Mr Wyeth did, however, agree with Mr Williams about the reference to "enhance" in clauses b. and g., and recommended their deletion.

- 83. For the Real Journeys Group, Mr Farrell⁹² generally supported Mr Wyeth's recommended amendments to Policy 25.2.1.2, except he considered the word "help" should be added to the end of the introductory two lines, in order to prevent the policy being too onerous. Mr Wyeth did not agree⁹³ with Mr Farrell on this matter, stating that the inclusion of the qualifier "help" is unnecessary and would inappropriately 'water down' the policy. In his opinion, Policy 25.2.1.2 is intended to focus on protecting the values that contribute to the outstanding and significant nature of the District's features, landscapes and areas. He considered the structure of the policy, with the phrase "avoid inappropriate adverse effects and minimise other adverse effects" in the introductory lines, makes it clear that absolute avoidance of adverse effects is not required to protect these values. However, on reflection, Mr Wyeth considered that the use of the word "protect" (as notified) in relation to heritage sites, precincts and landscape overlays may be overly restrictive, and he recommended a qualification be added to clause f.
- 84. The remaining disagreements are between Mr Wyeth, Mr Farrell and Mr Williams. Otherwise, all the planning evidence and associated legal submissions support the amended wording for Policy 25.2.1.2 recommended by Mr Wyeth in the Reply Version.
- 85. The Panel has considered the evidence of Mr Williams and Mr Wyeth regarding this introductory wording for Policy 25.2.1.2. As we have stated above, we do not agree that just referring to the "management" of adverse effects would be effective in achieving Objective 25.2.1 or the higher order strategic objectives and policies of Chapter 3. In saying that, we also acknowledge Mr Williams' concern about interpreting the somewhat convoluted wording of Policy 25.2.1.2. We agree with Mr Wyeth that the reference to "inappropriate adverse effects" should be read in the context of the clauses that follow, meaning that inappropriate adverse effects are those effects that do not protect or maintain the values and areas, as referred to in the following clauses. It is our understanding that this is generally consistent with the way that similar wording has been interpreted in higher order planning documents, such as Policies 13 and 15 of the New Zealand Coastal Policy Statement. However, we consider the addition of the words "in a way that" at the end of the opening phrase of the policy would further clarify the connection between this opening phrase and the subsequent clauses, and allow it to be more readily interpreted in the way Mr Wyeth explained.
- 86. In relation to Mr Farrell's final suggested amendment, we did not find his evidence sufficiently detailed or persuasive and we prefer the approach of Mr Wyeth. We agree with Mr Wyeth that the structure and detailed wording of the policy has now been considerably improved from the notified version, and it is clear from the wording of the policy that absolute avoidance of adverse effects is not required to protect the identified values.

⁹¹ J Wyeth, Rebuttal Evidence, paragraphs 6.6-6.9

⁹² B Farrell, EiC, paragraphs 19-20

⁹³ J Wyeth, Rebuttal Evidence, paragraphs 4.1-4.3

87. As a result, we recommend that Mr Wyeth's recommended Policy 25.2.1.2 in the Reply Version is accepted, subject to minor rewording, and that the associated submissions are accepted, other than those from the Real Journeys Group, RPL and QPL which are accepted in part.

3.6 Objective 25.2.2

- 88. We have previously discussed most of the submissions on Objective 25.2.2, when we considered the reconfiguration of this objective and its associated policies, with Objective 25.2.1. We have recommended the reconfiguration of the objectives and policies included in the Reply Version be accepted and the submissions accepted accordingly. There are two remaining submissions on Objective 25.2.2 for us to consider.
- 89. Federated Farmers⁹⁴ supported Objective 25.2.2 in part, but requested the wording be amended to provide for "appropriate management" rather than "protection" from adverse effects. This aspect of the notified objective referred to "the wellbeing of people and communities" being "protected from adverse effects". Mr Wyeth's reconfiguration of this Objective resulted in this part being transferred to Objective 25.2.1, with the relevant wording being slightly reconfigured to read "Earthworks are undertaken in a manner that ... protects people and communities, ...". With the amendments from Mr Wyeth, Ms Reilly's evidence supported⁹⁵ the Reply Version of Objective 25.2.2.
- 90. Ian Dee⁹⁶ requested Objective 25.2.2 be strengthened to reduce the destruction of soil during earthworks. Mr Dee was concerned at the destruction of soil structure and physical properties that have taken thousands of years to form. He did not present evidence to us. Mr Wyeth addressed this submission but did not consider any amendments were needed as a result. We accept Mr Wyeth's evidence on this, and recommend this submission be rejected. We recommend that Objective 25.2.2 included in the Reply Version be accepted.

3.7 Policy 25.2.2.1

- 91. Following Mr Wyeth's recommended configuration, this would be the only policy remaining under Objective 25.2.2, focussing on enabling earthworks that are necessary to provide for the wellbeing of people and communities. In the Reply Version, Policy 25.2.2.1 read as follows:
 - 25.2.2.1 Enable earthworks that are necessary to provide for people and communities wellbeing, having particular regard to the importance of:
 - a. Nationally and Regionally Significant Infrastructure;
 - tourism infrastructure and activities, including the continued operation, and provision for future sensitive development of recreation and tourism activities within the Ski Area Sub Zones and the vehicle testing facility within the Waiorau Ski Area Sub Zone;
 - c. minimising the risk of natural hazards;
 - d. enhancing the operational efficiency of farming including maintenance and improvement of track access and fencing; and
 - e. the use and enjoyment of land for recreation, including public walkways and trails.
- 92. Several submissions⁹⁷, particularly those from the infrastructure companies, supported Policy 25.2.2.1 and asked that it be retained.

95 K Reilly, EiC, paragraph 27

⁹⁴ Submission 2540

⁹⁶ Submission 2327

⁹⁷ For example Submissions 2242, 2194, 2195, 2478, 2538, 2442 and 2540)

- A large number of submissions⁹⁸ requested that Policy 25.2.2.1 be amended to remove the 93. notified reference to being "Subject to Objective 25.2.1". In the notified version of this policy, Policy 25.2.2.1 was stated as being subject to Objective 25.2.1, such that the enabling of earthworks necessary to provide for the wellbeing of people and communities was subject to the direction in Objective 25.2.1 regarding the management of adverse effects from earthworks. Mr Wyeth agreed⁹⁹ with these submitters that the words "subject to Objective 25.2.1" should be removed from Policy 25.2.2.1. He stated that his understanding of the intent of the PDP, and from his experience in interpreting objectives and policies, is that all the relevant objectives and policies are to be read together, with appropriate weighting give to each depending on the subject matter and the level of direction given. In conjunction with his recommendations for reconfiguring the two objectives and their policies, Mr Wyeth considered that removing these words from Policy 25.2.2.1 would help ensure there is an appropriate balance between the policies under the two objectives. We accept the evidence on this matter from Mr Wyeth, with support from the evidence of Ms Reilly¹⁰⁰, Mr Henderson¹⁰¹ and Mr Farrell¹⁰². We agree with Mr Wyeth's understanding as to how the objectives and policies should be interpreted. We recommend that the words "Subject to Objective 25.2.1" be removed from the notified Policy 25.2.2.1, and that these submissions be accepted.
- 94. Millbrook sought further recognition of tourism infrastructure in Policy 25.2.2.1b., in particular that golf tourism be referred to. Mr Wyeth did not recommend any amendments as a result of this submission, and in his evidence, Mr Edmonds¹⁰³ accepted Mr Wyeth's recommended policy wording. We, therefore, recommend that this submission from Millbrook be rejected.
- 95. As a result, we recommend that the Reply Version of Policy 25.2.2.1 be accepted.

3.8 Policies 25.2.2.2 - 25.2.2.3 (renumbered in the Reply Version as Policies 25.2.1.6 - 25.2.1.11

96. Other than on the matter of relocating these policies under Objective 25.2.1, we received very little evidence regarding them. Transpower New Zealand Limited supported Policy 25.2.2.2; Paterson Pitts supported Policy 25.2.2.3; and Federated Farmers supported Policy 25.2.2.7. We accept the evidence from Mr Wyeth on these policies¹⁰⁴ and recommend they be retained in Chapter 25, but relocated to sit under Objective 25.2.1, as we have discussed earlier. We recommend these submissions in support be accepted.

3.9 Additional Objective and Policies focussed on Enabling Earthworks in SASZ

97. NZSki submitted that, in contrast to the ODP, notified Chapter 25 did not contain specific objectives and policies for the SASZs that support the notified exemptions from some of the rules for earthworks in those areas. The submission from NZSki provided recommended wording for a new objective and two supporting policies. Mr Wyeth¹⁰⁵ did not consider it was necessary or appropriate to include a specific set of objective and policies for earthworks in the SASZs. In his opinion, the Chapter 25 objectives and policies apply across the District and

For example: the Real Journeys Group; the Treble Cone Group and associated Submissions 2377, 2381 & 2382; and Submissions 2388, 2575, 2468, 2462 and 2295

⁹⁹ J Wyeth, Section 42A Report, paragraphs 10.16-10.17

K Reilly, EiC, paragraph 29

¹⁰¹ R Henderson, EiC, paragraph 66

¹⁰² B Farrell, EiC, paragraph 18

J Edmonds, EiC, paragraph 15

J Wyeth, Section 42A Report, paragraphs10.20-10.25

¹⁰⁵ J Wyeth, Section 42A Report, paragraphs 8.6 & 8.27

are focussed on managing adverse effects of earthworks regardless of the zone, which also provided for the benefits of earthworks. He recommended the submission from NZSki be rejected. We also note that Policy 25.2.2.1 includes specific recognition of the importance of "tourism infrastructure and activities, including the continued operation, and provision for future sensitive development of recreation and tourism activities in Ski Area Sub Zones. We consider this to be sufficient recognition of the importance of SASZs and the earthworks required for their continued operation and future development. Mr Dent gave evidence for NZSki. Having considered Mr Wyeth's opinion on this matter, Mr Dent agreed that the objectives and policies apply across the District and it is not necessary to add further provision to specifically identify the SASZs. We, therefore, recommend this submission be rejected.

4. SECTION 25.3 - OTHER PROVISIONS AND RULES

4.1 Overview

- 98. Section 25.3 includes a variety of general provisions and rules that apply within Chapter 25, including:
 - Cross-references to other Chapters of the PDP where earthworks are also addressed, with explanation as to how they relate to each other;
 - Advice notes regarding ORC provisions:
 - Other Advice notes drawing attention to other relevant matters, both within the PDP and from other documents or statutes;
 - General rules for earthworks associated with subdivision, including some exemptions;
 - General rules for earthworks within SASZs, including some exemptions;
 - How the volume and area of earthworks are to be calculated;
 - Exemptions for some earthworks within the Rural, Gibbston Character and Rural Lifestyle Zones within approved building platforms;
 - General exemptions from all rules and standards for earthworks associated with specified activities.
- 99. Before we consider the submissions on this section, the Panel notes that the format and headings for Section 25.3 are not consistent with the decided Stage 1 Chapters. A generally consistent approach was taken to these sections containing general provisions and rules, and this has not been picked up or recommended by the Council for these Stage 2 Chapters. We consider it would be beneficial for consistent understanding and interpretation of the PDP, if these sections in each Chapter were generally consistent. Accordingly, we have amended Section 25.3 in accordance with clause 16(2), without changing the intent and content of the Section.

4.2 Advice Notes

100. Mr Wyeth has recommended substantial changes to the layout and wording of the Advice Notes in Section 25.3 in response to submissions¹⁰⁶, or as minor or structural changes¹⁰⁷ that do not change the intent and effect of the provisions. These changes include:

- clarifying the paragraphs which describe the relationships between Chapter 25 and earthworks (and effects from earthworks) managed under Chapters 26, 30, 33 and 36;
- widening the range of activities listed as being subject to the Water Plan in the advice notes relating to the ORC's provisions;
- adding an advice note regarding recorded archaeological sites;

_

¹⁰⁶ The Real Journeys Group; the Treble Cone Group and associated Submissions 2377, 2381 & 2382; and Submissions 2194, 2195, 2478, 2442, 2497, 2618, 2446 and 2484

¹⁰⁷ In accordance with Clause 16(2)

- adding an advice note referring to the NES-PF which applies to earthworks associated with plantation forestry;
- rationalising the extensive list of notified advice notes into:
 - those that are district wide information as to how the provisions in the different Chapters relate to each other, moving these under 25.3.1 District Wide;
 - those that are truly Advice Notes for Chapter 25; and
 - those that are general rules (the calculation of earthworks volume and area), moving these under 25.3.3 General Rules.
- 101. We heard little evidence on these matters, other than from Mr Wyeth and Mr Sunich¹⁰⁸. In the main, Mr Wyeth recommended the submissions be accepted.
- 102. Mr Farrell¹⁰⁹ for the Real Journeys Group considered that Mr Wyeth's initial amendments (to the general rules clarifying the relationships between Chapters) were still unclear and suggested some further amendments. The Panel also questioned the wording suggested by Mr Wyeth in his Rebuttal version of Chapter 25. Mr Wyeth reconsidered this in his Reply evidence and made further amendments, which we now consider are sufficiently clear and precise.
- 103. We recommend these submissions be accepted and Mr Wyeth's amendments be generally adopted, although as we stated above, we have recommended changes to the format and headings for Section 25.3 for consistency with the decided Stage 1 Chapters.

4.3 General Exemptions (other than for SASZs)

- 4.3.1 Exemptions for Earthworks associated with Subdivision
- 104. The relationship between Chapter 25 and subdivision consent applications that involve earthworks under Chapter 27 is set out in General Rule 25.3.4.1 and in Rule 27.3.2.1 (which was varied through Stage 2). The notified Rule 25.3.4.1 provided exemptions for earthworks associated with controlled and restricted discretionary activity subdivisions from earthworks standards relating to volume (Table 25.2), cut and fill (Rules 25.5.16 & 25.5.17). Mr Wyeth explained that the rationale for this exemption (from the Section 32 Report) is that the effects from these aspects of earthworks can be managed as part of the overall assessment of subdivision design and construction, however, other standards (such as setbacks from waterbodies) should be complied with irrespective of the reason for the earthworks.
- 105. Submitters¹¹⁰ sought that the exemption for subdivision earthworks be widened to apply to all subdivisions, and to extend to other standards in Chapter 25; and that the related cross-references in both Chapters 25 and 27 should be clear and consistent. During questioning, the Panel also identified a number of issues associated with the relationship between the earthworks provisions in Chapter 25 and earthworks associated with subdivision.
- 106. Mr Wyeth¹¹¹ agreed with these submitters that the relationship between the two chapters, in terms earthworks associated with subdivision, is not clear and that the wording could be improved and made consistent between Chapters 25 and 27. Mr Wyeth considered this

In relation to the method for calculating earthworks volumes, T Sunich, EiC, paragraphs 6.13-6.14. No evidence was presented on behalf of the Treble Cone Group opposing Mr Sunich's opinion on this matter.

B Farrell, EiC, paragraph 21

The Treble Cone Group and associated Submissions 2377, 2381 & 2382; and Submission 2311

¹¹¹ J Wyeth, Section 42A Report, 8.28-8.47

relationship further in his Reply evidence¹¹². Given the limited scope available for amendments through the submissions, Mr Wyeth recommended minor amendments to Rule 25.3.4.1 to make a clearer distinction between subdivision consents under Chapter 27 and earthworks land use consents under Chapter 25. We accept Mr Wyeth's evidence on this matter. We recommend his amendments to Rule 25.3.4.1 and that these submissions be accepted. For the sake of consistency, we also recommend that the same, or closely similar, wording should be applied to Rule 27.3.2.1.

- 107. Mr Wyeth also agreed that all subdivisions, irrespective of the activity status, should be exempt from the volume, cut and fill standards, on the basis that there is no clear connection between the activity status and the need for compliance with these standards. We accept his evidence on this matter and recommend the submissions be accepted.
- 108. Mr Wyeth did not agree that subdivisions involving earthworks should be exempt from all earthworks standards. It was Mr Wyeth's preference that all Chapter 25 standards should be applied to earthworks associated with subdivision, including the volume, cut and fill standards. He referred to the evidence of Mr Sunich¹¹³ that it is established good practice throughout New Zealand to have a standalone set of earthworks rules to manage all earthworks activities through separate consent processes, irrespective of whether the earthworks are associated with subdivision or not. In his opinion, this recognises the unique set of effects from earthworks, that can occur at various stages of development. He also referred to Mr Sunich's recent review of erosion and sediment control practices for a cross-section of residential developments in the District, and that current practice was found to be limited and below best practice adopted elsewhere in New Zealand. However, Mr Wyeth acknowledged there was no scope in the submissions to apply all Chapter 25 standards to earthworks associated with subdivisions. Given his overall opinion, Mr Wyeth remained opposed to further exemptions for subdivisions. Mr Henderson gave evidence¹¹⁴ on this matter for the Treble Cone Group and associated submitters¹¹⁵. Having considered Mr Wyeth's evidence and his recommended amendments, he concluded that Mr Wyeth's amendments to Rule 25.3.4.1 were appropriate. We did not hear evidence from Streat Developments Limited on this matter and recommend its submission be rejected, with no further exemptions from the Chapter 25 standards being applied to earthworks associated with subdivision.

4.3.2 Exemptions for Forestry Earthworks in Open Space and Recreation Zones

109. Skyline¹¹⁶ requested that earthworks for forestry activities in the Open Space and Recreation Zones, including the Ben Lomond Sub-Zone, be exempt through Rule 25.3.4.5. Mr Dent gave evidence¹¹⁷ supporting this exemption, on the grounds that earthworks for this activity are able to be undertaken without consent via an approved Outline Plan under the existing designation for Ben Lomond; and that notified Chapter 38 provides for harvesting and management of forestry as a controlled activity in the Ben Lomond Sub-Zone with Council retaining control over earthworks (as well as soil erosion, sediment generation and run-off). In his opinion, making forestry earthworks a restricted discretionary activity in Chapter 25 defeats the purpose of the controlled activity status for the overall activity in Chapter 38.

¹¹² J Wyeth, Reply Evidence, section 9

T Sunich, EiC, paragraphs 4.2-4.4

R Henderson, EiC, paragraphs 72-74 & 93

Treble Cone Group and Submissions 2377, 2381 & 2382

Submission 2493

S Dent, EiC, paragraphs 111-117

- 110. Mr Jeffrey Brown provided rebuttal evidence, on behalf of ZJV (NZ) Limited (ZJV), to the evidence from Mr Dent on this matter. Mr Brown disagreed with Mr Dent that earthworks associated with forestry harvesting and management should be exempt from the earthworks rules and standards. In his opinion, the earthworks required for forest harvesting may involve large cuts and fills, on steep land, to create access for machinery. He considered this has the potential to adversely affect land resources and the other users of the Ben Lomond Reserve. He considered an assessment of the effects of earthworks should be a necessary component of the forestry harvesting consenting process.
- 111. In addressing the submission¹¹⁸, Mr Wyeth noted that rules relating to forestry activities in the PDP are now largely superseded by the National Environmental Standards for Plantation Forestry (NES-PF), which will manage earthworks, erosion and sedimentation associated with plantation forestry. Mr Wyeth acknowledged, however, these national standards would not apply in open space and recreation zones in urban areas (which he considered would include the Ben Lomond Sub-Zone). In his Rebuttal evidence¹¹⁹, Mr Wyeth stated that Mr Dent had provided no evidence to support this submission, either for the Ben Lomond Sub-Zone or for the Open Space and Recreation Zones as a whole. He retained his position that it is inappropriate to include specific exemptions for forestry earthworks in Rule 25.3.4.5.
- 112. We agree with Mr Wyeth that where a recently-introduced national regulation has established specific provisions for forestry earthworks, the PDP should not duplicate, and cannot circumvent, those national standards¹²⁰. Outside urban areas, the NES-PF now includes national rules relating to plantation forestry activities, which over-ride any provisions in the PDP. In other areas, or for forestry earthworks that fall outside the NES-PF, the PDP may include rules, and the NES-PF allows a plan to impose stricter rules in areas of outstanding natural features and landscapes and in significant natural areas.
- 113. We note that the Ben Lomond Sub-Zone falls substantially within an ONL. We consider that a full exemption from Chapter 25 for forestry earthworks in such an area would not be consistent with achieving the PDP's objectives and policies for ONL. The Section 32 Report prepared for the notified Chapter 25 considered the benefits and costs, effectiveness and efficiency of the notified range of exemptions in Rule 25.3.4.5. It stated that the exemptions are identified to facilitate small-scale activities that would have no, or only negligible, adverse effects. It concluded that the provisions would ensure that the effects from these activities are no more than minor and avoided as far as practicable. The rules were not considered to be overly-restrictive and commensurate with the sensitivity of the District's environment. We agree with Mr Wyeth that the evidence from Mr Dent is insufficient for us to consider¹²¹ an additional exemption for forestry earthworks in the Open Space and Recreation Zones or on Ben Lomond. We do not have evidence of the potential for adverse effects, and the costs and benefits involved, in order for us to properly assess their efficiency and effectiveness in achieving the relevant objectives and policies. We also agree with Mr Brown that such effects could be adverse on Ben Lomond. Accordingly, we recommend this submission from Skyline be rejected.

¹¹⁸ J Wyeth, Section 42A Report, paragraphs 8.67-8.71

¹¹⁹ J Wyeth, Rebuttal Evidence, paragraphs 5.19-5.21

We note that Mr Wyeth has recommended including an Advice Note in 25.3.3 referring to the NES-PF, which we agree is appropriate

¹²¹ In terms of s32AA of the Act

4.3.3 Other Exemptions

- 114. Various other submitters either supported the exemptions from the earthworks provisions contained in Rules 25.3.4.4 and 25.3.4.5, or sought additional exemptions. These are summarised in the evidence of Mr Wyeth¹²² and we will not repeat them here. Mr Wyeth responded to each of the requests for extended exemptions¹²³. In terms of smaller scale farming activities, he considered that the volume thresholds for earthworks in the Rural Zone are set at a level that would enable day-to-day farming activities without a consent being required. He agreed that there should be further clarification that the exemption for maintenance of existing tracks, also applies to recreational tracks / trails. He also noted that there are no volume limits, or cut and fill standards, for earthworks associated with the construction and maintenance of roads within a legal road. The remaining disagreements between Mr Wyeth and submitters related to exemptions for planting (in addition to riparian planting) and the scale of cut and fill exemptions for earthworks associated with fencing.
- Ms Fiona Black gave evidence¹²⁴ for the Real Journeys Group regarding the exemption sought 115. for planting. Notified Rule 25.3.4.5f. 125 provided an exemption from the earthworks rules for planting riparian vegetation. Ms Black requested that this be extended to all planting, and not just riparian. She gave an example, and photographs, of an extensive restoration project Real Journeys is undertaking at Walter Peak, planting over 12,000 native trees and shrubs, with more to come throughout the 115 ha property. It was her opinion that such restoration projects should be able to proceed without the need for resource consent for the earthworks. Mr Wyeth responded to this submission¹²⁶ stating that the submitter had not provided any clear reasons why earthworks associated with planting should be exempt from the earthworks rules and, in his opinion, there was no policy justification for doing so. He considered that the focus of the exemption should remain on riparian planting. Whilst we acknowledge the point raised by Ms Black, we do not consider we have sufficient information regarding the costs and benefits of making this change to be able to undertake an evaluation in terms of s32AA of the Act. We are mindful that large areas of the District are identified as ONLs and ONF's and that the implications of such a change for achieving the PDP's landscape objectives and policies would need to be carefully considered. Accordingly, we recommend that this submission be rejected.
- 116. Mr Williams gave evidence for QPL¹²⁷ regarding earthworks exemptions for the maintenance and construction of fence lines. Notified Rule 25.3.4.5m.¹²⁸ provided an exemption from the earthworks rules for fencing in the rural zones, provided any cut or fill does not exceed 1 metre in height and any land disturbance does not exceed 1 metre in width. Mr Williams sought that the provisos be extended to relax the 1 metre cut threshold, to a maximum of 2 metres width but not exceeding an average of 1 metre along the length of the fence line. He considered this would be a more practical and useful exemption. Mr Williams gave examples from fence lines QPL is developing on hill slopes on its property, where it is difficult to form an adequate bench for the fence line within a 1 metre width and where the 1m cut height is so restrictive as to largely prohibit the construction of new fences. As an alternative, Mr Williams suggested a controlled activity status for fencing that exceeds the exemption thresholds.

J Wyeth, Section 42A Report, paragraphs 8.48-8.58

ibid, paragraphs 8.59-8.66

F Black, EiC, paragraph 48

Rule 25.3.4.5e. in the Reply Version

J Wyeth, Section 42A Report, paragraph 8.66

T Williams, EiC, paragraphs 5.9-5.16

Rule 25.3.4.5l. in the Reply Version

- 117. Mr Wyeth responded to Mr Williams in his Rebuttal and Reply evidence. He considered the exemption for fencing in Rule 25.3.4.5 (from all Chapter 25 rules and standards) is appropriate and noted that fencing that exceeds the exemption is not prohibited and neither will it necessarily require a consent. Beyond the exemption threshold, if earthworks associated with fencing meet the earthworks volume threshold for the zone (1000m³ in the Rural Zone) as well as the other standards in Rule 25.5, it would not require a consent. With respect to the alternative controlled activity regime, Mr Wyeth expressed concern that this would require amendments to the earthworks volume, cut and fill thresholds in Tables 25.2 and 25.3, so that non-compliance is a controlled activity for fencing earthworks, whereas it is a restricted discretionary for all other earthworks. He considered this distinction would be difficult to justify from an effects' perspective, and on the evidence presented by Mr Williams.
- 118. Having considered the legal submissions and evidence on behalf of QPL and the responses from Mr Wyeth, we find that we agree with Mr Wyeth. We consider the notified exemption for fencing in Rule 25.3.4.5 is sufficient. We have not received sufficient justification from Mr Williams to satisfy us regarding the nature and scale of effects on the environment from a wider exemption (which would be from all Chapter 25 standards), or that it would be more appropriate (efficient or effective) in achieving the objectives and policies of Chapters 3 and 25, in particular Objective 25.2.1 and Policies 25.2.1.1 to 25.2.1.4. We accept Mr Wyeth's evidence that there is an appropriate pathway for fencing earthworks that do not meet the exemption, either as a permitted or restricted discretionary activity. In terms of the controlled activity approach, we received insufficient evidence from Mr Williams as to how this would be integrated into the Chapter 25 provisions, or how it would more appropriately achieve the relevant objectives and policies. We recommend that this submission be rejected.

4.4 Exemptions for Earthworks in SASZs

- As stated earlier in this Report, a group of submitters¹³¹, with interests in ski areas, made 119. general submissions seeking that SASZs be exempt from the earthworks rules in Chapter 25, particularly where the ski areas are located on conservation or public lands; or where there is overlap with controls from ORC. We have already found that Chapter 25 (subject to our specific recommendations for any amendments) provides a more appropriate and effective method for achieving the relevant Strategic directions of the PDP, compared with relying on controls and approvals from ORC or DoC, or under other Chapters of the PDP. We were satisfied that Chapter 25 does not result in unnecessary or undue duplication with ORC or DoC processes (or with other requirements of the PDP), but rather they complement each other. We consider there would be a significant risk from not including controls over earthworks in the PDP (and relying on those alternative processes) in terms of adverse effects on water quality, landscape, natural character, biodiversity and amenity values (amongst other adverse effects). We are also satisfied that the PDP can include earthworks provisions that are more stringent than those in PC49, which provided a wide-ranging exemption from earthworks rules for SASZs.
- 120. We now turn to whether or not a full exemption for earthworks within SASZs, from all rules and standards in Chapter 25, is more appropriate than the partial exemption included in Rule 25.3.4.2 of the notified chapter¹³². We evaluate the evidence on these alternatives in terms

¹²⁹ J Wyeth, Rebuttal Evidence, paragraphs 6.10-6.12

¹³⁰ J Wyeth, Reply Evidence, section 16

¹³¹ Submissions 2454, 2493, 2466, 2494, 2581, 2492, 2373, 2384 and 2376

Rule 25.3.4.2 of the Notified Chapter provided an exemption for earthworks within the SASZ from all rules and standards except Rules 25.5.12 to 25.5.14, that control erosion and sediment, deposition of material on roads, and dust; Rule 25.5.20, setbacks from waterbodies; and Rule 25.5.21, exposing

of the statutory tests and Section 32 of the Act, bearing in mind that we have already found that controls through the ORC Water Plan, DoC approval processes and/or rules in other chapters of the PDP do not provide appropriate alternatives.

- 121. Mr Wyeth¹³³ provided a summary of the submissions received on Rule 25.3.4.2. We will not repeat that here, other than to note that DoC¹³⁴ supported the notified exemptions for SASZs in this rule, and the submissions seeking a wider exemption came predominantly from NZSki, the Real Journeys Group and the Treble Cone Group. The evidence and legal submissions from these submitters focussed predominantly on the alternative approaches we have already considered. Mr Henderson's evidence for the Treble Cone Group¹³⁵ on this matter supported the exemption for SASZs, on the basis of inefficient duplication of process with ORC, DoC and/or other PDP controls. Mr Farrell's evidence for the Real Journeys Group¹³⁶ on this matter focussed only on the matter of overlapping QLDC and ORC responsibilities. NZSki's submission was specific that an exemption for earthworks in a SASZ should only apply within public conservation land administered by DoC. Accordingly, Mr Dent's evidence¹³⁷ predominantly focussed on overlap with DoC approval processes¹³⁸. We have considered this evidence earlier in this Report and have not considered it further here.
- 122. We have considered the legal submissions on a full exemption for SASZs from Ms Baker-Galloway, on behalf of the Real Journeys Group and the Treble Cone Group, these submissions being very similar¹³⁹. Ms Baker-Galloway informed us that the exception from earthworks rules and standards in SASZs is intended to recognise the benefits of earthworks for the continued operation and development of ski areas, and the substantial contribution ski fields make to the social and economic well being of the District. She stated that earthworks are a necessary part of the development and ongoing operation of these areas, and that the exemption should be broad enough to enable and encompass all earthworks likely to be undertaken during the operation of modern ski-fields, which are now year-round alpine resorts. She pointed to some 'unique' factors relating to earthworks in SASZs, such as the need to undertake earthworks near waterbodies for snow making, reservoirs, diversion of streams, etc.
- 123. As we mentioned earlier, Ms Baker-Galloway referred us to case law which supports a less restrictive regime that meets the purpose of the Act and the objectives of a Plan. She also pointed to inefficiencies, in terms of drafting difficulties, uncertainty, potential costs and issues with enforcement, if the notified standards are applied within SASZs, making this level of regulation unnecessary and a complete exemption more appropriate.
- 124. With respect to dust controls in SASZs under Standard 25.5.14, it was Mr Dent 's evidence¹⁴⁰ that there are no operational issues relating to dust at NZSki's ski fields. The ski fields are generally located above 1300 masl and there are no sensitive receivers immediately adjacent

groundwater. We note, however, that Mr Wyeth has recommended deleting Rule 25.5.13, relating to deposition of material on roads, and this rule is shown as deleted in the Reply Version.

¹³³ J Wyeth, Section 42A Report, paragraphs 8.3-8.13

Submission 2242

R Henderson, EiC, paragraphs 88-91

B Farrell, EiC, paragraph 22

¹³⁷ S Dent, EiC, paragraphs 48-65, 84-97

We have considered Mr Dent's evidence relating to dust management within SASZs, Sean Dent, EiC, paragraphs 77-83

Legal Submissions from Maree Baker-Galloway on behalf of the Real Journeys Group, paragraphs 16-20; and on behalf of the Treble Cone Group, paragraphs 6-12

S Dent, EiC, paragraphs 77-83

to these SASZs that would typically be affected by nuisance effects from dust emissions beyond the SASZ boundaries. He considered the application of this standard would only ever be retrospective and would result in enforcement difficulties. We discuss this further later in this Report when we evaluate the specific wording of this Standard.

- 125. Mr Nigel Paragreen presented a written statement¹⁴¹ to the hearing on behalf of Fish and Game and answered questions from the Panel. As we noted earlier, Fish and Game had supported the Council's stricter approach to earthworks management through Chapter 25. The Panel asked Mr Paragreen about his experience with earthworks management within SASZs and the potential for adverse effects on the environment. He informed us that he was assessing a couple of applications relating to ski fields at the time of our hearing. He considered that earthworks associated with ski fields do have the potential for significant effects in the high country. He stated that the areas involved contain very sensitive ecosystems that merit protection under the Act and the PDP. On behalf of Fish and Game, he expressed his opposition to the Council having no involvement with managing earthworks in SASZs through the PDP.
- 126. Mr Wyeth responded to these submissions and the evidence. In his Section 42A Report¹⁴² he stated that he did not dispute the substantial contribution from ski fields to the social and economic wellbeing of the District, and that earthworks are a necessary part. As a result, he considered it was appropriate for the PDP to enable development and a range of activities within the SASZs, as recognised through the Chapter 21 Rural Zone provisions for SASZs. In terms of earthworks, he considered an enabling approach is achieved through exempting earthworks in SASZs from the majority of rules and standards in Chapter 25. He considered the exemptions from the volume, area, cut and fill thresholds provide considerable flexibility to ski field operators, recognising that the volume of earthworks required at ski fields can be significant, but that adverse effects can largely be internalised within the SASZs. However, Mr Wyeth could see no compelling reason why earthworks within SASZs should be exempt from standards that are designed to manage and minimise the adverse effects of earthworks that may extend beyond the sub-zones or to sensitive areas, including riparian areas and waterbodies. In his opinion, these are standards that should apply equally throughout the District, regardless of the zone or activity involved.
- 127. Mr Wyeth pointed us to the purpose of SASZs in Chapter 21 Rural, which refers to effects of development within the SASZs being cumulatively minor. He considered there is a risk that exempting all earthworks within the SASZs from all rules and standards in Chapter 25 may result in adverse effects that are cumulatively more than minor, or which extend beyond the boundary of these areas or into sensitive areas.
- 128. Mr Wyeth also referred¹⁴³ to the Section 32 Report that sets out the rationale for the approach to SASZs. It states that the notified option permitted earthworks for activities within SASZs, except where there is potential for environmental effects on water bodies and roads. As we noted earlier in relation to earthworks in Open Space and Recreation Zones, the Section 32 Report concluded the provisions are both effective and efficient, with the levels of control commensurate with the sensitivity of the environment, and that they would ensure the effects from these activities are no more than minor and avoided as far as practicable.

N Paragreen, Evidence

J Wyeth, Section 42A Report, paragraphs 8.14-8.19

¹⁴³ J Wyeth, Section 42A Report, paragraph 8.2

- 129. We have considered the evidence before us, the legal submissions and our previous findings regarding alternative approaches to managing effects within the SASZs. Like Mr Wyeth, we do not dispute the substantial contribution from ski fields to the social and economic wellbeing of the District, and that earthworks are a necessary part of their ongoing operation and development. We consider that the considerable flexibility provided in notified Chapter 25, with exemptions from the majority of the rules and standards for earthworks in SASZs, appropriately recognises the scale of earthworks required in ski areas and that their adverse effects can, for many aspects, be managed internally or though the consents required for activities in the SASZs under the Rural Zone provisions. However, we agree with Mr Wyeth that we have received no evidence from the submitters which provides compelling justification for exempting earthworks within SASZs from standards that are designed to manage and minimise the adverse effects of earthworks that may extend beyond the sub-zones or to sensitive areas, including riparian areas and waterbodies.
- 130. We agree with Mr Wyeth and Mr Paragreen that the SASZs are located in sensitive alpine environments and in the heads of water catchments, where management of erosion, sediment runoff and water quality are important, as well as management of effects on landscape and natural character and biodiversity values. We have referred earlier in the Report to the significance the PDP places on protecting the values associated with the District's lakes and rivers. The Strategic Directions include numerous objectives and policies which seek to protect the District's natural environments, ecosystems, natural character and nature conservation values of waterways, outstanding natural landscapes and natural features, and Ngai Tāhu values. We have found these give a strong direction to Chapter 25, in terms of the Council's obligations for managing the effects of earthworks. This is reflected in the objectives and policies for Chapter 25 which apply across the District, seeking to ensure that adverse effects on the environment are minimised, landscape and visual amenity values maintained, and people and communities protected, whilst enabling earthworks that are necessary to provide for the well being of people and communities.
- 131. We consider there would be a significant risk if no controls over earthworks in SASZs were included in Chapter 25, in terms of adverse effects on water quality, landscape, natural character, biodiversity and amenity values (amongst other adverse effects). We are not satisfied on the evidence before us that having no controls over earthworks in SASZs would be effective in achieving the relevant strategic and rural objectives and policies. We are satisfied that Chapter 25 contains appropriate flexibility for earthworks within SASZs, to enable their ongoing operation and development, and in a manner that recognises their importance to the well being of people and communities in the District. We do not consider that compliance with important District-wide environmental standards relating to erosion and sediment control, dust management, setbacks from waterbodies, and groundwater would result in unnecessary or undue inefficiencies. We consider that Chapter 25 (subject to our specific recommendations for amendments) provides a more appropriate and effective method for achieving the relevant Strategic directions of the PDP and the objectives of Chapter 25. We, therefore, recommend the submissions seeking full exemption from all earthworks rules in the SASZ be rejected.

5. **SECTION 25.4 RULES – ACTIVITIES**

132. Chapter 25 includes Table 25.1, which lists different earthworks activities and their activity status. Rule 25.4.1 provides for most earthworks, that comply with the standards in Tables 25.2 Maximum Volumes and 25.3 Standards, as permitted activities. Earthworks that do not comply with the maximum volume standards in Table 25.2 are specified in Rule 25.4.2 as

restricted discretionary activities¹⁴⁴. The activity status for not complying with each standard in Table 25.3 is specified in that table (in the Reply Version, they are all restricted discretionary activities). Table 25.1 also lists a small number of specific earthworks activities that are not permitted in accordance with Rule 25.4.1, including earthworks associated with cleanfill facilities and landfills; earthworks that affect sites of significance to Kāi Tahu or heritage features and settings; and earthworks within identified sites of Kāi Tahu importance.

- 133. Federated Farmers¹⁴⁵ requested the activity status for earthworks for the construction or operation of a landfill is changed from discretionary to restricted discretionary activity in Rule 25.4.4. Ms Reilly addressed this in her evidence for Federated Farmers¹⁴⁶. She noted that both cleanfill and landfill are important in the rural areas for the cost-effective disposal of clean waste. She considered that any concerns regarding control would be covered by the matters of discretion in Section 25.7 and did not accept that discretionary activity status was required to address the management of potential adverse effects. Mr Wyeth responded to this submission, stating that landfills introduce contaminants and a range of adverse effects that need to be considered and managed on a case-by-case basis. It was his opinion that this is best achieved through a discretionary activity resource consent process. We agree with Mr Wyeth that landfills can have a wide range of potential adverse effects, that require broad consideration, and their appropriateness depends on their scale, purpose, location and management. Landfill covers a much wider range of activities than on-farm disposal facilities for clean waste, as referred to by Ms Reilly. We agree with Mr Wyeth that the management of landfills, and the earthworks associated with their construction or operation, are appropriately addressed as a discretionary activity as proposed in Chapter 25. We note that this is consistent with the discretionary activity status applied to a landfill activity¹⁴⁷ itself in Chapter 30 Energy and Utilities. We recommend that this submission is rejected.
- 134. Heritage New Zealand¹⁴⁸ and the Real Journeys Group both sought amendments to Rule 25.4.5 relating to earthworks that affect sites of significance to Kāi Tahu or heritage features and settings. Mr Wyeth responded to those submissions in his Section 42A Report¹⁴⁹ and recommended changes to this rule which satisfied the submitters¹⁵⁰, other than one outstanding matter addressed in evidence by Ms Denise Anderson for Heritage New Zealand¹⁵¹. This appears to have been a misunderstanding by Mr Wyeth as to the specific relief sought by Heritage New Zealand regarding earthworks within the setting or extent of place of a listed heritage feature in Chapter 26.8. Mr Wyeth addressed Ms Anderson's concern in his Rebuttal evidence¹⁵² and the Reply Version now includes the wording she suggested. We recommend that this submission from Heritage New Zealand be accepted.

In the Reply Version of Chapter 25 attached to Mr Wyeth's Reply evidence

Submission 2540

K Reilly, EiC, paragraphs 37-40

Within the definition of "waste management facilities"

Submission 2446

¹⁴⁹ J Wyeth, Section 42A Report, paragraphs 11.46-11.51

D Anderson, EiC, paragraph 5.2; B Farrell, EiC, paragraph 18

D Anderson, EiC, paragraphs 5.3-5.8

J Wyeth, Rebuttal Evidence, section 8

6. SECTION 25.5 RULES – STANDARDS

6.1 Table 25.2 Maximum Volume

6.1.1 Overview of Issues

135. Following the analysis from Mr Wyeth and Mr Sunich on behalf of the Council, and their recommended amendments to Table 25.2 contained in the Reply Version, the only matters where we had conflicting evidence between submitters and the Council's witnesses related to requests by Millbrook Country Club¹⁵³ regarding the Millbrook Resort Zone (MRZ) (Rule 25.5.5) and Skyline¹⁵⁴ regarding the Ben Lomond Sub-Zone of the Informal Recreation Zone (Rule 25.5.1).

6.1.2 Millbrook Resort Zone

- 136. Millbrook requested amendments to the maximum volume thresholds applying to different areas within the MRZ, as shown on the Millbrook Structure Plan. The maximum volume in the notified Chapter 25 was 300m³ across the zone. Millbrook considered it would be more efficient and practical to create a separate rule for the MRZ with separate thresholds for the different areas within the zone, as is provided for the Jacks Point Zone. Millbrook sought an increased maximum volume threshold to 500m³ for several areas, and no threshold to apply to the Golf Course and Open Space, Recreation Facilities and Helipad Activity Areas. The submission pointed out that golf holes need to be regularly re-conditioned or re-routed and the golf resort needs to continue operating while the earthworks are undertaken effectively and efficiently.
- 137. Mr John Edmonds gave evidence on this matter on behalf of Millbrook¹⁵⁵. He was satisfied with Mr Wyeth's recommendation to increase the maximum volume to 500m³ across all the MRZ activity areas. However, he continued to remain concerned at the inequity between Millbrook and Jacks Point where the maximum volume threshold was notified as 1000m³ in the Open Space and Landscape areas and no limit within some other subzones (including the Golf Course). Mr Edmonds stated that the MRZ has always been exempt from earthworks rules, both in the operative plan, and the plan amended by Variation 8 or Plan Change 49. Unlike Mr Wyeth, Mr Edmonds did not find any rationale for distinguishing the situation at Jacks Point from that at Millbrook, and noted that the MRZ and the Jacks Point Zone (JPZ) were bundled together for the purpose of Chapter 31 Signage¹⁵⁶.
- 138. In relation to the Golf Course and Open Space, Recreation Facilities and Helipad Activity areas, Mr Wyeth responded to the submission and to Mr Edmonds' evidence in his Section 42A Report¹⁵⁷ and Rebuttal evidence¹⁵⁸. He noted that the earthworks volume thresholds for the JPZ in Chapter 25 had been carried over from the notified PDP Stage 1 Chapter 41 for JPZ, by way of a PDP Stage 2 Variation to Chapter 41, with no change in the maximum volume thresholds within the activity areas. Mr Wyeth expected that the earthworks volume limits for the different activity areas at Jacks Point would have been specifically considered as part of preparing Chapter 41. No earthworks limits were included in the notified Chapter 43 for the MRZ in Stage 1 of the PDP.

Submission 2295

Submission 2493

J Edmonds, EiC, paragraphs 16-23

Our recommendations on Chapter 31 mean that, in large part, the provisions relating to Jacks Point Zone are not the same as those for Millbrook Resort Zone.

¹⁵⁷ J Wyeth, Section 42A Report, paragraphs 12.38-12.41

¹⁵⁸ J Wyeth, Rebuttal Evidence, section 9

- 139. Mr Wyeth did not consider an unlimited earthworks threshold was appropriate for the golf course and other open space and recreation areas in the MRZ, given the outcomes sought for the zone and its location adjacent to the Wakatipu Basin Rural Amenity Zone (WBRAZ) which has a maximum volume threshold for earthworks of 400m³. In the interests of ensuring the adverse effects of larger scale earthworks are appropriately managed, and limiting the number of sub-zones and activity areas in Table 25.2, Mr Wyeth recommended the 500m³ maximum volume threshold continue to apply across the whole MRZ.
- 140. We are not persuaded by Mr Edmonds' evidence that there is any direct relationship between the earthworks volume thresholds for the JPZ and the MRZ. That they both contain golf courses, as well as houses and other facilities, and were both established by plan changes to the ODP, is not sufficient to convince us that the approach must be the same in both areas. We did not receive evidence from Mr Edmonds that supported similar approaches to managing the environmental effects in each zone, or in achieving the outcomes sought for each zone and their surroundings. There were no submissions before this Panel regarding the earthworks volume limits in the golf course and open space areas at Jacks Point, so we have not been required to turn our minds to the appropriateness of the thresholds that have been brought over from the notified Stage 1 of the PDP. Accordingly, we do not consider the limits for Jacks Point are relevant to our consideration at Millbrook.
- 141. The Stream 14 Hearings Panel heard evidence relating to the water quality of Mill Creek and Lake Hayes and associated effects from development it the catchment. Its findings are contained in section 2.8 of Report 18.1 and have relevance to our consideration of appropriate earthworks provisions at Millbrook. It found that water quality monitoring for Lake Hayes and Mill Creek reported consistent exceedances of nutrient related water quality limits in the Water Plan. Significant land disturbance activities in the Lakes Hayes Catchment have likely resulted in sediment being transported into Mill Creek during heavy rainfall events. In its view, further degradation of Lake Hayes as a result of subdivision and development is to be avoided. That Panel considered there is evidence that the earthworks provisions of the ODP are not working effectively to control earthworks effects on water quality in the Lake Hayes Catchment, and noted it will be a matter for the Stream 15 Hearings Panel to determine whether it is possible to put a more effective regime in place through Chapter 25.
- 142. We have received no evidence from Mr Edmonds that having no maximum volume thresholds for these areas at Millbrook would be more effective in avoiding further degradation of Lake Hayes; nor that it would be appropriate to enable management of adverse environmental effects that achieve Objective 25.2.1, and the objectives and policies of the MRZ which recognise its sensitive values and the importance of reducing contaminants entering Mill Creek. We recommend that Mr Wyeth's recommendations for the MRZ as a whole be accepted (and that part of the submission from Millbrook), but that the submission from Millbrook seeking no threshold for the golf course and open space areas be rejected.

6.1.3 Ben Lomond Sub-Zone

143. Skyline requested that a specific maximum volume threshold of 1000m³ be included for the Ben Lomond Sub-Zone of the Informal Recreation Zone. In the notified Chapter 25, all Open Space and Recreation Zones were included in Rule 25.5.1 of Table 25.2, with a maximum volume threshold of 100m³. The submission noted that the ODP permits earthworks between 300 – 1000m³ within the Ben Lomond Sub-Zone, depending on the zoning of High Density Residential Zone or Rural Zone. Skyline did not consider there was any evidence of inappropriate landscape and visual effects to justify changing the threshold from that in the

- ODP. ZJV¹⁵⁹ also lodged a submission in relation to the earthworks provisions for the Open Space and Recreation Zones, supporting the notified provisions.
- 144. Mr Sean Dent gave evidence on this matter on behalf of Skyline¹⁶⁰. Mr Dent acknowledged that the Ben Lomond Sub-Zone is within an identified ONL, but also stated that there is no specific evidence from the Council to demonstrate that the earthworks limits in the ODP are resulting in inappropriate landscape modification and visual effects. Mr Dent referred us to resource consents that have been granted to Skyline to carry out earthworks in the sub-zone in excess of 1000m³. In his opinion, the granting of these consents for rather substantial earthworks on a non-notified basis indicates that the sub-zone has the ability to absorb earthworks of a more significant volume than 100m³ per annum as a permitted activity in Table 25.2. Mr Dent also referred to the provisions for the Ben Lomond Sub-Zone, which contemplate further development within a more enabling planning framework than in other parts of the Informal Recreation Zone. He considered the 100m³ threshold to be too restrictive in that context.
- 145. Mr Jeffrey Brown gave evidence on earthworks within the Ben Lomond Sub-Zone on behalf of ZJV¹⁶¹. However, his evidence was confined to earthworks associated with forestry harvesting and management which we have addressed earlier in this Report. Mr Brown did not provide us with evidence relating to the maximum volume threshold for earthworks in this sub-zone.
- 146. Mr Wyeth responded to the submission and to Mr Dent's evidence in his Section 42A Report¹⁶² and Rebuttal evidence¹⁶³. Mr Wyeth noted that a threshold of 1000m³ would provide a significantly more lenient earthworks limit in the Ben Lomond Sub-Zone than in Open Space and Recreation Zones elsewhere in the District. He did not consider this was preferable in the interests of plan clarity and consistency. He did not find anything in the submission that supported an operational need for the increased earthworks threshold, or that demonstrated it would not result in adverse effects beyond the site.
- 147. Mr Wyeth disagreed with Mr Dent that the granting of resource consents (including the notification basis) was justification for increasing the threshold. He stated that a key function of the earthworks volumes in Table 25.2 is to define an acceptable threshold to trigger the need for resource consents when there is a risk of significant adverse effects. The resource consents then ensure that the potential for adverse effects is subject to proper assessment, control and monitoring where necessary via consent conditions. Mr Wyeth considered that this is quite distinct from the tests for notification in the Act.
- 148. The Panel noted the somewhat unusual situation with the zoning of this area throughout the course of Stage 1 and 2 of the PDP, and the consequences of this for the earthworks rules. In Stage 1 of the PDP, the area now proposed to be Ben-Lomond Sub-Zone was predominantly included within the Rural Zone. If this zoning had remained, the maximum volume threshold for earthworks from Table 25.2 would have been 1000m³. However, the Rural Zone was not confirmed over this land in the Council's decisions on Stage 1 as, in the meantime, the Stage 2 provisions had been notified. Stage 2 of the PDP introduced a new zoning for this area under Chapter 38, Open Space and Recreation Zones. The Ben Lomond land was included within the Informal Recreation Zone, and the Ben Lomond Sub-Zone. The maximum volume threshold

Submission 2485

S Dent, EiC, paragraphs 104-110

¹⁶¹ J Brown, Rebuttal Evidence, paragraph 4

¹⁶² J Wyeth, Section 42A Report, paragraphs 12.50

¹⁶³ J Wyeth, Rebuttal Evidence, paragraphs 5.22-5.24

for earthworks in all parts of the Open Space and Recreation Zones then became 100m³, a combined effect of the change of zoning from the notified Stage 1 and the introduction of the Earthworks Chapter 25 in Stage 2.

- 149. The Panel accepts that this situation will have arisen for all land now zoned under Chapter 38, where different earthworks provisions may apply under Stage 2 from those applicable under the Stage 1 PDP zoning. All of the land in the Open Space and Recreation Zones is administered by the Council and predominantly designated as "Reserve". The Council is commonly the main user and developer of the land in those zones. However, in the case of the Ben Lomond Sub-Zone, as Mr Dent has pointed out, there are multiple commercial users within this sub-zone, where further development is contemplated within a much more enabling planning framework than in other parts of the Informal Recreation Zone. Those users are reliant on the underlying zoning for this land, rather than the designation, and have been affected by the change of notified zoning from Rural to Informal Recreation. In this instance, the change of zoning has also affected the earthworks provisions that apply through Chapter 25. We consider we need to examine the basis for the change to the earthworks threshold, as a result in the change of zoning from Rural in Stage 1 to Informal Recreation in Stage 2.
- 150. We have considered the Section 32 Reports prepared by the Council for the notified Chapters 25 and 38, and relevant evidence provided by the Council.
- 151. The Section 32 Report for Chapter 25¹⁶⁴ did not refer to the volume thresholds for specific zones in its evaluation of costs and benefits / effectiveness and efficiency of the proposed and alternative options. The attached report from 4Sight Consulting¹⁶⁵ provided technical analysis to assist the Council's decision as to an appropriate area threshold for earthworks (which are in addition to the volume thresholds in Table 25.2). That report did not evaluate the appropriate volume thresholds.
- 152. While the Section 32 Report for Chapter 38¹⁶⁶ did not refer specifically to the consequential changes arising through Chapter 25, it did recognise that the notified option would be a significant change from the ODP, with the rezoning of open space and recreation areas into specific zones and subzones, future removal of the designations, and establishing a specific rule framework for each zone. The costs and benefits / effectiveness and efficiency evaluation of the proposed option identified costs from the implementation of a new framework; but overall benefits for users; greater efficiency, clarity and certainty as to outcomes for each open space and recreation area; and a zoning hierarchy for open spaces that better reflects their use, significance and sensitivity. For the Ben Lomond Sub-Zone, in particular, the Chapter 38 Section 32 Report states that the overall suite of rules achieve an appropriate balance between providing a degree of certainty and foreshadowing what could be undertaken with the subzone, while still providing adequate scope to address the actual and potential adverse effects of activities.
- 153. Mr Sunich, a Senior Environmental Consultant at 4Sight Consulting, provided technical advice to the Council, and evidence on behalf of the Council to the Stream 15 hearing, in relation to the maximum volume thresholds. Mr Sunich has expertise in erosion and sediment

Queenstown Lakes District Proposed District Plan, Section 32 Evaluation, Stage 2 Components October 2017, for Earthworks

⁴Sight Consulting. Queenstown Lakes District Council Proposed District Plan: Assessment of Thresholds for Earthworks. September 2017

Oueenstown Lakes District Proposed District Plan, Section 32 Evaluation, Stage 2 Components October 2017, for Open Space and Recreation Zones

management, stormwater quality management and integrated catchment management planning. The evidence from Mr Sunich¹⁶⁷ was that the general approach to setting permitted activity thresholds is to define a level which can be reasonably expected to accommodate and enable most building or land use requirements within each zone, without needing a resource consent. However, he considered this may not always be possible due to the sensitivity of some activities and the receiving environment. Mr Sunich stated that the Council had generally carried over the maximum volume thresholds from the ODP earthworks chapter. This indicated to him that the Council was generally comfortable with how the ODP earthworks chapter is being implemented in relation to volume thresholds. He noted that this is reflected in the limited commentary in the Section 32 Report regarding volume thresholds, as we have noted above.

- 154. Mr Sunich had reviewed the notified thresholds and concluded they are appropriate. For Rule 25.5.1 that sets the volume threshold of 100m³ for Open Space and Recreation Zones, Mr Sunich commented that the maximum volume recognises the sensitivity of the receiving environments and the need to be cognisant of historic values and special character. For the Rural Zone in Rule 25.5.6, he commented that the maximum volume of 1000m³ has been retained from the ODP and reflects typical rural land uses, while also providing for commercial and viticulture activities. He noted that sensitive landscapes, such as ONLs which cover most of the Ben Lomond Sub-Zone, are excluded from Rule 25.5.1 and included in Rule 25.5.2, where the maximum volume threshold is 10m³. Whilst he found no compelling reason to make any significant changes to the notified thresholds, Mr Sunich acknowledged that they are not entirely effects based, but rather a combination of risk of effects and the type and scale of development anticipated within the zones. In his opinion, they were fit for purpose.
- 155. In relation to the Ben Lomond Sub-Zone, Mr Sunich stated that the reduction in threshold to 100m³, from 1000m³ under a Rural Zone, aligns with the Council's intention to simplify and ensure consistency across zone types throughout the District. In addition, in his view, there was merit in reducing the maximum volume threshold for this sub-zone where effects on landscape and amenity need to be carefully managed and assessed through a resource consent process if the threshold is exceeded.
- 156. We are satisfied that the Council has appropriately assessed the costs and benefits of the change in the maximum earthworks threshold from the underlying the zones (in this case the Rural Zone) to open space and recreation zones. We consider the individual packages of rules for each open space and recreation zone have been appropriately evaluated in terms of their costs and benefits for risks of adverse environmental effects and for enabling the type and scale of development anticipated in each zone. This included consideration of the consequential changes to rules through other chapters, such as Chapter 25. We accept Mr Sunich's evidence that the earthworks thresholds specified for each group of zones are fit for purpose. We consider the notified 100m³ threshold applied to the Ben Lomond Sub-Zone appropriately takes into account that this is a sensitive and highly valued environment (being highly visible and predominantly within an ONL) and requires more restrictive controls. We note that within an ONL, the maximum threshold is specified as 10m³. We consider that the costs and benefits of applying the 100m³ threshold strike an appropriate balance between allowing anticipated use and development of the area and managing environmental effects. Accordingly, we recommend that Skyline's submission be rejected and the notified 100m³ maximum earthworks volume threshold be retained.

-

¹⁶⁷ T Sunich, EiC, paragraphs 5.2, 5.4-5.7 & 7.9-7.10

6.2 Table 25.3 Standards

6.2.1 Overview of Issues

- 157. Following the analysis from Mr Wyeth and Mr Sunich on behalf of the Council, and their recommended amendments to Table 25.3 contained in the Reply Version of Chapter 25, the outstanding matters of dispute between the submitters and the Council's witnesses related to:
 - requests from several submitters to exempt earthworks in SASZs from all standards in Table 25.3, which we have already addressed earlier in this Report;
 - the appropriate wording for Standards 25.5.12 25.5.14, or whether these Standards should be deleted, as requested by Paterson Pitts¹⁶⁸; the Real Journeys Group; the Treble Cone Group; and NZSki¹⁶⁹;
 - clarification of the wording of Standard 25.5.19 relating to earthworks setbacks from boundaries, as requested by Paterson Pitts¹⁷⁰;
 - the standards for earthworks in setbacks from water bodies in Standard 25.5.20, as requested by Fish and Game¹⁷¹; the Real Journeys Group; and the Treble Cone Group and associated submitters¹⁷²;
 - deletion or clarification of Standard 25.5.22 relating to cleanfill, as requested by Darby Planning LP¹⁷³; Lakes Hayes Limited¹⁷⁴; Glendhu Bay Trustee Limited¹⁷⁵; and Henley Downs Farm Holdings Limited and Henley Downs Land Holdings Limited¹⁷⁶.

6.2.2 Standard 25.5.12 - Erosion and Sediment Control Measures

- 158. Submissions from Paterson Pitts and the Real Journeys Group, amongst other submitters, raised concerns about the onerous nature of notified Standard 25.5.12, which required earthworks to be undertaken in a way that "prevents" sediment from entering water bodies, stormwater networks or going across the boundary of the site. They stated that the standard was unduly onerous, and not practical to comply with all of the time, even with implementation of best management approaches. The lack of guidance on appropriate sediment control measures to comply with the standard was also mentioned.
- 159. In his evidence and in his presentation to the Panel¹⁷⁷, Mr Sunich described his observations of bulk earthworks being undertaken at sites across the District, where erosion and sediment control implementation is limited and does not, in his view, meet best practice. He referred to the role of erosion and sediment control guidelines that many councils are preparing and using, including the guidelines for the Auckland region that have been adopted by other councils across the country. He noted the Council is currently producing a guideline, which he considered is required to contribute to the outcomes sought by Chapter 25. In response to the concerns of the submitters, Mr Sunich agreed that, where erosion and sediment control measures have been designed, implemented and maintained in accordance with best practice, it is generally accepted that sediment leaving a site will be minimised to a practicable level, but it is not possible to remove 100% of sediment. He considered it is inefficient to seek to achieve 100% prevention, as required by notified Standard 25.5.12. Mr Sunich considered the

Submission 2457

Submission 2454

Submission 2457

Submission 2455

Treble Cone Group and Submissions 2377, 2381 & 2382

Submission 2376

Submission 2377

Submission 2382

Submission 2381

T Sunich, EiC, paragraphs 12.1-13.9

focus should be on minimising the amount of sediment exiting a site. However, he stated that prescribing erosion and sediment controls as permitted activity standards, that should apply to all sites and circumstances, is not possible due to the variability of earthworks sites and receiving environments. Controls need to be customised to the site and earthworks areas, highlighting the role of guidelines to achieve this.

- 160. In his section 42A Report¹⁷⁸, Mr Wyeth did not agree with deleting Standard 25.5.12 in its entirety, on the basis of Mr Sunich's observations of current practices in the District. Mr Wyeth did agree that the notified wording of the standard is uncertain, impractical and needs refinement, although he acknowledged that such refinement is problematic to monitor and enforce as a permitted activity standard. Mr Wyeth suggested alternative wording in his Section 42A Report, which then became the subject of evidence and questions from the Panel through the course of the hearing. The Panel, in its questions of Mr Wyeth, expressed concern regarding his amended wording for this, and other, standards that did not appear to be sufficiently certain or clear enough for permitted activity standards. Mr Wyeth accepted that in trying to draft standards that were more achievable than the notified standards, they had become less certain.
- 161. Mr Wyeth returned to the certainty of Standards 25.5.12 and 25.5.14 in his Reply evidence¹⁷⁹. In order to improve the certainty and implementation of these standards, he recommended including reference to the erosion and sediment control guideline produced by the Auckland Council (GD05)¹⁸⁰. He and Mr Sunich considered this is recognised as the most comprehensive guideline in New Zealand, with its predecessor (TD90)¹⁸¹ having been widely used by councils throughout the country. He noted that GD05 also includes guidance on dust control. Mr Wyeth recommended this as an interim approach, in the absence of guidance having yet been developed by the Council for this District.
- 162. Mr Wyeth recommended reference to GD05 be included as a Note, in the same manner and with the same wording as is used in the Auckland Unitary Plan, whereby compliance with the standard is "generally deemed to be compliance with" GD05. He acknowledged that reference to this guideline as a Note does not fully address the Panel's concerns regarding the use of the word "minimise" as part of a permitted activity standard. However, in his opinion, this is the preferable alternative, avoiding the use of an absolute term (such as the notified "prevent") and providing a degree of flexibility in the selection and implementation of control measures from GD05.
- 163. We note here that we received evidence on Standard 25.5.12 from Mr Botting from Paterson Pitts¹⁸² and Mr Henderson on behalf of the Treble Cone Group¹⁸³, who both generally supported Mr Wyeth's amendments to Standard 25.5.12 in his Section 42A Report.
- 164. Having considered the evidence before us, and the amendments recommended by Mr Wyeth in the Reply Version, we accept the evidence of Mr Wyeth and Mr Sunich. We accept that, in

¹⁷⁸ J Wyeth, Section 42A Report, paragraphs 14.1-14.15

¹⁷⁹ J Wyeth, Reply Evidence, section 3

Recommended citation: Leersnyder, H., Bunting, K., Parsonson, M., and Stewart, C. (2016). *Erosion and sediment control guide for land disturbing activities in the Auckland region*. Auckland Council Guideline Document GD2016/005. Prepared by Beca Ltd and SouthernSkies Environmental for Auckland Council

Technical Publication No. 90, *Erosion and Sediment Control: Guidelines for Land Disturbing. Activities*, Auckland Regional Council, 2007

M Botting, Evidence presented at the hearing, paragraph 6

¹⁸³ R Henderson, EiC, paragraphs 136 & 153

the absence of Council-prepared erosion and sediment control guidelines for this District, reference to the Auckland guidelines as a means of compliance with Standard 25.5.12 is the most appropriate means of ensuring that sediment leaving an earthworks site is minimised to a practicable level, and Objective 25.2.1 achieved. We recommend that Standard 25.5.12 as set out in the Reply Version is accepted and the submissions from Paterson Pitts, the Real Journeys Group and the Treble Cone Group are accepted in part.

6.2.3 Standard 25.5.13 – Deposition of Material on Roads

- 165. Submissions from Paterson Pitts, Federated Farmers, the Real Journeys Group and NZSki, amongst other submitters, raised similar concerns to those discussed above, regarding about the onerous nature of notified Standard 25.5.13, which required that no material being transported from one site to another be deposited on roads. They stated that the standard was overly onerous, and not practical to comply with all of the time as earthworks on occasions can result in material being deposited on roads, even if it is immediately cleaned-up.
- 166. In his Section 42A Report¹⁸⁴, Mr Wyeth agreed with some of the concerns of the submitters regarding the wording of the standard. Although he acknowledged his suggestion was not ideal, he recommended amended wording requiring earthworks to be managed to avoid deposition on public roads or minimise it to the extent it does not cause nuisance effects. As with the previous standard, the Panel, in its questions of Mr Wyeth, expressed concern regarding his amended wording that did not appear to be sufficiently certain or clear enough for a permitted activity standard.
- 167. Mr Wyeth returned to the certainty of Standard 25.5.13 in his Reply evidence¹⁸⁵. On further reflection, he considered that this standard was unnecessary as it is only likely to be relevant for larger earthworks sites that would require resource consent for non-compliance with other standards, such as the volume or area thresholds. In those circumstances, the management of adverse effects on roads can be addressed through consent conditions. Mr Wyeth recommended the deletion of Standard 25.5.13 and did not include it in his Reply Version.
- 168. We also received evidence on Standard 25.5.13 from Mr Botting from Paterson Pitts¹⁸⁶ and Mr Henderson on behalf of the Treble Cone Group¹⁸⁷, who both generally supported Mr Wyeth's amendments to Standard 25.5.13 in his Section 42A Report.
- 169. We accept Mr Wyeth's evidence and his recommendation to delete Standard 25.5.13. We agree that the standard is unnecessary as it is only likely to be relevant for earthworks that require resource consent, when the management of adverse effects on roads can be addressed through consent conditions. We agree that this would overcome the Panel's concerns regarding the uncertainty of the wording and the difficulties this would cause with enforcement. We recommend deletion of Standard 25.5.13 as set out in the Reply Version and that the submissions from Paterson Pitts, the Real Journeys Group and the Treble Cone Group are accepted in part.

6.2.4 Standard 25.5.14 – Dust Control

170. We have already partially addressed Standard 25.5.14, when considering Standard 25.5.12 above, as Mr Wyeth has recommended similar amendments in the Reply Version. Similar submissions were received from Paterson Pitts, the Real Journeys Group and NZSki, amongst

¹⁸⁴ J Wyeth, Section 42A Report, paragraphs 15.1-15.15

¹⁸⁵ J Wyeth, Reply Evidence, section 10

M Botting, Evidence presented at the hearing, paragraph 6

¹⁸⁷ R Henderson, EiC, paragraphs 136 & 153

other submitters, as for Standards 25.5.12 - 25.5.13. Evidence on Standard 25.5.14 from Mr Botting from Paterson Pitts¹⁸⁸ supported the amendments made by Mr Wyeth in his Section 42A Report.

- 171. Mr Wyeth initially responded in his Section 42A Report¹⁸⁹, stating that it is appropriate for the PDP to retain a permitted activity standard relating to dust control during earthworks, as earthworks can give rise to dust which has the potential to have nuisance effects beyond the boundary of the site. He considered a standard is appropriate to help achieve Objective 25.2.1 to protect people and communities from the effects of earthworks. Mr Wyeth did not consider that the standard would be overly onerous and impractical to comply with, but did accept that the wording could be slightly refined. In his Reply evidence¹⁹⁰, Mr Wyeth recommended including the same Note as for Standard 25.5.12, referring to the Auckland guidance document and, on further reflection, considered that the wording of Standard 25.5.14 could be simplified to state that dust shall not cause nuisance effects beyond the boundary of the site. He considered this would reduce the level of discretion in the standard and focus it on the performance standard to be achieved, along with the Note referring to GD05 as a means of compliance.
- 172. We accept the amendments recommended by Mr Wyeth to Standard 25.5.14 in the Reply Version of Chapter 25. We accept his evidence that, in the absence of Council-prepared earthworks guidelines for this District, reference to the Auckland guideline as a means of compliance with Standard 25.5.14 is the most appropriate means of ensuring that dust does not cause nuisance effects beyond the boundary of the site, and Objective 25.2.1 achieved. We recommend that Standard 25.5.14 as set out in the Reply Version is accepted and the submissions from Paterson Pitts, the Real Journeys Group and NZSki are accepted in part.
- 6.2.5 Standard 25.5.19 Earthworks Setbacks from Site Boundaries
- 173. Standard 25.5.19 sets out the requirements for earthworks in relation to site boundaries distances of setbacks depending on the height of fill or height of retaining wall. The submission from Paterson Pitts and evidence from Mr Botting¹⁹¹ raised several issues with the wording of this Standard, as follows:
 - He did not agree with the way that setback distances from a boundary are calculated in Standard 25.5.19a.ii., and the resulting steepness of the permitted batter slopes. He recommended a steepness of 1:3 as a maximum batter angle for cut slopes and for fill.
 - He did not support the setback relating to fill in Standard 25.5.19a.i., as he considered that the formation of earthwork fill close to a site boundary should be subject to a similar slope requirement as that of an earthwork cut.
 - He did not support the exemption in Standard 25.5.19b.ii. for retaining walls that have building consent. He considered that there is potential for a retaining wall up to 2m high to be built close to or on a boundary without needing to obtain resource consent or require adjoining neighbours' approval. In his opinion, any retaining walls greater than 500mm on or near a boundary should require resource consent, irrespective of whether a building consent has been obtained.
- 174. At the Panel's request Mr Wyeth considered Mr Botting's suggestions regarding Standard 25.5.19 and responded in his Reply evidence¹⁹². He stated he had discussed Mr Botting's

¹⁸⁸ M Botting, Evidence presented at the hearing, paragraph 6

J Wyeth, Section 42A Report, paragraphs 15.20-15.30

¹⁹⁰ J Wyeth, Reply Evidence, section 3

¹⁹¹ M Botting, Evidence presented at the hearing, paragraphs 8-12

¹⁹² J Wyeth, Reply Evidence, section 5

amendments to Standards 25.5.19a.i and 25.5.19a.ii with Mr Sunich who agreed that a slope of 1:3 is appropriate for unsupported cut and fill; that this angle is consistent with the Council's Section 32 Report; and aligns with the guidance in the Council's subdivision code of practice. Mr Wyeth recommended that Standards 25.5.19a.i and 25.5.19a.ii and their associated Interpretative Diagrams 25.4 and 25.5 be amended to require a maximum batter slope angle of 1:3 (vertical: horizontal).

- 175. Mr Wyeth also considered Mr Botting's evidence regarding the exemption from the boundary setback requirements in Standard 25.5.19b. for retaining walls that have been granted building consent. Mr Wyeth agreed it was undesirable that retaining walls could be constructed on a boundary up to 2m in height without requiring a resource consent. He accepted Mr Botting's evidence and recommended that Standard 25.5.19b.ii. be deleted, although unfortunately it was not shown as deleted in the Reply Version.
- 176. We accept the evidence of Mr Botting and Mr Wyeth. We recommend Standards 25.5.19a.i, 25.5.19a.ii and Interpretative Diagrams 25.4 and 25.5 be amended as set out in Section 5 of the Reply evidence of Mr Wyeth and that Standard 25.5.19b.ii be deleted. We recommend that the submission from Paterson Pitts be accepted.

6.2.6 Standard 25.5.20 – Waterbodies

- 177. In the Reply Version¹⁹³, Standard 25.5.20 requires that earthworks within 10m of the bed of a water body, or any drain or water race that flows to a lake or river, not exceed 5m³ in total volume within any consecutive 12-month period, subject to an exemption for artificial water bodies that do not flow to a lake or river. Several submissions were received on this standard. Fish and Game¹⁹⁴ supported the standard in part but opposed the exemption¹⁹⁵. The Treble Cone Group and associated submitters¹⁹⁶, and the Real Journeys Group, sought a lesser setback distance and/or a greater volume of earthworks to be permitted within the setback. The Real Journeys Group also sought an exemption for the installation of hazard protection works in and adjoining water bodies. The submitters with interests in ski areas (including NZSki) sought an exemption from Standard 25.5.20 for earthworks in SASZs, which we have addressed earlier in this Report.
- 178. In his evidence and in his presentation to the Panel¹⁹⁷, Mr Sunich referred to his report¹⁹⁸ containing background analysis for Stage 2 of the PDP, in which he recommended that the earthworks setback distance be increased to 10m (from the 7m setback in the ODP) to reflect practical considerations and current practice elsewhere in New Zealand. His report had reviewed other district plans, including the recent Auckland Unitary Plan, and the NES-PF¹⁹⁹, as to setbacks considered appropriate, and the scale of earthworks permitted within the

Fish and Game's concern regarding the wording of the exemption for artificial water bodies that do not flow to a lake or river has been addressed in the Reply Version of Standard 25.5.20.

4Sight Consulting. Queenstown Lakes District Council Proposed District Plan: Assessment of Thresholds for Earthworks. September 2017

The notified Standard 25.5.20 did not include the allowance for 5m³ of permitted earthworks within the 10m setback distance

Submission 2455

¹⁹⁶ Treble Cone Group and Submissions 2377, 2381 & 2382

T Sunich, EiC, paragraphs 11.6-11.8

Both the 4Sight Consulting report and Mr Wyeth (EIC, paragraph 16.13) confirmed that the 10m earthworks setback in the NES-PF was determined on an assessment of current best practice around New Zealand and to be largely consistent with water body setbacks for earthworks in district and regional plans.

setbacks. Mr Sunich considered the increased setback distance (from the ODP) is appropriate as it provides:

- additional protection, and buffer, for river and lake environments;
- additional room to provide for erosion and sediment control (such as silt fences) to minimise and mitigate discharges to waterways; and
- protection of the structure and function of the riparian margin.
- 179. Mr Sunich also considered the decrease, from the ODP provisions, in the permitted volume of earthworks within the setback (from 20m³ to 5m³ in a 12-month period). He agreed with having a volume for permitted earthworks, as otherwise minor activities within the setback distance would be required to obtain resource consents, given the broad definition of "earthworks". However, in his opinion, 20m³ is not appropriate as it appears to be a large volume relative to the potential for adverse effects on the natural character of wetlands, lakes, rivers and their margins. He supported the 5m³ in the Reply Version. In answer to the Panel's questions, Mr Sunich explained his opinion that 20m³ is a relatively significant volume of earthworks and may lead to significant adverse effects on riparian margins. He considered no allowance for earthworks in the setbacks is too restrictive, however, 5m³ is not an insignificant allowance. He considered 5m³ would give reasonable scope for earthworks to be undertaken without capturing minor activities, and enable tailored, relevant controls to be established through conditions for larger scale earthworks.
- 180. Mr Wyeth²⁰⁰ referred us to the evaluation of this standard in the Section 32 Report. This evaluation recognised the additional costs in applying for resource consent but assessed this as a small cost relative to not managing the potential harm from uncontrolled earthworks within the margins of a waterbody. It identified benefits for management of adverse environmental effects, economic benefits in protecting the environmental reputation of the District, and social and cultural benefits from safeguarding the life supporting capacity of water. The Section 32 Report concluded that setback requirements will be effective in ensuring that adverse effects on landscape, amenity and character are appropriately managed in the context of the District's sensitive environment. In terms of efficiency, the rules were not considered to be overly restrictive, introduced an appropriate scale of control, and were commensurate with the sensitivity of the receiving environment.
- 181. We received some limited planning evidence, and no technical evidence, on this matter on behalf of the Real Journeys and Treble Cone Groups of submitters.
- 182. Mr Henderson²⁰¹ agreed that a threshold limit is appropriate to avoid all earthworks within the setback requiring consent. He acknowledged that the figure will to some extent be arbitrary. He questioned the basis for Mr Sunich's recommendation of 5m³ but did not provide any evidence in support of an alternative threshold.
- 183. Mr Farrell²⁰² stated his belief that a 10m setback is very large and that, in his experience, most earthworks activities can be carried out within 10m of a waterbody without adverse effects, especially if erosion and sediment control measures are employed. He questioned the Council's justification for the 10m setback, suggesting that alternative distances could be required depending on the slope of the land. In his experience, the topography of the land is a significant factor in the likelihood of earthworks affecting water quality and natural values. Mr Farrell, whilst providing examples, provided no technical justification for different setback

J Wyeth, Section 42A Report, paragraphs 16.12 & 16.16

R Henderson, EiC, paragraph 147

B Farrell, EiC, paragraph 24

distances based on the slope of the land. In response, Mr Wyeth²⁰³ considered it would be overly complex from a compliance perspective to introduce multiple setback requirements based on land slope across the District, and that there are wider factors to take into account when considering the risk from adverse effects of earthworks (e.g. bank stability, vegetation removal, adequacy of erosion and sediment control measures).

- 184. We have considered the evidence before us, the Council's background technical report and its section 32 evaluation. We have no expert technical evidence from the submitters which would cause us to disregard the evidence from Mr Sunich on behalf of the Council, and nor do we consider it would be appropriate to do so. We consider the Council has evaluated the appropriateness of alternative options (particularly as between the ODP and notified PDP provisions), considering their benefits and costs, effectiveness and efficiency and the risk of retaining a less restrictive approach, such as in the ODP. We have no evidence before us on alternative methods that would enable us to reconsider the Council's recommended provisions in accordance with s32AA of the Act.
- 185. We agree with Mr Sunich and Mr Wyeth that the context of the District's environment is an important consideration when evaluating the appropriateness of this standard. A high level of importance is placed on the District's lakes, rivers and wetlands, demonstrated through the extent of identified ONLs and ONFs (including many waterbodies); the high natural character and biodiversity values of the waterbodies and their margins; the importance of the District's water resources and water quality to Kāi Tahu; and the contribution of the District's waterbodies to amenity values for residents and visitors. These factors are encapsulated in Chapter 3 Strategic Directions, through the direction contained in Objectives 3.2.4, 3.2.5 and 3.2.7 and Policies 3.3.17 to 3.3.19 and 3.3.29 to 3.3.35, as well as in Chapter 5 Tangata Whenua. We have set out our understanding of the direction provided by Chapter 3 earlier in this Report, concluding that this gives a strong direction to Chapter 25 in relation to sediment generation and other adverse effects, including on water quality, landscape, natural character and Kāi Tahu values. In this context, and to achieve the Strategic objectives and policies, as well as Objective 25.3.1, we consider it is most appropriate for Chapter 25 to include firm control over the effects of earthworks in close proximity to waterbodies. We consider the provisions contained in the Reply Version of Standard 25.5.20 would be effective and efficient in achieving this.
- 186. In terms of the more specific submissions on the wording of Standard 25.5.20, Fish and Game's concern regarding the wording of the exemption for artificial water bodies has been clarified in the Reply Version of the standard. The concern of the Real Journeys Group that the standard does not apply to artificial watercourses has also been addressed through Mr Wyeth's recommended amendments to the wording. Mr Wyeth has recommended a further exemption from Standard 25.5.20 to provide for the "Maintenance and repairing of existing hazard protection structures in and around a water body", in response to the evidence on behalf of the Real Journeys Group²⁰⁴ regarding the need to maintain such works on Walter Peak (in accordance with ORC's Water Plan requirements). We accept Mr Wyeth's recommendation as appropriately allowing for such maintenance and repair works.
- 187. Accordingly, we recommend Standard 25.5.20 be amended as set out in the Reply Version. We recommend that the submission from Fish and Game is accepted, and those from the Treble Cone Group and associated submitters²⁰⁵, and the Real Journeys Group, be accepted in

²⁰³ J Wyeth, Rebuttal Evidence, paragraphs 4.14-4.17

F Black, EiC, paragraphs 29-36; Ben Farrell, EiC, paragraphs 22-23

Treble Cone Group and Submissions 2377, 2381 & 2382

part (in so far as provision has been included for small scale earthworks within the waterbody setback).

6.2.7 Standard 25.5.22 - Cleanfill

- 188. Standard 25.5.22 requires a restricted discretionary activity consent where more than 300m³ of Cleanfill is transported to or from an area that is the subject of earthworks. Darby Planning LP²⁰⁶; Lakes Hayes Limited²⁰⁷; Glendhu Bay Trustee Limited²⁰⁸; and Henley Downs Farm Holdings Limited and Henley Downs Land Holdings Limited²⁰⁹ opposed this standard due to the overlapping definition and potential confusion with the requirements of Rule 25.4.3. The submissions seek the deletion of the standard. Rule 25.4.3 requires a restricted discretionary activity consent for earthworks for the construction or operation of a Cleanfill Facility²¹⁰.
- 189. Mr Wyeth responded to this submission in his Section 42A Report²¹¹. He agreed that the submissions on this matter demonstrate that the relationship between Standard 25.5.22 and Rule 25.4.3 is not clear. He explained that Rule 25.4.3 relates to earthworks for the construction and operation of a Cleanfill Facility, whereas Standard 25.5.22 relates to the transportation of Cleanfill material by road to or from an earthworks site. He did not agree that Standard 25.5.22 should be deleted. He understood the need for the standard arose from a concern about managing the effects of material from earthworks being taken off-site and deposited elsewhere in the District, and there being no ability to manage those effects in the ODP. Mr Wyeth did not recommend any changes to Standard 25.5.22.
- 190. Mr Henderson provided evidence on this standard on behalf of the group of submitters. Despite Mr Wyeth's explanation in his Section 42A Report, Mr Henderson still considered that greater clarity is needed between Rule 25.4.3 and Standard 25.5.22 to ensure efficient management of these provisions. In the absence of that clarity he continued to recommend deletion of the Standard.
- 191. We do not agree that there is a great deal of confusion between these two provisions. We can see how the omission of the word "Facility" in Rule 25.4.3 may have resulted in some confusion. We also consider that some confusion could have arisen because of the structure of Standard 25.5.22. We note that it is written more as an Activity (for which consent is required), rather than as a permitted activity Standard. We consider some minor amendment to the structure of Standard 25.5.22, in accordance with clause 16(2), could make it read as a Standard without changing its meaning or intent, as follows:

No more than 300m³ of Cleanfill shall be transported by road to or from an area subject to Earthworks.

192. With these changes, we consider there would be adequate clarity that Rule 25.4.3 is a specific requirement for consent for earthworks associated with a Cleanfill Facility, being land used solely for the disposal of Cleanfill. Whereas, Standard 25.5.22 is a permitted activity standard

Submission 2376

Submission 2377

Submission 2382

²⁰⁹ Submission 2381

In the notified Rule 25.4.3 the word "Facility" was omitted. This may have caused some of the confusion. In his Rebuttal Version of Chapter 25, Mr Wyeth recommended adding the word "Facility" to be consistent with the defined term.

²¹¹ J Wyeth. Section 42A Report. Paragraphs 16.63-16.69

which would require consent for transporting more than 300m³ of Cleanfill by road to or from an earthworks site, with Cleanfill being the material itself.

193. We accept Mr Wyeth's evidence that there is a need for Standard 25.5.22 and have not received evidence from Mr Henderson that satisfied us there is no need for this standard in order to manage the effects of transporting cleanfill in the District. Accordingly, we recommend that the submissions be rejected, and Standard 25.5.22 retained and amended as we have set out above.

7. SECTION 25.6 NON-NOTIFICATION OF APPLICATIONS

- 194. There were few submissions on these provisions of Chapter 25, and we heard only very limited evidence in the presentation from Mr Duncan White²¹² on behalf of Paterson Pitts who stated that he still maintained a preference for more comprehensive and specific non-notified provisions than those contained in the notified Chapter 25.
- 195. Mr Wyeth addressed these submissions in his Section 42A Report²¹³, giving his opinion that it is generally preferable for councils to have full discretion to notify or limited notify an application on a case-by-case basis in accordance with s95-95G of the Act. which are now relatively prescriptive. He expected the majority of earthworks applications would continue to be processed without notification. However, he noted that applications for exceeding earthworks volume thresholds may result in minor or more than more adverse effects on amenity, landscape and land stability, that may warrant an application being notified in some circumstances. Mr Wyeth recommended the submissions to preclude notification or to adopt the approach of the OPD be rejected.
- 196. The Panel asked Mr Wyeth to consider whether wider provision should be included for non-notification for earthworks applications, whether there is scope in the submissions, or whether the revised notification provisions of the Act will have the same effect. Mr Wyeth responded to the Panel's request in his Reply evidence²¹⁴. He reiterated his preference for councils to have discretion regarding notification in accordance with the requirements of the Act. However, he acknowledged that there can be benefits in terms of certainty and efficiency, for both applicants and the councils, through the inclusion of rules in a plan that preclude notification, so that all of the steps in s95-95G of the Act do not need to be undertaken.
- 197. Mr Wyeth considered the submissions provided scope to widen provision for non-notification. He evaluated the new notification provisions in the Act and concluded that earthworks associated with the construction or alteration of residential dwellings would be precluded from notification by s95A95)(b)(ii) of the Act. In his opinion, this would capture the majority of earthworks occurring in residential zones, and a large portion of the earthworks consents in the District.
- 198. Mr Wyeth referred us to the Council's Section 32 Report for Chapter 25. This supported non-notification of applications for non-compliance with the area thresholds (as set out in 25.6.1) but, otherwise, public or limited notification was not precluded by the notified PDP for non-compliance with other standards. This was on the basis that adverse effects from earthworks can be significant, locations in the District can be sensitive, and there are range of potential effects on other persons and statutory agencies. Mr Wyeth continued to support the approach

D White, Evidence presented at the hearing, paragraph 4

J Wyeth, Section 42A Report, paragraphs 17.1-17.7

J Wyeth, Reply Evidence, section 4

of the notified PDP. In his view, the risks associated with precluding notification for non-compliance with other earthworks standards are greater than the likely benefits to Council and applicants in terms of certainty and efficiency. He considered the process for determining notification or non-notification under the Act appropriately allows decisions to be made based on the degree of adverse environmental effects on the environment and other persons. He noted that the approach of the notified PDP is consistent with other plans such as the Auckland Unitary Plan.

199. We are grateful to Mr Wyeth for his consideration of these matters, and for outlining the implications from the new notification provisions in the Act. We accept his evidence and his recommendation to retain the notification provisions as proposed in the notified PDP. We recommend that the requests to preclude notification of applications that exceed the earthworks volume thresholds, or to adopt the approach in the ODP, are rejected.

8. SECTIONS 25.7 MATTERS OF DISCRETION AND 25.8 ASSESSMENT MATTERS

- 200. We heard little specific evidence on the amendments sought by submitters to the Matters of Discretion or Assessment Matters. Mr Wyeth recommended amendments to these matters in response to submissions in both this Section 42A Report²¹⁵ and his Rebuttal evidence²¹⁶. These included refined wording for Assessment Matter 25.8.2d. in response to the evidence of Mr Timothy Williams²¹⁷ for RPL and QPL; and changing references to "indigenous biodiversity" to the more general "biodiversity" in response to the submission from Fish and Game. We accept the amendments recommended by Mr Wyeth as shown in the Reply Version.
- 201. The evidence from Mr Farrell for the Real Journeys Group²¹⁸ challenged the inclusion of detailed Assessment Matters in Chapter 25. Whilst he considered they were helpful in providing some guidance when assessing applications, he did not consider they were the most appropriate method for implementing the objectives. He did not consider that the Council had considered alternative options for providing this guidance, such as removing the Assessment Matters from the Plan and including them in a separate non-statutory document, or including a statement in the PDP that the Assessment Matters are not mandatory and should be applied on a case-by-case basis.
- 202. Mr Wyeth responded to this submission and acknowledged that Assessment Matters have generally been removed from the PDP in the interests of streamlining the plan and so that activities can be assessed through the relevant objectives and policies. He referred to the Section 32 Report for Chapter 25 which gave the reasons for retaining Assessment Matters in this chapter, namely that they articulate a finer level of detail than the policies as to how earthworks activities should be designed and undertaken to be consistent with the policies. Based on the Section 32 Report's reasons and that most submitters supported the Assessment Matters, Mr Wyeth recommended the request from the Real Journeys Group to delete the Assessment Matters from Chapter 25 be rejected.
- 203. The Panel acknowledges that it is a matter of preference for a council as to whether or not it includes detailed Assessment Matters in its plan, and that this preference can extend to including Assessment Matters in some chapters and not others, depending on their utility and

²¹⁵ J Wyeth, Section 42A Report, section 18

J Wyeth, Rebuttal Evidence, paragraphs 6.13-6.15

T Williams, EiC, paragraphs 5.17-5.21

B Farrell, EiC, paragraph 28

effectiveness. In this case, we accept that the Council has chosen to include Assessment Matters in Chapter 25 despite them being generally removed from the PDP. Mr Wyeth explained that the alternatives of not including Assessment Matters has been considered by the Council in the Section 32 Report and in response to submissions on this Chapter and others. We are satisfied that the Council has had adequate regard to alternatives and accept Mr Wyeth's recommendation to retain 25.8 Assessment Matters. Subject to some minor wording clarification we have included (without changing the meaning or intent), we recommend the submission from the Real Journeys Group be rejected.

204. We also note here that Ms Baker-Galloway²¹⁹ raised the matter of the positive benefits from earthworks being listed in all Matters of Discretion, in order that they can be considered when assessing restricted discretionary activity applications. This was responded to by Ms Scott on behalf of the Council in its Reply Representations / Legal Submissions (in relation to Chapter 38). The Panel has considered this matter in Part A of this Report.

9. SCHEDULE 25.9 INTERPRETATIVE DIAGRAMS

205. Schedule 25.9 contains a number of diagrams to assist with interpretation of the earthworks standards, particularly the setbacks of earthworks from site boundaries. We received evidence on these interpretative diagrams from Mr Botting on behalf of Paterson Pitts which we have already addressed in relation to the relevant standards. Subject to the amendments we recommend in response to Mr Botting's evidence and the responses from Mr Wyeth and Mr Sunich, we recommend these diagrams in accepted.

10. SCHEDULE 25.10 ACCIDENTAL DISCOVERY PROTOCOL

- 206. Schedule 25.10 sets out a protocol in the event of an accidental discovery during earthworks of material listed in Standard 25.5.15, being kōiwi tangata, wāhi taoka, wāhi tapu or other Māori artefact material; any feature or archaeological material that predates 1900; or evidence of contaminated land. Standard 25.5.15 requires earthworks that discover any such material to comply with the standards and procedures in Schedule 25.10 'Accidental Discovery Protocol'.
- 207. We heard little evidence in relation to Schedule 25.10. Most of the submissions²²⁰ supported it and sought that it be retained. Submissions from Sean McLeod²²¹ and the Real Journeys Group sought that the schedule be deleted. We did not hear evidence from Mr McLeod and Mr Farrell did not address this aspect in his evidence for the Real Journeys Group. Mr Henderson supported the retention of Schedule 25.10 in his evidence²²² for the Treble Cone Group. Mr Wyeth addressed these submissions in his Section 42A Report²²³ and recommended that the submissions from Mr McLeod and the Real Journeys Group be rejected, on the basis that it is effective and efficient to include the protocol in the PDP, to alert plan users, provide certainty as to the procedures to follow, and a clear link to Standard 25.5.15. We accept Mr Wyeth's evidence and agree with his reasoning regarding the appropriateness of including an Accidental Discovery Protocol for earthworks in the PDP.

Maree Baker-Galloway, legal submission for the Real Journeys Group

The Treble Cone Group and associated Submissions 2377, 2381 & 2382; and Submissions 2311 and 2484

Submission 2349

R Henderson, EiC, paragraph 158

²²³ J Wyeth, Section 42A Report, section 19

208. The Panel does have a concern regarding the structure and wording of the protocol in Schedule 25.10. As stated in Standard 25.5.15, the protocol is a standard that is applied to permitted activities. The protocol must be written in a clear, directive form, that can be applied in this way. It must state what "shall be" done, rather than what will be "determined" by the Council, for example. A resource consent is only required if the protocol is not adhered to, so reference to consent holders is not relevant in a standard. We have made some amendments to the structure and clarity of the wording in the protocol, in accordance with clause 16(2), without changing its meaning or intent, in order to ensure it can act as a standard for permitted activities. Subject to those amendments, we recommend Schedule 25.10 be included in Chapter 25 and those submissions seeking its deletion be rejected.

11. VARIATION TO STAGE 1 PDP CHAPTER 2 DEFINITIONS

- 209. The Stage 2 Variation to Stage 1 Chapter 2 Definitions amended the definitions of Earthworks, Landfill and Mining Activity; and introduced new definitions for Cleanfill, Cleanfill Facility, Mineral Exploration, Mineral Prospecting and Regionally Significant Infrastructure. We heard little evidence in relation to these definitions. Ms Kim Reilly²²⁴, on behalf of Federated Farmers, accepted the comments in the Section 42A Report in respect of its submission points on definitions. Mr Henderson²²⁵, on behalf of the Treble Cone Group, stated that the submitters opposed the inclusion of "the deposition and removal of cleanfill" into the definition of "Earthworks", on the basis that it is defined separately and subject to a discretionary activity rule regardless of volume. However, he provided no planning evidence to support this submission.
- 210. Mr Wyeth addressed submissions on the definitions in his Section 42A Report²²⁶ and recommended that the submission from the Treble Cone Group relating to the inclusion of "cleanfill" within the "Earthworks" definition be rejected. Mr Wyeth referred to the draft National Planning Standards which are seeking to standardise some definitions across planning documents. He acknowledged that no weight can be put on these Standards, as they are still draft and may be subject to change following public consultation. However, he considered they provide a useful guide as to the national direction and have been prepared following consideration of existing definitions in plans across the country. Mr Wyeth noted that, in combination, the definitions of "earthworks" and "land disturbance" in the draft National Planning Standards, specifically include "cleanfill".
- 211. In addition, as we have discussed earlier in this Report, Mr Wyeth explained that there appears to be a misunderstanding about the purpose of Rule 25.4.3, which relates to earthworks for the construction and operation of a Cleanfill Facility, being land used solely for the disposal of Cleanfill; whereas earthworks generally may (and often will) include the deposition or removal of Cleanfill, unrelated to a "Cleanfill Facility". As we noted previously, Mr Wyeth recommended adding the word "Facility" to Rule 25.4.3 to be consistent with the defined term and, potentially, improve clarity.
- 212. We accept Mr Wyeth's explanation of the relationship between Rule 25.4.3 and the inclusion of cleanfill in the general definition of earthworks. We agree this necessary to ensure that effects from the deposition or removal of cleanfill, in a manner unrelated to a "Cleanfill Facility", is treated in the same way as other earthworks activities, with the same standards and consent requirements. We are satisfied that the wording of the definition of

K Reilly, EiC, paragraph 50

R Henderson EiC, paragraph 151 & 159

J Wyeth, Section 42A Report, paragraphs 20.1-20.20

"Earthworks" is the most appropriate to achieve the objectives of Chapter 25. We recommend that the submissions from the Treble Cone Group regarding the definition of "Earthworks" are rejected, and the definition included in the Reply Version be accepted.

12. VARIATION TO STAGE 1 PDP CHAPTER 27 SUBDIVISION AND DEVELOPMENT

213. The Stage 2 Variation to Stage 1 Chapter 27 Subdivision and Development amended Rule 27.3.2.1 in order to specify the relationship between Chapters 25 and 27 for earthworks undertaken at the time of subdivision. Submissions were received on this variation from the Jacks Point Group and Glendhu Bay Trustees Ltd²²⁷ requesting that Rule 27.3.2.1 be amended to better explain and clarify the relationship between the two chapters. We have addressed this matter earlier in this report, when we considered submissions seeking exemptions from Chapter 25 for earthworks associated with subdivision. We have recommended amendments to both Rule 25.3.4.1 and Rule 27.3.2.1 to clarify the relationship between these chapters. As a result, we recommend that the submissions on the variation to Chapter 27 be accepted in part.

13. VARIATION TO STAGE 1 CHAPTER 41 JACKS POINT ZONE

214. The Stage 2 Variation to Stage 1 Chapter 41 Jacks Point Zone struck out the earthworks-related provisions from Chapter 41, in order that they could be integrated into the notified Chapter 25. The evidence for the Jacks Point Group²²⁸ was that they generally supported the integration of all earthworks provisions into the standalone Chapter 25. No submissions were received on this variation. Accordingly, we have not addressed this variation further in the report.

14. RECOMMENDED AMENDMENTS PURSUANT TO CLAUSE 16(2)

215. Clause 16(2) of the First Schedule to the Act provides that:

(2) a local authority may make an amendment, without using the process in the schedule, to its proposed policy statement or plan to alter any information, where such alteration is of minor effect or may correct any minor errors.

- 216. We have set out below our recommendations for amendments pursuant to Clause 16(2). We have not included circumstances where consequential changes are required as a result of changes to policy/rule numbers or deletion of provisions.
- 217. The amendments made to the text under Clause 16(2) below have already been included in the text changes attached in Appendix 1.
 - (a) 25.1 Purpose consequential amendments as a result of changes to the rules specifying the relationship between earthworks controls under Chapter 25 and subdivisions involving earthworks in Chapter 27.
 - (b) Sections 25.3 and 25.8 replace "land disturbance activities" with "earthworks".
 - (c) Section 25.3 amended the format and headings, and minor wording changes, to be consistent with the format and wording of the Chapters in the PDP (Decisions Version)
 - (d) Section 25.3 added reference to the NES-PF.

227

Submission 2382

R Henderson, EiC, paragraph 17

- (e) Rule 25.4.1 restructured the wording of the rule to distinguish more clearly between compliance with the standards in Tables 25.2 & 25.3 and the activity statuses listed in Table 25.1
- (f) Table 25.2 correct references to names of zones and areas to be consistent with the PDP (Decisions Version).
- (g) Table 25.3 delete references to matters of discretion in each standard and replace with general reference in Clause 25.3.2.3.
- (h) Standard 25.5.20 minor clarifications to the wording to improve ease of interpretation.
- (i) Standard 25.5.22 minor amendments to write as a standard for permitted activities, rather than an activity status.
- (j) Schedule 25,10 minor amendments to write schedule as a standard for permitted activities, rather than as conditions for resource consents.

15. OVERALL RECOMMENDATION

- 218. For the reasons set out above, we are satisfied that:
 - the amendments we are recommending to the objectives are the most appropriate way to achieve the purpose of the Act,
 - the amendments we are recommending to the policies and rules are the most efficient and effective in achieving the objectives of the PDP; and
 - our recommended amendments to the rules will be efficient and effective in implementing the policies of the Plan.
- 219. For all the reasons above, we recommend the Council adopt Chapter 25, and its associated variations to Chapters 2, 27 and 41, with the wording as set out in Appendix 1, and accept, accept in part, or reject the submissions on this chapter as set out in Appendix 2.

For the Hearing Panel

Denis Nugent, Chair Dated: 11 January 2019 Appendix 1: Chapter 25 and Variations to Chapters 2, 27 and 41 as Recommended

25 Earthworks

25.1 Purpose

Earthworks are often a necessary component of the use and development of rural and urban land, and are often an integral part of the development, operation, maintenance and upgrading of infrastructure. Within urban areas, some modification of the landscape is inevitable in order to provide for development, including creating functional, safe and stable building sites, as well as roads and access ways with appropriate gradients. Within rural areas, some smaller scale earthworks are required to ensure the ongoing viability of rural land uses.

Within both rural and urban locations earthworks have the potential for adverse effects on landscape and visual amenity values and require management to ensure the District's Outstanding Natural Features, Landscapes, amenity values, cultural values, waterbodies and their margins are protected from inappropriate development.

Earthworks associated with construction, subdivision, land use and development can cause erosion of land and sedimentation of stormwater. Unless appropriately managed this could affect stormwater networks, or result in sediment entering wetlands, rivers and lakes. Earthworks can also create temporary nuisance effects from dust, noise and vibration that require management. The focus of Chapter 25 is therefore on ensuring the adverse effects of earthworks are appropriately managed and minimised. It does not seek to discourage or avoid earthworks in the District.

The volume, cut and fill limits in the Earthworks Chapter do not apply to earthworks associated subdivisions All other rules in the Earthworks Chapter apply to subdivisions to manage potential adverse effects from for instance, earthworks near water bodies or cut and fill adjacent to neighbouring properties. Applications for subdivisions involving earthworks shall also be considered against the matters of discretion and assessment matters in this chapter.

Earthworks in this plan encompass the defined activities of earthworks but exclude cultivation, mineral prospecting, exploration and mining activity.

25.2 Objectives and Policies

25.2.1 Objective – Earthworks are undertaken in a manner that minimises adverse effects on the environment, protects people and communities, and maintains landscape and visual amenity values.

Policies

- 25.2.1.1 Ensure earthworks minimise erosion, land instability, and sediment generation and offsite discharge during construction activities associated with subdivision and development.
- 25.2.1.2 Manage the adverse effects of earthworks to avoid inappropriate adverse effects and minimise other adverse effects, in a way that:

- a. Protects the values of Outstanding Natural Features and Landscapes;
- b. Maintains the amenity values of Rural Character Landscapes
- c. Protects the values of Significant Natural Areas and the margins of lakes, rivers and wetlands;
- d. Minimises the exposure of aquifers, in particular the Wakatipu Basin, Hāwea Basin, Wanaka Basin and Cardrona alluvial ribbon aquifers;
 - Note: These aquifers are identified in the Otago Regional Plan: Water for Otago 2004.
- e. Protects Māori cultural values, including wāhi tapu and wāhi tūpuna and other sites of significance to Māori;
- f. Protects the values of heritage sites, precincts and landscape overlays from inappropriate subdivision, use and development; and
- g. Maintains public access to and along lakes and rivers.
- 25.2.1.3 Avoid, where practicable, or remedy or mitigate adverse visual effects of earthworks on visually prominent slopes, natural landforms and ridgelines.
- 25.2.1.4 Manage the scale and extent of earthworks to maintain the amenity values and quality of rural and urban areas.
- 25.2.1.5 Design earthworks to recognise the constraints and opportunities of the site and environment.
- 25.2.1.6 Ensure that earthworks are designed and undertaken in a manner that does not adversely affect infrastructure, buildings and the stability of adjoining sites.
- 25.2.1.7 Encourage limiting the area and volume of earthworks being undertaken on a site at any one time to minimise adverse effects on water bodies and nuisance effects of adverse construction noise, vibration, odour, dust and traffic effects.
- 25.2.1.8 Undertake processes to avoid adverse effects on cultural heritage, including wāhi tapu, wāhi tūpuna and other taonga, and archaeological sites, or where these cannot be avoided, effects are remedied or mitigated.
- 25.2.1.9 Manage the potential adverse effects arising from exposing or disturbing accidentally discovered material by following the Accidental Discovery Protocol in Schedule 25.10.
- 25.2.1.10 Ensure that earthworks that generate traffic movements maintain the safety of roads and accesses, and do not degrade the amenity and quality of surrounding land.
- 25.2.1.11 Ensure that earthworks minimise natural hazard risk to people, communities and property, in particular earthworks undertaken to facilitate land development or natural hazard mitigation.

25.2.2 Objective – The social, cultural and economic wellbeing of people and communities benefits from earthworks

Policies

- 25.2.2.1 Enable earthworks that are necessary to provide for people and communities wellbeing, having particular regard to the importance of:
 - a. Nationally and Regionally Significant Infrastructure;
 - tourism infrastructure and activities, including the continued operation, and provision for future sensitive development of recreation and tourism activities within the Ski Area Sub Zones and the vehicle testing facility within the Waiorau Ski Area Sub Zone;
 - c. minimising the risk of natural hazards;
 - d. enhancing the operational efficiency of farming including maintenance and improvement of track access and fencing; and
 - e. the use and enjoyment of land for recreation, including public walkways and trails.

25.3 Other Provisions and Rules

25.3.1 District Wide

Attention is drawn to the following District Wide chapters.

1 Introduction	2 Definitions	3 Strategic Direction
4 Urban Development	5 Tangata Whenua	6 Landscapes
26 Historic Heritage	27 Subdivision	28 Natural Hazards
29 Transport	30 Energy and Utilities	31 Signs
32 Protected Trees	33 Indigenous Vegetation and Biodiversity	34 Wilding Exotic Trees
35 Temporary Activities and Relocated Buildings	36 Noise	37 Designations
Planning Maps		

- 25.3.1.1 Refer to Chapter 33 Indigenous Vegetation and Biodiversity for earthworks within Significant Natural Areas. The provisions of this chapter apply in addition to the provisions in Chapter 33 Indigenous Vegetation and Biodiversity.
- 25.3.1.2 Earthworks are also managed as part of development activities and modifications to Historic Heritage items and settings identified on the Planning Maps and in Chapter 26 Historic Heritage. The provisions of this chapter apply in addition to the provisions in Chapter 26 Historic Heritage.

25.3.1.3 The rules relating to construction noise and vibration are managed in Chapter 36: Noise. Consideration of construction noise and vibration associated with earthworks are included as matters of discretion in Part 25.7 and assessment matters in Part 25.8 as a component of the management of the potential adverse effects of earthworks.

25.3.2 Interpreting and Applying the Rules

- 25.3.2.1 A permitted activity must comply with all the rules listed in the Activity and Standards tables, and any relevant district wide rules, otherwise a resource consent will be required.
- 25.3.2.2 Where an activity does not comply with a Standard listed in the Standards table, the activity status identified by the Non-Compliance Status column shall apply. Where an activity breaches more than one Standard, the most restrictive status shall apply to the Activity.
- 25.3.2.3 For restricted discretionary activities, the Council shall restrict the exercise of its discretion to the matters listed in 25.7 Matters of Discretion.
- 25.3.2.4 The rules for any zone include any subzone or overlay applicable to that zone, except where otherwise specified.
- 25.3.2.5 Earthworks associated with subdivisions under Chapter 27 are exempt from the following Rules:
 - a. Table 25.2 Maximum Volume;
 - b. Rule 25.5.15 Cut Standard; and
 - c. Rule 25.5.16 Fill Standard.

All other rules in the Earthworks Chapter apply to earthworks associated with a subdivision. Applications for earthworks that are associated with subdivision shall be considered against the matters of discretion for earthworks in Part 25.7 and assessment matters in Part 25.8.

Applications for subdivision involving any earthworks shall be considered against the matters of discretion for earthworks in Part 25.7 and assessment matters in Part 25.8.

- 25.3.2.6 Earthworks within the Ski Area Sub Zones and vehicle testing facilities within the Waoirau Ski Area Sub Zone are exempt from the earthworks rules, with the exception of the following rules that apply:
 - a. Rules 25.5.12 and 25.5.13 that control erosion and sediment and dust;
 - b. Rule 25.5.19 setbacks from waterbodies; and
 - c. Rule 25.5.20 exposing groundwater.

- 25.3.2.7 Earthworks within the Rural Zone, Gibbston Character Zone and Rural Lifestyle Zone to facilitate the construction of a building and landscaping authorised by resource consent within an approved building platform are exempt from the following rules:
 - a. Table 25.2 Maximum Volume;
 - b. Rule 25.5.15 Cut Standard; and
 - c. Rule 25.5.16 Fill Standard.
- 25.3.2.8 The provisions in this chapter to do not apply to the following activities in Chapter 30 Energy and Utilities:
 - a. Earthworks, buildings, structures and National Grid sensitive activities undertaken within the National Grid Yard;
 - b. Earthworks for the placement of underground electricity cables or lines.
 - c. Earthworks for the construction, alteration, or addition to underground lines.
- 25.3.2.9 Earthworks shall be calculated as follows:
 - a. The maximum volume and area of earthworks shall be calculated per site, within any consecutive 12 month period
 - b. Volume shall mean the sum of all earth that is moved within a site and includes the total of any combined cut and fill. Refer to Interpretive Diagrams 25.1 to 25.3 located within Schedule 25.9
- 25.3.2.10 Earthworks for the following shall be exempt from the rules in Tables 25.1 to 25.3:
 - a. Erosion and sediment control except where subject to Rule 25.5.19 setback from waterbodies.
 - b. The digging of holes for offal pits
 - c. Fence posts.
 - d. Drilling bores.
 - e. Mining Activity, Mineral Exploration or Mineral Prospecting.
 - f. Planting riparian vegetation.
 - g. Internments within legally established burial grounds.
 - h. Maintenance of existing vehicle and recreational accesses and tracks, excluding their expansion.
 - i. Deposition of spoil from drain clearance work within the site the drain crosses.

- j. Test pits or boreholes necessary as part of a geotechnical assessment or contaminated land assessment where the ground is reinstated to existing levels within 48 hours.
- k. Firebreaks not exceeding 10 metres width.
- I. Cultivation and cropping.
- m. Fencing in the Rural Zone, Wakatipu Basin Rural Amenity Zone (excluding the Precinct), Rural Lifestyle Zone and Gibbston Character Zone where any cut or fill does not exceed 1 metre in height or any earthworks does not exceed 1 metre in width.
- n. Earthworks where the following National Environmental Standards have regulations that prevail over the District Plan:
 - (i) Resource Management (National Environmental Standards for Electricity Transmission Activities) Regulations 2009.
 - (ii) Resource Management (National Environmental Standard for Assessing and Managing Contaminants in Soil to Protect Human Health) Regulations 2011.
 - (iii) Resource Management (National Environmental Standards for Telecommunication Facilities) Regulations 2016.
 - (iv) Resource Management (National Environmental Standards for Plantation Forestry) Regulations 2016.

25.3.2.11 The following abbreviations are used within this Chapter.

Р	Permitted	С	Controlled
RD	Restricted Discretionary	D	Discretionary
NC	Non Complying	PR	Prohibited

25.3.3 Advice Notes - Regional Council Provisions

- 25.3.3.1 Some earthworks activities including those that:
 - a. involve the diversion of water; including any earthworks structures used for flood hazard mitigation; or
 - b. discharge of stormwater with sediment; or
 - c. modification to water bodies including wetlands; or
 - d. result in the exposure of groundwater aquifers:
 are subject to the Otago Regional Council Regional Plan: Water for Otago 2004.
- 25.3.3.2 Cleanfill and Landfill activities are also subject to the Otago Regional Council Regional Plan: Waste for Otago 1997.

25.3.4 Advice Notes - General

25.3.4.1 Those who wish to undertake earthworks in the vicinity of Queenstown Airport or Wanaka Airport are referred to Figures 1 to 4 of the Planning Maps which identify the Airport Approach and Protection Measures, and Airport Protection Inner Horizontal and

Conical Surfaces for Queenstown Airport and Wanaka Airport. Land use restrictions within these areas are further described in Chapter 37: Designations, Parts D.3 and E.2. Persons who wish to undertake earthworks are advised to consult with the relevant requiring authority and the Civil Aviation Authority.

- 25.3.4.2 Part I of the Heritage New Zealand Pouhere Taonga Act 2014 states that no work may be undertaken on an archaeological site (whether recorded or unrecorded) until an archaeological authority to destroy, damage or modify a site has been granted by Heritage New Zealand Pouhere Taonga in accordance with that Act. Note: A recorded site is an archaeological site recorded via the New Zealand Archaeological Association's Site Recording Scheme and information is available at www.archsite.org.nz.
- 25.3.4.3 Attention is drawn to the following iwi management plans that should be taken into account of and given regard to when assessing resource consent applications:
 - a. Te Tangi a Tauira: The Cry of the People, the Ngāi Tahu ki Murihiku Iwi Management Plan for Natural Resources 2008.
 - b. Kāi Tahu ki Otago Natural Resource Management Plans 1995 and 2005.
- 25.3.4.4 Resource consent may be required for earthworks under the following National Environmental Standards:
 - a. Resource Management (National Environmental Standard for Assessing and Managing Contaminants in Soil to Protect Human Health) Regulations 2011. In particular for earthworks associated with the removal or replacement of fuel storage tanks, earthworks associated with sampling or disturbance of land identified in the Listed Land Use Register held by the Otago Regional Council. In these instances, the NES applies instead of the District Plan provisions.
 - b. The Resource Management (National Environmental Standards for Telecommunication Facilities) Regulations 2016. In particular for earthworks associated with antennas and cabinets. Refer to Chapter 30 Energy and Utilities for clarification as to whether the NES applies instead of the District Plan provisions.
 - c. The Resource Management (National Environmental Standards for Electricity Transmission Activities) Regulations 2009. Refer to Chapter 30 Energy and Utilities for clarification as to whether the NES applies instead of the District Plan provisions.
 - d. The Resource Management (National Environmental Standards for Plantation Forestry) Regulations 2017.

25.4 Rules – Activities

	Table 25.1 - Earthworks Activities	Activity Status
25.4.1	Earthworks that comply with all of the standards in Tables 25.2 and 25.3, except where listed in Table 25.1 as a restricted discretionary or discretionary activity.	Р

	Table 25.1 -	Earthworks Activities	Activity Status
25.4.2	Earthworks that do not comply with the standards for the maximum total volume of earthworks in Table 25.2.		RD
25.4.3	Earthworks for the construction or operation of a Cleanfill Facility.		RD
25.4.4	Earthworks	for the construction or operation of a Landfill.	D
25.4.5	Earthworks 25.4.5.1 25.4.5.2 25.4.5.3	that modify, damage or destroy a wāhi tapu, wāhi tūpuna or other site of significance to Māori whether identified on the Planning Maps or not; or that modify, damage or destroy a listed heritage feature, in Chapter 26.8 Historic Heritage; or within the setting or extent of place of a listed heritage feature in Chapter 26.8 – Historic Heritage.	D
25.4.6		within a Statutory Acknowledgment Area, Tōpuni or dentified on Planning Map 40.	D

25.5 Rules – Standards

	Table 25.2 - Maximum Volume	Maximum Total Volume
25.5.1	Arrowtown Residential Historic Management Zone	100m³
	Arrowtown Town Centre Zone Open Space and Recreation Zones	
25.5.2	Heritage Landscape Overlay Area	10m³
	Heritage Precinct	
	Outstanding Natural Feature	
25.5.3	Low Density Residential Zone	300m ³
	Medium Density Residential Zone	
	High Density Residential Zone	
	Waterfall Park Zone	

	Table 25.2 - Maximum Volume	Maximum Total Volume
25.5.4	Large Lot Residential Zone	400m³
	Rural Residential Zone	
	Rural Lifestyle Zone	
	Wakatipu Basin Rural Amenity Zone and Precinct	
25.5.5	Queenstown Town Centre Zone	500m³
	Wanaka Town Centre Zone	
	Local Shopping Centre Zone	
	Business Mixed Use Zone	
	Airport Zone (Queenstown)	
	Millbrook Resort Zone	
25.5.6	Rural Zone	1000m³
	Gibbston Character Zone	
	Airport Zone (Wanaka)	
25.5.7	25.5.7.1 Roads	a. No limit
	25.5.7.2 Roads located within an Outstanding Natural Feature identified on the Planning Maps	b. 10m³
	Jacks Point Zone	
25.5.8	Residential Activity Areas	500m³
	Open Space Horticulture	
	Open Space Residential	
	Open Space Foreshore	
	Farm Buildings and Craft Activity Area	
	Boating Facilities Area	
25.5.9	Open Space Landscape	1000m³
	Open Space Amenity	

	Table 25.2 - Maximum Volume	Maximum Total Volume
	Homesite	
25.5.10	Open Space Golf	No maximum
	Education	
	Lodge	
	Village	
	Village Homestead Bay	

	Table 25.3 - Standards	Non- Compliance
	Nuisance effects, erosion, sediment generation and run-off	
25.5.11	Earthworks over a contiguous area of land shall not exceed the following area:	RD
	25.5.11.1 2,500m ² where the slope is 10° or greater.	
	25.5.11.2 10,000m ² where the slope is less than 10°.	
25.5.12	25.5.12 Erosion and sediment control measures must be implemented and maintained during earthworks to minimise the amount of sediment exiting the site, entering water bodies, and stormwater networks.	
	Note:	
	Compliance with this standard is generally deemed to be compliance with Erosion and Sediment Control Guide for Land Disturbing Activities in the Auckland region. Auckland Council Guideline Document GD2016/005.	
25.5.13	Dust from earthworks shall be managed through appropriate dust control measures so that dust it does not cause nuisance effects beyond the boundary of the site	RD
	Note:	
	Compliance with this standard is generally deemed to be compliance with section 9 of Erosion and Sediment Control Guide for Land Disturbing Activities in the Auckland region. Auckland Council Guideline Document GD2016/005.	

	Table 25.3 - Standards		Non- Compliance	
25.5.14	Earthworks that discovers any of the following:		RD	
	25.5.14.1 kōiwi tangata (human skeletal remains), wāhi taoka (resources of importance), wāhi tapu (places or features of special significance) or other Māori artefact material, or			
	25.5.14.2	5.14.2 any feature or archaeological material that predates 1900, or		
	25.5.14.3	25.5.14.3 evidence of contaminated land (such as discolouration, vapours, landfill material, significant odours),		
	that is not prov Environmental Contaminants i any resource co with the standa Discovery Proto			
	Height of cut and fill and slope			
25.5.15	The maximum	depth of any cut shall not exceed 2.4 metres.	RD	
	25.5.15.1 This rule shall not apply to roads.			
25.5.16	The maximum height of any fill shall not exceed 2 metres.		RD	
	25.5.16.1 This rule shall not apply to roads and to the backfilling of excavations.			

	Table 25.3 - Standards	Non- Compliance
25.5.17	Earthworks for farm tracks and access ways in the following Zones and Activity Areas shall comply with standards 25.5.18.1 to 25.5.18.3:	RD
	Rural Zone	
	Wakatipu Basin Rural Amenity Zone	
	Gibbston Character Zone	
	Jacks Point Zone Activity Areas:	
	- Open Space Landscape	
	- Open Space Golf	
	Open Space AmenityHomesiteEducationLodge	
	No farm track or access way shall have an upslope cut or batter greater than 1 metre in height.	
	25.5.17.2 All cuts and batters shall not be greater than 65 degrees.	
	25.5.17.3 The maximum height of any fill shall not exceed 2 metres.	
	This standard shall not apply to roads.	
	Setbacks from boundaries	

	Table 25.3 - Standards	Non- Compliance
25.5.18	Earthworks greater than 0.3 metres in height or depth shall be set back from the site boundary the following minimum distances:	RD
	25.5.18.1 Earthworks not supported by retaining walls:	
	a. a distance at least equal to the maximum height of the fill, as measured from the toe of the fill, with a maximum batter slope angle of 1:3 (vertical: horizontal); or	
	 b. 300mm plus a batter slope angle of a maximum of 1:3 (vertical: horizontal), as measured from the crest of the cut. 	
	Refer to Interpretive Diagrams 25.4 and 25.5 located within Schedule 25.9.	
	25.5.18.2 Earthworks supported by retaining walls:	
	 a. Cut or fill supported by a retaining wall must be setback a distance at least equal to the height of the retaining wall; 	
	 b. Cut and fill equal to or less than 0.5m in height is exempt from this rule. Refer to Interpretive Diagrams 25.6 and 25.7 located within Schedule 25.9. 	
	Water bodies	
25.5.19	25.5.19 Earthworks within 10m of the bed of any water body, or any drain or water race that flows to a lake or river, shall not exceed 5m³ in total volume, within any consecutive 12-month period.	
	This rule shall not apply to:	
	25.5.19.1 any artificial water body (watercourse, lake, pond or wetland) that does not flow to a lake or river, including Lake Tewa within the Jacks Point Zone; or	
	25.5.19.2 Maintenance and repairing of existing hazard protection structures in and around a water body.	
25.5.20	Earthworks shall not be undertaken below the water table of any groundwater aquifer, or cause artificial drainage of any groundwater aquifer.	RD

	Table 25.3 - Standards	Non- Compliance
	Cleanfill	
25.5.21	No more than 300m³ of Cleanfill shall be transported by road to or from an area subject to Earthworks.	RD

25.6 Non-Notification of Applications

All applications for resource consent for the following matters shall not require the written consent of other persons and shall not be notified or limited-notified:

25.6.1 Rule 25.5.11 for restricted discretionary activities that exceed the area (m²) standard.

25.7 Matters of Discretion

- 25.7.1 For all restricted discretionary activities discretion shall be restricted to the following matters. These matters may also applicable to any discretionary or non-complying activity.
 - 25.7.1.1 Soil erosion, generation and run-off of sediment.
 - 25.7.1.2 Landscape and visual amenity.
 - 25.7.1.3 Effects on infrastructure, adjacent sites and public roads.
 - 25.7.1.4 Land stability.
 - 25.7.1.5 Effects on water bodies, ecosystem services and biodiversity.
 - 25.7.1.6 Cultural, heritage and archaeological sites.
 - 25.7.1.7 Nuisance effects.
 - 25.7.1.8 Natural Hazards.
 - 25.7.1.9 Functional aspects and positive effects.

25.8 Assessment Matters

- 25.8.1 In considering whether or not to grant consent or impose conditions on a resource consent, regard shall be had, but not be limited by the following assessment matters which are listed in the order of the matters of discretion.
- 25.8.2 Soil erosion and generation of sediments
 - 25.8.2.1 The extent to which the proposal achieves effective erosion and sediment management.

- 25.8.2.2 Whether earthworks will be completed within a short period, reducing the risk of actual and potential adverse effects.
- 25.8.2.3 Whether the extent or impacts of adverse effects from the earthworks can be mitigated by managing the season or staging of when such works occur.
- 25.8.2.4 Whether the proposal is supported with erosion and sediment management design that corresponds to the scale, area, duration of the works and or the sensitivity of receiving environment. In particular where resource consent is required for non-compliance with Rule 25.5.11, this design is prepared by a suitably qualified person.

25.8.3 Landscape and visual amenity

- 25.8.3.1 Whether the design of the earthworks is sympathetic to natural topography.
- 25.8.3.2 Whether any rehabilitation is proposed and to what extent rehabilitation, revegetation or future buildings would mitigate adverse effects, including any re-vegetation or landscaping.
- 25.8.3.3 The duration of earthworks and any timeframes proposed for remedial works and revegetation.
- 25.8.3.4 Within Outstanding Natural Features and Landscapes and, the Rural Landscape landscapes, whether and to what extent earthworks avoid, remedy or mitigate adverse effects or improve landscape quality and character, taking into account:
 - a. physical attributes including geological, topographical features, waterbodies and formative processes of the landscape;
 - b. visual attributes including legibility, existing land management patterns, vegetation patterns, ridgelines or visually prominent areas; and
 - c. cultural attributes including Tangata whenua values, historic and heritage associations.
- 25.8.3.5 The sensitivity of the landscape to absorb change, and whether the earthworks will change the character or quality of the landscape.
- 25.8.3.6 The potential for cumulative effects on the natural form of the landscape.
- 25.8.3.7 Whether the design or location of any new tracks or roads can be modified in order to decrease the effects on the stability, visual quality and amenity values of the landscape.
- 25.8.3.8 The extent earthworks will affect visual amenity values including public or private views and whether the earthworks will be remediated, and the final form of the area affected is consistent with natural topography and land use patterns.

25.8.4 Effects on infrastructure, adjacent sites and public roads

- 25.8.4.1 Whether the earthworks will affect stormwater and overland flows, and the extent to which this creates adverse effects off-site and increases stormwater flows onto other properties, including whether this will exceed existing stormwater design or stormwater management of those properties.
- 25.8.4.2 Whether the earthworks or final ground levels will adversely affect existing infrastructure, utility services and assets.
- 25.8.4.3 Where there will need to be off-site disposal of excess material or cleanfill, traffic generation effects limited to access, road network performance and safety, damage to the carriageway and amenity effects.
- 25.8.4.4 Whether the use of legal instruments are necessary, such as a bond to ensure works are completed, the earthworks area is rehabilitated, or for damage to roads.
- 25.8.4.5 Any other measures employed to reduce the impact on other sensitive receivers such as aircraft operating in the Airport Protection Inner and Conical Surfaces for Queenstown and Wanaka Airports.

25.8.5 Land stability

- 25.8.5.1 The extent to which any proposal demonstrates that fill associated with buildings, retaining, accesses and parking areas comply with the QLDC Land Development and Subdivision Code of Practice, where these matters have not already been addressed through a subdivision consent or building consent pursuant to Building Act 2004.
- 25.8.5.2 Where earthworks are proposed on a site gradient greater than 18.5 degrees (1 in 3), whether advice from a suitably qualified person has been provided to address the stability of the earthworks.
- 25.8.5.3 Whether cut, fill and retaining are designed and undertaken in accordance with the QLDC Land Development and Subdivision Code of Practice.
- 25.8.5.4 Whether the earthworks and any associated retaining structures are designed and located to avoid adverse effects on the stability and safety of surrounding land, buildings, and structures.

25.8.6 Effects on water bodies, ecosystem services and biodiversity

- 25.8.6.1 The effectiveness of sediment control techniques to ensure sediment run-off does not leave the development site or enter water bodies.
- 25.8.6.2 Whether and to what extent any groundwater is likely to be affected, and mitigation measures are proposed to address likely effects.
- 25.8.6.3 The effects of earthworks on the natural character, ecosystem services and biodiversity values of wetlands, lakes and rivers and their margins.

25.8.6.4 The effects on significant natural areas.

25.8.7 Cultural, heritage and archaeological values

- 25.8.7.1 The extent to which the activity modifies or damages wāhi tapu or wāhi taonga, whether tangata whenua have been notified and the outcomes of any consultation.
- 25.8.7.2 The extent to which the activity affects Ngāi Tahu's cultural, spiritual, historic and traditional association with a Statutory Acknowledgment Area having regard to the relevant provisions of the iwi management plans identified in Advice Note 25.3.4.3.
- 25.8.7.3 The extent to which a protocol for the accidental discovery of kōiwi, archaeology and artefacts of Māori origin or other archaeological items has been provided and the effectiveness of the protocol in managing the impact on Mana Whenua cultural heritage if a discovery is made. Using the Accidental Discovery Protocol in Schedule 25.10 as a guide.
- 25.8.7.4 Whether the proposal protects the relationship of Mana Whenua with their cultural heritage.
- 25.8.7.5 Whether the area subject to earthworks contains a recorded archaeological site, and if so the extent to which the proposal would affect any such site and whether any necessary archaeological authority has been obtained from Heritage New Zealand Pouhere Taonga.
- 25.8.7.6 The extent to which earthworks and vibration adversely affect heritage items.

25.8.8 Nuisance effects

- 25.8.8.1 The extent to which earthworks will generate adverse noise, vibration, odour, dust, lighting and traffic effects on the surrounding environment and the effectiveness of proposed mitigation measures, including whether a management plan has ben submitted as part of the application.
- 25.8.8.2 Duration and hours of operation, including whether the activity will generate noise and vibration effects, which detract from the amenity values of the surrounding area to an extent greater than anticipated to accommodate development otherwise provided for by the District Plan.

25.8.9 Natural Hazards

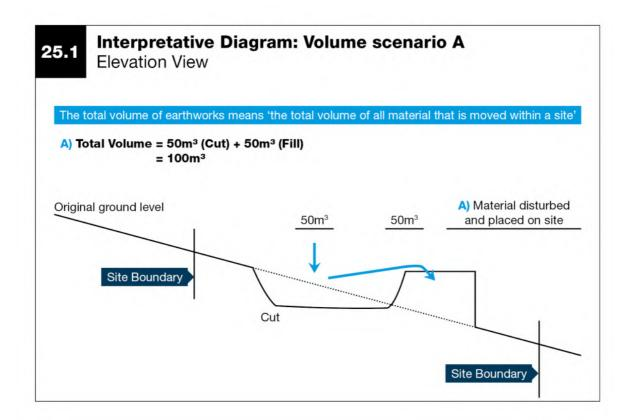
- 25.8.9.1 Whether the earthworks are necessary to avoid, remedy or mitigate the risk of any natural hazard.
- 25.8.9.2 Where the proposal is affected by, or potentially affected by, natural hazards as identified in the Council's natural hazards database, particular regard shall

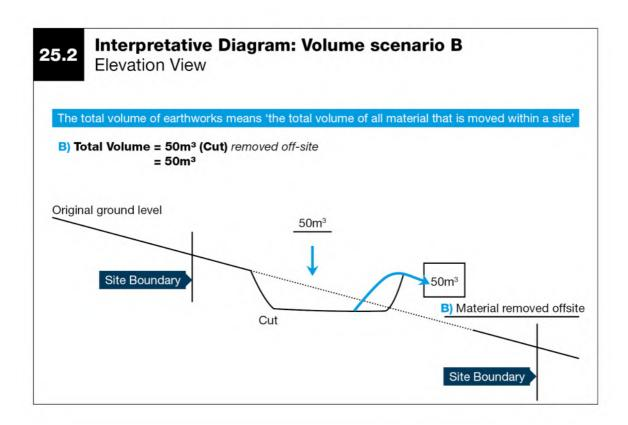
- be had to the Natural Hazards Chapter 28, in particular Policies 28.3.2.1, 28.3.2.2, 28.3.2.3.
- 25.8.9.3 Whether the earthworks and final ground levels will adversely affect an aquifer or an overland flow path or increase the potential risk of flooding within the site or surrounding sites.
- 25.8.9.4 The extent earthworks affect the risk of natural hazards and whether the risk is reduced or not increased.

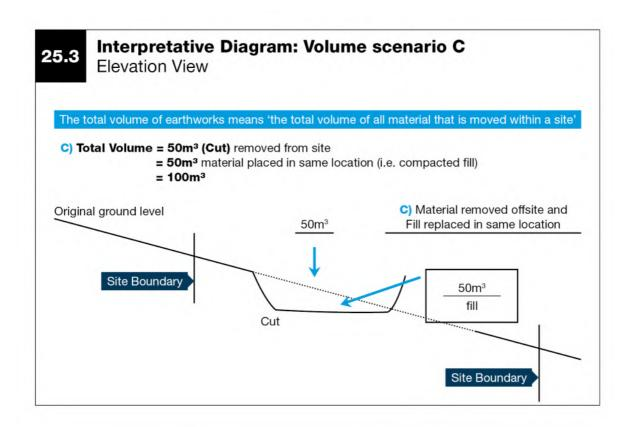
25.8.10 Functional aspects and positive effects

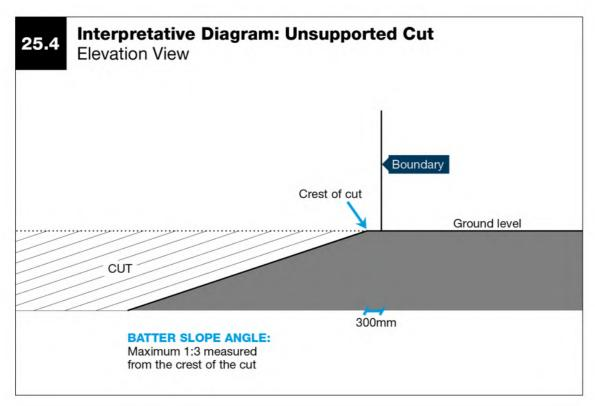
- 25.8.10.1 Whether the earthworks are necessary for the functional or operational requirements of infrastructure, including network utility installation, repair or maintenance.
- 25.8.10.2 The extent to which the earthworks are necessary to accommodate development otherwise provided for by the District Plan.
- 25.8.10.3 Whether the earthworks are associated with farming activities and will enhance operational efficiency including maintenance and improvement of track access, safety and fencing.
- 25.8.10.4 Whether the earthworks are for the purposes of a fire break and the extent of the fire break is necessary.
- 25.8.10.5 Whether the earthworks are for the purposes of public recreation trails that enhance recreational opportunities and access.
- 25.8.10.6 Whether the earthworks are necessary for the remediation of contaminated land and facilitate the efficient use of the land resource.

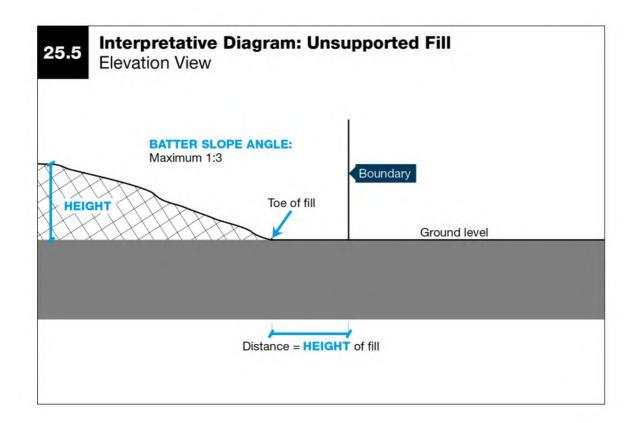
25.9 Schedule 25.9 Interpretive Diagrams

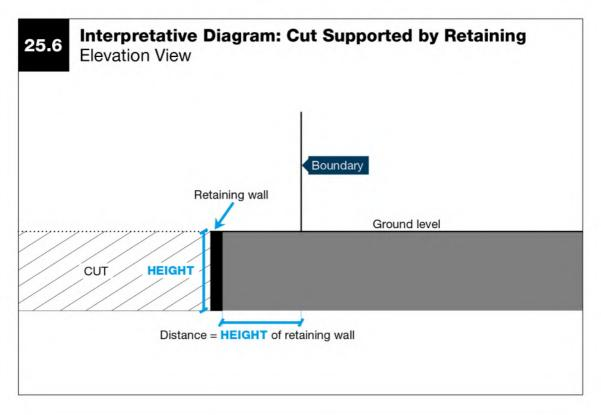


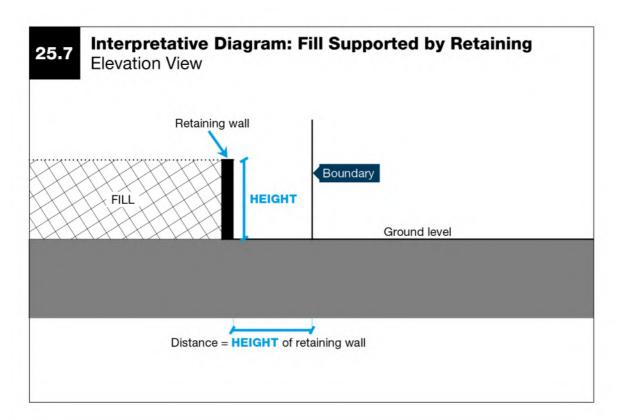












25.10 Schedule 25.10 Accidental Discovery Protocol

Earthworks shall be undertaken as follows:

Upon discovery of any material listed in Rule 25.5.14, the following steps shall be taken:

25.10.1 Cease works and secure the area

- 25.10.1.1 All works shall immediately cease within 20m of any part of the discovery, including shutting down all earth disturbing machinery and stopping all earth moving activities, and in the case of evidence of contaminated land applying controls to minimise discharge of contaminants into the environment.
- 25.10.1.2 The area of the discovery shall be secured, including a sufficient buffer area to ensure that all discovered material remains undisturbed.

25.10.2 Inform relevant authorities and agencies

- 25.10.2.1 The following parties shall be immediately informed of the discovery:
 - a. the New Zealand Police if the discovery is of human remains or kōiwi;
 - b. the Council in all cases;
 - c. Heritage New Zealand Pouhere Taonga if the discovery is an archaeological site, Māori cultural artefact, human remains or kōiwi;

d. Mana Whenua if the discovery is an archaeological site, Māori cultural artefact, or kōiwi.

25.10.3 Wait for and enable inspection of the site

- 25.10.3.1 All works shall cease and provision shall be made to enable the site to be inspected by the relevant authority or agency:
 - a. if the discovery is human remains or kōiwi, the New Zealand Police are required to investigate the human remains to determine whether they are those of a missing person or are a crime scene. The remainder of this process shall not apply until the New Zealand Police confirm that they have no further interest in the discovery; or
 - b. if the discovery is of other than evidence of contaminants, a site inspection for the purpose of initial assessment and response shall be arranged by the Council in consultation with Heritage New Zealand Pouhere Taonga and appropriate Mana Whenua representatives; or
 - c. if the discovery is evidence of contaminants, a suitably qualified person shall complete an initial assessment and provide information to the Council on the assessment and response.

Following site inspection and consultation with all relevant parties, the directions of the Council, as to the area within which work must cease and any changes to controls on discharges of contaminants, shall be complied with, until the requirements of f. are met.

25.10.4 Recommencement of work

- 25.10.4.1 Work within the area determined by the Council at e. shall only recommence when all of the following requirements, so far as relevant to the discovery, have been met:
 - a. Heritage New Zealand has confirmed that an archaeological authority has been approved for the work or that none is required;
 - b. any required notification under the Protected Objects Act 1975 has been made to the Ministry for Culture and Heritage;
 - c. the requirements of the National Environmental Standards for Assessing and Managing Contaminants in Soil to Protect Human Health 2011 have been met;
 - d. any material of scientific or educational importance must be recorded and if appropriate recovered and preserved;
 - e. where the site is of Māori origin and an authority from Heritage New Zealand Pouhere Taonga is not required the Council will confirm, in consultation with Mana Whenua, that:
 - (i) any kōiwi have either been retained where discovered or removed in accordance with the appropriate tikanga; and

- (ii) any agreed revisions to the planned works to be/have been made in order to address adverse effects on Māori cultural values.
- f. any necessary resource consent has been granted to any alteration or amendment to the earthworks or land disturbance that may be necessary to avoid the sensitive materials and that is not otherwise permitted under the Plan or allowed by any existing resource consent.
- g. there are no requirements in the case of archaeological sites that are not of Māori origin and are not covered by Heritage New Zealand Pouhere Taonga Act 2014.

Variation to Stage 1 PDP Chapter 2 Definitions:

<u>Underlined</u> text for additions and strike through text for deletions.

Earthworks	Means the disturbance of land surfaces by the removal or deposition on or change to the profile of land. Earthworks includes excavation, filling, cuts, root raking and blading, firebreaks, batters and the formation of roads, access, driveways, tracks and the deposition and removal of cleanfill. depositing of material, excavation, filling or the formation of roads, banks, and tracks. Excludes the cultivation of land and the digging of holes for offal pits and the erection of posts or
Landfill	Means a site used for the deposit of solid wastes onto or into land. Means the use of land for the primary purpose of providing a disposal facility for the controlled deposit of solid wastes, household wastes and green waste onto or into land. Excludes offal pits, silage pits and silage stacks that are part of a farming activity.
Mining Activity	 Means the use of land and buildings for the primary purpose of the extraction, winning, quarrying, excavation, taking and associated processing of minerals and includes prospecting and exploration. Means operations in connection with mining for any mineral; and includes, when carried out at or near the site where the mining is undertaken: the extraction, transport, treatment, processing, and separation of any mineral or chemical substance from the mineral; and the construction, maintenance, and operation of any works, structures, and other land improvements, and of any related machinery and equipment connected with the operations; and the removal of overburden by mechanical or other means, and the stacking, deposit, storage, and treatment of any substance considered to contain any mineral; and the deposit or discharge of any mineral, material, debris, tailings, refuse, or wastewater produced from or consequent on the operations.

New Definitions Stage 2 PDP:

Cleanfill	Means material that, when buried, will have no adverse effects on people or the		
	environment. Cleanfill material includes virgin natural materials such as clay, soil and rock, and other inert materials, such as concrete or brick, that are free of:		
	(a) combustible, putrescible, degradable or leachable components;		
	(b) hazardous substances;		
	(c) products or materials derived from hazardous waste treatment, hazardous		
	waste stabilisation, or hazardous waste disposal practices;		
	(d) materials that may present a risk to human or animal health, such as		
	medical and veterinary waste, asbestos or radioactive substances; or		
	(e) <u>liquid waste.</u>		
Cleanfill Facility	Means land used solely for the disposal of cleanfill. A cleanfill facility may include stockpiling, rehabilitation and landscaping.		
Mineral Exploration	Means an activity undertaken for the purpose of identifying mineral deposits or		
	occurrences and evaluating the feasibility of mining particular deposits or		
	occurrences of 1 or more minerals; and includes drilling, dredging, or excavations		
	(whether surface or subsurface) that are reasonably necessary to determine the nature and size of a mineral deposit or occurrence.		
Mineral Prospecting	Means any activity undertaken for the purpose of identifying land likely to contain		
willeral Prospecting	mineral deposits or occurrences; and includes the following activities:		
	geological, geochemical, and geophysical surveys;		
	the taking of samples by hand or hand held methods;		
	aerial surveys.		
Regionally Significant	Means:		
<u>Infrastructure</u>	renewable electricity generation facilities, where they supply the National		
	Grid and local distribution network and are operated by an electricity		
	operator;		
	electricity transmission infrastructure forming the National Grid;		
	electricity Distribution Lines identified on the Planning Maps;		
	telecommunication and radio communication facilities*;		
	• municipal infrastructure**;		
	roads classified as being of national or regional importance; and		
	Queenstown and Wanaka airports.		
	* As defined by the Resource Management (National Environmental Standards for		
	Telecommunication Facilities) Regulations 2016.		

** As defined by the Otago Regional Policy Statement 2015.	

Variation to Stage 1 Subdivision and Development Chapter 27:

<u>Underlined</u> text for additions and strike through text for deletions.

27.3.2 Earthworks associated with subdivision

27.3.2.1 Refer to Chapter 25 Earthworks, Rule 25.3.2.5. Earthworks associated with subdivisions are subject to the earthworks standards in Chapter 25 (except the maximum total volume, cut and fill standards). Applications for subdivision involving earthworks shall be assessed against the matters of discretion and assessment matters in Chapter 25. Earthworks undertaken for the development of land associated with any subdivision shall not require a separate resource consent under the rules of the District Wide Earthworks Chapter, but shall be considered against the matters of control or discretion of the District Wide Earthworks Chapter as part of any subdivision activity.

Variation to Stage 1 Jacks Point Zone Chapter 41:

Underlined text for additions and strike through text for deletions.

Page 41-3:

41.3.2.2 Earthworks undertaken for the development of land associated with any subdivision shall be governed by Chapter 27: Subdivision and Development.

Pages 41-13 to 41-15:

Rule 41.5.4 Delete in entirety.

Earthworks (excluding earthworks associated with a subdivision)			RD
41.5.4.1Volume of Earthworks			
The maximum total volume of earthworks (m ³) : in the table below.	shall not exceed th	at specified	
a. The maximum total volume of earthworks shall be calculated per site, within one consecutive 12 month period.			
b. Volume shall mean the sum of all earth that is moved within a site and includes any combination of cut and fill, removing fill off site and replacing fill on site — refer Interpretive Diagrams 5 (a), (b) and (c) of the Earthworks Chapter of the Operative District Plan.			
Activity Area	Maximum		
	Total Volume		
Residential Activity Areas	500 m³		
Village			
Village Homestead Bay			
Open Space Horticulture			
Open Space Residential			

Open Space Foreshore	
Farm Buildings and Craft Activity Area	
Boating Facilities Area	
Open Space Landscape	1,000 m³
Open Space Amenity	
Farm Preserve 1 and 2	
Homesite	
Open Space Golf	No maximum
Education	
Education Innovation Campus	
Lodge	

41.5.4.2 Height of cut and fill and slope

OSL, OSG, OSA, FP-1 and 2, HS, E, EIC and L Activity Areas:

- No road, track or access way shall have an upslope cut or batter greater than 1 metre in height, measured vertically.
- All cuts and batters shall be laid back such that their angle from the horizontal is no more than 65 degrees.
- The maximum height of any fill shall not exceed 2 metres.

c. All other Activity Areas:

- The maximum height of any cut shall not exceed 2.4 metres.
- The maximum height of any fill shall not exceed 2 metres.
- The vertical height of any cut or fill shall not be greater than the distance of the top of the cut or the toe of the fill from the site boundary (see Interpretative Diagram 6 of the Earthworks Chapter of the Operative District Plan), except where the cut or fill is retained, in which case it may be located up to the boundary, if less or equal to 0.5 metre in height.

41.5.4.3 Fill

All fill for residential building platforms and associated retaining walls is to be in accordance with the requirements of NZS 4404:2010 and/or NZS 4431:1989 as appropriate.

14.5.4.4 Environmental Protection Measures

Any person carrying out earthworks shall implement sediment and erosion control measures to avoid sediment effects beyond the boundary of the site.

d. Any person carrying out earthworks shall implement appropriate dust control measures to avoid nuisance effects of dust beyond the boundary of the site.

e. Areas of exposed soil are to be vegetated / re vegetated within 12 months from the completion of works.

41.5.4.5 Water bodies

Earthworks within 7m of the bed of any water body shall not exceed 20m³ in total volume, within one consecutive 12 month period.

f. Any material associated with earthworks activity shall not be positioned within 7m of the bed of any water body or where it may dam, divert or contaminate water.

g. Earthworks shall not:

- cause artificial drainage of any groundwater aquifer;
- cause temporary ponding of any surface water.

41.5.4.6 Cultural heritage and archaeological sites

Earthworks shall not modify, damage or destroy any waahi tapu, waahi taonga or identified feature in Chapter 26, or any archaeological site.

Discretion is restricted to all of the following:

- The nature and scale of the earthworks
- Environmental protection measures
- Remedial works and revegetation
- The effects on landscape and visual amenity values
- The effects on land stability and flooding
- The effects on water bodies
- The effects on cultural and archaeological sites
- Noise

Appendix 2: Recommendations on Submissions and Further Submissions

Appendix 2: Recommendations on Submissions

Part A: Submissions

Submission Number	Submitter	Commissioners' Recommendation	Reference in Report
519.3	New Zealand Tungsten Mining Limited	Accept	12
567.12	Wild Grass Partnership, Wild Grass Investments No 1 Limited & Horizons Investment Trust	Accept in Part	1.4
632.77	RCL Queenstown Pty Ltd, RCL Henley Downs Ltd, RCL Jacks	Accept in Part	1.4
632.78	RCL Queenstown Pty Ltd, RCL Henley Downs Ltd, RCL Jacks	Accept in Part	1.4
762.12	Jacks Point Residential No.2 Ltd, Jacks Point Village Holdings Ltd, Jacks Point Developments Limited, Jacks Point Land Limited, Jacks Point Land No. 2 Limited, Jacks Point Management Limited, Henley D	Accept	1.4
762.13	Jacks Point Residential No.2 Ltd, Jacks Point Village Holdings Ltd, Jacks Point Developments Limited, Jacks Point Land Limited, Jacks Point Land No. 2 Limited, Jacks Point Management Limited, Henley D	Accept	1.4
768.3	Z Energy Ltd, BP Oil NZ Ltd and Mobil Oil NZ Ltd	Accept in Part	12
2019.2	Jonathan Holmes	Accept in part	1.4
2133.1	Tonnie & Erna Spijkerbosch	Reject	1.4
2140.3	Friends of Lake Hayes Society Inc	Reject	1.3, 1.4 & 6.1
2140.4	Friends of Lake Hayes Society Inc	Reject	1.4
2194.10	Chorus	Accept	1.3 & 1.4
2194.11	Chorus	Accept	1.4
2194.12	Chorus	Accept	1.4
2194.13	Chorus	Accept	8

Submission Number	Submitter	Commissioners' Recommendation	Reference in Report
2194.8	Chorus	Accept	3.6
2194.9	Chorus	Accept in Part	4.1
2195.10	Spark New Zealand Trading Ltd	Accept	1.3 & 1.4
2195.11	Spark New Zealand Trading Ltd	Accept	1.4
2195.12	Spark New Zealand Trading Ltd	Accept	1.4
2195.13	Spark New Zealand Trading Ltd	Accept	8
2195.8	Spark New Zealand Trading Ltd	Accept	3.6
2195.9	Spark New Zealand Trading Ltd	Accept in Part	4.1
2222.4	Broadview Villas Limited	Reject	1.3, 1.4 & 6.1
2222.5	Broadview Villas Limited	Reject	1.3, 1.4 & 6.1
2222.6	Broadview Villas Limited	Accept	1.3, 1.4 & 6.1
2224.1	MOUNT CARDRONA STATION LIMITED	Accept in part	1.4
2228.4	T. ROVIN	Reject	1.3, 1.4 & 6.1
2228.5	T. ROVIN	Reject	1.3, 1.4 & 6.1
2228.6	T. ROVIN	Accept	1.3, 1.4 & 6.1
2229.19	R & M DONALDSON	Accept in part	1.4
2230.4	THE ESCARPMENT LIMITED	Reject	1.3, 1.4 & 6.1
2230.5	THE ESCARPMENT LIMITED	Reject	1.3, 1.4 & 6.1
2230.6	THE ESCARPMENT LIMITED	Accept	1.3, 1.4 & 6.1
2239.6	QLDC Chief Executive - submitting on behalf of Queenstown Lakes District Council	Reject	1.3 & 1.4
2239.7	QLDC Chief Executive - submitting on behalf of Queenstown Lakes District Council	Reject	1.3 & 1.4
2242.12	Department of Conservation	Reject	1.3, 1.4 & 3.2
2242.13	Department of Conservation	Accept in Part	3.4
2242.14	Department of Conservation	Accept	3.6
2242.15	Department of Conservation	Accept	4.3
2242.16	Department of Conservation	Accept in Part	8

Submission Number	Submitter	Commissioners' Recommendation	Reference in Report
2242.17	Department of Conservation	Accept	8
2290.4	KAWARAU JET SERVICES HOLDINGS LIMITED	Accept in part	1.4
2291.8	LAKE HAYES INVESTMENTS LIMITED	Accept in part	1.4
2292.7	M McGuinness	Accept in part	1.4
2295.4	Millbrook Country Club	Reject	3.3 & 3.4
2295.5	Millbrook Country Club	Reject	3.3
2295.6	Millbrook Country Club	Accept	3.6
2295.7	Millbrook Country Club	Reject	3.6
2295.8	Millbrook Country Club	Accept in Part	6.1
2308.10	Jon Waterston	Accept in part	1.4
2311.12	Streat Developments Limited	Accept in Part	4.2
2311.13	Streat Developments Limited	Accept	6.1
2311.14	Streat Developments Limited	Reject	7
2311.15	Streat Developments Limited	Accept	10
2314.11	STONERIDGE ESTATE LIMITED	Accept in part	1.4
2315.11	R G DAYMAN	Accept in part	1.4
2316.11	TUI TRUSTEES (2015) LIMITED	Accept in part	1.4
2317.11	MANDEVILLE TRUST / S LECK	Accept in part	1.4
2318.11	C BATCHELOR	Accept in part	1.4
2319.11	D D & J C DUNCAN	Accept in part	1.4
2320.10	G WILLS & T BURDON	Accept in part	1.4
2327.1	lan Dee	Reject	3.5
2329.1	Te Runanga o Moeraki, Kati Huirapa Runaka ki Puketeraki, Te Runanga o Otakou, Hokonui Runanga, Te Runanga o Waihopai, Te Runanga o Awarua and Te Runanga o Oraka-Aparima (Kai Tahu)	Accept in part	1.4
2329.5	Te Runanga o Moeraki, Kati Huirapa Runaka ki Puketeraki, Te Runanga o Otakou, Hokonui Runanga, Te Runanga o	Accept in part	1.4

Submission Number	Submitter	Commissioners' Recommendation	Reference in Report
	Waihopai, Te Runanga o Awarua and Te Runanga o Oraka-Aparima (Kai Tahu)		
2349.1	Sean McLeod	Reject	1.4
2349.10	Sean McLeod	Reject	9
2349.2	Sean McLeod	Reject	10
2349.23	Sean McLeod	Reject	1.3, 1.4 & 6.1
2349.24	Sean McLeod	Reject	1.3, 1.4 & 6.1
2349.25	Sean McLeod	Reject	1.3, 1.4 & 6.1
2349.5	Sean McLeod	Reject	6.1
2349.6	Sean McLeod	Accept in Part	6.2
2349.7	Sean McLeod	Reject	9
2349.8	Sean McLeod	Reject	9
2349.9	Sean McLeod	Reject	9
2373.10	Treble Cone Investments Ltd	Accept in Part	4.2
2373.11	Treble Cone Investments Ltd	Reject	4.3
2373.12	Treble Cone Investments Ltd	Accept	1.3 & 1.4
2373.13	Treble Cone Investments Ltd	Accept in Part	4.3
2373.14	Treble Cone Investments Ltd	Accept	1.3, 1.4 & 6.2
2373.15	Treble Cone Investments Ltd	Accept in Part	1.3, 1.4 & 6.2
2373.16	Treble Cone Investments Ltd	Accept	1.3 & 1.4
2373.17	Treble Cone Investments Ltd	Reject	1.3 & 1.4
2373.18	Treble Cone Investments Ltd	Reject	4.3 & 6.2
2373.19	Treble Cone Investments Ltd	Reject	4.3
2373.26	Treble Cone Investments Ltd	Reject	4.3 & 6.2
2373.4	Treble Cone Investments Ltd	Accept in Part	3.4
2373.5	Treble Cone Investments Ltd	Accept	3.6
2373.6	Treble Cone Investments Ltd	Reject	1.3 & 1.4
2373.7	Treble Cone Investments Ltd	Accept	4.1

Submission Number	Submitter	Commissioners' Recommendation	Reference in Report
2373.8	Treble Cone Investments Ltd	Accept	4.1
2373.9	Treble Cone Investments Ltd	Accept	4.1
2375.17	Church Street Trustee Limited	Reject	1.3 & 1.4
2375.3	Church Street Trustee Limited	Accept	6.1
2375.4	Church Street Trustee Limited	Reject	7
2376.20	Darby Planning LP	Accept in Part	3.4
2376.21	Darby Planning LP	Accept	3.6
2376.22	Darby Planning LP	Reject	1.3 & 1.4
2376.23	Darby Planning LP	Accept	4.1
2376.24	Darby Planning LP	Accept	4.1
2376.25	Darby Planning LP	Accept	4.1
2376.26	Darby Planning LP	Accept in Part	4.2
2376.27	Darby Planning LP	Reject	4.3
2376.28	Darby Planning LP	Accept	1.3 & 1.4
2376.29	Darby Planning LP	Accept	1.4
2376.30	Darby Planning LP	Accept in Part	1.4
2376.31	Darby Planning LP	Accept	1.4
2376.32	Darby Planning LP	Reject	N/A
2376.33	Darby Planning LP	Reject	1.3 & 1.4
2376.34	Darby Planning LP	Accept	1.3, 1.4 & 6.2
2376.35	Darby Planning LP	Reject	4.3
2376.36	Darby Planning LP	Accept in Part	1.3, 1.4 & 6.2
2376.37	Darby Planning LP	Accept	1.3 & 1.4
2376.38	Darby Planning LP	Accept in Part	1.3 & 1.4
2376.39	Darby Planning LP	Accept in Part	1.3, 1.4 & 6.2
2376.40	Darby Planning LP	Reject	4.3
2376.41	Darby Planning LP	Reject	4.3
2376.42	Darby Planning LP	Accept in Part	6.2

Submission Number	Submitter	Commissioners' Recommendation	Reference in Report
2376.43	Darby Planning LP	Accept	10
2376.44	Darby Planning LP	Reject	11
2376.45	Darby Planning LP	Accept in Part	12
2376.46	Darby Planning LP	N/A	N/A
2377.21	Lake Hayes Ltd	Accept in Part	3.4
2377.22	Lake Hayes Ltd	Accept	3.6
2377.23	Lake Hayes Ltd	Reject	1.3 & 1.4
2377.24	Lake Hayes Ltd	Accept	4.1
2377.25	Lake Hayes Ltd	Accept	4.1
2377.26	Lake Hayes Ltd	Accept	4.1
2377.27	Lake Hayes Ltd	Accept	4.2
2377.28	Lake Hayes Ltd	Accept	1.3 & 1.4
2377.29	Lake Hayes Ltd	Reject	1.3 & 1.4
2377.30	Lake Hayes Ltd	Accept in Part	1.3 & 1.4
2377.31	Lake Hayes Ltd	Accept	1.3, 1.4 & 6.2
2377.32	Lake Hayes Ltd	Accept in Part	1.3, 1.4 & 6.2
2377.33	Lake Hayes Ltd	Accept	1.3 & 1.4
2377.34	Lake Hayes Ltd	Accept in Part	6.2
2377.35	Lake Hayes Ltd	Accept in Part	6.2
2377.36	Lake Hayes Ltd	Accept	10
2377.37	Lake Hayes Ltd	Reject	11
2381.10	Henley Downs Farm Holdings Ltd and Henley Downs Land Holdings Ltd	Accept	4.2
2381.11	Henley Downs Farm Holdings Ltd and Henley Downs Land Holdings Ltd	Accept	1.3 & 1.4
2381.12	Henley Downs Farm Holdings Ltd and Henley Downs Land Holdings Ltd	Accept	1.4
2381.13	Henley Downs Farm Holdings Ltd and Henley Downs Land Holdings Ltd	Reject	1.4

Submission Number	Submitter	Commissioners' Recommendation	Reference in Report
2381.14	Henley Downs Farm Holdings Ltd and Henley Downs Land Holdings Ltd	Accept	1.4 & 6.2
2381.15	Henley Downs Farm Holdings Ltd and Henley Downs Land Holdings Ltd	Accept in Part	1.4 & 6.2
2381.16	Henley Downs Farm Holdings Ltd and Henley Downs Land Holdings Ltd	Accept	1.4
2381.17	Henley Downs Farm Holdings Ltd and Henley Downs Land Holdings Ltd	Accept in Part	1.4
2381.18	Henley Downs Farm Holdings Ltd and Henley Downs Land Holdings Ltd	Accept in Part	1.4 & 6.2
2381.19	Henley Downs Farm Holdings Ltd and Henley Downs Land Holdings Ltd	Reject	1.4
2381.20	Henley Downs Farm Holdings Ltd and Henley Downs Land Holdings Ltd	Accept	10
2381.21	Henley Downs Farm Holdings Ltd and Henley Downs Land Holdings Ltd	Reject	11
2381.28	Henley Downs Farm Holdings Ltd and Henley Downs Land Holdings Ltd	Accept in Part	12
2381.37	Henley Downs Farm Holdings Ltd and Henley Downs Land Holdings Ltd	Accept in Part	1.4
2381.38	Henley Downs Farm Holdings Ltd and Henley Downs Land Holdings Ltd	Accept in Part	1.4
2381.39	Henley Downs Farm Holdings Ltd and Henley Downs Land Holdings Ltd	Accept	13
2381.4	Henley Downs Farm Holdings Ltd and Henley Downs Land Holdings Ltd	Accept in Part	3.4
2381.5	Henley Downs Farm Holdings Ltd and Henley Downs Land Holdings Ltd	Accept	3.6
2381.6	Henley Downs Farm Holdings Ltd and Henley Downs Land Holdings Ltd	Reject	1.3 & 1.4
2381.7	Henley Downs Farm Holdings Ltd and Henley Downs Land Holdings Ltd	Accept	4.1
2381.8	Henley Downs Farm Holdings Ltd and Henley Downs Land Holdings Ltd	Accept	4.1

Submission Number	Submitter	Commissioners' Recommendation	Reference in Report
2381.9	Henley Downs Farm Holdings Ltd and Henley Downs Land Holdings Ltd	Accept	4.1
2382.1	Glendhu Bay Trustees Ltd	Reject	1.4
2382.10	Glendhu Bay Trustees Ltd	Accept	4.1
2382.11	Glendhu Bay Trustees Ltd	Accept	4.2
2382.12	Glendhu Bay Trustees Ltd	Accept	1.3 & 1.4
2382.13	Glendhu Bay Trustees Ltd	Reject	6.1
2382.14	Glendhu Bay Trustees Ltd	Reject	N/A
2382.15	Glendhu Bay Trustees Ltd	Accept	1.3, 1.4 & 6.2
2382.16	Glendhu Bay Trustees Ltd	Accept in Part	1.3, 1.4 & 6.2
2382.17	Glendhu Bay Trustees Ltd	Accept	1.3 & 1.4
2382.18	Glendhu Bay Trustees Ltd	Accept in Part	1.3 & 1.4
2382.19	Glendhu Bay Trustees Ltd	Accept in Part	1.4 & 6.2
2382.20	Glendhu Bay Trustees Ltd	Accept in Part	6.2
2382.21	Glendhu Bay Trustees Ltd	Accept	10
2382.22	Glendhu Bay Trustees Ltd	Reject	11
2382.23	Glendhu Bay Trustees Ltd	Accept in Part	12
2382.5	Glendhu Bay Trustees Ltd	Accept in Part	3.4
2382.6	Glendhu Bay Trustees Ltd	Accept	3.6
2382.7	Glendhu Bay Trustees Ltd	Reject	1.3 & 1.4
2382.8	Glendhu Bay Trustees Ltd	Accept	4.1
2382.9	Glendhu Bay Trustees Ltd	Accept	4.1
2384.10	Soho Ski Area Limited, Blackmans Creek No.1 LP	Accept	4.2
2384.11	Soho Ski Area Limited, Blackmans Creek No.1 LP	Accept	1.3 & 1.4
2384.12	Soho Ski Area Limited, Blackmans Creek No.1 LP	Accept	1.3, 1.4 & 6.2
2384.13	Soho Ski Area Limited, Blackmans Creek No.1 LP	Accept in Part	1.3, 1.4 & 6.2

Submission Number	Submitter	Commissioners' Recommendation	Reference in Report
2384.14	Soho Ski Area Limited, Blackmans Creek No.1 LP	Accept	1.3 & 1.4
2384.15	Soho Ski Area Limited, Blackmans Creek No.1 LP	Accept in Part	1.4 & 6.2
2384.16	Soho Ski Area Limited, Blackmans Creek No.1 LP	Reject	4.3
2384.17	Soho Ski Area Limited, Blackmans Creek No.1 LP	Reject	4.3
2384.18	Soho Ski Area Limited, Blackmans Creek No.1 LP	Reject	4.3
2384.19	Soho Ski Area Limited, Blackmans Creek No.1 LP	Reject	4.3
2384.20	Soho Ski Area Limited, Blackmans Creek No.1 LP	Reject	4.3
2384.21	Soho Ski Area Limited, Blackmans Creek No.1 LP	Reject	4.3
2384.28	Soho Ski Area Limited, Blackmans Creek No.1 LP	Accept in Part	3.1, 3.6 & 3.8
2384.4	Soho Ski Area Limited, Blackmans Creek No.1 LP	Accept in Part	3.4
2384.5	Soho Ski Area Limited, Blackmans Creek No.1 LP	Accept	3.6
2384.6	Soho Ski Area Limited, Blackmans Creek No.1 LP	Reject	1.3 & 1.4
2384.7	Soho Ski Area Limited, Blackmans Creek No.1 LP	Accept	4.1
2384.8	Soho Ski Area Limited, Blackmans Creek No.1 LP	Accept	4.1
2384.9	Soho Ski Area Limited, Blackmans Creek No.1 LP	Accept	4.1
2385.15	BOXER HILLS TRUST	Accept in part	1.4
2386.17	BOXER HILL TRUST	Accept in part	1.4
2386.20	BOXER HILL TRUST	Accept in part	1.4
2387.16	TROJAN HELMET LIMITED	Reject	1.3, 1.4 & 6.1

Submission Number	Submitter	Commissioners' Recommendation	Reference in Report
2387.17	TROJAN HELMET LIMITED	Reject	N/A
2388.2	WATERFALL PARK DEVELOPMENTS LIMITED	Accept in part	1.4
2388.3	WATERFALL PARK DEVELOPMENTS LIMITED	Accept	3.6
2389.11	WATERFALL PARK DEVELOPMENTS LIMITED	Accept in part	1.4
2442.10	Transpower New Zealand Limited	Accept	4.1
2442.11	Transpower New Zealand Limited	Accept	4.1
2442.12	Transpower New Zealand Limited	Accept in Part	11
2442.13	Transpower New Zealand Limited	Accept	11
2442.6	Transpower New Zealand Limited	Accept	4.1
2442.7	Transpower New Zealand Limited	Accept in Part	3.6
2442.8	Transpower New Zealand Limited	Accept	3.7
2442.9	Transpower New Zealand Limited	Accept	4.1
2446.10	Heritage New Zealand	Accept	5
2446.11	Heritage New Zealand	Reject	1.3 & 1.4
2446.12	Heritage New Zealand	Accept	1.3 & 1.4
2446.13	Heritage New Zealand	Reject	1.3 & 1.4
2446.14	Heritage New Zealand	Accept	8
2446.15	Heritage New Zealand	Accept	8
2446.16	Heritage New Zealand	Accept	10
2446.7	Heritage New Zealand	Accept	3.1
2446.8	Heritage New Zealand	Accept	4.1
2446.9	Heritage New Zealand	Accept in Part	1.3, 1.4 & 5
2448.2	Millennium & Copthorne Hotels NZ Ltd	Reject	1.4 & 1.6
2454.1	NZSki Ltd	Reject	1.5 & 4.3
2454.2	NZSki Ltd	Accept	4.3 & 6.2
2454.3	NZSki Ltd	Reject	4.3

Submission Number	Submitter	Commissioners' Recommendation	Reference in Report
2454.4	NZSki Ltd	Reject	1.5 & 4.3
2454.5	NZSki Ltd	Reject	4.3
2454.6	NZSki Ltd	Reject	3.8
2454.7	NZSki Ltd	Accept in Part	4.3
2454.8	NZSki Ltd	Reject	4.3
2455.13	Otago Fish and Game Council	Accept	1.3 & 1.4
2455.14	Otago Fish and Game Council	Accept	6.2
2455.15	Otago Fish and Game Council	Accept	1.3 & 1.4
2455.16	Otago Fish and Game Council	Accept	3.1
2455.17	Otago Fish and Game Council	Accept in Part	6.2
2455.18	Otago Fish and Game Council	Accept	8
2455.19	Otago Fish and Game Council	Accept	8
2457.10	Paterson Pitts (Wanaka)	Accept in Part	4.2
2457.11	Paterson Pitts (Wanaka)	Accept in Part	6.2
2457.12	Paterson Pitts (Wanaka)	Accept in Part	6.2
2457.13	Paterson Pitts (Wanaka)	Accept	6.2
2457.14	Paterson Pitts (Wanaka)	Accept in Part	6.2
2457.15	Paterson Pitts (Wanaka)	Accept in Part	6.2
2457.16	Paterson Pitts (Wanaka)	Reject	7
2457.17	Paterson Pitts (Wanaka)	Accept in Part	8
2457.2	Paterson Pitts (Wanaka)	Accept	2
2457.3	Paterson Pitts (Wanaka)	Accept	3.1 &3.2
2457.4	Paterson Pitts (Wanaka)	Accept	3.4
2457.5	Paterson Pitts (Wanaka)	Accept	3.7
2457.6	Paterson Pitts (Wanaka)	Accept	3.7
2457.7	Paterson Pitts (Wanaka)	Accept	1.4
2457.8	Paterson Pitts (Wanaka)	Accept	11
2457.9	Paterson Pitts (Wanaka)	Reject	1.3 & 1.4

Submission Number	Submitter	Commissioners' Recommendation	Reference in Report
2460.1	Queenstown Central Limited	Reject	N/A
2460.2	Queenstown Central Limited	Accept in Part	6.2
2462.1	Queenstown Park Limited	Reject	3.2
2462.2	Queenstown Park Limited	Accept in Part	1.3 & 1.4
2462.21	Queenstown Park Limited	Reject	4.2
2462.3	Queenstown Park Limited	Accept in Part	3.1 & 3.5
2462.4	Queenstown Park Limited	Accept	3.6
2462.5	Queenstown Park Limited	Reject	1.3 & 1.4
2462.6	Queenstown Park Limited	Reject	1.3, 1.4 & 4.2
2462.7	Queenstown Park Limited	Reject	1.3, 1.4 & 6.2
2465.2	RCL Henley Downs Ltd	Accept in Part	1.3 & 1.4
2466.15	Real Journeys Ltd	Reject	3.2
2466.151	Real Journeys Ltd	Accept in Part	6.2
2466.152	Real Journeys Ltd	Accept in Part	1.3 & 1.4
2466.153	Real Journeys Ltd	Reject	4.3
2466.154	Real Journeys Ltd	Reject	4.3
2466.16	Real Journeys Ltd	Reject	4.1
2466.17	Real Journeys Ltd	Accept	4.3
2466.18	Real Journeys Ltd	Reject	4.2
2466.19	Real Journeys Ltd	Reject	1.3 & 1.4
2466.20	Real Journeys Ltd	Accept in Part	1.3 & 1.4
2466.21	Real Journeys Ltd	Reject	1.3, 1.4 & 6.1
2466.22	Real Journeys Ltd	Accept in Part	6.2
2466.23	Real Journeys Ltd	Accept	6.2
2466.24	Real Journeys Ltd	Accept in Part	6.2
2466.25	Real Journeys Ltd	Reject	1.3 & 1.4
2466.26	Real Journeys Ltd	Accept in Part	6.2
2466.27	Real Journeys Ltd	Reject	6.2

Submission Number	Submitter	Commissioners' Recommendation	Reference in Report
2466.28	Real Journeys Ltd	Accept in Part	8
2466.29	Real Journeys Ltd	Reject	8
2466.30	Real Journeys Ltd	Reject	10
2466.54	Real Journeys Ltd	Accept	3.4
2466.55	Real Journeys Ltd	Accept in Part	3.1 & 3.5
2466.56	Real Journeys Ltd	Accept	3.6
2466.8	Real Journeys Ltd	Reject	1.5 & 6.2
2466.9	Real Journeys Ltd	Accept in Part	1.3 & 1.4
2468.1	Remarkables Park Ltd	Reject	3.2
2468.2	Remarkables Park Ltd	Reject	3.1 & 3.2
2468.3	Remarkables Park Ltd	Accept in Part	1.3 & 1.4
2468.4	Remarkables Park Ltd	Accept in Part	3.1 & 3.5
2468.5	Remarkables Park Ltd	Accept	3.6
2468.6	Remarkables Park Ltd	Accept	1.3 & 1.4
2468.7	Remarkables Park Ltd	Accept	1.3 & 1.4
2468.8	Remarkables Park Ltd	Accept	1.3, 1.4 & 6.2
2468.9	Remarkables Park Ltd	Accept in Part	1.3 & 1.4
2478.10	Vodafone New Zealand Limited	Accept	1.3 & 1.4
2478.11	Vodafone New Zealand Limited	Accept	1.3 & 1.4
2478.12	Vodafone New Zealand Limited	Accept	1.3 & 1.4
2478.13	Vodafone New Zealand Limited	Accept	8
2478.8	Vodafone New Zealand Limited	Accept	3.6
2478.9	Vodafone New Zealand Limited	Accept in Part	4.1
2484.1	Z Energy Ltd, BP Oil NZ Ltd, Mobil Oil NZ Ltd (the Oil Companies)	Accept in Part	3.1 & 3.5
2484.10	Z Energy Ltd, BP Oil NZ Ltd, Mobil Oil NZ Ltd (the Oil Companies)	Accept	11
2484.2	Z Energy Ltd, BP Oil NZ Ltd, Mobil Oil NZ Ltd (the Oil Companies)	Accept in Part	3.2

Submission Number	Submitter	Commissioners' Recommendation	Reference in Report
2484.21	Z Energy Ltd, BP Oil NZ Ltd, Mobil Oil NZ Ltd (the Oil Companies)	Accept	1.3 & 1.4
2484.22	Z Energy Ltd, BP Oil NZ Ltd, Mobil Oil NZ Ltd (the Oil Companies)	Accept	10
2484.23	Z Energy Ltd, BP Oil NZ Ltd, Mobil Oil NZ Ltd (the Oil Companies)	Accept	1.3 & 1.4
2484.3	Z Energy Ltd, BP Oil NZ Ltd, Mobil Oil NZ Ltd (the Oil Companies)	Accept	4.1
2484.4	Z Energy Ltd, BP Oil NZ Ltd, Mobil Oil NZ Ltd (the Oil Companies)	Accept	4.1
2484.5	Z Energy Ltd, BP Oil NZ Ltd, Mobil Oil NZ Ltd (the Oil Companies)	Reject	1.3 & 1.4
2484.6	Z Energy Ltd, BP Oil NZ Ltd, Mobil Oil NZ Ltd (the Oil Companies)	Accept	6.2
2484.7	Z Energy Ltd, BP Oil NZ Ltd, Mobil Oil NZ Ltd (the Oil Companies)	Accept	1.3 & 1.4
2484.8	Z Energy Ltd, BP Oil NZ Ltd, Mobil Oil NZ Ltd (the Oil Companies)	Accept	11
2485.11	ZJV (NZ) Limited	Accept	1.3, 1.4 & 6.1
2487.14	BSTGT Limited	Reject	1.3 & 1.4
2492.1	Cardrona Alpine Resort Limited	Reject	4.3
2492.10	Cardrona Alpine Resort Limited	Reject	4.1
2492.11	Cardrona Alpine Resort Limited	Accept	1.3, 1.4 & 4.3
2492.115	Cardrona Alpine Resort Limited	Accept	3.1
2492.116	Cardrona Alpine Resort Limited	Accept	3.1
2492.117	Cardrona Alpine Resort Limited	Accept	3.1
2492.118	Cardrona Alpine Resort Limited	Accept	3.1
2492.119	Cardrona Alpine Resort Limited	Accept	3.1
2492.120	Cardrona Alpine Resort Limited	Accept	3.1
2492.12	Cardrona Alpine Resort Limited	Reject	4.2
2492.13	Cardrona Alpine Resort Limited	Reject	1.3 & 1.4
2492.14	Cardrona Alpine Resort Limited	Accept in Part	1.3 & 1.4

Submission Number	Submitter	Commissioners' Recommendation	Reference in Report
2492.15	Cardrona Alpine Resort Limited	Reject	1.3, 1.4 & 6.1
2492.16	Cardrona Alpine Resort Limited	Accept in Part	6.2
2492.17	Cardrona Alpine Resort Limited	Accept	6.2
2492.18	Cardrona Alpine Resort Limited	Accept in Part	6.2
2492.19	Cardrona Alpine Resort Limited	Reject	1.3 & 1.4
2492.2	Cardrona Alpine Resort Limited	Reject	4.3
2492.20	Cardrona Alpine Resort Limited	Accept in Part	6.2
2492.21	Cardrona Alpine Resort Limited	Reject	6.2
2492.22	Cardrona Alpine Resort Limited	Accept in Part	8
2492.23	Cardrona Alpine Resort Limited	Reject	8
2492.24	Cardrona Alpine Resort Limited	Reject	10
2492.48	Cardrona Alpine Resort Limited	Accept	3.4
2492.49	Cardrona Alpine Resort Limited	Accept in Part	3.1 & 3.5
2492.50	Cardrona Alpine Resort Limited	Accept	3.6
2492.9	Cardrona Alpine Resort Limited	Reject	3.2
2493.11	Skyline Enterprises Limited	Reject	4.2
2493.12	Skyline Enterprises Limited	Reject	6.1
2493.13	Skyline Enterprises Limited	Reject	6.1
2494.13	Te Anau Developments Limited	Reject	3.2
2494.14	Te Anau Developments Limited	Reject	4.1
2494.149	Te Anau Developments Limited	Accept in Part	1.3 & 1.4
2494.15	Te Anau Developments Limited	Accept	4.3
2494.153	Te Anau Developments Limited	Accept	3.1
2494.154	Te Anau Developments Limited	Accept	3.1
2494.155	Te Anau Developments Limited	Accept	3.1
2494.156	Te Anau Developments Limited	Accept	3.1
2494.157	Te Anau Developments Limited	Accept	3.1
2494.158	Te Anau Developments Limited	Accept	3.1

Submission Number	Submitter	Commissioners' Recommendation	Reference in Report
2494.16	Te Anau Developments Limited	Reject	4.2
2494.17	Te Anau Developments Limited	Reject	1.3 & 1.4
2494.18	Te Anau Developments Limited	Accept in Part	1.3 & 1.4
2494.19	Te Anau Developments Limited	Reject	1.3 & 1.4
2494.20	Te Anau Developments Limited	Accept in Part	6.2
2494.21	Te Anau Developments Limited	Accept	6.2
2494.22	Te Anau Developments Limited	Accept in Part	6.2
2494.23	Te Anau Developments Limited	Reject	1.3 & 1.4
2494.24	Te Anau Developments Limited	Accept in Part	6.2
2494.25	Te Anau Developments Limited	Reject	6.2
2494.26	Te Anau Developments Limited	Accept in Part	8
2494.27	Te Anau Developments Limited	Reject	8
2494.28	Te Anau Developments Limited	Reject	10
2494.52	Te Anau Developments Limited	Accept	3.4
2494.53	Te Anau Developments Limited	Accept	3.1
2494.54	Te Anau Developments Limited	Accept	3.1
2494.6	Te Anau Developments Limited	Reject	1.5
2494.7	Te Anau Developments Limited	Reject	1.3 & 1.4
2495.10	Young Changemakers - Wakatipu Youth Trust Advisory Group	Reject	1.4
2495.2	Young Changemakers - Wakatipu Youth Trust Advisory Group	Accept	1.4
2497.1	Otago Regional Council	Reject	1.3 & 1.4
2497.2	Otago Regional Council	Accept	4.1
2497.3	Otago Regional Council	Accept in Part	1.4
2508.3	Aurora Energy Limited	Accept	1.4
2508.4	Aurora Energy Limited	Accept	8
2538.23	NZ Transport Agency	Accept in Part	3.1 & 3.5
2538.24	NZ Transport Agency	Accept	3.6

Submission Number	Submitter	Commissioners' Recommendation	Reference in Report
2538.25	NZ Transport Agency	Accept	3.7
2538.26	NZ Transport Agency	Accept	3.7
2538.27	NZ Transport Agency	Accept	1.3 & 1.4
2538.28	NZ Transport Agency	Reject	6.2
2538.29	NZ Transport Agency	Accept	8
2538.30	NZ Transport Agency	Accept	8
2538.31	NZ Transport Agency	Accept	8
2539.1	Eco Sustainability Development Limited	Reject	6.2
2539.2	Eco Sustainability Development Limited	Accept	6.2
2539.3	Eco Sustainability Development Limited	Reject	6.2
2540.33	Federated Farmers of New Zealand	Reject	2
2540.34	Federated Farmers of New Zealand	Accept	1.3, 1.4 &3.1
2540.35	Federated Farmers of New Zealand	Accept	1.3, 1.4 &3.1
2540.36	Federated Farmers of New Zealand	Accept in Part	3.4
2540.37	Federated Farmers of New Zealand	Reject	1.3, 1.4 & 3.3
2540.38	Federated Farmers of New Zealand	Accept in Part	3.1 & 3.5
2540.39	Federated Farmers of New Zealand	Accept in Part	3.1 & 3.6
2540.40	Federated Farmers of New Zealand	Accept	3.7
2540.41	Federated Farmers of New Zealand	Accept	1.4
2540.42	Federated Farmers of New Zealand	Accept	1.4
2540.43	Federated Farmers of New Zealand	Accept	1.4
2540.44	Federated Farmers of New Zealand	Accept	1.4
2540.45	Federated Farmers of New Zealand	Accept	1.4
2540.46	Federated Farmers of New Zealand	Accept	1.4
2540.47	Federated Farmers of New Zealand	Reject	5
2540.48	Federated Farmers of New Zealand	Accept	1.3 & 1.4
2540.49	Federated Farmers of New Zealand	Accept	1.3 & 1.4
2540.50	Federated Farmers of New Zealand	Reject	6.2

Submission Number	Submitter	Commissioners' Recommendation	Reference in Report
2540.51	Federated Farmers of New Zealand	Accept	1.3 & 1.4
2540.52	Federated Farmers of New Zealand	Accept	1.3 & 1.4
2540.53	Federated Farmers of New Zealand	Accept	8
2540.54	Federated Farmers of New Zealand	Reject	1.3, 1.4 & 11
2540.55	Federated Farmers of New Zealand	Accept	1.3, 1.4 & 11
2540.56	Federated Farmers of New Zealand	Accept	1.3, 1.4 & 11
2549.2	Glentui Heights Limited	Reject	1.4 & 1.6
2552.2	Greenwood Group Ltd	Reject	1.3, 1.4 & 1.6
2560.3	Jade Lake Queenstown Ltd	Reject	1.6
2575.19	Queenstown Trails Trust	Accept	3.6
2575.6	Queenstown Trails Trust	Accept in Part	3.1 & 3.5
2575.7	Queenstown Trails Trust	Reject	4.2
2581.15	Go Orange Limited	Reject	3.5
2581.153	Go Orange Limited	Accept	3.1 & 3.7
2581.154	Go Orange Limited	Accept	3.1 & 3.7
2581.155	Go Orange Limited	Accept	3.1 & 3.7
2581.156	Go Orange Limited	Accept	3.1 & 3.7
2581.157	Go Orange Limited	Accept	3.1 & 3.7
2581.158	Go Orange Limited	Accept	3.1 & 3.7
2581.16	Go Orange Limited	Reject	4.1
2581.17	Go Orange Limited	Accept	4.3
2581.18	Go Orange Limited	Reject	4.2
2581.19	Go Orange Limited	Reject	1.3 & 1.4
2581.20	Go Orange Limited	Accept in Part	1.3 & 1.4
2581.21	Go Orange Limited	Reject	1.3 & 1.4
2581.22	Go Orange Limited	Accept in Part	6.2
2581.23	Go Orange Limited	Accept	6.2
2581.24	Go Orange Limited	Accept in Part	6.2

Submission Number	Submitter	Commissioners' Recommendation	Reference in Report
2581.25	Go Orange Limited	Reject	1.3 & 1.4
2581.26	Go Orange Limited	Accept in Part	6.2
2581.27	Go Orange Limited	Reject	6.2
2581.28	Go Orange Limited	Accept in Part	8
2581.29	Go Orange Limited	Reject	8
2581.30	Go Orange Limited	Reject	10
2581.54	Go Orange Limited	Accept	3.4
2581.55	Go Orange Limited	Accept in Part	3.1 & 3.5
2581.56	Go Orange Limited	Accept	3.6
2581.8	Go Orange Limited	Reject	1.5
2581.9	Go Orange Limited	Accept in Part	1.3 & 1.4
2584.8	Slopehill Properties Limited	Reject	1.3, 1.4 & 1.6
2618.2	Queenstown Airport Corporation	Accept in Part	3.1 - 3.6
2618.3	Queenstown Airport Corporation	Accept	4.1
2618.4	Queenstown Airport Corporation	Accept	1.4
2618.5	Queenstown Airport Corporation	Reject	1.3 & 1.4
2618.6	Queenstown Airport Corporation	Accept in Part	6.2
2618.7	Queenstown Airport Corporation	Accept	8
2618.8	Queenstown Airport Corporation	Accept	8
2618.9	Queenstown Airport Corporation	Accept	11

Part B: Further Submissions

Further Submission Number	Relevant Submission Number	Submitter	Commissioners' Recommendation	Reference in Report
FS1015.134	768.3	Straterra	Accept in Part	12
FS1015.39	519.3	Straterra	Accept	12
FS1040.23	519.3	Forest and Bird	Reject	12

Further Submission Number	Relevant Submission Number	Submitter	Commissioners' Recommendation	Reference in Report
FS1219.78	632.77	Bravo Trustee Company	Accept in Part	1.4
FS1219.79	632.78	Bravo Trustee Company	Accept in Part	1.4
FS1252.78	632.77	Tim & Paula Williams	Accept in Part	1.4
FS1252.79	632.78	Tim & Paula Williams	Accept in Part	1.4
FS1275.124	567.12	"Jacks Point" (Submitter number 762 and 856)	Accept in Part	1.4
FS1275.251	632.77	"Jacks Point" (Submitter number 762 and 856)	Accept in Part	1.4
FS1275.252	632.78	"Jacks Point" (Submitter number 762 and 856)	Accept in Part	1.4
FS1277.158	762.12	Jacks Point Residents and Owners Association	Accept	1.4
FS1277.159	762.13	Jacks Point Residents and Owners Association	Accept	1.4
FS1277.81	632.77	Jacks Point Residents and Owners Association	Accept in Part	1.4
FS1277.82	632.78	Jacks Point Residents and Owners Association	Accept in Part	1.4
FS1283.191	632.77	MJ and RB Williams and Brabant	Accept in Part	1.4
FS1283.192	632.78	MJ and RB Williams and Brabant	Accept in Part	1.4

Further Submission Number	Relevant Submission Number	Submitter	Commissioners' Recommendation	Reference in Report
FS1316.139	762.12	Harris-Wingrove Trust	Reject	1.4
FS1316.140	762.13	Harris-Wingrove Trust	Reject	1.4
FS1316.77	632.77	Harris-Wingrove Trust	Accept in Part	1.4
FS1316.78	632.78	Harris-Wingrove Trust	Accept in Part	1.4
FS1356.3	519.3	Cabo Limited	Reject	12
FS2701.16	2387.16	Murray & Clare Doyle	Reject	1.3, 1.4 & 6.1
FS2701.17	2387.17	Murray & Clare Doyle	Reject	N/A
FS2710.14	2388.2	McGuinness Pa Limited	Reject	N/A
FS2710.15	2388.3	McGuinness Pa Limited	Reject	N/A
FS2710.33	2295.4	McGuinness Pa Limited	Reject	3.3 & 3.4
FS2710.34	2295.5	McGuinness Pa Limited	Reject	3.3
FS2710.35	2295.6	McGuinness Pa Limited	Accept	3.6
FS2710.36	2295.7	McGuinness Pa Limited	Reject	3.6
FS2710.37	2295.8	McGuinness Pa Limited	Accept in Part	6.1
FS2719.173	2584.8	BSTGT Limited	Reject	1.3, 1.4 & 1.6
FS2720.116	2295.4	Boundary Trust	Accept	3.3 & 3.4
FS2720.117	2295.5	Boundary Trust	Accept	3.3
FS2720.118	2295.6	Boundary Trust	Reject	3.6
FS2720.119	2295.7	Boundary Trust	Accept	3.6
FS2720.120	2295.8	Boundary Trust	Accept in Part	6.1
FS2723.116	2295.4	Spruce Grove Trust - Malaghans Road	Accept	3.3 & 3.4

Further Submission Number	Relevant Submission Number	Submitter	Commissioners' Recommendation	Reference in Report
FS2723.117	2295.5	Spruce Grove Trust - Malaghans Road	Accept	3.3
FS2723.118	2295.6	Spruce Grove Trust - Malaghans Road	Reject	3.6
FS2723.119	2295.7	Spruce Grove Trust - Malaghans Road	Accept	3.6
FS2723.120	2295.8	Spruce Grove Trust - Malaghans Road	Accept in Part	6.1
FS2724.116	2295.4	Spruce Grove Trust - Butel Road	Accept	3.3 & 3.4
FS2724.117	2295.5	Spruce Grove Trust - Butel Road	Accept	3.3
FS2724.118	2295.6	Spruce Grove Trust - Butel Road	Reject	3.6
FS2724.119	2295.7	Spruce Grove Trust - Butel Road	Accept	3.6
FS2724.120	2295.8	Spruce Grove Trust - Butel Road	Accept in Part	6.1
FS2725.15	2319.11	Guenther Raedler	Accept in part	1.4
FS2725.41	2317.11	Guenther Raedler	Accept in part	1.4
FS2728.1	2466.20	Te Runanga o Moeraki, Kati Huirapa Runaka ki Puketeraki, Te Runanga o Otakou, Hokonui Runanga, Te Runanga o Waihopai, Te Runanga o Awarua, Te Runanga o Oraka Aparima (collectively Kai Tahu)	Accept in Part	1.3 & 1.4

Further Submission Number	Relevant Submission Number	Submitter	Commissioners' Recommendation	Reference in Report
FS2728.10	2454.8	Te Runanga o Moeraki, Kati Huirapa Runaka ki Puketeraki, Te Runanga o Otakou, Hokonui Runanga, Te Runanga o Waihopai, Te Runanga o Awarua, Te Runanga o Oraka Aparima (collectively Kai Tahu)	Accept	4.3
FS2728.11	2492.1	Te Runanga o Moeraki, Kati Huirapa Runaka ki Puketeraki, Te Runanga o Otakou, Hokonui Runanga, Te Runanga o Waihopai, Te Runanga o Awarua, Te Runanga o Oraka Aparima (collectively Kai Tahu)	Accept	4.3
FS2728.13	2373.4	Te Runanga o Moeraki, Kati Huirapa Runaka ki Puketeraki, Te Runanga o Otakou, Hokonui Runanga, Te Runanga o Waihopai, Te Runanga o Awarua, Te Runanga o Oraka Aparima (collectively Kai Tahu)	Accept in Part	3.4

Further Submission Number	Relevant Submission Number	Submitter	Commissioners' Recommendation	Reference in Report
FS2728.14	2376.20	Te Runanga o Moeraki, Kati Huirapa Runaka ki Puketeraki, Te Runanga o Otakou, Hokonui Runanga, Te Runanga o Waihopai, Te Runanga o Awarua, Te Runanga o Oraka Aparima (collectively Kai Tahu)	Accept in Part	3.4
FS2728.15	2377.21	Te Runanga o Moeraki, Kati Huirapa Runaka ki Puketeraki, Te Runanga o Otakou, Hokonui Runanga, Te Runanga o Waihopai, Te Runanga o Awarua, Te Runanga o Oraka Aparima (collectively Kai Tahu)	Accept in Part	3.4
FS2728.16	2381.4	Te Runanga o Moeraki, Kati Huirapa Runaka ki Puketeraki, Te Runanga o Otakou, Hokonui Runanga, Te Runanga o Waihopai, Te Runanga o Awarua, Te Runanga o Oraka Aparima (collectively Kai Tahu)	Accept in Part	3.4

Further Submission Number	Relevant Submission Number	Submitter	Commissioners' Recommendation	Reference in Report
FS2728.17	2382.5	Te Runanga o Moeraki, Kati Huirapa Runaka ki Puketeraki, Te Runanga o Otakou, Hokonui Runanga, Te Runanga o Waihopai, Te Runanga o Awarua, Te Runanga o Oraka Aparima (collectively Kai Tahu)	Accept in Part	3.4
FS2728.18	2384.4	Te Runanga o Moeraki, Kati Huirapa Runaka ki Puketeraki, Te Runanga o Otakou, Hokonui Runanga, Te Runanga o Waihopai, Te Runanga o Awarua, Te Runanga o Oraka Aparima (collectively Kai Tahu)	Accept in Part	3.4
FS2728.19	2466.154	Te Runanga o Moeraki, Kati Huirapa Runaka ki Puketeraki, Te Runanga o Otakou, Hokonui Runanga, Te Runanga o Waihopai, Te Runanga o Awarua, Te Runanga o Oraka Aparima (collectively Kai Tahu)	Accept	4.3

Further Submission Number	Relevant Submission Number	Submitter	Commissioners' Recommendation	Reference in Report
FS2728.2	2492.14	Te Runanga o Moeraki, Kati Huirapa Runaka ki Puketeraki, Te Runanga o Otakou, Hokonui Runanga, Te Runanga o Waihopai, Te Runanga o Awarua, Te Runanga o Oraka Aparima (collectively Kai Tahu)	Accept in Part	1.3 & 1.4
FS2728.20	2575.7	Te Runanga o Moeraki, Kati Huirapa Runaka ki Puketeraki, Te Runanga o Otakou, Hokonui Runanga, Te Runanga o Waihopai, Te Runanga o Awarua, Te Runanga o Oraka Aparima (collectively Kai Tahu)	Accept	4.2
FS2728.21	2492.19	Te Runanga o Moeraki, Kati Huirapa Runaka ki Puketeraki, Te Runanga o Otakou, Hokonui Runanga, Te Runanga o Waihopai, Te Runanga o Awarua, Te Runanga o Oraka Aparima (collectively Kai Tahu)	Accept	1.3 & 1.4

Further Submission Number	Relevant Submission Number	Submitter	Commissioners' Recommendation	Reference in Report
FS2728.22	2494.23	Te Runanga o Moeraki, Kati Huirapa Runaka ki Puketeraki, Te Runanga o Otakou, Hokonui Runanga, Te Runanga o Waihopai, Te Runanga o Awarua, Te Runanga o Oraka Aparima (collectively Kai Tahu)	Accept	1.3 & 1.4
FS2728.23	2581.25	Te Runanga o Moeraki, Kati Huirapa Runaka ki Puketeraki, Te Runanga o Otakou, Hokonui Runanga, Te Runanga o Waihopai, Te Runanga o Awarua, Te Runanga o Oraka Aparima (collectively Kai Tahu)	Accept	1.3 & 1.4
FS2728.3	2494.18	Te Runanga o Moeraki, Kati Huirapa Runaka ki Puketeraki, Te Runanga o Otakou, Hokonui Runanga, Te Runanga o Waihopai, Te Runanga o Awarua, Te Runanga o Oraka Aparima (collectively Kai Tahu)	Accept in Part	1.3 & 1.4

Further Submission Number	Relevant Submission Number	Submitter	Commissioners' Recommendation	Reference in Report
FS2728.4	2581.20	Te Runanga o Moeraki, Kati Huirapa Runaka ki Puketeraki, Te Runanga o Otakou, Hokonui Runanga, Te Runanga o Waihopai, Te Runanga o Awarua, Te Runanga o Oraka Aparima (collectively Kai Tahu)	Accept in Part	1.3 & 1.4
FS2728.5	2349.2	Te Runanga o Moeraki, Kati Huirapa Runaka ki Puketeraki, Te Runanga o Otakou, Hokonui Runanga, Te Runanga o Waihopai, Te Runanga o Awarua, Te Runanga o Oraka Aparima (collectively Kai Tahu)	Accept	10
FS2728.6	2466.30	Te Runanga o Moeraki, Kati Huirapa Runaka ki Puketeraki, Te Runanga o Otakou, Hokonui Runanga, Te Runanga o Waihopai, Te Runanga o Awarua, Te Runanga o Oraka Aparima (collectively Kai Tahu)	Accept	10

Further Submission Number	Relevant Submission Number	Submitter	Commissioners' Recommendation	Reference in Report
FS2728.7	2492.24	Te Runanga o Moeraki, Kati Huirapa Runaka ki Puketeraki, Te Runanga o Otakou, Hokonui Runanga, Te Runanga o Waihopai, Te Runanga o Awarua, Te Runanga o Oraka Aparima (collectively Kai Tahu)	Accept	10
FS2728.8	2494.28	Te Runanga o Moeraki, Kati Huirapa Runaka ki Puketeraki, Te Runanga o Otakou, Hokonui Runanga, Te Runanga o Waihopai, Te Runanga o Awarua, Te Runanga o Oraka Aparima (collectively Kai Tahu)	Accept	10
FS2728.9	2581.30	Te Runanga o Moeraki, Kati Huirapa Runaka ki Puketeraki, Te Runanga o Otakou, Hokonui Runanga, Te Runanga o Waihopai, Te Runanga o Awarua, Te Runanga o Oraka Aparima (collectively Kai Tahu)	Accept	10
FS2733.16	2387.16	A Feeley, E Borrie and LP Trustees Limited	Reject	1.3, 1.4 & 6.1
FS2733.17	2387.17	A Feeley, E Borrie and LP Trustees Limited	Reject	N/A
FS2743.156	2552.2	Morven Ferry Limited	Reject	1.3, 1.4 & 1.6
FS2743.99	2386.20	Morven Ferry Limited	Accept in part	1.4

Further Submission Number	Relevant Submission Number	Submitter	Commissioners' Recommendation	Reference in Report
FS2745.4	2295.4	Juie QT Limited	Accept	3.3 & 3.4
FS2745.5	2295.5	Juie QT Limited	Accept	3.3
FS2745.6	2295.6	Juie QT Limited	Reject	3.6
FS2745.7	2295.7	Juie QT Limited	Accept	3.6
FS2745.8	2295.8	Juie QT Limited	Accept in Part	6.1
FS2746.31	2466.8	Federated Farmers of New Zealand	Reject	1.5 & 6.2
FS2746.32	2242.12	Federated Farmers of New Zealand	Accept	1.3, 1.4 & 3.2
FS2746.33	2457.4	Federated Farmers of New Zealand	Accept	3.4
FS2746.34	2466.54	Federated Farmers of New Zealand	Accept	3.4
FS2746.35	2497.1	Federated Farmers of New Zealand	Reject	1.3 & 1.4
FS2746.36	2373.12	Federated Farmers of New Zealand	Accept	1.3 & 1.4
FS2746.37	2494.16	Federated Farmers of New Zealand	Reject	4.2
FS2746.38	2455.17	Federated Farmers of New Zealand	Accept in Part	6.2
FS2746.39	2455.18	Federated Farmers of New Zealand	Reject	8
FS2746.40	2455.19	Federated Farmers of New Zealand	Reject	8
FS2746.41	2242.16	Federated Farmers of New Zealand	Reject	8
FS2748.73	2291.8	Len McFadgen	Accept in part	1.4
FS2749.104	2386.20	Barnhill Corporate Trustee Limited and DE, ME Bunn & LA Green	Accept in part	1.4

Further Submission Number	Relevant Submission Number	Submitter	Commissioners' Recommendation	Reference in Report
FS2749.161	2552.2	Barnhill Corporate Trustee Limited and DE, ME Bunn & LA Green	Reject	1.3, 1.4 & 1.6
FS2750.59	2291.8	Wakatipu Equities Limited	Accept in part	1.4
FS2751.1	2462.6	Heritage New Zealand Pouhere Taonga	Accept	1.3, 1.4 & 4.2
FS2751.10	2581.19	Heritage New Zealand Pouhere Taonga	Accept	1.3 & 1.4
FS2751.11	2373.4	Heritage New Zealand Pouhere Taonga	Accept in Part	3.4
FS2751.12	2376.20	Heritage New Zealand Pouhere Taonga	Accept in Part	3.4
FS2751.13	2377.21	Heritage New Zealand Pouhere Taonga	Accept in Part	3.4
FS2751.14	2381.4	Heritage New Zealand Pouhere Taonga	Accept in Part	3.4
FS2751.15	2382.5	Heritage New Zealand Pouhere Taonga	Accept in Part	3.4
FS2751.16	2384.4	Heritage New Zealand Pouhere Taonga	Accept in Part	3.4
FS2751.17	2540.36	Heritage New Zealand Pouhere Taonga	Accept in Part	3.4
FS2751.18	2540.38	Heritage New Zealand Pouhere Taonga	Accept in Part	3.1 & 3.5
FS2751.19	2466.20	Heritage New Zealand Pouhere Taonga	Accept in Part	1.3 & 1.4
FS2751.2	2466.152	Heritage New Zealand Pouhere Taonga	Accept in Part	1.3 & 1.4
FS2751.20	2492.14	Heritage New Zealand Pouhere Taonga	Accept in Part	1.3 & 1.4
FS2751.21	2494.18	Heritage New Zealand Pouhere Taonga	Accept in Part	1.3 & 1.4
FS2751.22	2581.20	Heritage New Zealand Pouhere Taonga	Accept in Part	1.3 & 1.4

Further Submission Number	Relevant Submission Number	Submitter	Commissioners' Recommendation	Reference in Report
FS2751.23	2466.21	Heritage New Zealand Pouhere Taonga	Accept	1.3, 1.4 & 6.1
FS2751.24	2581.21	Heritage New Zealand Pouhere Taonga	Accept	1.3 & 1.4
FS2751.25	2466.25	Heritage New Zealand Pouhere Taonga	Accept	1.3 & 1.4
FS2751.26	2492.19	Heritage New Zealand Pouhere Taonga	Accept	1.3 & 1.4
FS2751.27	2494.23	Heritage New Zealand Pouhere Taonga	Accept	1.3 & 1.4
FS2751.28	2581.25	Heritage New Zealand Pouhere Taonga	Accept	1.3 & 1.4
FS2751.29	2466.28	Heritage New Zealand Pouhere Taonga	Accept in Part	8
FS2751.3	2494.149	Heritage New Zealand Pouhere Taonga	Accept in Part	1.3 & 1.4
FS2751.30	2466.29	Heritage New Zealand Pouhere Taonga	Accept	8
FS2751.31	2492.23	Heritage New Zealand Pouhere Taonga	Accept	8
FS2751.32	2494.27	Heritage New Zealand Pouhere Taonga	Accept	8
FS2751.33	2581.29	Heritage New Zealand Pouhere Taonga	Accept	8
FS2751.34	2349.2	Heritage New Zealand Pouhere Taonga	Accept	10
FS2751.35	2466.30	Heritage New Zealand Pouhere Taonga	Accept	10
FS2751.36	2492.24	Heritage New Zealand Pouhere Taonga	Accept	10
FS2751.37	2494.28	Heritage New Zealand Pouhere Taonga	Accept	10
FS2751.38	2581.30	Heritage New Zealand Pouhere Taonga	Accept	10

Further Submission Number	Relevant Submission Number	Submitter	Commissioners' Recommendation	Reference in Report
FS2751.4	2575.7	Heritage New Zealand Pouhere Taonga	Accept	4.2
FS2751.5	2468.9	Heritage New Zealand Pouhere Taonga	Accept in Part	1.3 & 1.4
FS2751.6	2492.2	Heritage New Zealand Pouhere Taonga	Accept in Part	4.3
FS2751.7	2466.19	Heritage New Zealand Pouhere Taonga	Accept	1.3 & 1.4
FS2751.8	2492.13	Heritage New Zealand Pouhere Taonga	Accept	1.3 & 1.4
FS2751.9	2494.17	Heritage New Zealand Pouhere Taonga	Accept	1.3 & 1.4
FS2752.17	2290.4	Go Orange Limited	Accept in part	1.4
FS2752.4	2462.6	Go Orange Limited	Reject	1.3, 1.4 & 4.2
FS2753.10	2466.8	Queenstown Water Taxis Limited	Reject	1.5 & 6.2
FS2753.11	2466.9	Queenstown Water Taxis Limited	Accept in Part	1.3 & 1.4
FS2753.151	2466.151	Queenstown Water Taxis Limited	Accept in Part	6.2
FS2753.152	2466.152	Queenstown Water Taxis Limited	Accept in Part	1.3 & 1.4
FS2753.153	2466.153	Queenstown Water Taxis Limited	Reject	4.3
FS2753.154	2466.154	Queenstown Water Taxis Limited	Reject	4.3
FS2753.165	2581.8	Queenstown Water Taxis Limited	Reject	1.5
FS2753.166	2581.9	Queenstown Water Taxis Limited	Accept in Part	1.3 & 1.4
FS2753.17	2466.15	Queenstown Water Taxis Limited	Reject	3.2

Further Submission Number	Relevant Submission Number	Submitter	Commissioners' Recommendation	Reference in Report
FS2753.172	2581.15	Queenstown Water Taxis Limited	Reject	3.5
FS2753.173	2581.16	Queenstown Water Taxis Limited	Reject	4.1
FS2753.174	2581.17	Queenstown Water Taxis Limited	Accept	4.3
FS2753.175	2581.18	Queenstown Water Taxis Limited	Reject	4.2
FS2753.176	2581.19	Queenstown Water Taxis Limited	Reject	1.3 & 1.4
FS2753.177	2581.20	Queenstown Water Taxis Limited	Accept in Part	1.3 & 1.4
FS2753.178	2581.21	Queenstown Water Taxis Limited	Reject	1.3 & 1.4
FS2753.179	2581.22	Queenstown Water Taxis Limited	Accept in Part	6.2
FS2753.18	2466.16	Queenstown Water Taxis Limited	Reject	4.1
FS2753.180	2581.23	Queenstown Water Taxis Limited	Accept	6.2
FS2753.181	2581.24	Queenstown Water Taxis Limited	Accept in Part	6.2
FS2753.182	2581.25	Queenstown Water Taxis Limited	Reject	1.3 & 1.4
FS2753.183	2581.26	Queenstown Water Taxis Limited	Accept in Part	6.2
FS2753.184	2581.27	Queenstown Water Taxis Limited	Reject	6.2
FS2753.185	2581.28	Queenstown Water Taxis Limited	Accept in Part	8
FS2753.186	2581.29	Queenstown Water Taxis Limited	Reject	8
FS2753.187	2581.30	Queenstown Water Taxis Limited	Reject	10

Further Submission Number	Relevant Submission Number	Submitter	Commissioners' Recommendation	Reference in Report
FS2753.19	2466.17	Queenstown Water Taxis Limited	Accept	4.3
FS2753.20	2466.18	Queenstown Water Taxis Limited	Reject	4.2
FS2753.209	2581.54	Queenstown Water Taxis Limited	Accept	3.4
FS2753.21	2466.19	Queenstown Water Taxis Limited	Reject	1.3 & 1.4
FS2753.210	2581.55	Queenstown Water Taxis Limited	Accept in Part	3.1 & 3.5
FS2753.211	2581.56	Queenstown Water Taxis Limited	Accept	3.6
FS2753.22	2466.20	Queenstown Water Taxis Limited	Accept in Part	1.3 & 1.4
FS2753.23	2466.21	Queenstown Water Taxis Limited	Reject	1.3, 1.4 & 6.1
FS2753.24	2466.22	Queenstown Water Taxis Limited	Accept in Part	6.2
FS2753.25	2466.23	Queenstown Water Taxis Limited	Accept	6.2
FS2753.26	2466.24	Queenstown Water Taxis Limited	Accept in Part	6.2
FS2753.27	2466.25	Queenstown Water Taxis Limited	Reject	1.3 & 1.4
FS2753.28	2466.26	Queenstown Water Taxis Limited	Accept in Part	6.2
FS2753.29	2466.27	Queenstown Water Taxis Limited	Reject	6.2
FS2753.30	2466.28	Queenstown Water Taxis Limited	Accept in Part	8
FS2753.308	2581.153	Queenstown Water Taxis Limited	Accept	3.1 & 3.7
FS2753.309	2581.154	Queenstown Water Taxis Limited	Accept	3.1 & 3.7

Further Submission Number	Relevant Submission Number	Submitter	Commissioners' Recommendation	Reference in Report
FS2753.31	2466.29	Queenstown Water Taxis Limited	Reject	8
FS2753.310	2581.155	Queenstown Water Taxis Limited	Accept	3.1 & 3.7
FS2753.311	2581.156	Queenstown Water Taxis Limited	Accept	3.1 & 3.7
FS2753.312	2581.157	Queenstown Water Taxis Limited	Accept	3.1 & 3.7
FS2753.313	2581.158	Queenstown Water Taxis Limited	Accept	3.1 & 3.7
FS2753.32	2466.30	Queenstown Water Taxis Limited	Reject	10
FS2753.54	2466.54	Queenstown Water Taxis Limited	Accept	3.4
FS2753.55	2466.55	Queenstown Water Taxis Limited	Accept in Part	3.1 & 3.5
FS2753.56	2466.56	Queenstown Water Taxis Limited	Accept	3.6
FS2754.36	2618.2	Remarkables Park Limited	Reject	3.1 - 3.6
FS2754.37	2618.3	Remarkables Park Limited	Reject	4.1
FS2754.38	2618.4	Remarkables Park Limited	Reject	1.4
FS2754.39	2618.5	Remarkables Park Limited	Accept	1.3 & 1.4
FS2754.40	2618.6	Remarkables Park Limited	Reject	6.2
FS2754.41	2618.7	Remarkables Park Limited	Reject	8
FS2754.42	2618.8	Remarkables Park Limited	Reject	8
FS2754.59	2466.152	Remarkables Park Limited	Accept in Part	1.3 & 1.4
FS2754.60	2575.7	Remarkables Park Limited	Reject	4.2
FS2754.61	2492.13	Remarkables Park Limited	Reject	1.3 & 1.4
FS2754.62	2376.26	Remarkables Park Limited	Accept in Part	4.2
FS2754.63	2494.16	Remarkables Park Limited	Reject	4.2
FS2754.64	2382.19	Remarkables Park Limited	Accept in Part	1.4 & 6.2

Further Submission Number	Relevant Submission Number	Submitter	Commissioners' Recommendation	Reference in Report
FS2754.65	2239.6	Remarkables Park Limited	Reject	1.3 & 1.4
FS2754.66	2239.7	Remarkables Park Limited	Reject	1.3 & 1.4
FS2754.67	2242.16	Remarkables Park Limited	Reject	8
FS2755.35	2618.2	Queenstown Park Limited	Reject	3.1 - 3.6
FS2755.36	2618.3	Queenstown Park Limited	Reject	4.1
FS2755.37	2618.4	Queenstown Park Limited	Reject	1.4
FS2755.38	2618.5	Queenstown Park Limited	Accept	1.3 & 1.4
FS2755.39	2618.6	Queenstown Park Limited	Reject	6.2
FS2755.40	2618.7	Queenstown Park Limited	Reject	8
FS2755.41	2618.8	Queenstown Park Limited	Reject	8
FS2755.58	2466.152	Queenstown Park Limited	Accept in Part	1.3 & 1.4
FS2755.59	2575.7	Queenstown Park Limited	Reject	4.2
FS2755.60	2492.13	Queenstown Park Limited	Reject	1.3 & 1.4
FS2755.61	2376.26	Queenstown Park Limited	Accept in Part	4.2
FS2755.62	2494.16	Queenstown Park Limited	Reject	4.2
FS2755.63	2382.19	Queenstown Park Limited	Accept in Part	1.4 & 6.2
FS2755.64	2239.6	Queenstown Park Limited	Reject	1.3 & 1.4
FS2755.65	2239.7	Queenstown Park Limited	Reject	1.3 & 1.4
FS2755.66	2242.16	Queenstown Park Limited	Reject	8
FS2756.8	2485.11	Kiwi Birdlife Park Limited	Accept	1.3, 1.4 & 6.1
FS2757.4	2618.2	Transpower New Zealand Limited	Reject	3.1 - 3.6
FS2757.5	2540.54	Transpower New Zealand Limited	Accept	1.3, 1.4 & 11
FS2758.1	2446.9	New Zealand Tungsten Mining Limited	Accept	1.3, 1.4 & 5
FS2758.2	2446.10	New Zealand Tungsten Mining Limited	Reject	5

Further Submission Number	Relevant Submission Number	Submitter	Commissioners' Recommendation	Reference in Report
FS2758.3	2446.13	New Zealand Tungsten Mining Limited	Reject	1.3 & 1.4
FS2758.4	2446.14	New Zealand Tungsten Mining Limited	Reject	8
FS2758.5	2446.15	New Zealand Tungsten Mining Limited	Reject	8
FS2758.6	2242.12	New Zealand Tungsten Mining Limited	Accept	1.3, 1.4 & 3.2
FS2758.7	2242.16	New Zealand Tungsten Mining Limited	Reject	8
FS2759.5	2242.12	Queenstown Airport Corporation	Accept	1.3, 1.4 & 3.2
FS2759.7	2462.7	Queenstown Airport Corporation	Accept	1.3, 1.4 & 6.2
FS2760.135	2384.4	Real Journeys Limited	Accept in Part	3.4
FS2760.136	2384.5	Real Journeys Limited	Accept	3.6
FS2760.137	2384.6	Real Journeys Limited	Reject	1.3 & 1.4
FS2760.138	2384.7	Real Journeys Limited	Accept	4.1
FS2760.139	2384.8	Real Journeys Limited	Accept	4.1
FS2760.140	2384.9	Real Journeys Limited	Accept	4.1
FS2760.141	2384.10	Real Journeys Limited	Accept	4.2
FS2760.142	2384.11	Real Journeys Limited	Accept	1.3 & 1.4
FS2760.143	2384.12	Real Journeys Limited	Accept	1.3, 1.4 & 6.2
FS2760.144	2384.13	Real Journeys Limited	Accept in Part	1.3, 1.4 & 6.2
FS2760.145	2384.14	Real Journeys Limited	Accept	1.3 & 1.4
FS2760.146	2384.15	Real Journeys Limited	Accept in Part	1.4 & 6.2
FS2760.147	2384.16	Real Journeys Limited	Accept	4.3
FS2760.148	2384.17	Real Journeys Limited	Reject	4.3
FS2760.149	2384.18	Real Journeys Limited	Reject	4.3

Further Submission Number	Relevant Submission Number	Submitter	Commissioners' Recommendation	Reference in Report
FS2760.150	2384.19	Real Journeys Limited	Reject	4.3
FS2760.151	2384.20	Real Journeys Limited	Reject	4.3
FS2760.152	2384.21	Real Journeys Limited	Reject	4.3
FS2760.159	2384.28	Real Journeys Limited	Accept in Part	3.1, 3.6 & 3.8
FS2760.163	2373.4	Real Journeys Limited	Accept in Part	3.4
FS2760.164	2373.5	Real Journeys Limited	Accept	3.6
FS2760.165	2373.6	Real Journeys Limited	Reject	1.3 & 1.4
FS2760.166	2373.7	Real Journeys Limited	Accept	4.1
FS2760.167	2373.8	Real Journeys Limited	Accept	4.1
FS2760.168	2373.9	Real Journeys Limited	Accept	4.1
FS2760.169	2373.10	Real Journeys Limited	Accept in Part	4.2
FS2760.170	2373.11	Real Journeys Limited	Reject	4.3
FS2760.171	2373.12	Real Journeys Limited	Accept	1.3 & 1.4
FS2760.172	2373.13	Real Journeys Limited	Accept in Part	4.3
FS2760.173	2373.14	Real Journeys Limited	Accept	1.3, 1.4 & 6.2
FS2760.174	2373.15	Real Journeys Limited	Accept in Part	1.3, 1.4 & 6.2
FS2760.175	2373.16	Real Journeys Limited	Accept	1.3 & 1.4
FS2760.176	2373.17	Real Journeys Limited	Reject	1.3 & 1.4
FS2760.177	2373.18	Real Journeys Limited	Reject	4.3 & 6.2
FS2760.178	2373.19	Real Journeys Limited	Reject	4.3
FS2760.185	2373.26	Real Journeys Limited	Reject	4.3 & 6.2
FS2760.186	2454.1	Real Journeys Limited	Reject	1.5 & 4.3
FS2760.187	2454.2	Real Journeys Limited	Accept	4.3 & 6.2
FS2760.188	2454.3	Real Journeys Limited	Reject	4.3
FS2760.189	2454.4	Real Journeys Limited	Reject	1.5 & 4.3
FS2760.190	2454.5	Real Journeys Limited	Reject	4.3

Further Submission Number	Relevant Submission Number	Submitter	Commissioners' Recommendation	Reference in Report
FS2760.191	2454.6	Real Journeys Limited	Reject	3.8
FS2760.192	2454.7	Real Journeys Limited	Accept in Part	4.3
FS2760.193	2454.8	Real Journeys Limited	Reject	4.3
FS2760.197	2290.4	Real Journeys Limited	Accept in part	1.4
FS2760.201	2492.1	Real Journeys Limited	Reject	4.3
FS2760.202	2492.2	Real Journeys Limited	Reject	4.3
FS2760.209	2492.9	Real Journeys Limited	Reject	3.2
FS2760.210	2492.10	Real Journeys Limited	Reject	4.1
FS2760.211	2492.11	Real Journeys Limited	Accept	1.3, 1.4 & 4.3
FS2760.212	2492.12	Real Journeys Limited	Reject	4.2
FS2760.213	2492.13	Real Journeys Limited	Reject	1.3 & 1.4
FS2760.214	2492.14	Real Journeys Limited	Accept in Part	1.3 & 1.4
FS2760.215	2492.15	Real Journeys Limited	Reject	1.3, 1.4 & 6.1
FS2760.216	2492.16	Real Journeys Limited	Accept in Part	6.2
FS2760.217	2492.17	Real Journeys Limited	Accept	6.2
FS2760.218	2492.18	Real Journeys Limited	Accept in Part	6.2
FS2760.219	2492.19	Real Journeys Limited	Reject	1.3 & 1.4
FS2760.220	2492.20	Real Journeys Limited	Accept in Part	6.2
FS2760.221	2492.21	Real Journeys Limited	Reject	6.2
FS2760.222	2492.22	Real Journeys Limited	Accept in Part	8
FS2760.223	2492.23	Real Journeys Limited	Reject	8
FS2760.224	2492.24	Real Journeys Limited	Reject	10
FS2760.24	2538.23	Real Journeys Limited	Accept in Part	3.1 & 3.5
FS2760.248	2492.48	Real Journeys Limited	Accept	3.4
FS2760.249	2492.49	Real Journeys Limited	Accept in Part	3.1 & 3.5
FS2760.25	2538.24	Real Journeys Limited	Accept	3.6

Further Submission Number	Relevant Submission Number	Submitter	Commissioners' Recommendation	Reference in Report
FS2760.250	2492.50	Real Journeys Limited	Accept	3.6
FS2760.26	2538.25	Real Journeys Limited	Accept	3.7
FS2760.27	2538.26	Real Journeys Limited	Accept	3.7
FS2760.28	2538.27	Real Journeys Limited	Accept	1.3 & 1.4
FS2760.29	2538.28	Real Journeys Limited	Reject	6.2
FS2760.30	2538.29	Real Journeys Limited	Accept	8
FS2760.31	2538.30	Real Journeys Limited	Accept	8
FS2760.315	2492.115	Real Journeys Limited	Accept	3.1
FS2760.316	2492.116	Real Journeys Limited	Accept	3.1
FS2760.317	2492.117	Real Journeys Limited	Accept	3.1
FS2760.318	2492.118	Real Journeys Limited	Accept	3.1
FS2760.319	2492.119	Real Journeys Limited	Accept	3.1
FS2760.32	2538.31	Real Journeys Limited	Accept	8
FS2760.320	2492.120	Real Journeys Limited	Accept	3.1
FS2760.326	2494.6	Real Journeys Limited	Reject	1.5
FS2760.327	2494.7	Real Journeys Limited	Reject	1.3 & 1.4
FS2760.331	2494.13	Real Journeys Limited	Reject	3.2
FS2760.332	2494.14	Real Journeys Limited	Reject	4.1
FS2760.333	2494.15	Real Journeys Limited	Accept	4.3
FS2760.334	2494.16	Real Journeys Limited	Reject	4.2
FS2760.335	2494.17	Real Journeys Limited	Reject	1.3 & 1.4
FS2760.336	2494.18	Real Journeys Limited	Accept in Part	1.3 & 1.4
FS2760.337	2494.19	Real Journeys Limited	Reject	1.3 & 1.4
FS2760.338	2494.20	Real Journeys Limited	Accept in Part	6.2
FS2760.339	2494.21	Real Journeys Limited	Accept	6.2
FS2760.340	2494.22	Real Journeys Limited	Accept in Part	6.2
FS2760.341	2494.23	Real Journeys Limited	Reject	1.3 & 1.4
FS2760.342	2494.24	Real Journeys Limited	Accept in Part	6.2

Further Submission Number	Relevant Submission Number	Submitter	Commissioners' Recommendation	Reference in Report
FS2760.343	2494.25	Real Journeys Limited	Reject	6.2
FS2760.344	2494.26	Real Journeys Limited	Accept in Part	8
FS2760.345	2494.27	Real Journeys Limited	Reject	8
FS2760.346	2494.28	Real Journeys Limited	Reject	10
FS2760.370	2494.52	Real Journeys Limited	Accept	3.4
FS2760.371	2494.53	Real Journeys Limited	Accept	3.1
FS2760.372	2494.54	Real Journeys Limited	Accept	3.1
FS2760.449	2494.149	Real Journeys Limited	Accept in Part	1.3 & 1.4
FS2760.453	2494.153	Real Journeys Limited	Accept	3.1
FS2760.454	2494.154	Real Journeys Limited	Accept	3.1
FS2760.455	2494.155	Real Journeys Limited	Accept	3.1
FS2760.456	2494.156	Real Journeys Limited	Accept	3.1
FS2760.457	2494.157	Real Journeys Limited	Accept	3.1
FS2760.458	2494.158	Real Journeys Limited	Accept	3.1
FS2760.460	2468.9	Real Journeys Limited	Accept in Part	1.3 & 1.4
FS2760.464	2462.6	Real Journeys Limited	Reject	1.3, 1.4 & 4.2
FS2760.506	2446.10	Real Journeys Limited	Reject	5
FS2760.507	2446.9	Real Journeys Limited	Accept	1.3, 1.4 & 5
FS2760.508	2446.13	Real Journeys Limited	Reject	1.3 & 1.4
FS2760.514	2455.17	Real Journeys Limited	Accept in Part	6.2
FS2764.1	2377.35	Queenstown Central Limited	Reject	6.2
FS2767.11	2493.11	Queenstown Commercial Parapenters	Reject	4.2
FS2767.12	2493.13	Queenstown Commercial Parapenters	Reject	6.1
FS2767.13	2493.12	Queenstown Commercial Parapenters	Reject	6.1

Further Submission Number	Relevant Submission Number	Submitter	Commissioners' Recommendation	Reference in Report
FS2769.44	2386.17	Arrowtown Retirement Village Joint Venture	Accept in part	1.4
FS2769.47	2386.20	Arrowtown Retirement Village Joint Venture	Accept in part	1.4
FS2771.4	2382.5	John May	Accept in Part	3.4
FS2771.5	2382.13	John May	Accept	6.1
FS2772.12	2388.2	R Hadley	Reject	N/A
FS2772.13	2388.3	R Hadley	Reject	N/A
FS2777.11	2485.11	Skyline Enterprises Limited	Reject	1.3, 1.4 & 6.1
FS2782.45	2487.14	Glencoe Station Limited	Reject	1.3 & 1.4
FS2783.149	2318.11	Lake Hayes Cellar Limited	Accept in part	1.4
FS2787.113	2319.11	P Chittock	Accept in part	1.4
FS2787.35	2315.11	P Chittock	Accept in part	1.4
FS2787.61	2316.11	P Chittock	Accept in part	1.4
FS2787.8	2291.8	P Chittock	Accept in part	1.4
FS2787.87	2317.11	P Chittock	Accept in part	1.4
FS2788.1	2327.1	Henley Downs Land Holdings Ltd	Accept	3.5
FS2788.10	2455.18	Henley Downs Land Holdings Ltd	Reject	8
FS2788.11	2455.19	Henley Downs Land Holdings Ltd	Reject	8
FS2788.12	2494.18	Henley Downs Land Holdings Ltd	Accept in Part	1.3 & 1.4
FS2788.13	2329.1	Henley Downs Land Holdings Ltd	Accept in part	1.4
FS2788.2	2242.12	Henley Downs Land Holdings Ltd	Accept	1.3, 1.4 & 3.2
FS2788.3	2242.16	Henley Downs Land Holdings Ltd	Reject	8
FS2788.7	2446.9	Henley Downs Land Holdings Ltd	Accept	1.3, 1.4 & 5
FS2788.8	2446.10	Henley Downs Land Holdings Ltd	Reject	5
FS2788.9	2446.13	Henley Downs Land Holdings Ltd	Accept	1.3 & 1.4

Further Submission Number	Relevant Submission Number	Submitter	Commissioners' Recommendation	Reference in Report
FS2789.1	2327.1	Soho Ski Area Ltd and Blackmans Creek No.1 LP	Accept	3.5
FS2789.10	2455.18	Soho Ski Area Ltd and Blackmans Creek No.1 LP	Reject	8
FS2789.11	2455.19	Soho Ski Area Ltd and Blackmans Creek No.1 LP	Reject	8
FS2789.12	2494.18	Soho Ski Area Ltd and Blackmans Creek No.1 LP	Accept in Part	1.3 & 1.4
FS2789.13	2329.1	Soho Ski Area Ltd and Blackmans Creek No.1 LP	Accept in part	1.4
FS2789.2	2242.12	Soho Ski Area Ltd and Blackmans Creek No.1 LP	Accept	1.3, 1.4 & 3.2
FS2789.26	2454.8	Soho Ski Area Ltd and Blackmans Creek No.1 LP	Reject	4.3
FS2789.27	2454.6	Soho Ski Area Ltd and Blackmans Creek No.1 LP	Reject	3.8
FS2789.3	2242.16	Soho Ski Area Ltd and Blackmans Creek No.1 LP	Reject	8
FS2789.7	2446.9	Soho Ski Area Ltd and Blackmans Creek No.1 LP	Accept	1.3, 1.4 & 5
FS2789.8	2446.10	Soho Ski Area Ltd and Blackmans Creek No.1 LP	Reject	5
FS2789.9	2446.13	Soho Ski Area Ltd and Blackmans Creek No.1 LP	Accept	1.3 & 1.4
FS2790.1	2327.1	Treble Cone Investments Ltd	Accept	3.5
FS2790.10	2455.18	Treble Cone Investments Ltd	Reject	8
FS2790.11	2455.19	Treble Cone Investments Ltd	Reject	8
FS2790.12	2494.18	Treble Cone Investments Ltd	Accept in Part	1.3 & 1.4
FS2790.13	2329.1	Treble Cone Investments Ltd	Accept in part	1.4
FS2790.2	2242.12	Treble Cone Investments Ltd	Accept	1.3, 1.4 & 3.2
FS2790.26	2454.8	Treble Cone Investments Ltd	Reject	4.3

Further Submission Number	Relevant Submission Number	Submitter	Commissioners' Recommendation	Reference in Report
FS2790.27	2454.6	Treble Cone Investments Ltd	Reject	3.8
FS2790.3	2242.16	Treble Cone Investments Ltd	Reject	8
FS2790.7	2446.9	Treble Cone Investments Ltd	Accept	1.3, 1.4 & 5
FS2790.8	2446.10	Treble Cone Investments Ltd	Reject	5
FS2790.9	2446.13	Treble Cone Investments Ltd	Accept	1.3 & 1.4
FS2799.1	2468.2	Z Energy Ltd, BP Oil NZ Ltd, Mobil Oil NZ Ltd (the Oil Companies)	Accept in Part	3.1 & 3.3
FS2799.10	2349.2	Z Energy Ltd, BP Oil NZ Ltd, Mobil Oil NZ Ltd (the Oil Companies)	Accept	10
FS2799.11	2442.12	Z Energy Ltd, BP Oil NZ Ltd, Mobil Oil NZ Ltd (the Oil Companies)	Accept in Part	11
FS2799.12	2376.44	Z Energy Ltd, BP Oil NZ Ltd, Mobil Oil NZ Ltd (the Oil Companies)	Accept	11
FS2799.2	2462.1	Z Energy Ltd, BP Oil NZ Ltd, Mobil Oil NZ Ltd (the Oil Companies)	Accept in Part	3.2
FS2799.3	2457.9	Z Energy Ltd, BP Oil NZ Ltd, Mobil Oil NZ Ltd (the Oil Companies)	Accept in Part	1.3 & 1.4
FS2799.4	2377.31	Z Energy Ltd, BP Oil NZ Ltd, Mobil Oil NZ Ltd (the Oil Companies)	Accept	1.3, 1.4 & 6.2
FS2799.5	2539.1	Z Energy Ltd, BP Oil NZ Ltd, Mobil Oil NZ Ltd (the Oil Companies)	Reject	6.2
FS2799.6	2457.11	Z Energy Ltd, BP Oil NZ Ltd, Mobil Oil NZ Ltd (the Oil Companies)	Accept in Part	6.2
FS2799.7	2466.22	Z Energy Ltd, BP Oil NZ Ltd, Mobil Oil NZ Ltd (the Oil Companies)	Accept in Part	6.2

Further Submission Number	Relevant Submission Number	Submitter	Commissioners' Recommendation	Reference in Report
FS2799.8	2454.5	Z Energy Ltd, BP Oil NZ Ltd, Mobil Oil NZ Ltd (the Oil Companies)	Reject	4.3
FS2799.9	2457.15	Z Energy Ltd, BP Oil NZ Ltd, Mobil Oil NZ Ltd (the Oil Companies)	Accept in Part	6.2
FS2800.1	2454.1	Cardrona Alpine Resort Limited	Reject	1.5 & 4.3
FS2800.10	2384.4	Cardrona Alpine Resort Limited	Accept in Part	3.4
FS2800.11	2384.5	Cardrona Alpine Resort Limited	Accept	3.6
FS2800.12	2384.6	Cardrona Alpine Resort Limited	Reject	1.3 & 1.4
FS2800.13	2384.7	Cardrona Alpine Resort Limited	Accept	4.1
FS2800.14	2384.8	Cardrona Alpine Resort Limited	Accept	4.1
FS2800.15	2384.9	Cardrona Alpine Resort Limited	Accept	4.1
FS2800.16	2384.10	Cardrona Alpine Resort Limited	Accept	4.2
FS2800.17	2384.11	Cardrona Alpine Resort Limited	Accept	1.3 & 1.4
FS2800.18	2384.12	Cardrona Alpine Resort Limited	Accept	1.3, 1.4 & 6.2
FS2800.19	2384.13	Cardrona Alpine Resort Limited	Accept in Part	1.3, 1.4 & 6.2
FS2800.2	2454.2	Cardrona Alpine Resort Limited	Accept	4.3 & 6.2
FS2800.20	2384.14	Cardrona Alpine Resort Limited	Accept	1.3 & 1.4
FS2800.21	2384.15	Cardrona Alpine Resort Limited	Accept in Part	1.4 & 6.2
FS2800.22	2384.16	Cardrona Alpine Resort Limited	Accept	4.3
FS2800.23	2384.17	Cardrona Alpine Resort Limited	Reject	4.3
FS2800.24	2384.18	Cardrona Alpine Resort Limited	Reject	4.3
FS2800.25	2384.19	Cardrona Alpine Resort Limited	Reject	4.3
FS2800.26	2384.20	Cardrona Alpine Resort Limited	Reject	4.3
FS2800.27	2384.21	Cardrona Alpine Resort Limited	Reject	4.3
FS2800.3	2454.3	Cardrona Alpine Resort Limited	Reject	4.3

Further Submission Number	Relevant Submission Number	Submitter	Commissioners' Recommendation	Reference in Report
FS2800.34	2384.28	Cardrona Alpine Resort Limited	Accept in Part	3.1, 3.6 & 3.8
FS2800.38	2373.4	Cardrona Alpine Resort Limited	Accept in Part	3.4
FS2800.39	2373.5	Cardrona Alpine Resort Limited	Accept	3.6
FS2800.4	2454.4	Cardrona Alpine Resort Limited	Reject	1.5 & 4.3
FS2800.40	2373.6	Cardrona Alpine Resort Limited	Reject	1.3 & 1.4
FS2800.41	2373.7	Cardrona Alpine Resort Limited	Accept	4.1
FS2800.42	2373.8	Cardrona Alpine Resort Limited	Accept	4.1
FS2800.43	2373.9	Cardrona Alpine Resort Limited	Accept	4.1
FS2800.44	2373.10	Cardrona Alpine Resort Limited	Accept in Part	4.2
FS2800.45	2373.11	Cardrona Alpine Resort Limited	Reject	4.3
FS2800.46	2373.12	Cardrona Alpine Resort Limited	Accept	1.3 & 1.4
FS2800.47	2373.13	Cardrona Alpine Resort Limited	Accept in Part	4.3
FS2800.48	2373.14	Cardrona Alpine Resort Limited	Accept	1.3, 1.4 & 6.2
FS2800.49	2373.15	Cardrona Alpine Resort Limited	Accept in Part	1.3, 1.4 & 6.2
FS2800.5	2454.6	Cardrona Alpine Resort Limited	Reject	3.8
FS2800.50	2373.16	Cardrona Alpine Resort Limited	Accept	1.3 & 1.4
FS2800.51	2373.17	Cardrona Alpine Resort Limited	Reject	1.3 & 1.4
FS2800.52	2373.18	Cardrona Alpine Resort Limited	Reject	4.3 & 6.2
FS2800.53	2373.19	Cardrona Alpine Resort Limited	Reject	4.3
FS2800.6	2454.7	Cardrona Alpine Resort Limited	Accept in Part	4.3
FS2800.60	2373.26	Cardrona Alpine Resort Limited	Reject	4.3 & 6.2
FS2800.61	2462.6	Cardrona Alpine Resort Limited	Reject	1.3, 1.4 & 4.2

29 Transport

29.1 Purpose

The purpose of this chapter is to manage works within the road, manage the development of transport infrastructure both on and off roads, and to require that land-use activities are undertaken in a manner that maintains the safety and efficiency of the transport network as a whole and contributes positively to improving the public and active transport networks.

A well-managed transport network needs to be safe and efficient and provide for all modes of transport. As a result, it will facilitate compact and efficient land-use, which will contribute positively to limit increases in the use of fossil fuels and greenhouse gas emissions.

Chapter 29 is limited to the management of land and water based transport and does not contain provisions relating to air transport. Provisions relating to air transport are located primarily in Chapter 17 (Airport Zone), along with Chapters 2 (Definitions), 21 (Rural Zone), 22 (Rural Living), 24 (Wakatipu Basin), 35 (Temporary Activities), 37 (designations), and 41 (Jacks Point).

29.2 Objectives and Policies

- 29.2.1 Objective An integrated, safe, and efficient transport network that:
 - a. provides for all transport modes and the transportation of freight;
 - b. provides for future growth needs and facilitates continued economic development;
 - c. reduces dependency on private motor vehicles and promotes the use of shared, public, and active transport;
 - d. contributes towards addressing the effects on climate change;
 - e. reduces the dominance and congestion of vehicles, particularly in the Town Centre zones; and
 - f. Enables the significant benefits arising from public walking and cycling trails.

Policies

- 29.2.1.1 Require that transport networks including active transport networks, are well-connected and specifically designed to:
 - a. enable an efficient public transport system;
 - b. reduce travel distances and improve safety and convenience through discouraging single connection streets; and
 - c. provide safe, attractive, and practical walking and cycling routes between and within residential areas, public facilities and amenities, and employment centres, and to existing and planned public transport.
- 29.2.1.2 Recognise the importance of expanded public water ferry services as a key part of the transport network and enable this by providing for park and ride, public transport facilities, and the operation of public water ferry services.
- 29.2.1.3 Provide a roading network within and at the edge of the Town Centre zones that supports these zones becoming safe, high quality pedestrian dominant places and enable the function of such roads to change over time.

- 29.2.1.4 Acknowledge the potential need to establish new public transport corridors <u>eff_beyond</u> existing roads in the future, particularly between Frankton and the Queenstown Town Centre.
- 29.2.1.5 Enable and encourage the provision of electric vehicle (EV) charging points/ parking spaces within non-accessory parking, within roads where appropriate, as part of Park and Ride, and in association with accessory parking related to High Traffic Generating Activities.
- 29.2.1.6 Facilitate private coach transport as a form of large scale shared transport, through enabling the establishment of off-site or non-accessory coach parking in specified zones and by allowing visitor accommodation activity to provide coach parking off-site.

Advice note: the policies under Objectives 29.2.2; 29.2.3, and 29.2.4 also contribute to this Objective 29.2.1.

- 29.2.2 Objective Parking, loading, access, and onsite maneuvering that are consistent with the character, scale, intensity, and location of the zone and contributes toward:
 - a. providing a safe and efficient transport network;
 - b. compact urban growth;
 - c. economic development;
 - d. facilitating an increase in walking and cycling and the use of public transport; and
 - e. achieving the level of residential amenity and quality of urban design anticipated in the zone.

Policies

- 29.2.2.1 Manage the number, pricing, location, type, and design of parking spaces, queuing space, access, and loading space in a manner that:
 - a. is safe and efficient for all transport modes and users, including those with restricted mobility, and particularly in relation to facilities such as hospitals, educational facilities, and day care facilities;
 - b. is compatible with the classification of the road by:
 - ensuring that accesses and new intersections are appropriately located and designed and do not discourage walking and cycling or result in unsafe conditions for pedestrians or cyclists;
 - (ii) avoiding heavy vehicles reversing off or onto any roads; and
 - (iii) ensuring that sufficient manoeuvring space, or an alternative solution such as a turntable or car stacker, is provided to avoid reversing on or off roads in situations where it will compromise the effective, efficient, and safe operation of roads
 - c. contributes to an increased uptake in public transport, cycling, and walking in locations where such alternative travel modes either exist; are identified on any Council active transport network plan or public transport network plan; or are proposed as part of the subdivision, use, or development;
 - d. provides sufficient parking spaces to meet demand in areas that are not well connected by public or active transport networks and are not identified on any Council active or public transport network plans;
 - e. provides sufficient onsite loading space to minimise congestion and adverse visual amenity effects that arise from unmanaged parking and loading on road reserves and other public land;
 - f. is compatible with the character and amenity of the surrounding environment, noting that exceptions to the design standards may be acceptable in special character areas and historic management areas;

- g. avoids or mitigates adverse effects on the amenity of the streetscape and adjoining sites; and
- h. provides adequate vehicle access width and manoeuvring for all emergency vehicles.
- 29.2.2.2 Discourage accessory parking in the Town Centre zones in order to support the growth, intensification, and improved pedestrian amenity of these zones.
- 29.2.2.3 Require that a lower amount of accessory parking be provided for residential flats district wide, and for residential and visitor accommodation activity in the Town Centre, Local Shopping Centre, Business Mixed Use, High Density Residential, and Medium Density Residential zones and in the Jacks Point Village Area of the Jacks Point Zone compared to other zones in order to:
 - a. support intensification and increased walking, cycling, and public transport use, and b.in recognition of the land values, high pedestrian flows, amenity, accessibility, and existing and anticipated density of these zones.
- 29.2.2.4 Enable some of the parking required for residential and visitor accommodation activities and for residential and visitor accommodation activities in the Business Mixed Use Zone to be provided off-site provided it is located in close proximity to the residential or visitor accommodation activity it is associated with and is secured through legal agreements.
- 29.2.2.5 Enable a reduction in the minimum number of car parking spaces required only where:
 - a. There will be positive or only minor adverse effects on the function of the surrounding transport network and amenity of the surrounding environment; and/ or
 - b. there is good accessibility by active and/or public transport and the activity is designed to encourage public and/or active transport use and projected demand can be demonstrated to be lower than the minimum required by the rules; and/or
 - c. the characteristics of the activity or the site justify less parking and projected demand can be demonstrated to be lower than the minimum required by the rules and/ or
 - d. there is an ability for shared or reciprocal parking arrangements to meet on-site car parking demands at all times and demand can be demonstrated to be lower than the minimum required by the rules.
- 29.2.2.6 Provide for non-accessory parking, excluding off-site parking, only where:
 - a. the amount, location, design, and type of parking will consolidate and rationalise the provision of parking for a particular locality and result in more efficient land-use or better enable the planned growth and intensification enabled by the zone; and
 - b. there is an existing or projected undersupply of parking to service the locality and providing additional parking and the pricing of that parking will not undermine the success of public transport systems or discourage people from walking or cycling
- 29.2.2.7 Discourage non-accessory parking and off-site and non-accessory coach parking in the Queenstown, Arrowtown, and Wanaka Town Centre zones other than on sites at the edge of the zone.
- 29.2.2.8 Require Park and Ride and public transport facilities to be located and designed in a manner that:
 - a. is convenient to users;
 - b. is well connected to public and active transport networks;
 - improves the operational efficiency of the existing and future public transport network; and
 - d. extends the catchment of public transport users.

- e. makes it accessible and safe for users, including pedestrians and cyclists within and beyond the facility;
- f. provides an integrated and attractive interface between the facility and adjacent streets and public open spaces;
- g. mitigates effects on the residential amenity of adjoining properties, including effects from noise, vehicle emissions, and visual effects; and
- h. minimises adverse effects on the operation of the transport network.
- 29.2.2.9 Non-accessory parking and off-site parking facilities are to be designed, managed, and operated in a manner that:
 - a. makes it accessible and safe for users, including pedestrians and cyclists within and beyond the facility;
 - b. provides an integrated and attractive interface between the facility and adjacent streets and public open spaces;
 - c. mitigates effects on the residential amenity of adjoining properties, including effects from noise, vehicle emissions, and visual effects; and
 - d. minimises adverse effects on the operation of the transport network.
 - 29.2.2.10 Prioritise pedestrian movement, safety, and amenity in the Town Centre zones, particularly along the main pedestrian streets, by discouraging the provision of off-street parking other than on the edge of the zones and discouraging the provision of on-site loading along these streets.
 - 29.2.2.11 Mitigate the effects on safety and efficiency arising from the location, number, width, and design of vehicle crossings and accesses, particularly in close proximity to intersections and adjoining the State Highway, while not unreasonably preventing development and intensification.
- 29.2.3 Objective Roads that facilitate continued growth, are safe and efficient for all users and modes of transport and are compatible with the level of amenity anticipated in the adjoining zones.

Policies

- 29.2.3.1 Establish design standards for roads and accesses, including those in Table 3.2 of the QLDC Land Development and Subdivision Code of Practice (2018), and require adherence to those standards unless it can be demonstrated that the effects of the proposed design on the active and public transport networks, amenity values, urban design, landscape values, and the efficiency and safety of the roading network are no more than minor.
- 29.2.3.2 Enable transport infrastructure to be constructed, maintained, and repaired within roads in a safe and timely manner while:
 - mitigating adverse effects on the streetscape and amenity of adjoining properties resulting from earthworks, vibration, construction noise, utilities, and any substantial building within the road;
 - enabling transport infrastructure to be designed in a manner that reflects the identity
 of special character areas and historic management areas and avoids, remedies, or
 mitigates any adverse effects on listed heritage items or protected trees; and
 - c. requiring transport infrastructure to be undertaken in a manner that avoids or mitigates effects on landscape values.
- 29.2.3.3 Ensure new roads are designed, located, and constructed in a manner that:

- a. provides for the needs of all modes of transport in accordance with the Council's active transport network plan and public transport network plan and for the range of road users that are expected to use the road, based on its classification;
- b. provides connections to existing and future roads and active transport network;
- c. avoids, remedies, or mitigates effects on listed heritage buildings, structures and features, or protected trees and reflects the identity of any adjoining special character areas and historic management areas;
- avoids, remedies, or mitigates adverse effects on Outstanding Natural Landscapes and Outstanding Natural Features and on landscape values in other parts of the District; and
- e. provides sufficient space and facilities to promote safe walking, cycling, and public transport within the road to the extent that it is relevant given the location and design function of the road.
- 29.2.3.4 Provide for services and new linear network utilities to be located within road corridors and, where practicable, within the road reserve adjacent to the carriageway in a manner consistent with the provisions of Chapter 30.
- 29.2.3.5 Allocate space within the road corridor and at intersections for different modes of transport and other uses such as on-street parking in a manner that reflects the road classification, makes the most efficient use of the road corridor, and contributes to the implementation of council's active and public transport network plans.
- 29.2.3.6 Enable public amenities within the road in recognition that the road provides an important and valuable public open space for the community which, when well designed, encourages human interaction and enrichens the social and cultural wellbeing of the community.
- 29.2.3.7 Encourage the incorporation of trees and vegetation within new roads and as part of roading improvements, subject to road safety and operational requirements and maintaining important views of the landscape from roads.
- 29.2.4 Objective An integrated approach to managing subdivision, land use, and the transport network in a manner that:
 - a. supports improvements to active and public transport networks;
 - b. promotes an increase in the use of active and public transport networks and shared transport;
 - c. reduces traffic generation; and
 - d. manages the effects of the transport network on adjoining land uses and the effects of adjoining land-uses on the transport network.

Policies

- 29.2.4.1 That vehicle storage and parking in association with commercial activities and home occupations in residential zones be restricted to prevent adverse effects on residential amenity or the safety of the transport network. This includes the storage of business-related vehicles and rental vehicles and other vehicles being parked on streets adjoining the residential zones when not in use.
- 29.2.4.2 Ensure that commercial and industrial activities that are known to require storage space for large numbers of vehicles provide adequate vehicle parking either onsite or in an offsite carpark and do not store vehicles on roads.
- 29.2.4.3 Promote the uptake of public and active transport by requiring that specific large scale commercial, health, community, and educational activities provide bicycle parking, showers, and changing facilities/ lockers while acknowledging that such provision may be unnecessary in some instances due to the specific nature or location of the activity.

- 29.2.4.4 Avoid or mitigate the adverse effects of high traffic generating activities on the transport network and the amenity of the environment by taking into account the location and design of the activity and the effectiveness of the methods proposed to limit increases in traffic generation and to encourage people to walk, cycle, or travel by public transport.
- 29.2.4.5 Encourage compact urban growth through reduced parking requirements in the most accessible parts of the District.
- 29.2.4.6 Ensure that the nature and scale of activities alongside roads is compatible with the road's District Plan classification, while acknowledging that where this classification is no longer valid due to growth and land-use changes, it may be appropriate to consider the proposed activity and its access against more current traffic volume data.
- 29.2.4.7 Control the number, location, and design of additional accesses onto the State Highway and arterial roads.
- 29.2.4.8 Require any large scale public transport facility or Park and Ride to be located, designed, and operated in a manner that mitigates adverse effects on the locality and, in particular, on the amenity of adjoining properties, while recognising that they are an important part of establishing an effective transport network.
- 29.2.4.9 Ensure the location, design, and layout of access, manoeuvring, car parking spaces and loading spaces of vehicle-orientated commercial activities, such as service stations and rural selling places, avoids or mitigates adverse effects on the safety and efficiency of the adjoining road(s) and provides for the safe movement of pedestrians within and beyond the site, taking into account:
 - a. The relative proximity of other accesses or road intersections and the potential for cumulative adverse effects; and
 - b. The ability to mitigate any potential adverse effect of the access on the safe and efficient functioning of the transport network.

29.3 Other Provisions and Rules

29.3.1 District Wide

Attention is drawn to the following District Wide chapters.

1 Introduction	2 Definitions	3 Strategic Direction
4 Urban Development	5 Tangata Whenua	6 Landscapes
25 Earthworks	26 Historic Heritage	27 Subdivision
28 Natural Hazards	30 Energy and Utilities	31 Signs
32 Protected Trees	33 Indigenous Vegetation and Biodiversity	34 Wilding Exotic Trees
35 Temporary Activities and Relocated Buildings	36 Noise	37 Designations
Planning Maps		

29.3.2 Interpreting and Applying the Rules

29.3.2.1 Any land vested in the Council or the Crown as road, shall be deemed to be a "road" from the date of vesting or dedication in and subject to all the provisions that apply to roads, as outlined in Table 29.2 and

- a. At the time the land is vested or dedicated as road, the land shall no longer be subject to any zone provisions, including sub-zone provisions; and
- b. The following overlays and identified features shown on the planning maps continue to have effect from the time the land is vested or dedicated as road
 - (i) The Special Character Area;
 - (ii) The Outstanding Natural Landscape, Outstanding Natural Feature, and Rural Landscape classifications;
 - (iii) Significant Natural Area;
 - (iv) Protected trees; and
 - (v) Listed heritage buildings, structures, and features.
- c. all rules in the district wide chapters that refer specifically to 'roads' take effect from the time the land is vested or dedicated as road; and
- d. all district-wide provisions that are not zone specific but, rather, apply to all land within the district, shall continue to have effect from the time the land is vested or dedicated as road.
- 29.3.2.2 At the time a road is lawfully stopped under any enactment, the land shall no longer be subject to the provisions that apply to roads (Table 29.2 and Table 29.4) and the provisions from the adjoining zone (as shown on the Planning Maps) apply from the date of the stopping. Where there are two different zones adjoining either side of the road, the adjacent zone extends to the centre line of the former road.
- 29.3.2.3 The dimensions of a B99 design vehicle and a B85 design vehicle are as set out in Diagram 1 of Schedule 29.2.
- 29.3.2.4 Activities on zoned land are also subject to the zone-specific provisions. The provisions relating to activities outside of roads in this chapter apply in addition to those zone-specific provisions, except that the rules in Table 29.1 take precedence over those zone rules which make activities which are not listed in the zone rules a non-complying or discretionary activity.

29.3.3 Advice Notes - General

- 29.3.3.1 The following documents are incorporated in this chapter via reference:
 - a. Section 3 and Appendices E and F of the Queenstown Lakes District Council Land Development and Subdivision Code of Practice (2015); and
 - Dueenstown Lakes District Council Southern Light Part One A Lighting Strategy (March 2017) and Queenstown Lakes District Council Southern Light Part Two – Technical Specifications (March 2017).
- 29.3.3.2 The roads shown on the planning maps will not necessarily be accurate at any point in time as the vesting, forming, and stopping of roads is an ongoing process.
- 29.3.3.3 The purpose of the road classification maps in Schedule 29.1 is to assist in interpreting those provisions contained in this chapter that specifically relate to collector, arterial, and local roads. They are not for the purpose of determining whether certain land is a road or not.

29.4 Rules – Activities

	Table 29.1 – Transport related activities outside a road	Activity Status
29.4.1	Activities that are listed in this Table as permitted (P) and comply with all relevant standards in Table 29.3 in this Chapter.	Р
29.4.2	Transport activities that are not listed in this Table.	Р
29.4.3	Parking for activities listed in Table 29.4, other than where listed elsewhere in this table.	Р
29.4.4	Loading spaces, set down spaces, manoeuvring (including the installation of vehicle turntables), and access	Р
29.4.5	Bus shelters, bicycle parking, and development of the active transport network	Р
29.4.6	Off-site and non-accessory parking used exclusively for the parking of coaches and buses in the Business Mixed Use Zone and Local Shopping Centre Zone	<u>C</u>
	Control is reserved over:	
	 Design, external appearance, and landscaping and the resultant potential effects on visual amenity and the quality of the streetscape; 	
	b. Effects on the amenity of adjoining sites' compatibility with surrounding activities;	
	c. The size and layout of parking spaces and associated manoeuvring areas	
29.4.7	Off-site parking areas in the Business Mixed Use Zone and Local Shopping Centre Zone, excluding off-site parking used exclusively for the parking of coaches and buses	RD
	Discretion is restricted to:	
	 Design, external appearance, and landscaping and the resultant potential effects on visual amenity and the quality of the streetscape. 	
	b. Effects on the amenity of adjoining sites' compatibility with surrounding activities.	
	Advice Note:	
	This rule applies to the establishment of new parking areas for the express purpose of providing required parking spaces for specific land-uses, which are located on a different site to the car parking area. It does not apply to instances where a land-use consent seeks to lease or otherwise secure offsite parking spaces within an existing parking area.	

	Table 2	29.1 – Transport related activities outside a road	Activity Status
29.4.8	Non-a	ccessory parking, excluding:	RD
	-	off-site parking in the Business Mixed Use Zone and Local Shopping Centre Zone;	
	-	non-accessory parking used exclusively for the parking of coaches and buses in the Business Mixed Use Zone and Local Shopping Centre Zone; and	
	-	off-site parking associated with activities located within Ski Area Sub-Zones.	
	Discret	tion is restricted to:	
	a.	Effects on the transport network, including the pedestrian and cycling environment and effects on the feasibility of public transport;	
	b.	Effects on land use efficiency and the quality of urban design;	
	C.	Location, design and external appearance and effects on visual amenity, the quality of the streetscape and pedestrian environment;	
	d.	Effects on safety for its users and the employment of CPTED principles in the design;	
	e.	Compatibility with surrounding activities and effects on the amenity of adjoining sites; and	
	f.	The provision of electric vehicle charging points/ parking spaces.	
29.4.9	Park a	nd Ride and public transport facilities	RD
	Discret	tion is restricted to:	
	a.	Effects on the transport network, including the pedestrian and cycling environment and effects on the feasibility of public transport;	
	b.	Location, design and external appearance and effects on visual amenity and the quality of the streetscape;	
	C.	Compatibility with surrounding activities and effects on the amenity of adjoining sites, including consideration of nuisance effects such as noise;	
	d.	Effects on the safety of its users and employment of CPTED principles in the design;	
	e.	Compatibility with surrounding activities; and	
	f.	The provision of electric vehicle charging points/ parking spaces.	
29.4.10		vehicle businesses in those zones where commercial activities rmitted	RD
	-	tion is restricted to:	
	a.	Effects on the safety and efficiency of the transport network, resulting from rental vehicles being parked on roads and other public land when not in use;	
	b.	Effects on amenity from rental vehicles being parked on roads and other public land when not in use; and	
	C.	The amount, location, and management of the vehicle parking/ storage proposed, including the location, accessibility, and legal agreements where parking is not proposed on the same site as the office and reception area.	

	Table 29.1 – Transport related activities outside a road	Activity Status
29.4.11	High Traffic Generating Activities	RD
	Any new land-use or subdivision activity, including changes in use that exceeds the traffic generation standards or thresholds set out in Table 29.5. Discretion is restricted to effects on the transport network.	
29.4.12	Parking for any activity not listed in Table 29.4 and the activity is not a permitted or controlled activity within the zone in which it is located.	D

	Table 29.2 - Activities within a road	Activity Status
29.4.13	Activities that are not listed in this Table.	D
29.4.14	Construction of new transport infrastructure and the operation, use, maintenance, and repair of existing transport infrastructure.	Р
	Advice Note: There are other activities related to the transport function of the road such as signs, utilities, and temporary activities that are also permitted through other district-wide chapters but are not included in the definition of transport infrastructure. pp	
29.4.15	Public amenities	Р
29.4.16	Any veranda, balcony, or floor area of a building overhanging a road, where the building is a controlled activity in the adjoining zone.	С
	For the purpose of this rule, where the road adjoins two different zones, the provisions of the adjoining zone only apply up to the centreline of the road in that location.	
	Control is restricted to those matters listed for buildings in the adjoining zone and:	
	a. effects on traffic safety;	
	b. effects on the kerbside movement of high-sided vehicles; and	
	c. effects on the active transport network.	
29.4.17	Any veranda, balcony, or floor area of a building overhanging a road, where the building is a restricted discretionary activity in the adjoining zone.	RD
	For the purpose of this rule, where the road adjoins two different zones, the provisions of the adjoining zone only apply up to the centreline of the road in that location.	
	Discretion is restricted to those matters listed for buildings in the adjoining zone and:	
	a. effects on traffic safety;	
	b. effects on the kerbside movement of high-sided vehicles; and	
	c. effects on the active transport network.	
29.4.18	Construction of any unformed road into a formed road for the purpose of vehicular access.	RD
	Discretion is restricted to:	
	Discretion is restricted to.	

- The safety and functionality of the road design, including the safety of intersections with existing roads;
- b. Ongoing maintenance costs of the road design;
- c. Effects on the environment and/ or character of the surrounding area (including effects from dust, noise and vibration and effects on visual amenity); and
- d. Effects on the ability to continue to provide safe access for other current and potential users of the unformed legal road, including pedestrians and cyclists.

29.5 Rules - Standards for activities outside roads

	Table 29.3 - Standards for activities outside roads	Non-compliance status
	PARKING AND LOADING	
29.5.1	Minimum Parking Requirements The number of parking spaces (other than cycle parking) shall be provided in accordance with the minimum parking requirements specified in Table 29.4, except that where consent is required for a High Traffic Generating Activity pursuant to Rule 29.4.11 no minimum parking is required.	RD Discretion is restricted to: a. The number of parking spaces provided. b. The allocation of parks to staff/ guests and residents/ visitors.
29.5.2	 Location and Availability of Parking Spaces a. Any parking space required by Table 29.4 or loading space shall be available for staff and visitors during the hours of operation and any staff parking required by this rule shall be marked as such. b. No parking space required by Table 29.4 shall be located on any access or outdoor living space required by the District Plan, such that each parking space required by Table 29.5 shall have unobstructed vehicular access to a road or service lane, except where tandem parking is specifically provided for by Rule 29.5.8. c. Parking spaces and loading spaces may be served by a common manoeuvring area (which may include the installation of vehicle turntables), which shall remain unobstructed. d. The following activities may provide some or all of the parking spaces required by Table 29.4 off-site (on a different site to that which the land-use activity is located on), 	RD Discretion is restricted to: a. The long term availability of parking spaces for staff and visitors. b. The location of parking spaces and manoeuvring areas within a site. c. The proportion of spaces proposed off-site in zones other than the High Density Residential Zone, Medium Density Residential Zone,

	Table 29.3 - Standards for activities outside roads	Non-compliance status
	(i) Residential units and visitor accommodation units or activities in any High Density Residential Zone, Medium Density Residential Zone, or Business Mixed Use Zone is located within 800m of an established public transport facility or a public transport facility identified on any Council Active Transport Network Plan may provide, all of the car parking required off-site.	or Business Mixed Use Zone. d. The location, accessibility, and legal agreements proposed.
	(ii) some or all coach parking required by Table 29.4 in relation to visitor accommodation activity may be provided off-site.	
	(iii) all other residential activity and visitor accommodation activity not captured by 29.5.2(d)(i) may provide up to one-third of the parking spaces required by Table 29.4 off-site.	
	(iv) all activities other than residential and visitor accommodation activity in the Business Mixed Use Zone may provide all of the car parking required off-site.	
	(v) off-site parking spaces provided in accordance with the above rules 29.5.2(d)(i)-(iv) must be:	
	 i. dedicated to the units or rooms or floor space within the development; and 	
	 ii. located so that all the "off-site" car parking spaces allocated to the development are within an 800m walking distance of the boundary of the development. This does not apply to coach parking; 	
	iii. not located on a private road or public road; and	
	iv. secured by a legally binding agreement attached to the relevant land titles that guarantees the continued availability of the parking for the units the off-site parking is intended to serve.	
	•	
29.5.3	Size of Parking Spaces and layout	RD
	a. All required parking spaces and associated manoeuvring areas are to be designed and laid out in accordance with the Car Parking Layout requirements of Table 29.6, Table 29.7, and Diagram 3 (car space layouts) of Schedule 29.2.	Discretion is restricted to the size and layout of parking spaces and associated
	This standard does not apply to parking, loading and associated access areas for Ski Area Activities in the Ski Area Subzone.	manoeuvring areas.
	b. The installation of a vehicle turntable for residential units and residential flats is an acceptable alternative to achieve the required turning manoeuvres of the swept path Diagram 4.	
	Advice note : Refer to Rule 29.5.8 for additional design requirements of residential parking spaces.	

	Table 29.3 - Standards for activit	ties outside roads	Non-compliance status
29.5.4	Gradient of Parking Spaces and Parking Areas Parking spaces and parking areas shall have a gradient of no more than 1 in 20 in any one direction.		RD Discretion is restricted to the gradient of the parking space and parking area.
29.5.5	accommodation with less than requires parking to be provided be provided in accordance standards: Total number of parks to be provided by the activity or activities on the site 1 to 10 spaces: 11 to 100 spaces: More than 100 spaces b. Mobility parking spaces shall to clearly signposted; (ii) on a level surface; (iii) located on the same site (iv) be as close as practical.	e as the activity; ble to the building entrance; and ilding via routes that give direct	RD Discretion is restricted to: a. The number, location, and design of mobility parking spaces, including the accessibility of the spaces to the building(s); and b. Effectiveness of the associated signage.
29.5.6	facilities must provide drop of allow vehicles to drop off ar	e, the Wanaka Town Centre	RD Discretion is restricted to effects on safety, efficiency, and amenity of the site and of the transport network, including the pedestrian and cycling environment.

	Table 29.3 - Standards for activities outside roads	Non-compliance status
	(i) A day care facility designed to cater for six or more children/persons (ii) A primary or intermediate school (iii) A primary or students that the school is designed to cater for and 1 bus space per 200 students where school bus services are provided.	
	(iii) A secondary school 1 drop-off/ pick up space per 100 students that the school is designed to cater for and 1 bus space per 200 students where school bus services are provided (iv) A health care facility or hospital 1 drop-off/ pick up space per 10 professional staff	
	b. In calculating the total number of drop-off/ pick up car space required, where the required amount results in a fraction of space less than 0.5 it shall be disregarded and where th fraction is 0.5 or higher, then the requirement shall be rounde up to the next highest whole number and where there are tw activities on one site (such as healthcare and day care) th total required shall be combined prior to rounding.	a e d o
29.5.7	Reverse manoeuvring for any day care facility, educational facility, or healthcare facility a. Where on-site manoeuvring area or drop off/ pick up (see down) areas are required, these shall be located and designed to ensure that no vehicle is required to reverse ont or off any road.	Discretion is restricted to: a. Effects on safety, efficiency, and amenity of the
	Reverse Manoeuvring of heavy vehicles b. Where heavy vehicle parking spaces, on-site manoeuvring and loading areas are required, these shall be designed an located to ensure that no heavy vehicle is required to revers manoeuvre from (or onto) any site or service lane onto (or from) any road.	d including the e pedestrian and
	 c. Where a service lane does not meet the definition of a 'road a heavy vehicle can reverse onto (or from) a site from (or onto a service lane but this does not enable a heavy vehicle to the reverse from that service lane onto a road. Reverse Manoeuvring, other than where regulated by 29.5.7 to 29.5.7c above 	required parking spaces, loading spaces, and on-

	Tal	ole 29.3 - Standards for activities outside roads	Non-compliance status
	d.	On-site manoeuvring shall be provided to ensure that no vehicle is required to reverse onto or off any State Highway or arterial road.	
	e.	On-site manoeuvring shall be provided for a B85 vehicle to ensure that no such vehicle is required to reverse either onto or off any collector road where:	
		(i) the frontage road speed limit is 80km/h or greater, or	
		(ii) six or more parking spaces are to be serviced by a single accessway; or	
		(iii) three or more residential units share a single accessway; or	
		(iv) the activity is on a rear site.	
	f.	On-site manoeuvring shall be provided for a B85 vehicle to ensure that no such vehicle is required to reverse either onto or off any local road where:	
		(i) ten or more parking spaces are to be serviced by a single accessway, or	
		(ii) five or more residential units share a single accessway, or	
		(iii) the activity is on a rear site.	
	g.	Where on-site manoeuvring areas are required, a B85 vehicle shall be able to manoeuvre in and out of any required parking space other than parallel parking spaces, with only one reverse manoeuvre, except:	
		(i) Where such parking spaces are in the immediate vicinity of access driveways, ramps, and circulation roadways, a B99 vehicle shall be able to manoeuvre out of those parking spaces with only one reverse manoeuvre.	
	h.	The installation of a vehicle turntable for residential units and residential flats is an acceptable alternative to achieve the required turning manoeuvres illustrated in the swept path diagram 4, in Schedule 29.2.	
	pat	te: Diagram 4 in Schedule 29.2 provides the vehicle swept h designs for B85 and B99 vehicles and for various heavy nicle types.	
29.5.8	Re	sidential Parking Space Design	RD
	a.	The minimum width of the entrance to a single garage shall be no less than 2.4 m.	Discretion is restricted to:
	b.	The minimum length of a garage shall be 5.5m.	a. The design of residential
	C.	Where a car space is proposed between a garage door and the road boundary, the minimum length of this car space shall be 5.5m.	parking spaces. b. Effects on safety, efficiency, and amenity of the site and of the

	Tak	ole 29.3 - Standards for acti	vities outside roads	Non-compliance status
	d. e.	manoeuvring area betwee garage entrance shall be o design vehicle.	ng is required, the minimum on the road boundary and the designed to accommodate a B85 es are provided for on a site	transport network, including the pedestrian and cycling environment.
			or accommodation unit or a single also include a single residential by be provided in tandem.	
29.5.9	Qu	euing		RD
	a.		all be provided for all vehicles ing area in accordance with the	Discretion is restricted to effects on safety, efficiency, congestion, and
		Number of parking spaces	Minimum queuing length	amenity of the site and of the transport
		3 – 20	6m	network, including the pedestrian and
		21 – 50	12m	cycling environment.
		51 – 100	18m	
		101 – 150	24m	
		151 or over	30m	
	b.	required queuing space accesses based on the exeach access point. Queuing space length sha	nas more than one access the may be divided between the contraction that the contraction is all be measured from the road	
		boundary at the vehicle cros	sing to the nearest vehicle control	
29.5.10	Loa	ading Spaces		RD
	a.		provided in accordance with this	Discretion is
		Town Centre zones, and the	e Business Mixed Use Zone, the ne Local Shopping Centre Zone, ed utility sites and on sites where in the following roads:	restricted to: a. The location, size, and design of the loading
		 Queenstown Mall Beach Street		space and associated
		Beach StreetShotover Street		manoeuvring. b. Effects on safety,
				efficiency, and
		Camp StreetRees Street		amenity of the
		Marine Parade		site and of the transport

	Table 29.3 - Standards for activities outside roads	Non-compliance status
	Church Street Earl Street Ballarat Street Memorial Street Helwick Street Buckingham Street. Buckingham Street. Ci) Offices and activities of less than 1500m² floor area not handling goods and where on-street parking for occasional delivery is available. (ii) All other activities except residential, visitor accommodation, and those listed in Rule 29.5.13(ii)(a) above. (iii) Where articulated trucks are used in connection with any site sufficient space not less than 20m in depth shall be provided. (iii) Each loading space required shall have unobstructed vehicular access to a road or service lane. (iii) Parking areas and loading areas may be served in whole or in part by a common manoeuvre area, which shall remain unobstructed.	network, including the pedestrian and cycling environment.
29.5.11	 Surface of Parking Spaces, Parking Areas, and Loading Spaces a. The surface of all parking, loading and associated access areas and spaces shall be formed, sealed, or otherwise maintained so as to avoid creating a dust or noise nuisance, to avoid water ponding on the surface, and to avoid run-off onto adjoining roads. b. The first 10m of such areas, as measured from the edge of the traffic lane, shall be formed and surfaced to ensure that material such as mud, stone chips or gravel is not carried onto any footpath, road or service lane. These standards do not apply to parking, loading and associated access areas for Ski Area Activities in the Ski Area Subzone. 	RD Discretion is restricted to effects on the efficient use and maintenance, safety, and amenity of the site and of the transport network, including the pedestrian and cycling environment.

	Table 29.3 - Standards for activities outside roads	Non-compliance status
29.5.12	 Lighting of parking areas a. Excluding parking areas accessory to residential activity, where a parking area provides for 10 or more parking spaces, which are likely to be used during the hours of darkness, the parking and manoeuvring areas and associated pedestrian routes shall be adequately lit. b. Such lighting shall be designed in accordance with the Queenstown Lakes District Council Southern Light Part One - A Lighting Strategy (March 2017) and Queenstown Lakes District Council Southern Light Part Two - Technical Specifications (March 2017). c. Such lighting shall not result in a greater than 10 lux spill (horizontal or vertical) of light onto any adjoining site within the Business Mixed Use Zone, the Town Centre Zones, and the Local Shopping Centre Zone, measured at any point inside the boundary of any adjoining site. er d. Such lighting shall not result in a greater than 3 lux spill (horizontal or vertical) of light onto any adjoining site that is zoned High Density Residential, Medium Density Residential, Low Density Residential, or Airport Zone (Wanaka) measured at any point more than 2m inside the boundary of the adjoining site. 	RD Discretion is restricted to: a. Effects on the safety and amenity of pedestrian, cyclists, and motorists using the parking area. b. Effects from the lighting on adjoining sites.
29.5.13	Bicycle parking and the provision of lockers and showers Bicycle parking, lockers, and showers shall be provided in accordance with the minimum requirements specified in Table 29.7 and the layout of short term bicycle parking, including aisle depth, shall have minimum dimensions presented in Diagram 5 (bicycle layouts) of Schedule 29.2. Advice note: Further guidance on alternative bicycle parking layouts such as hanging bikes is presented in the Cycle Facilities Guidelines, QLDC 2009.	RD Discretion is restricted to: a. The amount, location, and design of the cycle parks, charging areas, lockers, and showers proposed. b. Effects on the mode share of those walking and cycling to and from the location.

	Table 29.3 - Standards for activ	vities outside ro	ads	N	on-compliance status
	ACCESS				
29.5.14	a. All vehicular access to fee sittle or leased premises shall (Road Design Standards) of and Subdivision Code of Privithin Table 3.2 and Appending for in 29.5.14b below. b. All shared private vehicular and/ or visitor accommodal Residential Zone, Medium Dibensity Residential Zone, Medium Dibensity Residential Zone standards: (i) The greater of the actual number of units proposed to be serviced or the potential number of units able to be serviced by the permitted density. 1 to 6 7 to 12 (ii) Except; i. where a shared vehing a State Highway, a have a formed width of at least 6.7m for measured from the limber of units shall inclumed to 6 units shall inclumed mover a 15m length (measured from the beginning of the next) iii. The above access we of subdivision to an given effect to by a these provisions are considered. c. No private way or private vehicle enforceable arrangements for time they are created.	be in accordance of the QLDC Large actice 2018, inclices E and F; excesses serving ation units in the ensity Residential shall comply with the end of 5.5m - 5.7m at a minimum leteral, or collect of 5.5m - 5.7m at a minimum leteral pass, formed accesses, formed acceptation of the end of one pass at a more than a end of one pass at a minimum leteral pass, formed acceptation of the end of one pass at a minimum leteral pass, formed acceptation of the end of one pass at a minimum leteral end end of one pass at a made operative. The end end end end end end end end end en	residential units e High Density al Zone, and Low th the following Minimum legal width (m) 4.0 6.7 O 6 units adjoins for road, it shall and a legal width ngth of 6m, as ary. Dess widths for 1 and less than 5.5 and 50 m spacing asing bay to the authorised and at as at the date thared access in a accommodate sites. have legally	b.	RD cretion is cricted to: Effects on safety, efficiency, and amenity of the site and of the transport network, including the pedestrian and cycling environment. The design of the access, including the width of the formed and legal width. The on-going management and maintenance of the access. Urban design outcomes The vesting of the access in Council
	e. All vehicle access design sh	all comply with S	chedule 29.2.		

	Та	ble 29.3 - Standar	ds for activities (outside roads		ı	Non-compliance status
	f. The above access width rules do not apply to existing private shared vehicle accessways for the purpose of controlling the number of units that may be built using the accessways, unless the total land served by the accessway could provide for more than 12 units.						
	Ac	dvice notes:					
	wh ac de Hig ma	ne calculation of manere necessary, the cessway extensions velopment. As the gh Density Resider aximum developable all be taken as the teess, including any	e creation of se s to link to other s ere is no maximulatial Zone, it is no e capacity and, as total number prop	ctions to serve as ites beyond the imr m density provision t possible to calcul s such, the number	future mediate n in the late the of units		
29.5.15	w a.	idth and design of The following veh at the property bo	icle crossing widtl	gs - urban zones ns shall apply as me	easured	res	RD scretion is stricted to:
		Land use	Width of cross boundary	ing(m) at the prop	erty	a.	Effects on safety, efficiency, and amenity of the
			Minimum	Maximum			site and of the
		a. Residential	3.0	6.0			transport network,
		b. Other	4.0	9.0			including the
	b.	Diagram 2 and we depending on the depending on the depending on the depending on the defendence of the depending of the crossing; (iv) all vehicular and be sealed from boundary. For vehicle crossions which are	ated by Rule 25 with either Diagram activity served by cosses the properting egrees and 90 decossing intersects egrees plus or minage shall be continued as a sings in all zones regulated by Rule with either the edge of the cossings in all zones regulated by Rule with either the edge of the cost and the edge of the edge	9.5.16 shall composed of the second of the s	oly with le 29.2, that: angle of ay at an ength of ys shall property se rural in of the	b. The location design, and of the vehicl crossing.	environment. The location, design, and width of the vehicle
	d.	width at the boun All vehicle cross zones which are i	dary. ings in all zones regulated by Rule m any internal pro	Il be 1.0m wider the other than in those 29.5.16 shall be loopperty boundary areame site.	se rural cated at		

	Table 29.3 - Standards for activities outside roads				Non-compliance status
29.5.16	Design of vehicle Zone, Rural Life Zone, and the Wave Vehicle crossings Rural Residential Rural Amenity Zoshall comply with Schedule 29.2, as that in relation to Highway reference 10.	RD Discretion is restricted to: effects on safety, efficiency, and amenity of the transport network, including the pedestrian and cycling environment.			
	Type of traffic using access (>1 heavy vehicle movement per week)	Volume of traffic using accessway (ecm/ day)	Volume of traffic using road (vpd)	Accessway type required	
	No	1-30	< 10,000 >= 10,000	Diagram 8 Diagram 9	
		31-100	< 10,000 >= 10,000	Diagram 9 Diagram 10	
	\ <u>\</u>	101+	All	Diagram 10	
	Yes	1-30	All	Diagram 9	
		31-100+	All	Diagram 10	
	Advice note: In the absence of the application, the request and relied road.	e Council's traffic I on to determine	count data can the vehicles pe	be supplied on	
29.5.17	Maximum Gradie a. The maximur access shall l	n gradient for any		sed for vehicle	RD Discretion is restricted to:
	b. In residential 2 residential 1 in 5 provide (i) The avera way does (ii) The maximum the road be	a. Effects on the efficiency of land-use, safety and maintenance of the access and of the adjoining			

	Table 29.3 - Standards	for activities outside	e roads	Non-compliance status
29.5.18	(iii) The private way the purpose of the shall be measured on the vehicle breaked of the schedule 29.2 shall width of the vehicle of the vehi	network. b. Effects on		
20.0.10	other than State Highw a. The following minim	ays um sight distances fro as measured from th	om any access, shall ne points shown on	Discretion is restricted to: • Effects on safety, efficiency, and amenity of the site and of the transport network, including the pedestrian and cycling environment.
	b. Proposed and exis structures shall be with site distances. Advice note: This Rule are, instead, subject to F	considered when ass does not apply to St	sessing compliance	
29.5.19	Minimum Sight Distant Highways The following minimum sight be complied with, as me Diagram 11 of Schedule	sight distances from a asured from the poin	any access, shall	RD Discretion is restricted to the effects on the safety of the transport network.

	Table 29.3 - Standards for activities outside roads				Non-compliance status	
29.5.20	Posted spee (km/hr 50 60 70 80 90 100 Maximum Number of the following maximum with: Frontage length (m)	of Vehicle C	_	. ,	omplied	RD Discretion is restricted to effects on safety, efficiency, and amenity of the site and of the
	0 - 18 19 - 60 61 - 100 Greater than 100 Advice note: This Rule does not subject to Rule 29.5.		Collector 1 1 2 3 te highways w	Arterial 1 1 2 hich are, in	nstead,	transport network, including the pedestrian and cycling environment.
29.5.21	Minimum distance between vehicle crossings onto State Highways a. The minimum distance between any two vehicle crossings onto any State Highway, regardless of the side of the road on which they are located and whether they are single or combined, shall be: (i) 40 metres where the posted speed is equal to or lower than 70 km/h (ii) 100 metres where the posted speed is 80 km/h (iii) 200 metres where the posted speed is 100 km/h.			RD Discretion is restricted to effects on the efficiency of land-use and the safety and efficiency of the transport network, including the pedestrian and cycling environment.		
29.5.22	Minimum distances a. No part of any vintersection of distances perminents Schedule 29.2: b. Roads with a specific spec	ehicle crossi any roads tted below a	ng shall be loo than the fo ind as shown	cated close llowing mi in Diagram	r to the inimum	RD Discretion is restricted to: a. Effects on the efficiency of landuse and the safety and efficiency of the

	Tab	ele 29.3 - Standards for a	activities outside roads		Non-compliance status
		Frontage Road	Minimum Distance (m) from intersecting road		transport network,
		Arterial	40		including the pedestrian and
		Collector	30		cycling
		Local	25		environment.
	C.	Roads with a speed limit	t equal to or greater than 70	km/ hr:	b. Urban design outcomes c. The efficiency of
		Frontage Road	Minimum Distance (m) from intersecting road		the land-use or subdivision
		Arterial	100		layout
		Collector	60		
		Local	50		
	1. [i i e f 2	crossing may be constructed the internal boundary of closely complies with the crice notes: Distances shall be meast carriageway of the frontantersecting road. Where edge of the dividing strip for the purposes of this control of the purposes of the control of	ured parallel to the centre ling age road from the centre ling the roadway is median diverses to the vehicle crossontrol be deemed the centre to State highways which are,	ne of the ne of the vided the sing shall line.	
29.5.23	a.	No part of any vehicle contersection of any state distances permitted belochedule 29.2: (i) 30 metres where the (ii) 100 metres where the than 70 km/h	rossing shall be located closs highway than the following row and as shown in Diagrate posted speed is less than 7 are posted speed is equal to one posted speed is equal to one posted speed is equal to one	ser to the minimum am 12 of 0 km/ her greater	RD Discretion is restricted to effects on the efficiency of land-use and the safety and efficiency of the transport network, including the pedestrian and cycling environment.
29.5.24	Ser	vice Stations			RD
	a.		comply with the following ru	les:	Discretion is
	b.		back 2m from the road boun		restricted to effects on the efficiency of land-use and the

Та	ble 29.3 - Standards for activities outside roads	Non-compliance status
C.	Accessways into Service Stations shall comply with the following minimum separation distances from other driveways. (i) Between driveways for residential activities - 7.5m (ii) Between driveways for other activities - 15m	safety and efficiency of the transport network, including the pedestrian and cycling environment.
d.	The width of any driveway into a Service Station shall comply with the following:	
	(i) One way - 4.5m min and 6.0m max.	
	(ii) Two way: - 6.0m min and 9.0m max.	
e.	Any one-way entrance or exit shall be signposted as such.	
f.	The road boundary of the site shall be bordered by a nib wall or other device to control traffic flows and to clearly define entrance and exit points	
g.	Pumps shall be located a minimum of 4.5m from the road boundary and 12m from the midpoint of any vehicle crossing at the road boundary. All vehicles shall be clear of the footpath and accessways when stopped for refuelling	
h.	A minimum path width of 4.5m and a minimum inside turning radius of at least 7.5m shall be provided for vehicles through the service station forecourt, except that for pumps which are not proposed to be used by heavy vehicles, the minimum path width required is 3.5m.	
i.	Tanker access to bulk tank filling positions shall ensure tankers drive in and out in a forward direction, without the need for manoeuvring either on the site or adjacent roadways. Where this cannot be achieved tankers shall be able to be manoeuvred so they can drive out in a forward direction.	
j.	Tankers discharging shall not obstruct the footpath	

29.6 Non-Notification of Applications

- 29.6.1 All applications for controlled activities shall not require the written consent of other persons and shall not be notified or limited notified.
- 29.6.2 Any application for resource consent for the following restricted discretionary activities shall not be notified but may require the written consent of other persons and may be limited notified:
 - a. Park and Ride.

b. Access to the State Highway.

29.7 Assessment Matters

- 29.7.1 In considering whether or not to grant consent or impose conditions on a resource consent, the Council shall have regard to, but not be limited by, the following assessment matters.
- 29.7.2 Discretionary Activity and Restricted Discretionary Activity Non-accessory parking, excluding off-site parking.
- 29.7.2.1 Whether and to what extent the non-accessory parking will:
 - a. not undermine the success of the public transport system or discourage people from walking or cycling;
 - b. consolidate and rationalise parking provision;
 - c. result in more efficient land use within the general locality or better enable the planned growth and intensification enabled by the zone;
 - d. improve the quality of the streetscape and amenity by, for example, removing on street parking or providing for some of the required parking to be provided off site;
 - e. cater for an existing or projected undersupply of parking in the locality. Related to this is:
 - (i) a consideration of the type of parking proposed (such as whether it is short term or long term parking, campervan parking, or coach parking); and
 - (ii) whether alternative parking exists in the surrounding area to accommodate existing and future parking demands in the area and the extent to which parking demand can be adequately addressed by improved parking management of existing or permitted parking, without providing additional non-accessory parking.

29.7.3 Restricted Discretionary Activity - Park and Ride and public transport facilities

- 29.7.3.1 Whether and to what extent the location and design of Park and Ride or any public transport facility:
 - a. is within close proximity to public transport stations, stops, or terminals;
 - b. is well linked to the active transport network and provides secure bicycle parking in a manner that facilitates the option of travelling to the facility by bicycle;
 - c. makes public transport more convenient and more pleasant, thereby encouraging commuters and other users to shift to public transport;
 - d. improves the operational efficiency of existing and future investments in the public transport network and facilitates existing and future investments in the public transport network, including public water ferry services; and
 - e. assists with extending the catchment for public transport into areas where it is otherwise not cost-effective to provide traditional services or feeders.

29.7.4 Restricted Discretionary Activity - Size of parking spaces and layout

29.7.4.1 Whether, in relation to parking spaces within buildings that do not comply with the required stall width or aisle width, the design is in accordance with the Australian/New Zealand Standard Off-street Parking, Part 1: Car Parking Facilities, AS/NZS 2890.1:2004.

29.7.5 Restricted Discretionary Activity - Access, manouvering space, queuing space

- 29.7.5.1 Whether and to what extent the design, location, and number of accesses/ vehicle crossings proposed will achieve Objective 29.2.2 and the associated policies, taking into account:
 - a. the hours of operation of activities on the site and the extent to which they coincide with the peak flows and vehicle queues on the road;
 - b. any positive or adverse effects of dispersing the traffic volumes amongst more than one accesses;
 - c. the operating speed of the road and volume of vehicles on the road;
 - d. the geometry of the road;
 - e. any positive or adverse effects on the pedestrian and cycling environment and on the amenity and streetscape values of the locality;
 - f. the provision of appropriate access for emergency vehicles;
 - g. the extent to which the access design complies with Section 3 and Appendices E and F of the QLDC Land Development and Subdivision Code of Practice (2018); and
 - h. any site constraints which affect the practicality of constructing to the standards set out in Table 29,3.
- 29.7.5.2 Whether and to what extent the manouvering space proposed is acceptable in terms of achieving Objective 29.2.2, taking into account:
 - a. whether the reduced space will necessitate reverse manoeuvring onto roads;
 - b. the width of the access and visibility at the road boundary; and
 - c. the provision of alternative ways of avoiding reversing onto the road, including the installation of turntables or carpark stackers.
- 29.7.5.3 Whether and to what extent a narrower private access is acceptable in terms of achieving Objective 29.2.2, taking into account:
 - a. the availability of sufficient on-site manoeuvring;
 - b. the provision of passing areas and/ or turning heads and adequate on-site parking;
 - c. the opportunity for improved urban amenity outcomes from providing a narrower private access;
 - the extent to which the access design complies with Table 3.2 and Appendices E and F of the QLDC Land Development and Subdivision Code of Practice (2018); and
 - e. any site constraints which affect the practicality of constructing to the standards set out in Table 29,3 of the QLDC Land Development and Subdivision Code of Practice (2018).

- 29.7.5.4 Whether and to what extent a shorter queuing space is acceptable in terms of achieving Objective 29.2.2, taking into account:
 - a. the traffic volume in surrounding streets;
 - b. the number of parking spaces on the site;
 - c. the anticipated peak traffic flows from/ to the site;
 - d. tidal flows relation to residential developments and the potential for a reduced chance of vehicles meeting one another; and
 - e. in relation to large scale non-accessory parking areas:
 - the rate of entry/ exit at control points and the freedom of movement beyond the control point in relation to carparks that have barrier arms, boom gates, or similar; and
 - (ii) the hourly parking accumulation and turnover of the carpark.
- 29.7.5.5 Whether and to what extent a steeper vehicle access gradient is acceptable in terms of achieving Objective 29.2.2, taking into account:
 - a. the length, curvature, and width of the access;
 - b. the gradient of the access and break over angles adjacent to the road;
 - c. the surface of the access;
 - d. sight lines; and
 - e. the extent to which the proposed gradient applies with the AS/ NZS2890.1:2004; and
 - f. the provision of appropriate access for emergency vehicles.
- 29.7.5.6 Whether and to what extent on-site loading space is necessary or whether the reduced space proposed is acceptable in terms of achieving Objective 29.2.2, taking into account:
 - a. the disruption to the adjacent transport network resulting from on street loading due to the reduced provision or lack of on-site loading space;
 - b. whether a smaller loading space is sufficient due to the nature of the proposed activities on the site; and
 - c. whether loading on-street or allowing manoeuvring areas and/ or loading spaces to be shared will result in a higher quality pedestrian environment, which may be more appropriate in areas where it is desirable to limit access points in order to maintain or enhance safety, amenity, efficient traffic flows, intensification, or high levels of streetscape amenity.
- 29.7.6 Restricted Discretionary Activity Bicycle parking and the provision of showers, lockers, e bicycle charging, and changing facilities
- 29.7.6.1 Whether and to what extent the design, location, and amount of bicycle parking and endof-trip facilities proposed may be appropriate taking into account:
 - a. whether there is adequate alternative, safe and secure bicycle parking, showers, and lockers that meet the needs of the intended users in a nearby location that is readily accessible and secured by a legal mechanism;

- b. whether the required bicycle parking and end of trip facilities can be provided and maintained via a jointly-used facility; and
- c. whether the location of the activity is such that it is unrealistic to expect staff or visitors to travel by bicycles (including electric bicycle) now or in the future.

29.7.7 Restricted Discretionary Activity – High Traffic Generating Activities

29.7.7.1 Whether and to what extent:

- a. an Integrated Transport Assessment has been provided with the application and is sufficiently detailed to provide a full understanding of the projected trip generation by all modes of transport, the accessibility of a proposal by all modes of transport, the transport effects of the proposal, and the proposed methods of avoiding or mitigating the transport effects;
- the trip generation and transport effects of the proposed landuse or subdivision will be the same or similar in character, intensity and scale to those assessed in an approved Integrated Transport Assessment for any existing resource consent approved for the site;
- c. the proposed landuse or subdivision is in accordance with district plan provisions that were informed by a detailed Integrated Transport Assessment and will result in associated trip generation and transport effects that are the same or similar in character, intensity and scale to those identified in the previous assessment;
- d. any improvements to the transport network either within the site or in the vicinity of the site are proposed, including additions or improvements to the active and public transport network and infrastructure and the road;
- e. the site and/ or its frontage have been designed to accommodate any planned public transport infrastructure proposed by Council;
- f. public and active transport infrastructure is proposed to be provided or upgraded or, where planning for such infrastructure is not sufficiently advanced, space is provided for such infrastructure to be installed in the future;
- g. public transport stops are provided in locations and at spacings that provide safe and efficient access to users;
- h. a Travel Plan is proposed to be provided containing travel demand management techniques;
- the amount of accessory parking proposed will contribute toward travel demand management;
- j. a Development Agreement has been agreed to, as provided for by the Local Government Act;
- k. electric vehicle charging points/ parking spaces are proposed to be provided.

29.8 Minimum Parking Requirements

	Table 29.4		
	Minimum Parking Requirements,	Resident/ Visitor	Staff/ Guest
29.8.1	 All activities in the: Queenstown Town Centre Zone; Wanaka Town Centre Zone; Arrowtown Town Centre Zone; Local Shopping Centre Zone; Within the immediate environs of the Queenstown airport terminal facility located within the Airport Zone (Queenstown). 	0	0
	Residential Activities		
29.8.2	Residential units and residential flats in the: • High Density Residential Zone • Medium Density Residential Zone between Park and Suburb Streets, Queenstown	0.25 per studio unit/ flat and 1 bedroom unit/ flat 0.5 per unit/ flat for all other units. Footnote (3)	0
29.8.3	Residential units and residential flats in the: • Medium Density Residential Zone in Arrowtown and Wanaka • The Jacks Point Village Activity Area of the Jacks Point Zone.	0.7 per studio unit/ flat and 1 bedroom unit/ flat 1.0 per 2 bedroom unit/ flat 1.5 per unit/ flat comprising 3 or more bedrooms. Footnote (3)	0
29.8.4	Residential units and residential flats in the Medium Density Residential Zone other than the areas of Medium Density Residential Zone listed above in 29.8.2 and 29.8.3	0.5 per studio unit/ flat, 1 bedroom unit/ flat, and 2 bedroom unit/ flat 1.0 per unit/ flat comprising 3 or more bedrooms. Footnote (3)	0
29.8.5	Residential units and residential flats in the Business Mixed Use Zone	0.7 per residential unit/ flat containing 3 bedrooms or less; and For units/ flats containing more than 3 bedrooms, 0.7 for every 3 bedrooms Footnote (3)	0
29.8.6	Minimum number of carparks required for a residential flat in all zones, except otherwise listed in standards 29.8.1 - 29.8.5	1 per flat. Footnote (3)	0
29.8.7	Minimum number of carparks required for a residential unit in all zones, except otherwise listed in standards 29.8.1 - 29.8.5	2 per unit. Footnote (3)	0

	Table 29.4		
	Minimum Parking Requirements,	Resident/ Visitor	Staff/ Guest
29.8.8	Elderly persons housing unit and elderly care homes, either within a retirement village or not	1 per residential unit 1 per 5 beds for elderly care homes	1 per 5 beds for elderly care homes. Footnote (1)
	Visitor Accommodation Activities		
29.8.9	Homestay or a registered homestay	1 per bedroom used for homestay	0
29.8.10	Unit type visitor accommodation (includes all units containing a kitchen facility such as motels and cabins) in the: High Density Residential Zone	0.25 per studio unit and 1 bedroom unit 0.5 per unit for all other units; In addition, where over 30	0
	Medium Density Residential Zone between Park and Suburb Streets, Queenstown Business Mixed Use Zone	units are proposed over one or more sites, 1 coach park per 30 units, provided that coach parks may overlay the required car parking spaces or may be located off-site, provided that where located off-site in accordance with Rule 29.5.2, a loading area shall be provided on the site containing the visitor accommodation. Footnotes (3)(4)	
29.8.11	Unit type visitor accommodation (includes all units containing a kitchen facility. E.g. motels and cabins) in the: • Medium Density Residential Zone in Wanaka • Medium Density Residential Zone in Arrowtown • The Jacks Point Village Activity Area of the Jacks Point Zone.	0.7 per studio unit and 1 bedroom unit 1.0 per 2 bedroom unit 1.5 per unit comprising 3 or more bedrooms. Footnote (3)(4)	0
29.8.12	Unit type visitor accommodation (includes all units containing a kitchen facility such as motels and cabins) in the Medium Density Residential Zone other than the areas of Medium Density Residential listed above in 29.8.10 and 29.8.11	0.5 per studio unit, 1 bedroom unit, and 2 bedroom unit 1.0 per unit comprising 3 or more bedrooms Footnotes (3)(4)	0.2 per 5 units. Footnotes (1)(2)(3)
29.8.13	Unit type visitor accommodation (includes all units containing a kitchen facility. E.g. motels and cabins) in the: Low Density Residential Zone	2 per unit. Footnote (3)	0

	Table 29.4		
	Minimum Parking Requirements,	Resident/ Visitor	Staff/ Guest
	Arrowtown Residential Historic Management Zone		
29.8.14	Unit type visitor accommodation (includes all units containing a kitchen facility such as motels and cabins) except in those zones listed in standards 29.8.10 - 29.8.13 above	1 per unit up to 15 units; thereafter 1 per 2 units. In addition, where over 30 units are proposed over one or more sites: 1 coach park per 30 units, provided that coach parks may overlay the required car parking spaces or may be located off-site, provided that where located off-site in accordance with Rule 29.5.2, a loading area shall be provided on the site containing the visitor accommodation. Footnotes (3) (4)	For developments comprising 10 or more units, 1 per 10 units. Footnotes (1)(2)(3)
29.8.15	Guest room type visitor accommodation (e.g. hotels) in the: High Density Residential Zone Medium Density Residential Zone between Park and Suburb Streets, Queenstown Business Mixed Use Zone	1 per 4 guest rooms up to 60 guest rooms; thereafter 1 per 5 guest rooms. Footnotes (1)(2)(3) In addition, where over 50 guest rooms are proposed over one or more sites; 1 coach park per 50 guest rooms, provided that coach parks may overlay the required car parking spaces or may be located off-site, provided that where located off-site in accordance with Rule 29.5.2, a loading area shall be provided on the site containing the visitor accommodation.	1 per 20 beds. Footnotes (1)(2)(3)(4)
29.8.16	Guest room type visitor accommodation (e.g. hotels) in all zones other than zones listed in Rule 29.8.15	1 per 3 guest rooms up to 60 guest rooms; thereafter 1 per 5 guest rooms. Footnotes (1)(2)(3) In addition, where over 50 guest rooms are proposed over one or more sites; 1 coach park per 50 guest rooms, provided that coach parks may overlay the required car parking spaces or may be located off-site, provided that where located off-site in accordance with Rule 29.5.2, a loading area shall be provided	1 per 20 beds. Footnotes (1)(2)(3)(4)

	Table 29.4		
	Minimum Parking Requirements,	Resident/ Visitor	Staff/ Guest
		on the site containing the visitor accommodation.	
29.8.17	Backpacker hostel type visitor accommodation	1 per 5 guest beds. In addition, where over 50 beds are proposed over one or more sites; 1 coach park per 50 beds, provided that coach parks may overlay the required car parking spaces or may be located off-site in accordance with Rule 29.5.2 provided that where located off-site, a loading area shall be provided on the site containing the visitor accommodation. Footnotes (3) (4).	1 per 20 beds Footnotes (1)(2)(3)
	Commercial Activities		
29.8.18	Commercial activity, other than where the commercial activity is more specifically defined elsewhere in this table (Table 29.5)	1 per 25m² GFA; and For large format retail, of the total parking provided, 1 park per 500m² GFA shall accommodate a medium rigid truck (in order to accommodate campervans and other vehicles larger than a B85 vehicle).	0
29.8.19	Industrial activity or service activity, other than where the activity is more specifically defined elsewhere in this table (Table 29.5)	0	1 per 50m² of indoor and outdoor area/ GFA; except 1 per 100m² of GFA used for warehousing and indoor or outdoor storage (including self-storage units); and 1 per 100m² of GFA for distribution centres
29.8.20	Motor vehicle repair and servicing	1 per 25m² of servicing/ workshop area or 2.5 per work bay (up to a maximum of 50m² for each work bay), whichever is greater. In addition, 2 heavy vehicle parking spaces per establishment	1 per 25m² servicing/ workshop area or 1 per work bay, whichever is greater Note: parking spaces will also be required for any on-

	Table 29.4		
	Minimum Parking Requirements,	Resident/ Visitor	Staff/ Guest
			site office and retail space pursuant to those rules.
29.8.21	Drive-through facility except in the Town Centre	5 queuing spaces per booth or facility, based on a B85 vehicle.	0
29.8.22	Office	0	1 per 50m² GFA
29.8.23	Restaurant	1 per 25m² PFA	1 per 100m² PFA (2 minimum)
29.8.24	Tavern or bar	2 per 25m² PFA	1 per 100m² PFA (2 minimum)
29.8.25	Rural selling place	3 for the initial 25m² GFA and outdoor display area; and thereafter 1 per 25m² GFA and outdoor display area.	0
29.8.26	Home occupation (in addition to residential requirements)	1 per home occupation activity	0
29.8.27	Service station	1 per 25m² of GFA used for retail sales	2 per service station
	Community Activities		
29.8.28	Place of assembly or place of entertainment, except where specifically listed below	1 per 10m² PFA or per 10 seats, whichever is greater; except for: Libraries, museums, and noncommercial art galleries, which shall provide 1 per 50m² GFA	0
29.8.29	Swimming pools for public use or private club use	1 per 15m ² swimming pool area	1 per 200m² swimming pool area
29.8.30	Gymnasiums for public use or private club use	1 per 100m ² GFA	1 per 200m ² PFA
29.8.31	Sports courts for public or private club use	1 per 75m² court area	1 per 200m² court area
29.8.32	Sports fields	12.5 per hectare of playing area	0
29.8.33	Hospital Note: Also see drop off/ pick up (set down) Rule 29.5.7	1 per 5 beds	2 per bed
29.8.34	Health care facility Note: Also see drop off/ pick up (set down) Rule 29.5.6	2 per professional staff	1 per professional staff In addition; 1 per 2 other full time staff,

	Table 29.4		
	Minimum Parking Requirements,	Resident/ Visitor	Staff/ Guest
			or 1 per consulting room, whichever is greater.
29.8.35	Education activity Note: Also drop off/ pick up (set down) Rule 29.5.6	1 per classroom for Year 11 and above. Tertiary education: 0.5 per FTE employee plus 0.25 per FTE student the facility is designed to accommodate	1 per 2 staff.
29.8.36	Day care facility Note: Also see drop off/ pick up (set down) Rule 29.5.6	1 per 10 children/elderly person	0.5 per staff.
29.8.37	Convention centre	1 car park per 10 persons or 1 car park per 10 m² of public floor area, whichever is greater. In addition, one coach park per 50 people the site is designed to accommodate.	0
29.8.38	Commercial recreational activity	1 carpark per 5 people the facility is designed to accommodate.	0
29.8.39	Unstaffed utility	0	1 for any unstaffed utility which includes a building or structure with a GFA of over 25m²
29.8.40	Emergency Service Facilities:	1 space / emergency service vehicle bay	1 space/ emergency service vehicle bay

29.8.41 The following advice notes apply to all provisions relating to minimum car parking requirements:

29.8.41.1 In calculating the total parking requirement:

- a. the requirement for residents/ visitors and the requirement for guests/ staff shall be added together (including fractional spaces), then rounded up or down in accordance with 29.9.38.1(c) below.
 - b. where a development comprises more than one activity, the parking requirements for all activities shall be added together (including fractional spaces), and then then rounded up or down in accordance with 29.9.38.1(c) below.
 - c. where the total parking requirement (as outlined in (a) and (b) above) for the development includes a fraction less than 0.5 it shall be disregarded and where

it includes a fraction equal to or greater than 0.5, the parking requirement shall be rounded up to the next highest whole number, except that where the total carpark requirement is a fraction less than 1.0 (e.g. in the case of a single residential unit in the High Density Residential zone) then this shall be rounded up to 1.0.

- d. The area of any parking space(s) and vehicular access, drives, and aisles provided within a building shall be excluded from the assessment of gross floor area of that building for the purpose of ascertaining the total number of parking spaces required or permitted.
- e. Where the parking requirement is based on the number of bedrooms within a residential or visitor accommodation unit, any room with a window and which is able to be shut off from any living room or communal part of the unit shall be deemed to be a bedroom, regardless of whether it is identified as such on the building plans.

29.8.42 The following footnotes apply only where indicated in Table 29.5:

Footnote (1): Where the site is used for visitor accommodation these spaces shall be made available for staff. Where the site is used for residential purposes these spaces are to be accessible to guests, or for use for parking trailers and other vehicles.

Footnote (2): These spaces shall all be located on land that is held in common ownership. Once the total onsite requirement is established in accordance with 29.9.38.1(c) above, if the number of 'staff/ guest' spaces required results in a fractional space, then in regard to the locating these spaces, the staff/ guest component of the overall parking requirement be may be rounded down to the next highest whole number.

Footnote (3): Some or all of these carparks can be provided off-site in accordance with Rule 29.5.2.

Footnote (4): The site's access and three of the spaces must be arranged so that a tour coach can enter and park on or near these spaces. This includes applications to develop over 30 units over one or more sites in the Medium Density Residential Zone where no coach parking is specifically required.

29.9 Thresholds for new high traffic generating activities, including changes of use

	Table 29.5		
	Activity	Development type	Threshold
29.9.1	Residential	Residential units	50 Residential units
29.9.2	Visitor accommodation	Visitor accommodation (unit type construction)	100 units
29.9.3	Visitor accommodation	Visitor accommodation (guest room type construction).	150 rooms

29.9.4	Commercial Activities, other than those specifically listed below	2000m ²
29.9.5	Office	2000m ²
29.9.6	Retail	1000m ²
29.9.7	Industrial	5000m ²
29.9.8	All other activities	50 or more car parking spaces proposed and/or required under Table 29.5.
29.9.9	All other activities including subdivision	Traffic generation of greater than 400 additional vehicle trips per day or 50 additional trips during the commuter peak hour.

29.10 Minimum requirements for cycle parking, lockers and showers

Table 29.6	Table 29.6			
	Activity	Customer/Visitor Short-Term Bicycle Parking	Private Long-Term Bicycle Parking. This is for the use of staff, students, and residents.	End of trip facilities
29.10.1	Office	2 bicycle spaces (i.e. 1 stand) for the first 500m ² GFA and 1 space for every 750m ² GFA, thereafter.	For offices at least 150m² in area, 1 space per 150m² GFA	Where 1 long-term bicycle parking space is required: no end of trip facilities required.
29.10.2	Industrial and Service Activities	Nil	For such activities of at least 500m² in area, 1 space per 500 m² GFA	Where 8 2-10 long-term bicycle parking spaces required: 1 locker per every
29.10.3	Hospital	1 bicycle space per 25 beds	1 per 10 beds	space required <u>.</u>
29.10.4	Other Health Care Facility	For facilities of at least 100m² in area, 1 per 100m² GFA	For facilities of at least 200m² in area, 1 space per 200m² GFA	Where 11-100_long-term bicycle parking spaces required: 1 locker for every space required and 1 shower per every 10 spaces required_Footnote (1). Where >100 long-term bicycle parking spaces required: 10 showers for the first 100 spaces required plus two showers for each additional 50 spaces required
29.10.5	Restaurants, Cafes, Taverns and Bars	2 bicycle spaces (i.e. 1 stand) for the first 125m ² PFA and 1 space for every 150m ² GFA, thereafter	For such activities facilities of at least 500m² in area, 1 space per 500m² GFA	
29.10.6	Day care facility	2 bicycle spaces per centre	For facilities with at least 10 workers, 1 bicycle space per 10 on-site workers	
29.10.7	Educational Facility – primary and secondary	1 visitor space per 50 students (capacity)	1 per 5 pupils Year 5 and above (capacity) for primary and secondary schools	Nil
29.10.8	Educational Facility - tertiary	' '	1 student/staff space per 5 FTE students (capacity)	Where 1 long-term bicycle parking space is required: no end of trip facilities required.
				Where 2-20 long-term bicycle parking spaces are required: 1 locker per every space required.
				Where >20 long-term bicycle parking spaces are required: 1 locker for every space required and 1 shower per every 10 spaces required. Footnote (1).
29.10.9	Retail < 300m ²	Nil	Nil	Nil

Table 29.6				
	Activity	Customer/Visitor Short-Term Bicycle Parking	Private Long-Term Bicycle Parking. This is for the use of staff, students, and residents.	End of trip facilities
29.10.10	Retail ≥ 300m²	For retail at least 300m² in area, 1 space per 300m² GFA	For retail of at least 200m² in area, 1 space per 200m² GFA	Nil
29.10.11	Recreational Activity	1 space per court/bowling alley lane	Nil	Nil
		Gymnasium of at least 200m ² in area: 1 space per 200m ² of GFA		
		3 spaces per field for field sports		
		3 spaces per netball court		
		1 space per tennis court		
		1 space per 15m2 of GFA for Club for clubhouse component		
29.10.12	Places of assembly, community activities, and places of entertainment	For such activities of at least 500m ² in area, 2 bicycle spaces per 500m ² located directly outside the main entrance or ticket office	For such activities of at least 500m² in area, 1 space per 500 m² GFA	Nil

- 29.10.13 The following advice note applies to all the provisions in Table 29.7 relating to minimum requirements for cycle parking, lockers, and showers:
- 29.10.14 In calculating the requirement, all development floor areas cited in the above table shall be rounded down. For example, an office space development of 150m² would require one Private Long-Term Bicycle Parking space and an office of 510m² would require four spaces.
- 29.10.15 The following footnotes apply only where indicated in Table 29.7:
 - Footnote (1): One unisex shower where the shower and associated changing facilities are provided independently of gender separated toilets, or a minimum of two showers (one separate shower per gender) with associated gender separated toilet/changing facilities.

29.11 Car Parking Sizes and Layout

Tabl	e 29.7								
Parking Angle		Stall Width (m)	Aisle Width (m)		Stall Depth (m)	Overhang (m)	Wheel-stop Depth (m)	Interlock Depth (m)	Stall Depth (m)
90	Class 1 User	2.4 2.5 2.6	7.0 6.6 6.2		5.0 5.0 5.0	0.8 0.8 0.8	4.2 4.2 4.2		
	Class 2 User	2.5 2.6 2.7	8.0 7.0 6.0		5.0 5.0 5.0	0.8 0.8 0.8	4.2 4.2 4.2		
Disa	bled	3.6	8.0		5.0	0.8	4.2		
60°		2.5 2.7 2.9 3.0	4.5 4.0 3.5 3.5	2.9 3.1 3.4 3.5	5.4	0.8	4.6	1.25 1.35 1.45 1.5	5.55 5.65 5.75 5.8
45°		2.5 2.7 2.9 3.0	3.8 3.5 3.5 3.5	3.5 3.8 4.2 4.2	5.0	0.7	4.3	1.8 1.9 2.05 2.1	5.3 5.4 5.55 5.6
30°		2.5 2.7 2.9 3.0	3.5 3.5 3.5 3.5	5.0 5.4 5.8 6.0	4.4	0.6	3.8	2.15 2.3 2.5 2.6	4.65 4.8 5.0 5.1
Parallel parking		Stall Length (n	n) = 6.1	Stall Width (m)) = 2.5	Aisle Width (r	n) = 3.7		

29.11.1 The following notes apply to Table 29.7 in relation to car parking sizes and layout:

- 1. Two way flow is permitted with 90° parking.
- 2. Aisle run distances are approximate only.
- 3. Stall widths shall be increased by 0.300m where they abut obstructions such as columns or walls. For mobility parking spaces obstructions would include a kerb or garden.
- 4. Minimum one way aisle width 3.7m.
- 5. Minimum two way aisle width 5.5m.
- 6. At blind aisles, the aisle shall be extended a minimum of 1m beyond the last parking space.
- 7. The installation of a vehicle turntable is an acceptable alternative for residential units and residential flats to achieve the required manoeuvring space.
- 8. Class 1 User: long term parking, including tenant and employee parking but not visitor parking, where regular use gives the motorist a familiarity with the building or parking area.
- 9. Class 2 User: short to medium term parking, including visitor parking, parking associated with visitor accommodation and general town centre parking, where goods can be expected to be loaded into vehicles.
- 10. Narrower parking spaces may be acceptable for parking areas in buildings where they are designed in accordance with the Australian/New Zealand Standard Off-street Parking, Part 1: Car Parking Facilities, AS/NZS 2890.1:2004.

29.12 Heavy Vehicle Parking Layout

Table 29.8				
Parking Angle	Vehicle Type	Minimum Stall Depth (m)	Minimum Aisle Width (m)	Minimum Stall width and minimum width of access path to service tour coaches
90°	Medium Rigid Truck	9.0	16.0	3.5 stall width and
	Large Rigid Truck	12.0	19.5	1.5m pedestrian access path to
	Semi – Trailer	18.0	26.0	service tour
	B – Train	21.0	26.0	coaches
	Midi – Bus	10.3	16.0	
	Tour Coach	13.6	24.0	
60°	Medium Rigid Truck	9.43	10.5	3.5 stall width and
	Large Rigid Truck	12.03	14.0	1.5m pedestrian
	Semi – Trailer	17.22	19.0	access path to service tour
	B – Train	19.82	19.0	coaches
	Midi – Bus	10.59	10.5	
	Tour Coach	13.41	18.0	
45°	Medium Rigid Truck	8.64	-	3.5 stall width and
	Large Rigid Truck	10.76	-	1.5m pedestrian
	Semi – Trailer	15.0	-	access path to service tour
	B – Train	17.12	-	coaches
	Midi – Bus	9.58	-	
	Tour Coach	11.89	-	
30°	Medium Rigid Truck Large Rigid Truck	7.3 8.8	6.0 8.0	3.5 stall width and 1.5m pedestrian access path to

Semi – Trailer	11.8	11.0	service	tour
B – Train	13.3	11.0	coaches	
Midi – Bus	7.97	6.0		
Tour Coach	9.6	10.0		

Advice note: Alternative heavy vehicle parking arrangements may be appropriate where design vehicle tracking curves demonstrate unimpeded manoeuvring into spaces with no more than one reverse manoeuvre permitted when entering, and no more than one reverse manoeuvre permitted upon exit.

29.13 Schedule 29.1- Road Classification

State Highways		
Road Name	Start Name	End Name
Albert Town		
State Highway 6	Dublin Bay Road	Alison Avenue
Frankton		
State Highway 6/ Grant Road Roundabout	Start of Roundabout	End of Roundabout
State Highway 6/ Hawthorne Drive Roundabout	Start of Roundabout	End of Roundabout
SH6/ Lucas Place Roundabout	State Highway 6 Queenstown side	State Highway 6 Queenstown side
State Highway 6	Pisa Road	Drift Bay Road
State Highway 6A	Kawarau Rd (S State Highway 6)	Middleton Road
State Highway 6A/BP/Frankton Road Roundabout	State Highway 06A	State Highway 06A
State Highway 6 Stalker Road Roundabout	State Highway 6	State Highway 6
Hawea		
State Highway 6	Meads Road	Dublin Bay Road
Kingston		
State Highway 6	Drift Bay Road	End
Luggate		
State Highway 6	Alison Avenue	Pisa Road
State Highway 8 <u>A</u>	State Highway 8 <u>A</u> Intersection	State Highway 6 Intersection
Makarora		
State Highway 6	Haast Makarora Road	Meads Road
Queenstown		
State Highway 6A	Middleton Road	Beach Street
State Highway 6A/ Brecon Street/Rees Street	Brecon Street (lower)	Brecon Street (lower)
State Highway 6A/ Camp Street East/ West Roundabout	Camp Street (West)	Camp Street (West)
Wanaka Urban		
State Highway 84	State Highway 6 Intersection	State Highway 84/ Ardmore Street/ Brownston Street

Arterial Roads		
Road Name	Start Name	End Name
Arrowtown		
Arrowtown-Lake Hayes Road	Butel Road	Malaghans Road
Bedford Street	Buckingham Street	Suffolk Street
Berkshire Street	Malaghans Road	Buckingham Street
Berkshire Street/Wiltshire Street Roundabout	Whiltshire Street	Whiltshire Street
Buckingham Street (East)	Wiltshire Street	Bedford Street
Centennial Avenue	Bedford, Suffolk, Ford, Devon Streets	McDonnell Road
Crown range Road	State Highway 6	Glencoe Road
Malaghans Road	Middlerigg Lane	Lake Hayes/ Arrowtown Road
Wiltshire Street	Roundabout	Buckingham Street
Arthurs Point		
Arthurs Point Road	Oxenbridge Place Road	Littles Road
Gorge Road	Industrial Place	Oxenbridge Place Road
Ben Lomond		
Glenorchy-Queenstown Road	Sunshine Bay Boat Ramp	Moke Lake Road
Cardrona		
Cardrona Valley Road	Bridge #11/erp 16/8.11	Riverbank Road
Closeburn		
Glenorchy-Queenstown Road	Moke Lake Road	Twelve Mile Delta
Dalefield		
Lower Shotover Road	Spence Road	Speargrass Flat & Hunter Road
Malaghans Road	Littles Road	Middlerigg Lane
Fernhill		
Fernhill Road	Queenstown Glenorchy Road	Watts Road
Glenorchy-Queenstown Road	Fernhill Road (North)	Sunshine Bay Boat Ramp
Frankton		
Glenda Drive	SH Roundabout	End of Road
Grant Road	State Highway 6	Road 8 as shown on the Frankton Flats B Zone Structure Plan in the Queenstown Lakes District Plan 2016
Hardware Lane	State Highway 6	Jock Boyd Place
Hardware Lane Roundabout	Hardware Lane	Hardware Lane
Hawthorne / Glenda Drive Roundabout	Start of Roundabout	End of Roundabout
Hawthorne Drive	Roundabout	Glenda Drive
Hawthorne Drive North section	State Highway Roundabout	Glenda Drive Roundabout
Hawthorne Drive Roundabout	Lucas Place	Lucas Place
Lucas Place	State Highway 6	Robertson Street Roundabout
Lucas Place Roundabout	Lucas Place	Lucas Place
Kelvin Heights		
Peninsula Road	State Highway 6	Willow Place

Arterial Roads		
Road Name	Start Name	End Name
Lake Hayes		
Arrowtown-Lake Hayes Road	State Highway 6	Butel Road
Howards Drive	State Highway 6 RS 983/7.24	Howards Drive North
Lower Place Road	State Highway 6	Spence Road
Mcdonnell Road	Centennial Ave	State Highway 6
Lake Hayes South		
Banbury Roundabout	Stalker Road	Stalker Road
Stalker Road	Roundabout New Layout	Jones Avenue
Woodstock Roundabout	Stalker Road	Stalker Road
Quail Rise		
Tucker beach Road	State Highway 6	Jims way
Queenstown		
Ballarat Street (West)	State Highway Traffic Lights	Camp Street
Beach Street	Shotover Street	Brunswick Street
Camp Street (East)	State Highway 6A/ Shotover Street	Roundabout
Camp Street (West)	State Highway 6A	Isle Street
Camp Street/Church Street Roundabout	Camp Street (East)	Camp Street (East)
Dublin Street	Frankton Road (State Highway 6A)	Hallenstein Street
Fernhill Road/Lake Esplanade Roundabout	Lake Esplanade	Lake Esplanade
Gorge Road	Shotover Street/Henry Street	Industrial Place
Industrial Place	Gorge Road	End Industrial Place
Lake Esplanade	Brunswick Street	Roundabout
Man Street	Camp Street	Thompson Street
Man Street/ Camp Street Roundabout	Camp Street (West)	Camp Street (West)
Memorial Street	Stanley Street	Camp Street
Robins Road	Gorge Road	Isle Street
Shotover Street	State Highway Traffic Lights	Gorge Road
Stanley Street	State Highway Traffic Lights	Memorial Street
Wanaka Rural		
Crown Range Road	Glencoe Road	End of Bridge #11
Glenorchy		
Glenorchy-Queenstown Road	Twelve Mile Delta	Oban Street 50/100km sign
Oban Street	Glenorchy-Queenstown 50/ 100km	Mull Street
Wanaka Urban		
Anderson Road	Roundabout	Aubrey Road
Brownston Street (East)	MacDougall Street	Roundabout
Cardrona Valley Road	Riverbank Road	Faulks Terrace
McDougall Street	Faulks Terrace	Brownston Street

Collector Roads		
Road Name	Start Name	End Name
Albert Town		
Alison Avenue	State Highway 6	Gunn Road
Aubrey Road	Outlet Road	State Highway 6
Gunn Road	Lagoon Avenue	Aubrey Road
Gunn Road/Aubrey Road	Aubrey Road	Aubrey Road
Roundabout		
Arrowtown		
Adamson Drive	Kent Street	Centennial Avenue
Bush Creek Road	Manse Road	End of Road
Caernarvon Street	Manse Road	Denbigh Street
Kent Street (Arrowtown)	Merioneth Street	Stafford, Denbeigh Streets
Manse Road	Malaghans Road	Caernarvon Street
McDonnell Road	Arrowtown Lake Hayes Road	80km sign
Ramshaw Lane	Buckingham Street	Wiltshire Street
Stafford Street	Berkshire Street	Denbigh Street
Wiltshire Street	Buckingham Street	Ramshaw Lane
Wiltshire Street	Caernarvon Street	Roundabout
Dalefield		
Coronet Peak Road	Malaghans Road	End of Road
Dalefield Road	Speargrass Flat/Littles Road	Malaghans Road
Domain Road (Lake Hayes)	Lower Shotover Road	Littles/Speargrass Flat Road
Hunter Road	Speargrass Flat Road	Malaghans Road
Littles Road	Arthurs Point Road	Domain & Dalefield Road
Speargrass Flat Road	Domain/Dalefield Roads	Slopehill Rd East (End of Seal)
Fernhill		
Aspen Grove Roundabout	Richards Park Lane	Richards Park Lane
Fernhill Road	Watts Road	Queenstown Glenorchy Road
Richards Park Lane	Fernhill Road	Aspen Grove
Sainsbury Road	Fernhill Road	Thorn Crescent
Aspen Grove	Thorn Crescent	Aspen Grove Roundabout
Frankton		
Boyes Crescent	McBride Street	Wilmot Avenue
Douglas Street	Robertson Street	End of Road
Frankton Shopping Centre Street	McBride Street	Gray Street
Grant Road	Road 8 as shown on the Frankton Flats B Zone Structure Plan in the Queenstown Lakes District Plan 2016	End of Road
Gray Street	State Highway 6	McBride Street
Humphrey Street	State Highway 6	Douglas Street
Lake Avenue	Yewlett Crescent	McBride Street
McBride Street	State Highway 6A	State Highway 6

Collector Roads		
Road Name	Start Name	End Name
Riverside Road East	Roundabout	Kawarau Place
Riverside Road West	Kawarau Place	Roundabout
Robertson Street (East)	Douglas Street	Riverside Road
Yewlett Crescent	State Highway 6A	Lake Avenue
Hawea		
Camp Hill Road	State Highway 6	Gladstone/Kane Road
Capell Avenue	State Highway 6	Lake View Terrace
Cemetery Road (Hawea)	Domain Road	Gladstone Road, Gray Road
Domain Road (Lake Hawea)	Capell Avenue	Gladstone Road
Gladstone Road	Camphill Road	Cemetery Road
Kane Road	State Highway 8A	Camphill Road
Lake View Terrace	Capell Avenue	Muir Road
Muir Road	Corner at 1412	Cemetery Road
Kelvin Heights		
Peninsula Road	Willow Place	Grove Road
Kingston		
Kent Street (Kingston)	State Highway 6	Somerset Street
Lake Hayes		
Hogans Gully Road	Arrowtown Lake Hayes Road	End of Seal
Howards Drive North	Howards Drive	Nerin Square
Howards Drive Roundabout	Howards Drive	Howards Drive
Howards Drive South	Nerin Square	Howard's Drive
McDonnell Road	80km sign	Centennial Ave
Nerin Square	Howards North/South	Howards North/South
Speargrass Flat Road	Slopehill Rd East (End of Seal)	Lake Hayes Arrowtown Road
Lake Hayes south		
Jones Avenue	Howards Drive	Stalker Road
Jones Avenue Roundabout	Stalker Road	Stalker Road
Luggate		
Church Road	State Highway 6	State Highway 8A
Quail Rise		
Ferry Hill Drive	Tucker Beach Road	Coleshill Lane
Queenstown		
Athol Street	State Highway 6A	End of Street
Ballarat Street (East)	State Highway Traffic Lights	Hallenstein Street
Boundary Street (Queenstown)	Start (Robins Road end)	Gorge Road
Brecon Street (upper)	Man Street	End Brecon Street
Brecon Street (lower)	State Highway 6A	End Brecon Street (lower)
Brunswick Street	Lake Esplanade	Thompson Street
Camp Street (East)	Roundabout	Earl Street - Seal Change
Church Street	Marine Parade	Camp Street
Coronation Drive	State Highway 6A/ Stanley Street	Sydney Street (LHS)

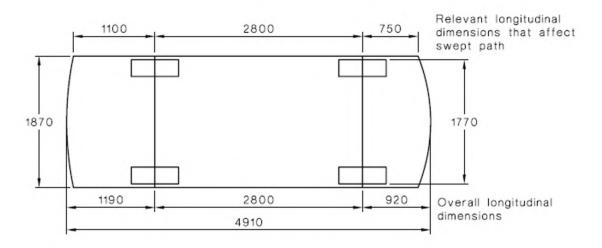
Collector Roads		
Road Name	Start Name	End Name
Dublin Street	Hallenstein Street	Edinburgh Drive
Duke Street	Roundabout	Brecon Street (lower)
Earl Street	Camp Street	Marine Parade
Edgar Street	Hallenstein Street	Kent Street
Edinburgh Drive	York Street/Dublin Street	Wakatipu Heights
Frankton Road	Stanley Street	Sydney Street
Fryer Street	Hamilton Road	High School-end Fryer Street
Goldfield Heights	State Highway 6A	St Georges Avenue
Hallenstein Street	Gorge Road	Dublin Street (End of Road)
Hamilton Road	Robins Road	Fryer Street
Hensman Road	State Highway 6A	Wakatipu Heights
Highview Terrace	Hensman Road	St Georges Avenue
Hylton Place	Gorge Road	End of Hylton Place
Industrial Lane	Industrial Place	End of cul de sac
Isle Street	Robins Road	Hay Street
Lake Street	Lake Esplanade	Man Street
Marine Parade (East)	Earl Street	Church Street
Marine Parade (West)	Rees Street	Church Street
Panorama Terrace	Suburb Street North	Hensman Road
Rees Street	Marine Parade	Shotover Street
St Georges Avenue	Goldfield Heights	Highview Terrace
Suburb Street (North)	Frankton Road (SH 6A)	Panorama Terrace
Suburb Street (South)	(State Highway 6A) Frankton Road	Veint Crescent
Templeton Way	Memorial Street	End of Bridge at carpark
Windsor Place	Edinburgh Drive	London Lane
York Street	Hallenstein Street	Edinburgh Drive
Glenorchy-Paradise Road	50km sign Mull Street	Priory Road
Glenorchy-Routeburn Road	Swamp Road	Routeburn Road
Mull Street	50km sign Glenorchy/ Paradise Road	Oban Street
Priory Road	Glenorchy-Paradise Road	Glenorchy Routeburn Road
Routeburn Road	Glenorchy-Routeburn Road	End of Kinloch Routeburn
Wanaka Urban		
Allenby Place reserve	Ballantyne Road	WRC junction
Ardmore Street	Roundabout	MacDougall Street
Aubrey Road	Beacon Point Road	Outlet Road
Ballantyne Road	Faulks Road	State Highway 84
Beacon Point Road	Lakeside Road	End of Seal Penrith Park Drive
Cliff Wilson Street	Reece Crescent	Plantation Road
Dungarvon Street	Ardmore Street	Brownston Street (West)
Dunmore Street	Dungarvon Street	Helwick Street
Frederick Street	Ballantyne Road	End of Seal

Collector Roads		
Road Name	Start Name	End Name
Golf Course Road	Ballantyne Road	Cardrona Valley Road
Gordon Road	Ballantyne Road	End of Gordon Place
Hedditch Street	Little Street	Hedditch Street connection
Hedditch Street connection	State Highway 84	Hedditch Street
Helwick Street	Ardmore Street	Brownston Street (West)
Kings Drive	Plantation Road	Aubrey Road
Lakeside Road	Ardmore Street	Beacon Point Road
Link Way	Anderson Road	Reece Crescent
MacPherson Street	State Highway 84	Ballantyne Road
McDougall Street	Brownston Street	Ardmore Street
Orchard Road	Cardrona Valley Road	Riverbank Road
Outlet Road	Anderson Road	End of Seal
Penrith park Drive	Beacon Point Road	Minaret Ridge
Plantation Road	Beacon Point Road	Anderson Road
Rata Street	Aubrey Road	Forest Heights
Reece Crescent	Anderson Road	Plantation Road (LHS)
Riverbank Road	Cardrona Valley Road	State Highway 6
Sargood Drive	Ardmore Street	Norman Terrace
Wanaka-Mount Aspiring Road, including Wanaka-Mount Aspiring/Sargood Drive Roundabout	MacDougall Street	End of the public road at Raspberry Flat, West Matukituki

Local Roads	
All other roads	

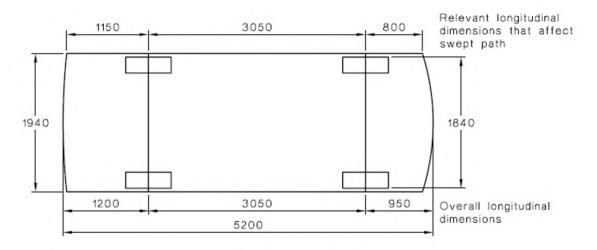
29.14 Schedule 29.2 - Interpretive Diagrams

29.14.1 Diagram 1 – B85 and B99 design vehicle dimensions



DIMENSIONS IN MILLIMETRES

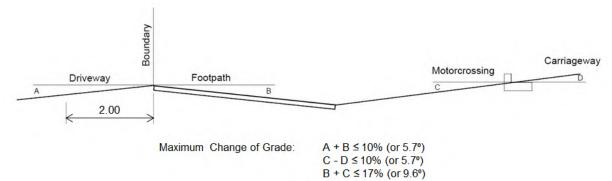
B85 (85TH PERCENTILE) CAR



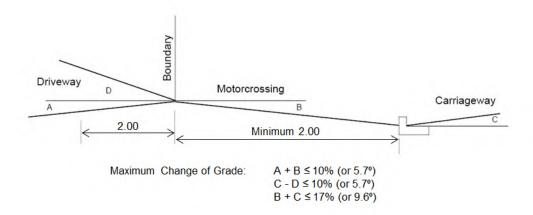
DIMENSIONS IN MILLIMETRES

B99 (99.8TH PERCENTILE) VEHICLE

29.14.2 Diagram 2 – Maximum Breakover Angles for Vehicle Crossings



Low Level Footpath

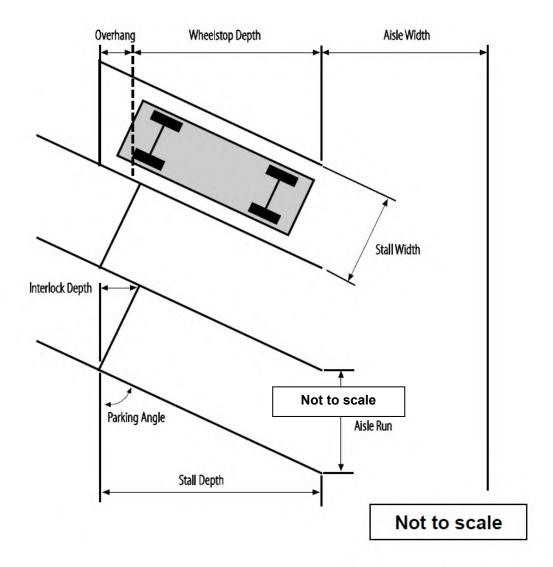


Standard Footpath

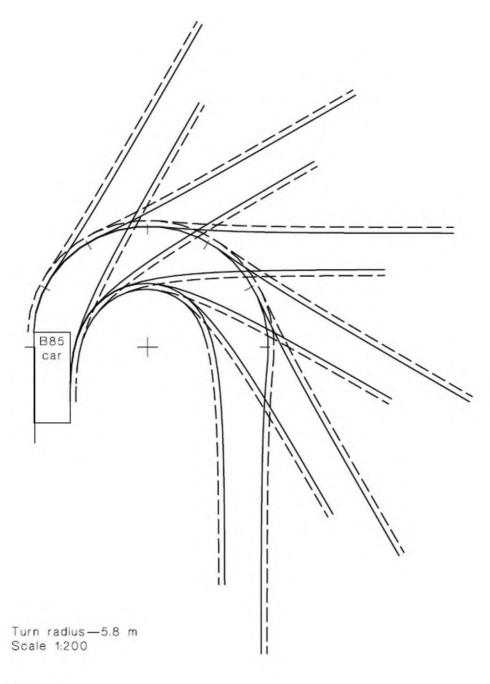
Note:

- 1. A, B, C and D refer to the gradients expressed either as a percentage or in degrees.
- 2. Low slung cars with ground effect features may not meet the criteria assumed in this design guide.
- 3. Buses are permitted lower clearance value of (A+B) or 6% of 3.4°.

29.14.3 Diagram 3 - Carpark Layouts

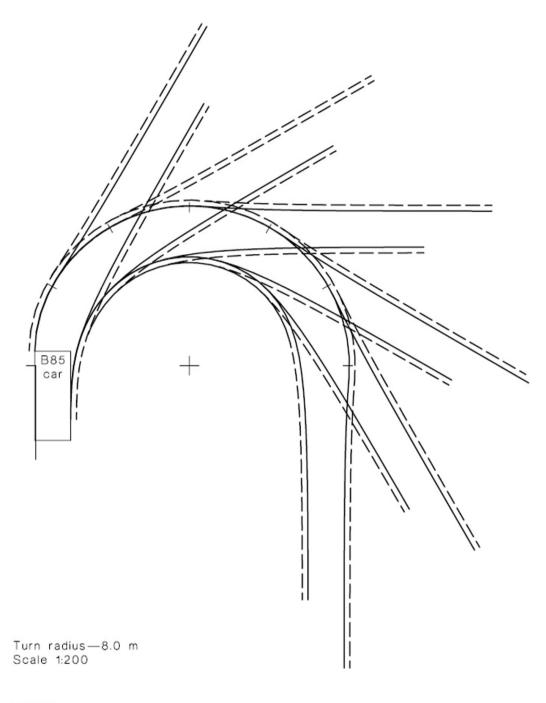


29.14.4 Diagram 4 – Vehicle Swept Path Design



Example of the B85 Design Template
5.8m Radius Turn

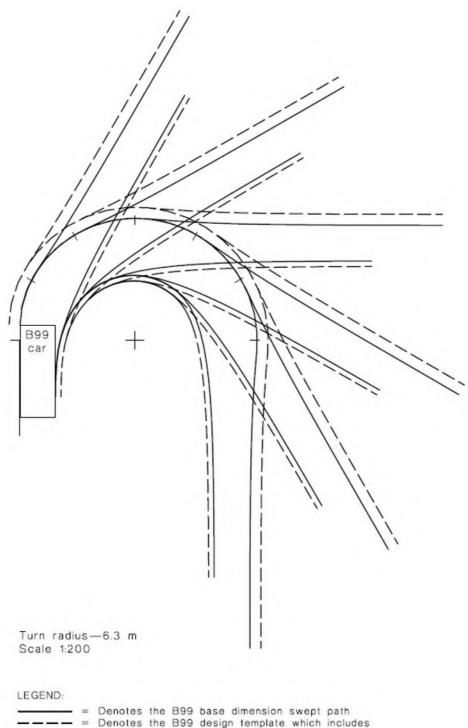
NOTE: This is the minimum radius turn for a B85 vehicle.



LEGEND:

— = Denotes the B85 base dimension swept path
— = Denotes the B85 design template which includes
2 x 300 mm manoeuvring clearances only

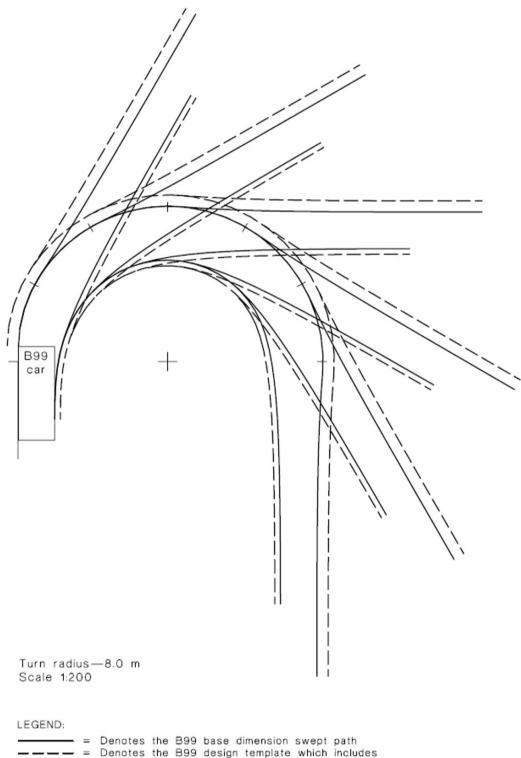
Example of the B85 Design Template 8.0m Radius Turn



Denotes the B99 base dimension swept path Denotes the B99 design template which includes manoeuvring and circulation clearances, 300 mm on the inside and 600 mm on the outside

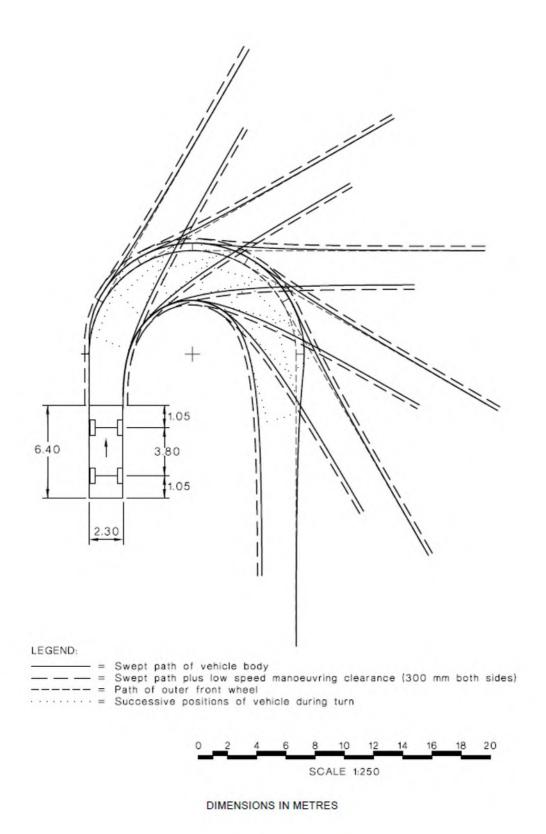
NOTE: This is the minimum radius turn for a B99 vehicle.

Example of the B99 Design Template 6.3m Radius Turn



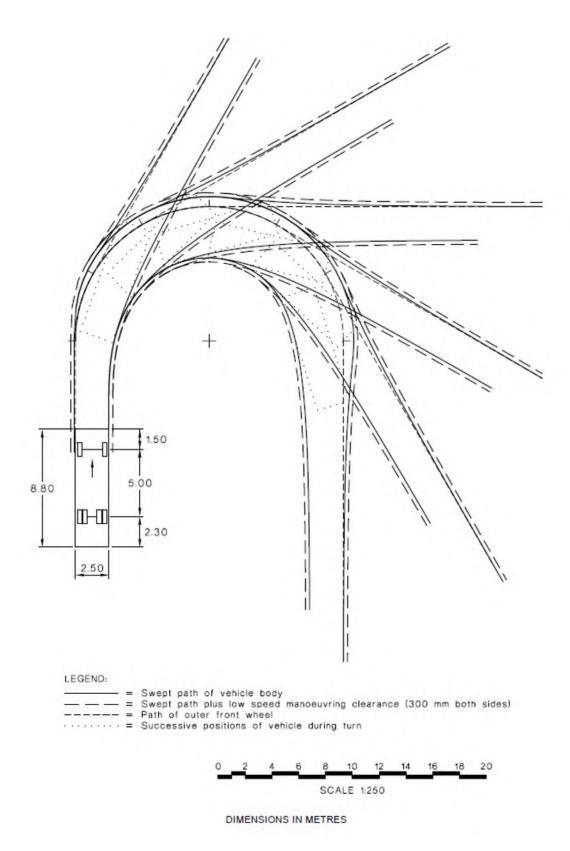
Denotes the B99 base dimension swept path Denotes the B99 design template which includes manoeuvring and circulation clearances, 300 mm on the inside and 600 mm on the outside

Example of the B99 Design Template 8.0m Radius Turn



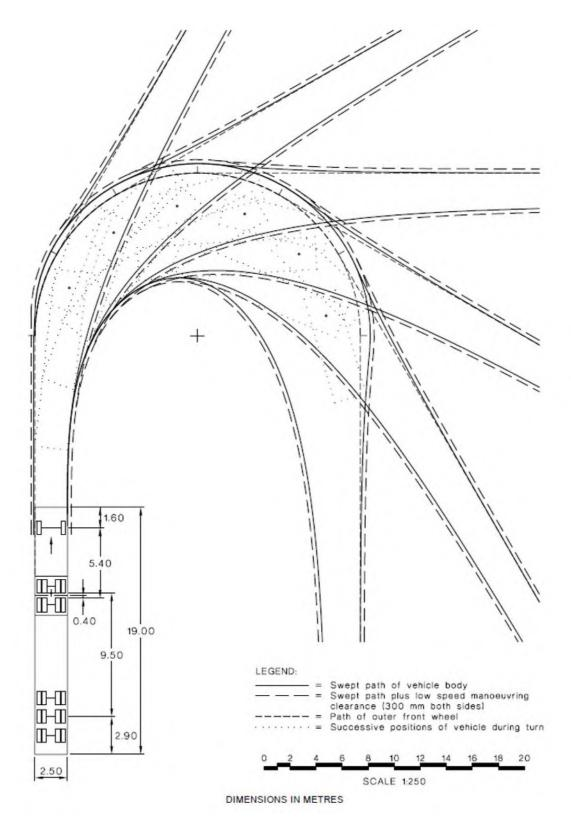
Turning Path Template - Small Rigid Vehicle

Minimum Radius Turn (7.1m)



Turning Path Template - Medium Rigid Vehicle

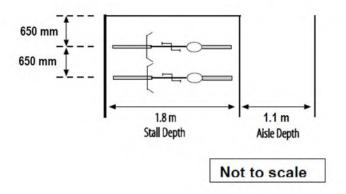
Minimum Radius Turn (10m)



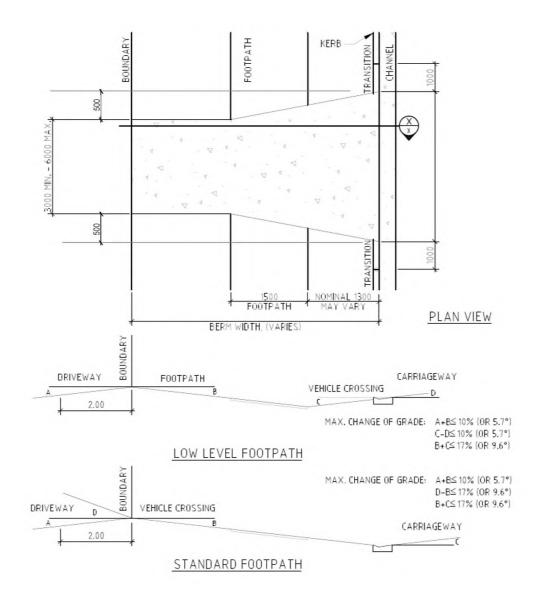
Turning Path Template - Articulated Vehicle

Minimum Radius Turn (12.5m)

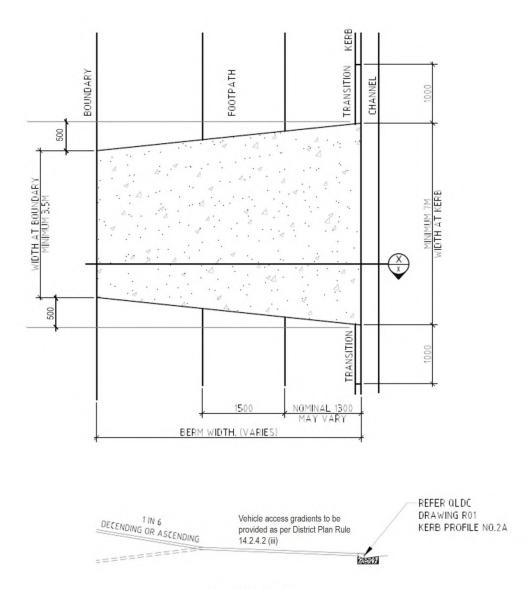
29.14.5 Diagram 5 - Bicycle Parking Layout



29.14.6 Diagram 6 - Residential Vehicle Crossing

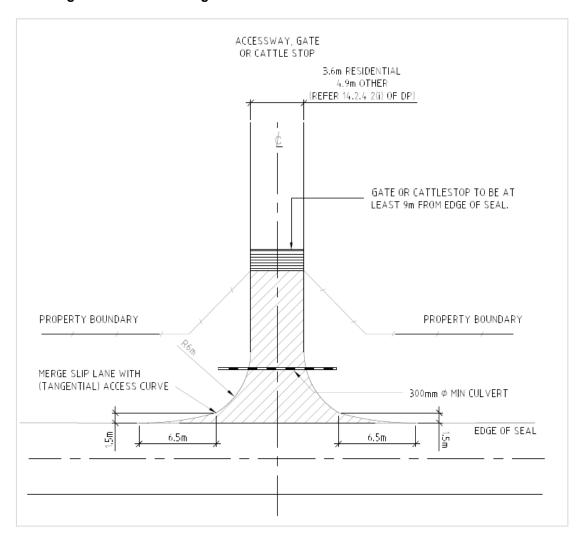


29.14.7 Diagram 7 - Commercial Vehicle Crossing

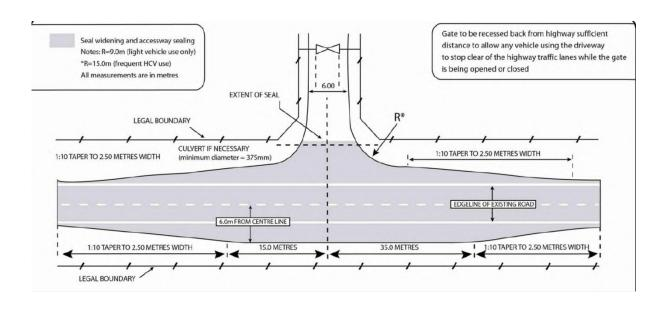


SECTION X-X

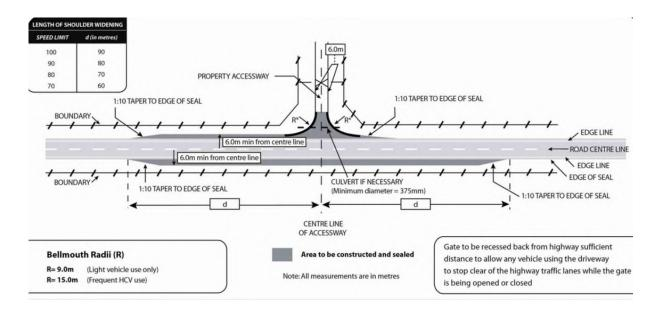
29.14.8 Diagram 8 - Access Design



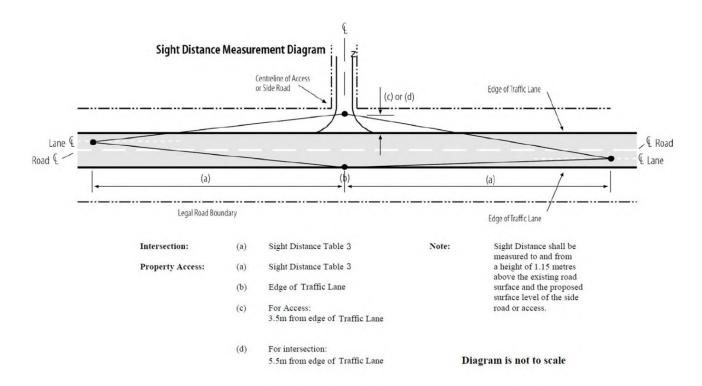
29.14.9 Diagram 9 - Access Design



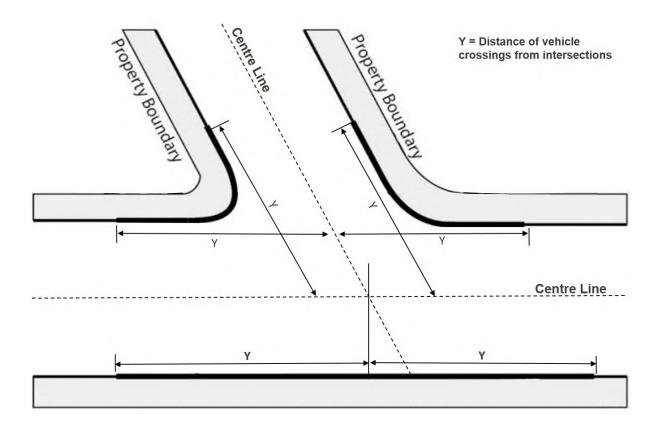
29.14.10 Diagram 10 - Access Design



29.14.11 Diagram 11 – Sight Distance Measurement Diagram



29.14.12 Diagram 12 – Sight Distance Measurement Diagram



Variation to Stage 1 PDP Chapter 2 Definitions:

<u>Underlined</u> text for additions and strike through text for deletions.

Park and Ride	Means an area to leave vehicles and transfer to public transport or car pool to complete the rest of a journey into an urban area.
	Means a parking area which is located and purposely designed to support the frequent public transport network and to provide specifically for users of a public transport network who:
	• travel by private vehicle to the park and ride parking area, then
	• leave their vehicle at the facility and transfer to the frequent public transport network to continue their journey.
	Park and Ride facilities-includes car parking areas, public transport interchange and associated security measures, <u>bicycle parking</u> , fencing, lighting, ticketing systems, shelter and ticketing structures, landscape planting and earthworks.

New Stage 2 PDP Chapter 2 Definitions

Accessory car park (area)	Means parking that serves a supportive function to the primary activity and is located on the same site as the primary activity.			
Active transport network	The network of commuter and recreational trails, pathways, and footpaths that provide for transport modes that rely on human power, including electric bicycles, primarily walking and cycling, and includes those that are located within and outside of the road network.			
<u>Balcony</u>	Means a floor at other than ground level having at least one side completely open except for a balustrade of a maximum height of 1.2m above balcony floor level. The balcony may be roofed and shall have direct access to the residential unit it serves.			
Elderly care home	Means a facility providing rest home care within the meaning of the Health and Disability Services (Safety) Act (2001), or a home for the residential care of older persons and/or any land or buildings used for the care of older persons within a retirement village.			
Large Format Retail	Means any single retail tenancy which occupies 500m² or more of GFA. Refer definition of GFA.			
Mobility parking space	Means a parking space designed and reserved for the exclusive use of people whose mobility is restricted and who have a mobility permit issued. It also means 'accessible park/parking' and 'disabled/disability park/parking' as referred to in various external standards and guidance documents.			
Motor vehicle repair and servicing	Means land and/or buildings used for the servicing, repair (including panel beating and spray painting repair) of motor vehicles, agricultural machinery or boats and ancillary activities (including the sale and/or fitting of accessories).			
Non-accessory parking	Parking that is provided as a principal activity on the site and is not accessory to any of the approved activities on the site. The parking may be: underside a variable to members of the public for a charge or fee reserved or leased. Excludes: Park and Ride Includes: short term, long term, and off-site parking			

Off_site parking	Parking on a site that is dedicated to the use of an activity taking place on another site and provides parking which would have otherwise been required or permitted on the same site as the activity.
Professional Staff (For the purposes of Chapter 29 only)	Means staff excluding administrative staff in relation to Health Care Services.
Public amenities	Means, the following facilities established for the convenience and amenity of the public: I landscaping and planting public toilets street furniture, including seating, and picnic tables bicycle stands fountains drinking fountains rubbish bins barbeques lighting shelters post boxes telephone booths showers and changing rooms playgrounds public artwork
Public transport facility	A facility for passenger movements on/off and between public transport services, including: Passenger waiting areas Shelters Public ferry terminals Ticketing and other passenger facilities Bus interchanges
Staff (For the purposes of Chapter 29 only)	Means full time staff or full time staff equivalent. Provision for a full time staff equivalent is based on recognition of the fact that some businesses are operated in shifts.

Transport infrastructure	Means:
minustructure	 <u>footpaths, footways and footbridges, bridges for roads, tunnels, retaining</u> <u>walls for roads;</u>
	site access including vehicle crossings;
	the road carriageway including widening;
	bicycle paths and parking facilities, including electric bicycle and electric vehicle charging stations;
	road lighting and support structures;
	 engineering measures (road markings, rumble strips, removal of roadside hazards, barriers, widened road margins, improving skid resistance, improving road geometry on bends and at intersections, fine tuning of signalised intersections, improving visibility at non-signalised intersections, fencing, speed humps, traffic separators);
	 public transport facilities and systems and supporting ancillary equipment and structures including seats, shelters, real time information systems and ticketing facilities, bicycle storage, and cabinets;
	traffic control devices (including traffic islands, pedestrian crossings and roundabouts and intersection controls), traffic and cycle monitoring devices, traffic signals and support structures, cabinets and ancillary equipment associated with traffic signals;
	devices and structures to implement regulatory controls (no stopping, no overtaking, parking control, bus lane controls, vehicle restrictions) including parking meters and pay and display kiosks, and speed cameras and red light/traffic cameras; and
	parking; and
	any other structures required for transport activities on land in relation to the establishment of roads, cycleways, walkways, rail, or any other means,
Transport Network	Means the public roading network, all transport infrastructure, park and ride, public transport facilities, and the on-road and off-road public transport network and active transport network.
Unformed road (For the purposes of Chapter 29 only)	Means land that is vested or dedicated as road that has never been formed in full or in part.
Vehicle control point (For the purposes of Chapter 29 only)	Means a point on a vehicle access route controlled by a barrier (or similar means) at which a vehicle is required to stop, or a point where conflict with vehicles already on the site may arise. For example, a point where vehicles on the access route may need to wait for a vehicle reversing from a parking space on the site or queueing for a service station filling point).
Public water ferry service	Means a ferry service for the carriage of passengers for hire or reward, which is available to the public generally and is operated to a fixed regular schedule, including during normal commuting hours, runs between various stops and provides the ability for passengers to embark and disembark from the vessel at those various stops, but does not include any such service that:
	is contracted or funded by the Ministry of Education for the sole or primary purpose of transporting school children to and from school; or
	is operated for the sole or primary purpose of transporting passengers to or from a predetermined event.
	The definition is limited to that part of the ferry service that occurs on the surface of the water and excludes any associated activity that occurs on land or on a structure attached to land, including the lake bed.

2.2 Acronyms Used in the District Plan

<u>Listed below are acronyms used within the plan. They do not include the acronyms of names of activity areas identified within structure plans adopted under the PDP.</u>

- <u>CPTED = Crime Prevention Through Environmental Design</u>
- Ecm = Equivalent car movements
- GFA = Gross Floor Area
- NZTA = New Zealand Transport Agency
- PFA = Public Floor Area
- Vpd = Vehicles per day

Variation to Stage 1 PDP Chapter 37 Designations:

<u>Underlined</u> text for additions and strike through text for deletions.

37.2 Schedule of Designations

All Queenstown Lakes District Council Roads are deemed to be designated for the purpose of road.

A.1 Stopped Roads

Council shall stop all roads in accordance with either the Local government Act 1974 or the Public Works Act 1981.

Where the boundary of a legal road is re-aligned, or a legal road is stopped, the Council shall apply to the land no longer designated road a zone(s), in accordance with one or more of the following provisions: (i) Zoning shall be that which best accommodates any existing land use activities on the site of the stopped road, and which cause no more than minor effect to the environment; and/or (ii) Zoning shall reflect any topographical or natural features that constitute logical reason for zoning; and/or (iii) Stopped roads shall be zoned in accordance with the adjoining zone of least intensive development potential (refer to Table A.1).

Table A.1 – Least Intensive District Zoning to most Intensive District Zoning (i) Rural (ii) gibbston Character (iii) Rural Lifestyle/Bendemeer (iv) Rural Residential (v) Resort/Rural Visitor (vi) Arrowtown Residential Historic Management (vii) Township (viii) Low Density Residential/Penrith park (ix) High Density Residential/Medium Density (x) Corner Shopping Centre (xi) Industrial (xii) Business (xiii) Remarkables park (xiv) Town Centre (xv) Airport Mixed Use.

Variation to Stage 1 PDP Chapter 21 Rural Zone:

<u>Underlined</u> text for additions and strike through text for deletions.

<u>21.15.5</u>	Public water ferry services	<u>RD</u>
	Discretion is restricted to:	
	 <u>Effects on the transport network.</u> 	
	 <u>Effects on navigational safety.</u> 	
	 Location, scale, and intensity of the activity. 	
	 <u>Effects on landscape and amenity values.</u> 	
	 <u>Congestion</u> and <u>safety</u>, <u>including</u> <u>effects</u> on <u>other</u> <u>commercial operators and recreational users</u>. 	
	Waste disposal.	
	<u>Cumulative effects.</u>	

Variation to Stage 1 PDP Chapter 12 Queenstown Town Centre:

<u>Underlined</u> text for additions and strike through text for deletions.

12.4.7	12.4.7.4 Public water ferry services (surface of water activity only) within the	<u>RD</u>						
	Queenstown Town Centre Waterfront Sub-Zone as shown on the Planning Maps.							
	In respect of 12.4.7.4, discretion is restricted to:							
	a. Effects on the transport network.							
	b. Effects on navigational safety.							
	c. Location, scale and, intensity of the activity.							
	d. Effects on landscape and amenity values.							
	e. Congestion and safety, including effects on other commercial operators and recreational users.							
	f. Waste disposal.							
	g. <u>Cumulative effects.</u>							

Variation to Stage 1 PDP Chapter 9 High Density Residential:

<u>Underlined</u> text for additions and strike through text for deletions.

9.2.6.5 A reduction in parking requirements may be considered in Queenstown and Wanaka where a site is located within 400 800 m of a bus stop or the edge of a town centre zone.

Variation to Stage 1 PDP Planning Maps:

Roads shown on the Stage 2 planning maps are based on a data set that corrects and updates the spatial extent of roads notified in Stage 1. The spatial extent of Stage 1 zones have in some instances been varied as a consequence of new roads having been created or existing roads having been stopped since the Proposed District Plan planning maps were notified in Stage 1 of the review.

GISID	MAP NUMBER	OLD LEGAL DESCRIPTION	STAGE 1 PDP	NEW LEGAL DESCRIPTION	Operative DP Zone	STAGE 2 PDP	ROAD NAME	AREA SqM
1997	13		ROAD	Sec 1, SO 495820, 1234m ²	Industrial A			924.7
1998	13		ROAD	Sec 1, SO 495820, 1234m ²	Industrial A			44.7
1999	13		ROAD	Sec 2, SO 495820, 62m ²	Industrial A			23.3
2000	13	Lot 12, DP 322851, 2616m ²	ROAD	Sec 2, SO 495820, 62m ²	Industrial A			13.7
2001	13		ROAD	Sec 2, SO 495820, 62m ²	Industrial A			24.9
13	10		Rural			ROAD	Crown Range Rd	348.1
15	10	Section 4, SO 342162, 956.2400Ha	Rural			ROAD	Crown Range Rd	115.7
31	10	Crown Land Block VII Cardrona Survey District, , 1.3470~Ha	Rural	Sec 13, SO 467007, 1772m ²		ROAD	Cardrona Valley Rd	1776.7
32	10	Crown Land Block III Crown Survey District, , 1.4521~Ha	WATER	Sec 78, SO 357952, 22m ²		ROAD	Crown Range Rd	21.3
34	10	Crown Land Block III Crown Survey District, , 1.5390~Ha	Rural	Sec 58, SO 357952, 5766m ²		ROAD	Crown Range Rd	5586.9
42	10	Section 41, SO 342162, 1.4150Ha	Rural	Sec 44, SO 357952, 44m ²		ROAD	Crown Range Rd	44.7
43	10	Section 1 Blk III, Crown SD, 132.7369Ha	Rural	Sec 74, SO 357952, 243m ²		ROAD	Crown Range Rd	244.5
44	10	Section 27 Blk VII, Cardrona SD, 21.2460Ha	Rural	Sec 1, SO 467007, 335m ²		ROAD	Cardrona Valley Rd	336.9

GISID	MAP NUMBER	OLD LEGAL DESCRIPTION	STAGE 1 PDP	NEW LEGAL DESCRIPTION	Operative DP Zone	STAGE 2 PDP	ROAD NAME	AREA SqM
48	10	Section 45, SO 342162, 2360m ²	Rural	Sec 36, SO 357952, 186m ²		ROAD	Crown Range Rd	176.8
57	10	Crown Land Block III Crown Survey District, , 1.0208~Ha	Rural	Sec 84, SO 357952, 366m ²		ROAD	Crown Range Rd	368.4
63	10	Section 47, SO 342162, 1170m ²	Rural	Sec 29, SO 357952, 73m ²		ROAD	Crown Range Rd	72.7
65	10	Section 41, SO 342162, 1.4150Ha	Rural	Sec 48, SO 357952, 73m ²		ROAD	Crown Range Rd	73.4
67	10	Pt, RUN 25, 5626.5295~Ha	Rural	Sec 49, SO 357952, 298m ²		ROAD	Crown Range Rd	298.9
79	10	Section 4, SO 342162, 956.2400Ha	Rural	Sec 31, SO 357952, 1812m ²		ROAD	Crown Range Rd	1815.9
90	10	Section 41, SO 342162, 1.4150Ha	Rural	Sec 45, SO 357952, 164m ²		ROAD	Crown Range Rd	164.4
91	10	Crown Land Block III Crown Survey District, , 4852~m²	Rural	Sec 63, SO 357952, 288m ²		ROAD	Crown Range Rd	126.2
92	10		Rural	Sec 63, SO 357952, 288m ²		ROAD	Crown Range Rd	51.0
98	10	Pt, RUN 340B, 5751.2176~Ha	Rural	Sec 18, SO 467007, 373m ²		ROAD	Cardrona Valley Rd	373.7
101	10	Section 4, SO 342162, 956.2400Ha	Rural	Sec 38, SO 357952, 266m ²		ROAD	Crown Range Rd	258.3
117	10	Pt, RUN 25, Total 7266.1307Ha	Rural			ROAD	Crown Range Rd	1584.9
118	10	Pt, RUN 25, 5626.5295~Ha	Rural			ROAD	Crown Range Rd	823.9

GISID	MAP NUMBER	OLD LEGAL DESCRIPTION	STAGE 1 PDP	NEW LEGAL DESCRIPTION	Operative DP Zone	STAGE 2 PDP	ROAD NAME	AREA SqM
121	10		Rural			ROAD	Crown Range Rd	22.4
149	10		WATER	Sec 43, SO 357952, 198m ²		ROAD	Crown Range Rd	189.8
152	10	Section 2 Blk III, Crown SD, 152.3641Ha	Rural	Sec 57, SO 357952, 413m ²		ROAD	Crown Range Rd	411.4
154	10	Pt, RUN 25, 5626.5295~Ha	Rural	Sec 28, SO 357952, 59m ²		ROAD	Crown Range Rd	92.5
168	10	Pt, RUN 25, 5626.5295~Ha	Rural	Sec 26, SO 357952, 143m ²		ROAD	Crown Range Rd	145.0
170	10	Section 4, SO 342162, 956.2400Ha	Rural	Sec 52, SO 357952, 2231m ²		ROAD	Crown Range Rd	2235.3
176	10		WATER	Sec 42, SO 357952, 333m ²		ROAD	Crown Range Rd	227.3
177	10	Section 2 Blk III, Crown SD, 152.3641Ha	Rural	Sec 68, SO 357952, 811m ²		ROAD	Crown Range Rd	700.2
178	10	Crown Land Block III Crown Survey District, , 1.5390~Ha	Rural	Sec 68, SO 357952, 811m ²		ROAD	Crown Range Rd	12.3
181	10	Crown Land Block VII Cardrona Survey District, , 6.4114~Ha	Rural	Sec 7, SO 467007, 1009m ²		ROAD	Cardrona Valley Rd	1001.7
187	10	Section 48, SO 342162, 1300m ²	Rural	Sec 25, SO 357952, 90m ²		ROAD	Crown Range Rd	90.3
188	10	Pt, RUN 25, 5626.5295~Ha	Rural	Sec 24, SO 357952, 1869m ²		ROAD	Crown Range Rd	1542.7
189	10		Rural	Sec 24, SO 357952, 1869m ²		ROAD	Crown Range Rd	255.2

GISID	MAP NUMBER	OLD LEGAL DESCRIPTION	STAGE 1 PDP	NEW LEGAL DESCRIPTION	Operative DP Zone	STAGE 2 PDP	ROAD NAME	AREA SqM
191	10	Section 4, SO 342162, 956.2400Ha	Rural	Sec 39, SO 357952, 301m ²		ROAD	Crown Range Rd	302.0
200	10	Section 46, SO 342162, 2520m ²	Rural	Sec 32, SO 357952, 159m ²		ROAD	Crown Range Rd	159.6
201	10	Crown Land Block III Crown Survey District, , 1.0208~Ha	Rural	Sec 80, SO 357952, 257m ²		ROAD	Crown Range Rd	241.4
219	10	Pt, RUN 25, Total 7266.1307Ha	Rural	Sec 50, SO 357952, 107m ²		ROAD	Crown Range Rd	105.8
230	10	Section 4, SO 342162, 956.2400Ha	Rural	Sec 30, SO 357952, 83m ²		ROAD	Crown Range Rd	82.8
237	10		WATER	Sec 66, SO 357952, 5m ²		ROAD	Crown Range Rd	30.7
238	10	Section 27 Blk VII, Cardrona SD, 21.2460Ha	Rural	Sec 6, SO 467007, 2180m ²		ROAD	Cardrona Valley Rd	2183.1
240	10	Pt, RUN 25, Total 7266.1307Ha	Rural	Sec 54, SO 357952, 156m ²		ROAD	Crown Range Rd	156.0
244	10	Section 27 Blk VII, Cardrona SD, 21.2460Ha	Rural	Sec 3, SO 467007, 134m ²		ROAD	Cardrona Valley Rd	134.4
248	10	Pt, RUN 25, Total 7266.1307Ha	Rural	Sec 53, SO 357952, 245m ²		ROAD	Crown Range Rd	246.1
258	10	Pt, RUN 25, 5626.5295~Ha	Rural	Sec 41, SO 357952, 3159m ²		ROAD	Crown Range Rd	3276.8
261	10	Section 2, SO 24173, 71.0000Ha	Rural			ROAD	Cardrona Valley Rd	27.8
268	10	Pt, RUN 25, 5626.5295~Ha	WATER	Sec 23, SO 357952, 1577m ²		ROAD	Crown Range Rd	12.3

GISID	MAP NUMBER	OLD LEGAL DESCRIPTION	STAGE 1 PDP	NEW LEGAL DESCRIPTION	Operative DP Zone	STAGE 2 PDP	ROAD NAME	AREA SqM
269	10		WATER	Sec 23, SO 357952, 1577m ²		ROAD	Crown Range Rd	1648.0
270	10	Section 41, SO 342162, 1.4150Ha	Rural	Sec 46, SO 357952, 231m ²		ROAD	Crown Range Rd	231.6
271	10	Section 45, SO 342162, 2360m ²	Rural	Sec 33, SO 357952, 330m ²		ROAD	Crown Range Rd	301.2
277	10	Section 1 Blk III, Crown SD, 132.7369Ha	Rural	Sec 75, SO 357952, 146m ²		ROAD	Crown Range Rd	146.3
280	10	Pt, RUN 25, 5626.5295~Ha	Rural	Sec 19, SO 357952, 15m ²		ROAD	Crown Range Rd	14.9
289	10	Section 27 Blk VII, Cardrona SD, 21.2460Ha	Rural	Sec 5, SO 467007, 1108m ²		ROAD	Cardrona Valley Rd	1109.9
306	10	Pt, RUN 25, 5626.5295~Ha	Rural	Sec 22, SO 357952, 67m ²		ROAD	Crown Range Rd	30.5
310	10	Crown Land Blk I, Knuckle Peak SD, 8604~m ²	Rural	Sec 72, SO 357952, 320m ²		ROAD	Crown Range Rd	351.6
312	10	Section 28 Blk VII, Cardrona SD, 8600m ²	Rural	Sec 8, SO 467007, 29m ²		ROAD	Cardrona Valley Rd	28.9
326	10	Section 4, SO 342162, 956.2400Ha	Rural	Sec 35, SO 357952, 27m ²		ROAD	Crown Range Rd	38.4
1743	10	Section 11, SO 459834, 357.3183Ha	Rural			ROAD	Crown Range Rd	17.7
1915	11	Lot 2, DP 474192, 299.2370Ha	Rural			ROAD	Luggate- Cromwell Rd	11585.4
3646	11	Lot 2, DP 474192, 299.2370Ha	Rural	Lot 100, DP 504734, 2.5094Ha		ROAD	Luggate- Cromwell Rd	17207.1

GISID	MAP NUMBER	OLD LEGAL DESCRIPTION	STAGE 1 PDP	NEW LEGAL DESCRIPTION	Operative DP Zone	STAGE 2 PDP	ROAD NAME	AREA SqM
4478	11	Lot 2, DP 474192, 299.2370Ha	Rural			ROAD	Luggate- Cromwell Rd	3316.7
27	12	Section 2 Blk XII, Mid Wakatipu SD, 5.8949Ha	Rural	Sec 2, SO 471631, 126m ²		ROAD	Glenorchy- Queenstown Rd	126.7
51	12	Pt Reserve A Blk XIII, Mid Wakatipu SD, 15.3063~Ha	Rural	Sec 7, SO 471631, 199m ²		ROAD	Glenorchy- Queenstown Rd	199.5
83	12	Section 37 Blk XIII, Mid Wakatipu SD, 4.9150Ha	Rural	Sec 5, SO 471631, 522m ²		ROAD	Glenorchy- Queenstown Rd	524.1
85	12	Pt Reserve A Blk XII, Mid Wakatipu SD, 90.9909~Ha	Rural	Sec 1, SO 471631, 865m ²		ROAD	Glenorchy- Queenstown Rd	867.5
129	12	Section 36 Blk XIII, Mid Wakatipu SD, 98.2000Ha	Rural			ROAD	Glenorchy- Queenstown Rd	43.9
130	12	, RUN 346A, 6.0039~Ha	Rural			ROAD	Glenorchy- Queenstown Rd	150.4
138	12	, RUN 346A, 2679.9486~Ha	Rural			ROAD	Glenorchy- Queenstown Rd	799.8
150	12	Section 36 Blk XIII, Mid Wakatipu SD, 98.2000Ha	Rural	Sec 6, SO 471631, 224m ²		ROAD	Glenorchy- Queenstown Rd	224.9
249	12	Pt, RUN 706, 4332.9595~Ha	Rural	Sec 3, SO 471631, 2679m ²		ROAD	Glenorchy- Queenstown Rd	2686.3
3	13	Pt Section 1, SO 342162, 222.4497Ha	Rural	Sec 4, SO 357952, 260m ²		ROAD	Crown Range Rd	261.0
11	13	Section 8, SO 342162, 365.9500Ha	Rural			ROAD	Crown Range Rd	162.1
86	13	Section 2, SO 342162, 199.8700Ha	Rural	Sec 7, SO 357952, 122m ²		ROAD	Crown Range Rd	122.8

GISID	MAP NUMBER	OLD LEGAL DESCRIPTION	STAGE 1 PDP	NEW LEGAL DESCRIPTION	Operative DP Zone	STAGE 2 PDP	ROAD NAME	AREA SqM
235	13	Section 2, SO 342162, 199.8700Ha	Rural	Sec 3, SO 357952, 122m ²		ROAD	Crown Range Rd	122.2
239	13	Pt, RUN 25, 5626.5295~Ha	Rural	Sec 1, SO 476808, 2564m ²		ROAD	Crown Range Rd	2558.8
281	13	Section 4, SO 342162, 956.2400Ha	Rural	Sec 17, SO 357952, 492m ²		ROAD	Crown Range Rd	493.9
325	13	Section 2, SO 342162, 199.8700Ha	Rural	Sec 10, SO 357952, 528m ²		ROAD	Crown Range Rd	526.6
2453	13	Section 5, SO 461463, 7655m ²	Frankton Flats	Lot 100, DP 494556, 1504m ²		ROAD	Hawthorne Dr	1505.7
2456	13	Section 6, SO 461463, 17.4653Ha	Frankton Flats	Lot 101, DP 494556, 4065m ²		ROAD	Hawthorne Dr	4067.9
2602	13	Lot 3, DP 22742, 1.2000Ha	Frankton Flats	Lot 102, DP 495348, 778m ²		ROAD	Hawthorne Dr	779.2
3152	13	Section 26 Blk II, Shotover SD, 2.0234Ha	Medium Density Res	Sec 4, SO 502556, 216m ²		ROAD	Frankton-Ladies Mile Hwy	37.1
3154	13	Section 25 Blk II, Shotover SD, 2.0234Ha	Medium Density Res	Sec 4, SO 502556, 216m ²		ROAD	Frankton-Ladies Mile Hwy	11.0
3159	13	Section 130 Blk I, Shotover SD, 2.0234Ha	Medium Density Res	Sec 1, SO 502556, 4518m ²		ROAD	Frankton-Ladies Mile Hwy	238.0
3160	13	Section 132 Blk I, Shotover SD, 2.0234Ha	Rural	Sec 1, SO 502556, 4518m ²		ROAD	Frankton-Ladies Mile Hwy	2113.2
3161	13	Section 131 Blk I, Shotover SD, 2.0234Ha	Rural	Sec 1, SO 502556, 4518m ²		ROAD	Frankton-Ladies Mile Hwy	371.0
3162	13	Section 133 Blk I, Shotover SD, 2.0234Ha	Medium Density Res	Sec 1, SO 502556, 4518m ²		ROAD	Frankton-Ladies Mile Hwy	970.2

GISID	MAP NUMBER	OLD LEGAL DESCRIPTION	STAGE 1 PDP	NEW LEGAL DESCRIPTION	Operative DP Zone	STAGE 2 PDP	ROAD NAME	AREA SqM
3574	13	Section 1, SO 461463, 279m ²	Frankton Flats	Lot 101, DP 505552, 1339m ²		ROAD	Frankton-Ladies Mile Hwy	279.4
3576	13	Section 5, SO 461463, 7655m ²	Frankton Flats	Lot 101, DP 505552, 1339m ²		ROAD	Frankton-Ladies Mile Hwy	1062.8
3191	16	Lot 2, DP 25911, 6.3680Ha	Rural Lifestyle	Sec 1, SO 502159, 109m ²		ROAD	Haast Pass- Makarora Rd	110.0
3708	17	Lot 998, DP 372972, 1.5151Ha	Township	Lot 99, DP 502374, 2492m ²		ROAD	Edna Lane	2494.9
3710	17	Lot 997, DP 372972, 1.8109Ha	Township	Lot 98, DP 502374, 2947m ²		ROAD	Francis Lane	2951.8
702	18	Lot 100, DP 453936, 2.4664Ha	Low Density Res	Lot 997, DP 482460, 2691m ²		ROAD	Nancy Lane	2694.4
932	18	Section 12 Blk VIII, Lower Hawea SD, Total 2.2662Ha	Rural	Sec 2, SO 489559, 2149m ²		ROAD	Church Rd	2130.5
938	18	Pt Section 34 Blk VIII, Lower Hawea SD, 1.7955Ha	Rural	Sec 5, SO 489559, 330m ²		ROAD	Church Rd	315.8
1134	18	Lot 919, DP 479637, 17.9589Ha	Low Density Res	Lot 816, DP 486039, 4637m ²		ROAD	Bull Ridge	4646.4
1159	18	Pt Section 49 Blk VII, Lower Hawea SD, Total 1.7402~Ha	Rural	Marked C, SO 21757, 1310m ²		ROAD	Luggate-Tarras Rd	1310.3
1282	18	Lot 49, DP 346120, 1.9911Ha	Low Density Res	Lot 98, DP 484206, 2102m ²		ROAD	Eden Close	2104.9
1470	18	Lot 500, DP 481348, 3.9087Ha	Low Density Res	Lot 300, DP 491833, 5111m ²		ROAD	Kahu Close	5115.3
1473	18	Lot 500, DP 481348, 3.9087Ha	Low Density Res	Lot 301, DP 491833, 1589m ²		ROAD	Matipo St	1590.7
1617	18	Lot 919, DP 479637, 17.9589Ha	Low Density Res	Lot 815, DP 491676, 5392m ²		ROAD	Avalanche Place	5400.9

GISID	MAP NUMBER	OLD LEGAL DESCRIPTION	STAGE 1 PDP	NEW LEGAL DESCRIPTION	Operative DP Zone	STAGE 2 PDP	ROAD NAME	AREA SqM
1683	18	Lot 38, DP 443395, 4091m ²	Low Density Res	Lot 100, DP 489206, 798m ²		ROAD	Pukeko Place	795.9
2505	18	Pt Section 49 Blk VII, Lower Hawea SD, Total 1.7402~Ha	Rural	Sec 1, SO 496286, 788m ²		ROAD	Luggate-Tarras Rd	789.0
3412	18	Lot 5, DP 300734, 4.0183Ha	Low Density Res	Lot 28, DP 502229, 4561m ²		ROAD	Barclay Place	4566.0
3617	18	Lot 1, DP 356941, 2.5001Ha	Low Density Res	Lot 22, DP 500646, 3057m ²		ROAD	Stackbrae Ave	3060.9
3806	18	Lot 301, DP 471213, 4.3729Ha	Rural Residential (Operative)	Lot 100, DP 490923, 1469m ²		ROAD	Mount Linton Ave	1471.0
3807	18	Lot 301, DP 471213, 4.3729Ha	Rural Residential (Operative)	Lot 101, DP 490923, 24m ²		ROAD	Aubrey Rd	25.1
4966	18	Lot 65, DP 371470, 106.8838Ha	Rural General (Operative)	Lot 3000, DP 510104, 1.1679Ha		ROAD	Cluden Cr	11695.3
5121	18	Lot 3, DP 449599, 16.7836Ha	Low Density Res	Lot 900, DP 509001, 1.0417Ha		ROAD	Garnet Grove	10432.3
5147	18	Pt Section 52 Blk XIV, Lower Wanaka SD, 4381m²	Low Density Re	es		ROAD	Kidson Lane	155.5
1091	24	Lot 1012, DP 475648, 13.2818Ha	Township	Lot 972, DP 483256, 3249m ²		ROAD	Finch St	3250.8
1637	24	Lot 1012, DP 475648, 13.2818Ha	Township	Lot 971, DP 492801, 3692m ²		ROAD	Kingfisher Cr	3697.8
2315	24	Lot 1012, DP 475648, 13.2818Ha	Large Lot Residential	Lot 971, DP 496259, 9286m ²		ROAD	Kingfisher Cr	9298.0
2857	24	Lot 1012, DP 475648, 13.2818Ha	Township	Lot 972, DP 498916, 7522m ²		ROAD	Kingfisher Cr	7534.1
3832	24	Pt Lot 1, DP 304935, 1.1711Ha	Township	Lot 13, DP 506991, 1563m ²		ROAD	Hebbard Court	1565.6

GISID	MAP NUMBER	OLD LEGAL DESCRIPTION	STAGE 1 PDP	NEW LEGAL DESCRIPTION	Operative DP Zone	STAGE 2 PDP	ROAD NAME	AREA SqM
95	25	Crown Land Block XXI Town of Glenorchy, , 3.3471~Ha	Rural	Sec 2, SO 460860, 1240m ²		ROAD	Glenorchy- Queenstown Rd	1243.9
193	25	Section 15, SO 369025, 29.8891Ha	Rural			ROAD	Glenorchy- Queenstown Rd	38.3
194	25	Crown Land Block IV Glenorchy Survey District, , 4.1096~Ha	Rural			ROAD	Glenorchy- Queenstown Rd	23.1
195	25	Section 27 Blk IV, Glenorchy SD, 5893m ²	Rural			ROAD	Glenorchy- Queenstown Rd	293.1
257	25	Crown Land Block XXI Town of Glenorchy, , 3.3471~Ha	Rural	Sec 3, SO 460860, 1651m ²		ROAD	Glenorchy- Queenstown Rd	1583.2
320	25	Crown Land Block IV Glenorchy Survey District, , 4.1096~Ha	Rural	Sec 6, SO 460860, 405m ²		ROAD	Glenorchy- Queenstown Rd	407.1
493	30	Lot 600, DP 480834, 18.6264Ha	Shotover Country SZ	Lot 800, DP 485096, 5466m ²		ROAD	Myles Way	5476.5
494	30	Lot 600, DP 480834, 18.6264Ha	Shotover Country SZ	Lot 801, DP 485096, 391m ²		ROAD	Primrose Lane	391.8
495	30	Lot 600, DP 480834, 18.6264Ha	Shotover Country SZ	Lot 802, DP 485096, 663m ²		ROAD	Primrose Lane	665.0
642	30	Lot 2, DP 479975, 2.0392Ha	Shotover Country SZ	Lot 101, DP 486079, 2034m ²		ROAD	Marston Rd	2038.0
645	30	Lot 2, DP 479975, 2.0392Ha	Shotover Country SZ	Lot 100, DP 486079, 1896m ²		ROAD	Coventry Cr	1900.2
1059	30	Lot 600, DP 480834, 18.6264Ha	Shotover Country SZ	Lot 801, DP 488075, 1.1835Ha		ROAD	Marsden Place	11859.4
1060	30	Lot 600, DP 480834, 18.6264Ha	Shotover Country SZ	Lot 802, DP 488075, 255m ²		ROAD	Tudor Lane	255.7

GISID	MAP NUMBER	OLD LEGAL DESCRIPTION	STAGE 1 PDP	NEW LEGAL DESCRIPTION	Operative DP Zone	STAGE 2 PDP	ROAD NAME	AREA SqM
1061	30	Lot 600, DP 480834, 18.6264Ha	Shotover Country SZ	Lot 803, DP 488075, 379m ²		ROAD	Violet Way	379.5
1062	30	Lot 600, DP 480834, 18.6264Ha	Shotover Country SZ	Lot 804, DP 488075, 1798m ²		ROAD	Violet Way	1802.1
1575	30	Lot 12, DP 386956, 10.1429Ha	Shotover Country SZ	Lot 800, DP 491188, 3091m ²		ROAD	Ashenhurst Way	2144.8
1576	30	Lot 3, DP 470413, 11.5515Ha	Shotover Country SZ	Lot 800, DP 491188, 3091m ²		ROAD	Ashenhurst Way	952.6
1577	30	Lot 4, DP 473343, 17.7892Ha	Shotover Country SZ	Lot 801, DP 491188, 6702m ²		ROAD	Toni's Terrace	4309.7
1578	30	Lot 11, DP 386956, 7.9264Ha	Shotover Country SZ	Lot 801, DP 491188, 6702m ²		ROAD	Toni's Terrace	2404.5
1735	30	Lot 3, DP 470413, 11.5515Ha	Shotover Country SZ	Sec 3, SO 494244, 411m ²		ROAD	Ashenhurst Way	411.0
2179	30	Lot 601, DP 473621, 4.3188Ha	Shotover Country SZ	Lot 600, DP 496374, 4270m ²		ROAD	Cheltenham Rd	4275.7
2181	30	Lot 601, DP 473621, 4.3188Ha	Shotover Country SZ	Lot 601, DP 496374, 2962m ²		ROAD	Cheltenham Rd	2966.9
2182	30	Lot 1, DP 459652, 6914m ²	Shotover Country SZ	Lot 604, DP 496374, 1303m ²		ROAD	Cheltenham Rd	1306.4
2271	30	Lot 4, DP 479975, 1.7730Ha	Shotover Country SZ	Lot 103, DP 491820, 3036m ²		ROAD	Coventry Cr	3041.6
2273	30	Lot 4, DP 479975, 1.7730Ha	Shotover Country SZ	Lot 104, DP 491820, 1910m ²		ROAD	Stone Walls Terrace	1913.7
2361	30	Lot 600, DP 480834, 18.6264Ha	Shotover Country SZ	Lot 806, DP 491187, 1438m ²		ROAD	Primrose Lane	1441.1

GISID	MAP NUMBER	OLD LEGAL DESCRIPTION	STAGE 1 PDP	NEW LEGAL DESCRIPTION	Operative DP Zone	STAGE 2 PDP	ROAD NAME	AREA SqM
2600	30	Lot 600, DP 480834, 18.6264Ha	Shotover Country SZ	Lot 805, DP 497934, 2323m ²		ROAD	Tudor Lane	2327.8
2601	30	Lot 600, DP 480834, 18.6264Ha	Shotover Country SZ	Lot 807, DP 497934, 720m ²		ROAD	Tudor Lane	721.5
2942	30	Lot 14, DP 386956, 8.3215Ha	Shotover Country SZ	Lot 2000, DP 501112, 9536m ²		ROAD	Regent St	5465.3
2943	30	Lot 15, DP 386956, 10.4683Ha	Shotover Country SZ	Lot 2000, DP 501112, 9536m ²		ROAD	Nobles Lane	2799.7
2944	30	Lot 3, DP 470413, 11.5515Ha	Shotover Country SZ	Lot 2000, DP 501112, 9536m ²		ROAD	Regent St	1292.1
2945	30	Lot 3, DP 470413, 11.5515Ha	Shotover Country SZ	Lot 2001, DP 501112, 1392m ²		ROAD	Ashenhurst Way	1394.8
2946	30	Lot 3, DP 470413, 11.5515Ha	Shotover Country SZ	Lot 2002, DP 501112, 807m ²		ROAD	Stalker Rd	809.1
3195	30	Lot 2, DP 20797, 4.3946Ha	Rural			ROAD	Herries Lane	19.8
3202	30	Lot 500, DP 470412, 23.6578Ha	Shotover Cou	ntry SZ		ROAD	Howards Dr	16.3
3279	30	Lot 12, DP 386956, 10.1429Ha	Shotover Country SZ	Lot 2002, DP 503962, 8452m ²		ROAD	Regent St	1807.7
3280	30	Lot 3, DP 470413, 11.5515Ha	Shotover Country SZ	Lot 2002, DP 503962, 8452m ²		ROAD	Peterley Rd	6660.2
3964	30	Lot 12, DP 386956, 10.1429Ha	Shotover Country SZ	Lot 800, DP 506583, 2880m ²		ROAD	Chadlington Way	2494.9
3965	30	Lot 11, DP 386956, 7.9264Ha	Shotover Country SZ	Lot 800, DP 506583, 2880m ²		ROAD	Stalker Rd	391.4
3966	30	Lot 12, DP 386956, 10.1429Ha	Shotover Country SZ	Lot 801, DP 506583, 2012m ²		ROAD	Masons Court	1923.3

GISID	MAP NUMBER	OLD LEGAL DESCRIPTION	STAGE 1 PDP	NEW LEGAL DESCRIPTION	Operative DP Zone	STAGE 2 PDP	ROAD NAME	AREA SqM
3967	30	Lot 3, DP 470413, 11.5515Ha	Shotover Country SZ	Lot 801, DP 506583, 2012m ²		ROAD	Peterley Rd	93.4
3968	30	Lot 12, DP 386956, 10.1429Ha	Shotover Country SZ	Lot 802, DP 506583, 1523m ²		ROAD	Chadlington Way	1526.0
3969	30	Lot 12, DP 386956, 10.1429Ha	Shotover Country SZ	Lot 803, DP 506583, 919m ²		ROAD	Masons Court	548.0
3970	30	Lot 3, DP 470413, 11.5515Ha	Shotover Country SZ	Lot 803, DP 506583, 919m ²		ROAD	Masons Court	372.6
4275	30	Lot 3, DP 337268, 4013m ²	Low Density Res	Lot 200, DP 505513, 1413m ²		ROAD	Red Cottage Dr	1414.0
4276	30	Lot 1, DP 26719, 3.8393Ha	Low Density Res	Lot 201, DP 505513, 1.1482Ha		ROAD	Bathans Lane	10948.0
4278	30	Lot 3, DP 392823, 6843m ²	Low Density Res	Lot 201, DP 505513, 1.1482Ha		ROAD	Dewar St	521.5
4279	30	Lot 4, DP 447906, 27.3981Ha	Low Density Res	Lot 201, DP 505513, 1.1482Ha		ROAD	Lorne St	30.8
4281	30	Lot 3, DP 392823, 6843m ²	Low Density Res	Lot 202, DP 505513, 7637m ²		ROAD	Lauder St	1412.4
4282	30	Lot 4, DP 447906, 27.3981Ha	Low Density Res	Lot 202, DP 505513, 7637m ²		ROAD	Clover Lane	6239.0
4285	30	Lot 4, DP 447906, 27.3981Ha	Rural	Lot 203, DP 505513, 5820m ²		ROAD	Hayes Creek Rd	5829.3
4288	30	Lot 4, DP 447906, 27.3981Ha	Rural	Lot 204, DP 505513, 2554m ²		ROAD	Huxley Place	2558.4
4293	30	Lot 1, DP 26719, 3.8393Ha	Low Density Res	Lot 300, DP 505513, 1656m ²		ROAD	Red Cottage Dr	1134.1
4294	30	Lot 3, DP 392823, 6843m ²	Low Density Res	Lot 300, DP 505513, 1656m ²		ROAD	Red Cottage Dr	525.4

GISID	MAP NUMBER	OLD LEGAL DESCRIPTION	STAGE 1 PDP	NEW LEGAL DESCRIPTION	Operative DP Zone	STAGE 2 PDP	ROAD NAME	AREA SqM
4979	30	Lot 4, DP 473343, 17.7892Ha	Shotover Country SZ	Lot 800, DP 510123, 7046m ²		ROAD	Cherwell Lane	4396.4
4980	30	Lot 11, DP 386956, 7.9264Ha	Shotover Country SZ	Lot 800, DP 510123, 7046m ²		ROAD	Butler Lane	2664.8
4981	30	Lot 12, DP 386956, 10.1429Ha	Shotover Country SZ	Lot 801, DP 510123, 7861m ²		ROAD	Peterley Rd	1711.3
4982	30	Lot 4, DP 473343, 17.7892Ha	Shotover Country SZ	Lot 801, DP 510123, 7861m ²		ROAD	Cherwell Lane	2619.3
4983	30	Lot 11, DP 386956, 7.9264Ha	Shotover Country SZ	Lot 801, DP 510123, 7861m ²		ROAD	Foxwell Way	3545.4
4984	30	Lot 12, DP 386956, 10.1429Ha	Shotover Country SZ	Lot 802, DP 510123, 291m ²		ROAD	Chadlington Way	121.5
4985	30	Lot 11, DP 386956, 7.9264Ha	Shotover Country SZ	Lot 802, DP 510123, 291m ²		ROAD	Chadlington Way	170.3
4986	30	Lot 11, DP 386956, 7.9264Ha	Shotover Country SZ	Lot 803, DP 510123, 1826m ²		ROAD	Butler Lane	1829.5
4987	30	Lot 11, DP 386956, 7.9264Ha	Shotover Country SZ	Lot 804, DP 510123, 900m ²		ROAD	Butler Lane	902.1
4988	30	Lot 11, DP 386956, 7.9264Ha	Shotover Country SZ	Lot 805, DP 510123, 751m ²		ROAD	Headley Dr	752.9
4989	30	Lot 4, DP 473343, 17.7892Ha	Rural	Lot 806, DP 510123, 541m ²		ROAD	Peasmoor Rd	542.8
4990	30	Lot 4, DP 473343, 17.7892Ha	Rural	Lot 807, DP 510123, 2499m ²		ROAD	Hicks Rd	2504.0
4991	30	Lot 4, DP 473343, 17.7892Ha	Rural	Lot 808, DP 510123, 762m ²		ROAD	Cherwell Lane	764.0
2389	32	Lot 2, DP 305273, 3.5103Ha	Low Density Res	Lot 200, DP 490069, 6778m ²		ROAD	Highlands Close	6791.9

GISID	MAP NUMBER	OLD LEGAL DESCRIPTION	STAGE 1 PDP	NEW LEGAL DESCRIPTION	Operative DP Zone	STAGE 2 PDP	ROAD NAME	AREA SqM
502	33	Lot 7, DP 475347, 43.9200Ha	Remarkables Park SZ	Lot 4, DP 485537, 2698m ²		ROAD	Red Oaks Dr	2702.9
1667	33	Lot 4, DP 475347, 11.0935Ha	Remarkables Park SZ	Lot 3, DP 492600, 960m ²		ROAD	Cherry Blossom Ave	962.7
4541	33	Lot 103, DP 411971, 2.2181Ha	Low Density Res	Lot 501, DP 505699, 7578m ²		ROAD	Middleton Rd	226.6
4542	33	Lot 102, DP 411971, 20.3888Ha	Low Density Res	Lot 501, DP 505699, 7578m ²		ROAD	Florence Close	6871.5
4543	33	Lot 104, DP 411971, 661m ²	Low Density Res	Lot 501, DP 505699, 7578m ²		ROAD	Middleton Rd	485.2
4545	33	Lot 102, DP 411971, 20.3888Ha	Low Density Res	Lot 502, DP 505699, 119m ²		ROAD	Middleton Rd	116.5
4547	33	Lot 102, DP 411971, 20.3888Ha	Low Density Res	Lot 510, DP 505699, 1460m ²		ROAD	Middleton Rd	1454.3
1963	39	Lot 104, DP 454410, 7.4031Ha	Low Density Res	Lot 101, DP 495396, 3170m ²		ROAD	Evening Star Rd	3175.0
131	9	Pt Reserve D Blk X, Glenorchy SD, 63.0931~Ha	Rural			ROAD	Glenorchy- Queenstown Rd	14079.4
165	9	Pt Reserve D Blk X, Glenorchy SD, 63.0931~Ha	Rural	Sec 8, SO 471631, 487m ²		ROAD	Glenorchy- Queenstown Rd	488.7
1	10		ROAD	Pt Sec 16 BLK XVIII, Shotover S	D, 594m ²	Rural		222.9
2	10		ROAD	Pt Sec 16 BLK XVIII, Shotover S	D, 594m ²	Rural		867.4
4	10		ROAD	Sec 12, SO 467007, 58m ²		Rural		59.0
53	10		ROAD	Sec 76, SO 357952, 613m ²		Rural		613.6
94	10		ROAD	Sec 83, SO 357952, 968m ²		Rural		1855.6

GISID	MAP NUMBER	OLD LEGAL DESCRIPTION	STAGE 1 PDP	NEW LEGAL DESCRIPTION	Operative DP Zone	STAGE 2 PDP	ROAD NAME	AREA SqM
96	10		ROAD	Sec 4, SO 467007, 23m ²		Rural		23.7
99	10		ROAD	Sec 11, SO 467007, 192m ²		Rural		193.3
102	10		ROAD	Sec 9, SO 467007, 324m ²		Rural		324.8
104	10		ROAD	Sec 59, SO 357952, 6188m ²		Rural		232.5
105	10		ROAD	Sec 59, SO 357952, 6188m ²		Rural		5731.1
109	10		ROAD	Sec 2, SO 467007, 97m ²		Rural		97.3
125	10		ROAD	Sec 65, SO 357952, 22m ²		Rural		159.7
155	10		ROAD	Sec 69, SO 357952, 201m ²		Rural		216.9
192	10		ROAD	Sec 61, SO 357952, 53m ²		Rural		168.8
220	10		ROAD	Sec 82, SO 357952, 211m ²		Rural		231.9
267	10		ROAD	Sec 18, SO 357952, 4129m ²		Rural		4132.5
294	10		ROAD	Sec 10, SO 467007, 195m ²		Rural		195.5
3283	10		ROAD	Lot 3, DP 493411, 91.8608Ha		Rural		3276.1
66	12		ROAD	Sec 9, SO 471631, 350m ²		Rural		351.4
5164	12		ROAD	Sec 5, SO 510753, 6.2793Ha		Rural		871.6
1996	13		ROAD	Sec 1, SO 495820, 1234m ²		Rural		266.8
3114	18		ROAD	Pt Sec 4 Blk XI, Lower Wanaka SD, 25.77~Ha		Rural		1943.7
3117	18		ROAD	Pt Sec 9 Blk VI, Lower Hawea SD, 71.77~Ha		Rural		5506.1
3121	18		ROAD	Pt Sec 11 Blk VI, Lower Hawea SD, 57.85~Ha		Rural		6091.9

GISID	MAP NUMBER	OLD LEGAL DESCRIPTION	STAGE 1 PDP	NEW LEGAL DESCRIPTION	Operative DP Zone	STAGE 2 PDP	ROAD NAME	AREA SqM
184	25		ROAD	Sec 5, SO 460860, 321m ²		Rural		299.1
234	25		ROAD	Sec 7, SO 460860, 6350m ²		Rural		6871.7
3194	30		ROAD	Sec 9, SO 504525, 927m ²		Rural		920.4
5151	9		ROAD	Sec 1, SO 510753, 22.1739Ha		Rural		54.5
5156	9		ROAD	Sec 2, SO 510753, 425.9659Ha		Rural		16900.0
5176	9		ROAD			Rural		13.5
5184	9		ROAD	Sec 3, SO 510753, 1484.2954Ha		Rural		958.6
3189	16		ROAD	Sec 2, SO 502159, 6.3561Ha		Rural Lifestyle		88.3
2869	30	Lot 101, DP 386956, 4980m ²	ROAD	Lot 555, DP 501112, 2044m ²	Shotover Country SZ			101.6
2871	30	Lot 101, DP 386956, 4980m ²	ROAD	Lot 556, DP 501112, 4273m ²	Shotover Country SZ			153.2
2874	30	Lot 101, DP 386956, 4980m ²	ROAD	Lot 557, DP 501112, 813m ²	Shotover Country SZ			152.2
7430989	31	Section 53, SO 459748, 12201m ²	ROAD	Lot 9, DP 491052, 41.9717Ha	Remarkables Park SZ			12219.0
7430990	31	Section 54, SO 459748, 17574m ²	ROAD	Lot 6, DP 475347, 18.8921Ha	Remarkables Park SZ			17623.0

QUEENSTOWN LAKES DISTRICT COUNCIL

Hearing of Submissions on Proposed District Plan

Stream 15 Report

Report and Recommendations of Independent Commissioners Regarding Chapters 25, 29, 31, 38 and Visitor Accommodation

Report 19.4 - Chapter 29
Transport

Commissioners

Denis Nugent (Chair)

Calum MacLeod

Sarah Dawson

Robert Nixon

Table of Contents

1	PRELIMINARY		1
	1.1	Introduction	1
	1.2	Terminology	1
	1.3	BACKGROUND	2
2	DEF	INITIONS	2
	2.1	Introduction	2
	2.2	Public Water Ferry Service	3
	2.3	Park and Ride	
	2.4	"Transport Infrastructure" and "Public Amenities"	5
	2.5	Other Definitions Sought	6
	2.6	REMAINING DEFINITIONS INCLUDED IN VARIATION	7
3	GEN	IERAL SUBMISSIONS ON CHAPTER 29	7
4	SEC	TION 29.1 - PURPOSE	12
5	SEC	TION 29.2 – OBJECTIVES AND POLICIES	12
	5.1	OBJECTIVE 29.2.1 AND POLICIES	12
	5.2	OBJECTIVE 29.2.2 AND POLICIES	19
	5.3	OBJECTIVE 29.2.3 AND POLICIES	28
	5.4	OBJECTIVE 29.2.4 AND POLICIES	31
	5.5	SUMMARY OF RECOMMENDATIONS ON OBJECTIVES AND POLICIES	36
6	SEC	TION 29.3 - OTHER PROVISIONS AND RULES	36
	6.1	29.3.2 Advice Notes – General	36
	6.2	29.3.3 GENERAL RULES	
7	SEC	TION 29.4 – RULES - ACTIVITIES	39
	7.1	Table 29.1 - Transport related activities outside a road	39
	7.1.		
	7.1.		
	7.1.	-	
	7.1.		
	7.1.	,	
	7.1.	6 Rule 29.4.10 – High Traffic Generating Activities	43
	7.1.	7 Rule 29.4.11 – Parking Not Listed	48
	7.2	Table 29.2 Activities within a Road	48
	7.2.	1 Rule 29.4.12 – Activities Listed in Table 29.2 Permitted	48
	7.2.	2 Rule 29.4.13– Activities Not Listed in Table 29.2 & Rule 29.4.14 - Transport Infrastructure	48
	7.2.		
	7.2.	· · · · · · · · · · · · · · · · · · ·	
	7.2.	5 Rules 29.4.17 & 29.4.18 – Verandas & Overhanging Buildings	49
	7.3	Table 29.3 Standards for Activities Outside Roads	
	7.3.		
	7.3.	3-7	
	7.3.	, , , ,	
	7.3.	3 - p	
	7.3.	, 3 ,	
	7.3.	6 Rule 29.5.6 – Drop off/Pick up outside Town Centre Zones	54

	7.3.7	Rule 29.5.7 – Reverse Manoeuvring for Day Care, Educational, or Healthcare Facilities	55
	7.3.8	Rule 29.5.8 – Residential Parking Space Design	55
	7.3.9	Rule 29.5.9 – Queuing	55
	7.3.10	Rule 29.5.10 – Loading Spaces	56
	7.3.11	, , , , , , , , , , , , , , , , , , , ,	
	7.3.12		
	7.3.13	, , ,	
	7.3.14	· · · · · · · · · · · · · · · · · · ·	
	7.3.15	· · · · · · · · · · · · · · · · · · ·	
	7.3.16	3 ,	
	7.3.17	· · · · · · · · · · · · · · · · · · ·	
	7.3.18		
	7.3.19	· · · · · · · · · · · · · · · · · · ·	
	7.3.20	· · · · · · · · · · · · · · · · · · ·	
	7.3.21	, , , , , , , , , , , , , , , , , , ,	ınways
	7222	61 Rule 29.5.24 - Service Stations	C1
7	<i>7.3.22</i> .4 T	ABLE 29.4 STANDARDS FOR ACTIVITIES WITHIN ROADS	
8	SECTIO	ON 29.7 – NON-NOTIFICATION OF APPLICATIONS	62
9	SECTIO	DN 29.8 – ASSESSMENT MATTERS	62
10	SEC	TION 29.9 - MINIMUM PARKING REQUIREMENTS	65
11	SEC	TION 29.10 - THRESHOLDS FOR HIGH TRAFFIC GENERATING ACTIVITIES	72
12	SEC	TION 29.11 - MINIMUM REQUIREMENTS FOR CYCLE PARKING, LOCKERS AND SHOWERS	73
13	SEC	TION 29.13 - HEAVY VEHICLE PARKING LAYOUT	75
14	SEC	TION 29.14 - SCHEDULE 29.1 – ROAD CLASSIFICATION	76
15	SEC	TION 29.15 - SCHEDULE 29.2 – INTERPRETIVE DIAGRAMS	77
16	OVE	FRALL CONCLUSIONS ON RULES	78
17	REC	OMMENDED AMENDMENTS PURSUANT TO CLAUSE 16(2)	78
18	VAF	RIATIONS TO STAGE 1 PDP	79
1	8.1 V	'ARIATION TO STAGE 1 PDP CHAPTER 2 DEFINITIONS	80
1	8.2 V	ARIATION TO STAGE 1 PDP CHAPTER 37 DESIGNATIONS.	80
1	8.3 V	ARIATION TO STAGE 1 PDP CHAPTER 21 RURAL ZONE	80
1	8.4 V	'ARIATION TO STAGE 1 PDP CHAPTER 12 QUEENSTOWN TOWN CENTRE ZONE	80
1	8.5 V	'ARIATION TO STAGE 1 PDP CHAPTER 9 HIGH DENSITY RESIDENTIAL ZONE	80
1	8.6 V	ARIATION TO STAGE 1 PDP PLANNING MAPS	80
19	OVE	RALL RECOMMENDATION	81

Appendix 1: Recommended Revised Chapter 29 Transport and Associated Variations

Appendix 2: Recommendations on Submissions and Further Submissions

1 PRELIMINARY

1.1 Introduction

1. This report needs to be read in conjunction with Report 19.1. That report sets out the overall hearing process for Stream 15, the approach we have taken to assessing the submissions in terms of the statutory requirements, and deals with an issue raised in submissions which was common to all chapters considered in Stream 15.

1.2 Terminology

- 2. Throughout this report we use the abbreviations set out in Section 1.1 of Report 19.1. In addition, for brevity, we have adopted Ms Jones' approach¹ whereby two 'groups' of original submitters who have lodged the same or very similar submissions seeking almost identical relief, are addressed together in our recommendations. The first of these groups is referred to in these recommendations as 'Real Journeys Group' and comprises the following submissions:
 - (a) Cardrona Alpine Resort Limited²;
 - (b) Go Orange Limited³;
 - (c) Real Journeys Limited4; and
 - (d) Te Anau Developments Limited⁵.
- 3. The second group contains the following group of submissions, referred to in this report as the 'JEA Group submissions' which comprise the following:
 - (a) Millennium and Copthorne Hotels New Zealand Limited⁶ (2448);
 - (b) Greenwood Group Limited⁷;
 - (c) NW Cashmore⁸;
 - (d) Jade Lake Queenstown Limited⁹;
 - (e) LTK Holdings Limited¹⁰;
 - (f) RCL Henley Downs Limited¹¹;
 - (g) Shundi Customs Limited12; and
 - (h) Well Smart Investments Group¹³.

ibid, paragraphs 7.5 – 7.8

² Submission 2492

³ Submission 2581

Submission 2466

⁵ Submission 2494

⁶ Submission 2448

Submission 2552

⁸ Submission 2453

⁹ Submission 2560

Submission 2590

Submission 2465

Submission 2474

¹³ Submission 2601

4. We do not reference the submission numbers of these groups of submitters in the footnotes again in this report.

1.3 Background

- 5. The following paragraphs in this report are set out in the order of provisions in the Chapter as notified, which is generally consistent with other Hearing Panel reports.
- 6. The rules structure begins with Advice Notes and General Rules (29.3), followed by Activity Rules (29.4), Activity Standards for activities outside roads (29.5), and Activity Standards for activities within roads (29.6). These are followed by a brief rules statement on Non-Notification of applications (29.7) and a series of Assessment Matters (29.8). This is followed by Minimum Parking Requirements (29.9); threshold levels for traffic generating activities (29.10); Minimum requirements for cycle parking, lockers, and showers (29.11); Car Parking Sizes and Layout (29.12); and Heavy Vehicle Parking Layout (29.13).
- 7. This is followed by Schedule 29.1 Road Classification and Schedule 29.2 'Interpretive Diagrams'.
- 8. Also associated with these hearings is a Variation to Stage 1 of the PDP review relating to Chapter 2 'Definitions' associated with transport matters.
- 9. Although there were only 70 original submissions made on the Transport Chapter, these in turn contained a total of 845 submission points.¹⁴
- 10. There are a number of submissions dealt with at the beginning of these recommendations which raise matters which are not dealt with through the regulatory scope of the District Plan and which have been described in Appendix 2 as being out of scope. We emphasise that this does not necessarily signal that the intent behind the submissions lacks merit, but that the District plan is not the vehicle by which they are given effect to.
- 11. Through the course of these recommendations, it has been necessary to recommend deletion of, or addition to, existing policies and rules which will result in changes to the numbering of some of these provisions in Chapter 29. This particularly affects the latter part of Chapter 29 as a consequence of our recommended deletion of Rule 29.6 and Table 29.4. The text changes refer to the policy/rule/table number as amended.

2 DEFINITIONS

2.1 Introduction

12. When Chapter 29 was notified, a variation to Chapter 2 in Stage 1 of the PDP was also notified to amend or insert definitions and acronyms in that chapter. As our findings in relation to submissions on some of these definitions is germane to our consideration of the provisions in Chapter 29, we consider the submissions on this variation at the outset.

¹⁴ V Jones Section 42A Report, paragraph 7.1

2.2 Public Water Ferry Service

13. The definition as proposed read:

Means a ferry service for the carriage of passengers for hire or reward, which is available to the public generally and is operated to a regular schedule, but does not include any such service that:

- is contracted or funded by the Ministry of Education for the sole or primary purpose of transporting schoolchildren to and from school; or
- is operated for the sole or primary purpose of transporting passengers to or from a predetermined event; or
- is operated for the sole or primary purpose of tourism.

The definition is limited to that part of the ferry service that occurs on the surface of the water and excludes any associated activity that occurs on land or on the structure attached to land, including the lakebed.

- 14. Queenstown Park Limited¹⁵, Real Journeys Group, Remarkables Park Ltd¹⁶ opposed the definition of 'public water ferry service' and sought the deletion of bullet point 3.
- 15. The JEA Group submissions and Real Journeys Group lodged similar submission points relating to a distinction in the PDP between 'Public' and other forms of transport, particularly with respect to water ferry services. Similar concerns were raised by Queenstown Park Ltd¹⁷, Remarkables Park Ltd¹⁸, and Queenstown Water Taxis Limited¹⁹.
- 16. Policy 29.2.1.2 makes reference to "Public Water Ferry Services". Rule 29.4.8 lists "Park and Ride and public transport facilities" as a restricted discretionary activity. The concern raised by the submitters is with the word "public" which they contended excludes privately operated transport facilities. A greater concern was the fact that the definition excludes activities associated with tourism. We note that the exclusion of privately operated facilities would have the consequence of such services defaulting to fully discretionary in status.
- 17. We were told that this term was defined based 'in part' on the definition contained in the Public Transport Management Act 2008.
- 18. Ms Jones considered it was inappropriate to make any changes to the definition²⁰, partly on the grounds that the services were not contracted under the Public Transport Act and paid for by the Regional Council; and should exclude tourist based activities. It was contended by the reporting officer that the latter did not operate a commuter service to a fixed and regular schedule.

Submission 2462

Submission 2468

Submission 2462

Submission 2468

¹⁹ Submission 2594

V Jones, Section 42A Report, paragraph 11.31

19. In his evidence for the submitters, Mr Farrell stated:

"In my opinion it is appropriate for the District Plan to recognise and provide for any transport service that offers unexclusive and regular trips between destinations. This is because these activities form part of the transportation system and are effective at moving members of the public, including visitors, around the District and do not have any adverse effects that are any different" ²¹.

- 20. It was apparent from the evidence that the Council wished to convey a distinct preference in the PDP for water-based services providing public transport operating from Queenstown Bay in particular (a limited resource in terms of available berthage) over recreational water-based activities. We concluded that the exclusion of privately run transport services was not in itself being sought by the Council, although we appreciate that many such services in the District do not operate to a fixed schedule, and are primarily for recreational purposes.
- 21. In principle, we are of the view that water-based activities which provide a public transport service (whether publicly or privately owned/operated) should be preferred over water-based recreational activities, because in order to be effective they need to be located in close proximity to the town centre and not 'squeezed out' by purely recreational water-based operations albeit that these are to be supported for their own contribution to the tourist economy. It is this distinction which is important, not a private/public distinction. We recommend that the submissions be accepted in part, and the definition of 'Public water ferry service' be amended to state as follows:

Public Water Ferry Service

means a ferry service for the carriage of passengers for hire or reward, which is available to the public generally and is operated to a fixed regular schedule, including during normal commuting hours, runs between various stops and provides the ability for passengers to embark and disembark from the vessel at those various stops, but does not include any such service that:

- is contracted or funded by the Ministry of Education for the sole or primary purpose of transporting schoolchildren to and from school; or
- is operated for the sole or primary purpose of transporting passengers to or from a predetermined event.

The definition is limited to that part of the ferry service that occurs on the surface of the water and excludes any associated activity that occurs on land or on the structure attached to land including the lakebed.

2.3 Park and Ride

22. Patterson Pitts (Wanaka)²² requested that active transport facilities be included within the definition of 'Park and Ride'. Although we do not consider there should be a mandatory requirement that such facilities be provided as part of Park and Ride infrastructure, we consider that would be appropriate to amend the definition of Park and Ride to *enable* provision for

B Farrell, EiC, paragraph 12.

Submission 2457

'bicycle parking'. Accordingly we recommend that the definition be amended to make provision for bicycle parking and that this submission be accepted in part.

2.4 "Transport Infrastructure" and "Public Amenities"

- 23. QLDC²³ sought that the definition of transport infrastructure be amended to include bike paths and cycle facilities including electric bicycle and vehicle charging stations. Elsewhere in this report we are recommending acceptance of submissions requesting that electric vehicle charging points should be encouraged and enabled, but not be *required*. Given that, we do not see any difficulty in making provision for this within the definition of transport infrastructure and recommend that the submission be accepted.
- 24. In his summary of evidence on behalf of NZTA, Mr McColl supported the definition of Transport Infrastructure being amended to include land-based structures that relate to transport activities on water. Ms Jones noted that the definition was only relevant to activities on vested roads, albeit that some such roads were in close proximity to the shoreline. She recommended that the definition be amended so that structures required for transport activities on land in relation to 'travel by' other means are included in the definition. We agree with this conclusion and recommend that the submission point be accepted in part.
- 25. The Department of Conservation²⁴ requested that the definition of 'transport infrastructure' be retained. We recommend that the submission be accepted.
- 26. The Department of Conservation also sought that the definition of public amenities be amended to include the words "public access easement and/or rights of ways that provide access to public areas". We consider this is unnecessary as the formation of footpaths and cycleways is already permitted, whether or not subject to access easements or right of ways. We recommend that this submission be rejected.
- 27. Rule 29.4.14 applies to the construction, operation, use, maintenance and repair of existing transport infrastructure and provides for it as a permitted activity, while Rule 29.4.15 provides for 'public amenities' as a permitted activity. Neither term is defined in the PDP as notified. C Dagg opposed both of these rules on the grounds that the terms 'transport infrastructure' and 'public amenities' are not sufficiently clear. The Queenstown Trails Trust²⁵ also sought that 'transport infrastructure' be defined to include structures on water.
- 28. Ms Jones noted, and we agree, that it would be completely inappropriate to apply non-complying activity status to activities which are essential for constructing or maintaining roads and providing the facilities that public expects. It would appear the submitter's concern relates to activities that have occurred on public roads or water that have had significant adverse effects on the environment, but examples of this were not drawn to our attention.
- 29. The outcome is that we recommend that the submissions of C Dagg be rejected on the basis that while defining public amenities and transport infrastructure does address to some extent the matters raised in the submissions, we do not support non-complying activity status given

Submission 2239

Submission 2247

²⁵ Submission 2575

that discretionary activity status provides wide scope for assessment and for activities to be approved or declined. We recommend that the submissions of NZTA, the Department of Conservation and the Queenstown Trails Trust be accepted in part.

2.5 Off-site Parking

- 30. Ms Jones recommended an amendment to the definition of "off-site parking" in response to the evidence of Ms Rowe²⁶. Ms Jones proposed that off-site parking associated activities undertaken in Ski Area Sub-Zones be excluded from this definition so that such parking was not subject to Rule 29.4.7 (our recommended 29.4.8).
- 31. The issue as we saw it was that off-site parking associated with a Ski Area Sub-Zone could be located in a number of different locations and zones, including within ONLs. The matters of discretion in notified Rule 29.4.7 would not necessarily be appropriate to deal with the range of possible effects. We understood that to be Ms Jones' point. However, her proposed solution was effectively using the definition to create an activity class. In our view, the better solution is to amend Rule 29.4.7 to make it clear that it does not apply to off-site parking associated with activities in Ski Area Sub-Zones. We have included such an amendment in our recommended version of Rule 29.4.8 in Appendix 1.

2.6 Other Definitions Sought

- 32. GRB Limited²⁷ have requested a definition of worker accommodation. While we support the provision of worker accommodation, we do not think a separate definition is required and the issue of worker accommodation is wider than that associated with the BMUZ. We recommend that this submission be rejected.
- 33. The Oil Companies²⁸ requested that a definition of "vehicle control point" be added, as it relates to queueing lengths at service stations. We recommend that the submission be granted, although it requires a consequential amendment to Rule 29.5.9 to simplify that rule, as addressed later in this report.
- 34. The JEA Group submissions sought that the definition of "linear infrastructure" be added with respect to Policy 29.2.3.4. This matter is addressed later in this report in Section 5.3 (Objective 29.2.3 and policies). For the reasons explained there, we recommended that the further definition was unnecessary.
- 35. In her reply evidence²⁹ Ms Jones responded to an issue raised by the Hearings Panel concerning definitions that had been removed under Stage 1 of the PDP decisions. She indicated that the absence of these definitions could lead to uncertainties in relation to the application of the relevant rules. She cited by way of example as to whether an activity such as a church falls within a "place of assembly" in the context of Table 29.5, and therefore subject to minimum parking requirements, and by default becoming fully discretionary. Furthermore, there was a risk that a lower level of parking may be provided than intended, with the potential example of backpacker accommodation being argued to be assessed as a guest room type visitor

²⁶ V Jones, Rebuttal Evidence, at Section 17

Submission 2136

²⁸ Submission 2484

V Jones Reply evidence, paragraphs 4.2 – 4.6

accommodation facility. Given potential doubts about scope, she recommended that this could be addressed under Clause 16(2).

36. We do not agree with Ms Jones that inclusion of these definitions can be accomplished via Clause 16(2). Report 14³⁰ noted that the Council officer reporting on Chapter 2 in the Stage 1 hearings recommended deletion of a number of definitions of terms not used in the PDP. Those included the definitions which Ms Jones suggested should be re-inserted. We do not know whether there were any submissions on the those definitions which were deleted on the Council's advice. We consider that if those definitions are to be included again in Chapter 2, the Council should use the variation process to include them, so as to avoid any potential for submitters to be denied the opportunity to comment on them.

2.7 Remaining Definitions included in Variation

37. No submissions were received in relation to the other terms or acronyms to be included in Chapter 2. We recommend those definitions and acronyms be included in Chapter 2 in the form as notified. We include these in Appendix 1.

3 GENERAL SUBMISSIONS ON CHAPTER 29

- 38. The JEA Group submissions and Real Journeys Group sought that the 'benefits' of a proposal be included as a matter of discretion for all restricted discretionary activities. This issue has arisen over a number of separate submission points. This matter has been addressed in Report 19.1³¹. We have recommended those submissions seeking this relief be rejected.
- 39. Te Runanga o Moeraki, Kati Huirapa Runaka ki Puketeraki, Te Runanga o Otakau, Hokonui Runanga, Te Runanga o Waihopai, Te Runanga o Awarua, and Te Runanga o Oraka-Aparima (Kai Tahu)³² generally supported the content of Chapter 29, but sought a range of changes to the objectives, policies, and rules to recognise and address the effects of landfills, cemeteries and crematoriums, effects on the values of mapped wahi tupuna areas, cross-referencing to the Tangata Whenua Chapter and that Tangata Whenua values be specifically referenced as a matter of consideration, with other consequential amendments.
- 40. We agree with Ms Jones that the matters raised by the submitters on Chapter 29 were more of particular relevance to the matters in Chapter 5 (Tangata Whenua) and through the management of earthworks in Chapter 25³³. We further add to her conclusions that the contents of Chapter 26 (Historic Heritage) would also be of more direct relevance, and we note that wahi tupuna areas will be mapped under Stage 3 of the PDP. For this reason, we recommend that these submission points be rejected, but specifically only on the basis that the matters raised therein are addressed in other chapters.

At paragraph 127

³¹ Section 3.1

³² Submission 2329

³³ Report 19.3

- 41. Loris King³⁴ sought that the provision of infrastructure for cycling should not be at the expense of providing car parks and parking buildings; that cycle ways should be located off road; and that when new subdivisions are being developed consideration should be given to expanding and upgrading the existing road networks.
- 42. We consider that the matters raised in these submission points have already been addressed, at least in part, through Chapter 29 of the PDP as notified. Provision for cycle access is largely achieved outside the provisions of the District Plan where a significant network of off-road cycling routes have already been established and further establishment of such routes is planned. It is however recognised that it is not always possible to separate vehicles and cycleways, and this is addressed through Policies 29.2.2.1 (c) and 29.2.3.3 (a) and (e). Specific provision is made for both minimum parking and cycle parking under Tables 29.9 and 29.11 of Chapter 29 these are complementary, not competitive provisions. The upgrading of existing road networks is generally addressed at the time of land rezoning or subdivision.
- 43. In recognition of these factors, we recommend that the submission be accepted in part.
- 44. Real Journeys Group sought that policies and access standards be amended to enable a wider distribution of drop-off/pickup areas to enable shuttle buses and commercial coach operators to operate effectively. The submitters also sought that they be able to provide pickup and drop-off services to visitor accommodation and residential visitor accommodation, although we note this latter issue is addressed through recommendations on residential visitor accommodation in Report 19.2.
- 45. We agree with Ms Jones³⁵ that while notified rules permit parking and bus stops within roads, the Traffic and Parking Bylaw 2012 restricts bus parking within certain hours and also enables restrictions on bus parking during the day. We do not consider it is necessary, and we consider it would be unusual, to specifically provide for general on-street parking provision for bus parking. Consistent with recommendations on residential visitor accommodation, we would go further and say it is generally inappropriate to provide for bus pickups from residential properties used as visitor accommodation, a matter which is also addressed in recommendations on the Visitor Accommodation Variation. We recommend that the submission be rejected. We address the matter of providing for bus parking later in these recommendations.
- 46. Real Journeys Group also sought that a new objective and associated policies be inserted into Chapter 29 of the PDP supporting activities that help resolve traffic congestion in and around the Queenstown Town Centre, and in particular addressing concerns relating to the circulation and parking of campervans and rental cars. We understand some of these concerns stem from recent trends towards independent travellers rather than travellers traditionally reliant on coach tours. No specific provisions were proposed, and we considered it would be difficult beyond existing bylaw controls to restrict such activities in the way sought by the submitter. We recommend that the submission be rejected.

³⁴ Submission 2076

³⁵ V Jones Section

V Jones, Section 42A Report, paragraph 13.23

- 47. QLDC³⁶ lodged a submission requesting that the relevant provisions of Chapter 29 be amended to clarify that the status of listed activities (e.g. park-and-ride facilities) were not affected by the rules for 'non– listed' activities in various zones. Ms Jones explained that in a range of zones unlisted activities are non-complying, whereas in the Jacks Point Zone they are discretionary, and in other zones are permitted. There was potential for default rules to render an activity non-complying even if under Chapter 29 such an activity might otherwise be appropriate. An example was given of a park-and-ride activity (restricted discretionary as notified) defaulting to non-complying under another chapter.
- 48. Ms Jones recommended³⁷ that a more effective and administratively efficient way of dealing with this would be by amending General Rule 29.3.3.6 to confirm that the rules in Table 29.1 of Chapter 29 take precedence over those zone rules which make unlisted activities non-complying or discretionary. We agree, and recommend that the submission be accepted and Rule 29.3.3.6 be reworded to state:

Activities on zoned land are also subject to the zone—specific provisions. The provisions relating to activities outside roads in this chapter apply in addition to those zone—specific provisions, except that the rules in Table 29.1 take precedence over those zone rules which make activities which are not listed in the zone rules a noncomplying or discretionary activity.

- 49. The Otago Regional Council sought that the PDP give effect to the Otago Southland Regional Land Transport Plan 2015 2021. The submission left the matter 'open 'and did not specify whether or not the submitter considered that Chapter 29 did in fact achieve this requirement. Our understanding is that the provisions of Land Transport Plan were taken into account as described in the introductory material to Ms Jones' Section 42A Report³⁸, and on that basis we recommend that the submission be accepted in part.
- 50. Cardrona Alpine Resort Limited³⁹ sought that the Transport Chapter be amended to ensure the benefits of air transport to the District's economy and overall transport network are recognised and provided for, and that the use of helicopters is recognised as an important transport method for Ski Areas.
- 51. Ms Jones considered that the matter was already addressed under other chapters, notably Chapter 17, but that chapter refers to the importance of Queenstown Airport, rather than air transport itself. Chapter 29, however, is primarily focused on road transport, and there are no rules relating to air transport in the chapter. However we note that the first bullet point of Objective 29.2.1 states:

Objective – An integrated, safe, and efficient transport network that:

provides for all transport modes and the transportation of freight.

••••

52. Given the ambit of Chapter 29, and the broad scope of this objective, we recommend that the submission point be accepted in part.

³⁶ Submission 2239

V Jones, Section 42A report, paragraph 14.10

V Jones, Section 42A report, paragraph 4.2

³⁹ Submission 2492

- 53. Shaping our Future⁴⁰ sought that the objectives align with the 'Shaping our Futures' overall vision and reports. No further elaboration was provided, and we accept Ms Jones recommendation that the submission be accepted in part.
- 54. Gibbston Valley Station⁴¹ requested that a more facilitative rule framework be adopted to reduce the need for on-site parking as part of the development of the station, and promote mass transportation options. We note that proposed amendments to Rule 29.4.10, as addressed later in these recommendations, will address this submission by exempting high traffic generating activities from having to meet parking minimums, and providing for a wider assessment of transport demand and supply issues. (As an aside, we also note that the Gibbston Valley Sub-Zone sought by the submitter in Stage 1 of the PDP hearings has not been accepted by the Council).
- 55. There were a number of submissions which sought relief that fell outside the regulatory role and ambit of the PDP, and in this case the provisions of Chapter 29.
- 56. A submission from Jonathan Holmes⁴² requested the public transport networks be extended to Wanaka, Hawea, Hawea Flat and Luggate. A submission from Loris King⁴³ sought a 40 km/h speed limit in main central town streets and changes to street markings. Paul Parker⁴⁴ sought that the Council provide parking and restrict movement in residential areas, and specifically underground car parking in the Wanaka Town Centre. Young Changemakers⁴⁵ sought that a survey be undertaken to determine what bus times would be convenient to the public, the creation of a separate bus run to the Airport, and to create higher priorities for buses at times convenient to the public.
- 57. All of these submissions sought relief which relates to the functions of the Council under the Local Government Act, and the Council's annual and ten-year planning programmes, or alternatively by the Otago Regional Council with respect to public transport. They are not matters which would be given effect to through the provisions of Chapter 29 of the PDP. For these reasons, the submission points are all considered to be out of scope.
- 58. The second Kawarau Bridge Group⁴⁶ sought a designation for roading corridor providing a direct link to the south across the Kawarau River downstream from the existing Kawarau Bridge. A designation would require a financial commitment from either or both of NZTA and the District Council, and neither party can be committed to such a course of action unless they initiate a designation themselves. We conclude that this submission point is out of scope.
- 59. The Queenstown Trails Trust⁴⁷ sought the inclusion of provisions highlighting the importance of public trails. This is part of a group of wider submission points from the submitter. This particular

Submission 2511

Submission 2547

Submission 2019

Submission 2076

Submission 2421.

⁴⁵ Submission 2495

⁴⁶ Submission 2568

⁴⁷ Submission 2575

submission point sought the inclusion of such a provision in the Strategic Directions Chapter, which was dealt with under Stage I of the PDP review. For this reason, the submission point is regarded as out of scope.

- 60. Clark Fortune McDonald and Associates⁴⁸ stated as part of their relief, that the Transport Chapter 29 was 'opposed'. Other aspects of the submitter's case are addressed elsewhere in these recommendations. As a result of numerous submissions made, there have been significant changes to Chapter 29 as subsequently discussed, and for this reason this submission point is accepted in part.
- 61. Ngai Tahu Property Ltd and Ngai Tahu Justice Holdings Ltd⁴⁹ supported Chapter 29 in part. We recommend that the submission be accepted in part.
- 62. Reavers New Zealand Limited⁵⁰ accepted the proposed transport provisions inasmuch as they seek to reduce the need for on-site vehicle parking. We recommend the submission be accepted.
- 63. Active Transport Wanaka⁵¹ supported the acknowledgement of the importance of active transport networks. We recommend the submission be accepted.
- 64. Heritage New Zealand⁵² supported the historic heritage related provisions in Chapter 29. We recommend the submission be accepted.
- 65. Willowridge Developments Limited⁵³ sought that either the Council place Stage 2 on hold pending the notification and submission process for the remaining zone provisions, or that in the alternative it can confirm that submitters can resubmit on transport, signs and earthworks provisions as part of submitting on Stages 3 and 4 of the PDP.
- 66. We recommend that the first of these alternatives be rejected, and the second alternative be accepted. Ms Jones noted that any relief sought at a subsequent stage would need to relate to matters within the content of those chapters subject to hearings in the later stages of the PDP process ⁵⁴.
- 67. St Peters Church Parish⁵⁵ sought that the amenity values of the church and its surroundings be taken into account with respect to any proposals by the Council to alter parking and access arrangements in Church Street Queenstown. Although the area has been identified as a Town Centre Special Character Area, the provisions of Chapter 29 do not provide for activities undertaken within the road itself. Rather, any changes within the road reserve are dealt with through different processes, including the Traffic and Parking Bylaw review process, and public involvement in processes such as the Queenstown Town Centre Master Plan and its

Submission 2297

Submission 2335

Submission 2467

Submission 2078

⁵² Submission 2446

⁵³ Submission 2408

V Jones, Section 42A Report, paragraph 14.8

⁵⁵ Submission 2341

incorporation into the Long-term Plan, a statutory process outside the Act. We are satisfied that the kind of changes that concern the church would enable its participation, but not through a resource consent process under the Act. We recommend that the submission points be rejected for this reason.

68. Finally under general submissions, Jonathan Holmes⁵⁶ supported Chapter 29. Taking account of a number of amendments made to the Chapter in response to submissions, we recommend that this submission be accepted in part.

4 SECTION 29.1 - PURPOSE

69. QAC⁵⁷ requested that the Purpose Statement be amended to provide a cross-reference to Queenstown and Wanaka Airports in Chapters 3, 4 and 17 of the PDP. During the course of the hearing, there was some debate as to the ambit of the chapter with respect to transport modes other than road transport. In the case of Queenstown Airport in particular, there are a substantial suite of rules associated with restrictions on activities within the noise boundaries surrounding the airport which extend into adjoining zones. Given this context, we consider the submission should be accepted and the following final paragraph be added to the Purpose Statement:

Chapter 29 is limited to the management of land and water based transport and does not contain provisions relating to air transport. Provisions relating to air transport are located primarily in Chapter 17 (Airport Zone), along with Chapters 2 (Definitions), 21 (Rural Zone), 22 (Rural Living), 24 (Wakatipu Basin), 35 (Temporary Activities), 37 (Designations), and 41 (Jacks Point).

5 SECTION 29.2 – OBJECTIVES AND POLICIES

5.1 Objective 29.2.1 and Policies

70. Objective 29.2.1 as notified reads as follows:

Objective – An integrated, safe, and efficient transport network that:

- provides for all transport modes and the transportation of freight;
- provides for future growth needs and facilitates continued economic development;
- reduces dependency on private motor vehicles and promotes the use of public and active transport;
- contributes towards addressing the effects on climate change; and
- reduces the dominance and congestion of vehicles in the Town Centre zones.
- 71. Active Transport Wanaka⁵⁸ expressed general support for the objectives and policies in Chapter 29, but requested that the planning maps identify key active transport network linkages. Ms Jones advised that while the Active Transport Wanaka maps are included on the Council's Draft

Submission 2019

⁵⁷ Submission 2618

⁵⁸ Submission 2078

Transport Network Plans, those were not complete at the time of the hearings. She noted that reference is made to such network plans in Policies 29.2.2.2 (d)⁵⁹ and 29.2.3.5.

- 72. We agree with the submitter that it is important that these maps be included within the PDP, as they have some relevance to the policy framework. We recommend that the Council initiate a variation to address this matter as part of Stage 3 of the review of the PDP review. Pending that, we can only recommend that the submission be rejected.
- 73. Public Health South⁶⁰ sought that the objective be amended by making reference to the need to recognise safety for visitors unfamiliar with driving conditions in the District. While this is a desirable outcome, it is not one that can appropriately be achieved through the provisions of the PDP. We recommend that the submission point be rejected.
- 74. The Safari Group of Companies Limited⁶¹ firstly sought that Part 29.2 of the Chapter be amended by including objectives and policies which provide clear guidance for assessing resource consent applications, and that objectives and policies be included which reduce private vehicle use and on-site current coach parking for hotel developments.
- 75. With respect to guidance for assessing resource consent applications, we consider that the objectives, policies, and assessment matters provide sufficient information for an applicant to compile an adequate application. To that extent, we recommend that this part of the submission be accepted in part.
- 76. With respect to reducing private vehicle use, Chapter 29 contains objectives and policies to encourage alternative transport, including under Policies 29.2.1.1, 29.2.1.5, 29.2.2.2 and 29.2.2.11 among others. These are further supplemented through amendments made through these recommendations. The issue of coach parking is addressed later in submissions on parking requirements and Part 29.5. We recommend this part of the submission be rejected.
- 77. Darby Planning⁶² and Henley Downs Farm Holdings Ltd⁶³ sought that Objective 29.2.1 be amended by removing the words "in the Town Centre zones" from the last bullet point. Ms Jones recommended that the submission point be accepted in part by amending the objective to broaden its focus to reduce car dominance and congestion on district wide basis, and qualifying the wording of the final bullet point so that it reads:

Reduces the dominance and congestion of vehicles, particularly in the Town Centre zones.

- 78. We agree with Ms Jones' reasoning and her suggested amendment, and recommend that the submission point be accepted in part.
- 79. The Queenstown Trails Trust⁶⁴ sought that an additional bullet point be added to Objective 29.2.1 reading as follows:

We believe the correct reference should have been Policy 29.2.2.1 (d)

Submission 2040

Submission 2339

⁶² Submission 2376

⁶³ Submission 2381

⁶⁴ Submission 2575

Enables the significant benefits arising from public walking and cycling trails.

- 80. We consider that the objective generally captures the outcome sought in the submission. We note that the first bullet point "provides for all transport modes" while the third bullet point promotes the use of "active transport". However we consider there is merit in the submission, noting there may be circumstances when areas of land are developed and it would be helpful to have more direct support at an objective level for the provision of walking and cycling trails. Accordingly we recommend that the submission be accepted, and that the wording set out above be added as an additional bullet point to Objective 29.2.1.
- 81. NZTA⁶⁵ sought that Objective 29.2.1 acknowledge "shared transport". We agree, and recommend that this would be a useful addition to the third bullet point of Objective 29.2.1 so that it would then read:

Reduces dependency on private motor vehicles and promotes the use of shared, public, and active transport.

- 82. It is recommended that this submission be accepted.
- 83. RCL Henley Downs Ltd⁶⁶ lodged a submission seeking that the Council better distil the objectives and policies to ensure consistency, while Paterson Pitts (Wanaka)⁶⁷ sought that the Council simplify the drafting of objectives 29.2.1 29.2.2 and 29.2.4.
- 84. The submitters did not provide a substitute set of objectives and policies, or clarify how these provisions could be distilled or simplified. They did raise more specific matters on individual provisions which are addressed elsewhere in these recommendations. We recommend that this part of the submissions be rejected.
- 85. There were 11 submissions in support of Objective 29.2.1 and we recommend that these be accepted in part, taking account of amendments made to the objective as a result of addressing other submissions.⁶⁸
- 86. Policy 29.2.1.1 as notified read as follows:

Require that roading and the public transport and active transport networks are well connected and specifically designed to:

- a. enable an efficient public transport system;
- reduce travel distances and improve safety and convenience through discouraging single connection streets; and
- c. provide safe, attractive and practical walking and cycling routes between and within residential areas, public facilities and amenities, and employment centres, and to existing and planned public transport.

⁶⁵ Submission 2538

Submission 2465

⁶⁷ Submission 2457

⁶⁸ Submissions 2335, 2520, 2136, 2242, 2336, 2462, 2467, 2468, 2518, 2540, and 2593.

- 87. Queenstown Trails Trust⁶⁹ sought that subclause (c) of Policy 29.2.1.1 be amended by adding the word "convenient" so that the subclause reads:
 - c. Provide safe, attractive, convenient and practical walking and cycling routes between and within residential areas, public facilities and amenities, and employment centres, and to existing and planned public transport.
- 88. We agree with Ms Jones⁷⁰ that the policy already requires that transport networks be "well connected". Given that, we do not think a great deal turns on adding the word "convenient", and we recommend that the submission point be rejected.
- 89. NZTA (as with Objective 29.2.1) sought that the word "shared" be added to the third bullet point of the policy, which we take to mean subclause (c). However in this case we are of the view that including this word within a subclause which relates to walking and cycling routes and to public transport, would not add a great deal of value to its meaning. Accordingly we recommend that this part of their submission be rejected.
- 90. Real Journeys Group⁷¹ sought that the policy be amended to provide sufficient coach storage in and around the Queenstown Town Centre. Chapter 29 contains requirements for the provision of coach parking in association with large-scale visitor accommodation facilities⁷². Ms Jones recommended⁷³ that it would be appropriate to add a new policy under Objective 29.2.1 to address the submitter's concern, and also to provide support for a proposed rule (addressed later in these recommendations) providing specifically for the establishment of coach parks and parking in appropriate zones. The basis for this approach was to recognise coach travel as promoting shared transport, and allow for it off site in specified zones where the effects of on street parking would be acceptable. This new policy would read as follows:

Facilitate private coach transport as a form of large-scale shared transport, through enabling the establishment of off-site or non—accessory coach parking in specified zones and by allowing visitor accommodation activity to provide coach parking off-site.

- 91. We accept her reasoning and recommend that this part of these submissions be accepted in part. We recommend that the new policy be added to the end of the suite of policies following Objective 29.2.1, and be numbered 29.2.1.6.
- 92. Three other submissions on Policy 29.2.1.1 are to some extent related. Te Anau Developments Limited⁷⁴ sought that provision be made for the benefits of all forms of transport including those of private operators. Millennium and Copthorne Hotels⁷⁵ sought that the word "public" be

⁶⁹ Submission 2575

V Jones Section 42A Report, paragraph 11.5

⁷¹ Submissions 2466, 2492, 2494, and 2581

⁷² Rules 29.9.10, 29.9.15, 29.9.16, and 29.9.17

⁷³ V Jones, Section 42A Report, paragraph 12.7

⁷⁴ Submission 2494

⁷⁵ Submission 2448

removed from the policy, while W Cashmore⁷⁶ stated that the transport network as a whole should be efficient, not just the public transport network.

93. We consider that in broad terms, the amendments sought through these submissions are appropriate, result in the policy being better focused, and accordingly that the introduction to Policy 29.2.1.1 be reworded to read as follows:

Require that transport networks, including active transport networks, are well connected and specifically designed to:

- - -

- 94. Accordingly we recommend that these submissions be accepted in part.
- 95. Three submissions supporting Policy 29.2.1.1 were received⁷⁷, and we recommend these be accepted in part, taking account of amendments made in response to other submissions.
- 96. Policy 29.2.1.2 as notified stated as follows:

Recognise the importance of expanded public water ferry services as a key part of the transport network and enable this by providing for park-and-ride, public transport facilities, and the operation of public water ferry services.

- 97. Submissions on this policy were received from the JEA Group submissions and Real Journeys Group, and all shared a common theme of concern that the policy appeared to exclude the provision of private transport, in contrast to public transport. This issue has also been addressed in Section 2.2 above.
- 98. We note that the definition of a "public water ferry service" does not require that it be contracted to the Regional Council, only that it be accessible to the public and with some other qualifiers. It appears clear that the word "public" has been interpreted by the submitters is specifically excluding private providers.
- 99. We consider that the purpose of the policy is not to embrace all forms of water 'transport'. Ms Jones stated in her report that:

"I consider it is appropriate that the definition of public water ferry services does not include water transport systems that are primarily for sightseers as such trips do not contribute to achieving the Chapter 29 objectives relating to an integrated transport system and increased use of public transport in that they do not generally travel between key destination points that commuters and visitors would generally use; generally priced such that they do not provide a viable alternative to other modes of travel, and are not regular enough to provide a genuine commuter service".⁷⁸

100. We agree with this statement. As discussed earlier in these recommendations however, we do not consider that private services should be excluded, but that if they are to fall within the ambit

⁷⁶ Submission 2453

⁷⁷ Submissions 2520,2136 and 2242

V Jones Section 42A report, paragraph 11.27

of this policy they need to be providing a regular scheduled service available to the general public linking identified points of embarkation and disembarkation.

- 101. We have addressed this matter through an amended definition of "Public Water Ferry Service" which would include private providers who are providing a regularly scheduled service available to the general public. However we do not consider it is necessary, given such an amendment, to amend Policy 29.2.1.2. Given the amendment to the definition however, we recommend the submissions be accepted in part.
- 102. Three submissions⁷⁹ supported Policy 29.2.1.2 and we recommend that these be accepted.
- 103. Policy 29.2.1.3 as notified reads as follows:

Require high traffic generating activities and large-scale commercial activities, educational facilities, and community activities to contribute to the development of well-connected public and active transport networks and/or infrastructure.

- 104. There are two policies which address the issue of high traffic generating activities, these being 29.2.1.3, and 29.2.4.4. These policies, and the rule derived from them (Rule 29.4.10) attracted a significant number of submissions. During the course of the hearing, it became apparent that the two policies largely duplicated each other, and it was more logical for a policy on these activities (if it were to be included at all) to be incorporated under Objective 29.2.4 which deals with the effects of subdivision and land use on the transport network.
- 105. The deletion of Policy 29.2.1.3 was sought by the JEA Group submissions, and also by the Real Journeys Group. Amendments to the policy were sought by Ngai Tahu Property Group who sought that its scope be reduced⁸⁰; by the Ministry of Education⁸¹ and again by Ngai Tahu Property Group who sought clarification of the policy. It was supported by NZTA⁸².
- 106. On the basis that Policy 29.2.1.3 was a duplication of Policy 29.2.4.4, we recommend that it be deleted. We note that this duplication was also the subject of criticism raised in the evidence of Mr Wells on behalf of RCL Henley Downs Ltd⁸³. The matters raised in submissions with respect to this policy will be dealt with in our subsequent discussion of submissions on Policy 29.2.4.4. On this basis, we recommend that the submissions of the JEA Group submissions and Real Journeys Group be accepted, those of Ngai Tahu and the Ministry of Education accepted in part, and that of NZTA be rejected. As a consequence of this, subsequent Policies 29.2.1.4 onwards will require renumbering and we recommend accordingly.
- 107. Policy 29.2.1.4 as notified stated:

Provide a roading network within and at the edge of the Town Centre zones that supports these zones becoming safe, high-quality pedestrian dominant places and enable the function of such roads to change over time.

⁷⁹ Submissions 2462, 2468 and 2538

Submission 2335

Submission 2151

⁸² Submission 2538

⁸³ Submission 2465

- 108. The JEA Group submissions and Real Journeys Group sought that the words "high quality pedestrian dominated places" be replaced with the word "multimodal". We note that the parent objective (29.2.1) for this policy calls for providing for all transport modes but also seeks to reduce dependency on private motor vehicles and reducing the dominance and congestion of vehicles in the Town Centre zones.
- 109. We note that the policy is specific to town centres, not the district as a whole. It is apparent that congestion is an issue in town centres, and that the substitution of the word "multimodal" would simply perpetuate a business as usual model, and exacerbate traffic congestion issues over time. The inevitable increase in vehicle use that would flow from provision for transport on a multimodal basis would detract from the amenity of town centres as places to visit and enjoy. However we do have some concerns with the words "..... at the edge of the Town Centre zones..." where the roading network is likely to remain multimodal in nature. These words also appear to go somewhat beyond the outcome anticipated under Objective 29.2.1.
- 110. Accordingly, we recommend that the submission points be accepted in part so that notified Policy 29.2.1.4 (renumbered 29.2.1.3) reads as follows:

Provide a roading network within the Town Centre zones that supports the zones becoming safe, high-quality pedestrian dominant places and enable the function of such roads to change over time.

- 111. Four submissions were received in support⁸⁴ of notified Policy 29.2.1.4, and we recommend these be accepted in part, having regard to the amendment outlined above in response to other submissions.
- 112. Policy 29.2.1.5 as notified read as follows:

Acknowledge the potential need to establish new public transport corridors off existing roads in the future, particularly between Frankton and Queenstown Town Centre.

- 113. Queenstown Lakes District Council lodged a submission⁸⁵ requesting a minor wording amendment to achieve greater clarity. The relief sought was to simply replace the word "off" with the word "beyond". We agree this improves the wording of the Policy, and accordingly recommend that the submission be accepted.
- 114. A submission supporting Policy 29.2.1.5 (renumbered 29.2.1.4) was received from NZTA⁸⁶. Notwithstanding the very minor wording change made to the policy, we recommend that the submission be accepted.
- 115. Queenstown Lakes District Council requested⁸⁷ that a new policy be added under Objective 29.2.1 to enable and encourage the provision of electric vehicle charging points. The only

⁸⁴ Submissions 2335, 2493, 2336 and

Submission 2239

⁸⁶ Submission 2538

Submission 2239

further submission on this policy was one in support from NZTA. The wording of the policy proposed by Ms Jones was as follows:

Enable and encourage the provision of electric vehicle (EV) charging points/parking spaces within non-accessory parking, within roads where appropriate, as part of Park and Ride, and in association with accessory parking related to High Traffic Generating Activities.

- 116. We note that the proposed policy does not attempt to make such provision mandatory with the provision of accessory parking upon development. We make this observation now, as it becomes an issue later in the submissions considered as part of these recommendations. We consider the policy is a positive if cautious step, towards promoting sustainable transport, and accordingly recommend that the submission be accepted, and be numbered as Policy 29.2.1.5.
- 117. The Queenstown Trails Trust⁸⁸ requested the addition of a new policy promoting public access and well-being, and the development of cycling trail networks, and encourage the expansion of a public trail network within and connecting to the Wakatipu Basin. We consider that the intent of this request is already substantially addressed through Policy 29.2.1.1(c) and Objective 29.2.4, and for these reasons we recommend that the submission be rejected.

5.2 Objective 29.2.2 and Policies

118. Objective 29.2.2 as notified read as follows:

Objective – Parking, loading, access, and on-site manoeuvring that are consistent with the character, scale, intensity, and location of the zone and contributes toward:

- providing a safe and efficient transport network;
- compact urban growth;
- economic development;
- facilitating an increase in walking and cycling; and
- achieving the level of residential amenity and quality of urban design anticipated in the zone.
- 119. RCL Henley Downs Ltd⁸⁹ lodged a submission seeking that the Council "better distil the objectives and policies to ensure consistency" while Paterson Pitts (Wanaka)⁹⁰ sought that the Council "simplify the drafting of objectives 29.2.1, 29.2.2 and 29.2.4".
- 120. As addressed earlier in our recommendations on Objective 29.2.1, the submitters did not provide a substitute set of objectives and policies, or clarify how these provisions could be 'distilled' or simplified. They did raise more specific matters on individual provisions which are addressed elsewhere in these recommendations. We recommend that these submissions be rejected.

⁸⁸ Submission 2575

⁸⁹ Submission 2465

⁹⁰ Submission 2457

121. Reavers New Zealand Limited⁹¹ and C and J Properties Ltd⁹² both sought amendments to Objective 29.2.2 to refer to the 'facilitation of the use of public transport'. Ms Jones advised that such an amendment would accord with the contents of notified policies in Chapter 29, and we agree this would provide a better alignment with these provisions, particularly the suite of policies associated with Objective 29.2.2 itself. We recommend that these submissions be accepted, and that the fourth bullet point of the objective be amended to read:

facilitating an increase in walking and cycling and the use of public transport; and ...

- 122. Four submissions⁹³ were received in support of Objective 29.2.2, and taking account of the amendment to the fourth bullet point of the objective as described above, we recommend that these be accepted in part.
- 123. Policy 29.2.2.1 is a multifaceted provision addressing parking spaces, queueing spaces, access and loading spaces. As notified, it read as follows:

Manage the number, location, type and design of parking spaces, queuing space, access and loading space in a manner that:

- is safe and efficient for all transport modes and users, including those with restricted mobility, and particularly in relation to facilities such as hospitals, educational facilities, and day care facilities;
- b. is compatible with the classification of the road by:
 - (i) ensuring that accesses and new intersections are appropriately located and designed and do not discourage walking and cycling;
 - (ii) avoiding heavy vehicles reversing off or onto any roads; and
 - (iii) ensuring that sufficient manoeuvring space, or an alternative solution such as a turntable or car stacker, is provided to avoid reversing on or off roads in situations where it will compromise the effective, efficient and safe operation of roads.
- c. contributes to an increased uptake in public transport, cycling, and walking in locations where such alternative travel modes either exist; are identified on any Council active transport network plan or public transport network plan; or are proposed as part of the subdivision, use or development.
- d. provides sufficient parking and loading spaces to meet the expected needs of specific landuse activities in order to minimise congestion and visual amenity effects, particularly in areas that are not well connected by public or active transport networks and are not identified on any Council active or public transport network plans;
- e. is compatible with the character and amenity of the surrounding environment, noting that exceptions to the design standards may be acceptable in special character areas and historic management areas; and
- f. avoids or mitigates adverse effects on the amenity of the streetscape and adjoining sites.

⁹¹ Submission 2467

⁹² Submission 2518

⁹³ Submissions 2335, 2493, 2136 and 2336

- 124. Nona James⁹⁴ submitted in opposition to subclauses (d) and (e) of Policy 29.2.2.1. We understand, from the various submission points she has made, that her concerns primarily relate to reductions in parking requirements, particularly as they affect proposed medium density residential zoned areas. This matter is addressed later in these recommendations. We are uncertain however why she has opposed these two particular subclauses, and she did not attend the hearing to expand on her concerns⁹⁵. We recommend that the submissions be rejected.
- 125. NZTA⁹⁶ sought that Policy 29.2.2.1 be amended to include parking pricing. Parking pricing is already used as a tool to restrict long duration parking in Central Queenstown, and although not implemented through the PDP, is nevertheless one of the tools for managing parking demand. We recommend that this part of the submission be accepted, and that the introductory paragraph to Policy 29.2.2.1 be amended to read:

Manage the number, pricing, location, type and design of parking spaces.......

- 126. FENZ⁹⁷ sought that the policy be amended to provide for adequate access for emergency vehicles. Ms Jones advised⁹⁸ that the relief sought aligned with the Code of Practice for Land Development and Subdivision 2015, and notified Policy 29.2.3.1 and Rule 29.5.14. We recommend that the submission be accepted, and that a new clause (h) be added to Policy 29.2.2.1 reading as follows:
 - Provides adequate vehicle access width and manoeuvring for all emergency vehicles.
- 127. Public Health South⁹⁹ sought that the policy be strengthened to recognise the need to improve safety for walking and cycling. We consider an amendment to this effect would be appropriate with respect to clause (b)(i) as it makes the provision more comprehensive. We recommend that the submission be accepted, and that subclause (i) be amended to read as follows:
 - (i) ensuring that accesses and new intersections are appropriately located and designed and do not discourage walking and cycling, or result in unsafe conditions for pedestrians or cyclists;

...

128. The JEA Group¹⁰⁰ submissions and Real Journeys Group¹⁰¹ submitted that Policy 29.2.2.1 was contradictory, and it was unclear whether the policy framework was intended to address demand for parking, or was influenced by other factors. Concerns were also expressed as to how parking provision would help reduce congestion.

⁹⁴ Submission 2238

We note that Ms James tabled a statement of evidence in Stream 15, but it related entirely to matters dealt with in Report 19.2 (Visitor Accommodation)

⁹⁶ Submission 2538

⁹⁷ Submission 2660

⁹⁸ V Jones, Section 42A Report, paragraph 13.2

⁹⁹ Submission 2040

¹⁰⁰ Submissions 2448, 2453, 2465, 2474, 2552, 2560, 2590 and 2601

¹⁰¹ Submissions 2466, 2492, 2494 and 2581

- 129. Ms Jones proposed that the Council strategy be more clearly articulated by clarifying that in locations that are less accessible, and where the cost of providing parking is not as high, the amount of parking provided on-site should generally meet demand. Conversely in areas which are accessible by alternative modes of transport, and where there is high pedestrian traffic, high density development, and high levels of amenity, parking requirements can be relaxed. She also contended that further amendments were appropriate whereby high traffic generating activities could provide less parking than the minimum requirements, and that on street parking associated with non-residential uses be avoided where it would adversely affect residential amenity or traffic safety. ¹⁰²
- 130. On this basis, she proposed amendments to Policies 29.2.2.1, 29.2.2.3, 29.2.2.5 and 29.2.2.6. She also proposed amendments to Objective 29.2.4 and associated policies as discussed later in these recommendations. Returning to Policy 29.2.2.1, we accept her recommendation that subclause (d) be amended to read as follows:
 - d. provides sufficient parking spaces to meet parking demand in areas that are not well connected by public or active transport networks and are not identified on any Council active or public transport network plans.
- 131. With this recommended amendment, it is proposed that the submissions be accepted in part.
- 132. Seven submissions were made in support of Policy 29.2.2.1¹⁰³, and we recommend that these be accepted in part having regard to amendments made to satisfy other submissions. Ngai Tahu Properties supported Policy 29.2.2.1 (c) and we recommend that this submission be accepted.
- 133. Ngai Tahu Property Ltd¹⁰⁴ opposed Policy 29.2.2.2 having application in the Town Centre Zones. The policy as notified stated:
 - Discourage accessory parking in the Town Centre zones in order to support the growth, intensification, and improved pedestrian amenity of the zones.
- 134. We disagree with the relief sought in this submission on the basis that the provision of such parking can result in adverse amenity effects associated with parking areas, and because it encourages traffic movement into town centres in circumstances where parking may be better provided for on the periphery of the town centre or elsewhere in urban areas. Submissions in support of the policy were received from NZTA¹⁰⁵ and C and J Properties Ltd¹⁰⁶, and we recommend these be accepted.
- 135. Policy 29.2.2.3 as notified stated as follows:

Enable a lower rate of accessory parking to be provided for residential flats district wide, and for residential activity in the Town Centre, Business Mixed Use, High Density Residential, and

V Jones, Section 42A Report, paragraph 12.4

¹⁰³ Submissions 2493, 2518, 2136, 2194, 2195, 2467 and Submission 2478

Submission 2336

Submission 2538

Submission 2518

Medium Density Residential zones compared to other zones to support intensification and in recognition of the accessibility and anticipated density of the zones.

- 136. The JEA Group submissions sought that the policy be deleted and that the matters raised within it could be addressed through other policies. Real Journeys Limited¹⁰⁷ sought that Policy 29.2.2.3 be amended to provide for lower amounts of accessory parking without qualification. Nona James¹⁰⁸ opposed the policy, consistent with her contention that it was inappropriate to reduce the level of parking as signalled for some areas under Chapter 29. Patterson Pitts¹⁰⁹ sought that the words "residential flats district wide" be deleted. Finally, GRB Limited sought that the policy better account for proximity to town centres, and the opportunity for walking and cycling.
- 137. Ms Jones recommended that the policy be clarified to explain the policy background as to why it was proposed that certain zones have lower parking requirements than others. She noted that Policy 29.2.2.5 was the provision which addressed circumstances where it may be appropriate to breach minimum parking requirements.
- 138. We consider that it is not appropriate that the policy apply across all zones. In particular, we were aware that in some areas where alternative transport options were limited or non-existent (e.g. the BMUZ Zone in Wanaka) it was readily apparent that there were significant on street parking issues. Ms Jones informed us that "....in most instances the MPR's included in Chapter 29 have not been reduced to the extent that Mr Crosswell and his colleagues could support (compared to the operative MPR's)". 110 We were concerned that some of the evidence presented by Mr Crosswell failed to adequately take the context of such particular areas into account.
- 139. In her reply evidence, Ms Jones addressed concerns that had been raised by the Hearings Panel with respect to parking standards. She insisted that the expert advice received from Mr Crosswell and his colleagues was carefully considered against the local context. She helpfully summarised that changes were made to Chapter 29¹¹¹:
 - a. to reduce the residential and visitor accommodation minimum parking requirements in the most accessible residential zones;
 - b. to not expand nil minimum parking requirements or maximum parking requirements beyond those areas where they currently apply in the ODP;
 - to amend the visitor accommodation minimum parking requirements in a manner that is relative to the changes that have been made for residential minimum parking requirements in the more accessible zones;
 - d. to reduce the minimum parking requirements for industrial and warehousing activity; and
 - e. to generally retain the minimum parking requirements for all other activities as per the ODP based on consideration of the Technical Paper entitled Parking Advice August 2017 and other district plan parking standards.

Submission 2466

Submission 2238

Submission 2457

V Jones, Reply Evidence, paragraph 6.5.

¹¹¹ Ibid

- 140. We agree with the broad principle that the rate of parking should be linked to location, and in particular the availability or otherwise of alternative transport options to that extent we support the changes summarised under (a) and (c) above. As noted in our discussion on Policy 29.2.2.1, we consider that the policy needs to be clarified to emphasise this point more clearly. We recommend that the JEA Group submissions and those from Real Journeys Limited be rejected, and those of Patterson Pitts and GRB Limited be accepted in part.
- 141. Other submissions sought less wide ranging amendments. GRB¹¹² sought that the policy be amended to make specific reference to worker accommodation in the BMUZ. While we support in principle the submitter's promotion of worker accommodation needs, we do not consider there is any identified basis for differentiating parking standards between worker accommodation and other residential accommodation. We recommend that this part of the submission be rejected. There was no evidence in support of Nona Jones' submission, and we recommend that it be rejected (but with possible qualification with respect to the BMUZ).
- 142. Henley Downs Farm Holdings Ltd¹¹³ and Darby Planning LP¹¹⁴ sought that Policy 29.2.2.3 be amended to include the Jacks Point Zone Village Activity Area. We recommend that the submission be accepted, and the Jacks Point Village area be incorporated within the ambit of the policy.
- 143. We recommend that Policy 29.2.2.3 be amended to read as follows:

Require that a lower amount of accessory parking be provided for residential flats district wide, and for residential and visitor accommodation activity in the Town Centre, Local Shopping Centre, High Density Residential, and Medium Density Residential zones and in the Jacks Point Village Area of the Jacks Point Zone compared to other zones, in order to:

- a. support intensification and increased walking, cycling and public transport use, and
- b. in recognition of the land values, high pedestrian flows, amenity, accessibility and existing and anticipated density of these zones.
- 144. Policy 29.2.2.4 as notified read as follows:
- 145. Enable some of the parking required for residential and visitor accommodation activities to be provided off site provided it is located in close proximity to the activity and is secured through legal agreements.
- 146. Ngai Tahu Property Ltd lodged a submission on Rule 29.5.2 seeking that off-site parking provision was appropriate within the Business Mixed Use Zone. We agree that this flexibility would be appropriate bearing in mind it is not providing an exclusion from providing parking, but simply the ability to provide such parking off-site. We recommend that Policy 29.2.2.4 be reworded to read as follows:

Enable some of the parking required for residential and visitor accommodation activities and for all activities in the Business Mixed Use Zone to be provided off site, provided it is located in

Submission 2136

Submission 2381

Submission 2376

close proximity to any residential or visitor accommodation activity it is associated with, and secured through legal agreements.

- 147. Only two submissions¹¹⁵ were lodged directly on Policy 29.2.2.4, both in support. We recommend that they be accepted in part.
- 148. Policy 29.2.2.5 as notified read as follows:

Enable a reduction in the number of car parking spaces required only where:

- a. the function of the surrounding transport network and amenity of the surrounding environment will not be adversely affected; and/or
- b. there is good accessibility by active and public transport and the activity is designed to encourage public and active transport use; and/or
- c. The characteristics of the activity or the site justify less parking.
- 149. Nona James¹¹⁶, opposed this policy as part of a range of submission points opposing provision for reduced parking requirements generally. Ngai Tahu Properties¹¹⁷ sought the policy be amended to take the location of a property into account.
- 150. The JEA Group submissions, and Real Journeys Group sought that the word "only" be removed from the policy. This relief was also supported in submissions by Reaver's New Zealand¹¹⁸ and C and J Properties¹¹⁹.
- 151. We do not support the removal of the word "only" as that would largely render the application of the policy meaningless, but we accept that there needs to be amendments which allow for a case to be made where a reduction in the minimum parking requirements would be appropriate. Rather than removing the word "only" we consider it would be better to amend the subclauses of the policy to set out circumstances where a reduction is appropriate. On this basis, we considered the relief sought by these submitters should be accepted in part. We also agree with Ms Jones¹²⁰ that an additional clause be added to the policy with respect to the provision of shared/reciprocal parking raised in the submission of Ngai Tahu Properties. We consider that some flexibility has to be provided in circumstances where full parking provision is not required in the circumstances relevant to a particular site, and for this reason we recommend rejecting the submission of Nona Jones.
- 152. Accordingly, we recommend that Policy 29.2.2.5 be reworded to read as follows:

Enable a reduction in the minimum number of car parking spaces required only where:

 there will be a positive or no more than minor adverse effect on the function of the surrounding transport network and the amenity of the surrounding environment and/or;

Submission 2336

Submissions 2493 and 2336

Submission 2238

Submission 2467

Submission 2518

V Jones, Section 42A Report, paragraph 12.17

- b. there is good accessibility by active and/or public transport and the activity is designed to encourage public and/or active transport use and projected demand can be demonstrated to be lower than the minimum required by the rules; and/or;
- c. the characteristics of the activity or the site justify a lower parking requirement and projected demand can be demonstrated to be lower than the minimum required by the rules and/or;
- d. there is an ability for shared or reciprocal parking arrangements to meet on-site car parking demand at all times and demand can be demonstrated to be lower than the minimum required by the rules.
- 153. Policy 29.2.2.6 is a policy framework for non-accessory parking, excluding off-site parking, and sets out the circumstances in which provision is made for non-accessory parking.
- 154. One submission was received on this policy from NZTA¹²¹ seeking provision for parking pricing to be incorporated into the policy, consistent with the relief sought on Policy 29.2.2.1 by this submitter. We recommend that the submission be accepted, and that subclause (b) of Policy 29.2.2.6 be amended to read:
 - There is an existing or projected undersupply of parking to service the locality and providing additional parking and the pricing of that parking will not undermine the success of public transport systems or discourage people from walking or cycling;

. . . .

- 155. The only direct submission made on Policy 29.2.2.7 was one in support from NZTA. We recommend that this submission be accepted in part.
- 156. Policies 29.2.2.8 and 29.2.2.9 relate to provision for 'Park and Ride'. These policies each contain four subclauses specifying the requirements for establishing such facilities (for example subclause (a) requires that they be convenient to users). Real Journeys Group proposed that the two policies be amalgamated.
- 157. We consider that the relief sought is appropriate, because the two policies are closely related, and have overlapping criteria for the establishment of park-and-ride facilities, public transport facilities, and non-accessory parking. Policy 29.2.2.8 begins by stating "require Park and Ride and public transport facilities to be located and designed in a manner that", while Policy 29.2.2.9 begins with the words "require Park and Ride, public transport facilities, and non-accessory parking to be designed, managed, and operate in a manner that….".
- 158. We recommend that the submissions be accepted. A consequence of this is that criteria (a) to (d) under Policy 29.2.2.8 are combined with criteria (e) to (h) under former Policy 29.2.2.9 with respect to park and ride and public transport facilities. An additional submission was received from NZTA¹²² supporting both policies, and given that their content essentially remains unchanged, we recommend that their submission be accepted. However this leaves the issue of how non-accessory parking and off-site parking facilities should be addressed, as the policy criteria for these facilities was included under notified Policy 29.2.2.9.

Submission 2538

Submission 2538

159. Policy 29.2.2.10 as notified sought to encourage off-site parking facilities to be designed, managed, and operated *in the manner outlined in Policy 29.2.2.9*. It read:

Encourage off-site parking facilities to be designed, managed, and operated in the manner outlined in Policy 29.2.2.9.

160. This results in notified Policy 29.2.2.10 overlapping with 29.2.2.9. As a consequence of our recommended amalgamation of Policies 29.2.2.8 and 29.2.2.9 so that these deal with park-and-ride and public transport facilities, we recommend Policy 29.2.2.10 be recast as a standalone policy (to be renumbered 29.2.2.9) specifically addressing the issue of non-accessory parking and off-site parking facilities. While this adds an element of repetition, we consider it is preferable to the somewhat muddled approach in Chapter 29 as notified, whereby notified Policy 29.2.2.10 cross-references to the preceding policy. We therefore recommend that notified Policy 29.2.2.10 be reworded to include the policy criteria under old Policy 29.2.2.9. Notified policies 29.2.2.8 and 29.2.2.9 are now renumbered as 29.2.2.8, and notified policy 29.2.2.10 is renumbered as 29.2.2.9. We recommend this latter policy read as follows:

Non-accessory parking and off-site parking facilities are to be designed, managed and operated in a manner that:

- a. makes it accessible and safe for users, including pedestrians and cyclists within and beyond the facility;
- b. provides an integrated and attractive interface between the facility and adjacent streets and public open spaces;
- c. mitigates effects on the residential amenity of adjoining properties, including effects from noise, vehicle emissions and visual effects; and
- d. minimises adverse effects on the operation of the transport network.
- 161. Two submissions were received on notified Policy 29.2.2.10: one being from John Barlow¹²³ who submitted that the weak test under the word "encourage" be replaced by the directive word "require". Given the amendments proposed, we recommend that the submission of John Barlow be accepted in part. Ngai Tahu Properties and Ngai Tahu Justice Holdings Ltd¹²⁴ supported the policy and we recommend that their submission be accepted in part.
- 162. Policy 29.2.2.11 as notified called for the prioritisation of pedestrian movement, safety, and amenity in Town Centre Zones. Only one submission was received on this policy, that being in support from NZTA.¹²⁵ We recommend that the submission point be accepted. As a consequence of our recommended amalgamation of Policies 29.2.2.8 and 29.2.2.9, this policy is renumbered as 29.2.2.10.
- 163. Policy 29.2.2.12 as notified stated:

Mitigate the effects on safety and efficiency arising from the location, number, width, and design of vehicle crossings and accesses, particularly in close proximity to intersections and adjoining the State Highway, while not unreasonably preventing development and intensification.

Submission 2563

Submission 2335

Submission 2538

- 164. This policy was the subject of submissions from the JEA Group submissions, and from Real Journeys Group. The submitters sought that the policy be further qualified by adding a reference that achieving the policy should not be at the expense of good amenity outcomes (e.g. poor site layouts as a result of the required location of a vehicle access point). NZTA ¹²⁶ took a contrasting position, requesting that the policy be recast from mitigating adverse effects to avoiding them.
- 165. We acknowledge there may be circumstances where the achievement of a standard under this policy may result in a substandard design outcome, but we consider this is already addressed under Policy 29.2.2.1 (f) and (g) and in the wording of Policy 29.2.2.12 itself when it makes reference to "not unreasonably preventing development and intensification". We also note that as a result of our recommendations, urban design factors will be able to be taken into account in considering breaches of notified Rules 29.5.14 and 29.5.22. We consider an appropriate balance has to be struck in circumstances where traffic safety and efficiency, and the quality of adjoining site development are being considered typically we would expect for example, that on a heavily trafficked road, traffic safety and efficiency is likely to outweigh other factors. We recommend that the policy be unchanged in this respect and that the submissions be rejected.
- 166. The Oil Companies¹²⁷ submitted in support of Policy 29.2.1.12. We recommend that the submissions be accepted. This policy is renumbered as 29.2.1.11.

5.3 Objective 29.2.3 and Policies

167. Objective 29.2.3 as notified stated as follows:

Objective – Roads that facilitate continued growth, are safe and efficient for all users and modes transport (sic), and are compatible with the level of amenity anticipated in the adjoining zones.

- 168. Active Transport Wanaka¹²⁸ (as with Objective 29.2.1) sought that the Active Transport Wanaka Planning Maps be referred to in the within or under the objective. We agree, but as we were advised that these plans had not yet been completed at the time of making these recommendations. However, we recommend that the Council incorporate these plans by way of a Variation to Chapter 29 in Stage 3 of the PDP review.
- 169. Aurora Energy¹²⁹ sought that the policy make reference to 'linear infrastructure'. We note that Policy 29.2.3.4 already specifically addresses this issue, and no change is required to the objective itself. We recommend that the submission be rejected. NZTA¹³⁰ supported the objective, and we recommend the submission be accepted.
- 170. Policy 29.2.3.1 as notified stated as follows:

Submission 2538

Submission 2489

Submission 2078

Submission 2508

Submission 2538

Require, as a minimum, that roads be designed in accordance with Section 3 and Appendices E and F of the QLDC Land Development and Subdivision Code of Practice (2015).

- 171. The JEA Group submissions, and Real Journeys Group, were concerned with the inflexibility of the policy and suggested that the introduction to the policy read "encourage roads to be designed.....". Similar concerns were expressed by Clark Fortune McDonald and Associates¹³¹ who opposed the policy; while Darby Planning LP¹³² sought alternative wording to allow circumstances where a lesser standard of road design is appropriate; while Henley Downs Farm Holdings¹³³ requested that the policy be replaced with a policy provision simply requiring the adoption of the QLDC Land Development and Subdivision Code of Practice (2015).
- 172. As notified, the policy provided little or no scope for flexibility. Ms Jones informed us that Table 3.2 of the Code prescribes minimum widths, grades and the provision of parking, loading and shoulders for various types of roads and accessways. She recommended that the policy be reworded to confine reference to Table 3.2 and provide for departures from the standards where the effects of compliance are no more than minor. We prefer this option to adopting wording like "encourage" as this is a very nebulous term, and provides no regulatory guidance. We recommend that Policy 29.2.3.1 be reworded to read as follows:

Establish design standards for roads and accesses, including those in Table 3.2 of the QLDC Land Development and Subdivision Code of Practice (2018), and require adherence to those standards unless it can be demonstrated that the effects of the proposed design on the active and public transport networks, amenity values, urban design, landscape values, and the efficiency and safety and of the roading network, are no more than minor.

- 173. Given that these amendments go at least some way towards meeting the concerns of the submitters, we recommend that the submissions be accepted in part, except those seeking the adoption of the word "encourage". Before leaving this topic however, we note that one submitter¹³⁴ also opposed clause 29.3.2.1 (Advice Notes) which made reference to the CoP 2015. As a consequential amendment this will need to refer to the 2018 version.
- 174. There were no submissions on Policy 29.2.3.2 and we recommend it be adopted as notified.
- 175. Policy 29.2.3.3 related to the design, location, and construction of new roads and contained five subclauses. The Ministry of Education¹³⁵ sought an amendment to subclause (e) which required that the design, location and construction of new roads be undertaken in a manner that:
 - e. provides sufficient space and facilities to promote safe walking, cycling and public transport, road (sic) to the extent that it is relevant given the location and design function of the road.
- 176. The submitter identified an error in the drafting of the clause. We recommend that the submission be accepted, and the word "road" be deleted.

Submission 2297

Submission 2376

Submission 2381

Submission 2297

Submission 2151

- 177. Patterson Pitts (Wanaka)¹³⁶ submitted on Policy 29.2.3.3 requesting that the Council's active and public plan be shown on the planning maps. This is similar to the relief sought by Active Transport Wanaka with respect to Objectives 29.2.1 and 29.2.3.¹³⁷ As previously noted, given these plans were not complete at the time of the hearings, we have recommended that the Council undertake a Variation to Chapter 29 as part of Stage 3 of the review of the PDP.
- 178. NZTA submitted in support of Policy 29.2.3.3 and we recommend that this submission point be accepted.
- 179. Policy 29.2.3.4 as notified stated as follows:

Provide for services and new linear infrastructure to be located within road corridors and, where practicable, within the road reserve adjacent to the carriageway.

180. The JEA Group submissions sought a new definition be added to the PDP of what was meant by "linear infrastructure". This term applies within Policy 29.2.3.4 as notified, and relates to utilities constructed within road corridors. Ms Jones was of the view that for the purposes of Chapter 29 Transport, the term was largely superfluous with respect to transport, and was more relevant to the provision of utilities under Chapter 30. She recommended instead that the wording of the policy be amended to be consistent with Chapter 30, and we concur with her recommendation. Accordingly, we recommend that this submission be accepted and Policy 29.2.3.4 be amended to read as follows:

Provide for services and new linear network utilities to be located within road corridors and where practicable within the road reserve adjacent to the carriageway in a manner consistent with the provisions of Chapter 30.

- 181. Aurora Energy¹³⁸ and Federated Farmers of New Zealand¹³⁹ supported Policy 29.2.3.4, and we recommend that their submissions be accepted in part, having regard to the amendment made to satisfy other submissions.
- 182. Policy 29.2.3.5 provided for the allocation of space within the road corridor for different modes of transport. The only submission was one in support from NZTA¹⁴⁰ and we recommend the submission be accepted.
- 183. Policy 29.2.3.6 as notified stated as follows:

Provide for public amenities within the road in recognition that the road provides an important and valuable public open space for the community which, when well designed, encourages human interaction and enrichens (sic) the social and cultural well-being of the community.

Submission 2457

Submission 2078

Submission 2508

Submission 2540

Submission 2538

- 184. Submissions on this policy were received from the JEA Group submissions and from Real Journeys Group who considered that the policy was unnecessary, or that it may be used to require developers to contribute such facilities. While it is not a policy that holds a central place among the objectives and policies of Chapter 29, it does provide a policy framework for facilities that are provided within the road reserve from time to time. With respect to the concern that there may be some implied obligation on developers, we agree with Ms Jones suggestion that the words "provide for" at the start of the policy be replaced by the word "enable". Although the submitters sought rejection of the policy, we recommend that the submissions be accepted in part as a result of the amendment.
- 185. Policy 29.2.3.7 provided that the incorporation of trees and vegetation within new roads be subject to road safety and operational requirements. Real Journeys Group sought that the establishment of trees and vegetation within roads be supported. Although the submissions did not appear to be on this specific policy, we consider it gives effect to the relief that is sought, and on this basis we recommend that the submissions be accepted in part.

5.4 Objective 29.2.4 and Policies

186. Objective 29.2.4 as notified stated as follows:

Objective – An integrated approach to managing subdivision, land use, and the transport network in a manner that:

- supports improvements to active and public transport networks;
- increases the use of active and public transport networks
- reduces traffic generation;
- manages the effects of the transport network on adjoining land uses and the effects of adjoining land uses on the transport network.
- 187. Aurora Energy Ltd ¹⁴¹ sought an amendment to the objective to emphasise opportunities to utilise the roading network to develop infrastructure efficiently. This appears to relate to linear infrastructure such as that provided by the submitter. The objective is about the integration of land use and transport, rather than the provision of utilities. We consider that this matter has already been addressed through Policy 29.2.3.4 and accordingly recommend that the submission be rejected.
- 188. Ngai Tahu Property Ltd and Ngai Tahu Justice Holdings¹⁴² and Ngai Tahu Property Ltd¹⁴³ have lodged a submission that the second bullet point be amended to promote increases in the use of active and public transport networks. NZTA¹⁴⁴, consistent with other submission points, sought that the objective make reference to shared transport.
- 189. We agree with the submitters that it is appropriate to promote an increase in the use of public and active transport (which is supported in the policy framework), and to promote shared

Submission 2508

Submission 2335

Submission 2336

Submission 2538

transport. Accordingly, we recommend that these submissions be accepted and that the second subclause of the objective be amended to read:

...

 $promotes \ an \ increase \ in \ the \ use \ of \ active \ and \ public \ transport \ networks \ and \ shared \ transport;$

٠..

- 190. Patterson Pitts¹⁴⁵ sought that as part of objective 29.2.4, the Council develop an integrated transport strategy for Wanaka. While such an exercise may well be desirable, at this point the priority to be given to such a policy, and how it would be incorporated into overall transport framework for the District has not been established. We recommend that the submission point be rejected.
- 191. Four submissions¹⁴⁶ were received in support of Objective 29.2.4, and given only minor changes are proposed to the wording of the objective, we recommend these be accepted.
- 192. Policy 29.2.4.1 as notified reads as follows:

Avoid commercial activities and home occupations in residential areas that result in cars being parked either on site or on roads in a manner or at a scale that will adversely affect residential amenity or the safety of the transport network. This includes the storage of business-related vehicles and rental vehicles and other vehicles being parked on streets adjoining the residential zones when not in use.

- 193. The JEA group submissions and Real Journeys Group have sought that the policy be deleted or that the introductory word "avoid" be replaced by the word "manage". The use of the word "avoid" effectively implies a prohibition on the activity subject to the policy; conversely the use of the word "manage" renders the policy directionless, because it implies a wide range of possible outcomes.
- 194. We consider it is important that the original intent of the policy be respected, in order to ensure residential amenity is maintained to ensure residential streets do not become dominated by commercial parking, but that some flexibility be provided. We recommend that the submissions be accepted in part, and the policy be reworded as follows:

That vehicle storage and parking in association with commercial activities and home occupations in residential zones be restricted to prevent adverse effects on residential amenity or the safety of the transport network. This includes restricting the storage of business-related vehicles, rental vehicles and other vehicles being parked on streets adjoining the residential zones when not in use.

195. Three submissions were received in support of the policy¹⁴⁷, and we recommend these be accepted in part, having regard to the amendment made to the policy to satisfy other submissions.

Submission 2457

¹⁴⁶ Submissions 2520, 2151, 2467 and 2040

¹⁴⁷ Submissions 2381, 2376 and 2538

196. There was one submission lodged on Policy 29.2.4.2 (incorrectly allocated to Policy 29.2.4.3). Real Journeys Group sought that the policy allow lower levels of accessory parking set out in Table 29.5 where demand can be shown to be lower and/or where initiatives to encourage alternative travel methods or travel are proposed. As notified, the policy read as follows:

Ensure that commercial and industrial activities that are known to require storage space for large numbers of vehicles provide adequate vehicle parking either onsite or in an offsite car park and do not store vehicles on roads.

- 197. The submission appears to raise issues that are unrelated to the intent of this policy, and which are addressed elsewhere in these recommendations. We recommend that this submission be rejected.
- 198. Policy 29.2.4.3 sought to promote the uptake of public and active transport by requiring large-scale commercial, health, community, and educational activities to provide bicycle parking, and associated facilities while acknowledging that such provision may be unnecessary in some instances due to the specific nature or location of the activity. Submissions in support of the policy were received from the Ministry of Education¹⁴⁸, and NZTA¹⁴⁹, and we recommend that these be accepted.
- 199. Policy 29.2.4.4 related to the effects of high trip generating activities on the transport network, and the policy attracted a significant number of submissions, although not to the extent of its companion rule 29.4.10. The Policy as notified stated as follows:

Avoid or mitigate the adverse effects of high trip generating activities on the transport network by assessing the location, design, and the methods proposed to limit increased traffic generation and promote the uptake of public and active transport, including by:

- a. demonstrating how they will help reduce private car travel and encourage people to walk, cycle, or travel by public transport, including by:
- b. preparing travel plans containing travel demand management techniques and considering lower rates of accessory parking;
- c. contributing toward well-connected public and active transport infrastructure or, where planning for such infrastructure is not sufficiently advanced, providing space for such infrastructure to be installed in the future;
- d. providing public transport stops located and spaced in order to provide safe and efficient access to pedestrians who are likely to use each stop; and
- e. providing less accessory parking than is required by Table 29.5 in conjunction with proposing other initiatives to encourage alternative modes of travel.
- 200. Ngai Tahu Properties and Ngai Tahu Justice Holdings Ltd ¹⁵⁰ sought that the introduction to the policy be amended as follows:

Submission 2151

Submission 2538

Submission 2335

Avoid or mitigate the adverse effects of high trip generating activities on the transport network by taking into account the location, design, and the methods proposed to limit increased traffic generation and promote the uptake of public and active transport. These methods may include (but not be limited to):

...

- 201. Ngai Tahu Property Ltd ¹⁵¹ lodged a very similar submission and also sought the removal of clause (d). NZTA¹⁵², as with its other submissions, sought that reference be made in the policy to shared transport.
- 202. The JEA Group submissions and Real Journeys Group sought that the policy be deleted or allow lower levels of accessory parking than set out in Table 29.5 where demand can be shown to be lower and/or where initiatives to encourage alternative travel methods or travel are proposed (or similar).
- 203. Concerns were raised with this policy, particularly by Ngai Tahu, on the basis that it was directive, and that it contained what were effectively assessment matters, set out in the policy as "methods" to encourage alternatives to activities giving rise to high traffic generation. There were also concerns that the policy was intended to form a basis for financial contributions. The initial response from the reporting officers was to amend the policy and subclauses (a) (e), but later it was recommended that the policy itself be simplified to focus on mitigating the adverse effects of high traffic generating activities, and that the "methods of doing so be addressed through assessment matters" 153. These are addressed further in this report.
- 204. We accept Ms Jones' recommendation 154 that the policy be re-drafted, including the deletion of subclauses (a) (e), so as to read as follows:

Avoid or mitigate the adverse effects of high traffic generating activities on the transport network and the amenity of the environment, taking into account the location and design of the activity and the effectiveness of the methods proposed to limit increases in traffic generation and to encourage people to walk, cycle, or travel by public transport.

- 205. Accordingly, we recommend that the submissions of Ngai Tahu Properties and Ngai Tahu Justice Holdings, and of the submitters in support be accepted in part allowing for amendments made to the policy. We recommend that the submissions of the JEA Group and Real Journeys Group be rejected on the basis that the policy is focused on high traffic generation activities and not parking; similarly we recommend the rejection of the submission from NZTA on the basis that the focus of the policy is not shared transport.
- 206. Policy 29.2.4.5 stated as follows:

Encourage compact urban growth through reduced parking requirements in the most accessible parts of the District.

Submission 2336

Submission 2538

Proposed Rule 29.8.7

¹⁵⁴ V Jones, Reply Evidence, paragraph 7.2

- 207. The JEA Group submissions offered qualified support to the policy, through submitting that such reduced parking requirements could also apply in more accessible parts of the District. This was not further developed during the hearings in terms of an alternative policy wording, and we recommend that the submission be accepted in part. Five submissions were received in support of the policy¹⁵⁵, and we recommend that these be accepted.
- 208. There were no submissions on Policy 29.2.4.6. We recommend this policy be adopted as notified.
- 209. Policy 29.2.4.7 related to additional access points onto the State Highways and arterial roads. This was supported by New Zealand Transport Agency¹⁵⁶, and we recommend that this submission be accepted.
- 210. Policy 29.2.4.8 as notified reads as follows:

Require any large-scale public transport facility or Park and Ride to be located, designed, and operated in a manner that minimises adverse effects on the locality and, in particular, on the amenity of adjoining properties, while recognising that they are an important part of establishing an effective transport network.

- 211. Real Journeys Group sought that the policy be amended by changing the word "minimises" to "managed". In the context of this policy, we do not support the adoption of the word "managed" as this provides no qualitative or quantitative guidance as to how the policy would be implemented. Instead we recommend that the word be amended to "mitigates" which more closely accords with the wording of section 5(2)(c) of the Act, and on this basis, that the submissions be accepted in part.
- 212. Finally, Policy 29.2.4.9 as notified stated as follows:

Ensure the location, design, and layout of access, manoeuvring, car parking spaces and loading spaces of vehicle orientated commercial activities, such as service stations and rural selling places, avoids or mitigates adverse effects on the safety and efficiency of the adjoining road (s) and provides for the safe movement of pedestrians within and beyond the site, taking into account:

- a. The relative proximity of other accesses or road intersections and the potential for cumulative adverse effects; and
- b. The ability to mitigate any potential adverse effects of the access on the safe and efficient functioning of the frontage road.
- 213. Z Energy Ltd, BP Oil New Zealand Limited, Mobil Oil New Zealand Limited (the Oil Companies) sought that the words "beyond the site" be removed. NZTA sought that the words "frontage road" be replaced with the words "transport network".

¹⁵⁵ Submissions 2493, 2520, 2335, 2336and 2136

Submission 2538

214. Ms Jones observed that the term "transport network" is aligned with the wording used in matters of discretion in Chapter 29, while the policy wording itself refers to "adjoining roads(s)" Ne agree that this wording already addresses concerns about the ambit of the policy and that the submission point be rejected. We recommend that the words "frontage road" be replaced by the words "transport network" and that the submission of NZTA be accepted.

5.5 Summary of Recommendations on Objectives and Policies

- 215. Having considered the submissions and the evidence before us, we have concluded that the objectives we have recommended above are, to extent provided by scope in the submissions, the most appropriate way to meet the purpose of the Act when dealing with transport.
- 216. We are satisfied that, within the scope available, the policies we are recommending are the most appropriate to achieve the objectives of the PDP.

6 SECTION 29.3 - OTHER PROVISIONS AND RULES

6.1 29.3.2 Advice Notes – General

- 217. This is a brief introductory section to the Rules which contains three 'Advice Notes'. Clark Fortune McDonald and Associates have opposed the clause in its entirety¹⁵⁸. Subclause (a) of this provision makes reference to the Council's Land Development and Subdivision Code of Practice, which is a matter of concern to the submitter. This is dealt with later in this report, and in the meantime we recommend that this submission point be rejected.
- 218. QAC¹⁵⁹ have requested that an additional advice note be added stating that "where inconsistency arising between the transport provisions of Chapter 17 and Chapter 29, Chapter 17 shall prevail". The submitter's concern is primarily related to parking.
- 219. The situation here is somewhat complex. Ms Jones noted that ¹⁶⁰:

"In this respect, parking ancillary to any activity or service that provides support to the airport is an Airport Related Activity and therefore permitted pursuant to rule 17.4.1 and any parking that is unrelated to the airport is restricted discretionary pursuant to Rule 17.4.4 by virtue of the definition of airport related activity, all land transport activities (such as park-and-ride and public transport facilities) would also be permitted".

220. She went on to say that under Rule 17.3.2.6 activities undertaken within, or within the immediate environs of Queenstown airport terminal, are exempt from complying with minimum parking requirements in Chapter 29. Given this, she considered that all parking associated with airport activity was permitted by Chapter 29, and the relief sought was not

¹⁵⁷ V Jones, Section 42A Report paragraph 13.1

Submission 2297

Submission 2618

V Jones, Section 42A Report, paragraphs 14.11 to 14.13

necessary, but she did consider it would be appropriate to amend Rule 29.9.1 to clarify that there was a nil minimum accessory parking requirement in relation to the Queenstown Airport Terminal, consistent with Rule 17.3.2.6. We agree with this conclusion, and on that specific basis the submission is recommended to be accepted in part. The matter of parking in the Airport Zone is also addressed later in Section 10 of these recommendations.

6.2 29.3.3 General Rules

- 221. Aurora Energy Ltd¹⁶¹ requested that Rule 29.3.3 be retained. We recommend that this submission be accepted in part, having regard to amendments made to the various components of the rule as discussed in the following paragraphs of this report.
- 222. Rule 29.3.3.1 as notified reads as follows:

Any land vested in the Council or the Crown as road, shall be deemed to be a "road" from the date of vesting or dedication and subject to all the provisions that apply to roads, as outlined in Table 29.2 and Table 29.4; and

- a. Any zoning, including subzones, ceases to have effect from the time the land is vested or dedicated as road; and
- b. Any provisions relating to overlays such as the Special Character Area, Outstanding Natural Landscape, Outstanding Natural Feature, Rural landscape, Significant Natural Area, Protected Trees, and listed heritage buildings, structures, and features continue to have effect from the time the land is vested or dedicated as road.
- 223. The JEA Group, and Real Journeys Group opposed the rule on the basis that it lacked clarity, and needed to include a specific list of overlays instead of relying on examples under the words "such as".
- 224. Ms Jones stated she agreed with the submitters recommending that the wording be changed to refer to identified features. She also contended that Rule 29.3.3.1 (b) potentially duplicated notified Rules 29.3.3.4 and 29.3.3.5, and recommended that these rules be relocated under Rule 29.3.3.1 with minor wording amendments to improve clarity. This proposed response to submissions was not raised any further in evidence by any party. We recommend that the submissions be accepted, and Rule 29.3.3.1 be amended as follows:

Any land vested in the Council or the Crown as Road, shall be deemed to be a "road" from the date of vesting or dedication in and subject to all the provisions that apply to roads, as outlined in Table 29.2; and

- a. At the time the land is vested or dedicated as road, the land shall no longer be subject to any zone provisions, including sub zone provisions; and
- b. The following overlays and identified features shown on the planning maps continue to have effect from the time the land is vested or dedicated as road;
 - (i) The Special Character Area

-

¹⁶¹ Submission 2508

- (ii) the Outstanding Natural Landscape, Outstanding Natural Feature, and Rural Landscape classifications:
- (iii) Significant Natural Areas
- (iv) Protected trees; and
- (v) Listed heritage buildings, structures, and features.
- c. All rules in the district wide chapters that refer specifically to roads take effect from the time the land is vested or dedicated as road; and
- d. All district wide provisions that are not zone specific but rather apply to all land within the District, shall continue to have effect from the time the land is vested or dedicated as road.
- 225. As a consequential amendment, notified Rules 29.3.3.4 and 29.3.3.5 are moved to the following section on 'Advice Notes' and renumbered as clauses 29.3.3.1 (c) and (d).
- 226. Rule 29.3.3.2 addresses circumstances upon roads being stopped. Darby Planning LP¹⁶² and Hanley Downs Farm Holdings Ltd, and Henley Downs Land Holdings Ltd¹⁶³ sought that this rule be consistent with the process under Chapter 37 (Designations).
- 227. The provisions under Chapter 37 relating to road stoppings are proposed to be deleted as part of variations made to a number of Stage 1 Chapters, including Chapter 37 designations. The background to this matter was explained to us as follows¹⁶⁴:

"The issue highlighted by submitters is whether it is appropriate to rely on a rule that states that "all roads are deemed to be designated for the purpose of road" (as in the ODP and notified in Stage 1 PDP) or establish new rules that deem the land to be 'road' once it is vested (and then apply particular rules to that land/road). While Chapter 37 of the PDP relies on rules which deem any new road to be designated, and therefore exempt from the underlying zone provisions, counsel for the Council during the Stage 1 hearings confirmed that the deeming rule in Chapter 37 is ultra vires."

- 228. She said that it was considered preferable (based on the section 32 evaluation) to rely on the definition of "road" to trigger rules rather than deeming all roads to be designated, or deeming land vested as roads to be within a specified zone. She also contended that as the enabling rules in Table 29.2 take effect from the time land is vested as road, regulatory control is similar to that which would take place under Chapter 37 if it were *vires*. We noted this background and accept the reasoning put forward by Ms Jones, and recommend that the submissions be rejected.
- 229. Transpower New Zealand¹⁶⁵ supported Rule 29.3.3.5. As discussed above in paragraphs 201 205, this rule is to be incorporated as a subclause (with unchanged wording) under Rule 29.3.3.1. It is recommended that this submission point be accepted.
- 230. Rule 29.3.3.6 as notified stated as follows:

Submission 2381

Submission 2376

V Jones, Section 42A Report, paragraphs 9.5 – 9.7

Submission 2442

Activities on zoned land outside of roads are subject to the zone – specific provisions. The provisions relating to activities outside roads in this chapter do not override those zone specific provisions.

- 231. QLDC¹⁶⁶ requested that the relevant provisions be amended to clarify that the status of listed activities in Chapter 29 (for instance park-and-ride facilities) are not affected by rules for non-listed activities located in the various zones¹⁶⁷. We have dealt with this issue in Section 3 above.
- 232. Consequently, we recommend that the submission of QLDC be accepted. As a result of preceding Rules 29.3.2.4 and 29.3.2.5 being moved to the following section on Advice Notes, Rule 29.3.2.6 is renumbered 29.3.2.4.

7 SECTION 29.4 – RULES - ACTIVITIES

7.1 Table 29.1 - Transport related activities outside a road

- 7.1.1 Rules Not Subject to Submissions or Supported
- 233. There were no submissions on Rules 29.4.1, 29.4.2 or 29.4.4. We recommend they be adopted as notified.
- 234. The only submission on Rule 29.4.5 was that of NZTA¹⁶⁸ in support of the rule. We recommend its submission be accepted and the rule be adopted as notified.

7.1.2 Rule 29.4.3 – Parking

235. Rule 29.4.3 provided that parking associated with activities under Table 29.5 is permitted other than where listed elsewhere in this table. A submission opposing this rule was received from Nona James¹⁶⁹. This is one of a number of submission points on the same issue raised by this submitter, who consistently opposed relaxation of parking standards. This matter is addressed further with other parking related submissions on Table 29.5 later in this report. We recommend the submission be rejected.

7.1.3 Rule 29.4.6 – Off-Site Parking & Rule 29.4.7 – Non-accessory Parking

- 236. Notified Rule 29.4.6 regulated *off-site parking provision* in the BMUZ and the LSCZ; notified Rule 29.4.7 concerned *non-accessory parking*. Real Journeys Group submitted on the rules in Part 29.4 on the basis that coach parking facilities need to be provided for in the rules framework. We note that coach parking on roads is only allowed within authorised parking spaces and is only allowed in specified areas of the District between midnight and 5AM under Council bylaws.
- 237. Ms Jones was of the opinion¹⁷⁰ that while restricted discretionary activity status for off-road parking for coaches was appropriate in most zones, she considered that coach travel is an efficient travel mode which should be encouraged and it would be appropriate to amend Chapter 29 to better provide for off-site and non-accessory coach parking in the more

Submission 2239

V Jones, Section 42A Report, paragraph 14.9

Submission 2538

Submission 2238

V Jones, Section 42A Report, paragraphs 12.51 – 12.53

'permissive' LSCZ and BMUZ by way of controlled, rather than restricted discretionary activity, status. She also argued that this would better achieve recommended Policy 29.2.1.7, addressed earlier in Section 5.1.

238. We agree with Ms Jones' reasoning and recommend a new Rule 29.4.6 (with subsequent renumbering of notified rule numbers) reading as follows:

29.4.6	Off–site and non—accessory parking used exclusively for the parking of coaches and buses in the Business Mixed Use Zone and Local Shopping Centre Zone	С
	Control is reserved over: a. Design, external appearance, and landscaping and the resultant potential effects on visual amenity and the quality of the streetscape; b. Effects on the amenity of adjoining sites and compatibility with surrounding activities; c. The size and layout of parking spaces and associated manoeuvring areas.	

- 239. We recommend that the submission of Real Journeys Group be accepted.
- 240. We acknowledge that coach parking creates challenges within parts of the District, but accept that it is an efficient travel mode in comparison with the demands on space required by reliance on private vehicles. There is also a balancing requirement with respect to the potential impacts of coach parking, having regard to surrounding activities, the amount of space required for such parking, the effects on streetscape, landscaping matters and the ability to retain visual amenity. Although not a complete solution, we consider that on balance it would be appropriate to make more specific provision for coach parking in Chapter 29 in the manner suggested by Ms Jones.
- 241. Notified Rule 29.4.6 was supported by Ngai Tahu Property¹⁷¹ and Rule 29.4.7 was supported by NZTA. We recommend that those submissions be accepted in part on the basis of amendments made with respect to the Real Journeys Group submissions.
- 242. QLDC sought an additional subclause be added to notified Rule 29.4.7 to include as a matter of discretion the provision of electric vehicle charging points/parking spaces. We consider it is appropriate that such provision is not mandatory, but that it may be taken into account, particularly as the use of such vehicles increases in the future over the life of the PDP. We recommend that the submission point be accepted, and an additional matter of discretion added as follows:

The provision of electric vehicle charging points/parking spaces.

243. We recommend the introduction to notified Rule 29.4.6 (renumbered 29.4.7) be amended as a consequence of adding new Rule 29.4.6, to read:

-

¹⁷¹ Submission 2336

Off-site parking areas in the Business Mixed Use Zone and Local Shopping Centre Zone, excluding off-site parking used exclusively for the parking of coaches and buses.

244. Also as a consequence of adding new rule 29.4.6, we recommend adding an additional paragraph to the introduction to notified Rule 29.4.7 (renumbered 29.4.8) reading as follows:

Non—accessory parking excluding:

. . .

- b. non—accessory parking used exclusively for the parking of coaches and buses in the Business Mixed Use Zone and Local Shopping Centre Zone.
- 7.1.4 Rule 29.4.8 Park and Ride, Public Transport Facilities
- 245. Notified Rule 29.4.8 provided for park-and-ride and public transport facilities as a restricted discretionary activity, and under Rule 29.7.2 applications for these activities would not be publicly notified.
- 246. B Giddens¹⁷² and McBride Street Queenstown¹⁷³ sought provision for public transport facilities to be a controlled activity on the submitters' site being located at 14, 16, 18, 18B and 20 McBride Street Frankton. We do not consider that a site-specific exception should be provided to the rule relating to the establishment of such facilities, as the combination of restricted discretionary activity status and the exemption from public notification already provide a liberal consenting environment. We recommend that the submissions be rejected.
- 247. The Frankton Community Association¹⁷⁴ sought that that Park and Ride facilities be reclassified as a fully discretionary activity. The basis for the submission was the Association's contention that park-and-ride facilities can have an adverse environmental effect on green spaces, that it is questionable that there is a long-term reduction in traffic levels, they are very expensive to develop, can divert patronage from bus services and other forms of transport, and result in more trips from greater distances. Mr Glyn Lewis presented evidence for the Association, in which he referenced a study undertaken in 1995¹⁷⁵.
- 248. The Council's evidence failed to respond to the specific points raised by the Association in any detail¹⁷⁶, except to emphasise the efficiency of having a streamlined consent process for such facilities. The assessment criteria under the rule are quite comprehensive, although they would provide only a limited ability to assess the effectiveness of park-and-ride as a traffic management tool.
- 249. We did see some merit in the points for forward by Mr Lewis. However we were made aware that the Council and NZTA are in the early stages of transport planning exercises relating to the planning of transport and the Frankton area. There is a park-and-ride facility there associated with Queenstown Airport, but we heard no evidence as to the effectiveness or otherwise of this, and we note that the study relied on by Mr Lewis is nearly 25 years old. We are also

Submission 2585

Submission 2593

Submission 2369

Parkhurst, G (1995). Park and Ride: Could it lead to an increase in traffic? Transport Policy, 2 (1), 15 – 23.

¹⁷⁶ V Jones, Section 42A Report, paragraphs 11.18 – 11.19

reluctant to impose a different status for park-and-ride facilities on one hand, and public transport facilities on the other, given that both can be subject to arguments as to their effectiveness. After weighing these factors, we recommend that this submission be rejected.

- 250. Queenstown Park Ltd¹⁷⁷ and Remarkables Park Ltd¹⁷⁸ supported notified Rule 29.4.8 but sought that an additional matter of discretion be added with respect to 'reducing reliance on vehicles and roads'. We consider this is already addressed by reference to the policy framework, notably Policies 29.2.2.1, 29.2.2.2, 29.2.2.3 and 29.2.2.8, and recommend that the submission point be rejected.
- 251. QLDC¹⁷⁹ requested that an additional matter of discretion be added to notified Rule 29.4.8 (renumbered 29.4.9) relating to provision for electric vehicles. This is similar to the relief sought on notified Policy 29.4.7 (renumbered 29.4.8) above. We recommend this submission be accepted as being appropriate to park-and-ride facilities and that the following additional matter of discretion be added:

The provision of electric vehicle charging points/parking spaces.

252. NZTA supported the rule, and we recommend that their submission be accepted.

7.1.5 Rule 29.4.9 – Rental Vehicle Businesses

253. Notified Rule 29.4.9 provided for rental vehicle 'businesses' as a restricted discretionary activity in those zones where commercial activities are permitted. QAC¹⁸⁰ sought that the policy be deleted, or not applied within the Airport Zone. The JEA Group submissions have sought that the rule be clarified, or alternatively set out under each set of relevant zone rules. As notified, the introduction to the rule read as follows:

Rental vehicle businesses in all zones where commercial activities are permitted.

254. We consider the rule as a subset of the parking provisions and as such, properly belongs in Chapter 29. However, we think there is some force in the submitter's arguments that the application of the rule is a little unclear. The activity is permitted under the PDP in the Town Centre, Local Shopping Centre, Business, and Airport zones. We consider that an amendment to the wording will assist in clarifying the matter, and that the introduction to the rule be amended to read:

Rental vehicle businesses in those zones where commercial activities are permitted.

255. Turning to the QAC submission specifically, Mr Kyle in his evidence to the hearing contended that Rule 17.4.4 in Chapter 17 (Airport Zone) provided for rental car activities as a permitted activity, based on the definition of an "Airport Related Activity" Accordingly he concluded that there was a conflict between the provisions of Chapter 29 and the provisions of Chapter

Submission 2462

Submission 2468

Submission 2239

Submission 2618

¹⁸¹ Kyle, EiC, paragraph 7.7 – 7.10

38. In her rebuttal, Ms Jones emphasised that where commercial activities are a permitted activity, the rule specifically sought to ensure there were no 'spillover' effects into adjoining streets, hence the requirement for consent as a restricted discretionary activity. She added that most of the land within the Airport Zone was designated, implying that Queenstown Airport would not be subject to the notified Rule 29.4.9 except on land that fell outside the area covered by the designation.

- 256. Taking into account the fact that land outside the designation should be subject to the rules applicable to activities generally, we recommend that the submission point be rejected.
- 7.1.6 Rule 29.4.10 High Traffic Generating Activities
- 257. Notified Rule 29.4.10 had the title of 'High Traffic Generating Activities', and arguably generated more submissions than any other single rule in Chapter 29. As notified, it read as follows:

Any land-use or subdivision activity that exceeds the traffic generation standards set out in Table 29.6.

Discretion is restricted to:

Effects on the transport network, including as a result of:

- any proposed travel planning, provision of alternatives to private vehicle, or staging of development;
- any proposed improvements to the local transport network within or beyond the site, including proposed additions or improvements to the active and public transport network and infrastructure and the roads themselves, in accordance with Council standards and adopted infrastructure network development plans either within or beyond the site. This may be required by direct construction activities, or by collecting funds towards a wider project that would achieve the modal shift aim of the specific development, as promoted in the application;
- the amount, design, and location of cycle parking, e-bicycle charging areas, showers, changing rooms and lockers provided;
- the amount of accessory parking and any non-accessory parking proposed; and
- the design of the site and/or its frontage in regard to its ability to accommodate any proposed public transport infrastructure proposed by Council;
- the provision or upgrading of pedestrian and cycle infrastructure; and
- the provision of a Travel Demand Management Plan.
- 258. The rule operates in conjunction with Table 29.6 which sets threshold levels for various activities which determine what constitutes a high traffic generating activity. For example, a threshold of 50 dwellings is set for residential activity.
- 259. Submissions in opposition to the rule were received from Willowridge Developments Limited ¹⁸², the JEA group submissions and Real Journeys Group; the Safari Group of Companies¹⁸³, Ngai

Submission 2408

Submission 2339

Tahu Properties and Ngai Tahu Justice Holdings¹⁸⁴, Ngai Tahu Properties¹⁸⁵ Henley Downs Farm Holdings Ltd¹⁸⁶, Darby Planning LP¹⁸⁷, Queenstown Central¹⁸⁸, and QAC¹⁸⁹.

260. There were a number of common themes raised in the submissions. The most significant one was an objection that the high traffic generation rule effectively required developers to go through a further consent procedure, when the traffic impacts of their activity had already been considered earlier at the time of the zoning, land use consent, or subdivision. Mr Carr, on behalf of Ngai Tahu Properties and Ngai Tahu Justice Holdings made the following observation:

"In considering this part of the submissions, my involvement in previous presentations to the Hearing Panel means I am aware that Officer (or Council consultant) recommendations on land zoning have been informed by transportation modelling, which in turn is based on the traffic generated by the rezoning sought. It would be highly inconsistent in my view for the Council to adopt this approach to evaluate requests for land rezoning, only to then require remodelling of the same type and extent of development and future while retaining the ability to decline any application" ¹⁹⁰.

- 261. The second objection was that the rule effectively provided a platform for additional financial contributions over and above those required under the Local Government Act. There was also concern that the thresholds to determine a high traffic generator were set at an unrealistically low level (this is addressed later in this report when we consider submissions on Table 29.6). It was claimed that the thresholds would result in perverse outcomes for example a residential developer would undertake a staged development of only 49 units to avoid being captured by the rule. Ngai Tahu Property proposed that the rule be amended to delete the detail listed under the matters of discretion.
- 262. Willowridge Developments objected to the application of the high traffic generator rule in the context of Wanaka, which had no public transport provision. Henley Downs Farm Holdings Ltd and Darby Planning LP pointed out that the development of Jacks Point was proceeding on the basis of an established structure plan, with agreed access arrangements to the State Highway, and that traffic generation issues were already addressed through subdivision and land use rules under Chapters 27 (Subdivision) and 41 (Jacks Point). The submitters sought a simple exclusion from the application of the rule, as did Queenstown Central.
- 263. In her evidence, Ms Leith for Ngai Tahu recommended that additional matters of discretion should be applied to any land-use or subdivision activity including whether the activity is permitted in the zone, whether the site is already accessible by a range of transport modes, and the scale of the proposed activity. She recommended that requirements such as proposed travel planning, provision of alternatives to the private vehicle, or the collection of funds towards a wider project that would achieve modal shift, should be removed from the matters of

Submission 2335

Submission 2336

Submission 2381

Submission 2376

Submission 2560

Submission 2618

¹⁹⁰ A Carr, EiC, paragraph 3.5

- discretion. Both Ms Leith and Mr Carr queried why the thresholds for visitor accommodation were set at a higher level than residential development.
- 264. Mr Crosswell agreed in principle that the high traffic generation provisions should be modified to include reference to 'new' development, as did Ms Jones¹⁹¹, but there was some uncertainty as to what this might mean.
- 265. Mr Carr helpfully drew attention to high traffic generating rules in both the Auckland Unitary Plan, and the Christchurch City District Plan, both recently developed through rigorous hearing processes. In her reply evidence, Ms Jones was critical of the provisions in the Auckland Unitary Plan and in the Christchurch District Plan, describing them as:
 - "... confusing, open to interpretation, and raise questions as to whether it is appropriate for the activity status of an application to be determined on the basis of whether it is being undertaken in accordance with an existing resource consent that involves a similar level of activity" 192.
- 266. In both cases high traffic generation provisions do not apply in the central part of the urban areas of each city, and caution is required in drawing comparisons with the environment in Queenstown Lakes District.
- 267. One significant change put forward by Council officers during the hearings was that the minimum parking standard should not be applied to high traffic generating activities. This was explained in Mr Crosswell's evidence:
 - "... the appropriate amount of parking for an HTGA should be the subject of the integrated transport assessment (ITA) and assessed during the resource consent process. This is reflected in the inclusion of 'the amount of accessory parking and any non-accessory parking proposed' in the matters for discretion in Rule 29.4.10 of the notified version of the PDP. The intent of including this matter is so that, rather than requiring HTGA's to meet a relatively blunt MPR standard which might unnecessarily stymie potential developments, travel to the development can be considered in a more contextual and holistic way"¹⁹³.
- 268. While we were not entirely persuaded by the parking philosophy espoused by Mr Crosswell, given the proposed exclusion from minimum parking requirements is within the context of assessing a heavy traffic generating activity, we considered this would be an appropriate approach. Consequentially an amendment is required to Rule 29.5.1.
- 269. Mr Crosswell was sympathetic to QAC's request to be excluded from the rules on the basis that activities within the zone are subject to specific regulation; non-airport related activities are subject to at least restricted discretionary activity status, and the site is designated and subject to the provisions of Part 8 of the Act. He remained concerned however that travellers' accommodation was being sought by the submitter for inclusion under the definition of airport related activities. He also did not favour an exclusion for Jacks Point on the grounds that the controlled activity status applying to most subdivision and development gave the Council

¹⁹¹ V Jones, Rebuttal Evidence, paragraph 3.7

¹⁹² V Jones, Reply Evidence, paragraph 2.18

¹⁹³ S Crosswell, EiC, paragraph 6.11(a)

limited scope for discretion, particularly with respect to the more than 30ha of land identified for development as the Village Centre and for Education purposes.

- 270. He also challenged the claim that residential development was disadvantaged vis-a-vis travellers' accommodation, noting that the former tended to generate greater peak volumes.
- 271. We consider some submitters have gone too far in arguing that if an activity is permitted within a zone, then it can be assumed that the traffic effects have been taken into account. District Plans typically list permitted activities which are nevertheless subject to standards, relating to their scale and intensity, which may result in those activities requiring consent, and in some cases resulting in consent being declined. We consider that high traffic generation rules are little different than other performance-based standards which typically apply to permitted activities. Perhaps one good illustration of this point is the proposed Jacks Point Village, which comprises a substantial 24ha area where the ultimate mix of activities and likely traffic generation has yet to be determined. Indeed, we note that the decisions on Chapter 41 Jacks Point (subject to appeal) require the inclusion of a Comprehensive Development Plan for the Village into the PDP. To that extent we agree with Ms Jones' comment that where traffic assessments have been undertaken at a 'high level' and over a wide area, caution has to be exercised in simply relying on the fact that the land has been zoned.
- 272. Similarly, we note that reliance on the subdivision consent process does not necessarily provide adequate consideration of traffic generation, and the ambit of subdivision rules does not extend to the consideration of traffic effects, transport or traffic generation, but much more limited matters such as subdivision design, and internal roading design¹⁹⁴.
- 273. While the concept of high traffic generation standards have been introduced more recently than many other performance-based rules in district plans, they are now well-established in district plans of the country's two largest territorial authorities. ¹⁹⁵ Queenstown Lakes District experiences very high levels of growth more typical of larger local authorities.
- 274. Accordingly we accept that it is appropriate for the District Plan to contain high traffic generating rules; the issue is properly where their application can be justified. Again, allowing for some caution, we note that the Auckland Unitary Plan set standards for "new" development. The Christchurch City District Plan contains a clause stating:

"If an Integrated Transport Assessment has already been approved for the site as part of a granted resource consent then these rules do not apply to any development which is within scope of that Integrated Traffic Assessment and in accordance with the resource consent, unless the resource consent has lapsed". 196

275. The rules also provide an exclusion for existing activities with access to urban and rural roads that existed prior to the Plan becoming operative. We are satisfied that the high traffic generation requirement should be confined to new development, which we consider will go some way towards addressing the primary concerns raised in opposing submissions.

Chapter 27 Decisions version, Rules 27.5.7 and 27.5.8.

¹⁹⁵ Christchurch City District Plan, Rule 7.4.3.10 and Auckland Unitary Plan, Standard E 27.6.1

¹⁹⁶ Christchurch City District Plan, Rule 7.4.3.10 (d) (ii).

- 276. It was also apparent that submitters were concerned that some of the seven subclauses accompanying the policy were effectively couched as signalling potential financial contributions as a matter of policy. We agree with the Council that the act of rezoning land may not take into account the need for roading improvements (or improvements to active transport networks) that may become more apparent through the subsequent land-use and subdivision process. Nevertheless we consider there is some justification for the concerns that the notified policy could be interpreted as requiring additional contributions beyond the subdivision and land use consent stages. The intention behind the rule is to require infrastructure upgrading in circumstances where the additional demands created by new development may require physical works to be undertaken in the vicinity of the site.
- 277. A number of submitters were concerned about the geographical ambit of works that might be required beyond the site to address the effects of high traffic generating activities. We do not agree with the notion that it should be confined to being *within* the site, nor do we think it should be couched in terms of being 'beyond' the site which has a potentially infinite meaning. We consider the appropriate wording for notified Rule 29.4.10 should be "in the vicinity" of the site.
- 278. Having heard extensive evidence and the responses of the reporting officers to this evidence, we recommend that notified Rule 29.4.10 be amended by removing the list of matters of discretion, as suggested in the submission by Ngai Tahu Property Limited. We consider that the policy criteria are best listed separately as matters of discretion for high traffic generating activities as a restricted discretionary activity. This is subsequently addressed under notified Rule 29.8.7.1. In the meantime, we propose that Rule 29.4.10 be renumbered 29.4.11 and truncated to read as follows:

29.4.11	Any new land-use activity, including changes in use, or subdivision, that exceeds the traffic generation standards or thresholds set out in Table 29.6.	RD
	Discretion is restricted to effects on the transport network in the vicinity of the site.	

- 279. We go on to discuss the high traffic generation thresholds further in addressing submissions on Rule 29.10, Table 29.5 (as renumbered). Noting our proposal to liberalise the rule, in circumstances where the rule has application we also go on to discuss proposed assessment matters to be taken into account in circumstances where a resource consent application is sought in respect of Rule 29.6.1 as renumbered.
- 280. In the meantime we recognise that a number of submissions have sought exclusions from the policy (e.g. QAC, Jacks Point, Wanaka). We have concluded that the appropriate course of action is to recommend that all of the submissions in opposition be accepted in part, to the extent that the policy will now only apply to "new" development.
- 281. NZTA¹⁹⁷ requested that notified Rule 29.4.10 be amended to take into account the effects of high traffic generating activities on the state highway. We consider that the amendments

47

Submission 2538

- recommended to the policy as set out above address this concern which refers to "the transport network" and is thus inclusive, and that the submission be accepted in part.
- 282. Queenstown Lakes District Council requested that notified Rule 29.4.10 also be amended to make provision for electric vehicle charging points/parking spaces. Given that the policy is now recommended to be applied in more general terms to the transport network, it is recommended that this submission be rejected.

7.1.7 Rule 29.4.11 – Parking Not Listed

283. Notified Rule 29.4.11 provided that parking for any activity not listed in Table 29.5 is a discretionary activity. A number of submissions¹⁹⁸ expressed concern about default Rule 29.4.11 as any activity not listed in Table 29.5 would default to being fully discretionary under this rule, in contrast to the comparable provision in the ODP, which exempts any parking associated with any permitted or controlled activity. We recommend that this be addressed through an amendment to this rule, renumbered as Rule 29.4.12, so that it reads as follows:

29.4.12	Parking for any activity not listed in Table 29.5 and the	D
	activity is not a permitted or controlled activity within the zone	
	in which it is located.	

284. NZTA sought that notified Rule 29.4.11 be accepted. We recommend that the submission be accepted in part reflecting the above amendment.

7.2 Table 29.2 Activities within a Road

- 7.2.1 Rule 29.4.12 Activities Listed in Table 29.2 Permitted
- 285. Notified Rule 29.4.12 stated that activities that were listed in Table 29.4 as permitted activities and which complied with all relevant standards in Table 29.4 were a permitted activity. Later in this report, in Section 7.4, we address submissions raised on Table 29.4 which contains rules relating to activities undertaken within roads, and for the reasons explained there, have recommended that Table 29.4 be deleted. Accordingly, Rule 29.4.12 becomes redundant and we recommend it to be consequentially deleted. There were no submissions on this rule.

7.2.2 Rule 29.4.13 – Activities Not Listed in Table 29.2 & Rule 29.4.14 - Transport Infrastructure

286. Rule 29.4.13 specifies that activities not listed in the table are fully discretionary (in contrast to those subject to notified Rule 29.4.12, being linked to compliance with standards in Table 29.4). C Dagg¹⁹⁹ sought that any activities not listed in the table be non-complying in status and complained that the word "infrastructure" was too vague under Rule 24.4.14. The submitter was of the view that the 'catch all' nature of the rules lacked sufficient justification, although we heard no evidence from the submitter to expand on this point. Typically, activities which have not been 'anticipated' and incorporated into a list in a plan (such as those activities listed in Table 29.5) are afforded discretionary status, which gives the Council the ability to fully assess an activity and to approve or decline it as appropriate. We recommend the submission point be rejected.

¹⁹⁸ Submissions 2492, S2195, 2194 and 2660

Submission 2586

- 7.2.3 Rule 29.4.15 Public Amenities
- 287. There were no submissions on Rule 29.4.15. We recommend it be adopted as notified.

7.2.4 Rule 29.4.16 – Construction of Unformed Roads

- 288. Notified Rule 29.4.16 relates to the construction of unformed roads into formed roads, subject to restricted discretionary activity status. The JEA Group submissions and Real Journeys Group have sought that the rule be deleted, made a controlled activity, or moved to the relevant zone chapters. C Dagg sought that the rule be amended to add additional matters of discretion relating to farming, the provision of fencing and gates, effects on traffic and pedestrians, reverse sensitivity, ancillary effects on proposed walking tracks, cumulative effects, and add a note requiring written approval of adjoining landowners in some circumstances.
- 289. This is an example of clearly contrasting relief being sought by submitters. With respect to the JEA and Real Journeys submissions, we consider it is important that the Council have the discretion to decline an application in circumstances where the formation of a legal road may have significant environmental effects, as some might penetrate challenging terrain. Given this, we do not favour the deletion or reclassification of the rule to controlled activity status. The only amendment we do consider is required, is to clarify that the object of the rule is to address construction of unformed roads 'for the purpose of vehicular access'. To achieve this, we recommend that the introduction to Rule 29.4.16 (renumbered 29.4.18) be amended to state as follows:

Construction of any unformed road into a formed road for the purpose of vehicular access.

290. We do not consider that additional matters of discretion are required, particularly if these matters are intended to act as a de facto 'veto' over the upgrading of unformed public roads. A number of the suggested matters in the submission would be land management issues best addressed through negotiation between the affected parties. We recommend that the submission of C Dagg be rejected.

7.2.5 Rules 29.4.17 & 29.4.18 – Verandas & Overhanging Buildings

- 291. Both notified Rules 29.4.17 and 29.4.18 address circumstances involving the erection of a veranda, balcony, or floor area of a building overhanging a road. The first circumstance is where a building is a controlled activity in the adjoining zone, and the second where it as a restricted discretionary activity. Both rules received submissions from the JEA Group submissions and Real Journeys Group. They sought that the rules be deleted or moved to the relevant zone chapters.
- 292. Ms Jones explained that if the rules were deleted, they would default to discretionary status pursuant to Rule 29.4.13; also as roads are not zoned it would be ineffective to incorporate these rules in the respective zone chapters as the rules could not be applied to the adjoining road. However we consider that the matters of discretion under <u>both</u> rules should be amended to read as follows, to provide greater clarity;

Control is limited/Discretion is restricted to those matters listed for buildings in the adjoining zone and:

a. effects on traffic safety;

- b. effects on kerbside movement of high sided vehicles; and
- c. effects on the active transport network.
- 293. Accordingly we recommend that these submissions be accepted in part. These rules are renumbered 29.4.16 and 29.4.17 respectively.

7.3 Table 29.3 Standards for Activities Outside Roads

- 7.3.1 Rule 29.5.1 Accessory Parking Standards
- 294. Rule 29.5.1 as notified read as follows:

Accessory Parking

The number of parking spaces (other than cycle parking) shall be provided in accordance with the minimum parking requirements specified in Table 29.5

Discretion is restricted to

- The number of parking spaces provided.
- The allocation of parks to staff/guests and residents/visitors.
- 295. Submissions on this rule were received from the JEA Group submissions and from Real Journeys Group who sought additional matters of discretion, including the benefits of a proposal and the effects of a shortfall. Ngai Tahu Property Ltd also sought additional matters of discretion. The Safari Group of Companies sought that the rule be amended so that the term 'accessory parking' was clarified, and when reduced levels of parking are appropriate.
- 296. We agree with the JEA Group and Real Journeys Group that it would be appropriate to add a matter of discretion which includes the effects of a shortfall in parking. Notwithstanding Mr Crosswell's evidence, we are aware that in some parts of the district (an example being the Business Mixed Use Zone in Wanaka) there is substantial overspill parking which detracts from the amenity values of adjoining areas and the streetscape. What was of concern to us, reinforced upon questioning, is that the parking philosophies being pursued by the Council's advisers appeared to lack local context (or any evidence relating to local on street parking issues), and appeared derived from a general philosophical approach borrowed from elsewhere. We do however accept that reduced parking minimums are appropriate in higher density residential environments and in town centres.
- 297. Furthermore, where parking forms part of an assessment of a high traffic generating activity, a more flexible approach is justified. As discussed earlier in Section 7.1.6 dealing with high traffic generating activities under Rule 29.4.10, an amendment is justified to Rule 29.5.1 to provide an exclusion for such activities from the minimum parking requirements.
- 298. We acknowledge that Policy 29.2.2.5 enables account to be taken of the effects of parking shortfalls. However given that the plan format for rules does not usually contain an advice note referring to a particular policy (as proposed by Ms Jones) we remain of the view that the additional assessment matter is appropriate. All relevant policies apply in situations where a rule is breached.
- 299. We recommend that the submission points be accepted in part, and that Rule 29.5.1 be reworded to read as follows:

a.

29.5.1 **Minimum Parking Requirements** RD The number of parking spaces (other than cycle Discretion is restricted to: parking) shall be provided in accordance with the the number of parking minimum parking requirements specified in spaces provided Table 29.4, except the where consent is required b. the allocation of parks to for a High Traffic Generating Activity pursuant to staff/ quests and Rule 29.4.11, where no minimum parking residents/visitors standard is applied. c. the effects on the surrounding environment of a parking shortfall.

7.3.2 Rule 29.5.2 – Location & Availability of Parking Spaces

300. Rule 29.5.2 is a relatively complex provision. As notified, this rule read as follows:

Location and Availability of Parking Spaces

- a. Any parking space required by Table 29.5 or loading space shall be available for staff and visitors during the hours of operation and any staff parking required by this rule shall be marked as such.
- b. No parking space required by Table 29.5 shall be located on any access or outdoor living space required by the District Plan, such that each parking space required by Table 29.5 shall have unobstructed vehicular access to a road or service lane.
- c. Parking spaces and loading spaces may be served by a common manoeuvring area (which may include the installation of vehicle turntables), which shall remain unobstructed.
- d. Residential units and visitor accommodation units may provide some or all of parking spaces required by Table 29.5 offsite (on a different site to that which the land-use activity is located on) in accordance with the following:
 - (i) If development in any High Density Residential Zone, Medium Density Residential Zone, or Business Mixed Use Zone is located within 800 m of an established public transport facility or a public transport facility identified on any Council Active Transport Network Plan then some or all of the car parking required may be provided offsite.
 - (ii) Some or all of the coach parking required by Table 29.5 may be provided offsite.
 - (iii) All other residential activity and visitor accommodation activity may provide up to onethird of the parking spaces required by Table 29.5 offsite.
 - (ii) Off site parking spaces in relation to the above must be:
 - i. Dedicated to the units or rooms within the development; and
 - ii. Located so that all the "off site" car parking spaces allocated to the development are within 800 m walking distance of the boundary of the development. This does not apply to coach parking;
 - iii. Not located on a private road or public road; and
 - iv. Secured by a legally binding agreement attached to the relevant land titles that guarantees the continued availability of the parking for the units the offsite parking is intended to serve.

- 301. The JEA Group submissions, and Real Journeys Group submitted on the policy expressing concerns that it restricted the ability to provide tandem parking, and potentially contradicted Rule 29.5.8 (e). This latter rule provides that where two parking spaces are provided for on a residential site, these parking spaces may be provided in tandem.
- 302. The submitters sought that Rule 29.5.2 be amended to ensure tandem parking does not require a resource consent on residential sites as appears to be the clear intention under Rule 29.5.8. This was accepted by the reporting officer and we recommend that the submission be accepted to that extent by amending subclause (b). The submitters also sought provision for tandem parking on non-residential sites, including provision for tandem parking with staff and visitors. We consider the effectiveness of this would be highly dependent on on-site management, and for visitor parking in particular, we consider that this should still require consent as a restricted discretionary activity. Overall, we recommend that the submissions be accepted in part.
- 303. Ngai Tahu Property Ltd²⁰⁰ sought that Rule 29.5.2 (d) be amended to apply to "activities" rather than to only residential and visitor units; to remove clauses (i) and (ii) regarding parking provision for development in certain zones within 800m of public transport; coach parking being provided off-site; and to amend subclause (iii) to enable all parking for residential and visitor units in the High Density Residential, Medium Density Residential, and Business Mixed Use zones to be provided offsite without any locational restrictions. The submitter also sought the removal of the location of spaces and manoeuvring as a matter of discretion. The Safari Group of Companies²⁰¹ sought the same relief with respect to proximity to public transport routes, and also sought that Rule 29.5.2 (d) (iii) be deleted. This rule enables up to one third of car parking to be provided off–site for other residential activities and visitor accommodation. The submitter queried why such car parking could not be provided on roads.
- 304. In response, Ms Jones recommended a number of amendments to address the matters raised in the submissions²⁰². We concur with her view that allowing for activities to provide accessory parking off-site can provide greater flexibility and design efficiencies. However she did not support amending subclause (d)(i) concerning the provision of car parking spaces for residential units and visitor accommodation within 800 m of an established public transport facility. Also, she recommended provision for off-site car parking (other than for residential and visitor accommodation activities) in the BMUZ. We consider this amendment (as opposed to the quantum of car parking itself) can be justified as being consistent with the nature of the BMUZ and other rules applying within it.
- 305. Effectively the outcome being sought by Ngai Tahu with respect to Rule 29.5.2(d)(i) would be to liberalise the rule by enabling residential units and visitor accommodation units in specified zones to provide all required car parking offsite without the qualification of being within 800m of an established public transport facility or a facility identified on any Council Active Transport Network Plan. Given the context of Queenstown and its topography, and the availability of alternative transport in some areas, we entertain significant reservations about whether such an 800m 'corridor' would have any discernible effect on walkability or transport choice

Submission 2336

²⁰¹ Submission 2339

V Jones, Section 42A Report, paragraphs 12.54 to 12.58

generally. We see this rule as having some potential benefit – albeit marginally – but consider that it should be reduced to 400m. However we heard no evidence on this matter, but recommend that the Council consider a variation to substantially reduce the 800 m standard to a more realistic level.

- 306. We agree with Ms Jones conclusions²⁰³ that it would not be appropriate to allocate car parking spaces on roads as sought by the Safari Group of Companies, having regard to issues such as resident parking, commuter parking, and works the Council may seek to undertake on roads in the future.
- 307. Nona James²⁰⁴ opposed Rule 29.5.2 particularly as it relates to Rule 29.9.4. This latter rule concerns parking requirements for the MDRZ. Rule 29.5.2 does not provide an exemption from parking requirements, but only that there are circumstances where it can be better provided offsite. We heard no further evidence with respect to the submission point²⁰⁵, and with the limited exception of narrowing the scope of Rule 29.5.2(d)(i) described in the paragraph above, we recommend that the submission be rejected.
- 308. We recommend that Rule 29.5.2 be amended as shown below with respect to the following subclauses:
 - b. No parking space required by Table 29.4 shall be located on any access or outdoor living space required by the District Plan, such that each parking space required by Table 29.4 shall have unobstructed vehicular access to a road or service lane, except where tandem parking is specifically provided for by Rule 29.5.8.
 - d. The following activities may provide some or all of the parking spaces required by Table 29.4 offsite (on a different site to that which the land-use activity is located on):
 - (i) Residential units and visitor accommodation units or activities in any High Density Residential Zone, Medium Density Residential Zone, or Business Mixed Use Zone located within 800 m of an established public transport facility or a public transport facility identified on any Council Active Transport Network Plan may provide some or all of the car parking required off–site.
 - (ii) some or all coach parking required by Table 29.4 in relation to visitor accommodation activity may be provided off–site.
 - (iii) all other residential activity and visitor accommodation activity not captured by Rule 29.5.2(d)(i) may provide up to one third of the parking spaces required by Table 29.4 off site.
 - (iv) All activities other than residential and visitor accommodation activity in the Business Mixed Use Zone may provide some or all of the car parking required off–site.
- 309. As a consequential amendment to these drafting changes, the first sentence of subclause (v) requires amendment as follows:
 - (v) offsite parking spaces provided in accordance with the above rules 29.5.2(d)(i) (iv) must be:

203

205

V Jones, Section 42A Report, paragraph 12.58Submission 2238

Ms James tabled evidence for the consideration of the Stream 15 Panel, but that evidence did not cover the matters raised in the submission in relation to Chapter 29.

310. We recommend that the submissions of Ngai Tahu Property, the JEA Group submissions and Real Journeys Group be accepted in part, and those of the Safari Group of Companies be rejected.

7.3.3 Rule 29.5.3 – Size of Parking Spaces and Layout

311. Rule 29.5.3 concerns the' Size of Parking Spaces and layout'. The only submissions relating to this rule²⁰⁶ arose with respect to ski field operators, and was the subject of a supplementary report to the Hearings Panel addressing the practicality of applying a number of the parking standards to parking areas within the Ski Area Sub-Zone. Consequent on those recommendations, it is proposed that the following provision be added to Rule 29.5.3:

This standard does not apply to parking, loading and associated access areas for Ski Area Activities in the Ski Area Sub-Zone.

7.3.4 Rule 29.5.4 – Gradient of Parking Spaces and Areas

312. There were no submissions on Rule 29.5.4. We recommend it be adopted as notified.

7.3.5 Rule 29.5.5 – Mobility Parking Spaces

- 313. The JEA Group submissions and Real Journeys Group sought that this rule be deleted or made 'less arduous'. We agree with Ms Jones that while the rule may be seen to 'duplicate' requirements under the Building Code, they enable requirements for such parking to be addressed prior to detailed building design. We also observe that they are typically specified in the parking standards for district plans, and recommend that the submissions be rejected.
- 314. As notified the table in section a. was not entirely logical. It appeared to say that 2 mobility spaces were required for between 11 to 100 total parking spaces, and another mobility space for every 50 parking spaces beyond that. We recommend amending the table to make that clearer. We consider that to be a Clause 16(2) amendment as it does not alter the overall intention of the rule.

7.3.6 Rule 29.5.6 – Drop off/Pick up outside Town Centre Zones

- 315. Rule 29.5.6 relates to drop-off/pickup (set down) areas in all zones except Town Centre Zones and applies to activities such as day care facilities, educational facilities and healthcare facilities.
- 316. The JEA Group submissions and Real Journeys Group lodged submissions drawing attention to an error in subclause (b) of the rule. As notified the rule specified that where calculation of required spaces results in a 'fraction of a space' the requirement gets rounded up to the next highest whole number. The rule erroneously referred to the fraction as being "0.05 or higher" when it should refer to "0.5 or higher". We recommend that the submissions be accepted and the correction made to the rule.

-

²⁰⁶ Submissions 2376, 2381, 2373, 2384, 2383, 2379 and 2382.

- 7.3.7 Rule 29.5.7 Reverse Manoeuvring for Day Care, Educational, or Healthcare Facilities
- 317. Two submissions were received on Rule 29.5.7. The Ministry of Education²⁰⁷ requested that subclause (a) be amended to refer to "new educational activities" rather than "educational facilities". Ms Jones did not support the qualification of "new" education activities²⁰⁸, on the basis that any change in the nature and scale of an existing education activity should provide for any necessary assessment of the provision of a drop-off area. We accept this advice and recommend that the submission be accepted in part, and that the word "facilities" be deleted and replaced with the word "activities".
- 318. The Oil Companies²⁰⁹ supported subclauses (b) and (c) with respect to reverse manoeuvring of heavy vehicles. We recommend that submission be accepted.

7.3.8 Rule 29.5.8 – Residential Parking Space Design

- 319. The JEA Group submissions, and Real Journeys Group sought that subclause (c) be amended so that any car space between a garage door and the road boundary (5.5 m) be measured between the garage door and the footpath instead.
- 320. We understand the potential concern here is that the rule should be confined to ensuring the footpath is kept clear of parked vehicles and driveways. We are aware that there are locations in the District where there are no footpaths (at least on one side of the street), or a grass verge between the footpath and the legal property frontage. The rule clearly refers to the road boundary, not the physical 'road' itself, and we consider the rule as drafted is more appropriate given the range of circumstances which can apply on property frontages. We recommend that the submissions be rejected.
- 321. In Section 7.3.2 above reference was made to a submission by the JEA Group submissions and Real Journeys Group regarding the need to provide for tandem parking, which among other things made reference to possible discrepancies between Rules 2.5.2 and 2.5.8. Further to this, Ms Jones advised that Rule 29.5.8 (e) required amendment to clarify that parks required for a residential flat may be located in tandem with other residential parking on site, as a means of improving potential urban design outcomes and amenity. It is recommended that subclause (e) of Rule 29.5.8 be amended to read as follows:
 - e. Where two parking spaces are provided for a site containing only a single visitor accommodation unit or a single residential unit, which may also include a single residential flat, the parking spaces may be provided in tandem.

7.3.9 Rule 29.5.9 - Queuing

322. Rule 29.5.9 relates to queueing spaces and received one submission in support from the Oil Companies²¹⁰. We recommend the submission be accepted. The same submitter also requested a related amendment adding a definition of "vehicle control point", as discussed above in Section 2.5. With reference to queueing space length, Rule 29.5.9 (c) currently makes reference to:

Submission 2151

²⁰⁸ V Jones Section 42A Report, paragraph 13.7

Submission 2484

Submission 2484

Queuing space length shall be measured from the road boundary at the vehicle crossing to the nearest vehicle control point or point where conflict with vehicles already on the site may arise.

323. With the addition to the definitions of the word "vehicle control point", the text stating ".... or point where conflict with vehicles already on the site may arise" can be deleted.

7.3.10 Rule 29.5.10 – Loading Spaces

- 324. Rule 29.5.10 sets out requirements for Loading Spaces in the BMUZ, the Town Centre Zones, and the LSCZ, with exceptions for specified streets. The rule as drafted attracted submissions from a number of utility providers who sought that an exception to the requirements be provided for unstaffed utility sites²¹¹. Ngai Tahu and Ngai Tahu Justice Holdings Ltd²¹² and Ngai Tahu Property Ltd²¹³ sought that provision be made for off-site parking or shared parking.
- 325. We consider it is appropriate that an exemption be provided for unstaffed utility sites and recommend that the submissions of the utility providers be accepted. However, we consider that off-site or shared parking arrangements should be the subject of assessment through the restricted discretionary activity status applying to the rule, and that the submissions of Ngai Tahu and Ngai Tahu Justice Holdings Ltd and Ngai Tahu Property Ltd be rejected.

7.3.11 Rule 29.5.11 – Surface of Parking Spaces, Parking Areas, and Loading Spaces

- 326. Rule 29.5.11 specifies standards with respect to the 'Surface of Parking Spaces, Parking Areas, and Loading Spaces'. During the course of the hearings, a number of issues arose with respect to the Ski Area Sub-Zones (SASZ) including the matter of parking areas associated with ski fields. This rule was subject to submissions on behalf of Darby Planning LP, Henley Downs Farm Holdings Ltd, Treble Cone Investments Ltd, Soho Ski Area Ltd Blackman's Creek No1 LP, Mount Christina Limited, Glencoe Station Limited and Glendhu Bay Trustees²¹⁴.
- 327. Following questions from the Hearings Panel, Ms Rowe presented a brief statement of supplementary evidence on behalf of the submitters²¹⁵. From this it became clear that for parking associated with ski fields, it was impractical to require the standards expected within an urban environment. Within ski areas, parking is managed by ski area operators with on-site staff to ensure the efficient use of parking areas, which are usually unsealed and with no marking of spaces. Accordingly it is neither practical or efficient to apply the following rules to parking areas within the Ski Area Sub-Zone:

Rule 29.5.3 – Size of Parking Spaces and layout
Rule 29.5.11 – Surface of Parking Spaces, Parking Areas, and Loading Spaces

328. Ms Rowe noted that the proposed amendment to the High Traffic Generating Activities rule meant that this would only apply to a new development and not to existing ski field operations,

²¹¹ Submissions 2194, 2195 and 2478

Submission 2335

Submission 2336

²¹⁴ Submissions 2376, 2381, 2373, 2384, 2383, 2379 and 2382.

Dated 27 September 2018

and accordingly this would be acceptable to her clients. Accordingly we recommend that the submissions be accepted in part and the two rules be amended to state:

This standard does not apply to parking, loading and associated access areas for Ski Area Activities in the Ski Area Subzone.

329. The Oil Companies²¹⁶ submitted in support of this rule and we recommend that the submission be accepted.

7.3.12 Rule 29.5.12 – Lighting of Parking Areas

- 330. Submissions were received on this rule from the JEA Group submissions and from Real Journeys Group complaining that the rule and in particular subclause (c) needed to be made 'easier to read'. QAC submitted that the rule be amended to include the Airport Zone, such that any parking area adjacent to the zone cannot result in more than 3 lux spill (horizontal or vertical) onto any adjoining site within the zone.
- 331. We agree that the subclause (c) as currently worded is quite lengthy and repetitive, and recommend that it be split into two parts. We also note that granting the relief sought in the submission by QAC would have added even more to the text of this subclause.
- 332. Ms Jones recommended that the QAC submission be accepted in part to apply to the Airport Zone at Wanaka, but not Queenstown, because Decision Rule 17.5.6 for the Airport Zone relating to Queenstown only imposes a limit on the lux spill of landside activities as received on adjacent residential zones and has no limit on the level of lux spill received on sites within the zone. Mr Kyle on behalf of QAC did not comment further on this matter in his evidence. We recommend that subclause (c) be amended as follows into a revised subclause (c) and a new subclause (d) as follows:
 - c. Such lighting shall not result in a greater than 10 lux spill (horizontal or vertical) of light onto any adjoining site within the Business Mixed Use Zone, the Town Centre Zones, and the Local Shopping Centre Zone, measured at any point inside the boundary of any adjoining site.
 - d. Such lighting shall not result in a greater than 3 lux spill (horizontal or vertical) of light onto any adjoining site that is zoned High Density Residential, Medium Density Residential, Low Density Suburban Residential or Airport Zone (Wanaka) measured at any point more than 2 m inside the boundary of the adjoining site.

7.3.13 Rule 29.5.13 - Bicycle Parking and the Provision of Lockers and Showers

333. The JEA Group submissions, Real Journeys Group, and the Ministry of Education²¹⁷ (with respect to schools) sought that the rules requiring provision for e-bicycle charging areas be deleted. As notified, the rule read as follows:

Bicycle parking, e-bicycle charging areas, lockers and showers shall be provided in accordance with the minimum requirements specified in Table 29.7 and the layout of short-term bicycle parking, shall be in accordance with Diagram 5 (bicycle layouts) of Schedule 29.2 (this is followed by matters of discretion)

Submission 2484

Submission 2151

- 334. In response, Ms Jones recommended that both Rule 29.5.13 and Table 29.7 be amended to remove reference to e-bicycles. She stated that her recommendation was strongly influenced by a technical paper attached to Mr Croswell's evidence which "concludes that the practicalities of requiring such facilities and the need for them given the relatively short average travel distances mean that it is unlikely that the benefits of providing them will outweigh the costs".²¹⁸
- 335. We support the recommendation, and that the submissions be accepted and that the words "ebicycle charging areas" be deleted from the Rule 29.5.13. We add at this point that further discussion with respect to provision for cycle facilities is contained later in this report with respect to submissions on Rule 29.11.
- 336. We note at this point that a consequential amendment is required to Rule 29.5.13 as a result of responding to a submission on Rule 29.15, Diagram 5 which relates to a bicycle parking layout. This is explained and addressed later in Section 15 below.

7.3.14 Rule 29.5.14 – Access Design

- 337. Rule 29.5.14 specifies the formed and legal widths required for access ways according to the number of units proposed to be served. The JEA Group submissions sought that site constraints be taken into account as a matter of discretion in applying the standards. Ngai Tahu Property²¹⁹ requested that the matters of discretion take into account urban design outcomes. Sean MacLeod²²⁰ sought that all parts of the rule except subclause (a) be deleted such that developments only need to comply with the QLDC Land Development and Subdivision Code of Practice (the CoP). Clark Fortune McDonald and Associates²²¹ opposed reference to the CoP in Rule 29.5.14, as it is a separate document to the PDP which can be updated regularly (unlike the PDP, without a plan change) with the result that reference could not be made to updated versions of the CoP. As notified subclause (a) read as follows:
 - a. All vehicular access to fee simple title lots, cross lease, unit title or leased premises shall be in accordance with Section 3 and Appendices E and F of Table 3.2 (Road Design Standards) of the QLDC Land Development and Subdivision Code of Practice 2015; except as provided for in 29.5.14b below.

•••

338. We consider there would be significant merit in adding urban design outcomes to the matters of discretion for this rule, as it will introduce an element of flexibility. It would also in part, address the concerns raised by the JEA Group submissions. We recommend that the submissions of the JEA Group submissions and Ngai Tahu Property be accepted, and a fifth matter of discretion be added reading:

Urban design outcomes

V Jones, Section 42A Report, paragraph 11.12 (b)

Submission 2336

Submission 2349

Submission 2297

339. Turning to the matter of cross-referencing to the CoP, Mr Geddes on behalf of Clark Fortune McDonald and Associates stated that:

"The code is an evolving document as evident by its outdated reference from the time of Chapter 29 notification in the authoring of the s 42A report. It is not subject to formal consultation and recognised policy assessment practices. The ambit or extent of the Code changes at a greater frequency than amendments can be authored to the District Plan and its assessment criteria. As such, I believe the references to the Code will appear obsolete within the infancy of the intended lifetime of the PDP".²²²

- 340. In her response, Ms Jones advised that the CoP 2015 was extant at the time that the chapter was drafted; it had now been replaced by the CoP 2018. She suggested that the rule be changed to make reference to this later iteration of the CoP. She also recommended that it simply be confined to referencing Table 3.2 of the CoP which, she said, had not changed in content since 2015. She also recommended that Policy 29.2.3.1 be amended to reflect this change in required compliance with the CoP (refer paragraphs 147 151).
- 341. We recommend that subclause (a) of Rule 29.5.14 be amended to read:
 - a. All vehicular access to fee simple title lots, cross lease, unit title or leased premises shall be in accordance with Table 3.2 (Road Design Standards) of the QLDC Land Development and Subdivision Code of Practice 2018 including the notes within Table 3.2 and Appendices E and F; except as provided for in 29.5.14b below.

. . .

- 342. We recommend that the submission of Sean MacLeod be rejected, as the standards specified are typically included in district plans, and provide the opportunity for an applicant to apply for resource consent as a restricted discretionary activity should they wish to depart from the standards for example, to achieve a better urban design outcome.
- 343. NZTA²²³ and Patterson Pitts²²⁴ lodged submissions supporting Rule 29.5.14. FENZ supported subclause 29.5.14(b)(i). We recommend that the submissions be accepted in part, subject to the amendments made to satisfy other submissions on the rule.
- 7.3.15 Rule 29.5.15 Width and Design of Vehicle Crossings Urban Zones
- 344. The only submission on this rule was that by NZTA²²⁵ in support. We recommend that submission be accepted.
- 7.3.16 Rule 29.5.16 Design of Vehicle Crossings Rural Zones
- 345. Rule 29.5.16 applies to the Rural Zone, Rural Residential Zone, Rural Lifestyle Zone, Wakatipu Rural Amenity Zone, and the Wakatipu Basin Lifestyle Precinct. The introduction to the rule reads as follows:

N Geddes, Statement of Evidence, paragraph 3.5

Submission 2538

Submission 2457

Submission 2538

Vehicle crossings providing access to a road other than the State Highway in the Rural Zone, Rural Residential Zone, Rural Lifestyle Zone, and Wakatipu Basin Rural Amenity Zone, and the Wakatipu Basin Lifestyle Precinct shall comply with Diagram 2 and with either Diagram 8, 9, or 10 of Schedule 29.2, as determined by the following standards:

...

- 346. NZTA²²⁶ sought that an advice note be added clarifying that the standards in Rule 29.5.16 do not apply to State Highways, except that in the case of such highways, Diagram 10 is applicable rather than Diagram 9 (as contained in Schedule 29.2 Interpretive Diagrams) in Chapter 29.
- 347. We agree with Ms Jones in her rebuttal evidence that it would be preferable to clarify this matter in the wording of the rule itself. We recommend that the introduction to the rule be amended by deleting the following words in the first line,
 - ...other than the State Highway....

and adding to the end of the introduction, the words:

...except that in relation to vehicular crossings providing access to a State Highway, reference to Diagram 9 shall be replaced with Diagram 10.

7.3.17 Rule 29.5.17 – Maximum Gradient for Vehicle Access

- 348. Sean MacLeod²²⁷ opposed this rule except for subclause (c) which makes a cross-reference to vehicle break-over angles in Diagram 2 of Schedule 29.2. This is only one aspect of vehicle gradient requirements for example subclause (a) sets a maximum gradient for any private way of 1 in 6. Such standards are typical in district plans. We recommend that the submission be rejected.
- 349. FENZ²²⁸ supported subclause (b) but have requested an additional matter of discretion seeking that any application in terms of the rule take into account adequate access by emergency vehicles to properties. We recommend that the submission be accepted and a third matter of discretion be added as follows:

Effects on the ability to provide adequate emergency vehicle access to the property/properties.

7.3.18 Rules 29.5.18 & 29.5.20

350. There were no submissions on Rules 29.5.18 and 29.5.20. We recommend they be adopted as notified.

7.3.19 Rules 29.5.19 & 29.5.21 – Sight Distances

351. Rule 29.5.19 addresses the 'Minimum Sight Distances from Vehicle Access onto State Highways', while Rule 29.5.21 addresses the 'Minimum distance between vehicle crossings onto State Highways'. NZTA²²⁹ supported both rules, but also sought that a matter of discretion be

Submission 2538

Submission 2349

Submission 2660

Submission 2538

added for Rule 29.5.19, which although a restricted discretionary activity, did not have any listed matters of discretion. We recommend that the following matter of discretion be added to the rule:

Discretion is restricted to effects on the safety of the transport network

352. We recommend that these submissions be accepted.

7.3.20Rule 29.5.22 – Minimum Distances of Vehicle Crossings from Intersections

- 353. The JEA Group submissions and Real Journeys Group submitted on this rule arguing that it is not necessary and can be dealt with under subdivision, or that the rule provide that urban design outcomes be a matter of discretion. This latter point is similar to that sought by the submitters on Rule 29.5.14 addressed earlier in Section 7.3.14.
- 354. Ngai Tahu Property Ltd sought that the rule be amended to reduce the minimum distance between vehicle crossings on intersections, and to add an additional subclause (e) permitting vehicle crossings opposite a 'T' intersection in some circumstances. We consider that the amendments sought by Ngai Tahu would be best addressed on a case by case basis as a restricted discretionary activity. However we consider that it is appropriate that (as with Rule 29.5.14) to provide additional flexibility with respect to achieving good urban design outcomes. For that reason we recommend adopting the recommendation of the reporting officer²³⁰ of adding the following matters of discretion to Rule 29.5.22:
 - b. Urban design outcomes;
 - c. The efficiency of the land use or subdivision layout.
- 355. We recommend both submissions be accepted in part, including that of Ngai Tahu Properties, as the amendment will add greater scope by enabling urban design outcomes in the subdivision layout to be taken into account in any departures from the separation distances specified under Rule 29.5.22 (b) and (c).
- 7.3.21 Rule 29.5.23 Minimum Distances of Vehicle Crossings from Intersections onto State Highways
- 356. Rule 29.5.23 received one submission in support from NZTA and we recommend that the submission be accepted and the rule be adopted as notified.

7.3.22 Rule 29.5.24 - Service Stations

357. Rule 29.5.24 received a submission from the Oil Companies²³¹ concerning subclause (j) of the rule. As notified, this required that tankers discharging fuel not obstruct the footpath or any part of the site intended for use by vehicles being served at refuelling positions or waiting for service. The submitters sought that provision be allowed to enable fuel tankers to obstruct refuelling positions for practical reasons when this was necessary. This reflects an operational necessity and we recommend that the submissions be accepted. As a result, we recommend subclause (j) is truncated to read as follows:

V Jones, Section 42A Report, paragraph 13.15

²³¹ Submission 2484

j. Tankers discharging shall not obstruct the footpath.

7.4 Table 29.4 Standards for Activities Within Roads

- 358. This short component of the rules structure in Chapter 29 comprises two Rules 29.6.1 and 29.6.2, which as notified, applied standards relating to remediation and reinstatement land within roads following the construction of transport infrastructure.
- 359. Both rules were challenged by the JEA Group submissions and by Real Journeys Group who sought that the rules be deleted in their entirety on the basis that they duplicate other processes. In recommending that the submissions be accepted, Ms Jones commented that:

"Such matters are adequately covered by the National Code of Practice for Utility Operators Access to Transport Corridors (the Code) which is a requirement under the Utilities Access Act 2010. This code applies to the activities of all transport corridor managers and utility operators throughout New Zealand. It provides a nationally consistent and cooperative framework for corridor managers and utility operators, to manage transport corridors while also providing for the access rights of utility operators".

360. We agree with her conclusions and recommend that the submissions be accepted and the rules under Part 29.6 be deleted from Chapter 29. A consequence of this is the renumbering of subsequent Rules and Tables in the recommended chapter as shown in Appendix 1.

8 SECTION 29.7 – NON-NOTIFICATION OF APPLICATIONS

- 361. Two submissions were received on this short section containing two rules. The Frankton Community Association ²³² sought that Rule 29.7.2 (a) be deleted. This provided that as a restricted discretionary activity, applications for park-and-ride facilities shall not be notified, but may require the written consent of other persons and may be limited notified. We would share the concerns of the Association if the activity were to be identified as non-notified under any circumstances, but we consider a reasonable balance has been struck here in that written consents may be required from affected parties, and the application may be limited notified to those parties. We recommend that the submission be rejected.
- 362. NZTA supported notified Rule 29.7.2 and we recommend that submission be accepted. This section is renumbered 29.6, and the rules are renumbered as 29.6.1 and 29.6.2.

9 SECTION 29.8 – ASSESSMENT MATTERS

- 363. This section of the rules framework sets out assessment matters which the Council must have regard to (but not be limited by) when considering applications for restricted discretionary and discretionary activity arising out of specified rules.
- 364. The JEA group submissions and Real Journeys Group have requested that all of the Assessment Matters in notified Rule 29.8 be deleted. This was not the subject of any detailed evidence from

-

Submission 2369

submitters, and it is noted that the inclusion of such matters is not typical of most chapters within the PDP.

365. Ms Jones stated that:

"In response, I am of the view that while including assessment matters is a departure from the approach taken in most chapters of the PDP (which do not have assessment matters), the complexity of the assessments that are required in relation to some of the transport activities and the absence of Council—adopted guidelines in relation to activity such as Park and Ride, necessitates inclusion of some Assessment Matters. In my view, the policies would be too unwieldy if they were to include all the necessary guidance and the option of referring to non-statutory guidelines and standards that have not been adopted by the Council would be less effective than including specific assessment matters within the PDP itself" 233.

- 366. We have a preference for ensuring that the format of chapter is consistent, but on balance, and given the nature of the rules framework in Chapter 29, and their detail and complexity, we accept that it is appropriate to maintain the Assessment Matters as a separate set of provisions in this case. We recommend that the submissions be rejected.
- 367. Queenstown Central²³⁴, as part of the submissions on Table 29.7 (Minimum Requirements for cycle parking, lockers and showers) sought that provision for cyclists and end of trip facilities be based on 'tenant demand'. Assessment Matter 29.8.6.1 (b) refers to bicycle parking, but omits end of trip facilities. These can be shared, thus allowing for more economic and efficient use of facilities. Accordingly we recommend that the submission be accepted in part, and 29.8.6.1 (b) be amended to read as follows:

Whether the required bicycle parking and end of trip facilities can be provided and maintained via a jointly use facility; and

.....

- 368. NZTA²³⁵ supported notified Rule 29.8.2.1 which sets out assessment matters relating to non-accessory parking, and 29.8.3 which sets out assessment matters for Park and Ride facilities. We recommend that the submissions be accepted.
- 369. Queenstown Park Ltd and Remarkables Park Ltd sought that an additional assessment matter (f) be added to notified Rule 29.8.3.1 with respect to Park and Ride facilities reading:
 - (f) reduces the demand on the roading network and provides an alternative to cars and other road based transport.
- 370. We note that subclause (c) states:

makes public transport more convenient and more pleasant, thereby encouraging commuters and other users to shift to public transport.

²³³ V Jones, Section 42A Report, paragraph 11.34

Submission 2460

Submission 2538

- 371. We consider the matter is already addressed, and no amendment is required. We recommend that the submission be rejected.
- 372. Notified Rule 29.8.5 sets out assessment matters for breach of standards relating to access, manoeuvring space and queueing space. FENZ sought that an additional assessment matter be added under 29.8.5.1 as a new subclause (f) (accesses and vehicle crossings), and under 29.8.5.5 as a new subclause (f) (vehicle access gradient) which addresses the need for access by emergency vehicles. We agree this is appropriate and recommend that the submission be accepted and that a new assessment matter be added to each of these as follows:

The provision of appropriate access for emergency vehicles.

373. Ms Jones also recommended that in response to submissions from Clark Fortune McDonald and Associates²³⁶, Darby Planning LP²³⁷, and the JEA Group submissions on 29.5.14 (Access) and 29.5.22 (Minimum distance of vehicle crossings from intersections) that the following 'complementary' assessment matters be added into (renumbered) Section 29.7. The affected provisions would be added under 29.7.5.1 (Access, manoeuvring space, queueing space), and 29.7.5.3 (Width of accessways). These rules as renumbered would read as follows:

29.7.5.1

- g. The extent to which the access design complies with Section 3 and Appendices E and F of the QLDC Land Development and Subdivision Code of Practice (2018) and:
- h. Any site constraints which affect the practicality of constructing to the standards set out in Table 29.3.

29.7.5.3

- d. The extent to which the access design complies with Table 3.2 and Appendices E and F of the QLDC Land Development and Subdivision Code of Practice (2018); and
- e. Any site constraints which affect the practicality of constructing to the standard set out in Table 29.3 of the QLDC Land Development and Subdivision Code of Practice (2018).
- 374. We consider the proposed amendments are useful for completeness in considering applications under these provisions, albeit that there is some element of duplication. We consider that the relief offered through these amendments provides further support to accepting the submissions in part.
- 375. Earlier in Section 7.1.6 we discussed submissions relating to the High Traffic Generating Activities Rule 29.4.10. We accept Ms Jones' recommendations and propose that a new assessment matter to be numbered 29.7.7.1 be added as follows, to provide a platform for assessing applications which breach the High Traffic Generating Activities rule:
 - **29.7.7** Restricted Discretionary Activity High Traffic Generating Activities 29.7.7.1 Whether and to what extent:

Submission 2297

Submission 2376

- a. an Integrated Transport Assessment has been provided with the application and is sufficiently detailed to provide a full understanding of the projected trip generation by all modes of transport, the accessibility of a proposal by all modes of transport, and the transport effects of the proposal and the proposed methods of avoiding or mitigating the transport effects;
- the trip generation and transport effects of the proposed land use or subdivision will
 be the same or similar in character, intensity and scale to those assessed and
 approved in an Integrated Transport Assessment for any existing resource consent
 approved for the site;
- c. the proposed land use or subdivision is in accordance with district plan provisions that were informed by a detailed Integrated Transport Assessment and will result in associated trip generation and transport effects that are the same or similar in character, intensity and scale to those identified in the previous assessment;
- d. Any improvements to the transport network either within the site or in the vicinity of the site are proposed, including additions of improvements to the active and public transport network and infrastructure and the road.
- e. the site and/or its frontage of been designed to accommodate any planned public transport infrastructure proposed by the Council;
- f. public and active transport infrastructure is proposed to be provided or upgraded or when planning for such infrastructure is not sufficiently advanced, spaces provided for such infrastructure to be installed in the future;
- g. public transport stops are provided in locations and at spacings that provide safe and efficient access to users;
- h. a Travel Plan is proposed to be provided containing travel demand management techniques;
- i. the amount of accessory parking propose will contribute toward travel demand management;
- j. a Development Agreement has been agreed to, as provided for by the Local Government Act;
- k. electric vehicle charging point/parking spaces are proposed to be provided.

10 SECTION 29.9 - MINIMUM PARKING REQUIREMENTS

- 376. As a result of our recommendations, this section as renumbered 29.8, and Table 29.5 is renumbered as 29.4. These rules in the PDP sets out the numeric standards for the provision of car parking for various activities and zones within the District. A number of the matters raised through submissions at a policy level have already been discussed earlier in this report with respect to the submissions on Objective 29.2.2, and Policies 29.2.2.1 29.2.2.10.
- 377. A number of submissions on the rules relate to minimum parking requirements and the ability to provide some of these off-site. Submissions from Ngai Tahu Property Ltd²³⁸ supported notified Rules 29.9.14 29.9.17, 29.9.21, 29.9.22 and Advice Note 29.9.38.1 (c), which relate to parking requirements for unit type visitor accommodation, commercial activities, offices, and restaurants. We recommend that this submission be accepted in part, to the extent that the rules as notified are recommended to remain substantially intact.
- 378. The JEA Group submissions and Real Journeys Group supported reductions in parking requirements from the ODP and oppose any increases from the ODP standards. A substantial

-

²³⁸ Submission 2336

number of submitters²³⁹ requested that the car park requirements be amended to require fewer car parks, more flexibility for off-site parking, a more robust consent assessment framework, or a 'reduction adjustment factor'. In contrast three submitters sought the retention of existing parking standards, or that they even be made more stringent.²⁴⁰

- 379. The overall approach taken to provision of car parking has been addressed at an objective and policy level under Objective 29.2.2 and its accompanying policies. Parking standards have been relaxed more particularly in town centres and their immediate environs, but have been largely retained elsewhere. This recognises that in town centres provision of expansive parking areas is uneconomic, promotes unsustainable volumes of circulating vehicle movements, and large areas of carparks detract from amenity values. It also tends to undermine public and active transport in those areas where these alternative transport options are provided or are being further developed. Conversely, in areas remote from town or commercial centres, and where public transport is absent or less available, the provision of parking is necessary to avoid overspill effects which can affect the streetscape and residential amenity. Overall, we are satisfied that subject to some minor further refinements, no major changes are required to the parking standards as notified. Our response to the various submissions are contained in Appendix 2 to this report.
- 380. A number of submitters sought amendments to the minimum parking requirements for visitor accommodation including coach parking. The Safari Group of Companies²⁴¹ sought that car parking for hotel developments be dealt with through the land use consent process. Hotel developments comprising more than 100 units or 150 rooms are subject to the high traffic generation rules, and under the amendments proposed to Rule 29.5.1 through these recommendations, will be exempt from having to comply with the minimum accessory parking requirements. For smaller hotel developments, where the minimum parking standards are not proposed to be met, a case can be argued under Policy 29.2.5.5 as a restricted discretionary activity. We do not consider this to be an unduly onerous regulatory burden for hotel developments. We recommend that the submission be accepted in part.
- 381. Remarkables Park Ltd²⁴² requested modelling and analysis of the parking requirements relative to the bulk and location of the visitor accommodation to be provided. Such an approach was not further developed through evidence to the hearing, and we recommend that the submission be rejected. Sean McLeod²⁴³ requested what we understand to be an additional standard under Rule 29.9 for homestays over and above those for residential developments. We received no evidence from Mr McLeod on this, and consider that no additional rule clarification is necessary. We recommend that the submission be rejected.

²³⁹ Including Submissions 2297, 2326, 2339, 2468, 2518, . 2547, 2585, 2593, 2194, 2195, . 2336, 2448, . 2492, . 2014, . 2136, 2349 and 2460

²⁴⁰ Submissions 2020, 2076 and 2238

Submission 2339

Submission 2468

Submission 2349

382. Remarkables Park Ltd²⁴⁴, Queenstown Park Ltd²⁴⁵ and the Safari Group of Companies Limited²⁴⁶ submitted on the minimum parking requirements for guestroom type visitor accommodation. It was noted that these had remained unchanged notwithstanding that minimum parking requirements for residential activities in unit type visitor accommodation had been reduced in many zones by way of comparison with the ODP requirements. Ms Jones agreed that it would be appropriate for the minimum parking requirements for guestroom type visitor accommodation be better aligned with those for residential and unit type visitor accommodation activities in the high density urban environments, but there was a lack of evidence that this would be appropriate in other locations. We concur with these conclusions, with the result that notified Rule 29.9.15 is split into two rules (renumbered 29.8.15 and 29.8.16). We recommend renumbered Rule 29.8.15 read as follows:

29.8.15	Guest room type visitor accommodation (e.g. hotels) in the: • High Density Residential Zone • Medium Density Residential Zone between Park and Suburb Streets Queenstown • Business Mixed Use Zone	1 per 4 guest rooms up to 60 guestrooms: thereafter 1 per 5 guestrooms. Footnotes (1)(2)(3) In addition, where over 50 guestrooms are proposed over one or more sites: 1 coach park per 50 guestrooms, provided that coach parks may overlay the required car parking spaces or may be located off site provided that where located off site in accordance with Rule 29.5.2, a loading area shall be provided on the site containing the visitor accommodation.	1 per 20 beds Footnotes (1)(2)(3)(4)

383. We recommend renumbered Rule 29.8.16 be amended to exclude reference to zones listed in Rule 29.8.15 as amended:

Guest room type visitor accommodation (e.g. hotels) in all zones, other than those zones listed in Rule 29.9.15.

384. The JEA Group submissions and Real Journeys Group opposed any increase in parking requirements for visitor accommodation above that in the ODP. Remarkables Park Ltd²⁴⁷ considered one coach park per 50 rooms to be excessive, requesting an upper limit on the number of coach parks, and a reduction in car parking where coach parking is provided. Similarly, the Safari Group of Companies²⁴⁸ requested that appropriately located hotels not be required to provide a specific number of on-site total carparks, while Ngai Tahu Property Ltd²⁴⁹ sought that no carparks be provided for a development of less than 30 units.

Submission 2462

Submission 2468

Submission 2339

Submission 2462

²⁴⁸ Submission 2339

Submission 2336

- 385. We agree with the reporting officer's conclusions²⁵⁰ that the relief sought in a number of these submissions is at least partially addressed by the provisions of Chapter 29 as notified. Rule 29.5.2 allows for coach parking to be provided off-site. We consider an upper limit on the number of coach parks is superfluous, as we cannot imagine the circumstances under which a developer would seek to 'oversupply'. Notified Rules 29.9.10, 29.9.14, 29.9.15 and 29.9.16 provide that visitor accommodation containing less than 30 units or 50 guestrooms does not need to provide coach parking.
- 386. Having regard to 'substitution' of coach and vehicle parking, it is noted that renumbered Rules 29.8.10, 29.8.14, 29.8.15 and 29.8.16 contain the following provision which at least addresses in part the concerns raised by Remarkables Park Ltd:
 - provided that coach parks may overlay the required car parking spaces or may be located off site, provided that where located off–site in accordance with Rule 29.5.2, a loading area shall be provided on the site containing the visitor accommodation.
- 387. There will be no minimum car parking requirements on hotels of over 100 units as a result of these recommendations, with parking addressed through the high traffic generating activity rule, or on hotels of any scale located in the Town Centre or Local Shopping Centre zones, and only limited parking required in the High Density Residential and Medium Density Residential zones, where most hotel developments would be expected to occur. No on-site coach parking requirement is required for hotels in any location. We consider that the regulatory framework for parking associated with hotels is both liberal and flexible, and no further changes are required. We recommend that the submissions be accepted in part, on the basis of the rule provisions as they stand and further amendments as recommended in this report.
- 388. With respect to visitor accommodation parking requirements in the Lower Density Suburban Residential²⁵¹ and ARHM zones, we consider increasing minimum parking requirements for visitor accommodation is justified as being consistent with parking requirements for residential units. We consider that preferential parking requirements for visitor accommodation could not be justified on either amenity grounds, or in terms of potential adverse effects, and would appear to have the effect of distorting the market in primarily residential areas in favour of visitor accommodation. Amenity issues associated with visitor accommodation in the zone are also further addressed in the Hearings Panel's Report 19.2. We recommend that submissions opposing increased parking standards in the zone be rejected.
- 389. In contrast, Sean McLeod²⁵² sought that the parking requirement for residential visitor accommodation be increased to a level where (for example) a dwelling with five bedrooms would need to provide three car parks²⁵³. On one hand this may be beneficial for larger travel groups, but also has the countervailing effect of incentivising extensive on-site provision for car

²⁵⁰ V Jones, Section 42A Report, paragraph 12.30

We note that notified references to the Low Density Residential Zone need to be changed to Lower Density Suburban Residential Zone (LDSRZ). This is a change consequential on the decisions on Stage 1 of the PDP and we recommend it be made throughout Chapter 29 under clause 10 of the First Schedule to the Act.

Submission 2349

V Jones, Section 42A Report, paragraph 12.30(g).

parking for residential visitor accommodation with adverse amenity outcomes. We recommend that the submission point be rejected.

- 390. Four submissions were lodged specific to residential minimum parking requirements. Aaron Cowie²⁵⁴ sought that minimum vehicle parking requirements for residential units be reduced and/or removed and replaced with other kinds of incentives. Sean McLeod²⁵⁵ sought that the minimum parking requirements for all residential zones be amended to one car park for a one-bedroom unit or flat, two parks for 2 to 3 bedroom units or flats, and 0.65 times the number of bedrooms beyond that generally higher than the notified plan standards. The JEA Group submissions and Real Journeys Group requested that the provisions for residential flats to have a car park be removed. This is on the basis that this would assist affordability and enhance urban design, as cars would not be parked in front of the units. GRB Limited²⁵⁶ requested a definition of worker accommodation and an amendment to the notified Rule 29.9.1, such that workers accommodation in the BMUZ would not be required to provide accessory parking.
- 391. The approach taken in the PDP is to significantly relax car parking requirements in the MDRZ and HDRZ and the Town Centre zones, but not in other residential zones where the cost of providing parking is lower, access to alternative transport modes is less, and there is lower pedestrian movement. Our recommendations propose that parking required for residential flats may be located in tandem with other residential parking, as a result of recommending an amendment to Rule 29.5.8.
- 392. A number of submissions sought changes to the minimum parking rates for commercial activities, including offices, industrial and service activities, utilities and service stations. Queenstown Central Ltd²⁵⁷ requested an alternative minimum parking requirement for industrial and service activities reflected in the low occupancy of the spaces. Relying on the evidence of Mr Crosswell, Ms Jones recommended that the rule be amended to enable it to be calculated on the gross floor area, or full-time equivalent staff numbers whichever was the lesser. She stated²⁵⁸:

"While I recognise the costs of this approach such as difficulties in ensuring that sufficient parking is provided when a permitted change in use occurs within an existing building and causes spillover effects on two adjacent roads, I accept that such effects should be minimised by the market/developers (who have a vested interest in providing sufficient parking, provided free parking is not provided on the road) and by Council enforcing its Traffic and Parking Bylaw to avoid inappropriate parking on roads".

393. We were not persuaded that the amendment supported by Mr Crosswell was appropriate, given that many of these activities are located in areas where alternative transport modes are limited or non-existent. Furthermore there was evidence that in some areas, notably the mixed use areas of Wanaka, there was an unacceptable level of spillover into adjoining streets. We consider that the argument for reduced parking standards is more compelling in town centres and areas immediately adjoining town centres, along with greater scope for offsite parking.

Submission 2014

Submission 2349

Submission 2136

²⁵⁷ Submission 2460

V Jones, Section 42A Report, paragraph 12.40

While a developer may 'have an incentive' to provide adequate car parking, we were not persuaded that this extends to subsequent owners who may wish to use a building for more intensive commercial uses employing more staff, or with more visitors/customers.

- 394. We consider that relying on enforcement to address the effects of overspill parking, was effectively an 'ambulance at the bottom of the cliff' approach. It was apparent that the characteristics of the parking provision in such areas had not been adequately addressed, or even addressed at all, by the Council's consultants. We recommend that the submission of Queenstown Central be rejected.
- 395. The JEA Group of submissions and Real Journeys Group expressed concern that there was a potential overlap between the minimum parking requirements for 'commercial' activities (which includes offices), and those for offices as an activity in itself. Rather than changing the definitions, Ms Jones proposed that the rules be 'refined' and that Rules 29.9.17 (and 29.9.18 in relation to industrial activity) be amended. While not ideal, we consider this approach is a pragmatic one which addresses the concerns raised by the submitters. We recommend adding the following words in the activity column of renumbered Rules 29.8.18 and 29.8.19:
 - ... other than where the commercial activity is more specifically defined elsewhere in renumbered Table 29.4.
- 396. Chorus²⁵⁹, and Spark New Zealand²⁶⁰ sought that a new rule be inserted into Table 29.5 stating that no parking spaces be required for an unstaffed utility. This is similar to the relief sought with respect to loading spaces addressed earlier in this report in Section 7.3.10. Noting that utilities are normally designated (and therefore exempt from the application of the rules of the PDP) we recommend that a new Rule 29.8.39 be added and that the submission point be accepted in part. The proposed rule would provide as follows:

29.8.39	Unstaffed utility	0	1 for any unstaffed utility which
			includes a building or structure
			with a GFA of over 25m ² .

- 397. The Oil Companies²⁶¹ requested that notified Rule 29.9.26 be amended to remove requirements for staff/guest parking at service stations. We do not consider complete exclusion from the rule is justified, but recommend that the rule be amended to reduce the minimum parking requirements from 3 to 2 spaces, under renumbered Rule 29.8.27, and that the submission be accepted in part.
- 398. B Giddens Trust²⁶² and McBride Street Queenstown Limited²⁶³ sought that notified Rule 29.9.1 be amended to require nil parking in the Local Shopping Centre Zone; and in the case of the latter submitter, specifically their properties at 14, 16, 18, 18B and 20 McBride Street. Relying on Mr Crosswell's evidence, Ms Jones recommended that it was not necessary to rely on

Submission 2194

Submission 2195

Submission 2484

Submission 2585

Submission 2593

minimum parking requirements in the Local Shopping Centre Zone as they were generally small in size, the spillover effects would be small, many already relied largely on parking on—street, and their physical layout would not support increased on-site parking even if they were to redevelop. Ms Jones added that any large scale development within the zone would be subject to the High Traffic Generation Activity rules, which would enable parking provision to be assessed. Such a scenario might well arise where a new local shopping centre were developed outside existing centres.

399. In this case we were persuaded that on balance, the submission be accepted in part, and that renumbered Rule 29.8.1 be amended by adding the following zone to the list of zones with nil parking requirements:

Local Shopping Centre Zone

- 400. C and J Properties Ltd²⁶⁴ requested that on-site parking requirements be reduced in circumstances where the activities were located in close proximity to public transport networks, public car parking, or where on-site cycle parking facilities were provided. B Giddens Trust²⁶⁵ and McBride Street Queenstown Limited²⁶⁶ requested a 'parking reduction adjustment factor' be added for all zones to enable a percentage reduction in car parking requirements. The Safari Group of Companies Limited²⁶⁷ requested that the term accessory parking be clarified, and where reduced parking would be appropriate.
- 401. We consider that the matters raised in the submissions have been addressed in part through Policy 29.2.2.5 as amended by these recommendations, which sets out the circumstances in which reduced car parking may be appropriate. Accessory parking is already defined in Chapter 2 of the PDP (Definitions). In addition, amendments recommended to Rule 29.5.1 have the effect of clarifying that High Traffic Generating Activities do not need to comply with the minimum accessory parking requirements, which provides further flexibility with respect to parking matters. We recommend that the submissions be accepted in part.
- 402. Remarkables Park Ltd²⁶⁸ requested that ratios for on street parking, and alternatives, be included in Chapter 29. Ms Jones referred to recommendations made to amend notified Rule 29.5.14 which addresses access and road design, and which was addressed earlier in our recommendations in Section 7.1.14. She recommended that this rule only refer to Table 3.2 of the Council's Code of Practice, under which the provision of on-street parking is considered as part of assessing controlled or restricted discretionary applications for land use or subdivision. It provides greater flexibility for assessing road design on a case-by-case basis through land-use and subdivision applications, although it is unclear whether this would address the concerns of the submitter. In the meantime, we recommend that submission be accepted in part.
- 403. The JEA Group submissions and Real Journeys Group requested that lobbies, circulation spaces, etc, be excluded from the measurement of gross floor area (GFA) and thereby not included in parking calculations. We understand this would be inconsistent with common practice, and

Submission 2518

Submission 2585

Submission 2593

Submission 2339

Submission 2568

necessitate reconsideration of all the GFA based minimum parking requirements in the PDP, which we consider unnecessary, and which would create uncertainty. We recommend that the submissions be rejected.

404. FENZ²⁶⁹ sought that Table 29.5 be amended so that an activity of 'Emergency Service Facilities' be specifically identified. Such facilities fall within the definition of a 'community activity' under Chapter 2 of the PDP, but the submitter observes that there is no specific category under the community activity listing in Table 29.5 that would include fire stations. Accordingly we recommend that the submission be accepted and that an additional Rule 29.9.40 be added as follows:

29.8.40	Emergency Service Facilities	1 space/emergency service vehicle bay	1 space/emergency service vehicle bay

- 405. QAC²⁷⁰ requested that a new advice note be added to clarify where there was an inconsistency between the transport provisions of Chapter 17 and Chapter 29, Chapter 17 shall prevail. This was addressed earlier in Section 6.1. While in practical terms there is unlikely to be an issue with the provision of parking within the Airport Zone, for reasons of consistency we recommend that renumbered Rule 29.8.1 specifically provide that there is a nil minimum accessory parking requirement in relation to the Queenstown Airport Terminal facility in order to be consistent with Rule 17.3.2.6. The wording to be added to the first column of Table 29.5 would read as follows:
 - Within the immediate environs of the Queenstown Airport Terminal facility located within the Airport Zone.

11 SECTION 29.10 - THRESHOLDS FOR HIGH TRAFFIC GENERATING ACTIVITIES

- 406. As a result of our recommendations, this section is renumbered as 29.9, and Table 29.6 as renumbered as 29.5. Ngai Tahu Property Ltd²⁷¹ sought that the threshold for high traffic generating activities under notified Rule 29.10.1 be increased from 50 dwellings to 100 dwellings. In his evidence for the submitter, Mr Carr qualified the submitter's position by stating that higher density development generates lower traffic levels during peak hours than lower density suburban development, because there was usually access to non-car modes of travel, the units were smaller, and hence had fewer occupants and cars. He considered that, at development of this density, 50 units would generate traffic volumes between 0.3 and 0.5 vehicles per unit in the peak hour. For that reason he considered that the threshold should be increased to 100 dwellings for medium and high density residential development.²⁷²
- 407. Mr Crosswell disputed this matter at some length. His overall conclusion was that the Auckland Unitary Plan provisions were designed to avoid duplication within the rules structure of that plan rather than to provide an easier regulatory process, and were promulgated on the basis of

Submission 2660

Submission 2618

Submission 2336

A Carr, EiC, paragraphs 3.31-3.36.

a frequent and highly developed public transport system²⁷³. We note also that larger scale higher density developments would require consent at least as a restricted discretionary activity anyway, for reasons relating to building design, so the relief provided by increasing the traffic generation threshold may be of limited value. Although we considered the matter was finely balanced, we concluded that given the context of Queenstown and the wider district, the high traffic generation threshold for all housing development should remain at 50 units.

408. Finally on this matter, the point was raised during the hearing that developers would seek to escape the application of the rule by putting forward staged developments (say) for 49 units. We accept that that such a scenario as possible, but observe that if the threshold was raised to 100 units, a similar argument could be mounted, but the potential effects would be greater. We concluded that this is not a significant factor influencing our recommendations.

12 SECTION 29.11 - MINIMUM REQUIREMENTS FOR CYCLE PARKING, LOCKERS AND SHOWERS

409. As a result of our recommendations, this section is renumbered as 29.10, and Table 29.7 is renumbered as 29.6. Queenstown Central Ltd²⁷⁴ sought that the requirements for cycle parking, lockers, showers, and end of trip facilities be removed or reduced. In his evidence for the submitter, Mr Thompson compared the rates for provision for cycle facilities required in the PDP with other local authorities and stated that:

"In all cases, it can be seen that the proposed rates for Queenstown are significantly in excess of both Auckland and Christchurch. The variance becomes more pronounced as the GFA of a particular scenario increases".²⁷⁵

- 410. He tabled a set of amended provisions which he stated would typically fall between those currently required under the district plans for Auckland and Christchurch, with the latter being higher than Auckland. Mr Thomson's evidence included a helpful comparative table. In their rebuttal evidence, Council officers recommended reduced provisions which would result in the requirements for Queenstown being at the 'upper end' of the Christchurch requirements, and in some cases beyond that. As an example, for a hypothetical Christchurch office development of 5000m² GFA, 10 cycle spaces would be required in the central city, 7 outside the central city; and in the case of Auckland 5 spaces. Queenstown provisions under notified Rule 29.11.1 would require 11 cycle spaces.
- 411. We are conscious that Queenstown, and the district generally, has a significant cycle network, including a substantial network which is off-road, and this will be further developed. For this reason, we consider it is important to maintain support for cycling. We recommend that the version of the cycle and end of trip facilities contained in notified Table 29.7, amended as proposed in the officers' reports be adopted, with the following exceptions (renumbered) which would bring the requirements closer to those required in Christchurch;

S Crosswell, Rebuttal Evidence, paragraphs 4.11-4.14.

Submission 2460

²⁷⁵ G Thompson, EiC, paragraph 6.4

- 29.10.1 Office: Customer/Visitor Short Term Bicycle Parking amend from two bicycle spaces for the first 500m² GFA and one space every 500m² GFA thereafter, to read two bicycle spaces for the first 500m² GFA and one space for every 750m² GFA thereafter; and;
- 29.10.5 Restaurants/cafes Taverns and Bars: amend from two bicycle spaces for the first 125 m² PFA and one space for every 125m² GFA thereafter, to read two bicycle spaces for the first 125m² PFA and one space for every 150m² GFA thereafter.
- 412. The amendments recommended by the officers with respect to the Queenstown Central submissions included relaxing the required 'End of trip facilities' applicable to notified Rules 29.11.1 29.11.6 relating to locker facilities, and removing the requirement for restaurants as a separate activity under notified Rule 29.11.9, as this duplicates Rule 29.11.5. Recommendations also included relaxing the standards for private long term bicycle parking for offices, and for industrial and service activities in notified Rules 29.11.1 and 29.11.2. On this basis, and allowing for amendments recommended by Council officers, we recommend that the submission be accepted in part. (As a result of the recommended deletion of notified Rule 29.11.9, the subsequent rules will require to be renumbered 29.10.10 29.10.13).
- 413. A further matter arose with respect to the submissions. Ms Jones recommended that a minor amendment be made to notified Rule 29.5.13 to clarify that Diagram 5 also includes a minimum aisle depth and to include an advice note that further guidance on alternative layouts is available in the Cycle Facilities Guidelines, QLDC 2009. This is considered to provide a better alternative to specifying through complex rules the comprehensive range of alternative cycle park layouts. We agree and recommend the addition of an advice note under Rule 29.5.13 that would read:

Further guidance on alternative bicycle parking layouts such as hanging bikes is presented in the Cycle Facilities Guidelines, QLDC 2009.

- 414. Public Health South²⁷⁶ requested that 1 shower be required for offices, industrial and service activities, healthcare facilities, restaurants/cafes/taverns/bars and day care facilities wherever 2 8 long term bicycle parking spaces are required. As notified, the rules would only require showers where larger numbers of bicycles are required related to the size of the business concerned set at 10 spaces or more. We consider it would be unreasonable to require such provision for small businesses where the number of visitors or staff is such that this requirement would be unnecessary and onerous. We recommend that the submission point be rejected.
- 415. The Frankton Community Association²⁷⁷ requested that Park and Ride should have its own specific cycle parking requirements. While we consider there is some merit in the submitters request, no specific provisions were put before us by any parties that we can consider in terms of section 32AA. We recommend the submission point be rejected.
- 416. The JEA Group of submissions and Real Journeys Group requested that the reference to electric bicycles in Rule 29.5.13 and Table 29.7 be deleted. The Ministry of Education ²⁷⁸ requested that

Submission 2040

Submission 2369

²⁷⁸ Submission 2151

- e-bicycle charging, lockers and showers should not be required in relation to education activities.
- 417. Earlier in Section 7.1.13 of these recommendations we discussed the issues related to provision for e-bicycles, and agreed with the JEA Group submissions and Real Journeys Group that these provisions should be deleted for the reasons explained therein. We recommend the submission be accepted.
- 418. The Oil Companies²⁷⁹ requested that renumbered Rule 29.10.10 (which provides that retail activities of less than 300m² not provide any cycle parking facilities) be retained. We recommend that the submission point be accepted.
- 419. Active Transport Wanaka²⁸⁰ supported notified Rule 29.11 and we recommend that their submission be accepted in part, in reflection of amendments made and described in the preceding text.

13 SECTION 29.13 - HEAVY VEHICLE PARKING LAYOUT

- 420. As a result of our recommendations, this section is renumbered as 29.12 and Table 29.8 is renumbered as 29.7. Ngai Tahu Property Ltd²⁸¹ requested that the Table be amended so that it only applies to minimum bay dimensions; to note that unimpeded manoeuvring is required into the space provided; to prescribe a minimum dimension of 13.6 x 2.7 m; and to require the provision of a pedestrian access in relation to coach parking. The basis for the submitter's concerns primarily centred on a lack of flexibility with proposed provisions with respect to the manoeuvring and parking of heavy vehicles²⁸².
- 421. The officer's response in rebuttal evidence was to recommend adding an advice note following renumbered Table 29.8. This would state that the Council would consider alternative heavy vehicle parking arrangements that show design vehicle tracking curves which demonstrate unimpeded manoeuvring in reverse manoeuvres. The rationale for this was that it would avoid the uncertainty that might arise if the rule itself were to include qualitative parameters requiring traffic experts to assess compliance. She also recommended that an additional column be added specifying minimum widths of stalls and widths of access paths to service coaches. This would specify:
 - 3.5 m stall width and 1.5 m wide pedestrian access path to service tour coaches
- 422. We accept that recommendation for the reasons Ms Jones gave. In addition, we accept Ms Jones' recommendation for the reasons given, that an advice note be added (in preference to qualitative criteria) stating as follows:

Advice note: Alternative heavy vehicle parking arrangements may be appropriate where design vehicle tracking curves to demonstrate unimpeded manoeuvring into spaces with no

Submission 2484

Submission 2078

Submission 2336

A Carr, EiC, paragraphs 6.1-6.9.

more than one reverse manoeuvre permitted when entering and no more than one reverse manoeuvre permitted upon exiting.

423. We recommend that subject to these amendments, that the submission be accepted in part.

14 SECTION 29.14 - SCHEDULE 29.1 - ROAD CLASSIFICATION

- 424. As a result of our recommendations, the section is renumbered 29.13. Paterson Pitts Wanaka²⁸³ supported the road classification maps but considered them difficult to interpret and requested that they be added to the planning maps or placed after the interpretive diagrams. Ms Jones advised that it was the Council's intention to move the District Plan mapping information entirely to an electronic GIS viewer platform which would greatly insist interpretation. She stated (and we agree) that the scale of the PDP maps would not enable road classifications to be readily legible, and we recommend that the submission point be rejected.
- 425. The following reclassifications were sought in submissions:
 - Queenstown Central Ltd²⁸⁴ requested that Grant Road be classified as a collector road (whereas at present the Schedule identifies that part of Grant Road from State Highway 6 to the Shopping Centre Entrance as an arterial road, and the balance as a collector road);
 - B. Giddens Trust²⁸⁵ and McBride Street Queenstown²⁸⁶ requested that McBride Street be classified as a local road, instead of as a collector road as shown in the Schedule;
 - C. Dagg²⁸⁷ requested that the section of Malaghans Road between Dalefield and Hunter Roads be classified as a collector road instead of an arterial road as shown in the Schedule;
 - NZTA²⁸⁸ requested that reference to Remarkables View at the endpoint of State Highway
 6A at Frankton be removed and replaced with an accurate reference point;
 - NZTA requested an amendment to change the reference to 'State Highway 8' under Luggate to read 'State Highway 8A'.
 - QLDC²⁸⁹ requested that the whole of the Wanaka Mount Aspiring Road be identified as a collector road.
- 426. We were advised that, based on the One Network Road Classification, the Council's classifications were based on the standardised best practised approach used by NZTA and local authorities to classify roads.
- 427. It was considered that Grant Road should remain classified as an arterial to the Shopping Centre 'Entrance' as this reflected the traffic volumes, road design and future function of this part of the road. Accordingly we recommend that this submission be rejected, but that the point where the arterial section ends be more accurately defined. With respect to McBride Street, while its current design was one of a local road, its role and current traffic volumes are consistent with a collector road. It was noted that this classification requires larger scale developments to be

Submission 2457

Submission 2460

Submission 2584

Submission 2593

Submission 2586

²⁸⁸ Submission 2538

Submission 2539

designed in a manner that avoids reverse manoeuvring and requires greater separation of vehicle crossings. Failure to achieve that now could be inimical to the future use of the road. We accept that assessment and recommend that this submission be rejected.

- 428. The classification of Malaghans Road as an arterial road was considered entirely appropriate as it is a key connector road between Queenstown, Arthurs Point and Arrowtown, and reclassifying a short section of it would be illogical and inappropriate. We agree and recommend that this submission be rejected.
- 429. One end of State Highway 6A commences at Middleton Road rather than at Remarkables View, although this does not alter the classification or necessitate any change to the maps. However it is recommended that the description be changed from Remarkables View to Middleton Road, and the submission point accepted in part. The reference to State Highway 8 with reference to Luggate is incorrect, and should read 8A. We recommend that the submission be accepted.
- 430. The whole length of the Wanaka Mount Aspiring Road is a collector road as shown on the road classification maps, and the amendment sought by QLDC would align the Schedule with the maps. We recommend the submission be accepted.
- 431. During the course of the hearing it was noted that Industrial Place off Gorge Road had been classified as an arterial road in error. We recommend that this matter be addressed as part of Stage 3 of the review of the PDP.

15 SECTION 29.15 - SCHEDULE 29.2 - INTERPRETIVE DIAGRAMS

- 432. As a result of our recommendations, the section is renumbered as 29.14. During the course of the hearing, Mr Carr²⁹⁰ on behalf of Ngai Tahu Property, drew to our attention that the aisle width requirements in Chapter 29 were in excess of the standard normally adopted in district plans, which was based on AS/NZS2890.1:2004. He said that the Council's proposed standard was inefficient and would result in an increase in the amount of land required for a given number of carparks. In his rebuttal evidence for the Council, Mr Smith maintained that the standard referred to by Mr Carr was old, and set absolute minimum standards. In his opinion caution was required as he claimed there was anecdotal evidence that drivers were avoiding parking buildings because of the perceived difficulty of parking in narrow spaces. On balance, we prefer the evidence of Mr Smith in this particular case, bearing in mind the large number of larger vehicles and tourist drivers in the region. We recommend that the submission be rejected.
- 433. Ngai Tahu Property Ltd and Ngai Tahu Justice Holdings²⁹¹ and Ngai Tahu Property Ltd²⁹² sought that Diagram 5 be amended to include additional layout options, similar to those provided for in the Christchurch District Plan as Appendix 7.5.2, Figure 2. This plan relates to the Bicycle Parking Layout. Ms Jones disagreed on the grounds that it would make the diagrams too complex, given that the diagram as notified provides key minimum dimensions that would cater for most situations with the exception of cargo bikes. We accept this advice and recommend

Evidence of A Carr, paragraphs 5.2 – 5.9

²⁹¹ Submission 2335

Submission 2336

that the submission be accepted in part and Rule 29.5.13 be amended to add the following advice note:

Advice Note

Further guidance on alternative bicycle parking layouts such as hanging bikes is presented in the Cycle Facilities Guidelines, QLDC 2009.

- 434. Public Health South²⁹³ sought that Diagram 8 relating to Access Design be amended to demonstrate its application when dedicated cycle lanes are present. The Council officers responded that an amendment was not required as the diagrams illustrate layout dimensions based on the location of the edge of the seal, and are appropriate regardless of how the road space is used. We recommend that the submission be rejected.
- 435. NZTA submitted that Diagram 9 be amended to state that it is not suitable for application to State Highways. Ms Jones noted that the only rule that refers to Diagram 9 is Rule 29.5.16 which states that the diagram applies to vehicle crossings providing access to a road *other than* the state highway. As no amendment is therefore required, we recommend the submission be rejected.

16 OVERALL CONCLUSIONS ON RULES

- 436. Having considered all the evidence and submissions relating the rules, we consider the changes we are recommending to be the most appropriate way to achieve the objectives and implement the policies within the scope provided by submissions.
- 437. The amendments are primarily in the nature of refinements and will result in greater efficiency and effectiveness. Overall, these efficiencies are considered to maintain the quality of the urban environment in particular, and through reducing unnecessary consenting will at least indirectly have economic benefits and benefits for continued employment growth.

17 RECOMMENDED AMENDMENTS PURSUANT TO CLAUSE 16(2)

438. Clause 16(2) of the First Schedule to the Act provides that:

(2) a local authority may make an amendment, without using the process in the schedule, to its proposed policy statement or plan to alter any information, where such alteration is of minor effect or may correct any minor errors.

- 439. We have set out below our recommendations for amendments pursuant to Clause 16(2). We have not included circumstances where consequential changes are required as a result of changes to policy/rule numbers, or where cross-references have been made in the notified version to provisions have been recommended for deletion.
- 440. The amendments made to the text under Clause 16(2) below have already been included in the text changes attached in Appendix 1. Except where indicated otherwise, the clause numbers

-

²⁹³ Submission 2040

reflect those as renumbered as a result of our recommendations, except where indicated otherwise.

- 1) Policy 29.2.3: insert the word "of" between the words "modes" and "transport".
- 2) Policy 29.2.4.1: delete the word "areas" in the second line of the policy and replace it with the word "zones".
- 3) Rule 29.3.3.1 (a):delete the words "any zoning including subzones, ceases to have effect from the time the land is vested or dedicated as road" and replace it with the words "at the time land is vested or dedicated as road, the land shall no longer be subject to any zone provisions, including sub zone provisions."
- 4) Rule 29.3.3.6: delete the words in the rule reading "do not override" and replace them with the words "apply in addition to".
- 5) Rule 29.4.6, second bullet point: add the word "and" between the words "sites" and "compatibility".
- 6) Rule 29.4.9, third bullet point: amend the words "amount, location....." to read "The amount, location....."
- 7) Rule 29.4.14: amend the word "Note" to read "Advice Note".
- 8) Rule 29.4.17, first bullet point: amend the words "the effects on traffic safety" to read "effects on traffic safety".
- 9) Rule 29.5.1: amend the title of the rule from "Accessory Parking" to "Minimum Parking Requirements".
- 10) Rule 29.5.2, subclause (d) (v): delete the words "in relation to the above".
- 11) Rule 29.5.5: reformat Rule 29.5.5 to clarify the number of mobility parks where the number of total parking spaces ranges between 11 and 100, and over 100 spaces.
- 12) Rule 29.5.12, Matters of Discretion, first bullet point: amend the word "pedestrian" to read "pedestrians".
- 13) Rule 29.5.14: change title from "Access Design" to read "Access and Road Design".
- 14) Rule 29.8.2, second bullet point: delete the word "Suburb" and replace it with the word "Hobart".
- 15) Rule 29.8.9, first column: delete the words "or a registered homestay".
- 16) Rule 29.8.10, second bullet point: delete the word "Suburb" and replace it with the word "Hobart".
- 17) Rule 29.8.15, second bullet point: delete the word "Suburb" and replace it with the word "Hobart".
- 18) Rule 29.8.41 .1 (c) delete the word "dwelling" in the 2nd to last line and replace it with the words "residential unit".
- 19) Rule 29.9.1, second and third columns: delete the word "dwelling" and replace with "residential units".
- 20) Rule 21.9.9, first column: add the words "including subdivision" after the words "all other activities".
- 21) Notified is Rule 29.12.1 (7): delete -(duplicates Rule 29.5.3 (b)).
- 22) Schedule 29.1 Road Classification: amend (Grant Road) by deleting the words "shopping centre entrance" and replacing it with the words "Road 8 as shown on the Frankton Flats B Zone Structure Plan in the Queenstown Lakes District Plan 2016".

18 VARIATIONS TO STAGE 1 PDP

18.1 Variation to Stage 1 PDP Chapter 2 Definitions

441. We have dealt with this in Section 2 above.

18.2 Variation to Stage 1 PDP Chapter 37 Designations.

442. This variation removes text in Chapter 37 relating to the designation of roads in the District, and Stopped Roads. This matter has been briefly addressed under Section 6 of this Report (Other Provisions and Rules). There were no submissions on the variation and we recommend that it be confirmed as notified.

18.3 Variation to Stage 1 PDP Chapter 21 Rural Zone

443. This variation adds a new rule 21.5.43A to Chapter 21 to provide for public water ferry services operating on the surface of lakes and rivers as a restricted discretionary activity. One submission in support was received from NZTA²⁹⁴, and we recommend that submission be accepted. We recommend the variation confirmed as notified subject to renumbering the rule as Rule 21.15.5 to fit it into Table 12 of the Decisions Version of Chapter 21.

18.4 Variation to Stage 1 PDP Chapter 12 Queenstown Town Centre Zone

444. This variation proposed a new Rule 12.4.17 providing for public water ferry services within the Queenstown Town Centre Waterfront Sub Zone as a restricted discretionary activity. One submission in support was received from NZTA, and we recommend that it be accepted. While we recommend the variation be confirmed we note that it should be included as Rule 12.4.7.4 to be consistent with the treatment of other surface of water activities in the Decisions Version of this zone. Our recommended version in Appendix 1 has been slightly reworded to be consistent with the remainder of Rule 12.4.7. We note that inclusion of this rule requires a minor amendment to Rule 12.4.7.2. There does not appear to be scope to make that amendment as part of the variation and it may require a subsequent variation.

18.5 Variation to Stage 1 PDP Chapter 9 High Density Residential Zone

445. This brief variation amends Policy 9.2.6.7 of Chapter 9 by proposing that a reduction in parking requirements may be considered in Queenstown and Wanaka where a site is located within 800m of a bus stop or the edge of a Town Centre Zone, instead of 400m. There were no submissions on this variation, and we recommend that it be confirmed as notified, noting our concern set out in Section 7.3.2 above that 800m may be too great a distance in the context of this District. We also note that this policy has been renumbered 9.2.6.5 in the Decisions Version. We have made that adjustment in our recommended version in Appendix 1.

18.6 Variation to Stage 1 PDP Planning Maps

446. This variation contains a table which clarifies a number of new roads having being created or existing roads having been stopped since the PDP planning maps were notified in Stage I. There were no submissions on this variation and we recommend that it be confirmed as notified.

-

²⁹⁴ Submission 2538

19 OVERALL RECOMMENDATION

447. For the reasons we have set out above, we recommend the Council adopt Chapter 29 and the associated variations to Chapters 2, 9, 12, 21, 37 and the Planning Maps with the wording as set out in Appendix 1, and accept, accept in part, or reject the submissions on these provisions as set out in Appendix 2.

For the Hearing Panel

Denis Nugent, Chair

Dated: 11 January 2019

Appendix 1: Recommended Chapter 29 Transport and Associated Variations

29 Transport

29.1 Purpose

The purpose of this chapter is to manage works within the road, manage the development of transport infrastructure both on and off roads, and to require that land-use activities are undertaken in a manner that maintains the safety and efficiency of the transport network as a whole and contributes positively to improving the public and active transport networks.

A well-managed transport network needs to be safe and efficient and provide for all modes of transport. As a result, it will facilitate compact and efficient land-use, which will contribute positively to limit increases in the use of fossil fuels and greenhouse gas emissions.

Chapter 29 is limited to the management of land and water based transport and does not contain provisions relating to air transport. Provisions relating to air transport are located primarily in Chapter 17 (Airport Zone), along with Chapters 2 (Definitions), 21 (Rural Zone), 22 (Rural Living), 24 (Wakatipu Basin), 35 (Temporary Activities), 37 (designations), and 41 (Jacks Point).

29.2 Objectives and Policies

- 29.2.1 Objective An integrated, safe, and efficient transport network that:
 - a. provides for all transport modes and the transportation of freight;
 - b. provides for future growth needs and facilitates continued economic development;
 - c. reduces dependency on private motor vehicles and promotes the use of shared, public, and active transport;
 - d. contributes towards addressing the effects on climate change;
 - e. reduces the dominance and congestion of vehicles, particularly in the Town Centre zones; and
 - f. Enables the significant benefits arising from public walking and cycling trails.

- 29.2.1.1 Require that transport networks including active transport networks, are well-connected and specifically designed to:
 - a. enable an efficient public transport system;
 - b. reduce travel distances and improve safety and convenience through discouraging single connection streets; and
 - c. provide safe, attractive, and practical walking and cycling routes between and within residential areas, public facilities and amenities, and employment centres, and to existing and planned public transport.
- 29.2.1.2 Recognise the importance of expanded public water ferry services as a key part of the transport network and enable this by providing for park and ride, public transport facilities, and the operation of public water ferry services.
- 29.2.1.3 Provide a roading network within and at the edge of the Town Centre zones that supports these zones becoming safe, high quality pedestrian dominant places and enable the function of such roads to change over time.

- 29.2.1.4 Acknowledge the potential need to establish new public transport corridors <u>eff beyond</u> existing roads in the future, particularly between Frankton and the Queenstown Town Centre.
- 29.2.1.5 Enable and encourage the provision of electric vehicle (EV) charging points/ parking spaces within non-accessory parking, within roads where appropriate, as part of Park and Ride, and in association with accessory parking related to High Traffic Generating Activities.
- 29.2.1.6 Facilitate private coach transport as a form of large scale shared transport, through enabling the establishment of off-site or non-accessory coach parking in specified zones and by allowing visitor accommodation activity to provide coach parking off-site.

Advice note: the policies under Objectives 29.2.2; 29.2.3, and 29.2.4 also contribute to this Objective 29.2.1.

- 29.2.2 Objective Parking, loading, access, and onsite maneuvering that are consistent with the character, scale, intensity, and location of the zone and contributes toward:
 - a. providing a safe and efficient transport network;
 - b. compact urban growth;
 - c. economic development;
 - d. facilitating an increase in walking and cycling and the use of public transport; and
 - e. achieving the level of residential amenity and quality of urban design anticipated in the zone.

- 29.2.2.1 Manage the number, pricing, location, type, and design of parking spaces, queuing space, access, and loading space in a manner that:
 - a. is safe and efficient for all transport modes and users, including those with restricted mobility, and particularly in relation to facilities such as hospitals, educational facilities, and day care facilities;
 - b. is compatible with the classification of the road by:
 - ensuring that accesses and new intersections are appropriately located and designed and do not discourage walking and cycling or result in unsafe conditions for pedestrians or cyclists;
 - (ii) avoiding heavy vehicles reversing off or onto any roads; and
 - (iii) ensuring that sufficient manoeuvring space, or an alternative solution such as a turntable or car stacker, is provided to avoid reversing on or off roads in situations where it will compromise the effective, efficient, and safe operation of roads.
 - c. contributes to an increased uptake in public transport, cycling, and walking in locations where such alternative travel modes either exist; are identified on any Council active transport network plan or public transport network plan; or are proposed as part of the subdivision, use, or development;
 - d. provides sufficient parking parking demand in areas that are not well connected by public or active transport networks and are not identified on any Council active or public transport network plans;
 - e. provides sufficient onsite loading space to minimise congestion and adverse visual amenity effects that arise from unmanaged parking and loading on road reserves and other public land;
 - f. is compatible with the character and amenity of the surrounding environment, noting that exceptions to the design standards may be acceptable in special character areas and historic management areas;

- g. avoids or mitigates adverse effects on the amenity of the streetscape and adjoining sites; and
- h. provides adequate vehicle access width and manoeuvring for all emergency vehicles.
- 29.2.2.2 Discourage accessory parking in the Town Centre zones in order to support the growth, intensification, and improved pedestrian amenity of these zones.
- 29.2.2.3 Require that a lower amount accessory parking be provided for residential flats district wide, and for residential and visitor accommodation activity in the Town Centre, Local Shopping Centre, Business Mixed Use, High Density Residential, and Medium Density Residential zones and in the Jacks Point Village Area of the Jacks Point Zone compared to other zones in order to:
 - a. support intensification and increased walking, cycling, and public transport use, and b.in recognition of the land values, high pedestrian flows, amenity, accessibility, and existing and anticipated density of these zones.
- 29.2.2.4 Enable some of the parking required for residential and visitor accommodation activities and for residential and visitor accommodation activities in the Business Mixed Use Zone to be provided off-site provided it is located in close proximity to the residential or visitor accommodation activity it is associated with and is secured through legal agreements.
- 29.2.2.5 Enable a reduction in the minimum number of car parking spaces required only where:
 - a. There will be positive or only minor adverse effects on the function of the surrounding transport network and amenity of the surrounding environment; and/ or
 - b. there is good accessibility by active and/or public transport and the activity is designed to encourage public and/or active transport use and projected demand can be demonstrated to be lower than the minimum required by the rules; and/or
 - c. the characteristics of the activity or the site justify less parking and projected demand can be demonstrated to be lower than the minimum required by the rules and/ or
 - d. there is an ability for shared or reciprocal parking arrangements to meet on-site car parking demands at all times and demand can be demonstrated to be lower than the minimum required by the rules.
- 29.2.2.6 Provide for non-accessory parking, excluding off-site parking, only where:
 - the amount, location, design, and type of parking will consolidate and rationalise the provision of parking for a particular locality and result in more efficient land-use or better enable the planned growth and intensification enabled by the zone; and
 - b. there is an existing or projected undersupply of parking to service the locality and providing additional parking and the pricing of that parking will not undermine the success of public transport systems or discourage people from walking or cycling
- 29.2.2.7 Discourage non-accessory parking and off-site and non-accessory coach parking in the Queenstown, Arrowtown, and Wanaka Town Centre zones other than on sites at the edge of the zone.
- 29.2.2.8 Require Park and Ride and public transport facilities to be located and designed in a manner that:
 - a. is convenient to users;
 - b. is well connected to public and active transport networks;
 - c. improves the operational efficiency of the existing and future public transport network; and
 - d. extends the catchment of public transport users.

- e. makes it accessible and safe for users, including pedestrians and cyclists within and beyond the facility;
- f. provides an integrated and attractive interface between the facility and adjacent streets and public open spaces;
- g. mitigates effects on the residential amenity of adjoining properties, including effects from noise, vehicle emissions, and visual effects; and
- h. minimises adverse effects on the operation of the transport network.
- 29.2.2.9 Non-accessory parking and off-site parking facilities are to be designed, managed, and operated in a manner that:
 - a. makes it accessible and safe for users, including pedestrians and cyclists within and beyond the facility;
 - b. provides an integrated and attractive interface between the facility and adjacent streets and public open spaces;
 - c. mitigates effects on the residential amenity of adjoining properties, including effects from noise, vehicle emissions, and visual effects; and
 - d. minimises adverse effects on the operation of the transport network.
- 29.2.2.10 Prioritise pedestrian movement, safety, and amenity in the Town Centre zones, particularly along the main pedestrian streets, by discouraging the provision of off-street parking other than on the edge of the zones and discouraging the provision of on-site loading along these streets.
 - 29.2.2.10 Mitigate the effects on safety and efficiency arising from the location, number, width, and design of vehicle crossings and accesses, particularly in close proximity to intersections and adjoining the State Highway, while not unreasonably preventing development and intensification.
- 29.2.3 Objective Roads that facilitate continued growth, are safe and efficient for all users and modes of transport and are compatible with the level of amenity anticipated in the adjoining zones.

- 29.2.3.1 Establish design standards for roads and accesses, including those in Table 3.2 of the QLDC Land Development and Subdivision Code of Practice (2018), and require adherence to those standards unless it can be demonstrated that the effects of the proposed design on the active and public transport networks, amenity values, urban design, landscape values, and the efficiency and safety of the roading network are no more than minor.
- 29.2.3.2 Enable transport infrastructure to be constructed, maintained, and repaired within roads in a safe and timely manner while:
 - a. mitigating adverse effects on the streetscape and amenity of adjoining properties resulting from earthworks, vibration, construction noise, utilities, and any substantial building within the road;
 - enabling transport infrastructure to be designed in a manner that reflects the identity
 of special character areas and historic management areas and avoids, remedies, or
 mitigates any adverse effects on listed heritage items or protected trees; and
 - c. requiring transport infrastructure to be undertaken in a manner that avoids or mitigates effects on landscape values.
- 29.2.3.3 Ensure new roads are designed, located, and constructed in a manner that:

- a. provides for the needs of all modes of transport in accordance with the Council's active transport network plan and public transport network plan and for the range of road users that are expected to use the road, based on its classification;
- b. provides connections to existing and future roads and active transport network;
- c. avoids, remedies, or mitigates effects on listed heritage buildings, structures and features, or protected trees and reflects the identity of any adjoining special character areas and historic management areas;
- d. avoids, remedies, or mitigates adverse effects on Outstanding Natural Landscapes and Outstanding Natural Features and on landscape values in other parts of the District; and
- e. provides sufficient space and facilities to promote safe walking, cycling, and public transport within the road to the extent that it is relevant given the location and design function of the road.
- 29.2.3.4 Provide for services and new linear network utilities to be located within road corridors and, where practicable, within the road reserve adjacent to the carriageway in a manner consistent with the provisions of Chapter 30.
- 29.2.3.5 Allocate space within the road corridor and at intersections for different modes of transport and other uses such as on-street parking in a manner that reflects the road classification, makes the most efficient use of the road corridor, and contributes to the implementation of council's active and public transport network plans.
- 29.2.3.6 Enable public amenities within the road in recognition that the road provides an important and valuable public open space for the community which, when well designed, encourages human interaction and enrichens the social and cultural wellbeing of the community.
- 29.2.3.7 Encourage the incorporation of trees and vegetation within new roads and as part of roading improvements, subject to road safety and operational requirements and maintaining important views of the landscape from roads.
- 29.2.4 Objective An integrated approach to managing subdivision, land use, and the transport network in a manner that:
 - a. supports improvements to active and public transport networks;
 - b. promotes an increase in the use of active and public transport networks and shared transport;
 - c. reduces traffic generation; and
 - d. manages the effects of the transport network on adjoining land uses and the effects of adjoining land-uses on the transport network.

- 29.2.4.1 That vehicle storage and parking in association with commercial activities and home occupations in residential zones be restricted to prevent adverse effects on residential amenity or the safety of the transport network. This includes the storage of business-related vehicles and rental vehicles and other vehicles being parked on streets adjoining the residential zones when not in use.
- 29.2.4.2 Ensure that commercial and industrial activities that are known to require storage space for large numbers of vehicles provide adequate vehicle parking either onsite or in an offsite carpark and do not store vehicles on roads.
- 29.2.4.3 Promote the uptake of public and active transport by requiring that specific large scale commercial, health, community, and educational activities provide bicycle parking, showers, and changing facilities/ lockers while acknowledging that such provision may be unnecessary in some instances due to the specific nature or location of the activity.

- 29.2.4.4 Avoid or mitigate the adverse effects of high traffic generating activities on the transport network and the amenity of the environment by taking into account the location and design of the activity and the effectiveness of the methods proposed to limit increases in traffic generation and to encourage people to walk, cycle, or travel by public transport.
- 29.2.4.5 Encourage compact urban growth through reduced parking requirements in the most accessible parts of the District.
- 29.2.4.6 Ensure that the nature and scale of activities alongside roads is compatible with the road's District Plan classification, while acknowledging that where this classification is no longer valid due to growth and land-use changes, it may be appropriate to consider the proposed activity and its access against more current traffic volume data.
- 29.2.4.7 Control the number, location, and design of additional accesses onto the State Highway and arterial roads.
- 29.2.4.8 Require any large scale public transport facility or Park and Ride to be located, designed, and operated in a manner that mitigates adverse effects on the locality and, in particular, on the amenity of adjoining properties, while recognising that they are an important part of establishing an effective transport network.
- 29.2.4.9 Ensure the location, design, and layout of access, manoeuvring, car parking spaces and loading spaces of vehicle-orientated commercial activities, such as service stations and rural selling places, avoids or mitigates adverse effects on the safety and efficiency of the adjoining road(s) and provides for the safe movement of pedestrians within and beyond the site, taking into account:
 - a. The relative proximity of other accesses or road intersections and the potential for cumulative adverse effects; and
 - b. The ability to mitigate any potential adverse effect of the access on the safe and efficient functioning of the transport network.

29.3 Other Provisions and Rules

29.3.1 District Wide

Attention is drawn to the following District Wide chapters.

1 Introduction	2 Definitions	3 Strategic Direction
4 Urban Development	5 Tangata Whenua	6 Landscapes
25 Earthworks	26 Historic Heritage	27 Subdivision
28 Natural Hazards	30 Energy and Utilities	31 Signs
32 Protected Trees	33 Indigenous Vegetation and Biodiversity	34 Wilding Exotic Trees
35 Temporary Activities and Relocated Buildings	36 Noise	37 Designations
Planning Maps		

29.3.2 Interpreting and Applying the Rules

29.3.2.1 Any land vested in the Council or the Crown as road, shall be deemed to be a "road" from the date of vesting or dedication in and subject to all the provisions that apply to roads, as outlined in Table 29.2 and

- a. At the time the land is vested or dedicated as road, the land shall no longer be subject to any zone provisions, including sub-zone provisions; and
- b. The following overlays and identified features shown on the planning maps continue to have effect from the time the land is vested or dedicated as road
 - (i) The Special Character Area;
 - (ii) The Outstanding Natural Landscape, Outstanding Natural Feature, and Rural Landscape classifications:
 - (iii) Significant Natural Area;
 - (iv) Protected trees; and
 - (v) Listed heritage buildings, structures, and features.
- c. all rules in the district wide chapters that refer specifically to 'roads' take effect from the time the land is vested or dedicated as road; and
- d. all district-wide provisions that are not zone specific but, rather, apply to all land within the district, shall continue to have effect from the time the land is vested or dedicated as road.
- 29.3.2.2 At the time a road is lawfully stopped under any enactment, the land shall no longer be subject to the provisions that apply to roads (Table 29.2 and Table 29.4) and the provisions from the adjoining zone (as shown on the Planning Maps) apply from the date of the stopping. Where there are two different zones adjoining either side of the road, the adjacent zone extends to the centre line of the former road.
- 29.3.2.3 The dimensions of a B99 design vehicle and a B85 design vehicle are as set out in Diagram 1 of Schedule 29.2.
- 29.3.2.4 Activities on zoned land are also subject to the zone-specific provisions. The provisions relating to activities outside of roads in this chapter apply in addition to those zone-specific provisions, except that the rules in Table 29.1 take precedence over those zone rules which make activities which are not listed in the zone rules a non-complying or discretionary activity.

29.3.3 Advice Notes - General

- 29.3.3.1 The following documents are incorporated in this chapter via reference:
 - a. Section 3 and Appendices E and F of the Queenstown Lakes District Council Land Development and Subdivision Code of Practice (2015); and
 - Dueenstown Lakes District Council Southern Light Part One A Lighting Strategy (March 2017) and Queenstown Lakes District Council Southern Light Part Two – Technical Specifications (March 2017).
- 29.3.3.2 The roads shown on the planning maps will not necessarily be accurate at any point in time as the vesting, forming, and stopping of roads is an ongoing process.
- 29.3.3.3 The purpose of the road classification maps in Schedule 29.1 is to assist in interpreting those provisions contained in this chapter that specifically relate to collector, arterial, and local roads. They are not for the purpose of determining whether certain land is a road or not.

29.4 Rules – Activities

	Table 29.1 – Transport related activities outside a road	Activity Status	
29.4.1	Activities that are listed in this Table as permitted (P) and comply with all relevant standards in Table 29.3 in this Chapter.		
29.4.2	Transport activities that are not listed in this Table.		
29.4.3	Parking for activities listed in Table 29.4, other than where listed elsewhere in this table.	Р	
29.4.4	Loading spaces, set down spaces, manoeuvring (including the installation of vehicle turntables), and access	Р	
29.4.5	Bus shelters, bicycle parking, and development of the active transport network	Р	
29.4.6	Off-site and non-accessory parking used exclusively for the parking of coaches and buses in the Business Mixed Use Zone and Local Shopping Centre Zone		
	Control is reserved over:		
	a. Design, external appearance, and landscaping and the resultant potential effects on visual amenity and the quality of the streetscape;		
	b. Effects on the amenity of adjoining sites' compatibility with surrounding activities;		
	c. The size and layout of parking spaces and associated manoeuvring areas		
29.4.7	Off-site parking areas in the Business Mixed Use Zone and Local Shopping Centre Zone, excluding off-site parking used exclusively for the parking of coaches and buses	RD	
	Discretion is restricted to:		
	a. Design, external appearance, and landscaping and the resultant potential effects on visual amenity and the quality of the streetscape.		
	b. Effects on the amenity of adjoining sites' compatibility with surrounding activities.		
	Advice Note:		
	This rule applies to the establishment of new parking areas for the express purpose of providing required parking spaces for specific land-uses, which are located on a different site to the car parking area. It does not apply to instances where a land-use consent seeks to lease or otherwise secure offsite parking spaces within an existing parking area.		

	Table 29.1 – Transport related activities outside a road		Activity Status
29.4.8	Non-a	ccessory parking, excluding:	RD
	-	off-site parking in the Business Mixed Use Zone and Local Shopping Centre Zone;	
	-	non-accessory parking used exclusively for the parking of coaches and buses in the Business Mixed Use Zone and Local Shopping Centre Zone; and	
	-	off-site parking associated with activities located within Ski Area Sub-Zones.	
	Discret	tion is restricted to:	
	a.	Effects on the transport network, including the pedestrian and cycling environment and effects on the feasibility of public transport;	
	b.	Effects on land use efficiency and the quality of urban design;	
	C.	Location, design and external appearance and effects on visual amenity, the quality of the streetscape and pedestrian environment;	
	d.	Effects on safety for its users and the employment of CPTED principles in the design;	
	e.	Compatibility with surrounding activities and effects on the amenity of adjoining sites; and	
	f.	The provision of electric vehicle charging points/ parking spaces.	
29.4.9	Park a	nd Ride and public transport facilities	RD
	Discretion is restricted to:		
	a.	Effects on the transport network, including the pedestrian and cycling environment and effects on the feasibility of public transport;	
	b.	Location, design and external appearance and effects on visual amenity and the quality of the streetscape;	
	C.	Compatibility with surrounding activities and effects on the amenity of adjoining sites, including consideration of nuisance effects such as noise;	
	d.	Effects on the safety of its users and employment of CPTED principles in the design;	
	e.	Compatibility with surrounding activities; and	
	f.	The provision of electric vehicle charging points/ parking spaces.	
29.4.10	Rental vehicle businesses in those zones where commercial activities are permitted		RD
	Discretion is restricted to:		
	a.	Effects on the safety and efficiency of the transport network, resulting from rental vehicles being parked on roads and other public land when not in use;	
	b.	Effects on amenity from rental vehicles being parked on roads and other public land when not in use; and	
	C.	The amount, location, and management of the vehicle parking/ storage proposed, including the location, accessibility, and legal agreements where parking is not proposed on the same site as the office and reception area.	

	Table 29.1 – Transport related activities outside a road	Activity Status
29.4.11	High Traffic Generating Activities	RD
	Any new land-use or subdivision activity, including changes in use that exceeds the traffic generation standards or thresholds set out in Table 29.5; except where the associated trip generation and transport effects of the proposed land use or subdivision are the same, similar, or less, in character, intensity and scale, to those identified in an existing resource consent or district plan provisions that were approved on the basis of an Integrated Transport Assessment. Discretion is restricted to effects on the transport network.	
29.4.12	Parking for any activity not listed in Table 29.4 and the activity is not a permitted or controlled activity within the zone in which it is located.	D

	Table 29.2 - Activities within a road	Activity Status
29.4.13	Activities that are not listed in this Table.	D
29.4.14	Construction of new transport infrastructure and the operation, use, maintenance, and repair of existing transport infrastructure.	
	Advice Note: There are other activities related to the transport function of the road such as signs, utilities, and temporary activities that are also permitted through other district-wide chapters but are not included in the definition of transport infrastructure. pp	
29.4.15	Public amenities	Р
29.4.16	Any veranda, balcony, or floor area of a building overhanging a road, where the building is a controlled activity in the adjoining zone.	С
	For the purpose of this rule, where the road adjoins two different zones, the provisions of the adjoining zone only apply up to the centreline of the road in that location.	
	Control is restricted to those matters listed for buildings in the adjoining zone and:	
	a. effects on traffic safety;	
	b. effects on the kerbside movement of high-sided vehicles; and	
	c. effects on the active transport network.	
29.4.17	Any veranda, balcony, or floor area of a building overhanging a road, where the building is a restricted discretionary activity in the adjoining zone.	RD
	For the purpose of this rule, where the road adjoins two different zones, the provisions of the adjoining zone only apply up to the centreline of the road in that location.	
	Discretion is restricted to those matters listed for buildings in the adjoining zone and:	
	a. effects on traffic safety;	
	b. effects on the kerbside movement of high-sided vehicles; and	

	c. effects on the active transport network.	
29.4.18	Construction of any unformed road into a formed road for the purpose of vehicular access.	RD
	Discretion is restricted to:	
	 The safety and functionality of the road design, including the safety of intersections with existing roads; 	
	b. Ongoing maintenance costs of the road design;	
	c. Effects on the environment and/ or character of the surrounding area (including effects from dust, noise and vibration and effects on visual amenity); and	
	d. Effects on the ability to continue to provide safe access for other current and potential users of the unformed legal road, including pedestrians and cyclists.	

29.5 Rules - Standards for activities outside roads

	Table 29.3 - Standards for activities outside roads	Non-compliance status	
	PARKING AND LOADING		
29.5.1	Minimum Parking Requirements The number of parking spaces (other than cycle parking) shall be provided in accordance with the minimum parking requirements specified in Table 29.4, except that where consent is required for a High Traffic Generating Activity pursuant to Rule 29.4.10 no minimum parking is required.	RD Discretion is restricted to: a. The number of parking spaces provided. b. The allocation of parks to staff/ guests and residents/ visitors.	
29.5.2	Location and Availability of Parking Spaces	RD	
	 a. Any parking space required by Table 29.4 or loading space shall be available for staff and visitors during the hours of operation and any staff parking required by this rule shall be marked as such. b. No parking space required by Table 29.4 shall be located on any access or outdoor living space required by the District Plan, such that each parking space required by Table 29.5 shall have unobstructed vehicular access to a road or service lane, except where tandem parking is specifically provided for by Rule 29.5.8. 	Discretion is restricted to: a. The long term availability of parking spaces for staff and visitors. b. The location of parking spaces and manoeuvring areas within a site. c. The proportion of	
С	c. Parking spaces and loading spaces may be served by a common manoeuvring area (which may include	spaces proposed off-site in zones other than the	

٦	Table 29.3 - Standards for activities outside roads	Non-compliance status
	the installation of vehicle turntables), which shall remain unobstructed. d. The following activities may provide some or all of the parking spaces required by Table 29.4 off-site (on a different site to that which the land-use activity is located on), (i) Residential units and visitor accommodation units or activities in any High Density Residential Zone, Medium Density Residential Zone, or Business Mixed Use Zone is located within 800m of an established public transport facility or a public transport facility identified on any Council Active Transport Network Plan may	High Density Residential Zone, Medium Density Residential Zone, or Business Mixed Use Zone. d. The location, accessibility, and legal agreements proposed.
	provide, all of the car parking required off-site. (ii) some or all coach parking required by Table 29.4 in relation to visitor accommodation activity may be provided off-site. (iii) all other residential activity and visitor accommodation activity not captured by 29.5.2(d)(i) may provide up to one-third of the parking spaces required by Table 29.4 off-site. (iv) all activities other than residential and visitor accommodation activity in the Business Mixed Use Zone may provide all of the car parking required off-site.	
	 (v) off-site parking spaces provided in accordance with the above rules 29.5.2(d)(i)-(iv) must be: dedicated to the units or rooms or floor space within the development; and located so that all the "off-site" car parking spaces allocated to the development are within an 800m walking distance of the boundary of the development. This does not apply to coach parking; not located on a private road or public road; and secured by a legally binding agreement attached to the relevant land titles that guarantees the continued availability of the parking for the units the off-site parking is intended to serve. 	

	Table 29.3 - Standards for activit	ties outside roads	Non-compliance status	
29.5.3	a. All required parking sp manoeuvring areas are to in accordance with the requirements of Table 29.6, 3 (car space layouts) of Sch This standard does not app associated access areas for Ski Area Subzone. b. The installation of a vehicle units and residential flats is to achieve the required turn swept path Diagram 4. Advice note: Refer to Rule 29 design requirements of residential flats is requirements of residential flats.	RD Discretion is restricted to the size and layout of parking spaces and associated manoeuvring areas.		
29.5.4	Parking spaces and parking are	Gradient of Parking Spaces and Parking Areas Parking spaces and parking areas shall have a gradient of no more than 1 in 20 in any one direction.		
29.5.5	a. Other than in relation to re accommodation with less th activity requires parking the parking spaces shall be protected the following minimum standard	an 6 guests, wherever an to be provided, mobility ovided in accordance with dards: Minimum number of mobility parking spaces required 1 space 2 spaces 2 spaces plus 1 space for every additional 50 parking spaces provided all be:	RD Discretion is restricted to: a. The number, location, and design of mobility parking spaces, including the accessibility of the spaces to the building(s); and b. Effectiveness of the associated signage.	

	Tak	ole 29	.3 - Standards for act	tivities outside roads	Non-compliance status
	,	v)	entrance; and	practicable to the building	
	(v) be accessible to the building via routes that give direct access from the car park to the building.				
29.5.6	29.5.6 Drop off/ pick up (set down) areas in all zones except in the Queenstown Town Centre Zone, the Wanaka Town Centre Zone, and the Arrowtown Town Centre Zone a. All day care facilities, educational activities, and healthcare facilities must provide drop off/ pick up (set down) areas to allow vehicles to drop off and pick up children, students, elderly persons, or patients in				RD Discretion is restricted to effects on safety, efficiency, and amenity of the site and of the transport network, including the pedestrian and cycling
			A day care facility designed to cater for six or more children/ persons	1 drop-off/ pick up car space p 5 persons that the facility designed to cater for (excludir staff).	
		(ii)	A primary or intermediate school	1 drop-off/ pick up space per students that the school designed to cater for and 1 be space per 200 students whe school bus services a provided.	
		(iii)	A secondary school	1 drop-off/ pick up space per 10 students that the school designed to cater for and 1 be space per 200 students whe school bus services are provide	
		(iv)	A health care facility or hospital	1 drop-off/ pick up space per 1 professional staff	
	b.	space in a disrether high active care	ces required, where fraction of a space egarded and where to the requirement shapest whole number wities on one site (s	Imber of drop-off/ pick up car the required amount results e less than 0.5 it shall be the fraction is 0.95 or higher, all be rounded up to the next and where there are two uch as healthcare and day shall be combined prior to	

	Table 29.3 - Standards for activities outside roads	Non-compliance status
29.5.7	Reverse manoeuvring for any day care facility, educational facility, or healthcare facility a. Where on-site manoeuvring area or drop off/ pick up (set down) areas are required, these shall be located and designed to ensure that no vehicle is required to reverse onto or off any road. Reverse Manoeuvring of heavy vehicles b. Where heavy vehicle parking spaces, on-site manoeuvring, and loading areas are required, these shall be designed and located to ensure that no heavy vehicle is required to reverse manoeuvre from (or onto) any site or service lane onto (or from) any road. c. Where a service lane does not meet the definition of a 'road', a heavy vehicle can reverse onto (or from) a site from (or onto) a service lane but this does not enable a heavy vehicle to then reverse from that service lane onto a road. Reverse Manoeuvring, other than where regulated by 29.5.7a to 29.5.7c above d. On-site manoeuvring shall be provided to ensure that no vehicle is required to reverse onto or off any State Highway or arterial road. e. On-site manoeuvring shall be provided for a B85 vehicle to ensure that no such vehicle is required to reverse either onto or off any collector road where: (i) the frontage road speed limit is 80km/h or greater, or (ii) six or more parking spaces are to be serviced by a single accessway; or (iii) three or more residential units share a single accessway; or	RD Discretion is restricted to: a. Effects on safety, efficiency, and amenity of the site and of the transport network, including the pedestrian and cycling environment. b. The design and location of required parking spaces, loading spaces, and onsite manoeuvring areas.
	 (iv) the activity is on a rear site. f. On-site manoeuvring shall be provided for a B85 vehicle to ensure that no such vehicle is required to reverse either onto or off any local road where: (i) ten or more parking spaces are to be serviced by a single accessway, or 	
	(ii) five or more residential units share a single accessway, or (iii) the activity is on a rear site.	

	Table 29.3 - Standards for activities outside roads	Non-compliance status
	g. Where on-site manoeuvring areas are required, a B85 vehicle shall be able to manoeuvre in and out of any required parking space other than parallel parking spaces, with only one reverse manoeuvre, except:	
	(i) Where such parking spaces are in the immediate vicinity of access driveways, ramps, and circulation roadways, a B99 vehicle shall be able to manoeuvre out of those parking spaces with only one reverse manoeuvre.	
	h. The installation of a vehicle turntable for residential units and residential flats is an acceptable alternative to achieve the required turning manoeuvres illustrated in the swept path diagram 4, in Schedule 29.2.	
	Note: Diagram 4 in Schedule 29.2 provides the vehicle swept path designs for B85 and B99 vehicles and for various heavy vehicle types.	
29.5.8	Residential Parking Space Design	RD
	a. The minimum width of the entrance to a single garage shall be no less than 2.4 m.	Discretion is restricted to:
	b. The minimum length of a garage shall be 5.5m.	a. The design of residential parking
	c. Where a car space is proposed between a garage door and the road boundary, the minimum length of this car space shall be 5.5m.	spaces. b. Effects on safety, efficiency, and
	d. Where onsite manoeuvring is required, the minimum manoeuvring area between the road boundary and the garage entrance shall be designed to accommodate a B85 design vehicle.	amenity of the site and of the transport network, including the pedestrian and
	e. Where two parking spaces are provided for on a site containing only a single visitor accommodation unit or a single residential unit, which may also include a single residential flat, the parking spaces may be provided in tandem.	cycling environment.
29.5.9	Queuing	RD
	On-site queuing space shall be provided for all vehicles entering a parking or loading area in accordance with the following:	Discretion is restricted to effects on safety, efficiency, congestion, and amenity of the site and of the transport

	Tal	ble 29.3 - Standards for activ	vities outside roads	Non-compliance status
		Number of parking spaces	Minimum queuing length	network, including the pedestrian and cycling
		3 – 20	6m	environment.
		21 – 50	12m	
		51 – 100	18m	
		101 – 150	24m	
		151 or over	30m	
	b.	the required queuing space the accesses based on t served at each access po Queuing space length sh	nas more than one access ce may be divided between the expected traffic volume int. nall be measured from the ficle crossing to the nearest	
29.5.10	Lo	ading Spaces		RD
	a. b.	with this standard on every Use Zone, the Town Ce Shopping Centre Zone, exutility sites and on site available from the following. • Queenstown Mall • Beach Street • Shotover Street • Camp Street • Rees Street • Marine Parade • Church Street • Earl Street • Ballarat Street • Memorial Street • Helwick Street	shall meet the following Minimum size	Discretion is restricted to: a. The location, size, and design of the loading space and associated manoeuvring. b. Effects on safety, efficiency, and amenity of the site and of the transport network, including the pedestrian and cycling environment.

	Table 2	29.3 - Standards for activities oເ	ıtside roads	Non-compliance status		
	(i).	Offices and activities of less than 1500m² floor area not handling goods and where on-street parking for occasional delivery is available.	6m length 3m wide 2.6m high			
	(ii)	All other activities except residential, visitor accommodation, and those listed in Rule 29.5.13(ii)(a) above.	9m length 3.5m wide 4.5m high			
	(i)	otwithstanding the above: Where articulated trucks are with any site sufficient space requestion to a space requestion.				
	(iii)	unobstructed vehicular accesservice lane. Parking areas and loading are in whole or in part by a common which shall remain unobstruct	ess to a road or eas may be served on manoeuvre area,			
29.5.11	Loadin a. Th ac oth or	ce of Parking Spaces, Paring Spaces ne surface of all parking, load access areas and spaces shall be herwise maintained so as to average noise nuisance, to avoid warrface, and to avoid run-off onto	ing and associated e formed, sealed, or void creating a dust ter ponding on the	Discretion is restricted to effects on the efficient use and		
	ed to grase	ne first 10m of such areas, as lige of the traffic lane, shall be for ensure that material such as reavel is not carried onto any ervice lane.	network, including the pedestrian and cycling environment.			
	as	sociated access areas for Ski A ki Area Subzone.	-			
29.5.12	a. Ex	ng of parking areas ccluding parking areas acces ctivity, where a parking area pro- arking spaces, which are likely to	vides for 10 or more	RD		

	Table 29.3 - Standards for activities outside roads	Non-compliance status
	hours of darkness, the parking and manoeuvring areas and associated pedestrian routes shall be adequately lit. b. Such lighting shall be designed in accordance with the Queenstown Lakes District Council Southern Light Part One - A Lighting Strategy (March 2017) and Queenstown Lakes District Council Southern Light Part Two – Technical Specifications (March 2017). c. Such lighting shall not result in a greater than 10 lux spill (horizontal or vertical) of light onto any adjoining site within the Business Mixed Use Zone, the Town Centre Zones, and the Local Shopping Centre Zone, measured at any point inside the boundary of any adjoining site. er d. Such lighting shall not result in a greater than 3 lux spill (horizontal or vertical) of light onto any adjoining site that is zoned High Density Residential, Medium Density Residential, Low Density Residential, or Airport Zone (Wanaka) measured at any point more than 2m inside the boundary of the adjoining site.	Discretion is restricted to: a. Effects on the safety and amenity of pedestrian, cyclists, and motorists using the parking area. b. Effects from the lighting on adjoining sites.
29.5.13	Bicycle parking and the provision of lockers and showers Bicycle parking, lockers, and showers shall be provided in accordance with the minimum requirements specified in Table 29.7 and the layout of short term bicycle parking, including aisle depth, shall have minimum dimensions presented in Diagram 5 (bicycle layouts) of Schedule 29.2. Advice note: Further guidance on alternative bicycle parking layouts such as hanging bikes is presented in the Cycle Facilities Guidelines, QLDC 2009.	RD Discretion is restricted to: a. The amount, location, and design of the cycle parks, charging areas, lockers, and showers proposed. b. Effects on the mode share of those walking and cycling to and from the location.

	Table 29.3 - Standards for activities outside roads					n-compliance status
	ACCESS					
29.5.14	Access and Road Design a. All vehicular access to fee simple title lots, cross lease, unit title or leased premises shall be in accordance with Table 3.2 (Road Design Standards) of the QLDC Land Development and Subdivision Code of Practice 2018, including the notes within Table 3.2 and Appendices E and F; except as provided for in 29.5.14b below. b. All shared private vehicular accesses serving residential units and/ or visitor accommodation units in the High Density Residential Zone, Medium Density Residential Zone, and Low Density Residential Zone shall comply with the following standards: (i) The greater of the actual rumber of units proposed to be serviced or the potential number of units able to be serviced by the permitted density. 1 to 6 7 to 12 5.5 - 5.7 6.7 (ii) Except; i. where a shared vehicle access for 1 to 6 units adjoins a State Highway, arterial, or collector road, it shall have a formed width of 5.5m - 5.7m and a legal width of at least 6.7m for a minimum length of 6m, as measured from the legal road boundary. ii. To allow vehicles to pass, formed access widths for 1 to 6 units shall include widening to not less than 5.5 m over a 15m length at no more than 50 m spacing (measured from the end of one passing bay to the beginning of the next). iii. The above access width rules do not apply at the time of subdivision to any developments authorised and given effect to by a land-use					RD scretion is restricted
		widths for 1 to 6 un to not less than 5.5 more than 50 m spa end of one passing l next). iii. The above access the time of subdivis				

	Tak	ole 29.3 - Standards	s for activities out	side roads	No	n-compliance status
	C.	access in any zo	ne shall serve site	access or shared es with a potential its on the site and		
	d.	Private shared venforceable arraplace at the time				
	e.	All vehicle access 29.2.	s design shall con	nply with Schedule		
	f.	private shared ve controlling the nu the accessways,	hicle accessways mber of units that	ot apply to existing for the purpose of may be built using and served by the than 12 units.		
	The request site ma Remand of u	uire, where nece ve as future acces es beyond the imm ximum density sidential Zone, it ximum developabl	essary, the creations assway extension addited development of the provision in the is not possible as the total numbers.	able capacity shall on of sections to is to link to other ent. As there is no ie. High Density to calculate the s such, the number per proposed to be existing units.		
29.5.15		_		gs - urban zones		RD
	a.		hicle crossing wid property boundar		Dis to:	scretion is restricted
		Land use	Width of crossin boundary	g(m) at the property	a.	Effects on safety, efficiency, and amenity of the site
			Minimum	Maximum		and of the
		a. Residential	3.0	6.0		transport network,
		b. Other	4.0	9.0		including the
	b.	rural zones which comply with Diag 7 in Schedule 29 by the access, su (i) the access cr	n are regulated by gram 2 and with e .2, depending on uch that:	her than in those Rule 29.5.16 shall ither Diagram 6 or the activity served ty boundary at an nd 90 degrees;	b.	pedestrian and cycling environment. The location, design, and width of the vehicle crossing.

	Table 29.3 - Standar	ds for activities o	outside roads		Non-compliance status
	minus 15 de (iii) roading dra length of the (iv) all vehicula Highways s carriageway c. For vehicle cro- rural zones whi width of the ve 1.0m wider tha d. All vehicle cros rural zones whi be located at le	at an angle of egrees; inage shall be consing; ar accessways hall be sealed for to the property be ssings in all zone chare regulated ehicle crossings in the width at the	adjacent to rom the edge coundary. es other than in by Rule 29.5. at the kerb se boundary. es other than ir by Rule 29.5.1 any internal p	State of the n those hall be n those 16 shall roperty	
29.5.16	Design of vehicle Residential Zone Basin Rural Amer Lifestyle Precinct Vehicle crossings p Zone, Rural Reside Wakatipu Basin Ru Basin Lifestyle Prec with either Diagran determined by the relation to vehicular Highway reference Diagram 10.	e Rural ne, and akatipu n 2 and 9.2, as that in a State	RD Discretion is restricted to: effects on safety, efficiency, and amenity of the transport network, including the pedestrian and cycling environment.		
	Type of traffic using access (>1 heavy vehicle movement per week)	Volume of traffic using accessway (ecm/ day)	Volume of traffic using road (vpd)	Access type required	
	No	1-30	< 10,000 >= 10,000	Diagrar Diagrar	
		31-100	< 10,000 >= 10,000	Diagrar Diagrar	
		101+	All	Diagrar	
	Yes	1-30	All	Diagrar	
	. 35	31-100+	All	Diagrar	
		1			

	Table 2	29.3 - Standards f	for activities outsid	e roads	Non-compliance st	atus
	In the purpos	se of the applicati	dertaking a traffic ion, the Council's tr uest and relied on to the road.	affic count data		
29.5.17	a. The vertical behavior of the vertical content of th	ne maximum gradulicle access shad residential zone ore than 2 residential zone ore than 2 residential zone ore than 2 residential zone or the average gradulication of the maximum within 6m of the surfacing. For (maximum and the centreline of the vehicle break-Schedule 29.2 sland	s where a private ential units the max to 1 in 5 provided: radient over the fues not exceed 1 in 6 gradient is no most road boundary; are vay is sealed withe purpose of this average) shall be	way serves no kimum gradient Il length of the 6; and one than 1 in 6 and ith a non-slip is rule gradient e measured on an in Diagram 2 and over any part	the access and the adjoining transport networks. b. Effects on congestion resulting from a	nd- I f I of ork. any or f use
29.5.18	roads a. Th	Minimum Sight Distances from Vehicle Access on all roads other than State Highways a. The following minimum sight distances from any access, shall be complied with, as measured from the points shown on Diagram 11 of Schedule 29.2:			Discretion is restrito: • Effects on sar efficiency,	fety, and
		Posted speed Sight distance (m) Residential Other Activity Activities		Other	amenity of the and of transport netw including	the
		50 60 70 80	45 65 85 115	80 105 140 175	pedestrian cycling environment.	and

	Table	e 29.3 - Standar	ds for act	ivities	outside	roads		Non-compliance status
		90		140		210		
		100		170		250		
	 b. Proposed and existing landscaping (at maturity) and/or structures shall be considered when assessing compliance with site distances. Advice note: This Rule does not apply to State highways which are, instead, subject to Rule 29.5.19. 							
29.5.19		mum Sight Di	stances	from	Vehicle	Access o	nto	RD
	The acce	State Highways The following minimum sight distances from any access, shall be complied with, as measured from the points shown on Diagram 11 of Schedule 29.2:		ne	Discretion is restricted to the effects on the safety of the transport network.			
		Posted speed (km/hr)		Siç	ght distan	ice (m)		network.
		50			113		1	
		60			140			
		70			170			
		80			203			
		90			240			
		100			282			
29.5.20	Max	imum Number	of Vehic	le Cr	ossings			RD
		following maxiplied with:	imum nu	mber	of cross	ings shall	be	Discretion is restricted to effects on safety, efficiency, and
	Frontage length Type of (m)		Type of	road	frontage			amenity of the site and of the transport
			Local		Collector	Arterial		network, including the
	0 -	18	1		1	1		pedestrian and cycling
	19 -	- 60	2		1	1		environment.
	61 -	- 100	3		2	1		
	Gre	ater than 100	3		3	2		
	Advice note: This Rule does not apply to State highways which are, instead, subject to Rule 29.5.21.							

	Table 29.3 - Standards for	activities outside roads	Non-compliance status
29.5.21	Minimum distance bets State Highways a. The minimum distance crossings onto any Side of the road or whether they are sing (i) 40 metres where lower than 70 km/dii) 100 metres where (iii) 200 metres where	RD Discretion is restricted to effects on the efficiency of land-use and the safety and efficiency of the transport network, including the pedestrian and cycling environment.	
29.5.22	a. No part of any veh closer to the inters following minimum di shown in Diagram 12 b. Roads with a speed I Frontage Road Arterial Collector Local	of Vehicle Crossings from hicle crossing shall be located ection of any roads than the stances permitted below and as 2 of Schedule 29.2: himit of less than 70 km/hr: Minimum Distance (m) from intersecting road 40 30 25 Limit equal to or greater than 70	RD Discretion is restricted to: a. Effects on the efficiency of landuse and the safety and efficiency of the transport network, including the pedestrian and cycling environment. b. Urban design outcomes c. The efficiency of
	km/ hr: Frontage Road Arterial Collector Local d. Except that where the enable a conforming a single vehicle of provided it is located of the site in the poswith the above provise Advice notes: 1. Distances shall be mea	Minimum Distance (m) from intersecting road 100 60 50 be boundaries of the site do not vehicle crossing to be provided, crossing may be constructed 0.5m from the internal boundary ition that most closely complies	the land-use or subdivision layout

	Table 29.3 - Standards for activities outside roads	Non-compliance status
	the intersecting road. Where the roadway is median divided the edge of the dividing strip nearest to the vehicle crossing shall for the purposes of this control be deemed the centre line.2. This Rule does not apply to State highways which are, instead, subject to Rule 29.5.23.	
29.5.23	 Minimum distances of Vehicle Crossings from Intersections onto State Highways a. No part of any vehicle crossing shall be located closer to the intersection of any state highway than the following minimum distances permitted below and as shown in Diagram 12 of Schedule 29.2: (i) 30 metres where the posted speed is less than 70 km/h (ii) 100 metres where the posted speed is equal to or greater than 70 km/h (iii) 200 metres where the posted speed is equal to or greater than 90 km/h. 	RD Discretion is restricted to effects on the efficiency of land-use and the safety and efficiency of the transport network, including the pedestrian and cycling environment.
29.5.24	 a. All service stations shall comply with the following rules: b. The canopy shall be setback 2m from the road boundary. c. Accessways into Service Stations shall comply with the following minimum separation distances from other driveways. (i) Between driveways for residential activities - 7.5m (ii) Between driveways for other activities - 15m d. The width of any driveway into a Service Station shall comply with the following: (i) One way - 4.5m min and 6.0m max. (ii) Two way: - 6.0m min and 9.0m max. e. Any one-way entrance or exit shall be signposted as such. 	RD Discretion is restricted to effects on the efficiency of land-use and the safety and efficiency of the transport network, including the pedestrian and cycling environment.

Tak	ole 29.3 - Standards for activities outside roads	Non-compliance status
f.	The road boundary of the site shall be bordered by a nib wall or other device to control traffic flows and to clearly define entrance and exit points	
g.	Pumps shall be located a minimum of 4.5m from the road boundary and 12m from the midpoint of any vehicle crossing at the road boundary. All vehicles shall be clear of the footpath and accessways when stopped for refuelling	
h.	A minimum path width of 4.5m and a minimum inside turning radius of at least 7.5m shall be provided for vehicles through the service station forecourt, except that for pumps which are not proposed to be used by heavy vehicles, the minimum path width required is 3.5m.	
i.	Tanker access to bulk tank filling positions shall ensure tankers drive in and out in a forward direction, without the need for manoeuvring either on the site or adjacent roadways. Where this cannot be achieved tankers shall be able to be manoeuvred so they can drive out in a forward direction.	
j.	Tankers discharging shall not obstruct the footpath	

29.6 Non-Notification of Applications

- 29.6.1 All applications for controlled activities shall not require the written consent of other persons and shall not be notified or limited notified.
- 29.6.2 Any application for resource consent for the following restricted discretionary activities shall not be notified but may require the written consent of other persons and may be limited notified:
 - a. Park and Ride.
 - b. Access to the State Highway.

29.7 Assessment Matters

- 29.7.1 In considering whether or not to grant consent or impose conditions on a resource consent, the Council shall have regard to, but not be limited by, the following assessment matters.
- 29.7.2 Discretionary Activity and Restricted Discretionary Activity Non-accessory parking, excluding off-site parking.
- 29.7.2.1 Whether and to what extent the non-accessory parking will:

- a. not undermine the success of the public transport system or discourage people from walking or cycling;
- b. consolidate and rationalise parking provision;
- c. result in more efficient land use within the general locality or better enable the planned growth and intensification enabled by the zone;
- d. improve the quality of the streetscape and amenity by, for example, removing on street parking or providing for some of the required parking to be provided off site;
- e. cater for an existing or projected undersupply of parking in the locality. Related to this is:
 - (i) a consideration of the type of parking proposed (such as whether it is short term or long term parking, campervan parking, or coach parking); and
 - (ii) whether alternative parking exists in the surrounding area to accommodate existing and future parking demands in the area and the extent to which parking demand can be adequately addressed by improved parking management of existing or permitted parking, without providing additional non-accessory parking.

29.7.3 Restricted Discretionary Activity - Park and Ride and public transport facilities

- 29.7.3.1 Whether and to what extent the location and design of Park and Ride or any public transport facility:
 - a. is within close proximity to public transport stations, stops, or terminals;
 - b. is well linked to the active transport network and provides secure bicycle parking in a manner that facilitates the option of travelling to the facility by bicycle;
 - c. makes public transport more convenient and more pleasant, thereby encouraging commuters and other users to shift to public transport;
 - d. improves the operational efficiency of existing and future investments in the public transport network and facilitates existing and future investments in the public transport network, including public water ferry services; and
 - e. assists with extending the catchment for public transport into areas where it is otherwise not cost-effective to provide traditional services or feeders.

29.7.4 Restricted Discretionary Activity - Size of parking spaces and layout

29.7.4.1 Whether, in relation to parking spaces within buildings that do not comply with the required stall width or aisle width, the design is in accordance with the Australian/New Zealand Standard Off-street Parking, Part 1: Car Parking Facilities, AS/NZS 2890.1:2004.

29.7.5 Restricted Discretionary Activity - Access, manouvering space, queuing space

- 29.7.5.1 Whether and to what extent the design, location, and number of accesses/ vehicle crossings proposed will achieve Objective 29.2.2 and the associated policies, taking into account:
 - a. the hours of operation of activities on the site and the extent to which they coincide with the peak flows and vehicle queues on the road;

- b. any positive or adverse effects of dispersing the traffic volumes amongst more than one accesses;
- the operating speed of the road and volume of vehicles on the road;
- d. the geometry of the road; and
- e. any positive or adverse effects on the pedestrian and cycling environment and on the amenity and streetscape values of the locality;
- f. the provision of appropriate access for emergency vehicles;
- g. the extent to which the access design complies with Section 3 and Appendices E and F of the QLDC Land Development and Subdivision Code of Practice (2018); and
- h. any site constraints which affect the practicality of constructing to the standards set out in Table 29,3.
- 29.7.5.2 Whether and to what extent the manouvering space proposed is acceptable in terms of achieving Objective 29.2.2, taking into account:
 - a. whether the reduced space will necessitate reverse manoeuvring onto roads;
 - b. the width of the access and visibility at the road boundary; and
 - c. the provision of alternative ways of avoiding reversing onto the road, including the installation of turntables or carpark stackers.
- 29.7.5.3 Whether and to what extent a narrower private access is acceptable in terms of achieving Objective 29.2.2, taking into account:
 - a. the availability of sufficient on-site manoeuvring;
 - b. the provision of passing areas and/ or turning heads and adequate on-site parking;
 - c. the opportunity for improved urban amenity outcomes from providing a narrower private access;
 - d. the extent to which the access design complies with Table 3.2 and Appendices E and F of the QLDC Land Development and Subdivision Code of Practice (2018); and
 - e. any site constraints which affect the practicality of constructing to the standards set out in Table 29,3 of the QLDC Land Development and Subdivision Code of Practice (2018).
- 29.7.5.4 Whether and to what extent a shorter queuing space is acceptable in terms of achieving Objective 29.2.2, taking into account:
 - a. the traffic volume in surrounding streets;
 - b. the number of parking spaces on the site;
 - c. the anticipated peak traffic flows from/ to the site;
 - d. tidal flows relation to residential developments and the potential for a reduced chance of vehicles meeting one another; and
 - e. in relation to large scale non-accessory parking areas:

- the rate of entry/ exit at control points and the freedom of movement beyond the control point in relation to carparks that have barrier arms, boom gates, or similar; and
- (ii) the hourly parking accumulation and turnover of the carpark.
- 29.7.5.5 Whether and to what extent a steeper vehicle access gradient is acceptable in terms of achieving Objective 29.2.2, taking into account:
 - a. the length, curvature, and width of the access;
 - b. the gradient of the access and break over angles adjacent to the road;
 - c. the surface of the access;
 - d. sight lines; and
 - e. the extent to which the proposed gradient applies with the AS/ NZS2890.1:2004; and
 - f. the provision of appropriate access for emergency vehicles.
- 29.7.5.6 Whether and to what extent on-site loading space is necessary or whether the reduced space proposed is acceptable in terms of achieving Objective 29.2.2, taking into account:
 - a. the disruption to the adjacent transport network resulting from on street loading due to the reduced provision or lack of on-site loading space;
 - b. whether a smaller loading space is sufficient due to the nature of the proposed activities on the site; and
 - c. whether loading on-street or allowing manoeuvring areas and/ or loading spaces to be shared will result in a higher quality pedestrian environment, which may be more appropriate in areas where it is desirable to limit access points in order to maintain or enhance safety, amenity, efficient traffic flows, intensification, or high levels of streetscape amenity.
- 29.7.6 Restricted Discretionary Activity Bicycle parking and the provision of showers, lockers, e bicycle charging, and changing facilities
- 29.7.6.1 Whether and to what extent the design, location, and amount of bicycle parking and endof-trip facilities proposed may be appropriate taking into account:
 - a. whether there is adequate alternative, safe and secure bicycle parking, showers, and lockers that meet the needs of the intended users in a nearby location that is readily accessible and secured by a legal mechanism;
 - b. whether the required bicycle parking and end of trip facilities can be provided and maintained via a jointly-used facility; and
 - c. whether the location of the activity is such that it is unrealistic to expect staff or visitors to travel by bicycles (including electric bicycle) now or in the future.

29.7.7 Restricted Discretionary Activity – High Traffic Generating Activities

- 29.7.7.1 Whether and to what extent:
 - a. Any proposed improvements to the transport network within or in the vicinity of the site are proposed, including additions or improvements to the active and public transport network and infrastructure and the roads themselves, in accordance with

- road controlling authority's standards and adopted infrastructure network development plans either within or beyond the site;
- b. the site and/ or its frontage have been designed to accommodate any planned public transport infrastructure proposed by Council;
- c. pedestrian and cycle infrastructure is proposed to be provided or upgraded;
- d. a Travel Demand Management Plan is proposed to be provided; and
- e. electric vehicle charging points/ parking spaces are proposed to be provided.

29.8 Minimum Parking Requirements

	Table 29.4		
	Minimum Parking Requirements,	Resident/ Visitor	Staff/ Guest
29.8.1	 All activities in the: Queenstown Town Centre Zone; Wanaka Town Centre Zone; Arrowtown Town Centre Zone; Local Shopping Centre Zone; Within the immediate environs of the Queenstown airport terminal facility located within the Airport Zone (Queenstown). 	0	0
	Residential Activities		
29.8.2	Residential units and residential flats in the: • High Density Residential Zone • Medium Density Residential Zone between Park and Suburb Streets, Queenstown	0.25 per studio unit/ flat and 1 bedroom unit/ flat 0.5 per unit/ flat for all other units. Footnote (3)	0
29.8.3	Residential units and residential flats in the: • Medium Density Residential Zone in Arrowtown and Wanaka • The Jacks Point Village Activity Area of the Jacks Point Zone.	0.7 per studio unit/ flat and 1 bedroom unit/ flat 1.0 per 2 bedroom unit/ flat 1.5 per unit/ flat comprising 3 or more bedrooms. Footnote (3)	0
29.8.4	Residential units and residential flats in the Medium Density Residential Zone other than the areas of Medium Density Residential Zone listed above in 29.9.2 and 29.9.3	0.5 per studio unit/ flat, 1 bedroom unit/ flat, and 2 bedroom unit/ flat 1.0 per unit/ flat comprising 3 or more bedrooms. Footnote (3)	0

	Table 29.4		
	Minimum Parking Requirements,	Resident/ Visitor	Staff/ Guest
29.8.5	Residential units and residential flats in the Business Mixed Use Zone	0.7 per residential unit/ flat containing 3 bedrooms or less; and For units/ flats containing more than 3 bedrooms, 0.7 for every 3 bedrooms Footnote (3)	0
29.8.6	Minimum number of carparks required for a residential flat in all zones, except otherwise listed in standards 29.9.1 - 29.9.5	1 per flat. Footnote (3)	0
29.8.7	Minimum number of carparks required for a residential unit in all zones, except otherwise listed in standards 29.9.1 - 29.9.5	2 per unit. Footnote (3)	0
29.8.8	Elderly persons housing unit and elderly care homes, either within a retirement village or not	1 per residential unit 1 per 5 beds for elderly care homes	1 per 5 beds for elderly care homes. Footnote (1)
	Visitor Accommodation Activities		
29.8.9	Homestay or a registered homestay	1 per bedroom used for homestay	0
29.8.10	Unit type visitor accommodation (includes all units containing a kitchen facility such as motels and cabins) in the: High Density Residential Zone Medium Density Residential Zone between Park and Suburb Streets, Queenstown Business Mixed Use Zone	0.25 per studio unit and 1 bedroom unit 0.5 per unit for all other units; In addition, where over 30 units are proposed over one or more sites, 1 coach park per 30 units, provided that coach parks may overlay the required car parking spaces or may be located off-site, provided that where located off-site in accordance with Rule 29.5.2, a loading area shall be provided on the site containing the visitor accommodation. Footnotes (3)(4)	0
29.8.11	Unit type visitor accommodation (includes all units containing a kitchen facility. E.g. motels and cabins) in the: • Medium Density Residential Zone in Wanaka	0.7 per studio unit and 1 bedroom unit 1.0 per 2 bedroom unit 1.5 per unit comprising 3 or more bedrooms. Footnote (3)(4)	0

	Table 29.4		
	Minimum Parking Requirements,	Resident/ Visitor	Staff/ Guest
	 Medium Density Residential Zone in Arrowtown The Jacks Point Village Activity Area of the Jacks Point Zone. 		
29.8.12	Unit type visitor accommodation (includes all units containing a kitchen facility such as motels and cabins) in the Medium Density Residential Zone other than the areas of Medium Density Residential listed above in 29.9.10 and 29.9.11	0.5 per studio unit, 1 bedroom unit, and 2 bedroom unit 1.0 per unit comprising 3 or more bedrooms Footnotes (3)(4)	0.2 per 5 units. Footnotes (1)(2)(3)
29.8.13	Unit type visitor accommodation (includes all units containing a kitchen facility. E.g. motels and cabins) in the: Low Density Residential Zone Arrowtown Residential Historic Management Zone	2 per unit. Footnote (3)	0
29.8.14	Unit type visitor accommodation (includes all units containing a kitchen facility such as motels and cabins) except in those zones listed in standards 29.9.10 - 29.9.13 above	1 per unit up to 15 units; thereafter 1 per 2 units. In addition, where over 30 units are proposed over one or more sites: 1 coach park per 30 units, provided that coach parks may overlay the required car parking spaces or may be located off-site, provided that where located off-site in accordance with Rule 29.5.2, a loading area shall be provided on the site containing the visitor accommodation. Footnotes (3) (4)	For developments comprising 10 or more units, 1 per 10 units. Footnotes (1)(2)(3)
29.8.15	Guest room type visitor accommodation (e.g. hotels) in the: • High Density Residential Zone • Medium Density Residential Zone between Park and Suburb Streets, Queenstown • Business Mixed Use Zone	1 per 4 guest rooms up to 60 guest rooms; thereafter 1 per 5 guest rooms. Footnotes (1)(2)(3) In addition, where over 50 guest rooms are proposed over one or more sites; 1 coach park per 50 guest rooms, provided that coach parks may overlay the required car parking spaces or may be located off-site, provided that where located off-site in accordance with Rule 29.5.2, a	1 per 20 beds. Footnotes (1)(2)(3)(4)

	Table 29.4		
	Minimum Parking Requirements,	Resident/ Visitor	Staff/ Guest
		loading area shall be provided on the site containing the visitor accommodation.	
29.8.16	Guest room type visitor accommodation (e.g. hotels) in all zones other those zones listed in Rule 29.9.15	1 per 3 guest rooms up to 60 guest rooms; thereafter 1 per 5 guest rooms. Footnotes (1)(2)(3) In addition, where over 50 guest rooms are proposed over one or more sites; 1 coach park per 50 guest rooms, provided that coach parks may overlay the required car parking spaces or may be located off-site, provided that where located off-site in accordance with Rule 29.5.2, a loading area shall be provided on the site containing the visitor accommodation.	1 per 20 beds. Footnotes (1)(2)(3)(4)
29.8.17	Backpacker hostel type visitor accommodation	1 per 5 guest beds. In addition, where over 50 beds are proposed over one or more sites; 1 coach park per 50 beds, provided that coach parks may overlay the required car parking spaces or may be located off-site in accordance with Rule 29.5.2 provided that where located off-site, a loading area shall be provided on the site containing the visitor accommodation. Footnotes (3) (4).	1 per 20 beds Footnotes (1)(2)(3)
	Commercial Activities		
29.8.18	Commercial activity, other than where the commercial activity is more specifically defined elsewhere in this table (Table 29.5)	1 per 25m² GFA; and For large format retail, of the total parking provided, 1 park per 500m² GFA shall accommodate a medium rigid truck (in order to accommodate campervans and other vehicles larger than a B85 vehicle).	0
29.8.19	Industrial activity or service activity, other than where the activity is more specifically defined elsewhere in this table (Table 29.5)	0	1 per 50m² of indoor and outdoor area/ GFA; except 1 per 100m² of GFA used for

	Table 29.4		
	Minimum Parking Requirements,	Resident/ Visitor	Staff/ Guest
			warehousing and indoor or outdoor storage (including self-storage units); and 1 per 100m² of GFA for distribution centres
29.8.20	Motor vehicle repair and servicing	1 per 25m² of servicing/ workshop area or 2.5 per work bay (up to a maximum of 50m² for each work bay), whichever is greater. In addition, 2 heavy vehicle parking spaces per establishment	1 per 25m² servicing/ workshop area or 1 per work bay, whichever is greater Note: parking spaces will also be required for any on- site office and retail space pursuant to those rules.
29.8.21	Drive-through facility except in the Town Centre	5 queuing spaces per booth or facility, based on a B85 vehicle.	0
29.8.22	Office	0	1 per 50m² GFA
29.8.23	Restaurant	1 per 25m² PFA	1 per 100m² PFA (2 minimum)
29.8.24	Tavern or bar	2 per 25m² PFA	1 per 100m² PFA (2 minimum)
29.8.25	Rural selling place	3 for the initial 25m² GFA and outdoor display area; and thereafter 1 per 25m² GFA and outdoor display area.	0
29.8.26	Home occupation (in addition to residential requirements)	1 per home occupation activity	0
29.8.27	Service station	1 per 25m² of GFA used for retail sales	2 per service station
	Community Activities		
29.8.28	Place of assembly or place of entertainment, except where specifically listed below	1 per 10m² PFA or per 10 seats, whichever is greater; except for: Libraries, museums, and noncommercial art galleries, which shall provide 1 per 50m² GFA	0

	Table 29.4		
	Minimum Parking Requirements,	Resident/ Visitor	Staff/ Guest
29.8.29	Swimming pools for public use or private club use	1 per 15m ² swimming pool area	1 per 200m ² swimming pool area
29.8.30	Gymnasiums for public use or private club use	1 per 100m ² GFA	1 per 200m ² PFA
29.8.31	Sports courts for public or private club use	1 per 75m² court area	1 per 200m² court area
29.8.32	Sports fields	12.5 per hectare of playing area	0
29.8.33	Hospital Note: Also see drop off/ pick up (set down) Rule 29.5.7	1 per 5 beds	2 per bed
29.8.34	Health care facility Note: Also see drop off/ pick up (set down) Rule 29.5.76	2 per professional staff	1 per professional staff In addition; 1 per 2 other full time staff, or 1 per consulting room, whichever is greater.
29.8.35	Education activity Note: Also drop off/ pick up (set down) Rule 29.5.76	1 per classroom for Year 11 and above. Tertiary education: 0.5 per FTE employee plus 0.25 per FTE student the facility is designed to accommodate	1 per 2 staff.
29.8.36	Day care facility Note: Also see drop off/ pick up (set down) Rule 29.5.76	1 per 10 children/elderly person	0.5 per staff.
29.8.37	Convention centre	1 car park per 10 persons or 1 car park per 10 m² of public floor area, whichever is greater. In addition, one coach park per 50 people the site is designed to accommodate.	0
29.8.38	Commercial recreational activity	1 carpark per 5 people the facility is designed to accommodate.	0
29.8.39	Unstaffed utility	0	1 for any unstaffed utility which includes a building or structure with a GFA of over 25m ²

	Table 29.4		
	Minimum Parking Requirements,	Resident/ Visitor	Staff/ Guest
29.8.40	Emergency Service Facilities:	1 space / emergency service vehicle bay	1 space/ emergency service vehicle bay

29.8.41 The following advice notes apply to all provisions relating to minimum car parking requirements:

29.8.41.1 In calculating the total parking requirement:

- a. the requirement for residents/ visitors and the requirement for guests/ staff shall be added together (including fractional spaces), then rounded up or down in accordance with 29.9.38.1(c) below.
- b. where a development comprises more than one activity, the parking requirements for all activities shall be added together (including fractional spaces), and then then rounded up or down in accordance with 29.9.38.1(c) below.
- c. where the total parking requirement (as outlined in (a) and (b) above) for the development includes a fraction less than 0.5 it shall be disregarded and where it includes a fraction equal to or greater than 0.5, the parking requirement shall be rounded up to the next highest whole number, except that where the total carpark requirement is a fraction less than 1.0 (e.g. in the case of a single residential unit in the High Density Residential zone) then this shall be rounded up to 1.0.
- d. The area of any parking space(s) and vehicular access, drives, and aisles provided within a building shall be excluded from the assessment of gross floor area of that building for the purpose of ascertaining the total number of parking spaces required or permitted.
- e. Where the parking requirement is based on the number of bedrooms within a residential or visitor accommodation unit, any room with a window and which is able to be shut off from any living room or communal part of the unit shall be deemed to be a bedroom, regardless of whether it is identified as such on the building plans.

29.8.42 The following footnotes apply only where indicated in Table 29.5:

- Footnote (1): Where the site is used for visitor accommodation these spaces shall be made available for staff. Where the site is used for residential purposes these spaces are to be accessible to guests, or for use for parking trailers and other vehicles.
- Footnote (2): These spaces shall all be located on land that is held in common ownership. Once the total onsite requirement is established in accordance with 29.9.38.1(c) above, if the number of 'staff/ guest' spaces required results in a fractional space, then in regard to the locating these spaces, the staff/ guest component of the overall parking requirement be may be rounded down to the next highest whole number.
- Footnote (3): Some or all of these carparks can be provided off-site in accordance with Rule 29.5.2.
- Footnote (4): The site's access and three of the spaces must be arranged so that a tour coach can enter and park on or near these spaces. This includes

29.9 Thresholds for new high traffic generating activities, including changes of use

	Table 29.5		
	Activity	Development type	Threshold
29.9.1	Residential	Residential units	50 Residential units
29.9.2	Visitor accommodation	Visitor accommodation (unit type construction)	100 units
29.9.3	Visitor accommodation	Visitor accommodation (guest room type construction).	150 rooms
29.9.4	Commercial Activities, other than those specifically listed below		2000m ²
29.9.5	Office		2000m ²
29.9.6	Retail		1000m ²
29.9.7	Industrial		5000m ²
29.9.8	All other activities		50 or more car parking spaces proposed and/or required under Table 29.5.
29.9.9	All other activities		Traffic generation of greater than 400 additional vehicle trips per day or 50 additional trips during the commuter peak hour.

29.10 Minimum requirements for cycle parking, lockers and showers

Table 29.6	Table 29.6					
	Activity	Customer/Visitor Short-Term Bicycle Parking	Private Long-Term Bicycle Parking. This is for the use of staff, students, and residents.	End of trip facilities		
29.10.1	Office	2 bicycle spaces (i.e. 1 stand) for the first 500m ² GFA and 1 space for every 750m ² GFA, thereafter.	For offices at least 150m² in area, 1 space per 150m² GFA	Where 1 long-term bicycle parking space is required: no end of trip facilities required.		
29.10.2	Industrial and Service Activities	Nil	For such activities of at least 500m² in area, 1 space per 500 m² GFA	Where 8 2-10 long-term bicycle parking spaces required: 1 locker per every		
29.10.3	Hospital	1 bicycle space per 25 beds	1 per 10 beds	space required <u>.</u>		
29.10.4	Other Health Care Facility	For facilities of at least 100m² in area, 1 per 100m² GFA	For facilities of at least 200m² in area, 1 space per 200m² GFA	Where 11-100_long-term bicycle parking spaces required: 1 locker for every		
29.10.5	Restaurants, Cafes, Taverns and Bars	2 bicycle spaces (i.e. 1 stand) for the first 125m ² PFA and 1 space for every 150m ² GFA, thereafter	For such activities facilities of at least 500m² in area, 1 space per 500m² GFA	space required and 1 shower per every 10 spaces required_Footnote (1). Where >100 long-term bicycle parking spaces required: 10 showers for the firs 100 spaces required plus two showers for each additional 50 spaces required		
29.10.6	Day care facility	2 bicycle spaces per centre	For facilities with at least 10 workers, 1 bicycle space per 10 on-site workers			
29.10.7	Educational Facility – primary and secondary	1 visitor space per 50 students (capacity)	1 per 5 pupils Year 5 and above (capacity) for primary and secondary schools	Nil		
29.10.8	Educational Facility - tertiary	1 visitor space per 50 students (capacity)	1 student/staff space per 5 FTE students (capacity)	Where 1 long-term bicycle parking space is required: no end of trip facilities required.		
				Where 2-20 long-term bicycle parking spaces are required: 1 locker per every space required.		
				Where >20 long-term bicycle parking spaces are required: 1 locker for every space required and 1 shower per every 10 spaces required. Footnote (1).		
29.10.9	Retail < 300m ²	Nil	Nil	Nil		

Table 29.6	3			
	Activity	Customer/Visitor Short-Term Bicycle Parking	Private Long-Term Bicycle Parking. This is for the use of staff, students, and residents.	End of trip facilities
29.10.10	Retail ≥ 300m ²	For retail at least 300m² in area, 1 space per 300m² GFA	For retail of at least 200m² in area, 1 space per 200m² GFA	Nil
29.10.11	Recreational Activity	1 space per court/bowling alley lane	Nil	Nil
		Gymnasium of at least 200m ² in area: 1 space per 200m ² of GFA		
		3 spaces per field for field sports		
		3 spaces per netball court		
		1 space per tennis court		
		1 space per 15m2 of GFA for Club for clubhouse component		
29.10.12	Places of assembly, community activities, and places of entertainment	For such activities of at least 500m ² in area, 2 bicycle spaces per 500m ² located directly outside the main entrance or ticket office	For such activities of at least 500m² in area, 1 space per 500 m² GFA	Nil

- 29.10.13 The following advice note applies to all the provisions in Table 29.7 relating to minimum requirements for cycle parking, lockers, and showers:
- 29.10.14 In calculating the requirement, all development floor areas cited in the above table shall be rounded down. For example, an office space development of 150m² would require one Private Long-Term Bicycle Parking space and an office of 510m² would require four spaces.
- 29.10.15 The following footnotes apply only where indicated in Table 29.7:
 - Footnote (1): One unisex shower where the shower and associated changing facilities are provided independently of gender separated toilets, or a minimum of two showers (one separate shower per gender) with associated gender separated toilet/changing facilities.

29.11 Car Parking Sizes and Layout

Table	e 29.7								
Park	ing Angle	Stall Width (m)	Aisle Width (m)	Aisle Run (m)	Stall Depth (m)	Overhang (m)	Wheel-stop Depth (m)	Interlock Depth (m)	Stall Depth (m)
90	Class 1 User	2.4 2.5 2.6	7.0 6.6 6.2		5.0 5.0 5.0	0.8 0.8 0.8	4.2 4.2 4.2		
	Class 2 User	2.5 2.6 2.7	8.0 7.0 6.0		5.0 5.0 5.0	0.8 0.8 0.8	4.2 4.2 4.2		
Disal	bled	3.6	8.0		5.0	0.8	4.2		
60°		2.5 2.7 2.9 3.0	4.5 4.0 3.5 3.5	2.9 3.1 3.4 3.5	5.4	0.8	4.6	1.25 1.35 1.45 1.5	5.55 5.65 5.75 5.8
45°		2.5 2.7 2.9 3.0	3.8 3.5 3.5 3.5	3.5 3.8 4.2 4.2	5.0	0.7	4.3	1.8 1.9 2.05 2.1	5.3 5.4 5.55 5.6
30°		2.5 2.7 2.9 3.0	3.5 3.5 3.5 3.5	5.0 5.4 5.8 6.0	4.4	0.6	3.8	2.15 2.3 2.5 2.6	4.65 4.8 5.0 5.1
Para	llel parking	Stall Length (n	n) = 6.1	Stall Width (m)) = 2.5	Aisle Width (r	n) = 3.7		

29.11.1 The following notes apply to Table 29.7 in relation to car parking sizes and layout:

- 1. Two way flow is permitted with 90° parking.
- 2. Aisle run distances are approximate only.
- 3. Stall widths shall be increased by 0.300m where they abut obstructions such as columns or walls. For mobility parking spaces obstructions would include a kerb or garden.
- 4. Minimum one way aisle width 3.7m.
- 5. Minimum two way aisle width 5.5m.
- 6. At blind aisles, the aisle shall be extended a minimum of 1m beyond the last parking space.
- 7. The installation of a vehicle turntable is an acceptable alternative for residential units and residential flats to achieve the required manoeuvring space.
- 8. Class 1 User: long term parking, including tenant and employee parking but not visitor parking, where regular use gives the motorist a familiarity with the building or parking area.
- 9. Class 2 User: short to medium term parking, including visitor parking, parking associated with visitor accommodation and general town centre parking, where goods can be expected to be loaded into vehicles.
- 10. Narrower parking spaces may be acceptable for parking areas in buildings where they are designed in accordance with the Australian/New Zealand Standard Off-street Parking, Part 1: Car Parking Facilities, AS/NZS 2890.1:2004.

29.12 Heavy Vehicle Parking Layout

Table 29.8				
Parking Angle	Vehicle Type	Minimum Stall Depth (m)	Minimum Aisle Width (m)	Minimum Stall width and minimum width of access path to service tour coaches
90°	Medium Rigid Truck	9.0	16.0	3.5 stall width and
	Large Rigid Truck	12.0	19.5	1.5m pedestrian access path to
	Semi – Trailer	18.0	26.0	service tour
	B – Train	21.0	26.0	coaches
	Midi – Bus	10.3	16.0	
	Tour Coach	13.6	24.0	
60°	Medium Rigid Truck	9.43	10.5	3.5 stall width and
	Large Rigid Truck	12.03	14.0	1.5m pedestrian
	Semi – Trailer	17.22	19.0	access path to service tour
	B – Train	19.82	19.0	coaches
	Midi – Bus	10.59	10.5	
	Tour Coach	13.41	18.0	
45°	Medium Rigid Truck	8.64	-	3.5 stall width and
	Large Rigid Truck	10.76	-	1.5m pedestrian
	Semi – Trailer	15.0	-	access path to service tour
	B – Train	17.12	-	coaches
	Midi – Bus	9.58	-	
	Tour Coach	11.89	-	
30°	Medium Rigid Truck	7.3	6.0	3.5 stall width and
	Large Rigid Truck	8.8	8.0	1.5m pedestrian

Semi – Trailer	11.8	11.0	access path to
B – Train	13.3	11.0	service tour
Midi – Bus	7.97	6.0	coaches
Tour Coach	9.6	10.0	

Advice note: Alternative heavy vehicle parking arrangements may be appropriate where design vehicle tracking curves demonstrate unimpeded manoeuvring into spaces with no more than one reverse manoeuvre permitted when entering, and no more than one reverse manoeuvre permitted upon exit.

29.13 Schedule 29.1- Road Classification

State Highways		
Road Name	Start Name	End Name
Albert Town		
State Highway 6	Dublin Bay Road	Alison Avenue
Frankton		
State Highway 6/ Grant Road Roundabout	Start of Roundabout	End of Roundabout
State Highway 6/ Hawthorne Drive Roundabout	Start of Roundabout	End of Roundabout
SH6/ Lucas Place Roundabout	State Highway 6 Queenstown side	State Highway 6 Queenstown side
State Highway 6	Pisa Road	Drift Bay Road
State Highway 6A	Kawarau Rd (S State Highway 6)	Middleton Road
State Highway 6A/BP/Frankton Road Roundabout	State Highway 06A	State Highway 06A
State Highway 6 Stalker Road Roundabout	State Highway 6	State Highway 6
Hawea		
State Highway 6	Meads Road	Dublin Bay Road
Kingston		
State Highway 6	Drift Bay Road	End
Luggate		
State Highway 6	Alison Avenue	Pisa Road
State Highway 8 <u>A</u>	State Highway 8 <u>A</u> Intersection	State Highway 6 Intersection
Makarora		
State Highway 6	Haast Makarora Road	Meads Road
Queenstown		
State Highway 6A	Middleton Road	Beach Street
State Highway 6A/ Brecon Street/Rees Street	Brecon Street (lower)	Brecon Street (lower)
State Highway 6A/ Camp Street East/ West Roundabout	Camp Street (West)	Camp Street (West)
Wanaka Urban		
State Highway 84	State Highway 6 Intersection	State Highway 84/ Ardmore Street/ Brownston Street

Arterial Roads		
Road Name	Start Name	End Name
Arrowtown		
Arrowtown-Lake Hayes Road	Butel Road	Malaghans Road
Bedford Street	Buckingham Street	Suffolk Street
Berkshire Street	Malaghans Road	Buckingham Street
Berkshire Street/Wiltshire Street Roundabout	Whiltshire Street	Whiltshire Street
Buckingham Street (East)	Wiltshire Street	Bedford Street
Centennial Avenue	Bedford, Suffolk, Ford, Devon Streets	McDonnell Road
Crown range Road	State Highway 6	Glencoe Road
Malaghans Road	Middlerigg Lane	Lake Hayes/ Arrowtown Road
Wiltshire Street	Roundabout	Buckingham Street
Arthurs Point		
Arthurs Point Road	Oxenbridge Place Road	Littles Road
Gorge Road	Industrial Place	Oxenbridge Place Road
Ben Lomond		
Glenorchy-Queenstown Road	Sunshine Bay Boat Ramp	Moke Lake Road
Cardrona		
Cardrona Valley Road	Bridge #11/erp 16/8.11	Riverbank Road
Closeburn		
Glenorchy-Queenstown Road	Moke Lake Road	Twelve Mile Delta
Dalefield		
Lower Shotover Road	Spence Road	Speargrass Flat & Hunter Road
Malaghans Road	Littles Road	Middlerigg Lane
Fernhill		
Fernhill Road	Queenstown Glenorchy Road	Watts Road
Glenorchy-Queenstown Road	Fernhill Road (North)	Sunshine Bay Boat Ramp
Frankton		
Glenda Drive	SH Roundabout	End of Road
Grant Road	State Highway 6	Shopping Centre Entrance
Hardware Lane	State Highway 6	Jock Boyd Place
Hardware Lane Roundabout	Hardware Lane	Hardware Lane
Hawthorne / Glenda Drive Roundabout	Start of Roundabout	End of Roundabout
Hawthorne Drive	Roundabout	Glenda Drive
Hawthorne Drive North section	State Highway Roundabout	Glenda Drive Roundabout
Hawthorne Drive Roundabout	Lucas Place	Lucas Place
Lucas Place	State Highway 6	Robertson Street Roundabout
Lucas Place Roundabout	Lucas Place	Lucas Place
Kelvin Heights		
Peninsula Road	State Highway 6	Willow Place
Lake Hayes		
Arrowtown-Lake Hayes Road	State Highway 6	Butel Road

Arterial Roads		
Road Name	Start Name	End Name
Howards Drive	State Highway 6 RS 983/7.24	Howards Drive North
Lower Place Road	State Highway 6	Spence Road
Mcdonnell Road	Centennial Ave	State Highway 6
Lake Hayes South		
Banbury Roundabout	Stalker Road	Stalker Road
Stalker Road	Roundabout New Layout	Jones Avenue
Woodstock Roundabout	Stalker Road	Stalker Road
Quail Rise		
Tucker beach Road	State Highway 6	Jims way
Queenstown		
Ballarat Street (West)	State Highway Traffic Lights	Camp Street
Beach Street	Shotover Street	Brunswick Street
Camp Street (East)	State Highway 6A/ Shotover Street	Roundabout
Camp Street (West)	State Highway 6A	Isle Street
Camp Street/Church Street Roundabout	Camp Street (East)	Camp Street (East)
Dublin Street	Frankton Road (State Highway 6A)	Hallenstein Street
Fernhill Road/Lake Esplanade Roundabout	Lake Esplanade	Lake Esplanade
Gorge Road	Shotover Street/Henry Street	Industrial Place
Industrial Place	Gorge Road	End Industrial Place
Lake Esplanade	Brunswick Street	Roundabout
Man Street	Camp Street	Thompson Street
Man Street/ Camp Street Roundabout	Camp Street (West)	Camp Street (West)
Memorial Street	Stanley Street	Camp Street
Robins Road	Gorge Road	Isle Street
Shotover Street	State Highway Traffic Lights	Gorge Road
Stanley Street	State Highway Traffic Lights	Memorial Street
Wanaka Rural		
Crown Range Road	Glencoe Road	End of Bridge #11
Glenorchy		
Glenorchy-Queenstown Road	Twelve Mile Delta	Oban Street 50/100km sign
Oban Street	Glenorchy-Queenstown 50/ 100km	Mull Street
Wanaka Urban		
Anderson Road	Roundabout	Aubrey Road
Brownston Street (East)	MacDougall Street	Roundabout
Cardrona Valley Road	Riverbank Road	Faulks Terrace
McDougall Street	Faulks Terrace	Brownston Street

Collector Roads							
Road Name	Start Name	End Name					
Albert Town	Albert Town						
Alison Avenue	State Highway 6	Gunn Road					
Aubrey Road	Outlet Road	State Highway 6					
Gunn Road	Lagoon Avenue	Aubrey Road					
Gunn Road/Aubrey Road	Aubrey Road	Aubrey Road					
Roundabout							
Arrowtown							
Adamson Drive	Kent Street	Centennial Avenue					
Bush Creek Road	Manse Road	End of Road					
Caernarvon Street	Manse Road	Denbigh Street					
Kent Street (Arrowtown)	Merioneth Street	Stafford, Denbeigh Streets					
Manse Road	Malaghans Road	Caernarvon Street					
McDonnell Road	Arrowtown Lake Hayes Road	80km sign					
Ramshaw Lane	Buckingham Street	Wiltshire Street					
Stafford Street	Berkshire Street	Denbigh Street					
Wiltshire Street	Buckingham Street	Ramshaw Lane					
Wiltshire Street	Caernarvon Street	Roundabout					
Dalefield							
Coronet Peak Road	Malaghans Road	End of Road					
Dalefield Road	Speargrass Flat/Littles Road	Malaghans Road					
Domain Road (Lake Hayes)	Lower Shotover Road	Littles/Speargrass Flat Road					
Hunter Road	Speargrass Flat Road	Malaghans Road					
Littles Road	Arthurs Point Road	Domain & Dalefield Road					
Speargrass Flat Road	Domain/Dalefield Roads	Slopehill Rd East (End of Seal)					
Fernhill							
Aspen Grove Roundabout	Richards Park Lane	Richards Park Lane					
Fernhill Road	Watts Road	Queenstown Glenorchy Road					
Richards Park Lane	Fernhill Road	Aspen Grove					
Sainsbury Road	Fernhill Road	Thorn Crescent					
Aspen Grove	Thorn Crescent	Aspen Grove Roundabout					
Frankton							
Boyes Crescent	McBride Street	Wilmot Avenue					
Douglas Street	Robertson Street	End of Road					
Frankton Shopping Centre Street	McBride Street	Gray Street					
Grant Road	Shopping Centre Entrance	End of Road					
Gray Street	State Highway 6	McBride Street					
Humphrey Street	State Highway 6	Douglas Street					
Lake Avenue	Yewlett Crescent	McBride Street					
McBride Street	State Highway 6A	State Highway 6					
Riverside Road East	Roundabout	Kawarau Place					
Riverside Road West	Kawarau Place	Roundabout					
Robertson Street (East)	Douglas Street	Riverside Road					

Collector Roads			
Road Name	Start Name	End Name	
Yewlett Crescent	State Highway 6A	Lake Avenue	
Hawea	o tatte e ng		
Camp Hill Road	State Highway 6	Gladstone/Kane Road	
Capell Avenue	State Highway 6	Lake View Terrace	
Cemetery Road (Hawea)	Domain Road	Gladstone Road, Gray Road	
Domain Road (Lake Hawea)	Capell Avenue	Gladstone Road	
Gladstone Road	Camphill Road	Cemetery Road	
Kane Road	State Highway 8A	Camphill Road	
Lake View Terrace	Capell Avenue	Muir Road	
Muir Road	Corner at 1412	Cemetery Road	
Kelvin Heights			
Peninsula Road	Willow Place	Grove Road	
Kingston			
Kent Street (Kingston)	State Highway 6	Somerset Street	
Lake Hayes			
Hogans Gully Road	Arrowtown Lake Hayes Road	End of Seal	
Howards Drive North	Howards Drive	Nerin Square	
Howards Drive Roundabout	Howards Drive	Howards Drive	
Howards Drive South	Nerin Square	Howard's Drive	
McDonnell Road	80km sign	Centennial Ave	
Nerin Square	Howards North/South	Howards North/South	
Speargrass Flat Road	Slopehill Rd East (End of Seal)	Lake Hayes Arrowtown Road	
Lake Hayes south			
Jones Avenue	Howards Drive	Stalker Road	
Jones Avenue Roundabout	Stalker Road	Stalker Road	
Luggate			
Church Road	State Highway 6	State Highway 8A	
Quail Rise			
Ferry Hill Drive	Tucker Beach Road	Coleshill Lane	
Queenstown			
Athol Street	State Highway 6A	End of Street	
Ballarat Street (East)	State Highway Traffic Lights	Hallenstein Street	
Boundary Street (Queenstown)	Start (Robins Road end)	Gorge Road	
Brecon Street (upper)	Man Street	End Brecon Street	
Brecon Street (lower)	State Highway 6A	End Brecon Street (lower)	
Brunswick Street	Lake Esplanade	Thompson Street	
Camp Street (East)	Roundabout	Earl Street - Seal Change	
Church Street	Marine Parade	Camp Street	
Coronation Drive	State Highway 6A/ Stanley Street	Sydney Street (LHS)	
Dublin Street	Hallenstein Street	Edinburgh Drive	
Duke Street	Roundabout	Brecon Street (lower)	
Earl Street	Camp Street	Marine Parade	

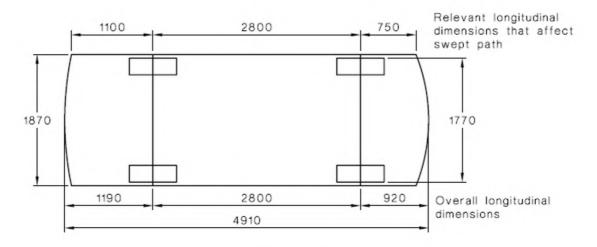
Collector Roads		
Road Name	Start Name	End Name
Edgar Street	Hallenstein Street	Kent Street
Edinburgh Drive	York Street/Dublin Street	Wakatipu Heights
Frankton Road	Stanley Street	Sydney Street
Fryer Street	Hamilton Road	High School-end Fryer Street
Goldfield Heights	State Highway 6A	St Georges Avenue
Hallenstein Street	Gorge Road	Dublin Street (End of Road)
Hamilton Road	Robins Road	Fryer Street
Hensman Road	State Highway 6A	Wakatipu Heights
Highview Terrace	Hensman Road	St Georges Avenue
Hylton Place	Gorge Road	End of Hylton Place
Industrial Lane	Industrial Place	End of cul de sac
Isle Street	Robins Road	Hay Street
Lake Street	Lake Esplanade	Man Street
Marine Parade (East)	Earl Street	Church Street
Marine Parade (West)	Rees Street	Church Street
Panorama Terrace	Suburb Street North	Hensman Road
Rees Street	Marine Parade	Shotover Street
St Georges Avenue	Goldfield Heights	Highview Terrace
Suburb Street (North)	Frankton Road (SH 6A)	Panorama Terrace
Suburb Street (South)	(State Highway 6A) Frankton Road	Veint Crescent
Templeton Way	Memorial Street	End of Bridge at carpark
Windsor Place	Edinburgh Drive	London Lane
York Street	Hallenstein Street	Edinburgh Drive
Glenorchy-Paradise Road	50km sign Mull Street	Priory Road
Glenorchy-Routeburn Road	Swamp Road	Routeburn Road
Mull Street	50km sign Glenorchy/ Paradise Road	Oban Street
Priory Road	Glenorchy-Paradise Road	Glenorchy Routeburn Road
Routeburn Road	Glenorchy-Routeburn Road	End of Kinloch Routeburn
Wanaka Urban		
Allenby Place reserve	Ballantyne Road	WRC junction
Ardmore Street	Roundabout	MacDougall Street
Aubrey Road	Beacon Point Road	Outlet Road
Ballantyne Road	Faulks Road	State Highway 84
Beacon Point Road	Lakeside Road	End of Seal Penrith Park Drive
Cliff Wilson Street	Reece Crescent	Plantation Road
Dungarvon Street	Ardmore Street	Brownston Street (West)
Dunmore Street	Dungarvon Street	Helwick Street
Frederick Street	Ballantyne Road	End of Seal
Golf Course Road	Ballantyne Road	Cardrona Valley Road
Gordon Road	Ballantyne Road	End of Gordon Place
Hedditch Street	Little Street	Hedditch Street connection

Collector Roads				
Road Name	Start Name	End Name		
Hedditch Street connection	State Highway 84	Hedditch Street		
Helwick Street	Ardmore Street	Brownston Street (West)		
Kings Drive	Plantation Road	Aubrey Road		
Lakeside Road	Ardmore Street	Beacon Point Road		
Link Way	Anderson Road	Reece Crescent		
MacPherson Street	State Highway 84	Ballantyne Road		
McDougall Street	Brownston Street	Ardmore Street		
Orchard Road	Cardrona Valley Road	Riverbank Road		
Outlet Road	Anderson Road	End of Seal		
Penrith park Drive	Beacon Point Road	Minaret Ridge		
Plantation Road	Beacon Point Road	Anderson Road		
Rata Street	Aubrey Road	Forest Heights		
Reece Crescent	Anderson Road	Plantation Road (LHS)		
Riverbank Road	Cardrona Valley Road	State Highway 6		
Sargood Drive	Ardmore Street	Norman Terrace		
Wanaka-Mount Aspiring Road, including Wanaka-Mount Aspiring/Sargood Drive Roundabout	MacDougall Street	End of the public road at Raspberry Flat, West Matukituki		

Local Roads	
All other roads	

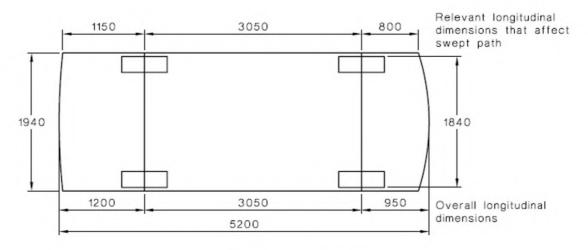
29.14 Schedule 29.2 - Interpretive Diagrams

29.14.1 Diagram 1 – B85 and B99 design vehicle dimensions



DIMENSIONS IN MILLIMETRES

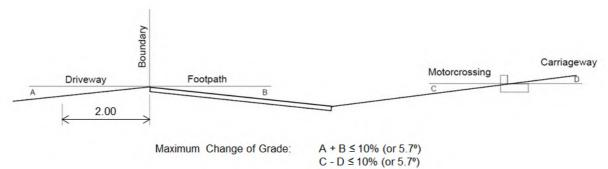
B85 (85TH PERCENTILE) CAR



DIMENSIONS IN MILLIMETRES

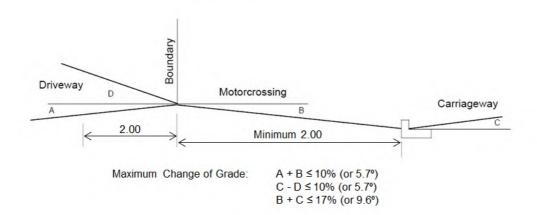
B99 (99.8TH PERCENTILE) VEHICLE

29.14.2 Diagram 2 – Maximum Breakover Angles for Vehicle Crossings



Low Level Footpath

B + C ≤ 17% (or 9.6°)

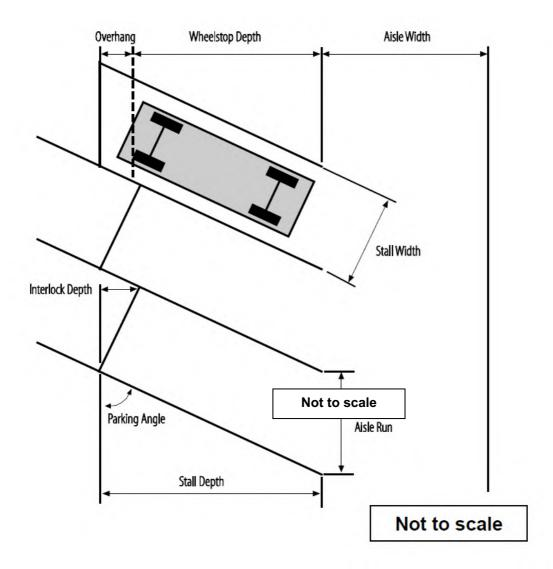


Standard Footpath

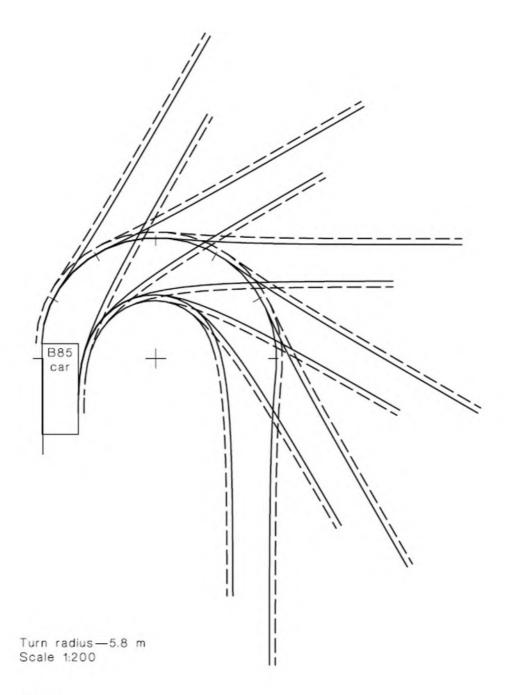
Note:

- 1. A, B, C and D refer to the gradients expressed either as a percentage or in degrees.
- 2. Low slung cars with ground effect features may not meet the criteria assumed in this design guide.
- 3. Buses are permitted lower clearance value of (A+B) or 6% of 3.4°.

29.14.3 Diagram 3 - Carpark Layouts

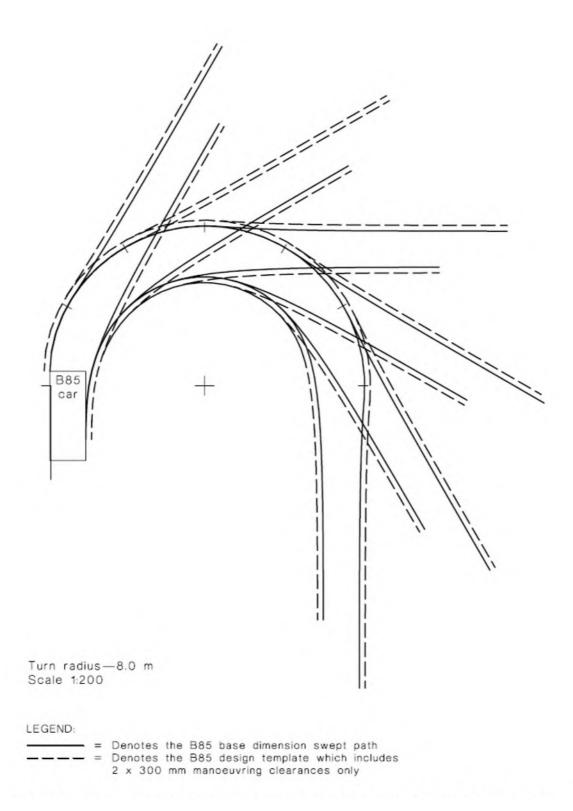


29.14.4 Diagram 4 – Vehicle Swept Path Design

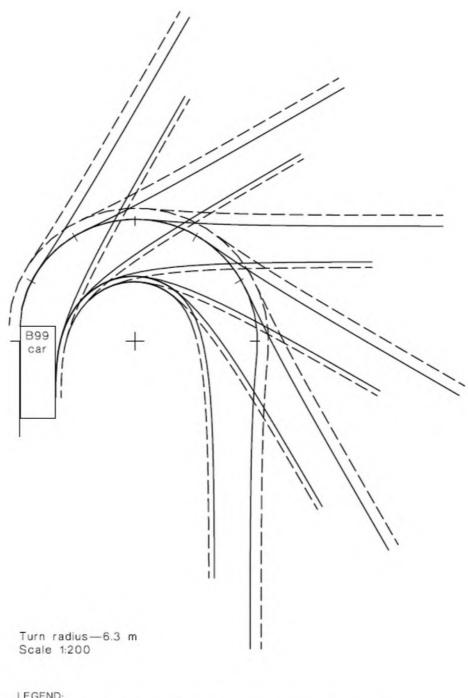


NOTE: This is the minimum radius turn for a B85 vehicle.

Example of the B85 Design Template
5.8m Radius Turn



Example of the B85 Design Template 8.0m Radius Turn

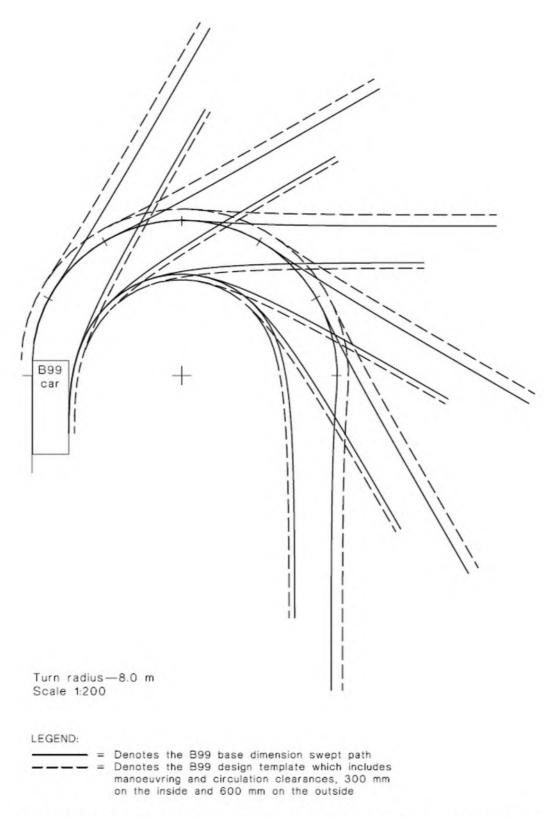


LEGEND:

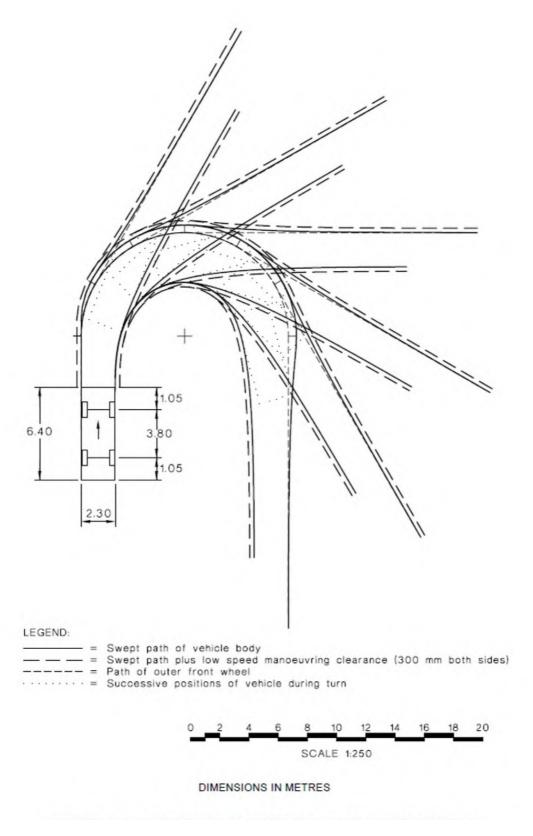
Denotes the B99 base dimension swept path Denotes the B99 design template which includes manoeuvring and circulation clearances, 300 mm on the inside and 600 mm on the outside

NOTE: This is the minimum radius turn for a B99 vehicle.

Example of the B99 Design Template 6.3m Radius Turn

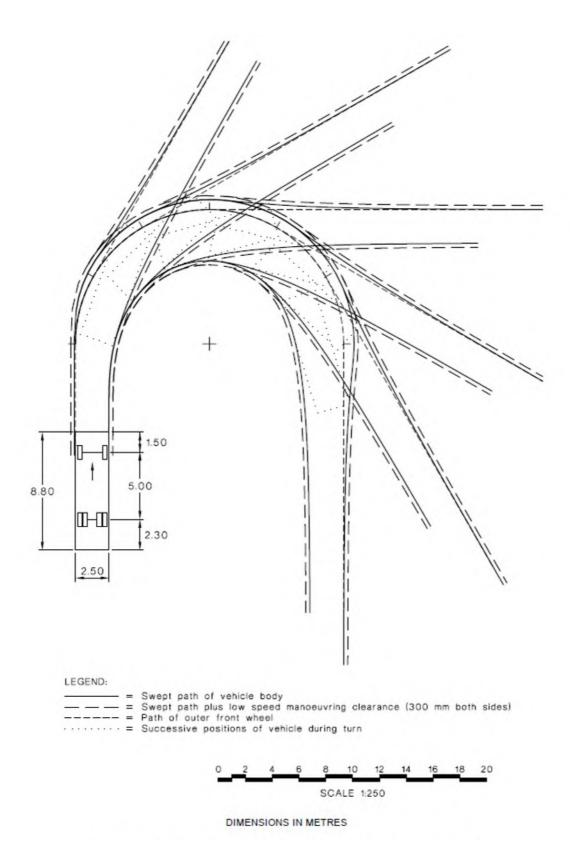


Example of the B99 Design Template 8.0m Radius Turn



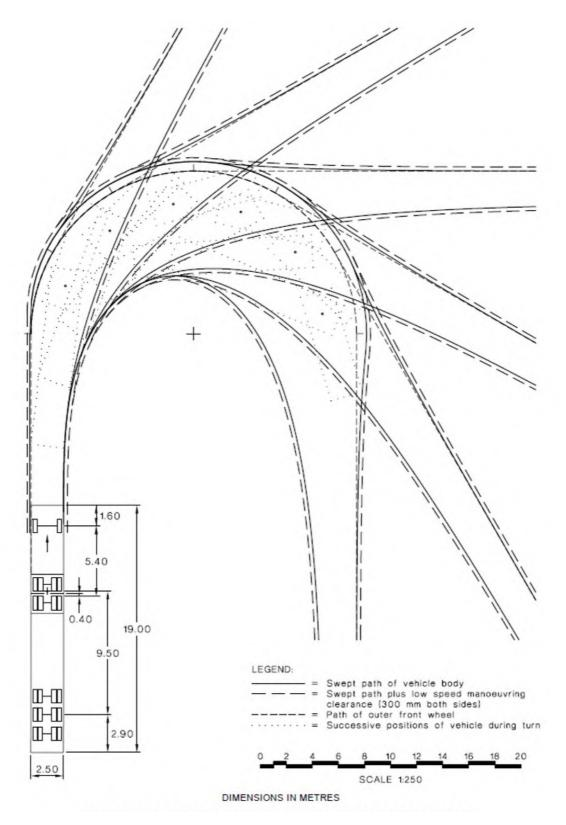
Turning Path Template - Small Rigid Vehicle

Minimum Radius Turn (7.1m)



Turning Path Template - Medium Rigid Vehicle

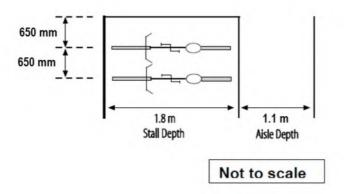
Minimum Radius Turn (10m)



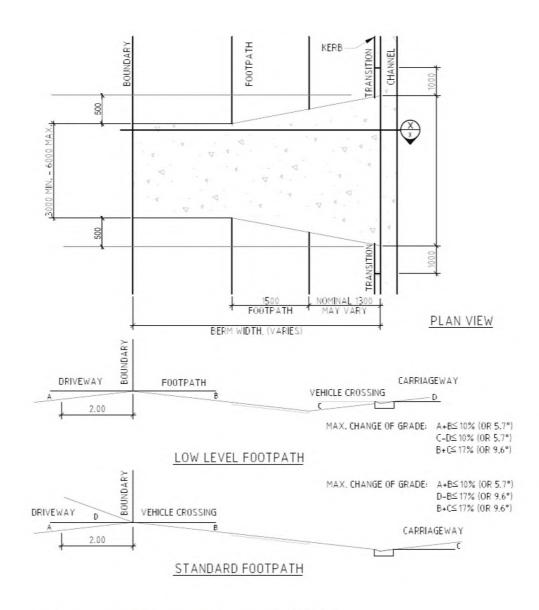
Turning Path Template - Articulated Vehicle

Minimum Radius Turn (12.5m)

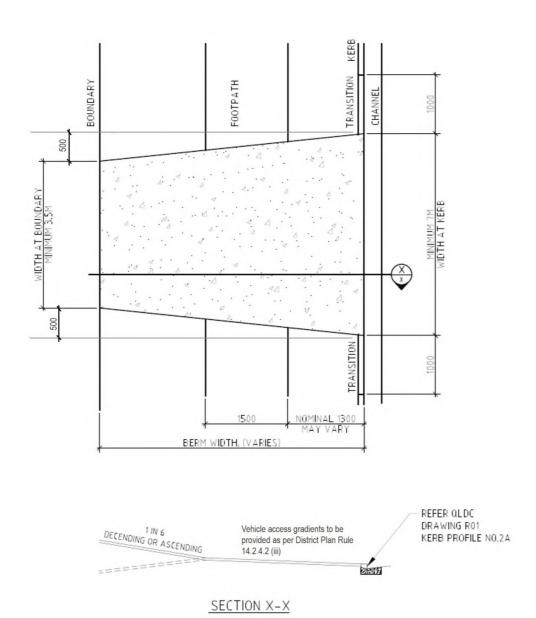
29.14.5 Diagram 5 - Bicycle Parking Layout



29.14.6 Diagram 6 - Residential Vehicle Crossing

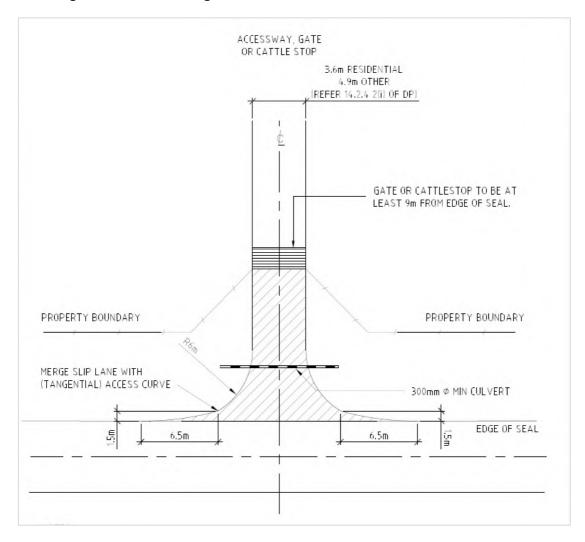


29.14.7 Diagram 7 - Commercial Vehicle Crossing

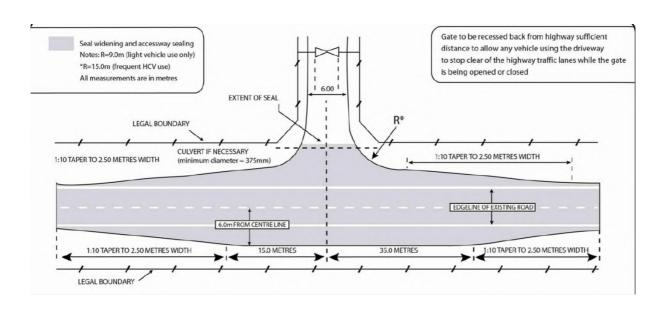


29-75

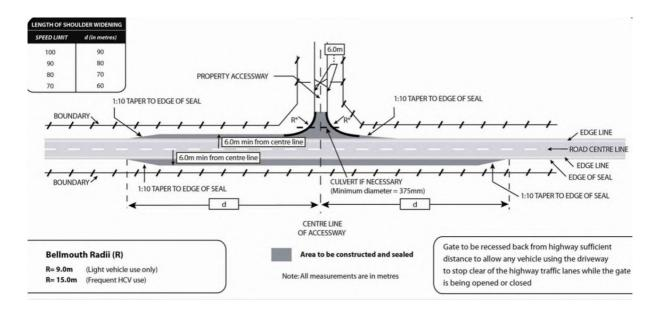
29.14.8 Diagram 8 - Access Design



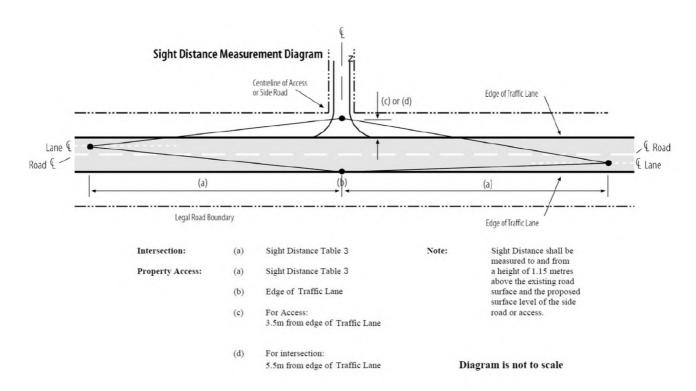
29.14.9 Diagram 9 - Access Design



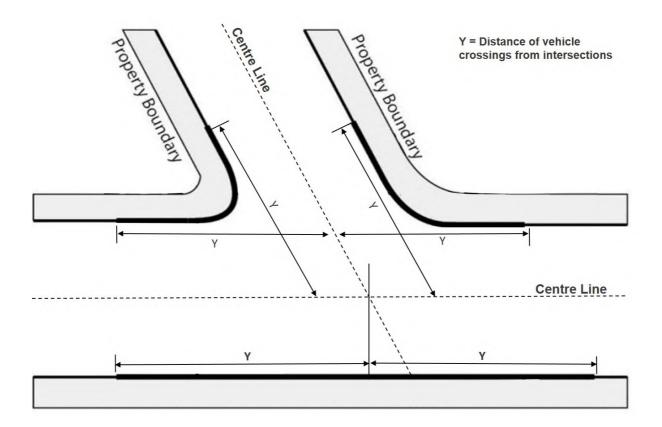
29.14.10 Diagram 10 - Access Design



29.14.11 Diagram 11 – Sight Distance Measurement Diagram



29.14.12 Diagram 12 – Sight Distance Measurement Diagram



Variation to Stage 1 PDP Chapter 2 Definitions:

<u>Underlined</u> text for additions and strike through text for deletions.

Park and Ride	Means an area to leave vehicles and transfer to public transport or car pool to complete the rest of a journey into an urban area.
	Means a parking area which is located and purposely designed to support the frequent public transport network and to provide specifically for users of a public transport network who:
	• travel by private vehicle to the park and ride parking area, then
	• leave their vehicle at the facility and transfer to the frequent public transport network to continue their journey.
	Park and Ride facilities-includes car parking areas, public transport interchange and associated security measures, bicycle parking, fencing, lighting, ticketing systems, shelter and ticketing structures, landscape planting and earthworks.

New Stage 2 PDP Chapter 2 Definitions

Accessory car park (area)	Means parking that serves a supportive function to the primary activity and is located on the same site as the primary activity.
Active transport network	The network of commuter and recreational trails, pathways, and footpaths that provide for transport modes that rely on human power, including electric bicycles, primarily walking and cycling, and includes those that are located within and outside of the road network.
Balcony	Means a floor at other than ground level having at least one side completely open except for a balustrade of a maximum height of 1.2m above balcony floor level. The balcony may be roofed and shall have direct access to the residential unit it serves.
Elderly care home	Means a facility providing rest home care within the meaning of the Health and Disability Services (Safety) Act (2001), or a home for the residential care of older persons and/or any land or buildings used for the care of older persons within a retirement village.
Large Format Retail	Means any single retail tenancy which occupies 500m² or more of GFA. Refer definition of GFA.
Mobility parking space	Means a parking space designed and reserved for the exclusive use of people whose mobility is restricted and who have a mobility permit issued. It also means 'accessible park/parking' and 'disabled/disability park/parking' as referred to in various external standards and guidance documents.
Motor vehicle repair and servicing	Means land and/or buildings used for the servicing, repair (including panel beating and spray painting repair) of motor vehicles, agricultural machinery or boats and ancillary activities (including the sale and/or fitting of accessories).
Non-accessory parking	Parking that is provided as a principal activity on the site and is not accessory to any of the approved activities on the site. The parking may be: • available to members of the public for a charge or fee • reserved or leased. Excludes: • Park and Ride Includes: • short term, long term, and off-site parking

Off-site parking	Parking on a site that is dedicated to the use of an activity taking place on another site and provides parking which would have otherwise been required or permitted on the same site as the activity.
Professional Staff (For the purposes of Chapter 29 only)	Means staff excluding administrative staff in relation to Health Care Services.
Public amenities	Means, the following facilities established for the convenience and amenity of the public: Iandscaping and planting public toilets street furniture, including seating, and picnic tables bicycle stands fountains drinking fountains rubbish bins barbeques lighting shelters post boxes telephone booths showers and changing rooms playgrounds public artwork
Public transport facility	A facility for passenger movements on/off and between public transport services, including: Passenger waiting areas Shelters Public ferry terminals Ticketing and other passenger facilities Bus interchanges
Staff (For the purposes of Chapter 29 only)	Means full time staff or full time staff equivalent. Provision for a full time staff equivalent is based on recognition of the fact that some businesses are operated in shifts.

Transport infrastructure	Means:		
<u>aasaasa</u>	 footpaths, footways and footbridges, bridges for roads, tunnels, retaining walls for roads; 		
	site access including vehicle crossings;		
	the road carriageway including widening;		
	bicycle paths and parking facilities, including electric bicycle and electric vehicle charging stations;		
	road lighting and support structures;		
	 engineering measures (road markings, rumble strips, removal of roadside hazards, barriers, widened road margins, improving skid resistance, improving road geometry on bends and at intersections, fine tuning of signalised intersections, improving visibility at non-signalised intersections, fencing, speed humps, traffic separators); 		
	public transport facilities and systems and supporting ancillary equipment and structures including seats, shelters, real time information systems and ticketing facilities, bicycle storage, and cabinets;		
	traffic control devices (including traffic islands, pedestrian crossings and roundabouts and intersection controls), traffic and cycle monitoring devices, traffic signals and support structures, cabinets and ancillary equipment associated with traffic signals;		
	devices and structures to implement regulatory controls (no stopping, no overtaking, parking control, bus lane controls, vehicle restrictions) including parking meters and pay and display kiosks, and speed cameras and red light/traffic cameras; and		
	parking; and		
	any other structures required for transport activities on land in relation to the establishment of roads, cycleways, walkways, rail, or any other means,		
Transport Network	Means the public roading network, all transport infrastructure, park and ride, public transport facilities, and the on-road and off-road public transport network and active transport network.		
Unformed road (For the purposes of Chapter 29 only)	Means land that is vested or dedicated as road that has never been formed in full or in part.		
Vehicle control point (For the purposes of Chapter 29 only)	Means a point on a vehicle access route controlled by a barrier (or similar means) at which a vehicle is required to stop, or a point where conflict with vehicles already on the site may arise. For example, a point where vehicles on the access route may need to wait for a vehicle reversing from a parking space on the site or queueing for a service station filling point).		
Public water ferry service	Means a ferry service for the carriage of passengers for hire or reward, which is available to the public generally and is operated to a fixed regular schedule, including during normal commuting hours, runs between various stops and provides the ability for passengers to embark and disembark from the vessel at those various stops, but does not include any such service that: • is contracted or funded by the Ministry of Education for the sole or primary purpose of transporting school children to and from school; or • is operated for the sole or primary purpose of transporting passengers to or		
	from a predetermined event. The definition is limited to that part of the ferry service that occurs on the surface of the water and excludes any associated activity that occurs on land or on a structure attached to land, including the lake bed.		

2.2 Acronyms Used in the District Plan

<u>Listed below are acronyms used within the plan. They do not include the acronyms of names of activity areas identified within structure plans adopted under the PDP.</u>

- <u>CPTED = Crime Prevention Through Environmental Design</u>
- Ecm = Equivalent car movements
- GFA = Gross Floor Area
- NZTA = New Zealand Transport Agency
- PFA = Public Floor Area
- Vpd = Vehicles per day

Variation to Stage 1 PDP Chapter 37 Designations:

<u>Underlined</u> text for additions and strike through text for deletions.

37.2 Schedule of Designations

All Queenstown Lakes District Council Roads are deemed to be designated for the purpose of road.

A.1 Stopped Roads

Council shall stop all roads in accordance with either the Local government Act 1974 or the Public Works Act 1981.

Where the boundary of a legal road is re-aligned, or a legal road is stopped, the Council shall apply to the land no longer designated road a zone(s), in accordance with one or more of the following provisions: (i) Zoning shall be that which best accommodates any existing land use activities on the site of the stopped road, and which cause no more than minor effect to the environment; and/or (ii) Zoning shall reflect any topographical or natural features that constitute logical reason for zoning; and/or (iii) Stopped roads shall be zoned in accordance with the adjoining zone of least intensive development potential (refer to Table A.1).

Table A.1 – Least Intensive District Zoning to most Intensive District Zoning (i) Rural (ii) gibbston Character (iii) Rural Lifestyle/Bendemeer (iv) Rural Residential (v) Resort/Rural Visitor (vi) Arrowtown Residential Historic Management (vii) Township (viii) Low Density Residential/Penrith park (ix) High Density Residential/Medium Density (x) Corner Shopping Centre (xi) Industrial (xii) Business (xiii) Remarkables park (xiv) Town Centre (xv) Airport Mixed Use.

Variation to Stage 1 PDP Chapter 21 Rural Zone:

<u>Underlined</u> text for additions and strike through text for deletions.

<u>21.15.5</u>	Public water ferry services	<u>RD</u>
	<u>Discretion is restricted to:</u>	
	 <u>Effects on the transport network.</u> 	
	Effects on navigational safety.	
	 Location, scale, and intensity of the activity. 	
	 Effects on landscape and amenity values. 	
	 <u>Congestion and safety, including effects on other</u> <u>commercial operators and recreational users.</u> 	
	<u>Waste disposal.</u>	
	<u>Cumulative effects.</u>	

Variation to Stage 1 PDP Chapter 12 Queenstown Town Centre:

<u>Underlined</u> text for additions and strike through text for deletions.

12.4.7		4.7.4 Public water ferry services (surface of water activity only) within the eenstown Town Centre Waterfront Sub-Zone as shown on the Planning Maps.	<u>RD</u>
	<u>In ı</u>	respect of 12.4.7.4, discretion is restricted to:	
	a. Effects on the transport network.		
	b.	Effects on navigational safety.	
	C.	Location, scale and, intensity of the activity.	
	d.	Effects on landscape and amenity values.	
	e.	Congestion and safety, including effects on other commercial operators and recreational users.	
	f.	Waste disposal.	
	g.	Cumulative effects.	

Variation to Stage 1 PDP Chapter 9 High Density Residential:

<u>Underlined</u> text for additions and strike through text for deletions.

9.2.6.5 A reduction in parking requirements may be considered in Queenstown and Wanaka where a site is located within $400\ 800$ m of a bus stop or the edge of a town centre zone.

Variation to Stage 1 PDP Planning Maps:

Roads shown on the Stage 2 planning maps are based on a data set that corrects and updates the spatial extent of roads notified in Stage 1. The spatial extent of Stage 1 zones have in some instances been varied as a consequence of new roads having been created or existing roads having been stopped since the Proposed District Plan planning maps were notified in Stage 1 of the review.

GISID	MAP NUMBER	OLD LEGAL DESCRIPTION	STAGE 1 PDP	NEW LEGAL DESCRIPTION	Operative DP Zone	STAGE 2 PDP	ROAD NAME	AREA SqM
1997	13		ROAD	Sec 1, SO 495820, 1234m ²	Industrial A			924.7
1998	13		ROAD	Sec 1, SO 495820, 1234m ²	Industrial A			44.7
1999	13		ROAD	Sec 2, SO 495820, 62m ²	Industrial A			23.3
2000	13	Lot 12, DP 322851, 2616m ²	ROAD	Sec 2, SO 495820, 62m ²	Industrial A			13.7
2001	13		ROAD	Sec 2, SO 495820, 62m ²	Industrial A			24.9
13	10		Rural			ROAD	Crown Range Rd	348.1
15	10	Section 4, SO 342162, 956.2400Ha	Rural			ROAD	Crown Range Rd	115.7
31	10	Crown Land Block VII Cardrona Survey District, , 1.3470~Ha	Rural	Sec 13, SO 467007, 1772m ²		ROAD	Cardrona Valley Rd	1776.7
32	10	Crown Land Block III Crown Survey District, , 1.4521~Ha	WATER	Sec 78, SO 357952, 22m ²		ROAD	Crown Range Rd	21.3
34	10	Crown Land Block III Crown Survey District, , 1.5390~Ha	Rural	Sec 58, SO 357952, 5766m ²		ROAD	Crown Range Rd	5586.9
42	10	Section 41, SO 342162, 1.4150Ha	Rural	Sec 44, SO 357952, 44m ²		ROAD	Crown Range Rd	44.7
43	10	Section 1 Blk III, Crown SD, 132.7369Ha	Rural	Sec 74, SO 357952, 243m ²		ROAD	Crown Range Rd	244.5
44	10	Section 27 Blk VII, Cardrona SD, 21.2460Ha	Rural	Sec 1, SO 467007, 335m ²		ROAD	Cardrona Valley Rd	336.9
48	10	Section 45, SO 342162, 2360m ²	Rural	Sec 36, SO 357952, 186m ²		ROAD	Crown Range Rd	176.8

GISID	MAP NUMBER	OLD LEGAL DESCRIPTION	STAGE 1 PDP	NEW LEGAL DESCRIPTION	Operative DP Zone	STAGE 2 PDP	ROAD NAME	AREA SqM
57	10	Crown Land Block III Crown Survey District, , 1.0208~Ha	Rural	Sec 84, SO 357952, 366m ²		ROAD	Crown Range Rd	368.4
63	10	Section 47, SO 342162, 1170m ²	Rural	Sec 29, SO 357952, 73m ²		ROAD	Crown Range Rd	72.7
65	10	Section 41, SO 342162, 1.4150Ha	Rural	Sec 48, SO 357952, 73m ²		ROAD	Crown Range Rd	73.4
67	10	Pt, RUN 25, 5626.5295~Ha	Rural	Sec 49, SO 357952, 298m ²		ROAD	Crown Range Rd	298.9
79	10	Section 4, SO 342162, 956.2400Ha	Rural	Sec 31, SO 357952, 1812m ²		ROAD	Crown Range Rd	1815.9
90	10	Section 41, SO 342162, 1.4150Ha	Rural	Sec 45, SO 357952, 164m ²		ROAD	Crown Range Rd	164.4
91	10	Crown Land Block III Crown Survey District, , 4852~m²	Rural	Sec 63, SO 357952, 288m ²		ROAD	Crown Range Rd	126.2
92	10		Rural	Sec 63, SO 357952, 288m ²		ROAD	Crown Range Rd	51.0
98	10	Pt, RUN 340B, 5751.2176~Ha	Rural	Sec 18, SO 467007, 373m ²		ROAD	Cardrona Valley Rd	373.7
101	10	Section 4, SO 342162, 956.2400Ha	Rural	Sec 38, SO 357952, 266m ²		ROAD	Crown Range Rd	258.3
117	10	Pt, RUN 25, Total 7266.1307Ha	Rural			ROAD	Crown Range Rd	1584.9
118	10	Pt, RUN 25, 5626.5295~Ha	Rural			ROAD	Crown Range Rd	823.9
121	10		Rural			ROAD	Crown Range Rd	22.4
149	10		WATER	Sec 43, SO 357952, 198m ²		ROAD	Crown Range Rd	189.8

GISID	MAP NUMBER	OLD LEGAL DESCRIPTION	STAGE 1 PDP	NEW LEGAL DESCRIPTION	Operative DP Zone	STAGE 2 PDP	ROAD NAME	AREA SqM
152	10	Section 2 Blk III, Crown SD, 152.3641Ha	Rural	Sec 57, SO 357952, 413m ²		ROAD	Crown Range Rd	411.4
154	10	Pt, RUN 25, 5626.5295~Ha	Rural	Sec 28, SO 357952, 59m ²		ROAD	Crown Range Rd	92.5
168	10	Pt, RUN 25, 5626.5295~Ha	Rural	Sec 26, SO 357952, 143m ²		ROAD	Crown Range Rd	145.0
170	10	Section 4, SO 342162, 956.2400Ha	Rural	Sec 52, SO 357952, 2231m ²		ROAD	Crown Range Rd	2235.3
176	10		WATER	Sec 42, SO 357952, 333m ²		ROAD	Crown Range Rd	227.3
177	10	Section 2 Blk III, Crown SD, 152.3641Ha	Rural	Sec 68, SO 357952, 811m ²		ROAD	Crown Range Rd	700.2
178	10	Crown Land Block III Crown Survey District, , 1.5390~Ha	Rural	Sec 68, SO 357952, 811m ²		ROAD	Crown Range Rd	12.3
181	10	Crown Land Block VII Cardrona Survey District, , 6.4114~Ha	Rural	Sec 7, SO 467007, 1009m ²		ROAD	Cardrona Valley Rd	1001.7
187	10	Section 48, SO 342162, 1300m ²	Rural	Sec 25, SO 357952, 90m ²		ROAD	Crown Range Rd	90.3
188	10	Pt, RUN 25, 5626.5295~Ha	Rural	Sec 24, SO 357952, 1869m ²		ROAD	Crown Range Rd	1542.7
189	10		Rural	Sec 24, SO 357952, 1869m ²		ROAD	Crown Range Rd	255.2
191	10	Section 4, SO 342162, 956.2400Ha	Rural	Sec 39, SO 357952, 301m ²		ROAD	Crown Range Rd	302.0
200	10	Section 46, SO 342162, 2520m ²	Rural	Sec 32, SO 357952, 159m ²		ROAD	Crown Range Rd	159.6
201	10	Crown Land Block III Crown Survey District, , 1.0208~Ha	Rural	Sec 80, SO 357952, 257m ²		ROAD	Crown Range Rd	241.4

GISID	MAP NUMBER	OLD LEGAL DESCRIPTION	STAGE 1 PDP	NEW LEGAL DESCRIPTION	Operative DP Zone	STAGE 2 PDP	ROAD NAME	AREA SqM
219	10	Pt, RUN 25, Total 7266.1307Ha	Rural	Sec 50, SO 357952, 107m ²		ROAD	Crown Range Rd	105.8
230	10	Section 4, SO 342162, 956.2400Ha	Rural	Sec 30, SO 357952, 83m ²		ROAD	Crown Range Rd	82.8
237	10		WATER	Sec 66, SO 357952, 5m ²		ROAD	Crown Range Rd	30.7
238	10	Section 27 Blk VII, Cardrona SD, 21.2460Ha	Rural	Sec 6, SO 467007, 2180m ²		ROAD	Cardrona Valley Rd	2183.1
240	10	Pt, RUN 25, Total 7266.1307Ha	Rural	Sec 54, SO 357952, 156m ²		ROAD	Crown Range Rd	156.0
244	10	Section 27 Blk VII, Cardrona SD, 21.2460Ha	Rural	Sec 3, SO 467007, 134m ²		ROAD	Cardrona Valley Rd	134.4
248	10	Pt, RUN 25, Total 7266.1307Ha	Rural	Sec 53, SO 357952, 245m ²		ROAD	Crown Range Rd	246.1
258	10	Pt, RUN 25, 5626.5295~Ha	Rural	Sec 41, SO 357952, 3159m ²		ROAD	Crown Range Rd	3276.8
261	10	Section 2, SO 24173, 71.0000Ha	Rural			ROAD	Cardrona Valley Rd	27.8
268	10	Pt, RUN 25, 5626.5295~Ha	WATER	Sec 23, SO 357952, 1577m ²		ROAD	Crown Range Rd	12.3
269	10		WATER	Sec 23, SO 357952, 1577m ²		ROAD	Crown Range Rd	1648.0
270	10	Section 41, SO 342162, 1.4150Ha	Rural	Sec 46, SO 357952, 231m ²		ROAD	Crown Range Rd	231.6
271	10	Section 45, SO 342162, 2360m ²	Rural	Sec 33, SO 357952, 330m ²		ROAD	Crown Range Rd	301.2
277	10	Section 1 Blk III, Crown SD, 132.7369Ha	Rural	Sec 75, SO 357952, 146m ²		ROAD	Crown Range Rd	146.3

GISID	MAP NUMBER	OLD LEGAL DESCRIPTION	STAGE 1 PDP	NEW LEGAL DESCRIPTION	Operative DP Zone	STAGE 2 PDP	ROAD NAME	AREA SqM
280	10	Pt, RUN 25, 5626.5295~Ha	Rural	Sec 19, SO 357952, 15m ²		ROAD	Crown Range Rd	14.9
289	10	Section 27 Blk VII, Cardrona SD, 21.2460Ha	Rural	Sec 5, SO 467007, 1108m ²		ROAD	Cardrona Valley Rd	1109.9
306	10	Pt, RUN 25, 5626.5295~Ha	Rural	Sec 22, SO 357952, 67m ²		ROAD	Crown Range Rd	30.5
310	10	Crown Land Blk I, Knuckle Peak SD, 8604~m ²	Rural	Sec 72, SO 357952, 320m ²		ROAD	Crown Range Rd	351.6
312	10	Section 28 Blk VII, Cardrona SD, 8600m ²	Rural	Sec 8, SO 467007, 29m ²		ROAD	Cardrona Valley Rd	28.9
326	10	Section 4, SO 342162, 956.2400Ha	Rural	Sec 35, SO 357952, 27m ²		ROAD	Crown Range Rd	38.4
1743	10	Section 11, SO 459834, 357.3183Ha	Rural			ROAD	Crown Range Rd	17.7
1915	11	Lot 2, DP 474192, 299.2370Ha	Rural			ROAD	Luggate- Cromwell Rd	11585.4
3646	11	Lot 2, DP 474192, 299.2370Ha	Rural	Lot 100, DP 504734, 2.5094Ha		ROAD	Luggate- Cromwell Rd	17207.1
4478	11	Lot 2, DP 474192, 299.2370Ha	Rural			ROAD	Luggate- Cromwell Rd	3316.7
27	12	Section 2 Blk XII, Mid Wakatipu SD, 5.8949Ha	Rural	Sec 2, SO 471631, 126m ²		ROAD	Glenorchy- Queenstown Rd	126.7
51	12	Pt Reserve A Blk XIII, Mid Wakatipu SD, 15.3063~Ha	Rural	Sec 7, SO 471631, 199m ²		ROAD	Glenorchy- Queenstown Rd	199.5
83	12	Section 37 Blk XIII, Mid Wakatipu SD, 4.9150Ha	Rural	Sec 5, SO 471631, 522m ²		ROAD	Glenorchy- Queenstown Rd	524.1
85	12	Pt Reserve A Blk XII, Mid Wakatipu SD, 90.9909~Ha	Rural	Sec 1, SO 471631, 865m ²		ROAD	Glenorchy- Queenstown Rd	867.5

GISID	MAP NUMBER	OLD LEGAL DESCRIPTION	STAGE 1 PDP	NEW LEGAL DESCRIPTION	Operative DP Zone	STAGE 2 PDP	ROAD NAME	AREA SqM
129	12	Section 36 Blk XIII, Mid Wakatipu SD, 98.2000Ha	Rural			ROAD	Glenorchy- Queenstown Rd	43.9
130	12	, RUN 346A, 6.0039~Ha	Rural			ROAD	Glenorchy- Queenstown Rd	150.4
138	12	, RUN 346A, 2679.9486~Ha	Rural			ROAD	Glenorchy- Queenstown Rd	799.8
150	12	Section 36 Blk XIII, Mid Wakatipu SD, 98.2000Ha	Rural	Sec 6, SO 471631, 224m ²		ROAD	Glenorchy- Queenstown Rd	224.9
249	12	Pt, RUN 706, 4332.9595~Ha	Rural	Sec 3, SO 471631, 2679m ²		ROAD	Glenorchy- Queenstown Rd	2686.3
3	13	Pt Section 1, SO 342162, 222.4497Ha	Rural	Sec 4, SO 357952, 260m ²		ROAD	Crown Range Rd	261.0
11	13	Section 8, SO 342162, 365.9500Ha	Rural			ROAD	Crown Range Rd	162.1
86	13	Section 2, SO 342162, 199.8700Ha	Rural	Sec 7, SO 357952, 122m ²		ROAD	Crown Range Rd	122.8
235	13	Section 2, SO 342162, 199.8700Ha	Rural	Sec 3, SO 357952, 122m ²		ROAD	Crown Range Rd	122.2
239	13	Pt, RUN 25, 5626.5295~Ha	Rural	Sec 1, SO 476808, 2564m ²		ROAD	Crown Range Rd	2558.8
281	13	Section 4, SO 342162, 956.2400Ha	Rural	Sec 17, SO 357952, 492m ²		ROAD	Crown Range Rd	493.9
325	13	Section 2, SO 342162, 199.8700Ha	Rural	Sec 10, SO 357952, 528m ²		ROAD	Crown Range Rd	526.6
2453	13	Section 5, SO 461463, 7655m ²	Frankton Flats	Lot 100, DP 494556, 1504m ²		ROAD	Hawthorne Dr	1505.7
2456	13	Section 6, SO 461463, 17.4653Ha	Frankton Flats	Lot 101, DP 494556, 4065m ²		ROAD	Hawthorne Dr	4067.9

GISID	MAP NUMBER	OLD LEGAL DESCRIPTION	STAGE 1 PDP	NEW LEGAL DESCRIPTION	Operative DP Zone	STAGE 2 PDP	ROAD NAME	AREA SqM
2602	13	Lot 3, DP 22742, 1.2000Ha	Frankton Flats	Lot 102, DP 495348, 778m ²		ROAD	Hawthorne Dr	779.2
3152	13	Section 26 Blk II, Shotover SD, 2.0234Ha	Medium Density Res	Sec 4, SO 502556, 216m ²		ROAD	Frankton-Ladies Mile Hwy	37.1
3154	13	Section 25 Blk II, Shotover SD, 2.0234Ha	Medium Density Res	Sec 4, SO 502556, 216m ²		ROAD	Frankton-Ladies Mile Hwy	11.0
3159	13	Section 130 Blk I, Shotover SD, 2.0234Ha	Medium Density Res	Sec 1, SO 502556, 4518m ²		ROAD	Frankton-Ladies Mile Hwy	238.0
3160	13	Section 132 Blk I, Shotover SD, 2.0234Ha	Rural	Sec 1, SO 502556, 4518m ²		ROAD	Frankton-Ladies Mile Hwy	2113.2
3161	13	Section 131 Blk I, Shotover SD, 2.0234Ha	Rural	Sec 1, SO 502556, 4518m ²		ROAD	Frankton-Ladies Mile Hwy	371.0
3162	13	Section 133 Blk I, Shotover SD, 2.0234Ha	Medium Density Res	Sec 1, SO 502556, 4518m ²		ROAD	Frankton-Ladies Mile Hwy	970.2
3574	13	Section 1, SO 461463, 279m ²	Frankton Flats	Lot 101, DP 505552, 1339m ²		ROAD	Frankton-Ladies Mile Hwy	279.4
3576	13	Section 5, SO 461463, 7655m ²	Frankton Flats	Lot 101, DP 505552, 1339m ²		ROAD	Frankton-Ladies Mile Hwy	1062.8
3191	16	Lot 2, DP 25911, 6.3680Ha	Rural Lifestyle	Sec 1, SO 502159, 109m ²		ROAD	Haast Pass- Makarora Rd	110.0
3708	17	Lot 998, DP 372972, 1.5151Ha	Township	Lot 99, DP 502374, 2492m ²		ROAD	Edna Lane	2494.9
3710	17	Lot 997, DP 372972, 1.8109Ha	Township	Lot 98, DP 502374, 2947m ²		ROAD	Francis Lane	2951.8
702	18	Lot 100, DP 453936, 2.4664Ha	Low Density Res	Lot 997, DP 482460, 2691m ²		ROAD	Nancy Lane	2694.4
932	18	Section 12 Blk VIII, Lower Hawea SD, Total 2.2662Ha	Rural	Sec 2, SO 489559, 2149m ²		ROAD	Church Rd	2130.5
938	18	Pt Section 34 Blk VIII, Lower Hawea SD, 1.7955Ha	Rural	Sec 5, SO 489559, 330m ²		ROAD	Church Rd	315.8

GISID	MAP NUMBER	OLD LEGAL DESCRIPTION	STAGE 1 PDP	NEW LEGAL DESCRIPTION	Operative DP Zone	STAGE 2 PDP	ROAD NAME	AREA SqM
1134	18	Lot 919, DP 479637, 17.9589Ha	Low Density Res	Lot 816, DP 486039, 4637m ²		ROAD	Bull Ridge	4646.4
1159	18	Pt Section 49 Blk VII, Lower Hawea SD, Total 1.7402~Ha	Rural	Marked C, SO 21757, 1310m ²		ROAD	Luggate-Tarras Rd	1310.3
1282	18	Lot 49, DP 346120, 1.9911Ha	Low Density Res	Lot 98, DP 484206, 2102m ²		ROAD	Eden Close	2104.9
1470	18	Lot 500, DP 481348, 3.9087Ha	Low Density Res	Lot 300, DP 491833, 5111m ²		ROAD	Kahu Close	5115.3
1473	18	Lot 500, DP 481348, 3.9087Ha	Low Density Res	Lot 301, DP 491833, 1589m ²		ROAD	Matipo St	1590.7
1617	18	Lot 919, DP 479637, 17.9589Ha	Low Density Res	Lot 815, DP 491676, 5392m ²		ROAD	Avalanche Place	5400.9
1683	18	Lot 38, DP 443395, 4091m ²	Low Density Res	Lot 100, DP 489206, 798m ²		ROAD	Pukeko Place	795.9
2505	18	Pt Section 49 Blk VII, Lower Hawea SD, Total 1.7402~Ha	Rural	Sec 1, SO 496286, 788m ²		ROAD	Luggate-Tarras Rd	789.0
3412	18	Lot 5, DP 300734, 4.0183Ha	Low Density Res	Lot 28, DP 502229, 4561m ²		ROAD	Barclay Place	4566.0
3617	18	Lot 1, DP 356941, 2.5001Ha	Low Density Res	Lot 22, DP 500646, 3057m ²		ROAD	Stackbrae Ave	3060.9
3806	18	Lot 301, DP 471213, 4.3729Ha	Rural Residential (Operative)	Lot 100, DP 490923, 1469m ²		ROAD	Mount Linton Ave	1471.0
3807	18	Lot 301, DP 471213, 4.3729Ha	Rural Residential (Operative)	Lot 101, DP 490923, 24m ²		ROAD	Aubrey Rd	25.1
4966	18	Lot 65, DP 371470, 106.8838Ha	Rural General (Operative)	Lot 3000, DP 510104, 1.1679Ha		ROAD	Cluden Cr	11695.3

GISID	MAP NUMBER	OLD LEGAL DESCRIPTION	STAGE 1 PDP	NEW LEGAL DESCRIPTION	Operative DP Zone	STAGE 2 PDP	ROAD NAME	AREA SqM
5121	18	Lot 3, DP 449599, 16.7836Ha	Low Density Res	Lot 900, DP 509001, 1.0417Ha		ROAD	Garnet Grove	10432.3
5147	18	Pt Section 52 Blk XIV, Lower Wanaka SD, 4381m ²	Low Density R	des		ROAD	Kidson Lane	155.5
1091	24	Lot 1012, DP 475648, 13.2818Ha	Township	Lot 972, DP 483256, 3249m ²		ROAD	Finch St	3250.8
1637	24	Lot 1012, DP 475648, 13.2818Ha	Township	Lot 971, DP 492801, 3692m ²		ROAD	Kingfisher Cr	3697.8
2315	24	Lot 1012, DP 475648, 13.2818Ha	Large Lot Residential	Lot 971, DP 496259, 9286m ²		ROAD	Kingfisher Cr	9298.0
2857	24	Lot 1012, DP 475648, 13.2818Ha	Township	Lot 972, DP 498916, 7522m ²		ROAD	Kingfisher Cr	7534.1
3832	24	Pt Lot 1, DP 304935, 1.1711Ha	Township	Lot 13, DP 506991, 1563m ²		ROAD	Hebbard Court	1565.6
95	25	Crown Land Block XXI Town of Glenorchy, , 3.3471~Ha	Rural	Sec 2, SO 460860, 1240m ²		ROAD	Glenorchy- Queenstown Rd	1243.9
193	25	Section 15, SO 369025, 29.8891Ha	Rural			ROAD	Glenorchy- Queenstown Rd	38.3
194	25	Crown Land Block IV Glenorchy Survey District, , 4.1096~Ha	Rural			ROAD	Glenorchy- Queenstown Rd	23.1
195	25	Section 27 Blk IV, Glenorchy SD, 5893m ²	Rural			ROAD	Glenorchy- Queenstown Rd	293.1
257	25	Crown Land Block XXI Town of Glenorchy, , 3.3471~Ha	Rural	Sec 3, SO 460860, 1651m ²		ROAD	Glenorchy- Queenstown Rd	1583.2
320	25	Crown Land Block IV Glenorchy Survey District, , 4.1096~Ha	Rural	Sec 6, SO 460860, 405m ²		ROAD	Glenorchy- Queenstown Rd	407.1
493	30	Lot 600, DP 480834, 18.6264Ha	Shotover Country SZ	Lot 800, DP 485096, 5466m ²		ROAD	Myles Way	5476.5
494	30	Lot 600, DP 480834, 18.6264Ha	Shotover Country SZ	Lot 801, DP 485096, 391m ²		ROAD	Primrose Lane	391.8

GISID	MAP NUMBER	OLD LEGAL DESCRIPTION	STAGE 1 PDP	NEW LEGAL DESCRIPTION	Operative DP Zone	STAGE 2 PDP	ROAD NAME	AREA SqM
495	30	Lot 600, DP 480834, 18.6264Ha	Shotover Country SZ	Lot 802, DP 485096, 663m ²		ROAD	Primrose Lane	665.0
642	30	Lot 2, DP 479975, 2.0392Ha	Shotover Country SZ	Lot 101, DP 486079, 2034m ²		ROAD	Marston Rd	2038.0
645	30	Lot 2, DP 479975, 2.0392Ha	Shotover Country SZ	Lot 100, DP 486079, 1896m ²		ROAD	Coventry Cr	1900.2
1059	30	Lot 600, DP 480834, 18.6264Ha	Shotover Country SZ	Lot 801, DP 488075, 1.1835Ha		ROAD	Marsden Place	11859.4
1060	30	Lot 600, DP 480834, 18.6264Ha	Shotover Country SZ	Lot 802, DP 488075, 255m ²		ROAD	Tudor Lane	255.7
1061	30	Lot 600, DP 480834, 18.6264Ha	Shotover Country SZ	Lot 803, DP 488075, 379m ²		ROAD	Violet Way	379.5
1062	30	Lot 600, DP 480834, 18.6264Ha	Shotover Country SZ	Lot 804, DP 488075, 1798m ²		ROAD	Violet Way	1802.1
1575	30	Lot 12, DP 386956, 10.1429Ha	Shotover Country SZ	Lot 800, DP 491188, 3091m ²		ROAD	Ashenhurst Way	2144.8
1576	30	Lot 3, DP 470413, 11.5515Ha	Shotover Country SZ	Lot 800, DP 491188, 3091m ²		ROAD	Ashenhurst Way	952.6
1577	30	Lot 4, DP 473343, 17.7892Ha	Shotover Country SZ	Lot 801, DP 491188, 6702m ²		ROAD	Toni's Terrace	4309.7
1578	30	Lot 11, DP 386956, 7.9264Ha	Shotover Country SZ	Lot 801, DP 491188, 6702m ²		ROAD	Toni's Terrace	2404.5
1735	30	Lot 3, DP 470413, 11.5515Ha	Shotover Country SZ	Sec 3, SO 494244, 411m ²		ROAD	Ashenhurst Way	411.0
2179	30	Lot 601, DP 473621, 4.3188Ha	Shotover Country SZ	Lot 600, DP 496374, 4270m ²		ROAD	Cheltenham Rd	4275.7
2181	30	Lot 601, DP 473621, 4.3188Ha	Shotover Country SZ	Lot 601, DP 496374, 2962m ²		ROAD	Cheltenham Rd	2966.9

GISID	MAP NUMBER	OLD LEGAL DESCRIPTION	STAGE 1 PDP	NEW LEGAL DESCRIPTION	Operative DP Zone	STAGE 2 PDP	ROAD NAME	AREA SqM
2182	30	Lot 1, DP 459652, 6914m ²	Shotover Country SZ	Lot 604, DP 496374, 1303m ²		ROAD	Cheltenham Rd	1306.4
2271	30	Lot 4, DP 479975, 1.7730Ha	Shotover Country SZ	Lot 103, DP 491820, 3036m ²		ROAD	Coventry Cr	3041.6
2273	30	Lot 4, DP 479975, 1.7730Ha	Shotover Country SZ	Lot 104, DP 491820, 1910m ²		ROAD	Stone Walls Terrace	1913.7
2361	30	Lot 600, DP 480834, 18.6264Ha	Shotover Country SZ	Lot 806, DP 491187, 1438m ²		ROAD	Primrose Lane	1441.1
2600	30	Lot 600, DP 480834, 18.6264Ha	Shotover Country SZ	Lot 805, DP 497934, 2323m ²		ROAD	Tudor Lane	2327.8
2601	30	Lot 600, DP 480834, 18.6264Ha	Shotover Country SZ	Lot 807, DP 497934, 720m ²		ROAD	Tudor Lane	721.5
2942	30	Lot 14, DP 386956, 8.3215Ha	Shotover Country SZ	Lot 2000, DP 501112, 9536m ²		ROAD	Regent St	5465.3
2943	30	Lot 15, DP 386956, 10.4683Ha	Shotover Country SZ	Lot 2000, DP 501112, 9536m ²		ROAD	Nobles Lane	2799.7
2944	30	Lot 3, DP 470413, 11.5515Ha	Shotover Country SZ	Lot 2000, DP 501112, 9536m ²		ROAD	Regent St	1292.1
2945	30	Lot 3, DP 470413, 11.5515Ha	Shotover Country SZ	Lot 2001, DP 501112, 1392m ²		ROAD	Ashenhurst Way	1394.8
2946	30	Lot 3, DP 470413, 11.5515Ha	Shotover Country SZ	Lot 2002, DP 501112, 807m ²		ROAD	Stalker Rd	809.1
3195	30	Lot 2, DP 20797, 4.3946Ha	Rural			ROAD	Herries Lane	19.8
3202	30	Lot 500, DP 470412, 23.6578Ha	Shotover Cour	ntry SZ		ROAD	Howards Dr	16.3
3279	30	Lot 12, DP 386956, 10.1429Ha	Shotover Country SZ	Lot 2002, DP 503962, 8452m ²		ROAD	Regent St	1807.7
3280	30	Lot 3, DP 470413, 11.5515Ha	Shotover Country SZ	Lot 2002, DP 503962, 8452m ²		ROAD	Peterley Rd	6660.2

GISID	MAP NUMBER	OLD LEGAL DESCRIPTION	STAGE 1 PDP	NEW LEGAL DESCRIPTION	Operative DP Zone	STAGE 2 PDP	ROAD NAME	AREA SqM
3964	30	Lot 12, DP 386956, 10.1429Ha	Shotover Country SZ	Lot 800, DP 506583, 2880m ²		ROAD	Chadlington Way	2494.9
3965	30	Lot 11, DP 386956, 7.9264Ha	Shotover Country SZ	Lot 800, DP 506583, 2880m ²		ROAD	Stalker Rd	391.4
3966	30	Lot 12, DP 386956, 10.1429Ha	Shotover Country SZ	Lot 801, DP 506583, 2012m ²		ROAD	Masons Court	1923.3
3967	30	Lot 3, DP 470413, 11.5515Ha	Shotover Country SZ	Lot 801, DP 506583, 2012m ²		ROAD	Peterley Rd	93.4
3968	30	Lot 12, DP 386956, 10.1429Ha	Shotover Country SZ	Lot 802, DP 506583, 1523m ²		ROAD	Chadlington Way	1526.0
3969	30	Lot 12, DP 386956, 10.1429Ha	Shotover Country SZ	Lot 803, DP 506583, 919m ²		ROAD	Masons Court	548.0
3970	30	Lot 3, DP 470413, 11.5515Ha	Shotover Country SZ	Lot 803, DP 506583, 919m ²		ROAD	Masons Court	372.6
4275	30	Lot 3, DP 337268, 4013m ²	Low Density Res	Lot 200, DP 505513, 1413m ²		ROAD	Red Cottage Dr	1414.0
4276	30	Lot 1, DP 26719, 3.8393Ha	Low Density Res	Lot 201, DP 505513, 1.1482Ha		ROAD	Bathans Lane	10948.0
4278	30	Lot 3, DP 392823, 6843m ²	Low Density Res	Lot 201, DP 505513, 1.1482Ha		ROAD	Dewar St	521.5
4279	30	Lot 4, DP 447906, 27.3981Ha	Low Density Res	Lot 201, DP 505513, 1.1482Ha		ROAD	Lorne St	30.8
4281	30	Lot 3, DP 392823, 6843m ²	Low Density Res	Lot 202, DP 505513, 7637m ²		ROAD	Lauder St	1412.4
4282	30	Lot 4, DP 447906, 27.3981Ha	Low Density Res	Lot 202, DP 505513, 7637m ²		ROAD	Clover Lane	6239.0
4285	30	Lot 4, DP 447906, 27.3981Ha	Rural	Lot 203, DP 505513, 5820m ²		ROAD	Hayes Creek Rd	5829.3

GISID	MAP NUMBER	OLD LEGAL DESCRIPTION	STAGE 1 PDP	NEW LEGAL DESCRIPTION	Operative DP Zone	STAGE 2 PDP	ROAD NAME	AREA SqM
4288	30	Lot 4, DP 447906, 27.3981Ha	Rural	Lot 204, DP 505513, 2554m ²		ROAD	Huxley Place	2558.4
4293	30	Lot 1, DP 26719, 3.8393Ha	Low Density Res	Lot 300, DP 505513, 1656m ²		ROAD	Red Cottage Dr	1134.1
4294	30	Lot 3, DP 392823, 6843m ²	Low Density Res	Lot 300, DP 505513, 1656m ²		ROAD	Red Cottage Dr	525.4
4979	30	Lot 4, DP 473343, 17.7892Ha	Shotover Country SZ	Lot 800, DP 510123, 7046m ²		ROAD	Cherwell Lane	4396.4
4980	30	Lot 11, DP 386956, 7.9264Ha	Shotover Country SZ	Lot 800, DP 510123, 7046m ²		ROAD	Butler Lane	2664.8
4981	30	Lot 12, DP 386956, 10.1429Ha	Shotover Country SZ	Lot 801, DP 510123, 7861m ²		ROAD	Peterley Rd	1711.3
4982	30	Lot 4, DP 473343, 17.7892Ha	Shotover Country SZ	Lot 801, DP 510123, 7861m ²		ROAD	Cherwell Lane	2619.3
4983	30	Lot 11, DP 386956, 7.9264Ha	Shotover Country SZ	Lot 801, DP 510123, 7861m ²		ROAD	Foxwell Way	3545.4
4984	30	Lot 12, DP 386956, 10.1429Ha	Shotover Country SZ	Lot 802, DP 510123, 291m ²		ROAD	Chadlington Way	121.5
4985	30	Lot 11, DP 386956, 7.9264Ha	Shotover Country SZ	Lot 802, DP 510123, 291m ²		ROAD	Chadlington Way	170.3
4986	30	Lot 11, DP 386956, 7.9264Ha	Shotover Country SZ	Lot 803, DP 510123, 1826m ²		ROAD	Butler Lane	1829.5
4987	30	Lot 11, DP 386956, 7.9264Ha	Shotover Country SZ	Lot 804, DP 510123, 900m ²		ROAD	Butler Lane	902.1
4988	30	Lot 11, DP 386956, 7.9264Ha	Shotover Country SZ	Lot 805, DP 510123, 751m ²		ROAD	Headley Dr	752.9
4989	30	Lot 4, DP 473343, 17.7892Ha	Rural	Lot 806, DP 510123, 541m ²		ROAD	Peasmoor Rd	542.8
4990	30	Lot 4, DP 473343, 17.7892Ha	Rural	Lot 807, DP 510123, 2499m ²		ROAD	Hicks Rd	2504.0

GISID	MAP NUMBER	OLD LEGAL DESCRIPTION	STAGE 1 PDP	NEW LEGAL DESCRIPTION	Operative DP Zone	STAGE 2 PDP	ROAD NAME	AREA SqM
4991	30	Lot 4, DP 473343, 17.7892Ha	Rural	Lot 808, DP 510123, 762m ²		ROAD	Cherwell Lane	764.0
2389	32	Lot 2, DP 305273, 3.5103Ha	Low Density Res	Lot 200, DP 490069, 6778m ²		ROAD	Highlands Close	6791.9
502	33	Lot 7, DP 475347, 43.9200Ha	Remarkables Park SZ	Lot 4, DP 485537, 2698m ²		ROAD	Red Oaks Dr	2702.9
1667	33	Lot 4, DP 475347, 11.0935Ha	Remarkables Park SZ	Lot 3, DP 492600, 960m ²		ROAD	Cherry Blossom Ave	962.7
4541	33	Lot 103, DP 411971, 2.2181Ha	Low Density Res	Lot 501, DP 505699, 7578m ²		ROAD	Middleton Rd	226.6
4542	33	Lot 102, DP 411971, 20.3888Ha	Low Density Res	Lot 501, DP 505699, 7578m ²		ROAD	Florence Close	6871.5
4543	33	Lot 104, DP 411971, 661m ²	Low Density Res	Lot 501, DP 505699, 7578m ²		ROAD	Middleton Rd	485.2
4545	33	Lot 102, DP 411971, 20.3888Ha	Low Density Res	Lot 502, DP 505699, 119m ²		ROAD	Middleton Rd	116.5
4547	33	Lot 102, DP 411971, 20.3888Ha	Low Density Res	Lot 510, DP 505699, 1460m ²		ROAD	Middleton Rd	1454.3
1963	39	Lot 104, DP 454410, 7.4031Ha	Low Density Res	Lot 101, DP 495396, 3170m ²		ROAD	Evening Star Rd	3175.0
131	9	Pt Reserve D Blk X, Glenorchy SD, 63.0931~Ha	Rural			ROAD	Glenorchy- Queenstown Rd	14079.4
165	9	Pt Reserve D Blk X, Glenorchy SD, 63.0931~Ha	Rural	Sec 8, SO 471631, 487m ²		ROAD	Glenorchy- Queenstown Rd	488.7
1	10		ROAD	Pt Sec 16 BLK XVIII, Shotover S	SD, 594m ²	Rural		222.9
2	10		ROAD	Pt Sec 16 BLK XVIII, Shotover S	SD, 594m ²	Rural		867.4
4	10		ROAD	Sec 12, SO 467007, 58m ²		Rural		59.0
53	10		ROAD	Sec 76, SO 357952, 613m ²		Rural		613.6

GISID	MAP NUMBER	OLD LEGAL DESCRIPTION	STAGE 1 PDP	NEW LEGAL DESCRIPTION	Operative DP Zone	STAGE 2 PDP	ROAD NAME	AREA SqM
94	10		ROAD	Sec 83, SO 357952, 968m ²		Rural		1855.6
96	10		ROAD	Sec 4, SO 467007, 23m ²		Rural		23.7
99	10		ROAD	Sec 11, SO 467007, 192m ²		Rural		193.3
102	10		ROAD	Sec 9, SO 467007, 324m ²		Rural		324.8
104	10		ROAD	Sec 59, SO 357952, 6188m ²		Rural		232.5
105	10		ROAD	Sec 59, SO 357952, 6188m ²		Rural		5731.1
109	10		ROAD	Sec 2, SO 467007, 97m ²		Rural		97.3
125	10		ROAD	Sec 65, SO 357952, 22m ²		Rural		159.7
155	10		ROAD	Sec 69, SO 357952, 201m ²		Rural		216.9
192	10		ROAD	Sec 61, SO 357952, 53m ²		Rural		168.8
220	10		ROAD	Sec 82, SO 357952, 211m ²		Rural		231.9
267	10		ROAD	Sec 18, SO 357952, 4129m ²		Rural		4132.5
294	10		ROAD	Sec 10, SO 467007, 195m ²		Rural		195.5
3283	10		ROAD	Lot 3, DP 493411, 91.8608Ha		Rural		3276.1
66	12		ROAD	Sec 9, SO 471631, 350m ²		Rural		351.4
5164	12		ROAD	Sec 5, SO 510753, 6.2793Ha		Rural		871.6
1996	13		ROAD	Sec 1, SO 495820, 1234m ²		Rural		266.8
3114	18		ROAD	Pt Sec 4 Blk XI, Lower Wanaka SD, 25.77~Ha		Rural		1943.7
3117	18		ROAD	Pt Sec 9 Blk VI, Lower Hawea SD, 71.77~Ha		Rural		5506.1
3121	18		ROAD	Pt Sec 11 Blk VI, Lower Hawea SD, 57.85~Ha		Rural		6091.9

GISID	MAP NUMBER	OLD LEGAL DESCRIPTION	STAGE 1 PDP	NEW LEGAL DESCRIPTION	Operative DP Zone	STAGE 2 PDP	ROAD NAME	AREA SqM
184	25		ROAD	Sec 5, SO 460860, 321m ²		Rural		299.1
234	25		ROAD	Sec 7, SO 460860, 6350m ²		Rural		6871.7
3194	30		ROAD	Sec 9, SO 504525, 927m ²		Rural		920.4
5151	9		ROAD	Sec 1, SO 510753, 22.1739Ha		Rural		54.5
5156	9		ROAD	Sec 2, SO 510753, 425.9659Ha		Rural		16900.0
5176	9		ROAD			Rural		13.5
5184	9		ROAD	Sec 3, SO 510753, 1484.2954Ha		Rural		958.6
3189	16		ROAD	Sec 2, SO 502159, 6.3561Ha		Rural Lifestyle		88.3
2869	30	Lot 101, DP 386956, 4980m ²	ROAD	Lot 555, DP 501112, 2044m ²	Shotover Country SZ			101.6
2871	30	Lot 101, DP 386956, 4980m ²	ROAD	Lot 556, DP 501112, 4273m ²	Shotover Country SZ			153.2
2874	30	Lot 101, DP 386956, 4980m ²	ROAD	Lot 557, DP 501112, 813m ²	Shotover Country SZ			152.2
7430989	31	Section 53, SO 459748, 12201m ²	ROAD	Lot 9, DP 491052, 41.9717Ha	Remarkables Park SZ			12219.0
7430990	31	Section 54, SO 459748, 17574m ²	ROAD	Lot 6, DP 475347, 18.8921Ha	Remarkables Park SZ			17623.0

Appendix 2: Recommendations on Submissions and Further Submissions

Appendix 2: Recommendations on Submissions

Part A: Submissions

Submission Number	Submitter	Commissioners' Recommendation	Reference in Report
380.51	Villa del Lago	Accept in Part	18.5
2014.1	Aaron Cowie	Reject	10
2019.1	Jonathan Holmes	Accept in part	3
2019.5	Jonathan Holmes	Reject	3
2020.1	Dan Gerard	Reject	10
2020.2	Dan Gerard	Reject	12
2040.1	Public Health South	Accept	5.1
2040.10	Public Health South	Reject	12
2040.11	Public Health South	Reject	12
2040.12	Public Health South	Reject	12
2040.13	Public Health South	Reject	12
2040.14	Public Health South	Reject	12
2040.15	Public Health South	Reject	12
2040.2	Public Health South	Reject	5.1
2040.3	Public Health South	Accept	5.2
2040.4	Public Health South	Accept	5.3
2040.5	Public Health South	Accept in Part	5.4
2040.6	Public Health South	Reject	15
2040.7	Public Health South	Reject	15
2040.8	Public Health South	Reject	15
2040.9	Public Health South	Reject	15
2076.1	Loris King	Accept in Part	3
2076.2	Loris King	Accept in Part	3
2076.3	Loris King	Out of scope	3
2076.4	Loris King	Accept in Part	3

Submission Number	Submitter	Commissioners' Recommendation	Reference in Report
2078.1	Active Transport Wanaka	Accept in Part	5
2078.13	Active Transport Wanaka	Accept in Part	5
2078.14	Active Transport Wanaka	Reject	14
2078.2	Active Transport Wanaka	Accept	4
2078.3	Active Transport Wanaka	Accept in Part	10
2078.4	Active Transport Wanaka	Accept in Part	12
2078.5	Active Transport Wanaka	Reject	5
2078.6	Active Transport Wanaka	Accept in Part	9
2133.2	Tonnie & Erna Spijkerbosch	Reject	7.3
2133.6	Tonnie & Erna Spijkerbosch	Out of scope	7.3
2136.1	GRB Limited	Accept in Part	5.1
2136.2	GRB Limited	Accept in Part	5.1
2136.3	GRB Limited	Accept in Part	5.2
2136.4	GRB Limited	Accept in Part	5.2
2136.5	GRB Limited	Reject	5.2
2136.6	GRB Limited	Accept in part	5.2
2136.7	GRB Limited	Accept	5.4
2136.8	GRB Limited	Reject	10
2136.9	GRB Limited	Reject	2
2151.10	Ministry of Education	Accept in Part	7.3
2151.11	Ministry of Education	Accept	7.3.13
2151.12	Ministry of Education	Accept	7.3
2151.16	Ministry of Education	Accept	7.3.7
2151.3	Ministry of Education	Accept in Part	5.1
2151.4	Ministry of Education	Accept in Part	5.1
2151.5	Ministry of Education	Accept	5.3
2151.6	Ministry of Education	Accept in Part	5.4
2151.7	Ministry of Education	Accept	5.4

Submission Number	Submitter	Commissioners' Recommendation	Reference in Report
2151.8	Ministry of Education	Accept in Part	5.4
2151.9	Ministry of Education	Accept in Part	7.1.6
2194.14	Chorus	Accept in Part	5.2
2194.15	Chorus	Accept in Part	5.2
2194.16	Chorus	Accept in Part	7.3.10
2194.17	Chorus	Accept	7.3.10
2195.14	Spark New Zealand Trading Ltd	Accept in Part	5.2
2195.15	Spark New Zealand Trading Ltd	Accept in Part	5.2
2195.16	Spark New Zealand Trading Ltd	Accept in Part	10
2195.17	Spark New Zealand Trading Ltd	Accept	7.3.10
2238.10	Nona James	Reject	10
2238.1	Nona James	Reject	10
2238.11	Nona James	Reject	10
2238.3	Nona James	Accept in Part	5.2
2238.32	Nona James	Reject	7.3.2
2238.4	Nona James	Reject	5.2
2238.5	Nona James	Reject	5.2
2238.6	Nona James	Accept in Part	5.2
2238.7	Nona James	Accept in Part	5.2
2238.8	Nona James	Reject	7.1.2
2238.9	Nona James	Reject	10
2239.10	QLDC Chief Executive - submitting on behalf of Queenstown Lakes District Council	Accept	7.1
2239.1	QLDC Chief Executive - submitting on behalf of Queenstown Lakes District Council	Accept	2
2239.11	QLDC Chief Executive - submitting on behalf of Queenstown Lakes District Council	Accept	14

Submission Number	Submitter	Commissioners' Recommendation	Reference in Report
2239.2	QLDC Chief Executive - submitting on behalf of Queenstown Lakes District Council	Accept	3
2239.3	QLDC Chief Executive - submitting on behalf of Queenstown Lakes District Council	Accept	10
2239.4	QLDC Chief Executive - submitting on behalf of Queenstown Lakes District Council	Accept	5.1
2239.5	QLDC Chief Executive - submitting on behalf of Queenstown Lakes District Council	Accept	5.1
2242.5	Department of Conservation	Accept in Part	5.1
2242.6	Department of Conservation	Accept in Part	5.1
2242.7	Department of Conservation	Accept	2
2242.8	Department of Conservation	Reject	2
2262.2	Chris Paul	Out of scope	3
2271.1	Ross Carrick	Out of scope	3
2277.5	Wanaka Golf Club Incorporated	Out of scope	5.4
2297.1	Clark Fortune McDonald & Associates	Accept in Part	5.3
2297.2	Clark Fortune McDonald & Associates	Accept in part	6.1
2297.3	Clark Fortune McDonald & Associates	Accept in Part	7.3.14
2297.4	Clark Fortune McDonald & Associates	Accept in Part	3
2297.6	Clark Fortune McDonald & Associates	Accept in Part	3
2326.5	Gerry Oudhoff and James Hennessy	Accept in Part	10
2329.3	Te Runanga o Moeraki, Kati Huirapa Runaka ki Puketeraki, Te Runanga o Otakou, Hokonui Runanga, Te Runanga o Waihopai, Te Runanga o Awarua and Te Runanga o Oraka-Aparima (Kai Tahu)	Reject	3

Submission Number	Submitter	Commissioners' Recommendation	Reference in Report
2329.8	Te Runanga o Moeraki, Kati Huirapa Runaka ki Puketeraki, Te Runanga o Otakou, Hokonui Runanga, Te Runanga o Waihopai, Te Runanga o Awarua and Te Runanga o Oraka-Aparima (Kai Tahu)	Reject	3
2335.1	Ngai Tahu Property Limited Ngai Tahu Justice Holdings Limited	Accept in Part	3
2335.10	Ngai Tahu Property Limited Ngai Tahu Justice Holdings Limited	Accept in Part	5.4
2335.11	Ngai Tahu Property Limited Ngai Tahu Justice Holdings Limited	Accept in part	7.1.6
2335.12	Ngai Tahu Property Limited Ngai Tahu Justice Holdings Limited	Reject	7.3.10
2335.13	Ngai Tahu Property Limited Ngai Tahu Justice Holdings Limited	Accept in part	15
2335.2	Ngai Tahu Property Limited Ngai Tahu Justice Holdings Limited	Accept in Part	5.1
2335.3	Ngai Tahu Property Limited Ngai Tahu Justice Holdings Limited	Accept in part	5.1
2335.4	Ngai Tahu Property Limited Ngai Tahu Justice Holdings Limited	Accept in Part	5.2
2335.5	Ngai Tahu Property Limited Ngai Tahu Justice Holdings Limited	Accept in Part	5.2
2335.6	Ngai Tahu Property Limited Ngai Tahu Justice Holdings Limited	Accept	5.4
2335.7	Ngai Tahu Property Limited Ngai Tahu Justice Holdings Limited	Accept in Part	5.1
2335.8	Ngai Tahu Property Limited Ngai Tahu Justice Holdings Limited	Reject	5.2
2335.9	Ngai Tahu Property Limited Ngai Tahu Justice Holdings Limited	Accept	5.4
2336.1	Ngai Tahu Property Limited	Accept in Part	5.1
2336.10	Ngai Tahu Property Limited	Accept	10
2336.11	Ngai Tahu Property Limited	Accept	10

Submission Number	Submitter	Commissioners' Recommendation	Reference in Report
2336.12	Ngai Tahu Property Limited	Accept	10
2336.13	Ngai Tahu Property Limited	Accept (re- numbered as S42A 29.4.40(1)(c)	10
2336.14	Ngai Tahu Property Limited	Accept in Part	5.1
2336.15	Ngai Tahu Property Limited	Accept in part	5.2
2336.16	Ngai Tahu Property Limited	Accept	5.4
2336.17	Ngai Tahu Property Limited	Accept in part	5.4
2336.18	Ngai Tahu Property Limited	Accept	7.1.6
2336.19	Ngai Tahu Property Limited	Reject	10
2336.2	Ngai Tahu Property Limited	Accept in part	5.1
2336.20	Ngai Tahu Property Limited	Accept in part	7.3.1
2336.21	Ngai Tahu Property Limited	Accept in Part	7.3.2
2336.22	Ngai Tahu Property Limited	Reject	7.3.10
2336.23	Ngai Tahu Property Limited	Accept	7.3.14
2336.24	Ngai Tahu Property Limited	Reject	7.3.20
2336.25	Ngai Tahu Property Limited	Accept in Part	12
2336.26	Ngai Tahu Property Limited	Accept	13
2336.27	Ngai Tahu Property Limited	Accept in Part	13
2336.28	Ngai Tahu Property Limited	Accept in part	10
2336.29	Ngai Tahu Property Limited	Reject	11
2336.3	Ngai Tahu Property Limited	Accept in Part	5.2
2336.30	Ngai Tahu Property Limited	Accept	14
2336.31	Ngai Tahu Property Limited	Accept in part	15
2336.4	Ngai Tahu Property Limited	Accept	5.2
2336.5	Ngai Tahu Property Limited	Accept in Part	5.2
2336.6	Ngai Tahu Property Limited	Accept	5.2
2336.7	Ngai Tahu Property Limited	Accept	5.4
2336.8	Ngai Tahu Property Limited	Accept in Part	7.1.3

Submission Number	Submitter	Commissioners' Recommendation	Reference in Report
2336.9	Ngai Tahu Property Limited	Accept	10
2339.10	Safari Group of Companies Limited	Reject	7.1.6
2339.11	Safari Group of Companies Limited	Accept in Part	10
2339.12	Safari Group of Companies Limited	Reject	10
2339.13	Safari Group of Companies Limited	Accept in part	7.3.1
2339.14	Safari Group of Companies Limited	Accept	7
2339.15	Safari Group of Companies Limited	Reject	7.3
2339.16	Safari Group of Companies Limited	Reject	7.3.2
2339.17	Safari Group of Companies Limited	Reject	7.3
2339.18	Safari Group of Companies Limited	Accept in Part	10
2339.19	Safari Group of Companies Limited	Reject	10
2339.4	Safari Group of Companies Limited	Accept in part	3
2339.5	Safari Group of Companies Limited	Accept in Part	10
2339.6	Safari Group of Companies Limited	Accept in part	5
2339.7	Safari Group of Companies Limited	Accept in Part	5
2339.8	Safari Group of Companies Limited	Accept in Part	7
2339.9	Safari Group of Companies Limited	Accept in Part	7.3
2341.1	St Peter's Church Parish	Reject	5
2341.2	St Peter's Church Parish	Out of scope	3
2341.3	St Peter's Church Parish	Reject	3
2341.4	St Peter's Church Parish	Reject	3
2349.13	Sean McLeod	Accept	14
2349.19	Sean McLeod	Reject	7.3.17
2349.20	Sean McLeod	Reject	10
2349.21	Sean McLeod	Reject	10
2349.3	Sean McLeod	Reject	7.3.14
2349.4	Sean McLeod	Reject	10
2369.1	Frankton Community Association	Reject	8

Submission Number	Submitter	Commissioners' Recommendation	Reference in Report
2369.2	Frankton Community Association	Accept in Part - or in full if MRC come back with actual numbers	12
2369.4	Frankton Community Association	Accept	14
2376.47	Darby Planning LP	Accept in part	5.1
2376.48	Darby Planning LP	Reject	5.2
2376.49	Darby Planning LP	Accept in Part	5.2
2376.50	Darby Planning LP	Accept in part	5.3
2376.51	Darby Planning LP	Accept in part	5.4
2376.52	Darby Planning LP	Reject	6.2
2376.53	Darby Planning LP	Reject	6.2
2376.54	Darby Planning LP	Reject	7.1.6
2381.22	Henley Downs Farm Holdings Ltd and Henley Downs Land Holdings Ltd	Accept in part	5.1
2381.23	Henley Downs Farm Holdings Ltd and Henley Downs Land Holdings Ltd	Accept	5.2
2381.24	Henley Downs Farm Holdings Ltd and Henley Downs Land Holdings Ltd	Accept in Part	5.2
2381.25	Henley Downs Farm Holdings Ltd and Henley Downs Land Holdings Ltd	Accept in Part	5.3
2381.26	Henley Downs Farm Holdings Ltd and Henley Downs Land Holdings Ltd	Reject	6.2
2381.27	Henley Downs Farm Holdings Ltd and Henley Downs Land Holdings Ltd	Reject	7.1.6
2381.29	Henley Downs Farm Holdings Ltd and Henley Downs Land Holdings Ltd	Reject	6
2381.36	Henley Downs Farm Holdings Ltd and Henley Downs Land Holdings Ltd	Accept in Part	5.4
2408.1	Willowridge Developments Limited	Accept in part	7.1.6
2408.2	Willowridge Developments Limited	Reject	11
2408.3	Willowridge Developments Limited	Reject	3

Submission Number	Submitter	Commissioners' Recommendation	Reference in Report
2408.4	Willowridge Developments Limited	Accept	3
2421.4	Paul Parker	Out of scope	3
2442.14	Transpower New Zealand Limited	Accept in part	6.2
2446.2	Heritage New Zealand	Accept	3
2448.10	Millennium & Copthorne Hotels NZ Ltd	Accept in part	5.1
2448.11	Millennium & Copthorne Hotels NZ Ltd	Accept in Part	5.2
2448.12	Millennium & Copthorne Hotels NZ Ltd	Reject	5.2
2448.13	Millennium & Copthorne Hotels NZ Ltd	Accept in part	5.2
2448.14	Millennium & Copthorne Hotels NZ Ltd	Reject	5.2
2448.15	Millennium & Copthorne Hotels NZ Ltd	Accept in Part	5.3
2448.16	Millennium & Copthorne Hotels NZ Ltd	Accept in part	5.3
2448.17	Millennium & Copthorne Hotels NZ Ltd	Accept in Part	5.4
2448.18	Millennium & Copthorne Hotels NZ Ltd	Reject	5.4
2448.19	Millennium & Copthorne Hotels NZ Ltd	Accept in Part	5.4
2448.20	Millennium & Copthorne Hotels NZ Ltd	Accept	6.2
2448.21	Millennium & Copthorne Hotels NZ Ltd	Accept in Part	7.1.6
2448.22	Millennium & Copthorne Hotels NZ Ltd	Reject	7.1.6
2448.23	Millennium & Copthorne Hotels NZ Ltd	Accept in part	7.2.5
2448.24	Millennium & Copthorne Hotels NZ Ltd	Reject	7.2.5
2448.25	Millennium & Copthorne Hotels NZ Ltd	Reject	7.2.5
2448.26	Millennium & Copthorne Hotels NZ Ltd	Reject	3
2448.27	Millennium & Copthorne Hotels NZ Ltd	Accept in part	7.3.2
2448.28	Millennium & Copthorne Hotels NZ Ltd	Reject	7.3.5
2448.29	Millennium & Copthorne Hotels NZ Ltd	Reject	7.3.8
2448.3	Millennium & Copthorne Hotels NZ Ltd	Accept in part	2.2
2448.30	Millennium & Copthorne Hotels NZ Ltd	Accept	7.3.12
2448.31	Millennium & Copthorne Hotels NZ Ltd	Accept	7.3.13
2448.32	Millennium & Copthorne Hotels NZ Ltd	Accept in Part	7.3.14

Submission Number	Submitter	Commissioners' Recommendation	Reference in Report
2448.33	Millennium & Copthorne Hotels NZ Ltd	Accept in part	7.3.20
2448.34	Millennium & Copthorne Hotels NZ Ltd	Accept	7.4
2448.35	Millennium & Copthorne Hotels NZ Ltd	Accept	7.4
2448.36	Millennium & Copthorne Hotels NZ Ltd	Reject	9
2448.37	Millennium & Copthorne Hotels NZ Ltd	Reject	10
2448.38	Millennium & Copthorne Hotels NZ Ltd	Accept in Part	10
2448.39	Millennium & Copthorne Hotels NZ Ltd	Reject	10
2448.4	Millennium & Copthorne Hotels NZ Ltd	Accept in Part	5
2448.40	Millennium & Copthorne Hotels NZ Ltd	Accept	10
2448.41	Millennium & Copthorne Hotels NZ Ltd	Reject	10
2448.42	Millennium & Copthorne Hotels NZ Ltd	Accept	7.3.6
2448.5	Millennium & Copthorne Hotels NZ Ltd	Reject	2.5
2448.6	Millennium & Copthorne Hotels NZ Ltd	Reject	3
2448.7	Millennium & Copthorne Hotels NZ Ltd	Accept in Part	5.1
2448.8	Millennium & Copthorne Hotels NZ Ltd	Reject	5.1
2448.9	Millennium & Copthorne Hotels NZ Ltd	Accept	5.1
2453.10	N W Cashmore	Accept in Part	5.2
2453.11	N W Cashmore	Reject	5.2
2453.12	N W Cashmore	Reject	5.3
2453.13	N W Cashmore	Accept in part	5.3
2453.14	N W Cashmore	Accept in Part	5.4
2453.15	N W Cashmore	Reject	5.4
2453.16	N W Cashmore	Accept in Part	5.4
2453.17	N W Cashmore	Accept	6.2
2453.18	N W Cashmore	Accept in Part	7.1.5
2453.19	N W Cashmore	Reject	7.1.6
2453.2	N W Cashmore	Accept in part	2.2
2453.20	N W Cashmore	Accept in part	7.2.4

Submission Number	Submitter	Commissioners' Recommendation	Reference in Report
2453.21	N W Cashmore	Reject	7.2.5
2453.22	N W Cashmore	Accept in part	7.3.1
2453.23	N W Cashmore	Accept in part	7.3.2
2453.24	N W Cashmore	Reject	7.3.5
2453.25	N W Cashmore	Accept	7.3.6
2453.26	N W Cashmore	Reject	7.3.8
2453.27	N W Cashmore	Accept	7.3.12
2453.28	N W Cashmore	Accept	7.3.13
2453.29	N W Cashmore	Accept in Part	7.3.14
2453.3	N W Cashmore	Reject	2.5
2453.30	N W Cashmore	Accept in part	7.3.20
2453.31	N W Cashmore	Accept	7.4
2453.32	N W Cashmore	Accept	7.4
2453.33	N W Cashmore	Reject	9
2453.34	N W Cashmore	Reject	10
2453.35	N W Cashmore	Accept in Part	5
2453.4	N W Cashmore	Accept	5.1
2453.5	N W Cashmore	Reject	5.1
2453.6	N W Cashmore	Reject	5.1
2453.7	N W Cashmore	Accept in part	5.1
2453.8	N W Cashmore	Accept in Part	5.2
2453.9	N W Cashmore	Accept in Part	5.2
2457.18	Paterson Pitts (Wanaka)	Accept in Part	2
2457.19	Paterson Pitts (Wanaka)	Reject	5.4
2457.20	Paterson Pitts (Wanaka)	Accept in part	14
2457.21	Paterson Pitts (Wanaka)	Reject	5
2457.22	Paterson Pitts (Wanaka)	Reject	5.2
2457.23	Paterson Pitts (Wanaka)	Accept in Part	5.3

Submission Number	Submitter	Commissioners' Recommendation	Reference in Report
2457.24	Paterson Pitts (Wanaka)	Reject	5.3
2457.25	Paterson Pitts (Wanaka)	Accept	7.3.6
2457.26	Paterson Pitts (Wanaka)	Accept in Part	7.3.14
2460.3	Queenstown Central Limited	Accept in part	7.1.6
2460.4	Queenstown Central Limited	Accept in Part	7.2.5
2460.5	Queenstown Central Limited	Out of scope	10
2460.6	Queenstown Central Limited	Reject	10
2460.7	Queenstown Central Limited	Accept in Part	12
2460.8	Queenstown Central Limited	Reject	14
2462.10	Queenstown Park Limited	Reject	9
2462.11	Queenstown Park Limited	Accept in part	2
2462.8	Queenstown Park Limited	Accept in Part	5.1
2462.9	Queenstown Park Limited	Reject	7.1.4
2465.10	RCL Henley Downs Ltd	Accept in part	5.2
2465.11	RCL Henley Downs Ltd	Reject	5.2
2465.12	RCL Henley Downs Ltd	Reject	5.3
2465.13	RCL Henley Downs Ltd	Accept in part	5.3
2465.14	RCL Henley Downs Ltd	Accept in Part	5.4
2465.15	RCL Henley Downs Ltd	Reject	5.4
2465.16	RCL Henley Downs Ltd	Accept in Part	5.4
2465.17	RCL Henley Downs Ltd	Accept	6.2
2465.18	RCL Henley Downs Ltd	Accept in Part	7.1.5
2465.19	RCL Henley Downs Ltd	Reject	7.1.6
2465.20	RCL Henley Downs Ltd	Accept in part	7.2.4
2465.21	RCL Henley Downs Ltd	Reject	7.2.5
2465.22	RCL Henley Downs Ltd	Reject	7.2.5
2465.23	RCL Henley Downs Ltd	Reject	7.3.1
2465.24	RCL Henley Downs Ltd	Accept	7.3.2

Submission Number	Submitter	Commissioners' Recommendation	Reference in Report
2465.25	RCL Henley Downs Ltd	Reject	7.3.5
2465.26	RCL Henley Downs Ltd	Accept	7.3.6
2465.27	RCL Henley Downs Ltd	Reject	7.3.8
2465.28	RCL Henley Downs Ltd	Accept	7.3.12
2465.29	RCL Henley Downs Ltd	Accept	7.3.13
2465.3	RCL Henley Downs Ltd	Accept in part	2.2
2465.30	RCL Henley Downs Ltd	Accept	12
2465.31	RCL Henley Downs Ltd	Accept in Part	7.3.14
2465.32	RCL Henley Downs Ltd	Accept in part	7.3.20
2465.33	RCL Henley Downs Ltd	Accept	7.4
2465.34	RCL Henley Downs Ltd	Accept	7.4
2465.35	RCL Henley Downs Ltd	Reject	9
2465.36	RCL Henley Downs Ltd	Accept in Part	10
2465.37	RCL Henley Downs Ltd	Reject	10
2465.38	RCL Henley Downs Ltd	Accept	5
2465.39	RCL Henley Downs Ltd	Reject	5.1
2465.4	RCL Henley Downs Ltd	Accept in Part	10
2465.40	RCL Henley Downs Ltd	Reject	5
2465.5	RCL Henley Downs Ltd	Reject	2
2465.6	RCL Henley Downs Ltd	Reject	3
2465.7	RCL Henley Downs Ltd	Accept	5.1
2465.8	RCL Henley Downs Ltd	Accept in part	5.1
2465.9	RCL Henley Downs Ltd	Reject	5.2
2466.1	Real Journeys Ltd	Accept in Part	3
2466.155	Real Journeys Ltd	Accept in part	5
2466.2	Real Journeys Ltd	Accept in Part	3
2466.3	Real Journeys Ltd	Accept	3
2466.31	Real Journeys Ltd	Accept in part	2.2

Submission	Submitter	Commissioners'	Reference in
Number		Recommendation	Report
2466.32	Real Journeys Ltd	Accept in part	2.2
2466.33	Real Journeys Ltd	Reject	3
2466.34	Real Journeys Ltd	Reject	5
2466.35	Real Journeys Ltd	Reject	2
2466.36	Real Journeys Ltd	Accept in Part	2
2466.37	Real Journeys Ltd	Reject	3
2466.38	Real Journeys Ltd	Accept in Part	5.1
2466.39	Real Journeys Ltd	Reject	5.2
2466.4	Real Journeys Ltd	Reject	3
2466.40	Real Journeys Ltd	Accept	5.1
2466.41	Real Journeys Ltd	Accept in part	5.2
2466.42	Real Journeys Ltd	Accept in Part	5.2
2466.43	Real Journeys Ltd	Reject	5.2
2466.44	Real Journeys Ltd	Accept in Part	5.2
2466.45	Real Journeys Ltd	Accept	5.2
2466.46	Real Journeys Ltd	Reject	5.2
2466.47	Real Journeys Ltd	Reject	5.3
2466.48	Real Journeys Ltd	Accept in Part	5.4
2466.49	Real Journeys Ltd	Accept in part	5.3
2466.50	Real Journeys Ltd	Accept in part. NB: incorrectly summarised against 29.2.4.3 (should be 29.2.4.2)	5.4
2466.51	Real Journeys Ltd	Reject	5.4
2466.52	Real Journeys Ltd	Accept in Part	5.4
2466.53	Real Journeys Ltd	Accept	6.2
2466.57	Real Journeys Ltd	Accept in Part	7.1.5
2466.58	Real Journeys Ltd	Reject	7.1.6
2466.59	Real Journeys Ltd	Accept in part	7.2.4

Submission Number	Submitter	Commissioners' Recommendation	Reference in Report
2466.60	Real Journeys Ltd	Reject	7.2.5
2466.61	Real Journeys Ltd	Accept	7
2466.62	Real Journeys Ltd	Accept in part	7.3.1
2466.63	Real Journeys Ltd	Accept in part	7.3.2
2466.64	Real Journeys Ltd	Reject	7.3.5
2466.65	Real Journeys Ltd	Accept	7.3.6
2466.66	Real Journeys Ltd	Reject	7.3.8
2466.67	Real Journeys Ltd	Accept	7.3.12
2466.68	Real Journeys Ltd	Accept	7.3.13
2466.69	Real Journeys Ltd	Accept in part	7.3.20
2466.70	Real Journeys Ltd	Accept	7.4
2466.71	Real Journeys Ltd	Accept	7.4
2466.72	Real Journeys Ltd	Reject	9
2466.73	Real Journeys Ltd	Accept	10
2466.74	Real Journeys Ltd	Reject	10
2466.75	Real Journeys Ltd	Accept	10
2466.76	Real Journeys Ltd	Reject	10
2466.77	Real Journeys Ltd	Reject	10
2466.78	Real Journeys Ltd	Reject	10
2466.79	Real Journeys Ltd	Accept in Part	10
2467.1	Reavers NZ Limited	Accept	3
2467.2	Reavers NZ Limited	Accept in Part	5.1
2467.3	Reavers NZ Limited	Accept	5.2
2467.4	Reavers NZ Limited	Accept in Part	5.2
2467.5	Reavers NZ Limited	Accept in part	5.2
2467.6	Reavers NZ Limited	Accept in Part	5.4
2467.7	Reavers NZ Limited	Accept in Part	5
2468.10	Remarkables Park Ltd	Accept in Part	10

Submission Number	Submitter	Commissioners' Recommendation	Reference in Report
2468.11	Remarkables Park Ltd	Reject	10
2468.12	Remarkables Park Ltd	Accept in Part	5.1
2468.13	Remarkables Park Ltd	Reject	7.1.4
2468.14	Remarkables Park Ltd	Reject	9
2468.15	Remarkables Park Ltd	Accept in part	2
2468.27	Remarkables Park Ltd	Reject	10
2474.10	Shundi Customs Limited	Reject	5.2
2474.11	Shundi Customs Limited	Reject	5.2
2474.12	Shundi Customs Limited	Reject	5.3
2474.13	Shundi Customs Limited	Accept in part	5.3
2474.14	Shundi Customs Limited	Accept in Part	5.4
2474.15	Shundi Customs Limited	Reject	5.4
2474.16	Shundi Customs Limited	Accept in Part	5.4
2474.17	Shundi Customs Limited	Accept	6.2
2474.18	Shundi Customs Limited	Accept in Part	7.1.5
2474.19	Shundi Customs Limited	Reject	7.1.6
2474.2	Shundi Customs Limited	Reject	2.2
2474.20	Shundi Customs Limited	Accept in part	7.2.4
2474.21	Shundi Customs Limited	Reject	7.2.5
2474.22	Shundi Customs Limited	Reject	7.2.5
2474.23	Shundi Customs Limited	Accept in part	7.3.1
2474.24	Shundi Customs Limited	Accept in part	7.3.2
2474.25	Shundi Customs Limited	Reject	7.3.5
2474.26	Shundi Customs Limited	Accept	7.3.6
2474.27	Shundi Customs Limited	Reject	7.3.5
2474.28	Shundi Customs Limited	Accept in part	7.3.12
2474.29	Shundi Customs Limited	Accept	7.3.13
2474.3	Shundi Customs Limited	Accept in Part	5

Submission Number	Submitter	Commissioners' Recommendation	Reference in Report
2474.30	Shundi Customs Limited	Accept	12
2474.31	Shundi Customs Limited	Accept in Part	7.3.14
2474.32	Shundi Customs Limited	Accept in part	7.3.20
2474.33	Shundi Customs Limited	Accept	7.4
2474.34	Shundi Customs Limited	Accept	7.4
2474.35	Shundi Customs Limited	Reject	9
2474.36	Shundi Customs Limited	Accept in Part	10
2474.37	Shundi Customs Limited	Reject	10
2474.4	Shundi Customs Limited	Reject	2.5
2474.5	Shundi Customs Limited	Reject - The matters consider effects of the proposal which includes positive effects so amendment not necessary	3
2474.6	Shundi Customs Limited	Accept	5.1
2474.7	Shundi Customs Limited	Accept in part	5.1
2474.8	Shundi Customs Limited	Accept in Part	5.2
2474.9	Shundi Customs Limited	Accept in Part	5.2
2478.14	Vodafone New Zealand Limited	Reject	5.2
2478.15	Vodafone New Zealand Limited	Reject	5.2
2478.16	Vodafone New Zealand Limited	Accept in Part	10
2478.17	Vodafone New Zealand Limited	Accept	7.3.10
2484.11	Z Energy Ltd, BP Oil NZ Ltd, Mobil Oil NZ Ltd (the Oil Companies)	Reject	5.4
2484.12	Z Energy Ltd, BP Oil NZ Ltd, Mobil Oil NZ Ltd (the Oil Companies)	Accept	7.3.7
2484.13	Z Energy Ltd, BP Oil NZ Ltd, Mobil Oil NZ Ltd (the Oil Companies)	Accept in Part	7.3.9
2484.14	Z Energy Ltd, BP Oil NZ Ltd, Mobil Oil NZ Ltd (the Oil Companies)	Accept in Part	2

Submission Number	Submitter	Commissioners' Recommendation	Reference in Report
2484.15	Z Energy Ltd, BP Oil NZ Ltd, Mobil Oil NZ Ltd (the Oil Companies)	Accept	7.3.11
2484.16	Z Energy Ltd, BP Oil NZ Ltd, Mobil Oil NZ Ltd (the Oil Companies)	Accept in Part	7.3.22
2484.17	Z Energy Ltd, BP Oil NZ Ltd, Mobil Oil NZ Ltd (the Oil Companies)	Accept in Part	10
2484.18	Z Energy Ltd, BP Oil NZ Ltd, Mobil Oil NZ Ltd (the Oil Companies)	Accept	12
2484.9	Z Energy Ltd, BP Oil NZ Ltd, Mobil Oil NZ Ltd (the Oil Companies)	Accept	5.2
2492.113	Cardrona Alpine Resort Limited	Accept in part	5
2492.25	Cardrona Alpine Resort Limited	Accept in part	2.2
2492.26	Cardrona Alpine Resort Limited	Accept in part	2.2
2492.27	Cardrona Alpine Resort Limited	Reject	5
2492.28	Cardrona Alpine Resort Limited	Reject	3
2492.29	Cardrona Alpine Resort Limited	Reject	2
2492.3	Cardrona Alpine Resort Limited	Accept in part	3
2492.30	Cardrona Alpine Resort Limited	Accept in Part	2
2492.31	Cardrona Alpine Resort Limited	Reject	2.2
2492.32	Cardrona Alpine Resort Limited	Accept in Part	5.1
2492.33	Cardrona Alpine Resort Limited	Reject	5.2
2492.34	Cardrona Alpine Resort Limited	Accept	5.1
2492.35	Cardrona Alpine Resort Limited	Accept in part	5.2
2492.36	Cardrona Alpine Resort Limited	Accept in Part	5.2
2492.37	Cardrona Alpine Resort Limited	Reject	5.2
2492.38	Cardrona Alpine Resort Limited	Accept in Part	5.2
2492.39	Cardrona Alpine Resort Limited	Accept	5.2
2492.4	Cardrona Alpine Resort Limited	Reject	3
2492.40	Cardrona Alpine Resort Limited	Reject	5.2
2492.41	Cardrona Alpine Resort Limited	Reject	5.3

Submission Number	Submitter	Commissioners' Recommendation	Reference in Report
2492.42	Cardrona Alpine Resort Limited	Accept in Part	5.4
2492.43	Cardrona Alpine Resort Limited	Accept in part	5.3
2492.44	Cardrona Alpine Resort Limited	Accept in part. Relates to 29.2.4.2; not 29.4.3.	5.4
2492.45	Cardrona Alpine Resort Limited	Reject	5.4
2492.46	Cardrona Alpine Resort Limited	Accept in Part	5.4
2492.47	Cardrona Alpine Resort Limited	Accept	6.2
2492.51	Cardrona Alpine Resort Limited	Accept in Part	7.1.5
2492.52	Cardrona Alpine Resort Limited	Reject	7.1.6
2492.53	Cardrona Alpine Resort Limited	Accept in part	7.2.4
2492.54	Cardrona Alpine Resort Limited	Reject	7.2.5
2492.55	Cardrona Alpine Resort Limited	Accept	7
2492.56	Cardrona Alpine Resort Limited	Accept in part	7.3.1
2492.57	Cardrona Alpine Resort Limited	Accept in part	7.3.2
2492.58	Cardrona Alpine Resort Limited	Reject	7.3.5
2492.59	Cardrona Alpine Resort Limited	Accept	7.3.6
2492.60	Cardrona Alpine Resort Limited	Reject	7.3.8
2492.61	Cardrona Alpine Resort Limited	Accept	7.3.12
2492.62	Cardrona Alpine Resort Limited	Accept	7.3.13
2492.63	Cardrona Alpine Resort Limited	Accept in part	7.3.20
2492.64	Cardrona Alpine Resort Limited	Accept	7.4
2492.65	Cardrona Alpine Resort Limited	Accept	7.4
2492.66	Cardrona Alpine Resort Limited	reject (2492.66)	9
2492.67	Cardrona Alpine Resort Limited	Accept	10
2492.68	Cardrona Alpine Resort Limited	Reject	10
2492.69	Cardrona Alpine Resort Limited	Accept	10
2492.70	Cardrona Alpine Resort Limited	Reject	10
2492.71	Cardrona Alpine Resort Limited	Reject	10

Submission Number	Submitter	Commissioners' Recommendation	Reference in Report
2492.72	Cardrona Alpine Resort Limited	Reject	10
2492.73	Cardrona Alpine Resort Limited	Accept in Part	10
2493.22	Skyline Enterprises Limited	Accept in Part	5.1
2493.23	Skyline Enterprises Limited	Accept in part	5.1
2493.24	Skyline Enterprises Limited	Accept in Part	5.2
2493.25	Skyline Enterprises Limited	Accept in Part	5.2
2493.26	Skyline Enterprises Limited	Accept in part	5.2
2493.27	Skyline Enterprises Limited	Accept	5.4
2493.28	Skyline Enterprises Limited	Accept	10
2494.1	Te Anau Developments Limited	Accept in Part	2.2
2494.152	Te Anau Developments Limited	Accept in part	5
2494.2	Te Anau Developments Limited	Accept in Part	2.2
2494.29	Te Anau Developments Limited	Reject	2.2
2494.30	Te Anau Developments Limited	Accept in part	2.2
2494.31	Te Anau Developments Limited	Reject	3
2494.32	Te Anau Developments Limited	Reject	3
2494.33	Te Anau Developments Limited	Accept in part	2
2494.34	Te Anau Developments Limited	Accept in Part	2
2494.35	Te Anau Developments Limited	Reject	3
2494.36	Te Anau Developments Limited	Accept in Part	5.1
2494.37	Te Anau Developments Limited	Reject	5.2
2494.38	Te Anau Developments Limited	Accept	5.1
2494.39	Te Anau Developments Limited	Accept in part	5.2
2494.40	Te Anau Developments Limited	Accept in Part	5.2
2494.41	Te Anau Developments Limited	Reject	5.2
2494.42	Te Anau Developments Limited	Accept in Part	5.2
2494.43	Te Anau Developments Limited	Accept	5.2
2494.44	Te Anau Developments Limited	Reject	5.2

Submission Number	Submitter	Commissioners' Recommendation	Reference in Report
2494.45	Te Anau Developments Limited	Reject	5.3
2494.46	Te Anau Developments Limited	Accept in Part	5.4
2494.47	Te Anau Developments Limited	Accept in part	5.3
2494.48	Te Anau Developments Limited	Accept in part. Relates to 29.2.4.2; not 29.4.3.	5.4
2494.49	Te Anau Developments Limited	Reject	5.4
2494.50	Te Anau Developments Limited	Accept in Part	5.4
2494.51	Te Anau Developments Limited	Accept	6.2
2494.55	Te Anau Developments Limited	Accept in Part	7.1.5
2494.56	Te Anau Developments Limited	Accept	7.1.6
2494.57	Te Anau Developments Limited	Accept in part	7.2.4
2494.58	Te Anau Developments Limited	Reject	7.2.5
2494.59	Te Anau Developments Limited	Accept	7
2494.60	Te Anau Developments Limited	Accept in part	7.3.1
2494.61	Te Anau Developments Limited	Accept in part	7.3.2
2494.62	Te Anau Developments Limited	Reject	7.3.5
2494.63	Te Anau Developments Limited	Accept	7.3.6
2494.64	Te Anau Developments Limited	Reject	7.3.8
2494.65	Te Anau Developments Limited	Accept	7.3.12
2494.66	Te Anau Developments Limited	Accept	7.3.13
2494.67	Te Anau Developments Limited	Accept in part	7.3.20
2494.68	Te Anau Developments Limited	Accept	7.4
2494.69	Te Anau Developments Limited	Accept	7.4
2494.70	Te Anau Developments Limited	Reject	9
2494.71	Te Anau Developments Limited	Accept	10
2494.72	Te Anau Developments Limited	Reject	10
2494.73	Te Anau Developments Limited	Accept	10
2494.74	Te Anau Developments Limited	Reject	10

Submission Number	Submitter	Commissioners' Recommendation	Reference in Report
2494.75	Te Anau Developments Limited	Reject	10
2494.76	Te Anau Developments Limited	Reject	10
2494.77	Te Anau Developments Limited	Accept in Part	10
2495.1	Young Changemakers - Wakatipu Youth Trust Advisory Group	Out of scope	3
2495.8	Young Changemakers - Wakatipu Youth Trust Advisory Group	Out of scope	3
2495.9	Young Changemakers - Wakatipu Youth Trust Advisory Group	Out of scope	3
2497.4	Otago Regional Council	Accept in part	3
2508.5	Aurora Energy Limited	Reject	5.3
2508.6	Aurora Energy Limited	Accept in Part	5.3
2508.7	Aurora Energy Limited	Reject	5.4
2508.8	Aurora Energy Limited	Accept in Part	6.2
2511.3	Shaping our Future	Accept in Part	3
2511.4	Shaping our Future	Accept in part	5
2518.1	C & J Properties Ltd	Accept in Part	5.1
2518.2	C & J Properties Ltd	Accept	5.2
2518.3	C & J Properties Ltd	Accept in Part	5.2
2518.4	C & J Properties Ltd	Accept in part	5.2
2518.5	C & J Properties Ltd	Accept	5
2518.6	C & J Properties Ltd	Accept in Part	3
2520.1	Camp Street Properties Limited	Accept in Part	5.1
2520.2	Camp Street Properties Limited	Accept	5.2
2520.3	Camp Street Properties Limited	Accept	5.2
2520.4	Camp Street Properties Limited	Accept in Part	5.2
2520.5	Camp Street Properties Limited	Accept	5.4
2538.32	NZ Transport Agency	Accept	5.1
2538.33	NZ Transport Agency	Reject	5.1

Submission Number	Submitter	Commissioners' Recommendation	Reference in Report
2538.34	NZ Transport Agency	Accept	5.1
2538.35	NZ Transport Agency	Reject	5.1
2538.36	NZ Transport Agency	Accept in part	5.1
2538.37	NZ Transport Agency	Accept in Part	5.1
2538.38	NZ Transport Agency	Accept in Part	5.2
2538.39	NZ Transport Agency	Accept	5.2
2538.40	NZ Transport Agency	Accept	5.2
2538.41	NZ Transport Agency	Accept in Part	5.2
2538.42	NZ Transport Agency	Accept in Part	5.2
2538.43	NZ Transport Agency	Accept	5.2
2538.44	NZ Transport Agency	Accept in Part	5.2
2538.45	NZ Transport Agency	Accept	5.2
2538.46	NZ Transport Agency	Accept	5.2
2538.47	NZ Transport Agency	Accept in Part	5.2
2538.48	NZ Transport Agency	Accept	5.2
2538.49	NZ Transport Agency	Reject	5.2
2538.50	NZ Transport Agency	Accept	5.3
2538.51	NZ Transport Agency	Accept	5.3
2538.52	NZ Transport Agency	Accept	5.3
2538.53	NZ Transport Agency	Accept	5.4
2538.54	NZ Transport Agency	Accept in Part	5.4
2538.55	NZ Transport Agency	Accept	5.4
2538.56	NZ Transport Agency	Reject	5.4
2538.57	NZ Transport Agency	Accept	5.4
2538.58	NZ Transport Agency	Accept	5.4
2538.59	NZ Transport Agency	Accept	5.4
2538.60	NZ Transport Agency	Accept	7.1.1
2538.61	NZ Transport Agency	Accept in Part	7.1.3

Submission Number	Submitter	Commissioners' Recommendation	Reference in Report
2538.62	NZ Transport Agency	Accept in Part	7.1.4
2538.63	NZ Transport Agency	Accept in Part	7.1.5
2538.64	NZ Transport Agency	Accept	7.1.6
2538.65	NZ Transport Agency	Accept in part	7.1.7
2538.66	NZ Transport Agency	Accept	7.2.2
2538.67	NZ Transport Agency	Accept in Part	7.2.4
2538.68	NZ Transport Agency	Accept in Part	7.2.5
2538.69	NZ Transport Agency	Accept in Part	7.2.5
2538.70	NZ Transport Agency	Accept in part	7.3.14
2538.71	NZ Transport Agency	Accept	7.3.15
2538.72	NZ Transport Agency	Accept in part	7.3.16
2538.73	NZ Transport Agency	Accept	7.3.19
2538.74	NZ Transport Agency	Accept	7.3.19
2538.75	NZ Transport Agency	Accept	7.3.21
2538.76	NZ Transport Agency	Accept	8
2538.77	NZ Transport Agency	Accept	9
2538.78	NZ Transport Agency	Accept	9
2538.79	NZ Transport Agency	Accept in Part	9
2538.80	NZ Transport Agency	Accept	14
2538.81	NZ Transport Agency	Accept	14
2538.82	NZ Transport Agency	Reject	15
2538.83	NZ Transport Agency	Accept in Part	2.4
2538.84	NZ Transport Agency	Accept	18.3
2538.85	NZ Transport Agency	Accept	18.4
2540.57	Federated Farmers of New Zealand	Accept in Part	5.1
2540.58	Federated Farmers of New Zealand	Accept in Part	5.3
2547.3	Gibbston Valley Station	Accept in Part	3
2552.10	Greenwood Group Ltd	Reject	5.2

Submission Number	Submitter	Commissioners' Recommendation	Reference in Report
2552.11	Greenwood Group Ltd	Reject	5.2
2552.12	Greenwood Group Ltd	Reject	5.3
2552.13	Greenwood Group Ltd	Accept in part	5.3
2552.14	Greenwood Group Ltd	Accept in Part	5.4
2552.15	Greenwood Group Ltd	Accept in Part	5.4
2552.16	Greenwood Group Ltd	Accept	6.2
2552.17	Greenwood Group Ltd	Accept in Part	7.1.5
2552.18	Greenwood Group Ltd	Reject	7.1.6
2552.19	Greenwood Group Ltd	Accept in part	7.1.6
2552.20	Greenwood Group Ltd	Reject	7.2.5
2552.21	Greenwood Group Ltd	Accept in part	3
2552.22	Greenwood Group Ltd	Accept in part	7.3.2
2552.23	Greenwood Group Ltd	Reject	7.3.5
2552.24	Greenwood Group Ltd	Accept	7.3.6
2552.25	Greenwood Group Ltd	Reject	7.3.8
2552.26	Greenwood Group Ltd	Accept	7.3.12
2552.27	Greenwood Group Ltd	Accept	7.3.13
2552.28	Greenwood Group Ltd	Accept	12
2552.29	Greenwood Group Ltd	Accept in Part	7.3.14
2552.3	Greenwood Group Ltd	Reject	2.2
2552.30	Greenwood Group Ltd	Reject (summary incorrectly states 29.5.2.2)	7.3.20
2552.31	Greenwood Group Ltd	Accept	7.4
2552.32	Greenwood Group Ltd	Accept	7.4
2552.33	Greenwood Group Ltd	Reject	9
2552.34	Greenwood Group Ltd	Accept in Part	10
2552.35	Greenwood Group Ltd	Reject	5.4
2552.36	Greenwood Group Ltd	Reject	10

Submission Number	Submitter	Commissioners' Recommendation	Reference in Report
2552.4	Greenwood Group Ltd	Accept in Part	3
2552.5	Greenwood Group Ltd	Reject	2.5
2552.6	Greenwood Group Ltd	Reject	3
2552.7	Greenwood Group Ltd	Accept	5.1
2552.8	Greenwood Group Ltd	Accept in part	5.1
2552.9	Greenwood Group Ltd	Reject	5.2
2560.10	Jade Lake Queenstown Ltd	Reject	5.2
2560.11	Jade Lake Queenstown Ltd	Accept in part	5.2
2560.12	Jade Lake Queenstown Ltd	Reject	5.2
2560.13	Jade Lake Queenstown Ltd	Reject	5.3
2560.14	Jade Lake Queenstown Ltd	Accept in part	5.3
2560.15	Jade Lake Queenstown Ltd	Accept in Part	5.4
2560.16	Jade Lake Queenstown Ltd	Reject	5.4
2560.17	Jade Lake Queenstown Ltd	Accept in Part	5.4
2560.18	Jade Lake Queenstown Ltd	Accept	6.2
2560.19	Jade Lake Queenstown Ltd	Accept in Part	7.1.5
2560.20	Jade Lake Queenstown Ltd	Reject	7.1.6
2560.21	Jade Lake Queenstown Ltd	Accept in part	7.1.6
2560.22	Jade Lake Queenstown Ltd	Reject	7.2.5
2560.23	Jade Lake Queenstown Ltd	Accept in part	3
2560.24	Jade Lake Queenstown Ltd	Accept in part	7.3.2
2560.25	Jade Lake Queenstown Ltd	Reject	7.3.5
2560.26	Jade Lake Queenstown Ltd	Accept	7.3.6
2560.27	Jade Lake Queenstown Ltd	Reject	7.3.8
2560.28	Jade Lake Queenstown Ltd	Accept	7.3.12
2560.29	Jade Lake Queenstown Ltd	Accept	7.3.13
2560.30	Jade Lake Queenstown Ltd	Accept	12
2560.31	Jade Lake Queenstown Ltd	Accept in part	7.3.20

Submission Number	Submitter	Commissioners' Recommendation	Reference in Report
2560.32	Jade Lake Queenstown Ltd	Accept in part	7.3.20
2560.33	Jade Lake Queenstown Ltd	Accept	7.4
2560.34	Jade Lake Queenstown Ltd	Accept	7.4
2560.35	Jade Lake Queenstown Ltd	Reject	9
2560.36	Jade Lake Queenstown Ltd	Reject	3
2560.37	Jade Lake Queenstown Ltd	Reject	10
2560.38	Jade Lake Queenstown Ltd	Accept in Part	5.2
2560.4	Jade Lake Queenstown Ltd	Reject	2.2
2560.5	Jade Lake Queenstown Ltd	Accept in Part	5
2560.6	Jade Lake Queenstown Ltd	Accept in Part	2
2560.7	Jade Lake Queenstown Ltd	Reject	3
2560.8	Jade Lake Queenstown Ltd	Accept	5.1
2560.9	Jade Lake Queenstown Ltd	Accept in part	5.1
2563.1	John Barlow	Accept in part	5.2
2568.1	Second Kawarau Bridge Group	Out of scope	3
2575.10	Queenstown Trails Trust	Reject	5.1
2575.11	Queenstown Trails Trust	Reject	5.1
2575.12	Queenstown Trails Trust	Reject	7.2
2575.13	Queenstown Trails Trust	Accept	2
2575.8	Queenstown Trails Trust	Out of scope	3
2575.9	Queenstown Trails Trust	Reject	5.1
2581.1	Go Orange Limited	Accept in Part	2.2
2581.151	Go Orange Limited	Accept in part	5
2581.2	Go Orange Limited	Accept in Part	2.2
2581.3	Go Orange Limited	Accept	3
2581.31	Go Orange Limited	Accept in Part	2.2
2581.32	Go Orange Limited	Reject	2.2
2581.33	Go Orange Limited	Reject	3

Submission Number	Submitter	Commissioners' Recommendation	Reference in Report
2581.34	Go Orange Limited	Reject	3
2581.35	Go Orange Limited	Accept in part	2
2581.36	Go Orange Limited	Accept in Part	2
2581.37	Go Orange Limited	Reject	3
2581.38	Go Orange Limited	Accept in Part	5.1
2581.39	Go Orange Limited	Reject	5.2
2581.4	Go Orange Limited	Reject	3
2581.40	Go Orange Limited	Accept	5.1
2581.41	Go Orange Limited	Accept in part	5.2
2581.42	Go Orange Limited	Accept in Part	5.2
2581.43	Go Orange Limited	Accept	5.2
2581.44	Go Orange Limited	Accept in Part	5.2
2581.45	Go Orange Limited	Accept	5.2
2581.46	Go Orange Limited	Reject	5.2
2581.47	Go Orange Limited	Reject	5.3
2581.48	Go Orange Limited	Accept in Part	5.4
2581.49	Go Orange Limited	Accept in part	5.3
2581.50	Go Orange Limited	Accept in part. Relates to 29.2.4.2; not 29.4.3.	5.4
2581.51	Go Orange Limited	Reject	5.4
2581.52	Go Orange Limited	Accept in Part	5.4
2581.53	Go Orange Limited	Accept	6.2
2581.57	Go Orange Limited	Accept in Part	7.1.5
2581.58	Go Orange Limited	Reject	7.1.6
2581.59	Go Orange Limited	Accept in part	7.2.4
2581.60	Go Orange Limited	Reject	7.2.5
2581.61	Go Orange Limited	Accept	7
2581.62	Go Orange Limited	Accept in part	7.3.1

Submission Number	Submitter	Commissioners' Recommendation	Reference in Report
2581.63	Go Orange Limited	Accept in part	7.3.2
2581.64	Go Orange Limited	Reject	7.3.5
2581.65	Go Orange Limited	Accept	7.3.6
2581.66	Go Orange Limited	Reject	7.3.8
2581.67	Go Orange Limited	Accept	7.3.12
2581.68	Go Orange Limited	Accept	7.3.13
2581.69	Go Orange Limited	Accept in part	7.3.20
2581.70	Go Orange Limited	Accept	7.4
2581.71	Go Orange Limited	Accept	7.4
2581.72	Go Orange Limited	Reject	9
2581.73	Go Orange Limited	Accept	10
2581.74	Go Orange Limited	Reject	10
2581.75	Go Orange Limited	Accept	10
2581.76	Go Orange Limited	Reject	10
2581.77	Go Orange Limited	Reject - submission unclear	10
2581.78	Go Orange Limited	Reject	10
2581.79	Go Orange Limited	Accept in Part	10
2585.1	B Giddens Trust	Accept in Part	10
2585.2	B Giddens Trust	Accept in Part	10
2585.3	B Giddens Trust	Reject	7.1.4
2585.4	B Giddens Trust	Reject	14
2585.6	B Giddens Trust	Accept	10
2586.10	C Dagg	Reject	7.2.2
2586.11	C Dagg	Reject	7.2.3
2586.12	C Dagg	Reject	7.2.4
2586.13	C Dagg	Reject	7.2.2
2586.14	C Dagg	Reject	14
2586.8	C Dagg	Reject	7.2.3

Submission Number	Submitter	Commissioners' Recommendation	Reference in Report
2586.9	C Dagg	Reject	7.2.2
2590.1	LTK Holdings Limited	Accept in Part	5
2590.10	LTK Holdings Limited	Accept in part	5.3
2590.11	LTK Holdings Limited	Accept in Part	5.4
2590.12	LTK Holdings Limited	Reject	5.4
2590.13	LTK Holdings Limited	Accept in Part	5.4
2590.14	LTK Holdings Limited	Accept	6.2
2590.15	LTK Holdings Limited	Accept in Part	7.1.5
2590.16	LTK Holdings Limited	Reject	7.1.6
2590.17	LTK Holdings Limited	Accept in part	7.2.4
2590.18	LTK Holdings Limited	Reject	7.2.5
2590.19	LTK Holdings Limited	Reject	7.2.5
2590.2	LTK Holdings Limited	Reject	3
2590.20	LTK Holdings Limited	Accept in part	7.3.1
2590.21	LTK Holdings Limited	Accept in part	7.3.2
2590.22	LTK Holdings Limited	Accept	7.3.6
2590.23	LTK Holdings Limited	Accept	7.3.6
2590.24	LTK Holdings Limited	Reject	7.3.8
2590.25	LTK Holdings Limited	Accept	7.3.12
2590.26	LTK Holdings Limited	Accept	7.3.13
2590.27	LTK Holdings Limited	Accept in Part	7.3.14
2590.28	LTK Holdings Limited	Accept in part	7.3.20
2590.29	LTK Holdings Limited	Accept	7.4
2590.3	LTK Holdings Limited Accept		5.1
2590.30	LTK Holdings Limited	Accept	7.4
2590.31	LTK Holdings Limited	reject	9
2590.32	LTK Holdings Limited	Accept in Part	10
2590.33	LTK Holdings Limited	Reject	10

Submission Number	Submitter	Commissioners' Recommendation	Reference in Report
2590.4	LTK Holdings Limited	Accept in part	5.1
2590.5	LTK Holdings Limited	Accept in Part	5.2
2590.6	LTK Holdings Limited	Accept in Part	5.2
2590.7	LTK Holdings Limited	Accept in part	5.2
2590.8	LTK Holdings Limited	Reject	5.2
2590.9	LTK Holdings Limited	Reject	5.3
2593.1	McBride Street Queenstown Ltd	Accept in Part	10
2593.2	McBride Street Queenstown Ltd	Reject	7.1.4
2593.3	McBride Street Queenstown Ltd	Reject	14
2593.5	McBride Street Queenstown Ltd	Accept in Part	10
2593.6	McBride Street Queenstown Ltd	Accept in Part	10
2594.1	Queenstown Water Taxis Ltd (QWT)	Accept	3
2594.2	Queenstown Water Taxis Ltd (QWT)	Accept in part	2.2
2594.3	Queenstown Water Taxis Ltd (QWT)	Reject	2.2
2601.1	Well Smart Investments Group	Accept in Part	5
2601.10	Well Smart Investments Group	Accept in part	5.3
2601.11	Well Smart Investments Group	Accept in Part	5.4
2601.12	Well Smart Investments Group	Reject	5.4
2601.13	Well Smart Investments Group	Accept in Part	5.4
2601.14	Well Smart Investments Group	Accept	6.2
2601.15	Well Smart Investments Group	Accept in Part	7.1.5
2601.16	Well Smart Investments Group	Reject	7.1.6
2601.17	Well Smart Investments Group	Accept in part	7.2.4
2601.18	Well Smart Investments Group	Reject	7.2.5
2601.19	Well Smart Investments Group	Reject	7.2.5
2601.2	Well Smart Investments Group	Reject	3
2601.20	Well Smart Investments Group	Accept in part	7.3.1
2601.21	Well Smart Investments Group	Accept in part	7.3.2

Submission Number	Submitter	Commissioners' Recommendation	Reference in Report
2601.22	Well Smart Investments Group	Reject	7.3.5
2601.23	Well Smart Investments Group	Accept	7.3.6
2601.24	Well Smart Investments Group	Reject	7.3.8
2601.25	Well Smart Investments Group	Accept	7.3.12
2601.26	Well Smart Investments Group	Accept	7.3.13
2601.27	Well Smart Investments Group	Accept in Part	7.3.14
2601.28	Well Smart Investments Group	Accept in part	7.3.20
2601.29	Well Smart Investments Group	Accept	7.4
2601.3	Well Smart Investments Group	Accept	5.1
2601.30	Well Smart Investments Group	Accept	7.4
2601.31	Well Smart Investments Group	reject	9
2601.32	Well Smart Investments Group	Accept in Part	10
2601.33	Well Smart Investments Group	Reject	10
2601.4	Well Smart Investments Group	Accept in part	5.1
2601.5	Well Smart Investments Group	Accept in Part	5.2
2601.6	Well Smart Investments Group	Accept in Part	5.2
2601.7	Well Smart Investments Group	Accept in part	5.2
2601.8	Well Smart Investments Group	Reject	5.2
2601.9	Well Smart Investments Group	Reject	5.3
2618.10	Queenstown Airport Corporation	Accept	4
2618.11	Queenstown Airport Corporation	Accept in Part	6
2618.12	Queenstown Airport Corporation	Reject	6
2618.13	Queenstown Airport Corporation	Accept in Part	7.3.12
2618.14	Queenstown Airport Corporation	Reject	7.1.6
2660.12	Fire and Emergency New Zealand	Accept	5.2
2660.13	Fire and Emergency New Zealand	Accept	9
2660.14	Fire and Emergency New Zealand	Accept	7.3.14
2660.15	Fire and Emergency New Zealand	Accept	7.3.17

Submission Number	Submitter	Commissioners' Recommendation	Reference in Report
2660.16	Fire and Emergency New Zealand	Accept	9
2660.17	Fire and Emergency New Zealand	Accept	10

Part B: Further Submissions

Further Submission Number	Relevant Submission Number	Submitter	Commissioners' Recommendation	Reference in Report
FS1059.25	380.51	Erna Spijkerbosch	Accept in Part	18.5
FS2718.1	2448.9	Willowridge Developments Limited	Accept	5.1
FS2718.10	2601.3	Willowridge Developments Limited	Accept	5.1
FS2718.11	2538.35	Willowridge Developments Limited	Accept	5.1
FS2718.12	2448.19	Willowridge Developments Limited	Accept in Part	5.4
FS2718.13	2465.15	Willowridge Developments Limited	Reject	5.4
FS2718.14	2466.51	Willowridge Developments Limited	Reject	5.4
FS2718.15	2492.45	Willowridge Developments Limited	Reject	5.4
FS2718.16	2494.49	Willowridge Developments Limited	Reject	5.4
FS2718.17	2552.35	Willowridge Developments Limited	Reject	5.4
FS2718.18	2560.16	Willowridge Developments Limited	Reject	5.4
FS2718.19	2581.51	Willowridge Developments Limited	Reject	5.4
FS2718.2	2465.8	Willowridge Developments Limited	Accept in part	5.1
FS2718.20	2590.12	Willowridge Developments Limited	Reject	5.4
FS2718.21	2601.12	Willowridge Developments Limited	Reject	5.4

Further Submission Number	Relevant Submission Number	Submitter	Commissioners' Recommendation	Reference in Report
FS2718.22	2448.22	Willowridge Developments Limited	Reject	7.1.6
FS2718.23	2465.19	Willowridge Developments Limited	Reject	7.1.6
FS2718.24	2466.58	Willowridge Developments Limited	Reject	7.1.6
FS2718.25	2492.34	Willowridge Developments Limited	Accept	5.1
FS2718.26	2494.56	Willowridge Developments Limited	Accept	7.1.6
FS2718.27	2552.18	Willowridge Developments Limited	Reject	7.1.6
FS2718.28	2560.20	Willowridge Developments Limited	Reject	7.1.6
FS2718.29	2581.58	Willowridge Developments Limited	Reject	7.1.6
FS2718.3	2466.4	Willowridge Developments Limited	Accept	3
FS2718.30	2590.16	Willowridge Developments Limited	Reject	7.1.6
FS2718.31	2601.16	Willowridge Developments Limited	Reject	7.1.6
FS2718.32	2151.9	Willowridge Developments Limited	Accept in Part	7.1.6
FS2718.4	2492.34	Willowridge Developments Limited	Accept	5.1
FS2718.5	2494.38	Willowridge Developments Limited	Accept	5.1
FS2718.6	2552.7	Willowridge Developments Limited	Accept	5.1
FS2718.7	2560.8	Willowridge Developments Limited	Accept	5.1
FS2718.8	2581.4	Willowridge Developments Limited	Accept	3
FS2718.9	2590.3	Willowridge Developments Limited	Accept	5.1
FS2726.1	2593.5	Patterson Boys Trust	Accept in Part	10

Further Submission Number	Relevant Submission Number	Submitter	Commissioners' Recommendation	Reference in Report
FS2726.2	2585.1	Patterson Boys Trust	Accept in Part	10
FS2727.3	2239.2	NZ Transport Agency	Accept	3
FS2727.4	2239.5	NZ Transport Agency	Accept	5.1
FS2727.5	2239.10	NZ Transport Agency	Accept	7.1
FS2728.12	2494.2	Te Runanga o Moeraki, Kati Huirapa Runaka ki Puketeraki, Te Runanga o Otakou, Hokonui Runanga, Te Runanga o Waihopai, Te Runanga o Awarua, Te Runanga o Oraka Aparima (collectively Kai Tahu)	Accept in Part	2.2
FS2739.1	2136.1	Ngai Tahu Property Limited	Accept in Part	5.1
FS2739.10	2465.37	Ngai Tahu Property Limited	Reject	10
FS2739.11	2465.7	Ngai Tahu Property Limited	Accept	5.1
FS2739.12	2465.8	Ngai Tahu Property Limited	Accept in part	5.1
FS2739.13	2465.10	Ngai Tahu Property Limited	Accept in part	5.2
FS2739.14	2465.12	Ngai Tahu Property Limited	Reject	5.3
FS2739.15	2465.14	Ngai Tahu Property Limited	Accept in Part	5.4
FS2739.16	2465.15	Ngai Tahu Property Limited	Reject	5.4
FS2739.17	2465.16	Ngai Tahu Property Limited	Accept in Part	5.4
FS2739.18	2465.19	Ngai Tahu Property Limited	Reject	7.1.6
FS2739.19	2465.23	Ngai Tahu Property Limited	Reject	7.3.1
FS2739.2	2136.2	Ngai Tahu Property Limited	Accept in Part	5.1
FS2739.20	2465.24	Ngai Tahu Property Limited	Accept	7.3.2
FS2739.21	2465.25	Ngai Tahu Property Limited	Reject	7.3.5
FS2739.22	2465.31	Ngai Tahu Property Limited	Accept in Part	7.3.14
FS2739.23	2465.6	Ngai Tahu Property Limited	Reject	3
FS2739.24	2465.4	Ngai Tahu Property Limited	Accept in Part	10

Further Submission Number	Relevant Submission Number	Submitter	Commissioners' Recommendation	Reference in Report
FS2739.25	2465.9	Ngai Tahu Property Limited	Reject	5.2
FS2739.26	2590.1	Ngai Tahu Property Limited	Accept in Part	5
FS2739.27	2590.2	Ngai Tahu Property Limited	Reject	3
FS2739.28	2590.3	Ngai Tahu Property Limited	Accept	5.1
FS2739.29	2590.4	Ngai Tahu Property Limited	Accept in part	5.1
FS2739.3	2136.3	Ngai Tahu Property Limited	Accept in Part	5.2
FS2739.30	2590.7	Ngai Tahu Property Limited	Accept in part	5.2
FS2739.31	2590.9	Ngai Tahu Property Limited	Reject	5.3
FS2739.32	2590.11	Ngai Tahu Property Limited	Accept in Part	5.4
FS2739.33	2590.12	Ngai Tahu Property Limited	Reject	5.4
FS2739.34	2590.13	Ngai Tahu Property Limited	Accept in Part	5.4
FS2739.35	2590.16	Ngai Tahu Property Limited	Reject	7.1.6
FS2739.36	2590.20	Ngai Tahu Property Limited	Accept in part	7.3.1
FS2739.37	2590.21	Ngai Tahu Property Limited	Accept in part	7.3.2
FS2739.38	2590.27	Ngai Tahu Property Limited	Accept in Part	7.3.14
FS2739.39	2590.33	Ngai Tahu Property Limited	Reject	10
FS2739.4	2136.4	Ngai Tahu Property Limited	Accept in Part	5.2
FS2739.40	2590.22	Ngai Tahu Property Limited	Accept	7.3.6
FS2739.41	2590.6	Ngai Tahu Property Limited	Accept in Part	5.2
FS2739.42	2474.3	Ngai Tahu Property Limited	Accept in Part	5
FS2739.43	2474.5	Ngai Tahu Property Limited	Reject	3
FS2739.44	2474.6	Ngai Tahu Property Limited	Accept	5.1
FS2739.45	2474.7	Ngai Tahu Property Limited	Reject	5.1
FS2739.46	2474.10	Ngai Tahu Property Limited	Reject	5.2
FS2739.47	2474.12	Ngai Tahu Property Limited	Reject	5.3
FS2739.48	2474.14	Ngai Tahu Property Limited	Accept in Part	5.4
FS2739.49	2474.15	Ngai Tahu Property Limited	Reject	5.4
FS2739.5	2136.5	Ngai Tahu Property Limited	Reject	5.2

Further Submission Number	Relevant Submission Number	Submitter	Commissioners' Recommendation	Reference in Report
FS2739.50	2474.16	Ngai Tahu Property Limited	Accept in Part	5.4
FS2739.51	2474.19	Ngai Tahu Property Limited	Reject	7.1.6
FS2739.52	2474.23	Ngai Tahu Property Limited	Reject	7.3.1
FS2739.53	2474.24	Ngai Tahu Property Limited	Accept in part	7.3.2
FS2739.54	2474.25	Ngai Tahu Property Limited	Reject	7.3.5
FS2739.55	2474.31	Ngai Tahu Property Limited	Accept in Part	7.3.14
FS2739.56	2474.37	Ngai Tahu Property Limited	Reject	10
FS2739.57	2474.9	Ngai Tahu Property Limited	Accept in Part	5.2
FS2739.58	2151.4	Ngai Tahu Property Limited	Accept in Part	5.1
FS2739.59	2151.9	Ngai Tahu Property Limited	Accept in Part	7.1.6
FS2739.6	2136.6	Ngai Tahu Property Limited	Reject	5.2
FS2739.7	2136.7	Ngai Tahu Property Limited	Accept	5.4
FS2739.8	2136.8	Ngai Tahu Property Limited	Reject	10
FS2739.9	2136.9	Ngai Tahu Property Limited	Reject	2
FS2752.1	2594.1	Go Orange Limited	Reject	3
FS2752.2	2594.2	Go Orange Limited	Accept in part	2.2
FS2752.3	2594.3	Go Orange Limited	Reject	2.2
FS2752.5	2462.11	Go Orange Limited	Accept in part	2
FS2753.1	2466.31	Queenstown Water Taxis Limited	Accept in part	2.2
FS2753.155	2466.155	Queenstown Water Taxis Limited	Accept in part	5
FS2753.156	2581.31	Queenstown Water Taxis Limited	Accept in Part	2.2
FS2753.157	2581.32	Queenstown Water Taxis Limited	Reject	2.2
FS2753.158	2581.1	Queenstown Water Taxis Limited	Accept in Part	2.2
FS2753.159	2581.2	Queenstown Water Taxis Limited	Accept in Part	2.2

	Submitter	Commissioners'	Reference in
Submission Number		Recommendation	Report
2581.3	Queenstown Water Taxis Limited	Accept	3
2581.4	Queenstown Water Taxis Limited	Reject	3
2581.33	Queenstown Water Taxis Limited	Reject	3
2581.34	Queenstown Water Taxis Limited	Reject	3
2581.35	Queenstown Water Taxis Limited	Accept in part	2
2581.36	Queenstown Water Taxis Limited	Accept in Part	2
2581.37	Queenstown Water Taxis Limited	Reject	3
2581.38	Queenstown Water Taxis Limited	Accept in Part	5.1
2581.39	Queenstown Water Taxis Limited	Reject	5.2
2581.40	Queenstown Water Taxis Limited	Accept	5.1
2581.41	Queenstown Water Taxis Limited	Accept in part	5.2
2581.42	Queenstown Water Taxis Limited	Accept in Part	5.2
2581.43	Queenstown Water Taxis Limited	Accept	5.2
2581.44	Queenstown Water Taxis Limited	Accept in Part	5.2
2466.32	Queenstown Water Taxis Limited	Accept in part	2.2
2581.45	Queenstown Water Taxis Limited	Accept	5.2
2581.46	Queenstown Water Taxis Limited	Reject	5.2
2581.47	Queenstown Water Taxis Limited	Accept in Part	5.3
2581.48	Queenstown Water Taxis Limited	Accept in Part	5.4
	2581.3 2581.34 2581.35 2581.36 2581.37 2581.38 2581.39 2581.40 2581.41 2581.42 2581.42 2581.42 2581.45 2581.45	2581.3 Queenstown Water Taxis Limited 2581.3 Queenstown Water Taxis Limited 2581.33 Queenstown Water Taxis Limited 2581.34 Queenstown Water Taxis Limited 2581.35 Queenstown Water Taxis Limited 2581.36 Queenstown Water Taxis Limited 2581.37 Queenstown Water Taxis Limited 2581.38 Queenstown Water Taxis Limited 2581.39 Queenstown Water Taxis Limited 2581.40 Queenstown Water Taxis Limited 2581.41 Queenstown Water Taxis Limited 2581.42 Queenstown Water Taxis Limited 2581.43 Queenstown Water Taxis Limited 2581.44 Queenstown Water Taxis Limited 2581.45 Queenstown Water Taxis Limited 2581.46 Queenstown Water Taxis Limited 2581.47 Queenstown Water Taxis Limited 2581.47 Queenstown Water Taxis Limited	2581.3Queenstown Water Taxis LimitedAccept2581.4Queenstown Water Taxis LimitedReject2581.33Queenstown Water Taxis LimitedReject2581.34Queenstown Water Taxis LimitedReject2581.35Queenstown Water Taxis LimitedAccept in part2581.36Queenstown Water Taxis LimitedAccept in Part2581.37Queenstown Water Taxis LimitedReject2581.38Queenstown Water Taxis LimitedAccept in Part2581.39Queenstown Water Taxis LimitedAccept2581.40Queenstown Water Taxis LimitedAccept2581.41Queenstown Water Taxis LimitedAccept in part2581.42Queenstown Water Taxis LimitedAccept in Part2581.43Queenstown Water Taxis LimitedAccept in Part2581.44Queenstown Water Taxis LimitedAccept in Part2466.32Queenstown Water Taxis LimitedAccept in part2581.45Queenstown Water Taxis LimitedAccept in Part2581.46Queenstown Water Taxis LimitedReject2581.47Queenstown Water Taxis LimitedAccept in Part

Further Submission	Relevant Submission	Submitter	Commissioners' Recommendation	Reference in Report
Number FS2753.204	Number 2581.49	Queenstown Water Taxis Limited	Accept in part	5.3
FS2753.205	2581.50	Queenstown Water Taxis Limited	Accept in Part	5.4
FS2753.206	2581.51	Queenstown Water Taxis Limited	Reject	5.4
FS2753.207	2581.52	Queenstown Water Taxis Limited	Accept in Part	5.4
FS2753.208	2581.53	Queenstown Water Taxis Limited	Accept	6.2
FS2753.212	2581.57	Queenstown Water Taxis Limited	Accept in Part	7.1.5
FS2753.213	2581.58	Queenstown Water Taxis Limited	Reject	7.1.6
FS2753.214	2581.59	Queenstown Water Taxis Limited	Accept in Part	7.2.4
FS2753.215	2581.60	Queenstown Water Taxis Limited	Reject	7.2.5
FS2753.216	2581.61	Queenstown Water Taxis Limited	Reject	7
FS2753.217	2581.62	Queenstown Water Taxis Limited	Accept in part	7.3.1
FS2753.218	2581.63	Queenstown Water Taxis Limited	Accept in part	7.3.2
FS2753.219	2581.64	Queenstown Water Taxis Limited	Reject	7.3.5
FS2753.220	2581.65	Queenstown Water Taxis Limited	Accept	7.3.6
FS2753.221	2581.66	Queenstown Water Taxis Limited	Reject	7.3.8
FS2753.222	2581.67	Queenstown Water Taxis Limited	Accept	7.3.12
FS2753.223	2581.68	Queenstown Water Taxis Limited	Accept	7.3.13
FS2753.224	2581.69	Queenstown Water Taxis Limited	Accept in part	7.3.20
FS2753.225	2581.70	Queenstown Water Taxis Limited	Accept	7.4

Further Submission Number	Relevant Submission Number	Submitter	Commissioners' Recommendation	Reference in Report
FS2753.226	2581.71	Queenstown Water Taxis Limited	Accept	7.4
FS2753.227	2581.72	Queenstown Water Taxis Limited	reject	9
FS2753.228	2581.73	Queenstown Water Taxis Limited	Accept	10
FS2753.229	2581.74	Queenstown Water Taxis Limited	Reject	10
FS2753.230	2581.75	Queenstown Water Taxis Limited	Accept	10
FS2753.231	2581.76	Queenstown Water Taxis Limited	Reject	10
FS2753.232	2581.77	Queenstown Water Taxis Limited	Reject	10
FS2753.233	2581.78	Queenstown Water Taxis Limited	Reject	10
FS2753.234	2581.79	Queenstown Water Taxis Limited	Accept in Part	10
FS2753.3	2466.1	Queenstown Water Taxis Limited	Accept in Part	3
FS2753.306	2581.151	Queenstown Water Taxis Limited	Accept in part	5
FS2753.314	2462.11	Queenstown Water Taxis Limited	Accept in part	2
FS2753.33	2466.33	Queenstown Water Taxis Limited	Reject	3
FS2753.34	2466.34	Queenstown Water Taxis Limited	Reject	5
FS2753.35	2466.35	Queenstown Water Taxis Limited	Reject	2
FS2753.36	2466.36	Queenstown Water Taxis Limited	Accept in Part	2
FS2753.37	2466.37	Queenstown Water Taxis Limited	Reject	3
FS2753.38	2466.38	Queenstown Water Taxis Limited	Accept in Part	5.1
FS2753.39	2466.39	Queenstown Water Taxis Limited	Reject	5.2

Further Submission	Relevant Submission	Submitter	Commissioners' Recommendation	Reference in Report
Number	Number			
FS2753.4	2466.2	Queenstown Water Taxis Limited	Accept in Part	3
FS2753.40	2466.40	Queenstown Water Taxis Limited	Accept	5.1
FS2753.41	2466.41	Queenstown Water Taxis Limited	Accept in part	5.2
FS2753.42	2466.42	Queenstown Water Taxis Limited	Accept in Part	5.2
FS2753.43	2466.43	Queenstown Water Taxis Limited	Reject	5.2
FS2753.44	2466.44	Queenstown Water Taxis Limited	Accept in Part	5.2
FS2753.45	2466.45	Queenstown Water Taxis Limited	Accept	5.2
FS2753.46	2466.46	Queenstown Water Taxis Limited	Reject	5.2
FS2753.47	2466.47	Queenstown Water Taxis Limited	Accept in Part	5.3
FS2753.48	2466.48	Queenstown Water Taxis Limited	Accept in Part	5.4
FS2753.49	2466.49	Queenstown Water Taxis Limited	Accept in part	5.3
FS2753.5	2466.3	Queenstown Water Taxis Limited	Accept	3
FS2753.50	2466.50	Queenstown Water Taxis Limited	Accept in Part	5.4
FS2753.51	2466.51	Queenstown Water Taxis Limited	Reject	5.4
FS2753.52	2466.52	Queenstown Water Taxis Limited	Accept in Part	5.4
FS2753.53	2466.53	Queenstown Water Taxis Limited	Accept	6.2
FS2753.57	2466.57	Queenstown Water Taxis Limited	Accept in Part	7.1.5
FS2753.58	2466.58	Queenstown Water Taxis Limited	Reject	7.1.6
FS2753.59	2466.59	Queenstown Water Taxis Limited	Accept in part	7.2.4

Further Submission Number	Relevant Submission Number	Submitter	Commissioners' Recommendation	Reference in Report
FS2753.6	2466.4	Queenstown Water Taxis Limited	Reject	3
FS2753.60	2466.60	Queenstown Water Taxis Limited	Reject	7.2.5
FS2753.61	2466.61	Queenstown Water Taxis Limited	Accept	7
FS2753.62	2466.62	Queenstown Water Taxis Limited	Reject	7.3.1
FS2753.63	2466.63	Queenstown Water Taxis Limited	Accept in part	7.3.2
FS2753.64	2466.64	Queenstown Water Taxis Limited	Reject	7.3.5
FS2753.65	2466.65	Queenstown Water Taxis Limited	Accept	7.3.6
FS2753.66	2466.66	Queenstown Water Taxis Limited	Reject	7.3.8
FS2753.67	2466.67	Queenstown Water Taxis Limited	Accept	7.3.12
FS2753.68	2466.68	Queenstown Water Taxis Limited	Accept	7.3.13
FS2753.69	2466.69	Queenstown Water Taxis Limited	Accept in part	7.3.20
FS2753.70	2466.70	Queenstown Water Taxis Limited	Accept	7.4
FS2753.71	2466.71	Queenstown Water Taxis Limited	Accept	7.4
FS2753.72	2466.72	Queenstown Water Taxis Limited	Reject	9
FS2753.73	2466.73	Queenstown Water Taxis Limited	Accept	10
FS2753.74	2466.74	Queenstown Water Taxis Limited	Reject	10
FS2753.75	2466.75	Queenstown Water Taxis Limited	Accept	10
FS2753.76	2466.76	Queenstown Water Taxis Limited	Reject	10
FS2753.77	2466.77	Queenstown Water Taxis Limited	Reject	10

Further Submission Number	Relevant Submission Number	Submitter	Commissioners' Recommendation	Reference in Report
FS2753.78	2466.78	Queenstown Water Taxis Limited	Reject	10
FS2753.79	2466.79	Queenstown Water Taxis Limited	Accept in Part	10
FS2754.1	2078.1	Remarkables Park Limited	Accept in Part	5
FS2754.10	2466.1	Remarkables Park Limited	Accept in Part	3
FS2754.11	2466.2	Remarkables Park Limited	Accept in Part	3
FS2754.12	2466.37	Remarkables Park Limited	Reject	3
FS2754.13	2474.31	Remarkables Park Limited	Accept in Part	7.3.14
FS2754.14	2492.27	Remarkables Park Limited	Reject	5
FS2754.15	2492.52	Remarkables Park Limited	Reject	7.1.6
FS2754.16	2494.48	Remarkables Park Limited	Accept in Part	5.4
FS2754.17	2511.3	Remarkables Park Limited	Accept in Part	3
FS2754.18	2568.1	Remarkables Park Limited	Out of scope	3
FS2754.19	2594.1	Remarkables Park Limited	Reject	3
FS2754.2	2238.10	Remarkables Park Limited	Accept	10
FS2754.20	2594.2	Remarkables Park Limited	Accept in part	2.2
FS2754.21	2594.3	Remarkables Park Limited	Reject	2.2
FS2754.23	2601.7	Remarkables Park Limited	Accept in part	5.2
FS2754.24	2601.9	Remarkables Park Limited	Reject	5.3
FS2754.25	2601.11	Remarkables Park Limited	Accept in Part	5.4
FS2754.26	2601.27	Remarkables Park Limited	Accept in Part	7.3.14
FS2754.3	2238.11	Remarkables Park Limited	Accept	10
FS2754.4	2297.6	Remarkables Park Limited	Accept in Part	3
FS2754.44	2618.10	Remarkables Park Limited	Reject	4
FS2754.45	2618.11	Remarkables Park Limited	Reject	6
FS2754.46	2618.12	Remarkables Park Limited	Accept	6
FS2754.47	2618.13	Remarkables Park Limited	Accept in Part	7.3.12
FS2754.48	2618.14	Remarkables Park Limited	Accept	7.1.6

Further Submission Number	Relevant Submission Number	Submitter	Commissioners' Recommendation	Reference in Report
FS2754.5	2329.3	Remarkables Park Limited	Accept	3
FS2754.6	2339.6	Remarkables Park Limited	Accept in part	5
FS2754.7	2465.3	Remarkables Park Limited	Reject	2.2
FS2754.8	2465.6	Remarkables Park Limited	Reject	3
FS2754.9	2465.39	Remarkables Park Limited	Reject	5.1
FS2755.1	2078.1	Queenstown Park Limited	Accept in Part	5
FS2755.10	2466.1	Queenstown Park Limited	Accept in Part	3
FS2755.11	2466.2	Queenstown Park Limited	Accept in Part	3
FS2755.12	2466.37	Queenstown Park Limited	Reject	3
FS2755.13	2474.31	Queenstown Park Limited	Accept in Part	7.3.14
FS2755.14	2492.27	Queenstown Park Limited	Reject	5
FS2755.15	2494.48	Queenstown Park Limited	Accept in Part	5.4
FS2755.16	2511.3	Queenstown Park Limited	Accept in Part	3
FS2755.17	2568.1	Queenstown Park Limited	Out of scope	3
FS2755.18	2594.1	Queenstown Park Limited	Reject	3
FS2755.19	2594.2	Queenstown Park Limited	Accept in part	2.2
FS2755.2	2238.10	Queenstown Park Limited	Accept	10
FS2755.20	2594.3	Queenstown Park Limited	Reject	2.2
FS2755.22	2601.7	Queenstown Park Limited	Accept in part	5.2
FS2755.23	2601.9	Queenstown Park Limited	Reject	5.3
FS2755.24	2601.11	Queenstown Park Limited	Accept in Part	5.4
FS2755.25	2601.27	Queenstown Park Limited	Accept in Part	7.3.14
FS2755.3	2238.11	Queenstown Park Limited	Accept	10
FS2755.4	2297.6	Queenstown Park Limited	Accept in Part	3
FS2755.43	2618.10	Queenstown Park Limited	Reject	4
FS2755.44	2618.11	Queenstown Park Limited	Reject	6
FS2755.45	2618.12	Queenstown Park Limited	Accept	6
FS2755.46	2618.13	Queenstown Park Limited	Accept in Part	7.3.12

Further Submission Number	Relevant Submission Number	Submitter	Commissioners' Recommendation	Reference in Report
FS2755.47	2618.14	Queenstown Park Limited	Accept	7.1.6
FS2755.5	2329.3	Queenstown Park Limited	Accept	3
FS2755.6	2339.6	Queenstown Park Limited	Accepti in part	5
FS2755.7	2465.3	Queenstown Park Limited	Reject	2.2
FS2755.8	2465.6	Queenstown Park Limited	Reject	3
FS2755.9	2465.39	Queenstown Park Limited	Reject	5.1
FS2759.10	2466.2	Queenstown Airport Corporation	Accept in Part	3
FS2759.11	2494.2	Queenstown Airport Corporation	Accept in Part	2.2
FS2759.12	2581.2	Queenstown Airport Corporation	Accept in Part	2.2
FS2759.13	2492.3	Queenstown Airport Corporation	Reject	3
FS2759.17	2511.4	Queenstown Airport Corporation	Accept in part	5
FS2759.4	2239.2	Queenstown Airport Corporation	Reject	3
FS2760.1	2497.4	Real Journeys Limited	Accept	3
FS2760.129	2594.1	Real Journeys Limited	Reject	3
FS2760.130	2594.2	Real Journeys Limited	Accept in part	2
FS2760.131	2594.3	Real Journeys Limited	Reject	2.2
FS2760.203	2492.3	Real Journeys Limited	Reject	3
FS2760.204	2492.4	Real Journeys Limited	Reject	3
FS2760.225	2492.25	Real Journeys Limited	Accept in part	2.2
FS2760.226	2492.26	Real Journeys Limited	Accept in part	2.2
FS2760.227	2492.27	Real Journeys Limited	Reject	5
FS2760.228	2492.28	Real Journeys Limited	Reject	3
FS2760.229	2492.29	Real Journeys Limited	Reject	2
FS2760.230	2492.30	Real Journeys Limited	Accept in Part	2
FS2760.231	2492.31	Real Journeys Limited	Reject	2.2

Further Submission Number	Relevant Submission Number	Submitter	Commissioners' Recommendation	Reference in Report
FS2760.232	2492.32	Real Journeys Limited	Accept in Part	5.1
FS2760.233	2492.33	Real Journeys Limited	Reject	5.2
FS2760.234	2492.34	Real Journeys Limited	Accept	5.1
FS2760.235	2492.35	Real Journeys Limited	Accept in part	5.2
FS2760.236	2492.36	Real Journeys Limited	Accept in Part	5.2
FS2760.237	2492.37	Real Journeys Limited	Reject	5.2
FS2760.238	2492.38	Real Journeys Limited	Accept in Part	5.2
FS2760.239	2492.39	Real Journeys Limited	Accept	5.2
FS2760.240	2492.40	Real Journeys Limited	Reject	5.2
FS2760.241	2492.41	Real Journeys Limited	Reject	5.3
FS2760.242	2492.42	Real Journeys Limited	Accept in Part	5.4
FS2760.243	2492.43	Real Journeys Limited	Accept in part	5.3
FS2760.244	2492.44	Real Journeys Limited	Accept in Part	5.4
FS2760.245	2492.45	Real Journeys Limited	Reject	5.4
FS2760.246	2492.46	Real Journeys Limited	Accept in Part	5.4
FS2760.247	2492.47	Real Journeys Limited	Accept	6.2
FS2760.251	2492.51	Real Journeys Limited	Accept in Part	7.1.5
FS2760.252	2492.52	Real Journeys Limited	Reject	7.1.6
FS2760.253	2492.53	Real Journeys Limited	Accept in Part	7.2.4
FS2760.254	2492.54	Real Journeys Limited	Reject	7.2.5
FS2760.255	2492.55	Real Journeys Limited	Accept	7
FS2760.256	2492.56	Real Journeys Limited	Accept in part	7.3.1
FS2760.257	2492.57	Real Journeys Limited	Accept in part	7.3.2
FS2760.258	2492.58	Real Journeys Limited	Reject	7.3.5
FS2760.259	2492.59	Real Journeys Limited	Accept	7.3.6
FS2760.260	2492.60	Real Journeys Limited	Reject	7.3.8
FS2760.261	2492.61	Real Journeys Limited	Accept	7.3.12
FS2760.262	2492.62	Real Journeys Limited	Accept	7.3.13

Further Submission Number	Relevant Submission Number	Submitter	Commissioners' Recommendation	Reference in Report
FS2760.263	2492.63	Real Journeys Limited	Accept in part	7.3.20
FS2760.264	2492.64	Real Journeys Limited	Accept	7.4
FS2760.265	2492.65	Real Journeys Limited	Accept	7.4
FS2760.266	2492.66	Real Journeys Limited	Reject	9
FS2760.267	2492.67	Real Journeys Limited	Accept	10
FS2760.268	2492.68	Real Journeys Limited	Reject	10
FS2760.269	2492.69	Real Journeys Limited	Accept	10
FS2760.270	2492.70	Real Journeys Limited	Reject	10
FS2760.271	2492.71	Real Journeys Limited	Reject	10
FS2760.272	2492.72	Real Journeys Limited	Reject	10
FS2760.273	2492.73	Real Journeys Limited	Accept in Part	10
FS2760.313	2492.113	Real Journeys Limited	Accept in part	5
FS2760.321	2494.1	Real Journeys Limited	Accept in Part	2.2
FS2760.322	2494.2	Real Journeys Limited	Accept in Part	2.2
FS2760.33	2538.32	Real Journeys Limited	Accept	5.1
FS2760.34	2538.33	Real Journeys Limited	Reject	5.1
FS2760.347	2494.29	Real Journeys Limited	Reject	2.2
FS2760.348	2494.30	Real Journeys Limited	Reject	2.2
FS2760.349	2494.31	Real Journeys Limited	Reject	3
FS2760.35	2538.34	Real Journeys Limited	Accept	5.1
FS2760.350	2494.32	Real Journeys Limited	Reject	3
FS2760.351	2494.33	Real Journeys Limited	Accept in part	2
FS2760.352	2494.34	Real Journeys Limited	Accept in Part	2
FS2760.353	2494.35	Real Journeys Limited	Reject	3
FS2760.354	2494.36	Real Journeys Limited	Accept in Part	5.1
FS2760.355	2494.37	Real Journeys Limited	Reject	5.2
FS2760.356	2494.38	Real Journeys Limited	Accept	5.1
FS2760.357	2494.39	Real Journeys Limited	Accept in part	5.2

Further Submission Number	Relevant Submission Number	Submitter	Commissioners' Recommendation	Reference in Report
FS2760.358	2494.40	Real Journeys Limited	Accept in Part	5.2
FS2760.359	2494.41	Real Journeys Limited	Reject	5.2
FS2760.36	2538.35	Real Journeys Limited	Accept t	5.1
FS2760.360	2494.42	Real Journeys Limited	Accept in Part	5.2
FS2760.361	2494.43	Real Journeys Limited	Accept	5.2
FS2760.362	2494.44	Real Journeys Limited	Reject	5.2
FS2760.363	2494.45	Real Journeys Limited	Reject	5.3
FS2760.364	2494.46	Real Journeys Limited	Accept in Part	5.4
FS2760.365	2494.47	Real Journeys Limited	Accept in part	5.3
FS2760.366	2494.48	Real Journeys Limited	Accept in Part	5.4
FS2760.367	2494.49	Real Journeys Limited	Reject	5.4
FS2760.368	2494.50	Real Journeys Limited	Accept in Part	5.4
FS2760.369	2494.51	Real Journeys Limited	Accept	6.2
FS2760.37	2538.36	Real Journeys Limited	Accept	5.1
FS2760.373	2494.55	Real Journeys Limited	Accept in Part	7.1.5
FS2760.374	2494.56	Real Journeys Limited	Accept	7.1.6
FS2760.375	2494.57	Real Journeys Limited	Accept in Part	7.2.4
FS2760.376	2494.58	Real Journeys Limited	Reject	7.2.5
FS2760.377	2494.59	Real Journeys Limited	Accept	7
FS2760.378	2494.60	Real Journeys Limited	Accept in part	7.3.1
FS2760.379	2494.61	Real Journeys Limited	Accept in part	7.3.2
FS2760.38	2538.37	Real Journeys Limited	Accept	5.1
FS2760.380	2494.62	Real Journeys Limited	Reject	7.3.5
FS2760.381	2494.63	Real Journeys Limited	Accept	7.3.6
FS2760.382	2494.64	Real Journeys Limited	Reject	7.3.8
FS2760.383	2494.65	Real Journeys Limited	Accept	7.3.12
FS2760.384	2494.66	Real Journeys Limited	Accept	7.3.13
FS2760.385	2494.67	Real Journeys Limited	Accept in part	7.3.20

Further Submission Number	Relevant Submission Number	Submitter	Commissioners' Recommendation	Reference in Report
FS2760.386	2494.68	Real Journeys Limited	Accept	7.4
FS2760.387	2494.69	Real Journeys Limited	Accept	7.4
FS2760.388	2494.70	Real Journeys Limited	Reject	9
FS2760.389	2494.71	Real Journeys Limited	Accept	10
FS2760.39	2538.38	Real Journeys Limited	Accept in Part	5.2
FS2760.390	2494.72	Real Journeys Limited	Reject	10
FS2760.391	2494.73	Real Journeys Limited	Accept	10
FS2760.392	2494.74	Real Journeys Limited	Reject	10
FS2760.393	2494.75	Real Journeys Limited	Reject	10
FS2760.394	2494.76	Real Journeys Limited	Reject	10
FS2760.395	2494.77	Real Journeys Limited	Accept in Part	10
FS2760.40	2538.39	Real Journeys Limited	Accept	5.2
FS2760.41	2538.40	Real Journeys Limited	Accept	5.2
FS2760.42	2538.41	Real Journeys Limited	Accept in Part	5.2
FS2760.43	2538.42	Real Journeys Limited	Accept in Part	5.2
FS2760.44	2538.43	Real Journeys Limited	Accept	5.2
FS2760.45	2538.44	Real Journeys Limited	Accept in Part	5.2
FS2760.452	2494.152	Real Journeys Limited	Accept in part	5
FS2760.459	2453.5	Real Journeys Limited	Reject	5.1
FS2760.46	2538.45	Real Journeys Limited	Accept	5.2
FS2760.461	2468.15	Real Journeys Limited	Accept in part	2
FS2760.463	2462.11	Real Journeys Limited	Accept in part	2
FS2760.466	2465.3	Real Journeys Limited	Reject	2.2
FS2760.467	2465.4	Real Journeys Limited	Accept in Part	10
FS2760.468	2465.5	Real Journeys Limited	Reject	2
FS2760.469	2465.6	Real Journeys Limited	Reject	3
FS2760.47	2538.46	Real Journeys Limited	Accept	5.2
FS2760.470	2465.7	Real Journeys Limited	Accept	5.1

Further Submission Number	Relevant Submission Number	Submitter	Commissioners' Recommendation	Reference in Report
FS2760.471	2465.8	Real Journeys Limited	Accept in part	5.1
FS2760.472	2465.9	Real Journeys Limited	Reject	5.2
FS2760.473	2465.10	Real Journeys Limited	Accept in part	5.2
FS2760.474	2465.11	Real Journeys Limited	Reject	5.2
FS2760.475	2465.12	Real Journeys Limited	Reject	5.3
FS2760.476	2465.13	Real Journeys Limited	Accept in part	5.3
FS2760.477	2465.14	Real Journeys Limited	Accept in Part	5.4
FS2760.478	2465.15	Real Journeys Limited	Reject	5.4
FS2760.479	2465.16	Real Journeys Limited	Accept in Part	5.4
FS2760.48	2538.47	Real Journeys Limited	Accept in Part	5.2
FS2760.480	2465.17	Real Journeys Limited	Accept	6.2
FS2760.481	2465.18	Real Journeys Limited	Accept in Part	7.1.5
FS2760.482	2465.19	Real Journeys Limited	Reject	7.1.6
FS2760.483	2465.20	Real Journeys Limited	Accept in Part	7.2.4
FS2760.484	2465.21	Real Journeys Limited	Reject	7.2.5
FS2760.485	2465.22	Real Journeys Limited	Reject	7.2.5
FS2760.486	2465.23	Real Journeys Limited	Reject	7.3.1
FS2760.487	2465.24	Real Journeys Limited	Accept	7.3.2
FS2760.488	2465.25	Real Journeys Limited	Reject	7.3.5
FS2760.489	2465.26	Real Journeys Limited	Accept	7.3.6
FS2760.49	2538.48	Real Journeys Limited	Accept	5.2
FS2760.490	2465.27	Real Journeys Limited	Accept	7.3.8
FS2760.491	2465.28	Real Journeys Limited	Accept	7.3.12
FS2760.492	2465.29	Real Journeys Limited	Accept	7.3.13
FS2760.493	2465.30	Real Journeys Limited	Accept	12
FS2760.494	2465.31	Real Journeys Limited	Accept in Part	7.3.14
FS2760.495	2465.32	Real Journeys Limited	Accept in part	7.3.20
FS2760.496	2465.33	Real Journeys Limited	Accept	7.4

Further Submission Number	Relevant Submission Number	Submitter	Commissioners' Recommendation	Reference in Report
FS2760.497	2465.34	Real Journeys Limited	Accept	7.4
FS2760.498	2465.35	Real Journeys Limited	Reject	9
FS2760.499	2465.36	Real Journeys Limited	Accept in Part	10
FS2760.50	2538.49	Real Journeys Limited	Reject	5.2
FS2760.500	2465.37	Real Journeys Limited	Reject	10
FS2760.501	2465.38	Real Journeys Limited	Accept	5
FS2760.502	2465.39	Real Journeys Limited	Reject	5.1
FS2760.503	2465.40	Real Journeys Limited	Reject	5
FS2760.51	2538.50	Real Journeys Limited	Accept	5.3
FS2760.52	2538.51	Real Journeys Limited	Accept	5.3
FS2760.53	2538.52	Real Journeys Limited	Accept	5.3
FS2760.54	2538.53	Real Journeys Limited	Accept	5.4
FS2760.55	2538.54	Real Journeys Limited	Accept in Part	5.4
FS2760.56	2538.55	Real Journeys Limited	Accept	5.4
FS2760.57	2538.56	Real Journeys Limited	Reject	5.4
FS2760.58	2538.57	Real Journeys Limited	Accept	5.4
FS2760.59	2538.58	Real Journeys Limited	Accept	5.4
FS2760.60	2538.59	Real Journeys Limited	Accept	5.4
FS2760.61	2538.60	Real Journeys Limited	Accept	7.1.1
FS2760.62	2538.61	Real Journeys Limited	Accept in Part	7.1.3
FS2760.63	2538.62	Real Journeys Limited	Accept in Part	7.1.4
FS2760.64	2538.63	Real Journeys Limited	Accept in Part	7.1.5
FS2760.65	2538.64	Real Journeys Limited	Accept	7.1.6
FS2760.66	2538.65	Real Journeys Limited	Accept	7.1.7
FS2760.67	2538.66	Real Journeys Limited	Accept	7.2.2
FS2760.68	2538.67	Real Journeys Limited	Accept in Part	7.2.4
FS2760.69	2538.68	Real Journeys Limited	Accept in Part	7.2.5
FS2760.70	2538.69	Real Journeys Limited	Accept in Part	7.2.5

Further Submission Number	Relevant Submission Number	Submitter	Commissioners' Recommendation	Reference in Report
FS2760.71	2538.70	Real Journeys Limited	Accept in part	7.3.14
FS2760.72	2538.71	Real Journeys Limited	Accept	7.3.15
FS2760.73	2538.72	Real Journeys Limited	Reject	7.3.16
FS2760.74	2538.73	Real Journeys Limited	Accept	7.3.19
FS2760.75	2538.74	Real Journeys Limited	Accept	7.3.19
FS2760.76	2538.75	Real Journeys Limited	Accept	7.3.21
FS2760.77	2538.76	Real Journeys Limited	Accept	8
FS2760.78	2538.77	Real Journeys Limited	Accept	9
FS2760.79	2538.78	Real Journeys Limited	Accept	9
FS2760.80	2538.79	Real Journeys Limited	Accept in Part	9
FS2760.81	2538.80	Real Journeys Limited	Accept	14
FS2760.82	2538.81	Real Journeys Limited	Accept	14
FS2760.83	2538.82	Real Journeys Limited	Reject	15
FS2760.84	2538.83	Real Journeys Limited	Accept in Part	2.4
FS2760.85	2538.84	Real Journeys Limited	Accept	18.3
FS2760.86	2538.85	Real Journeys Limited	Accept	18.4
FS2764.10	2078.4	Queenstown Central Limited	Accept in Part	12
FS2764.2	2339.5	Queenstown Central Limited	Accept in Part	10
FS2764.3	2518.6	Queenstown Central Limited	Accept in Part	3
FS2764.4	2151.9	Queenstown Central Limited	Accept in Part	7.1.6
FS2764.5	2408.1	Queenstown Central Limited	Reject	7.1.6
FS2764.6	2465.19	Queenstown Central Limited	Reject	7.1.6
FS2764.7	2465.21	Queenstown Central Limited	Accept	7.2.5
FS2764.8	2465.22	Queenstown Central Limited	Accept	7.2.5
FS2764.9	2586.10	Queenstown Central Limited	Accept	7.2.2
FS2772.6	2511.3	R Hadley	Accept in Part	3
FS2772.7	2511.4	R Hadley	Accept in part	5
FS2788.25	2492.34	Henley Downs Land Holdings Ltd	Accept	5.1
FS2788.26	2492.37	Henley Downs Land Holdings Ltd	Reject	5.2

Further Submission Number	Relevant Submission Number	Submitter	Commissioners' Recommendation	Reference in Report
FS2788.27	2465.10	Henley Downs Land Holdings Ltd	Accept in part	5.2
FS2788.28	2465.9	Henley Downs Land Holdings Ltd	Reject	5.2
FS2788.29	2465.13	Henley Downs Land Holdings Ltd	Accept in part	5.3
FS2788.30	2465.15	Henley Downs Land Holdings Ltd	Reject	5.4
FS2788.31	2465.19	Henley Downs Land Holdings Ltd	Reject	7.1.6
FS2788.32	2465.20	Henley Downs Land Holdings Ltd	Accept in Part	7.2.4
FS2788.33	2465.21	Henley Downs Land Holdings Ltd	Reject	7.2.5
FS2788.34	2465.22	Henley Downs Land Holdings Ltd	Reject	7.2.5
FS2788.35	2586.10	Henley Downs Land Holdings Ltd	Accept	7.2.2
FS2788.36	2586.11	Henley Downs Land Holdings Ltd	Reject	7.2.3
FS2788.37	2586.12	Henley Downs Land Holdings Ltd	Accept	7.2.4
FS2789.14	2492.3	Soho Ski Area Ltd and Blackmans Creek No.1 LP	Reject	3
FS2789.15	2492.4	Soho Ski Area Ltd and Blackmans Creek No.1 LP	Reject	3
FS2790.14	2492.3	Treble Cone Investments Ltd	Reject	3
FS2790.15	2492.4	Treble Cone Investments Ltd	Reject	3
FS2799.13	2448.14	Z Energy Ltd, BP Oil NZ Ltd, Mobil Oil NZ Ltd (the Oil Companies)	Reject	5.2
FS2799.14	2538.49	Z Energy Ltd, BP Oil NZ Ltd, Mobil Oil NZ Ltd (the Oil Companies)	Reject	5.2
FS2799.15	2538.59	Z Energy Ltd, BP Oil NZ Ltd, Mobil Oil NZ Ltd (the Oil Companies)	Reject	5.4
FS2799.16	2466.1	Z Energy Ltd, BP Oil NZ Ltd, Mobil Oil NZ Ltd (the Oil Companies)	Accept	3
FS2800.62	2462.11	Cardrona Alpine Resort Limited	Accept in part	2