## BEFORE THE HEARINGS PANEL FOR THE PROPOSED QUEENSTOWN LAKES DISTRICT PLAN

**IN THE MATTER** of the Resource Management Act 1991

AND

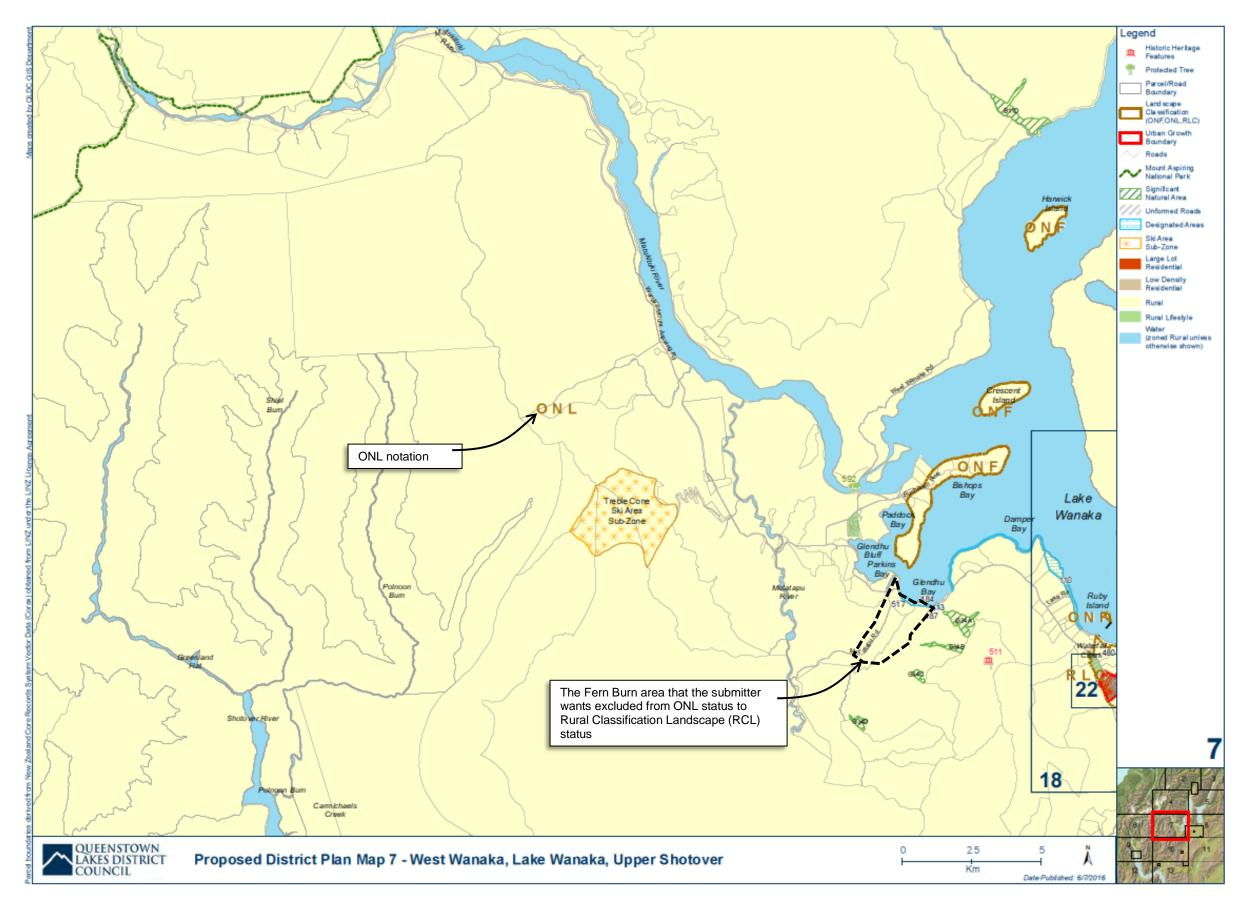
IN THE MATTER of Hearing Stream 12 Upper Clutha Mapping

## STATEMENT OF EVIDENCE OF ANDREW WILLIAM CRAIG ON BEHALF OF JOHN MAY

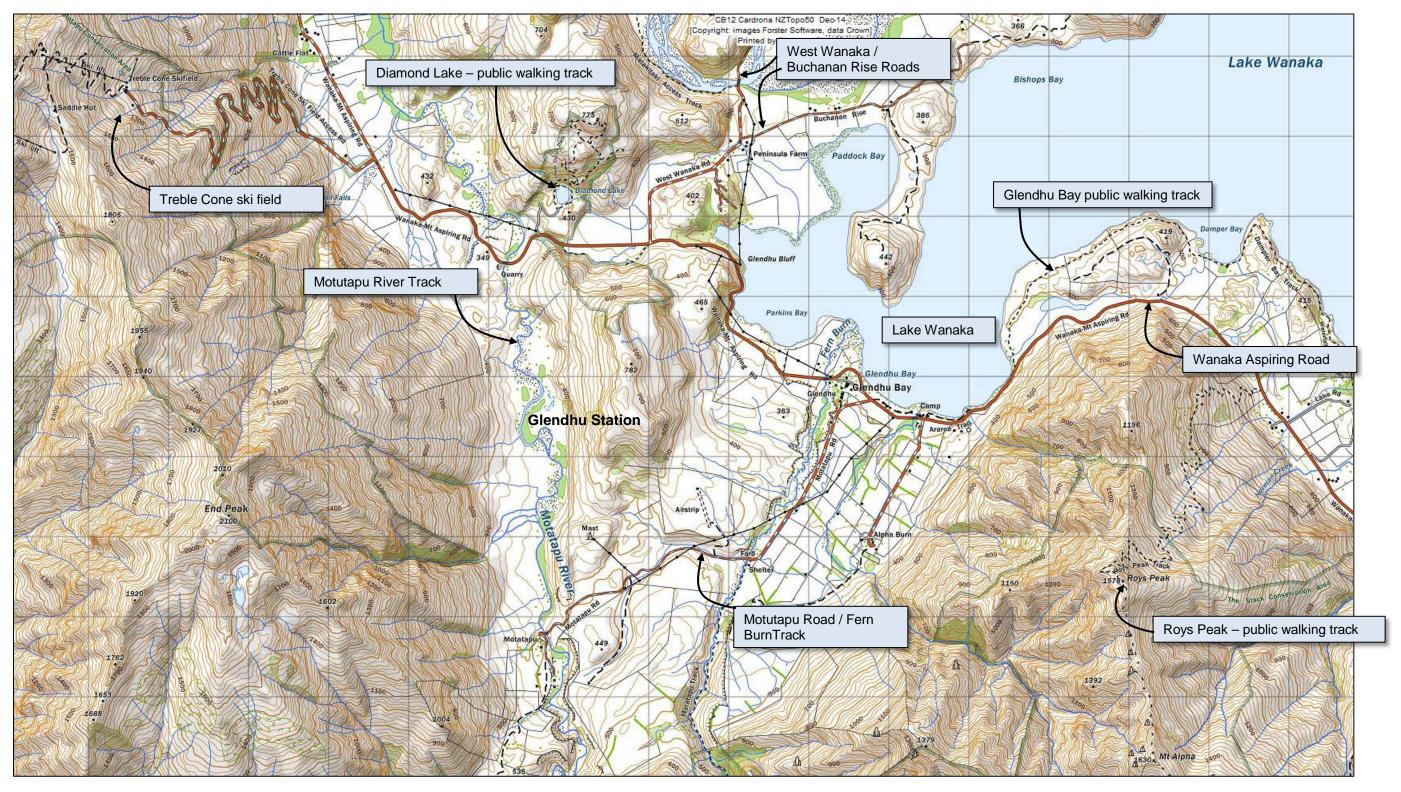
**FURTHER SUBMITTER 1094** 

LANDSCAPE – GRAPHIC ATTACHMENT


13 JUNE 2017



Planning Map 7 - Proposed District Plan showing the location and extent of the ONL overlay



**Map 1** Showing location of publically accessible vantage points in the vicinity of that part of the proposed Glendhu Station Zone where activity is concentrated.



Photograph 1 The prominent and visually coherent rôches moutonnées as viewed from Mr May's property at Emerald Bluffs. The proposed lodge area is understood to be located in the area enclosed by the arrows. Parkins Bay and Wanaka Aspiring Road is visible to the left.