Appendix E - A copy of the relevant parts of the decision

3 STRATEGIC DIRECTION



3.1 Purpose

This chapter sets out the over-arching strategic direction for the management of growth, land use and development in a manner that ensures sustainable management of the Queenstown Lakes District's special qualities:

- a. dramatic alpine landscapes free of inappropriate development;
- b. clean air and pristine water;
- c. vibrant and compact town centres;
- d. compact and connected settlements that encourage public transport, biking and walking;
- e. diverse, resilient, inclusive and connected communities;
- f. a district providing a variety of lifestyle choices;
- g. an innovative and diversifying economy based around a strong visitor industry;
- h. a unique and distinctive heritage;
- i. distinctive Ngāi Tahu values, rights and interests.

The following issues need to be addressed to enable the retention of these special qualities:

- a. Issue 1: Economic prosperity and equity, including strong and robust town centres, requires economic diversification to enable the social and economic wellbeing of people and communities.
- b. Issue 2: Growth pressure impacts on the functioning and sustainability of urban areas, and risks detracting from rural landscapes, particularly its outstanding landscapes.
- c. Issue 3: High growth rates can challenge the qualities that people value in their communities.
- d. Issue 4: The District's natural environment, particularly its outstanding landscapes, has intrinsic qualities and values worthy of protection in their own right, as well as offering significant economic value to the District.
- e. Issue 5: The design of developments and environments can either promote or weaken safety, health and social, economic and cultural wellbeing.
- f. Issue 6: Tangata Whenua status and values require recognition in the District Plan.

This chapter sets out the District Plan's strategic Objectives and Policies addressing these issues. High level objectives are elaborated on by more detailed objectives. Where these more detailed objectives relate to more than one higher level objective, this is noted in brackets after the objective. Because many of the policies in Chapter 3 implement more than one objective, they are grouped, and the relationship between individual policies and the relevant strategic objective(s) identified in brackets following each policy. The objectives and policies in this chapter are further elaborated on in Chapters 4 - 6. The principal role of Chapters 3 - 6 collectively is to provide direction for the more detailed provisions related to zones and specific topics contained elsewhere in the District Plan. In addition, they also provide guidance on what those more detailed provisions are seeking to achieve and are accordingly relevant to decisions made in the implementation of the Plan.

3.2 Strategic Objectives

3.2.1 The development of a prosperous, resilient and equitable economy in the District. (addresses Issue 1)

- 3.2.1.1 The significant socioeconomic benefits of well designed and appropriately located visitor industry facilities and services are realised across the District.
- 3.2.1.2 The Queenstown and Wanaka town centres¹ are the hubs of New Zealand's premier alpine visitor resorts and the District's economy.
- 3.2.1.3 The Frankton urban area functions as a commercial and industrial service centre, and provides community facilities, for the people of the Wakatipu Basin.
- 3.2.1.4 The key function of the commercial core of Three Parks is focused on large format retail development.
- 3.2.1.5 Local service and employment functions served by commercial centres and industrial areas outside of the Queenstown and Wanaka town centres ², Frankton and Three Parks, are sustained.
- 3.2.1.6 Diversification of the District's economic base and creation of employment opportunities through the development of innovative and sustainable enterprises.
- 3.2.1.7 Agricultural land uses consistent with the maintenance of the character of rural landscapes and significant nature conservation values are enabled. (also elaborates on SO 3.2.4 and 3.2.5 following)
- 3.2.1.8 Diversification of land use in rural areas beyond traditional activities, including farming, provided that the character of rural landscapes, significant nature conservation values and Ngāi Tahu values, interests and customary resources, are maintained. (also elaborates on S.O.3.2.5 following)
- 3.2.1.9 Infrastructure in the District that is operated, maintained, developed and upgraded efficiently and effectively to meet community needs and to maintain the quality of the environment. (also elaborates on S.O. 3.2.2 following)

¹ Defined by the extent of the Town Centre Zone in each case ² Defined by the extent of the Town Centre Zone in each case

3.2.2	Urban growth is managed in a strategic and integrated manner. (addresses Issue 2)			
	3.2.2.1	Urban development occurs in a logical manner so as to:		
		a. promote a compact, well designed and integrated urban form;		
		b. build on historical urban settlement patterns;		
		c. achieve a built environment that provides desirable, healthy and safe places to live, work and play;		
		d. minimise the natural hazard risk, taking into account the predicted effects of climate change;		
		e. protect the District's rural landscapes from sporadic and sprawling development;		
		f. ensure a mix of housing opportunities including access to housing that is more affordable for residents to live in;		
		g. contain a high quality network of open spaces and community facilities; and.		
		h. be integrated with existing, and planned future, infrastructure.		
		(also elaborates on S.O. 3.2.3, 3.2.5 and 3.2.6 following)		
	3.2.3.1	ual communities. (addresses Issues 3 and 5) The District's important historic heritage values are protected by ensuring development is sympathetic to those values.		
3.2.4	The distinctive natural environments and ecosystems of the District are protected. (addresses Issue 4)			
	3.2.4.1	Development and land uses that sustain or enhance the life-supporting capacity of air, water, soil and ecosystems, and maintain indigenous biodiversity.		
	3.2.4.2	The spread of wilding exotic vegetation is avoided.		
	3.2.4.3	The natural character of the beds and margins of the District's lakes, rivers and wetlands is preserved or enhanced.		
	3.2.4.4	The water quality and functions of the District's lakes, rivers and wetlands are maintained or enhanced.		
	3.2.4.5	Public access to the natural environment is maintained or enhanced.		

3.2.5		The retention of the District's distinctive landscapes. (addresses Issues 2 and 4)		
	3.2.5.1	The landscape and visual amenity values and the natural character of Outstanding Natural Landscapes and Outstanding Natural Features are protected from adverse effects of subdivision, use and development that are more than minor and/or not temporary in duration.		
	3.2.5.2	The rural character and visual amenity values in identified Rural Character Landscapes are maintained or enhanced by directing new subdivision, use or development to occur in those areas that have the potential to absorb change without materially detracting from those values.		
3.2.6	The District's residents and communities are able to provide for their social, cultural and economic wellbeing and their health and safety. (addresses Issues 1 and 6)			
3.2.7	The partnership between Council and Ng ā i Tahu is nurtured. (addresses Issue 6).			
	3.2.7.1	Ngāi Tahu values, interests and customary resources, including taonga species and habitats, and wahi tupuna, are protected.		
	3.2.7.2	The expression of kaitiakitanga is enabled by providing for meaningful collaboration with Ngāi Tahu in resource management decision making and implementation.		

3.3 Strategic Policies

Visitor Industry

3.3.1 Make provision for the visitor industry to maintain and enhance attractions, facilities and services within the Queenstown and Wanaka town centre areas and elsewhere within the District's urban areas and settlements at locations where this is consistent with objectives and policies for the relevant zone. (relevant to S.O. 3.2.1.1 and 3.2.1.2)

Town Centres and other Commercial and Industrial Areas

3.3.2 Provide a planning framework for the Queenstown and Wanaka town centres that enables quality development and enhancement of the centres as the key commercial, civic and cultural hubs of the District, building on their existing functions and strengths. (relevant to S.O. 3.2.1.2)

3.3.3 Avoid commercial zoning that could undermine the role of the Queenstown and Wanaka town centres as the primary focus for the District's economic activity. (relevant to S.O. 3.2.1.2) 3.3.4 Provide a planning framework for the Frankton urban area that facilitates the integration of the various development nodes. (relevant to S.O. 3.2.1.3) 3.3.5 Recognise that Queenstown Airport makes an important contribution to the prosperity and resilience of the District. (relevant to S.O. 3.2.1.3) 3.3.6 Avoid additional commercial zoning that will undermine the function and viability of the Frankton commercial areas as the key service centre for the Wakatipu Basin, or which will undermine increasing integration between those areas and the industrial and residential areas of Frankton. (relevant to S.O. 3.2.1.3) 3.3.7 Provide a planning framework for the commercial core of Three Parks that enables large format retail development. (relevant to S.O. 3.2.1.4) 3.3.8 Avoid non-industrial activities not ancillary to industrial activities occurring within areas zoned for industrial activities. (relevant to S.O. 3.2.1.3 and 3.2.1.5) 3.3.9 Support the role township commercial precincts and local shopping centres fulfil in serving local needs by enabling commercial development that is appropriately sized for that purpose. (relevant to S.O. 3.2.1.5) 3.3.10 Avoid commercial rezoning that would undermine the key local service and employment function role that the centres outside of the Queenstown and Wanaka town centres, Frankton and Three Parks fulfil. (relevant to S.O. 3.2.1.5) 3.3.11 Provide for a wide variety of activities and sufficient capacity within commercially zoned land to accommodate business growth and diversification. (relevant to S.O. 3.2.1.1, 3.2.1.2, 3.2.1.5, 3.2.1.6 and 3.2.1.9) Climate Change 3.3.12 Encourage economic activity to adapt to and recognise opportunities and risks associated with climate change. Urban Development Apply Urban Growth Boundaries (UGBs) around the urban areas in the Wakatipu Basin (including Jack's Point), Wanaka and 3.3.13 Lake Hawea Township. (relevant to S.O. 3.2.2.1) 3.3.14 Apply provisions that enable urban development within the UGBs and avoid urban development outside of the UGBs. (relevant to S.O. 3.2.1.8, 3.2.2.1, 3.2.3.1, 3.2.5.1 and 3.2.5.2) 3.3.15 Locate urban development of the settlements where no UGB is provided within the land zoned for that purpose. (relevant to S.O. 3.2.1.8, 3.2.2.1, 3.2.3.1, 3.2.5.1 and 3.2.5.2) Heritage Identify heritage items and ensure they are protected from inappropriate development. (relevant to S.O. 3.2.2.1, and 3.2.3.1) 3.3.16

Natural Environment

- 3.3.17 Identify areas of significant indigenous vegetation and significant habitats of indigenous fauna, as Significant Natural Areas on the District Plan maps (SNAs). (relevant to S.O. 3.2.1.7, 3.2.1.8, 3.2.4.1, 3.2.4.3 and 3.2.4.4)
- 3.3.18 Protect SNAs from significant adverse effects and ensure enhanced indigenous biodiversity outcomes to the extent that other adverse effects on SNAs cannot be avoided or remedied. (relevant to S.O. 3.2.1.7, 3.2.1.8, 3.2.4.1, 3.2.1.2, 3.2.4.3 and 3.2.4.4)
- 3.3.19 Manage subdivision and / or development that may have adverse effects on the natural character and nature conservation values of the District's lakes, rivers, wetlands and their beds and margins so that their life-supporting capacity and natural character is maintained or enhanced. (relevant to S.O. 3.2.1.8, 3.2.4.1, 3.2.4.3, 3.2.4.4, 3.2.5.1 and 3.2.5.2)

Rural Activities

- 3.3.20 Enable continuation of existing farming activities and evolving forms of agricultural land use in rural areas except where those activities conflict with significant nature conservation values or degrade the existing character of rural landscapes. (relevant to S.O. 3.2.1.7, 3.2.5.1 and 3.2.5.2)
- 3.3.21 Recognise that commercial recreation and tourism related activities seeking to locate within the Rural Zone may be appropriate where these activities enhance the appreciation of landscapes, and on the basis they would protect, maintain or enhance landscape quality, character and visual amenity values. (relevant to S.O. 3.2.1.1, 3.2.1.8, 3.2.5.1 and 3.2.5.2)
- 3.3.22 Provide for rural living opportunities in areas identified on the District Plan maps as appropriate for rural living developments. (relevant to S.O. 3.2.1.7, 3.2.5.1 and 3.2.5.2)
- 3.3.23 Identify areas on the District Plan maps that are not within Outstanding Natural Landscapes or Outstanding Natural Features and that cannot absorb further change, and avoid residential development in those areas. (relevant to S.O. 3.2.1.8 and 3.2.5.2)
- 3.3.24 Ensure that cumulative effects of new subdivision and development for the purposes of rural living does not result in the alteration of the character of the rural environment to the point where the area is no longer rural in character. (relevant to S.O. 3.2.1.8, 3.2.5.1 and 3.2.5.2)
- 3.3.25 Provide for non-residential development with a functional need to locate in the rural environment, including regionally significant infrastructure where applicable, through a planning framework that recognises its locational constraints, while ensuring maintenance and enhancement of the rural environment. (relevant to S.O. 3.2.1.8, 3.2.1.9 3.2.5.1 and 3.2.5.2)
- 3.3.26 That subdivision and / or development be designed in accordance with best practice land use management so as to avoid or minimise adverse effects on the water quality of lakes, rivers and wetlands in the District. (relevant to S.O. 3.2.1.8, 3.2.4.1 and 3.2.4.3)
- 3.3.27 Prohibit the planting of identified exotic vegetation with the potential to spread and naturalise unless spread can be acceptably managed for the life of the planting. (relevant to S.O.3.2.4.2)
- 3.3.28 Seek opportunities to provide public access to the natural environment at the time of plan change, subdivision or development. (relevant to S.O.3.2.4.6)

Landscapes

3.3.29	Identify the District's Outstanding Natural Landscapes and Outstanding Natural Features on the District Plan maps. (relevant to S.O.3.2.5.1)		
3.3.30	Avoid adverse effects on the landscape and visual amenity values and natural character of the District's Outstanding Natural Landscapes and Outstanding Natural Features that are more than minor and or not temporary in duration. (relevant to S.O.3.2.5.1)		
3.3.31	Identify the District's Rural Character Landscapes on the District Plan maps. (relevant to S.O.3.2.5.2)		
3.3.32	Only allow further land use change in areas of the Rural Character Landscapes able to absorb that change and limit the extent of any change so that landscape character and visual amenity values are not materially degraded. (relevant to S.O. 3.2.19 and 3.2.5.2)		
Cultural Environment			
3.3.33	Avoid significant adverse effects on wāhi tūpuna within the District. (relevant to S.O.3.2.7.1)		
3.3.34	Avoid remedy or mitigate other adverse effects on wāhi tūpuna within the District. (relevant to S.O.3.2.7.1)		
3.3.35	Manage wāhi tūpuna within the District, including taonga species and habitats, in a culturally appropriate manner through early consultation and involvement of relevant iwi or hapū. (relevant to S.O.3.2.7.1 and 3.2.7.2)		

3-8

QUEENSTOWN LAKES DISTRICT COUNCIL

Hearing of Submissions on Proposed District Plan Report 3 Report and Recommendations of Independent Commissioners Regarding Chapter 3, Chapter 4 and Chapter 6

> <u>Commissioners</u> Denis Nugent (Chair) Lyal Cocks Cath Gilmour Trevor Robinson Mark St Clair

PART B - CHAPTER 3

2. OVERVIEW/HIGHER LEVEL PROVISIONS

66. As notified, Chapter 3 contained a Statement of Purpose (in 3.1) and then seven subsections (3.2.1-3.2.7 inclusive) each with its own "goal", one or more objectives under the specified goal and in most but not all cases, one or more policies to achieve the stated objective. The specified goals are as follows:

"3.2.1 Goal	Develop a prosperous, resilient and equitable economy;
3.2.2 Goal	The strategic and integrated management of urban growth;
3.2.3 Goal	A quality built environment taking into account the character of individual communities;
3.2.4 Goal	The protection of our natural environment and ecosystems;
3.2.5 Goal	Our distinctive landscapes are protected from inappropriate development;
3.2.6 Goal	Enable a safe and healthy community that is strong, diverse and inclusive for all people.
3.2.7 Goal	Council will act in accordance with the principles of the Treaty of Waitangi and in partnership with Ngāi Tahu."

- 67. The initial question which requires determination is whether there should be a strategic chapter at all. UCES¹²⁵ sought that some aspects be shifted out of Chapter 3 into other chapters, but otherwise that the entire chapter should be deleted. We note in passing that in terms of collective scope, this submission would put virtually all relief between Chapter 3 as notified and having no strategic chapter, within scope.
- 68. As Mr Haworth explained it to us, the UCES submission forms part of a more general position on the part of the Society that, with some specified changes, the format and context of the ODP should remain unchanged. At the core of his argument, Mr Haworth contended that the ODP was generally working well and should simply be rolled over, certainly as regards the management of the rural issues of interest to UCES. He appeared to put this in part on the basis of the character of the PDP process as a review of the ODP and in part on his own, and UCES's, experience of the ODP in operation. He referred specifically, however, to a Council's monitoring report¹²⁶, quoting it to the effect that "Council should consider carefully before setting about any comprehensive overhaul".
- 69. We note that the quotations Mr Haworth extracted from the 2009 monitoring report were somewhat selective. He omitted mention of what was described¹²⁷ as the major qualification, a concern that the Plan may not be effective in avoiding cumulative adverse effects on the landscape and in preventing urban style expansion in some areas.
- 70. Nor do we think there is anything in this being a *'review'* of the ODP. The discretion conferred by section 79 is wide, and in this case the Council has considered whether changes are required and determined that a different approach, employing a greater degree of strategic direction, is needed. That said, where submissions (such as those of UCES) seek reversion to the

¹²⁵ Submission 145: Opposed in FS1162, FS1254, FS1313

¹²⁶ District Plan Monitoring Report: Monitoring the Effectiveness and Efficiency of the Rural General Zone, QLDC April 2009

¹²⁷ At page 3

structure and/or content of the ODP, section 32 requires that we consider that as a possible alternative to be recommended.

- 71. In that regard, Mr Haworth also drew attention to the increased complexity of management of rural subdivision and development which, under the PDP as notified, is split between Chapter 3, Chapter 6 and Chapter 21. He also criticised the content of those provisions which provided, as he saw it, a weakening of the ability to protect landscape values in the rural environment, but we regard that as a different point, which needs to be addressed in relation to the provisions of the respective chapters.
- 72. While there is much that can be learned from the decisions that gave rise to the ODP, equally, it needs to be recognised that those decisions are now more than 15 years old. The evidence of the Council on the extent of growth in the District over that period is clear. While the Environment Court remarked on those trends in its 1999 decision, particularly in the Wakatipu Basin, the District is now significantly further along the continuum towards an optimal level of development (some might say it is already sub-optimal in some locations). Mr Haworth himself contended that there is more pressure on the ONLs of the District.
- 73. Case law has also advanced. The Supreme Court's decision in *King Salmon* in particular, provides us with guidance that was not available to the Environment Court in 1999.
- 74. Lastly, the jurisdiction of the Environment Court was constrained by the document that was the result of Council decisions, and the scope of the appeals before it. We do not know if the Environment Court would have entertained a strategic directions chapter in 1999. It does not appear to have had that option available to it, and the Court's decisions do not record any party as having sought that outcome.
- 75. We also accept Mr Paetz's evidence that there is a need for a greater level of strategic direction than the ODP provided to address the challenging issues faced by the District¹²⁸.
- 76. In summary, we do not recommend complete deletion of Chapter 3 as sought by UCES. While, as will be seen from the discussion following, there are a number of aspects of Chapter 3 that might be pared back, we think there is value in stating strategic objectives and policies that might be fleshed out by the balance of the PDP. Put in section 32 terms, we believe that this is the most appropriate way to achieve the purpose of the Act in this District at this time. Similarly, while we do not recommend complete substitution of the ODP for the existing strategic chapters, there are aspects of the ODP that can usefully be incorporated into the strategic chapters (including Chapter 3). We discuss which aspects in the body of our report.
- 77. If Chapter 3 is to be retained, as we would recommend, the next question is whether its structuring is appropriate. Queenstown Park Limited¹²⁹ sought that the strategic direction section be revised "so that the objectives and policies are effects based, and provide a forward focussed, strategic management approach". Those two elements might arguably be seen as mutually contradictory, but the second half of that relief supports a view that we would agree with, that there needs to be a focus on whether what is provided is indeed forward looking and genuinely 'strategic'. Put another way, the guidance it provides needs to be pitched at a high level, and not focus on minutiae.

¹²⁸ Most of the other planners who gave evidence appeared to take the desirability of having one or more 'strategic' chapters as a given. Mr Tim Williams, however, explicitly supported the concept of having higher order provisions (at paragraph 10 of his evidence).

¹²⁹ Submission 806

- 78. In terms of general structuring, the submission of Real Journeys Limited¹³⁰ that provisions should be deleted where they duplicate or repeat other provisions might be noted. We agree that where provisions are duplicated, that duplication should generally be removed. The challenge is of course to identify where that has occurred.
- 79. The telecommunication companies¹³¹ sought that the relationship of the goals, objectives and policies with the other Chapters of the Plan be defined and that the goals be deleted but retained as titles. Another variation on the same theme was provided by Darby Planning LP¹³², which sought that the goals be deleted and incorporated into the relevant objective.
- 80. Remarkables Park Limited¹³³ and Queenstown Park Limited¹³⁴ also sought deletion of the goal statements "to remove confusion as to their status and relationship to objectives and policies".
- 81. We think that the starting point when looking at the structuring of Chapter 3, both internally and with respect to the balance of the PDP, is to decide what the goals are, and what purpose they serve. When counsel for the Council opened the hearing on 7 March 2016, he suggested that the goals were a mixture of objectives and issues, or alternatively a mixture of issues and anticipated environmental results. Consistent with that view, in his reply evidence, Mr Paetz stated:

"The goals are more than the description of an issue, having the aspirational nature of an objective."

- 82. He opposed, however, relabelling them as objectives as that would potentially create structural confusion with objectives sitting under objectives. In Mr Paetz's view, the use of the term "goal" is commonly understood by lay people and he saw no particular problem with retaining them as is.
- 83. We do not concur.
- 84. As Mr Paetz noted, lay people have a reasonably clear understanding what a goal is. However, as counsel for Darby Planning LP pointed out to us, that understanding is that a goal is an objective (and vice versa)¹³⁵. It is inherently unsatisfactory to have quasi-objectives with no certainty as their role in the implementation of the PDP. Objectives have a particular role in a District Plan. Other provisions are tested under section 32 as to whether they are the most appropriate way to achieve the objectives. As Mr Chris Ferguson¹³⁶ noted, they also have a particular legal significance under section 104D of the Act. Accordingly, it is important to know what is an objective and what is not. We recommend that the goals not remain stated as *'goals'*.

¹³⁰ Submission 621

¹³¹ Submissions 179, 191, 781: Opposed in FS1132; Supported in FS1121

¹³² Submission 608: Opposed in FS1034

¹³³ Submission 807

¹³⁴ Submission 806

¹³⁵ *Ngati Kahungunu Iwi Inc v Hawkes Bay Regional Council* [2015] NZEnvC50 at [42] citing the Concise Oxford Dictionary

¹³⁶ Planning witness appearing for Darby Planning LP, Soho Ski Area Ltd, Treble Cove Investors, Hansen Family Partnership

- 85. There appear to be at least four alternative options. They could be deleted or alternatively converted to titles for the respective subsections, as the telecommunication submitters suggest. The problem with the goals framed as titles is that they would then add little value and would not reflect the process by which the objectives and policies were developed, which as we understand it from the evidence of Council, reflected those goals.
- 86. That would be still more the case if they were simply deleted, as Remarkables Park Ltd and Queenstown Park Ltd seek.
- 87. They could be incorporated into the objectives, as Darby Planning LP suggests. That would preserve the work that went into their formulation, but the submission does not identify how exactly the objectives should be revised to achieve that result¹³⁷.
- 88. Logically there are two ways in which the goals might be incorporated into the objectives. The first is if the wording of the goals were melded with that of the existing objectives. We see considerable difficulties with that course. On some topics, there are a number of objectives that relate back to a single goal. In other cases, a single objective is related to more than one goal. It is not clear to us how the exercise could be undertaken without considerable duplication, and possibly an unsatisfactory level of confusion.
- 89. The alternative is to reframe the 'goals' as higher-level objectives, each with one or more focused objectives explicitly stated to be expanding on the higher-level objective. This avoids the problem of excessive duplication noted above, and the fact that some of the existing objectives relate back to more than one 'goal' can be addressed by appropriate cross-referencing. It also addresses the problem Mr Paetz identified of potential confusion with objectives under objectives. We recommend this approach be adopted and Chapter 3 be restructured accordingly. We will discuss the wording of each goal/higher-level objective below.
- 90. One problem of expressing the goals as higher-level objectives is that they fail to express the issues the strategic objectives seek to address¹³⁸. The result is something of a leap in logic; the high-level objectives come 'out of the blue' with little connection back to the special qualities identified in section 3.1.
- 91. The reality is, as the section 32 report for this aspect of the Plan makes clear¹³⁹, that the 'goals' were themselves derived from a series of issues, worded as follows:
 - *"1. Economic prosperity and equity, including strong and robust town centres;*
 - 2. Growth pressures impacting on the functionality and sustainability of urban areas, and risking detracting from rural landscapes;
 - 3. High growth rates can challenge the qualities that people value in their communities;
 - 4. Quality of the natural environment and ecosystems;
 - 5. The District's outstanding landscapes offer both significant intrinsic and economic value for the District and are potentially at threat of degradation given the District's high rates of growth;
 - 6. While median household incomes in the District are relatively high, there is significant variation in economic wellbeing. Many residents earn relatively low wages, and the cost of living in the district is high housing costs, heating in winter, and transport. This affects the social and

¹³⁷ Mr Chris Ferguson, giving planning evidence on the point, supported this relief (see his paragraph 109) but similarly did not provide us with revised objectives illustrating how this might be done.

¹³⁸ A role both counsel for the Council and Mr Paetz identified, the goals as having, as above.

¹³⁹ Section 32 Evaluation Report – Strategic Direction at pages 5-11

economic wellbeing of some existing residents and also reduces the economic competitiveness of the District and its ability to maximise productivity. The design of developments and environments can either promote or deter safety and health and fitness.

- 7. Tangata whenua status and values require recognition in the District Plan, both intrinsically in the spirit of partnership (Treaty of Waitangi), but also under Statutes;"
- 92. These issues have their faults. There is an undesirable level of duplication between them. The fourth issue is not framed as an issue. The sixth issue is in fact two discrete points, the first of which, as well as being extremely discursive, is actually an aspect of the first issue.
- 93. Even given these various faults, however, we consider a modified version of the section 32 report issues would add value as part of the background information in Section 3.1, explaining the link between the special qualities it identifies and the objectives set out in Section 3.2. Unlike the objectives, the issues have no legal status or significance and we regard them as merely clarifying the revised higher-level objectives by capturing part of what was previously stated in the 'goals'.
- 94. We will revert to how the *'issues'* might be expressed in the context of our more detailed discussion of Section 3.1.
- 95. More generally in relation to the structuring of Chapter 3, we have formed the view that the overlaps between goals, and the separation of each subsection of Chapter 3 into a goal, followed by one or more objectives, with many of those objectives in turn having policies specific to that objective, has created a significant level of duplication across the chapter. In our view, this duplication needs to be addressed.
- 96. We are also concerned that there has been a lack of rigour in what has been regarded as *'strategic'*, which has in turn invited suggestions from some submitters that Chapter 3 ought to be expanded still further ¹⁴⁰.
- 97. We recommend that the best way to approach the matter is to collect together the strategic objectives in one section and the strategic policies in a separate section of Chapter 3. Objectives and policies duplicating one another are then no longer required and can be deleted.
- 98. It is recognised that it is still important to retain the link between objectives and policies, but this can be done by insertion of internal cross referencing. As previously discussed, we consider it is helpful to set out the issues that have generated the higher-level objectives, and we suggest a similar cross referencing approach to the links between the issues and the higher-level objectives. The revised PDP Chapter 3 attached to this report shows how we suggest this might best be done.
- 99. We also concur with the suggestion in the telecommunication submissions that there is a need for clarification as to the relationship between Chapter 3 and the balance of the PDP initially, and then the relationship of Part Two¹⁴¹ with the balance of the Plan. The apparent intent (as set out in Mr Paetz's Section 42A Report) is that they should operate as a hierarchy with

¹⁴⁰ Counsel for DJ and EJ Cassells, Bulling Family and M Lynch and Friends of Wakatipu Gardens and Reserves for instance suggested to us that this was required to provide balance

¹⁴¹ Comprising Chapters 3-6 inclusive

Chapter 3 at the apex, but the PDP does not actually say that. The potential confusion is enhanced by the fact that the ODP was drafted with the opposite intent¹⁴².

100. The last paragraph of Section 3.1 is the logical place for such guidance. Mr Chris Ferguson¹⁴³ suggested we might utilise a similar paragraph to that which the independent Hearing Panel for the Replacement Christchurch District Plan approved – stating explicitly that Chapter 3 has primacy over all other objectives and policies in the PDP, which must be consistent with it. That wording, however, reflected the unique process involved there, with the Strategic Directions Chapter released before finalisation of the balance of the Plan, and we think a more tailored position is required for the PDP to recognise that we are recommending revisions to the whole of Stage 1 of the PDP to achieve an integrated end product. Combining this concept with the need to explain the structure of the revised chapter, we recommend that it be amended to read as follows:

"This Chapter sets out the District Plan's high-level objectives and policies addressing these issues. High level objectives are elaborated on by more detailed objectives. Where these more detailed objectives relate to more than one higher level objective, this is noted in brackets after the objective. Because many of the policies in Chapter 3 implement more than one objective, they are grouped, and the relationship between individual policies and the relevant strategic objective(s) identified in brackets following each policy. The objectives and policies are further elaborated on in Chapters 4-6. The principal role of Chapters 3-6 collectively is to provide the direction for the more detailed provisions related to zones and specific topics contained elsewhere in the District Plan. In addition, they also provide guidance on what those more detailed provisions are seeking to achieve, and are accordingly relevant to decisions made in the implementation of the Plan."

2.1. Section 3.1 - Purpose

- 101. With the exception of clarification of the relationship between the different elements of Chapter 3 and the balance of the PDP, as above, the submissions seeking amendments to the Statement of Purpose in Section 3.1¹⁴⁴ appear to be seeking to incorporate their particular aspirations as to what might occur in future, rather than stating the special qualities the District currently has, which is what Section 3.1 sets out to do. Accordingly, we do not recommend any change to the balance of Section 3.1.
- 102. We note that the amendments sought in Submission 810 was withdrawn when the submitter appeared at the Stream 1A hearing.
- 103. To provide the link between the specified special qualities and the high-level objectives in Section 3.2, we recommend the issues set out in the section 32 report be amended.
- 104. As discussed above, the sixth issue is effectively two issues with the first part an overly discursive aspect of the first issue. Looking both at the first part of sixth issue and the explanation of it in the section 32 report, the key point being made is that not all residents are able to provide for their social economic wellbeing due to a low wage structure and a high cost of living. The concept of an equitable economy in the first issue captures some of those issues,

¹⁴² C180/99 at [126]

¹⁴³ Planning witness for Darby Planning LP

¹⁴⁴ Submission 238: Opposed in FS1107, FS1157, FS1226, FS1234, FS1239, FS1241, FS1242, FS1248, FS1299; and Submission 598: Supported in FS1287

but it also suggests a need to highlight both the need for greater diversification of the economy¹⁴⁵ and for enhanced social and economic prosperity.

- 105. The second, fourth and fifth issues refer variously to rural landscapes, the natural environment and outstanding landscapes. There is significant overlap between these elements. The outstanding landscapes of the District are generally rural landscapes. They are also part of the natural environment. The fourth issue also separates ecosystems from the natural environment when in reality, ecosystems are part of the natural environment. It is also not framed as an issue. Clearly outstanding landscapes require emphasis, given the national importance placed on their protection, but we recommend these three issues be collapsed into two.
- 106. Lastly, the reference to the reasons why Tangata Whenua status and values require recognition is unnecessary in the statement of an issue and can be deleted without losing the essential point.
- 107. In summary, we recommend that the following text be inserted into Section 3.1 to provide the linkage to the objectives and clarification we consider is necessary:
 - a. "Issue 1: Economic prosperity and equity, including strong and robust town centres, requires economic diversification to enable the social and economic wellbeing of people and communities.
 - b. Issue 2: Growth pressure impacts on the functioning and sustainability of urban areas, and risks detracting from rural landscapes, particularly its outstanding landscapes.
 - c. Issue 3: High growth rates can challenge the qualities that people value in their communities.
 - d. Issue 4: The District's natural environment, particularly its outstanding landscapes, has intrinsic qualities and values worthy of protection in their own right, as well as offering significant economic value to the District.
 - e. Issue 5: The design of developments and environments can either promote or weaken safety, health and social, economic and cultural wellbeing.
 - f. Issue 6: Tangata Whenua status and values require recognition in the District Plan."

2.2. Section 3.2.1 – Goal – Economic Development

108. The goal for this subsection is currently worded:

"Develop a prosperous, resilient and equitable economy".

- 109. Submissions specifically on this first goal (apart from those supporting it in its current form) sought variously that it be amended by a specific reference to establishment of education and research facilities¹⁴⁶ and that the word *"equitable"* be deleted¹⁴⁷.
- 110. As part of UCES's more general opposition to Chapter 3, Mr Haworth opposed Goal 1 on the basis that it was not required because the economy was already flourishing, and elevating recognition of the economy conflicted with the emphasis given to the importance of protecting the environment in a manner that is likely to threaten landscape protection.

¹⁴⁵ Submission 115 sought that the first goal refer specifically to establishment of education and research facilities to generate high end jobs which we regard as an example of economic diversification

¹⁴⁶ Submission 115

¹⁴⁷ Submission 806

- 111. Mr Paetz did not recommend any amendment to this goal.
- 112. The RPS contains no over-arching objective related to the economy that bears upon how this goal is expressed. We should note, however, Policy 1.1.2 of the Proposed RPS which reads:

"Provide for the economic wellbeing of Otago's people and communities by enabling the use and development of natural and physical resources only if the adverse effects of those activities on the environment can be managed to give effect to the objectives and policies of the Regional Policy Statement."

- 113. This is in the context of an objective¹⁴⁸ focussing on integrated management of resources to support the wellbeing of people and communities.
- 114. If the restructuring we have recommended is accepted, so that each goal is expressed as a high-level objective expanded by more focussed objectives, we believe that the concerns underlying the submissions on this goal would largely be addressed. Thus, if Goal 1 has what is currently Objective 3.2.1.3 under and expanding it, the Plan will recognise the diversification that Submission 115 seeks, albeit more generally than just with reference to education and research facilities.
- 115. Similarly, while we can understand the concern underlying Submission 806, that reference to equity could be read a number of different ways, provision of a series of more focused objectives to flesh out this goal assists in providing clarity.
- 116. We do not accept Mr Haworth's contentions either that a high-level objective focussing on economic wellbeing is unnecessary or that it threatens environmental values, including landscape values. The evidence we heard, in particular from Mr Cole¹⁴⁹, indicates to us that economic prosperity (and social wellbeing) are not universally enjoyed in the District. We also intend to ensure that it is clear in the more detailed provisions expanding on this broad high-level objective that while important, economic objectives are not intended to be pursued without regard for the environment (reflecting the emphasis in the Proposed RPS quoted above).
- 117. In summary, therefore, the only amendments we recommend to the wording of Section 3.2.1 are to express it as an objective and to be clear that it is the economy of this district which is the focus, as follows:

"The development of a prosperous, resilient and equitable economy in the District."

118. We consider a higher-level objective to this effect is the most appropriate way to achieve the purpose of the Act.

2.3. Section 3.2.1 – Objectives – Economic Development

119. As notified, Section 3.2.1 had five separate objectives. The first two (3.2.1.1 and 3.2.1.2) focus on the economic contribution of central business areas of Queenstown and Wanaka and the commercial and industrial areas outside those areas respectively. The other three objectives focus on broader aspects of the economy.

¹⁴⁸ Proposed RPS Objective 1.1

¹⁴⁹ For Queenstown Lakes Community Housing Trust.

- 120. A common feature of each of the objectives in Section 3.2.1 is that they commence with a verb: recognise, develop and sustain; enable; recognise; maintain and promote.
- 121. Nor is Section 3.2.1 alone in this. This appears to be the drafting style employed throughout Chapters 3, 4 and 6 (and beyond). Moreover, submitters have sought to fit in with that drafting style, with the result that almost without exception, the amendments sought by submitters to objectives would be framed in a similar way¹⁵⁰.
- 122. We identified at the outset an issue with objectives drafted in this way. Put simply, they are not objectives because they do not identify "an end state of affairs to which the drafters of the document aspire"¹⁵¹.
- 123. Rather, by commencing with a verb, they read more like a policy a course of action¹⁵² (to achieve an objective).
- 124. We discussed the proper formulation of objectives initially with Mr Paetz and then with virtually every other planning witness who appeared in front of us. All agreed that a properly framed objective needed to state an environmental end point or outcome (consistent with the *Ngati Kahungunu* case just noted). At our request, Mr Paetz and his colleague Mr Barr (responsible for Chapter 6) produced revised objectives for Chapters 3, 4 and 6, reframing the notified objectives to state an environmental end point or outcome. Counsel for the Council filed a memorandum dated 18 March 2016 producing the objectives of Chapters 3, 4 and 6 reframed along the lines above. As previously noted, the Chair directed that the Council's memorandum be circulated to all parties who had appeared before us (and those who were yet to do so) to provide an opportunity for comment.
- 125. We note that because the task undertaken by Mr Paetz and Mr Barr was merely to reframe the existing objectives in a manner that explicitly stated an environmental end point or outcome, rather than (as previously) just implying it, we do not regard this is a scope issue¹⁵³, or as necessitating (to the extent we accepted those amendments) extensive evaluation under section 32.
- 126. Similarly, to the extent that submitters sought changes to objectives, applying the drafting style of the notified plan, we do not regard it as a scope issue to reframe the relief sought so as to express objectives so that they identify an environmental end point or outcome. We have read all submissions seeking amendments to objectives on that basis.
- 127. As notified, Objective 3.2.1.1 read:

"Recognise, develop and sustain the Queenstown and Wanaka central business areas as the hubs of New Zealand's premier alpine resorts and the Districts economy."

128. The version of this objective ultimately recommended by Mr Paetz and attached to counsel's 18 March 2016 Memorandum read:

¹⁵⁰ Submission 761 (Orfel Ltd) was a notable exception in this regard, noting that a number of Chapter 3 objectives are stated as policies, and seeking that they be reframed as aspirational outcomes to be achieved.

¹⁵¹ Ngati Kahungunu Iwi Incorporated v Hawkes Bay Regional Council [2015] NZEnvC50 at [42]

¹⁵² Auckland Regional Council v North Shore City Council CA29/95 at page 10

¹⁵³ Quite apart from the scope provided by Submission 761 for a number of the '*objectives*' in issue.

"The Queenstown and Wanaka town centres are the hubs of New Zealand's premier alpine resorts and the District's economy."

- 129. We think that substituting reference to Queenstown and Wanaka town centres is preferable to referring to their "central business areas" because of the lack of clarity as to the limits of what the latter might actually refer to. Although the evidence of Dr McDermott for the Council suggested that he had a broader focus, the advantage of referring to town centres is because the PDP maps identify the Town Centre zones in each case. Mr Paetz agreed that a footnote might usefully confirm that link, and we recommend insertion of a suitably worded footnote.
- 130. NZIA suggested that rather than referring to central business areas, the appropriate reference would be to the Queenstown and Wanaka waterfront. While that may arguably be an apt description for the central area of Queenstown, we do not think that it fits so well for Wanaka, whose town centre extends well up the hill along Ardmore Street and thus we do not recommend that change.
- 131. The focus of other submissions was not so much on the wording of this particular objective but rather on the fact that the focus on the Queenstown and Wanaka town centres failed to address the increasingly important role played by commercial and industrial development on the Frankton Flats¹⁵⁴, the role that the Three Parks commercial development is projected to have in Wanaka¹⁵⁵, and the role of the visitor industry in the District's economy, facilities for which are not confined to the Queenstown and Wanaka town centres¹⁵⁶. In his Section 42A Report, Mr Paetz recognised that the first and third of these points were valid criticisms of the notified PDP and recommended amended objectives to address them.
- 132. Turning to the RPS to see what direction we get from its objectives, the focus is on a generally expressed promotion of sustainable management of the built environment¹⁵⁷ and of infrastructure¹⁵⁸. The policies relevant to these objectives are framed in terms of promoting and encouraging specified desirable outcomes¹⁵⁹, minimising adverse effects of urban development and settlement¹⁶⁰, and maintaining and enhancing quality of life¹⁶¹. As such, none of these provisions appear to bear upon the objectives in this part of the PDP, other than in a very general way.
- 133. The Proposed RPS gets closer to the point at issue with Objective 4.5 seeking effective integration of urban growth and development with adjoining urban environments (among other things). The policies supporting that objective do not provide any relevant guidance as to how this might be achieved. Policy 5.5.3, however, directs management of the distribution of commercial activities in larger urban areas "to maintain the vibrancy of the central business district and support local commercial needs" among other things by "avoiding unplanned"

¹⁵⁴ E.g. Submission 238: Supported in FS1097 and FS1117; Opposed in FS1107, FS1157, FS1226, FS1239, FS1241, FS1242, FS1248, FS1249; Submission 806: Supported in FS1012; Submission 807

¹⁵⁵ Submission 249: Supported in FS1117

E.g. Submission 615: Supported in FS1105, FS1137; Submission 621: Supported in FS1097, FS1117, FS1152, FS1333, FS1345; Submission 624; Submission 677; Supported in FS1097, FS1117; Opposed in FS1035, FS1074, FS1312, FS1364; Submission 716: Supported in FS1097, FS1117, FS1345

¹⁵⁷ RPS Objective 9.4.1

¹⁵⁸ RPS Objective 9.4.2 ¹⁵⁹ RPS Policies 9.5.2 an

¹⁵⁹ RPS Policies 9.5.2 and 9.5.3

¹⁶⁰ RPS Policy 9.5.4

¹⁶¹ RPS Policy 9.5.5

extension of commercial activities that has significant adverse effects on the central business district and town centres."

- 134. We read this policy as supporting the intent underlying this group of objectives, while leaving open how this might be planned.
- 135. Addressing each objective suggested by Mr Paetz in turn, the version of his recommended Frankton objective presented with his reply evidence reads:

"The key mixed use function of the Frankton commercial area is enhanced, with better transport and urban design integration between Remarkables Park, Queenstown Airport, Five Mile and Frankton Corner".

- 136. This is an expansion from the version of the same objective recommended with Mr Paetz's Section 42A Report reflecting a view (explained by Mr Paetz in this reply evidence¹⁶²) that the Frankton area should be viewed as one wider commercial locality, comprising a network of several nodes, with varying functions and scales.
- 137. Dr McDermott gave evidence for the Council, supporting separate identification of the Frankton area on the basis that its commercial facilities had quite a different role to the town centres of Wanaka and Queenstown and operated in a complimentary manner to those centres.
- 138. We also heard extensive evidence from QAC as to the importance of Queenstown Airport to the District's economy¹⁶³.
- 139. We accept that Frankton plays too important a role in the economy of the District for its commercial areas to be classed in the 'other' category, as was effectively the case in the notified Chapter 3. We consider, however, that it is important to be clear on what that role is, and how it is different to that of the Queenstown and Wanaka town centres. That then determines whether a wider or narrower view of what parts of the Frankton area should be the focus of the objective.
- 140. The term Dr McDermott used to describe Frankton was "mixed use" and Mr Paetz recommended that that be how the Frankton area is described.
- 141. The problem we had with that recommendation was that it gives no sense of the extent of the *'mix'* of uses. In particular, *"mixed use"* could easily be taken to overlap with the functions of the Queenstown town centre. Dr McDermott described the latter as being distinguished by the role it (and Wanaka town centre) plays in the visitor sector, both as destinations in their own right and then catering for visitors when they are there¹⁶⁴. By contrast, he described Frankton as largely catering for local needs although when he appeared at the hearing, he emphasised that local in this sense is relative, because of the role of the Frankton retail and industrial facilities in catering for a wider catchment than just the immediate Frankton area. While Dr McDermott took the view that that wider catchment might extend as far as Wanaka, his opinion in that regard did not appear to us to be based on any hard evidence. However, we accept that Frankton's role is not limited to serving the immediate *'local'* area.

¹⁶² At paragraph 5.7

¹⁶³ In particular, the evidence of Mr Mark Edghill

¹⁶⁴ Dr P McDermott, EiC at 2.1(c).

- 142. Mr Chris Ferguson suggested to us that because of the overlapping functions between commercial centres, referring to *"the wider Frankton commercial area"* confused the message¹⁶⁵.
- 143. Evidence we heard, in particular from the NZIA representatives, took the same point further, suggesting that Frankton's importance to the community was not limited to its commercial and industrial facilities, and that it had an important role in the provision of educational, health and recreation facilities as well. We accept that point too. This evidence suggests a need to refer broadly to the wider Frankton area than just to specific nodes or elements, and to a broader range of community facilities.
- 144. The extent to which this objective should focus on integration was also a matter in contention. The representatives for QAC opposed reference to integration for reasons that were not entirely clear to us and when he reappeared on the final day of hearing, Mr Kyle giving evidence for QAC, said that he was ambivalent on the point.
- 145. For our part, we regard integration between the various commercial and industrial nodes of development on the Frankton Flats (including Queenstown Airport), and indeed its residential areas¹⁶⁶, as being important, but consider that this is better dealt with as a policy. We will come back to that.
- 146. In summary, we recommend that Mr Paetz's suggested objective largely be accepted, but with the addition of specific reference to its focus on visitors, to provide a clearer distinction between the roles of Queenstown and Wanaka town centres and Frankton and Three Parks respectively.
- 147. Accordingly, we recommend that the wording of Objective 3.2.1.1 (renumbered 3.2.1.2 for reasons we will shortly explain) be amended so read:

"The Queenstown and Wanaka town centres¹⁶⁷ are the hubs of New Zealand's premier alpine visitor resorts and the District's economy."

148. We further recommend that a new objective be added (numbered 3.2.1.3) as follows:

"The Frankton urban area functions as a commercial and industrial service centre, and provides community facilities, for the people of the Wakatipu Basin."

- 149. The case for recognition of the Three Parks commercial area is less clear, While, when the development is further advanced, it will be a significant element of the economy of the Upper Clutha Basin, that is not the case at present.
- 150. Mr Dippie appeared before us and made representations on behalf of Orchard Road Holdings Limited¹⁶⁸ and Willowridge Developments Limited¹⁶⁹ advocating recognition of Three Parks in the same way that the Frankton commercial areas were proposed (by Council staff) to be

¹⁶⁵ C Ferguson, EiC at paragraph 103

¹⁶⁶ A key issue for QAC is how Queenstown airport's operations might appropriately be integrated with further residential development in the wider Frankton area

¹⁶⁷ Defined by the extent of the Town Centre Zone in each case.

¹⁶⁸ Submission 91/Further Submission 1013

¹⁶⁹ Submission 249/Further Submission 1012

recognised, but was reasonably non-specific as to exactly how that recognition might be framed.

- 151. Dr McDermott's evidence in this regard suffered from an evident unfamiliarity with the Wanaka commercial areas and was therefore not particularly helpful. However, we were assisted by Mr Kyle who, although giving evidence for QAC, had previously had a professional role assisting in the Three Parks development. In response to our query, he described the primary function of the Three Parks commercial area as being to provide more locally based shopping, including provision for big box retailing. He thought there was a clear parallel between the relationship between Frankton and Queenstown town centre.
- 152. Mr Paetz recommended in his reply evidence that the Three Parks area be recognised in its own objective as follows:

"The key function of the commercial core of the Three Parks Special Zone is sustained and enhanced, with a focus on large format retail development'.

- 153. We do not regard it is appropriate for the objective related to Three Parks to provide for *"sustaining and enhancing"* of the function of the commercial part of the Three Parks area; that is more a policy issue. Similarly, saying that the Three Parks Commercial Area should be focussed on large format retail development leaves too much room, in our view, for subsidiary focusses which will erode the role of the Wanaka town centre. Lastly, referring to the Three Parks *'Special Zone'* does not take account of the possibility that there may not be a *'Special Zone'* in future.
- 154. Ultimately, though, we recommend that the Three Parks Commercial Area be recognised because it is projected to be a significant element of the economy of the Upper Clutha Basin over the planning period covered by the PDP.
- 155. To address the wording issues noted above, we recommend that the objective (numbered 3.2.1.4) be framed as follows:

"The key function of the commercial core of Three Parks is focussed on large format retail development".

156. The only submission seeking amendment to the notified Objective 3.2.1.3, sought that it be reworded as an aspirational outcome to be achieved, rather than as a policy¹⁷⁰. In his reply evidence, the version of this objective suggested by Mr Paetz (addressing this point) read:

"Development of innovative and sustainable enterprises that contribute to diversification of the District's economic base and create employment opportunities."

- 157. Although only an issue of emphasis, we see the environmental outcome as being related to the District's economic base. Development of enterprises contributing to economic diversity and employment are a means to that end.
- 158. Accordingly, we recommend that the objective (renumbered 3.2.1.6) be reframed as follows:

¹⁷⁰ Submission 761

"Diversification of the District's economic base and creation of employment opportunities through the development of innovative and sustainable enterprises."

- 159. As already noted, a number of submissions raised the need for specific recognition of the visitor industry outside the Queenstown and Wanaka town centres.
- 160. The objective recommended by Mr Paetz in his reply evidence to address the failure of the notified plan to recognise the significance of the visitor industry to the District economy in this context was framed as follows:

"The significant socioeconomic benefits of tourism activities across the District are provided for and enabled."

- 161. While we accept the need for an objective focused on the contribution of the visitor industry outside the Queenstown and Wanaka town centres to the District's economy, including but not limited to employment, the phraseology of Mr Paetz's suggested objective needs further work. Talking about the benefits being provided for does not identify a clear outcome. The objective needs to recognise the importance of the visitor industry without conveying the impression that provision for the visitor industry prevails over all other considerations irrespective of the design or location of the visitor industry facilities in question. Policy 5.3.1(e) of the Proposed RPS supports some qualification of recognition for visitor industry facilities it provides for tourism activities located in rural areas *"that are of a nature and scale compatible with rural activities"*. Similarly, one would normally talk about enabling activities (that generate benefits) rather than enabling benefits. Benefits are realised. Lastly, we prefer to refer to the visitor industry rather than to tourism activities. Reference to tourism might be interpreted to exclude domestic visitors to the District. It also excludes people who visit for reasons other than tourism.
- 162. In summary, we recommend that a new objective be inserted worded as follows:

"The significant socioeconomic benefits of well designed and appropriately located visitor industry facilities and services are realised across the District."

- 163. Given the importance of the visitor industry to the District's economy and the fact that the other objectives addressing the economy are more narrowly focused, we recommend that it be inserted as the first objective (fleshing out the revised goal/higher-level objective stated in Section 3.2.1) and numbered 3.2.1.1.
- 164. Objective 3.2.1.2 was obviously developed to operate in conjunction with 3.2.1.1. As notified, it referred to the role played by commercial centres and industrial areas outside the Wanaka and Queenstown central business areas.
- 165. Many of the submissions on this objective were framed around the fact that as written, it would apply to the Frankton Flats commercial and industrial areas, and to the Three Parks commercial area. As such, if our recommendations as above are accepted, those submissions have effectively been overtaken, being addressed by insertion of specific objectives for those areas.
- 166. In Mr Paetz's reply evidence, the version of this objective he recommended read:

"Enhance and sustain the key local service and employment functions served by commercial centres and industrial areas outside of the Queenstown and Wanaka town centres and Frankton."

- 167. Starting with two verbs, this still reads more like a policy than an objective. Mr Paetz's suggested objective also fails to take account of his recommendation (which we accept) that the commercial area of Three Parks be the subject of a specific objective. Lastly, and as for renumbered Objective 3.2.1.2, it needs clarity as to the extent of the 'town centres'.
- 168. Addressing these matters, we recommend that this objective (renumbered 3.2.1.5) be amended to read as follows:

"Local service and employment functions served by commercial centres and industrial areas outside of the Queenstown and Wanaka town centres¹⁷¹, Frankton, and Three Parks are sustained."

169. Objective 3.2.1.4 as notified read:

"Recognise the potential for rural areas to diversify their land use beyond the strong productive value of farming, provided a sensitive approach is taken to rural amenity, landscape character, healthy ecosystems, and Ngai Tahu values, rights and interests."

- 170. This objective attracted a large number of submissions querying the reference to farming having a "strong productive value"¹⁷²with many of those submissions seeking that the objective refer to "traditional" land uses. Some submissions¹⁷³ sought that the objective be more overtly 'enabling'. One submission¹⁷⁴ sought to generalise the objective so that it does not mention the nature of current uses, but rather focuses on enabling "tourism, employment, recreational, and residential based activities" and imports a test of "functional need to be located in rural areas." Mr Carey Vivian, giving evidence both for this submitter and a further submitter opposing the submission¹⁷⁵, suggested to us that a 'functional need' test would ensure inappropriate diversification does not occur. Mr Chris Ferguson supported another submission¹⁷⁶ that suggested a functional need test¹⁷⁷, but did not comment on how that test should be interpreted. We are not satisfied that Mr Vivian's confidence is well founded. As we will discuss later in this report in relation to suggestions that activities relying on the use of rural resources should be provided for, these seem to us to be somewhat elastic concepts, potentially applying to a wide range of activities.
- 171. Many submissions also sought deletion of the reference to a *"sensitive"* approach¹⁷⁸.

¹⁷¹ Defined by the extent of the Town Centre Zone in each case

See e.g. Submissions 343, 345, 375, 407, 437, 456, 513, 522, 532, 534, 535, 537, 696, 806, 807;
 Supported in FS1097, FS1192, FS1256, FS1286, FS1322; Opposed in FS1004, FS1068, FS1071, FS1120, FS1282, FS1322.

¹⁷³ E.g. Submission 621

¹⁷⁴ Submission 519; Supported in FS1015 and FS1097; Opposed in FS1356

¹⁷⁵ Further Submission 1356

¹⁷⁶ Submission 608-Darby Planning LP

¹⁷⁷ As part of a revised version of the objective that has similarities to that sought in Submission 519, but also some significant differences discussed further below.

¹⁷⁸ See e.g. Submissions 519, 598, 600, 791, 794, 806, 807; Supported in FS1015, FS1097, FS1209; Opposed in FS1034, FS1040, FS1356

- 172. Suggestions varied as to how potential adverse effects resulting from diversification of land uses might be addressed. One submitter¹⁷⁹ suggested adverse effects on the matters referred to be taken into account, or alternatively that an *'appropriate'* approach be taken to adverse effects. Mr Vivian, giving planning evidence on the point, suggested as a third alternative, an *'effects-based'* approach. Another submitter¹⁸⁰ suggested that potential adverse effects be avoided, remedied or mitigated. Mr Jeff Brown supported the latter revision in his planning evidence¹⁸¹, on the basis that he preferred the language of the Act. Yet another submission¹⁸², supported by the planning evidence of Mr Chris Ferguson, suggested that reference to adverse effects be omitted (in the context of a reframed objective that would recognise the value of the natural and physical resources of rural areas to enable specified activities and to accommodate a diverse range of activities).
- 173. By Mr Paetz's reply evidence, he had arrived at the following recommended wording:

"Diversification of land use in rural areas providing adverse effects on rural amenity, landscape character, healthy ecosystems and Ngai Tahu values, rights and interests are avoided, remedied or mitigated."

- 174. Looking to the RPS for direction, we note that Objective 5.4.1 identifies maintenance and enhancement of the primary production capacity of land resources as an element of sustainable management of those resources. Policy 5.5.2 is also relevant, promoting retention of the primary productive capacity of high class soils. We did not hear any evidence as to whether any, and if so, which, soils would meet this test in the District, but Policy 5.5.4 promotes diversification and use of the land resource to achieve sustainable land use and management systems. While generally expressed, the latter would seem to support the outcome the PDP objective identifies, at least in part.
- 175. The Proposed RPS focuses on the sufficiency of land being managed and protected for economic production¹⁸³. This is supported by policies providing, inter alia, for enabling of primary production and other activities supporting the rural economy and minimising the loss of significant soils¹⁸⁴. This also supports recognition of the primary sector.
- 176. We accept that the many submissions taking issue with the reference to the strong productive value of farming have a point, particularly in a District where the visitor industry makes such a large contribution to the economy, both generally and relative to the contribution made by the farming industry¹⁸⁵. Nor is it obvious why, if the effects-based tests in the objective are met, diversification of non-farming land uses is not a worthwhile outcome.
- 177. The alternative formulation of the objective suggested by Darby Planning LP, and supported by Mr Ferguson, would side-step many of the other issues submissions have focussed on, but ultimately, we take the view that stating rural resources are valued for various specified purposes does not sufficiently advance achievement of the purpose of the Act. Put simply, it invites the query: so what?

¹⁷⁹ Submission 519; Supported in FS1015 and FS1097; Opposed in FS1356

¹⁸⁰ Submission 806

¹⁸¹ At paragraph 4.7

¹⁸² Submission 608; Supported in FS1097, FS1117, FS1155, FS1158; Opposed in FS1034

¹⁸³ Proposed RPS, Objective 5.3

¹⁸⁴ Proposed RPS, Policy 5.3.1

¹⁸⁵ We note in particular the evidence of Mr Ben Farrell (on behalf of Real Journeys Ltd in relation to this point).

- 178. Reverting to Mr Paetz's recommendation, in our view, it is desirable to be clear what the starting point is; diversification from what? Accordingly, we recommend the submissions seeking that reference be to traditional land uses in rural areas be accepted. Clearly farming is one such traditional land use and we see no issue with referring to that as an example. We do not accept that a *'functional need'* test would add value, because of the lack of clarity as to what that might include.
 - 179. We also agree that the reference in a notified objective to a sensitive approach requires amendment because it gives little clarity as to the effect of the sensitive approach on the nature and extent of adverse effects. We do not, however, recommend that reference be made to adverse effects being avoided, remedied or mitigated. For the reasons discussed above, this gives no guidance as to the desired level of adverse effects on the matters listed. The suggestions that the objective refer to adverse effects being taken into account, or that an appropriate approach be taken to them. would push it even further into the realm of meaninglessness¹⁸⁶. Those options are not recommended either.
- 180. Some submissions¹⁸⁷ sought to generalise the nature of the adverse effects required to be managed, deleting any reference to any particular category of effect.
- 181. In our view, part of the answer is to be clearer about the nature of adverse effects sought to be controlled, combined with being clear about the desired end result. We consider that rural amenity is better addressed through objectives related to activities in the rural environment more generally. Reference to healthy ecosystems in this context is, in our view, problematic. The health of the ecosystems does not necessarily equate with their significance. In addition, why are adverse effects on healthy ecosystems more worthy of protection from diversified land uses than unhealthy ecosystems? One would have thought it might be the reverse.
- 182. The PDP contains an existing definition of "nature conservation values". When counsel for the Council opened the hearing, we queried the wording of this definition which incorporated policy elements and did not actually fit with the way the term had been used in the PDP. Counsel agreed that it needed amendment and in Mr Paetz's reply evidence he suggested the following revised definition of nature conservation values:

"The collective and interconnected intrinsic values of the indigenous flora and fauna, natural ecosystems and landscape."

- 183. We regard the inclusion of a generalised reference to landscape as expanding nature conservation values beyond their proper scope. Landscape is relevant to nature conservation values to the extent that it provides a habitat for indigenous flora and fauna and natural ecosystems, but not otherwise.
- 184. Objective 21.2.1 of the PDP refers to ecosystem services as a value deserving of some recognition. The term itself is defined in Chapter 2 as the resources and processes the environment provides. We regard it as helpful to make it clear that when natural ecosystems are referred to in the context of nature conservation values, the collective values of ecosystems include ecosystem services.

¹⁸⁶ As indeed would the further alternative suggested by Mr Vivian

¹⁸⁷ E.g. Submissions 806 and 807

185. Accordingly, we recommend to the Stream 10 Hearing Panel that the definition of nature conservation values be amended to read:

"The collective and interconnected intrinsic values of indigenous flora and fauna, natural ecosystems (including ecosystem services), and their habitats."

- 186. Given this revised definition, nature conservation values is a concept which, in our view, could be utilised in this objective. However, given the breadth of the values captured by the definition, it would not be appropriate to refer to all nature conservation values. Some qualitative test is required; in this context, we recommend that the focus be on 'significant' nature conservation values.
- 187. Lastly, consequential on the changes to the Proposed RPS discussed in Report 2, and to the recommendations of that Hearing Panel as to how Objective 3.2.7.1 is framed, the reference to Ngāi Tahu values, **rights** and interests needs to be reviewed.
- 188. In summary, therefore, we recommend that the objective (renumbered 3.2.1.8) read as follows:

"Diversification of land use in rural areas beyond traditional activities, including farming, provided that the character of rural landscapes, significant nature conservation values and Ngāi Tahu values, interests and customary resources are maintained."

- 189. While we agree with Mr Paetz's recommendation that reference to the strong productive value of farming (in the context of notified Objective 3.2.1.4) be deleted, deletion of that reference, and amending the objectives to refer to realisation of the benefits from the visitor industry and diversification of current land uses leaves a gap, because it fails to recognise the economic value of those traditional farming activities. We accept that ongoing farming also provides a collateral benefit to the economy through its contribution to maintenance of existing rural landscape character, on which the visitor industry depends¹⁸⁸. Mr Ben Farrell gave evidence suggesting, by contrast, that farming has had adverse effects on natural landscapes and that those 'degraded' natural environments had significant potential to be restored¹⁸⁹. We accept that farming has extensively modified the natural (pre-European settlement) environment. However, the expert landscape evidence we heard (from Dr Read) is that large areas of farmed landscapes are outstanding natural landscapes and section 6(b) requires that those landscapes be preserved. Cessation of farming might result in landscapes becoming more natural, but we consider that any transition away from farming would have to be undertaken with great care.
- 190. Continuation of the status quo, by contrast, provides greater surety that those landscapes will be preserved. As already noted, recognition of existing primary production activities is also consistent both with the RPS and the Proposed RPS. The notified Objective 3.2.5.5. sought to address the contribution farming makes to landscape values, as follows:

"Recognise that agricultural land use is fundamental to the character of our landscapes."

¹⁸⁸ The relationship between landscape values and economic benefits was recognised by the Environment Court as long ago as *Crichton v Queenstown Lakes District Council*. W12/99 at page 12. Dr Read gave evidence that this remains the position – see Dr M Read, EiC at 4.2.

¹⁸⁹ B Farrell, EiC at [111] and [116]

191. That objective attracted a large number of submissions, principally from tourist interests and parties with an interest in residential living in rural environments, seeking that it recognise the contribution that other activities make to the character of the District's landscapes¹⁹⁰. This prompted Mr Paetz to recommend that the focus of the objective be shifted to read:

"The character of the District's landscapes is maintained by ongoing agricultural land use and land management."

- 192. We agree with the thinking underlying Mr Paetz's recommendation, that as many submitters suggest, agricultural land uses are not the only way that landscape character is maintained.
- 193. However, we have a problem with that reformulation, because not all agricultural land use and land management will maintain landscape character¹⁹¹.
- 194. We are also wary of any implication that existing farmers should be locked into farming as the only use of their land, particularly given the evidence we heard from Mr Phillip Bunn as to the practical difficulties farmers have in the Wakatipu Basin continuing to operate viable businesses. The objective needs to encourage rather than require farming of agricultural land.
- 195. The suggested objective also suffers from implying rather than identifying the desired environmental end point. To the extent the desired end point is continued agricultural land use and management (the implication we draw from the policies seeking to implement the objective), landscape character values are not the only criterion (as the policies also recognise referring to significant nature conservation values).
- 196. We therefore recommend that Objective 3.2.5.5 be shifted to accompany the revised Objective 3.2.1.4, as above, and amended to read as follows:

"Agricultural land uses consistent with the maintenance of the character of rural landscapes and significant nature conservation values are enabled."

- 197. Logically, given that agricultural land uses generally represent the status quo in rural areas, this objective should come before the revised Objective 3.2.1.4 and so we have reordered them, numbering this Objective 3.2.1.7.
- 198. The final objective in Section 3.2.1, as notified, related to provision of infrastructure, reading:

"Maintain and promote the efficient operation of the District's infrastructure, including designated Airports, key roading and communication technology networks."

199. A number of submissions were lodged by infrastructure providers¹⁹² related to this objective, seeking that its scope be extended in various ways, discussed further below. We also heard a substantial body of evidence and legal argument regarding the adequacy of treatment for

 ¹⁹⁰ Submissions 343, 345, 375, 407, 437, 456, 513, 515, 522, 531, 534, 535, 537, 598, 807; Supported in FS1097, FS1056, FS1086, FS1287, FS1292, FS1322; Opposed in FS1068, FS1071, FS1091, FS1120 and FS1282

¹⁹¹ Mr Dan Wells suggested to us the introduction of pivot irrigators for instance as an example of undesirable agricultural evolution from a landscape character perspective).

¹⁹² Submissions 251, 433, 635, 719, 805; Supported in FS1077, FS1092, FS1097, FS1115, FS1117, FS1159, FS1340; Opposed in FS1057, FS1117, FS1132

infrastructure in this regard, and elsewhere. We were reminded by Transpower New Zealand Limited¹⁹³ that we were obliged to give effect to the NPSET 2008.

- 200. Other submissions¹⁹⁴ sought deletion of an inclusive list. Submission 807 argued that the *'three waters'* are essential and should be recognised. That submission also sought that the objective emphasise timely provision of infrastructure. Submission 806 sought that the objective recognise the need to minimise adverse effects by referring to the importance of maintaining the quality of the environment.
- 201. Another approach suggested was to clarify/expand the description of infrastructure¹⁹⁵
- 202. Mr Paetz recommended that we address these submissions by inserting a new goal, objective and policy into Chapter 3.
- 203. We do not agree with that recommendation. It seems to us that while important at least to the economic and social wellbeing of people and communities (to put it in section 5 terms), infrastructure needs (including provisions addressing reverse sensitivity issues) are ultimately an aspect of development in urban and rural environments so as to achieve a prosperous and resilient economy (and therefore squarely within the first goal/high-level objective), rather than representing a discrete topic that should be addressed with its own goal/high-level objective.
- 204. That does not mean, however, that this is not an appropriate subject for an objective at the next level down. Reverting then to the notified objective, we consider the submissions opposing the listing of some types of infrastructure have a point. Even though the list is expressed to be inclusive, it invites a *'me too'* approach from those infrastructure providers whose facilities have not been listed¹⁹⁶ and raises questions as to why some infrastructure types are specifically referenced, and not others. The definition of *'infrastructure'* in the Act is broad, and we do not think it needs extension or clarification.
- 205. The essential point is that the efficient operation of infrastructure is a desirable outcome in the broader context of seeking a prosperous and resilient District economy. Quite apart from any other considerations, Objective 9.4.2 of the RPS (promoting the sustainable management of Otago's infrastructure¹⁹⁷) along with Policy 9.5.2 (promoting and encouraging efficiency and use of Otago's infrastructure) would require its recognition. We regard that as an appropriate objective, provided that outcome is not pursued to the exclusion of all other considerations; in particular, without regard to any adverse effects on the natural environment that might result.
- 206. It follows that we accept in principle the point made in Submission 806, that adverse effects of the operation of infrastructure need to be minimised as part of the objective.
- 207. As regards the submissions seeking extension of the scope of the objective, we accept that this objective might appropriately be broadened to relate to the provision of infrastructure, as well

¹⁹³ Submission 805

¹⁹⁴ Submissions 806 and 807; Opposed in FS1077

¹⁹⁵ Submissions 117 and 238: Supported in FS1117; Opposed in FS1107, FS1157, FS1226, FS1234, FS1239, FS1241, FS1242, FS1248 and FS1249

¹⁹⁶ Accepting that submissions of this ilk were not limited to infrastructure providers- NZIA sought that bridges be added to the list.

¹⁹⁷ See Objective 4.3 of the Proposed RPS to similar effect

as its operation. Submitters made a number of suggestions as to how a revised objective might be framed to extend it beyond infrastructure *'operation'*. Variations included reference to:

- a. Infrastructure 'development'¹⁹⁸
- b. *'Provision'* of infrastructure¹⁹⁹
- c. *'Maintenance development and upgrading'* of infrastructure²⁰⁰, wording that we note duplicates Policy 2 of the NPSET 2008.
- 208. In terms of how infrastructure should be described in the objective, again there were a number of suggestions. Some submissions sought that infrastructure provision be 'effective'²⁰¹, again reflecting wording in the NPSET 2008. Submission 635 also suggested that reference be made to safety. Lastly, and as already noted, submission 807 sought that reference be made to the timing of the infrastructure provision.
- 209. Mr Paetz recommended the following wording:

"Maintain and promote the efficient and effective operation, maintenance, development and upgrading of the District's existing infrastructure and the provision of new infrastructure to provide for community wellbeing."

- 210. We do not regard Mr Paetz's formulation as satisfactory. Aside from the absence of an environmental performance criterion and the fact that it is not framed as an outcome, the suggested division between existing and new infrastructure produces anomalies. Existing infrastructure might be operated, maintained and upgraded, but it is hard to see how it can be developed (by definition, if it exists, it has already been developed). Similarly, once provided, why should new infrastructure not be maintained and upgraded? The way in which community wellbeing is referenced also leaves open arguments as to whether it applies to existing infrastructure, or just to new infrastructure.
- 211. We also think that 'community wellbeing' does not capture the true role of, or justification for recognising, infrastructure. Submissions 806 and 807 suggested that reference be to infrastructure "that supports the existing and future community", which is closer to the mark, but rather wordy. We think that reference would more appropriately be to meeting community needs.
- 212. The RPS is too generally expressed to provide direction on these issues, but we take the view that the language of the NPSET 2008 provides a sensible starting point, compared to the alternatives suggested, given the legal obligation to implement the NPSET. Using the NPSET 2008 language and referring to 'effective' infrastructure also addresses the point in Submission 807 effective infrastructure development will necessarily be timely. Lastly, while safety is important, we regard that as a prerequisite for all development, not just infrastructure.
- 213. Taking all of these considerations into account, we recommend that Objective 3.2.1.5 be renumbered 3.2.1.9 and revised to read:

"Infrastructure in the District that is operated, maintained developed and upgraded efficiently and effectively to meet community needs and which maintains the quality of the environment".

¹⁹⁸ Submission 251; Supported in FS1092, FS1097, FS1115, FS1117; Opposed in FS1132

¹⁹⁹ Submissions 635, 806, 807; Supported in FS 1159, Opposed in FS1077

²⁰⁰ Submission 805

²⁰¹ Submissions 635, 805; Supported in FS1159

- 214. Having recommended an objective providing generically for infrastructure, we do not recommend acceptance of the New Zealand Fire Service Commission submission²⁰² that sought a new objective be inserted into Section 3.2.1 providing for emergency services. While important, this can appropriately be dealt with in the more detailed provisions of the PDP.
- 215. In summary, having considered all of the objectives in its proposed Section 3.2.1, we consider them individually and collectively to be the most appropriate way in which to achieve the purpose of the Act as it relates to the economy of the District.

2.4. Section 3.2.2 Goal – Urban Growth Management

216. The second specified 'goal' read:

"The strategic and integrated management of urban growth".

- 217. A number of submissions supported this goal in its current form. One submission in support²⁰³ sought that it be expanded to cover all growth within the district, not just urban growth.
- 218. One submission²⁰⁴ sought its deletion, without any further explanation. Another submission²⁰⁵ sought in relation to this goal, an acknowledgement that some urban development might occur outside the UGB.
- 219. A number of other submissions sought relief nominally in respect of the Section 3.2.2 goal that in reality relate to the more detailed objectives and policies in that section. We consider them as such.
- 220. Mr Paetz did not recommend any amendment to this goal.
- 221. The focus of the RPS previously discussed (on sustainable management of the built environment) is too generally expressed to provide direction in this context. The Proposed RPS focuses more directly on urban growth under Objective 4.5 (*"Urban growth and development is well-designed, reflects local character and integrates effectively with adjoining urban and rural environments"*). Policy 4.5.1 in particular supports this goal it refers specifically to managing urban growth in a strategic and coordinated way.
- 222. Reverting to the submissions on it, we do not regard it as appropriate that this particular goal/high-level objective be expanded to cover all growth within the District. Growth within rural areas raises quite different issues to that in urban areas.
- 223. Nor do we accept Submission 807. The goal is non-specific as to where urban growth might occur. The submitter's point needs to be considered in the context of the more detailed objectives and policies fleshing out this goal.
- 224. Accordingly, the only amendment we would recommend is to reframe this goal more clearly as a higher-level objective, as follows:

"Urban growth managed in a strategic and integrated manner."

²⁰² Submission 438; Supported in FS1160

²⁰³ Submission 471; Supported in FS1092

²⁰⁴ Submission 294

²⁰⁵ Submission 807

225. We consider that a high-level objective in this form is the most appropriate way to achieve the purposes of the Act as it relates to urban growth.

2.5. Section 3.2.2 Objectives – Urban Growth Management

226. Objective 3.2.2.1 is the primary objective related to urban growth under what was goal 3.2.2. As notified it read:

"Ensure urban development occurs in a logical manner:

- a. To promote a compact, well designed and integrated urban form;
- b. To manage the cost of Council infrastructure; and
- c. To protect the District's rural landscapes from sporadic and sprawling development."
- 227. Submissions on this objective sought variously:
 - a. Its deletion²⁰⁶;
 - b. Recognition of reverse sensitivity effects on significant infrastructure as another aspect of logical urban development²⁰⁷;
 - c. Deletion of reference to logical development and to sporadic and sprawling development, substituting reference to "urban" development²⁰⁸;
 - d. Removal of the implication that the only relevant infrastructure costs are Council costs²⁰⁹;
 - e. Generalising the location of urban development (*"appropriately located"*) and emphasising the relevance of efficiency rather than the cost of servicing²¹⁰.
- 228. The version of this objective recommended by Mr Paetz in his reply evidence accepted the point that non-Council infrastructure costs were a relevant issue, but otherwise recommended only minor drafting changes.
- 229. In our view, consideration of this objective needs to take into account a number of other objectives in Chapter 3:
 - "3.2.2.2: Manage development in areas affected by natural hazards."²¹¹
 - 3.2.3.1 Achieve a built environment that ensures our urban areas are desirable and safe places to live, work and play;
 - 3.2.6.1 Provide access to housing that is more affordable;
 - 3.2.6.2 Ensure a mix of housing opportunities.
 - 3.2.6.3 Provide a high quality network of open spaces and community facilities."
- 230. Submissions on the above objectives sought variously:
 - a. Deletion of Objective 3.2.2.2²¹²;

²⁰⁶ Submission 806

²⁰⁷ Submissions 271 and 805; Supported in FS1092, FS1121, FS1211, FS1340; Opposed in FS 1097 and FS1117

²⁰⁸ Submission 608; Opposed in FS1034

²⁰⁹ Submission 635

²¹⁰ Submissions 806 and 807

²¹¹ Although this could be read to apply to non-urban development in isolation, in the context of an urban development goal and a supporting policy focussed on managing higher density urban development, that is obviously not intended.

²¹² Submission 806

- b. Amendment of 3.2.6.1 so that it is more enduring and refers not just to housing, but also to land supply for housing²¹³;
- c. Addition of reference in 3.2.6.1 to design quality²¹⁴;
- d. Collapsing 3.2.6.1 and 3.2.6.2 together²¹⁵;
- e. Amendment of 3.2.6.2 to refer to housing densities and typologies rather than opportunities²¹⁶;
- f. Amendment to 3.2.6.3 to refer to community activities rather than community facilities if the latter term is not defined to include educational facilities²¹⁷.
- 231. Remarkably, for this part of the PDP at least, Objective 3.2.3.1 does not appear to have been the subject of any submissions, other than to the extent that it is caught by UCES's more general relief, seeking that Chapter 3 be deleted.
- 232. Mr Paetz did not recommend substantive changes to any of these objectives, other than to rephrase them as seeking an environmental outcome.
- 233. We have already noted some of the provisions of the RPS relevant to these matters. As in other respects, the RPS is generally expressed, so as to leave ample leeway in its implementation, but Policy 9.5.5 is worthy of mention here it directs maintenance and where practicable enhancement of the quality of life within the build environment, which we regard as supporting Objective 3.2.3.1.
- 234. The Proposed RPS contains a number of provisions of direct relevance to this group of objectives. We have already noted Objective 4.5, which supports a focus on good design and integration, both within and without existing urban areas. Aspects of Policy 4.5.1 not already mentioned focus on minimising adverse effects on rural activities and significant soils, maintaining and enhancing significant landscape or natural character values, avoiding land with significant risk from natural hazards and ensuring efficient use of land. These provisions provide strong support for the intent underlying many of the notified objectives.
- 235. In our view, the matters covered by the group of PDP objectives we have quoted are so interrelated that they could and should be combined in one overall objective related to urban growth management.
- 236. In doing so, we recommend that greater direction be provided as to what outcome is sought in relation to natural hazards. Mr Paetz's recommended objective suggests that development in areas affected by natural hazards *"is appropriately managed"*. This formulation provides no guidance to decision makers implementing the PDP. While the RPS might be considered equally opaque in this regard²¹⁸, the proposed RPS takes a more directive approach. Policy 4.5.1, as noted, directs avoidance of land with significant natural hazard risk. Objective 4.1 of the Proposed RPS states:

"Risk that natural hazards pose to Otago's communities are minimised."

²¹³ Submissions 513, 515, 522, 528, 531, 532, 534, 535, 537: Supported in FS1256, FS1286, FS1292, FS1322; Opposed in FS1071 and FS1120

²¹⁴ Submission 238: Opposed in FS1107, FS1157, FS1226, FS1234, FS1239, FS1241, FS1242, FS1248, FS1249

²¹⁵ Submission 806

²¹⁶ Submission 608: Opposed in FS1034

²¹⁷ Submission 524

²¹⁸ Refer Objective 11.4.2 and the policies thereunder

- 237. Having regard to these provisions (as we are bound to do), we recommend that the focus on natural hazard risk in relation to urban development similarly be on minimising that risk.
- 238. It is also relevant to note that the Proposed RPS also has an objective²¹⁹ seeking that Otago's communities "are prepared for and are able to adapt to the effects of climate change" and a policy²²⁰ directing that the effects of climate change be considered when identifying natural hazards. While the RPS restricts its focus on climate change to sea-level rise²²¹, which is obviously not an issue in this District, this is an area where we consider the Proposed RPS reflects a greater level of scientific understanding of the potential effects of climate change since the RPS was made operative²²².
- 239. As above, submissions focus on the reference to logical development. It is hard to contemplate that urban development should be illogical (or at least not intentionally so), but we recommend that greater guidance might be provided as to what is meant by a logical manner of urban development. Looking at Chapter 4, and the areas identified for urban development, one obvious common feature is that they build on historical urban settlement patterns (accepting that in some cases it is a relatively brief history), and we recommend that wording to this effect be inserted in this objective.
- 240. Lastly, consistent with our recommendation above, reference is required in this context to the interrelationship of urban development and infrastructure. Mr Paetz's suggested formulation (manages the cost of infrastructure) does not seem to us to adequately address the issue. First, the concept that costs would be managed provides no indication as to the end result whether infrastructure costs will be high, low, or something in between. Secondly, while obviously not intended to do so (Mr Paetz suggests a separate objective and policy to deal with it), restricting the focus of the objective to the costs of infrastructure does not address all of the reverse sensitivity issues that both QAC and Transpower New Zealand Limited emphasised to us, the latter with reference to the requirements of the NPSET 2008.
- 241. The suggestion by Remarkables Park Ltd and Queenstown Park Ltd that the focus be on efficiency of servicing, while an improvement on '*managing*' costs, similarly does not get close to addressing reverse sensitivity issues.
- 242. We accordingly recommend that reference should be made to integration of urban development with existing and planned future infrastructure. While this is still reasonably general, the recommendations following will seek to put greater direction around what is meant.
- 243. We regard reference to community housing as being too detailed in this context and do not agree with the suggestion that sprawling and sporadic development is necessarily *'urban'* in character²²³. Mr Chris Ferguson²²⁴, suggested as an alternative to the relief sought, that the objective refer to *"urban sprawl development"*, which from one perspective, would restrict the ambit of the protection the objective seeks for rural areas still further. Mr Ferguson relied on

²¹⁹ Objective 4.2.2

²²⁰ Policy 4.1.1(d)

²²¹ Policy 8.5.8

As well as reflecting the legislative change to add section 7(i) to the Act

²²³ Depending of course on how 'urban development' is defined. This is addressed in much greater detail below.

²²⁴ Giving planning evidence on the submission of Darby Planning LP

the fact that Mr Bird's evidence referred to sprawling development, but not to sporadic development, in his evidence. However, Mr Bird confirmed in answer to our question that he regarded sporadic development in the rural areas as just as concerning as sprawling development. Accordingly, we do not accept Mr Ferguson's suggested refinement of the relief the submission sought.

- 244. We likewise do not accept the alternative relief sought in Submission 529. We consider that the role of educational facilities is better dealt with in the definition section, as an aspect of community facilities, than by altering the objective to refer to community activities. Such an amendment would be out of step with the focus of the objective on aspects of urban development.
- 245. Finally, we consider all objectives and policies will be more readily understood (and more easily referred to in the future) if any lists within them are alphanumeric lists rather than bullet points. Such a change is recommended under Clause 16(2) and all our recommended objectives and policies reflect that change.
- 246. In summary, we recommend that Objective 3.2.2.1 be amended to read:

"Urban development occurs in a logical manner so as to:

- a. promote a compact, well designed and integrated urban form;
- b. build on historical urban settlement patterns;
- c. achieve a built environment that provides desirable and safe places to live, work and play;
- d. minimise the natural hazard risk, taking account of the predicted effects of climate change;
- e. protect the District's rural landscapes from sporadic and sprawling development;
- *f.* ensure a mix of housing opportunities including access to housing that is more affordable for residents to live in;
- g. contain a high quality network of open spaces and community facilities; and
- h. be integrated with existing, and planned future, infrastructure."
- 247. We consider that an objective in this form is the most appropriate way to expand on the highlevel objective and to achieve the purpose of the Act as it relates to urban development.

2.6. Section 3.2.3 – Goal – Urban Character

248. As notified, the third goal read:

"A quality built environment taking into account the character of individual communities."

- 249. A number of submissions supported this goal. One submission²²⁵ sought its deletion.
- 250. Mr Paetz did not recommend any change to this goal.
- 251. Recognition of the character of the built environment implements the generally expressed provisions of the RPS related to the built environment (Objective 9.4 and the related policies) already noted. A focus on local character is also consistent with objective 4.5 of the Proposed RPS.

²²⁵ Submission 807

252. While Mr Haworth's criticism of it in his evidence for UCES (as being "a bit waffly" and "obvious") is not wholly unjustified, we consider that there is a role for recognition of urban character as a high-level objective that is expanded on by more detailed objectives. The goal as notified is already expressed in the form of an objective. Accordingly, we recommend its retention with no amendment as being the most appropriate way to achieve the purpose of the Act.

2.7. Section 3.2.3 – Objectives – Urban Character

- 253. We have already addressed Objective 3.2.3.1 as notified and recommended that it be shifted into Section 3.2.2.
- 254. Objective 3.2.3.2 as notified, read:

"Protect the District's cultural heritage values and ensure development is sympathetic to them."

- 255. The submissions on this objective either seek its deletion²²⁶, or that protection of cultural heritage values be *"from inappropriate activities"*²²⁷.
- 256. Mr Paetz's reply evidence recommended that the objective be framed as:

"Development is sympathetic to the District's cultural heritage values."

- 257. Reference to cultural heritage includes both Maori and non-Maori cultural heritage. The former is, however, already dealt with in Section 3.2.7 and we had no evidence that non-Maori cultural heritage expands beyond historic heritage, so we recommend the objective be amended to focus on the latter.
- 258. Historic heritage is not solely an urban development issue, and so this should remain a discrete objective of its own, if retained, rather than being amalgamated into Objective 3.2.3.1.
- 259. Consideration of this issue comes against a background where Policy 9.5.6 of the RPS directs recognition and protection of Otago's regionally significant heritage sites through their identification in consultation with communities and development of means to ensure they are protected from inappropriate subdivision, use and development. Both the language and the intent of this policy clearly reflects section 6(f) of the Act, requiring that the protection of historic heritage from inappropriate subdivision, use and development be recognised and provided for, without taking the provisions of the Act much further.
- 260. The Proposed RPS provides rather more direction with a policy²²⁸ that the values and places and areas of historic heritage be protected and enhanced, among other things by avoiding adverse effects on those values that contribute to the area or place being of regional or national significance, and avoiding significant adverse effects on other values of areas and places of historic heritage.
- 261. Taking the provisions of the RPS and the Proposed RPS on board, deletion of this objective, at least as it relates to historic heritage, clearly cannot be recommended. The guidance from *King Salmon* as to the ordinary natural meaning of *"inappropriate"* in the context of a provision

²²⁶ Submission 806

²²⁷ Submissions 607, 615, 621 and 716: Supported in FS1105, FS1137 and FS1345

²²⁸ Policy 5.2.3

providing for protection of something inappropriate from subdivision use and development means that the objective, with or without reference to inappropriate development, would go further (be more restrictive) than implementation of the RPS or consistency with the Proposed RPS would require. However, we do not think that Mr Paetz's suggested wording referring to sympathetic development (on its own) is clear enough to endorse.

262. In summary, we recommend that the objective be reworded as follows:

"The District's important historic heritage values are protected by ensuring development is sympathetic to those values."

263. Taking account of the objectives recommended to be included in Section 3.2.2, we consider that this objective is the most appropriate way to achieve the purpose of the Act as it relates to urban character.

2.8. Section 3.2.4 – Goal – Natural Environment

264. As notified, this goal read:

"The protection of our natural environment and ecosystems".

- 265. A number of submissions supported this goal. Two submissions opposed it²²⁹. Of those, Submission 806 sought its deletion (along with the associated objectives and policies).
- 266. Mr Paetz did not recommend any amendment to this goal.
- 267. Even as a high-level aspirational objective, the protection of all aspects of the natural environment and ecosystems is unrealistic and inconsistent with Objective 3.2.1. Nor does the RPS require such an ambitious overall objective Objective 10.4.2 for instance seeks protection of natural ecosystems (and primary production) *"from significant biological and natural threats"*. Objective 10.4.3 seeks the maintenance and enhancement of the natural character of areas *"with significant indigenous vegetation and significant habitats of indigenous fauna"*.
- 268. The Proposed RPS addresses the same issue in a different way, focussing on the "values" of natural resources (and seeking they be maintained and enhanced²³⁰).
- 269. We consider it would therefore be of more assistance if some qualitative test were inserted so as to better reflect the direction provided at regional level (and Part 2 of the Act). Elsewhere in the PDP, reference is made to 'distinctive' landscapes and this is an adjective we regard as being useful in this context. The more detailed objectives provide clarity as to what might be considered 'distinctive' and the extent of the protection envisaged.
- 270. Accordingly, we recommend that this goal/high-level objective be reframed as follows:

"The distinctive natural environments and ecosystems of the District are protected."

271. We consider this is the most appropriate way to achieve the purpose of the Act in the context of a high-level objective related to the natural environment and ecosystems.

Submissions 806 and 807

²³⁰ Proposed RPS, Objective 3.1

2.9. Section 3.2.4 – Objectives – Natural Environment

272. Objective 3.2.4.1 as notified, read as follows:

"Promote development and activities that sustain or enhance the life supporting capacity of air, water, soils and ecosystems."

- 273. The RPS has a number of objectives seeking maintenance and enhancement, or alternatively safeguarding of life supporting capacity of land, water and biodiversity²³¹, reflecting the focus on safeguarding life supporting capacity in section 5 of the Act. In relation to fresh water and aquatic ecosystems, the NPSFM 2014 similarly has that emphasis. The Proposed RPS, by contrast, does not have the same focus on life supporting capacity, or at least not directly so. The combination of higher order provisions, however, clearly supports the form of this objective.
- 274. The only submissions on the objective either support the objective as notified²³², or seek that it be expanded to refer to maintenance of indigenous biodiversity²³³.
- 275. Mr Paetz recommended that the latter submission be accepted and reframing the objective to pitch it as environmental outcome, his version as attached to his reply evidence reads as follows:

"Ensure development and activities maintain indigenous biodiversity, and sustain or enhance the life supporting capacity of air, water, soil and ecosystems."

- 276. So framed, the objective still starts with a verb and therefore, arguably, states a course of action (policy) rather than an environmental outcome.
- 277. It might also be considered that shifting the '*policy*' from promoting an outcome to ensuring it occurs is a significant substantive shift that is beyond the scope of the submissions as above.
- 278. We accordingly recommend that this objective be reframed as follows:

"Development and land uses that sustain or enhance the life-supporting capacity of air, water, soil and ecosystems, and maintain indigenous biodiversity."

279. Objective 3.2.4.2 as notified read:

"Protect areas with significant Nature Conservation Values".

- 280. Submissions on this objective included requests for:
 - a. Expansion to apply to significant waterways²³⁴;
 - a. Substitution of reference to the values of Significant Natural Areas²³⁵;
 - b. Amendment to protect, maintain and enhance such areas²³⁶;

²³¹ RPS, Objectives 5.4.1, 6.4.3, 10.4.1..

²³² Submissions 600, 755: Supported in FS1209; Opposed in FS1034 – noting the discussion above regarding the efficacy of further submissions opposing submissions that support the notified provisions of the PDP

²³³ Submissions 339, 706: Opposed in FS1097, FS1162 and FS1254

²³⁴ Submission 117

²³⁵ Submission 378: Opposed in FS1049 and FS1095

²³⁶ Submission 598: Supported in FS1287; Opposed in FS1040

- c. Addition of reference to appropriate management as an alternative to protection²³⁷.
- 281. The version of this objective recommended by Mr Paetz in his reply evidence is altered only to express it as an environmental outcome.
- 282. Objective 10.4.3 of the RPS, previously noted, might be considered relevant to (and implemented by) this objective²³⁸.
- 283. As above, we recommend that the definition of '*Nature Conservation Values*' be clarified to remove policy elements and our consideration of this objective reflects that revised definition. We do not consider it is necessary to specifically state that areas with significant nature conservation values might be waterways. We likewise do not recommend reference to '*appropriate management*', since that provides no direction to decision-makers implementing the PDP.
- 284. However, we have previously recommended that maintenance of significant Nature Conservation Values be part of the objective relating both to agricultural land uses in rural areas and to diversification of existing activities. As such, we regard this objective as duplicating that earlier provision and unnecessary. For that reason²³⁹, we recommend that it be deleted.
- 285. Objective 3.2.4.3 as notified (and as recommended by Mr Paetz) read:

"Maintain or enhance the survival chances for rare, endangered or vulnerable species of indigenous plant or animal communities".

- 286. Submissions specifically on this point included:
 - a. Seeking that reference to be made to significant indigenous vegetation and significant habitats of indigenous fauna rather than as presently framed²⁴⁰;
 - b. Support for the objective in its current form²⁴¹;
 - c. Amendment to make the objective subject to preservation of the viability of farming in rural zones²⁴².
- 287. The reasons provided in Submission 378 are that the terminology used should be consistent with section 6 of the RMA.
- 288. While, as above, we do not regard the terminology of the Act²⁴³ as a panacea, on this occasion, the submitter may have a point. While significant areas of indigenous vegetation and significant habitats of indigenous fauna are matters the implementation of the PDP can affect (either positively or negatively), the survival chances of indigenous plant or animal communities will likely depend on a range of factors, some able to be affected by the PDP, and some not. Moreover, any area supporting rare, endangered, or vulnerable species will, in our view, necessarily have significant nature conservation values, as defined. Accordingly, for the same reasons as in relation to the previous objective, this objective duplicates provisions we

²³⁷ Submission 600: Supported in FS1097 and FS1209; Opposed in FS1034, FS1040 and FS1080

²³⁸ See also the Proposed RPS, Policy 3.1.9, which has a 'maintain or enhance' focus.

²³⁹ Consistent with the Real Journeys submission noted above

²⁴⁰ Submission 378: Supported in FS1097; Opposed in FS1049 and FS1095

²⁴¹ Submissions 339, 373, 600 and 706: Opposed in FS1034, FS1162, FS1209, FS1287 and FS1347

²⁴² Submission 701: Supported in FS1162

²⁴³ Or indeed of the RPS, which uses the same language at Objective 10.4.3

have recommended above. It might also be considered to duplicate Objective 3.2.4.1, as we have recommended it be revised, given that maintenance of indigenous biodiversity will necessarily include rare, endangered, or vulnerable species of indigenous plant or animal communities.

- 289. For these reasons, we recommend that this objective be deleted.
- 290. Objective 3.2.4.4 as notified, read:

"Avoid exotic vegetation with the potential to spread and naturalise."

- 291. Submissions on it varied from:
 - a. Support for the wording notified²⁴⁴;
 - b. Amendment to refer to avoiding or managing the effects of such vegetation²⁴⁵;
 - c. Amendment to "reduce wilding tree spread"²⁴⁶.
- 292. Submission 238²⁴⁷ approached it in a different way, seeking an objective focussing on promotion of native planting.
- 293. The thrust of the submissions in the last two categories listed above was on softening the otherwise absolutist position in the notified objective and Mr Paetz similarly recommended amendments to make the provisions less absolute.
- 294. The version of the objective he recommended with his reply evidence read:

"Avoid the spread of wilding exotic vegetation to protect nature conservation values, landscape values and the productive potential of land."

- 295. We have already noted the provisions of the RPS and the Proposed RPS which, in our view, support the intent underlying this objective. Policy 10.5.3 of the RPS (seeking to reduce and where practicable eliminate the adverse effects of plant pests) might also be noted²⁴⁸.
- 296. The section 32 report supporting Chapter 3²⁴⁹ records that the spread of wilding exotic vegetation, particularly wilding trees, is a significant problem in this District. In that context, an objective focusing on reduction of wilding tree spread or *'managing'* its effects appears an inadequate objective to aspire to.
- 297. We agree that the objective should focus on the outcome sought to be addressed, namely the spread of wilding exotic vegetation, rather than what should occur instead. However, we see no reason to complicate the objective by explaining the rationale for an avoidance position. Certainly, other objectives are not written in this manner.
- 298. Lastly, we recommend rephrasing the objective in line with the revised style recommended throughout. The end result (renumbered 3.2.4.2) would be:

²⁴⁴ Submissions 289, 373: Opposed in FS1091 and FS1347

²⁴⁵ Submission 590 and 600: Supported in FS1132 and FS 1209; Opposed in FS1034 and FS1040

²⁴⁶ Submission 608; Opposed in FS1034

²⁴⁷ Opposed in FS1107, FS1157, FS1226, FS1234, FS1239, FS1241, FS1242, FS1248 and FS1249

²⁴⁸ Refer also Proposed RPS, Policy 5.4.5 providing for reduction in the spread of plant pests.

²⁴⁹ Section 32 Evaluation Report- Strategic Direction at page 9

"The spread of wilding exotic vegetation is avoided."

299. Objective 3.2.4.5 as notified read:

"Preserve or enhance the natural character of the beds and margins of the District's lakes, rivers and wetlands."

- 300. A number of submissions sought that the effect of the objective be softened by substituting *"maintain"* for *"preserve"*²⁵⁰.
- 301. Some submissions sought that reference to biodiversity values be inserted²⁵¹.
- 302. Some submissions sought deletion of reference to enhancement and inclusion of protection from inappropriate subdivision, use and development²⁵².
- 303. Mr Paetz did not recommend any change to the notified objective.
- 304. The origins of this objective are in section 6(a) of the Act which we are required to recognise and provide for and which refers to the '*preservation*' of these areas of the environment, and the protection of them from inappropriate subdivision, use and development.
- 305. Objective 6.4.8 of the RPS is relevant on this aspect it has as its object: "to protect areas of natural character...and the associated values of Otago's wetlands, lakes, rivers and their margins".
- 306. By contrast, Policy 3.1.2 of the proposed RPS refers to managing the beds of rivers and lakes, wetlands, and their margins to maintain or enhance natural character.
- 307. The combination of the RPS and proposed RPS supports the existing wording rather than the alternatives suggested by submitters. While section 6(a) of the Act would on the face of it support insertion of reference to inappropriate subdivision, use and development, given the guidance we have from the Supreme Court in the *King Salmon* litigation as to the meaning of that phrase, we do not consider that either regional document is inconsistent with or fails to recognise and provide for the matters specified in section 6(a) on that account. We also do not consider that reference to biodiversity values is necessary given that this is already addressed in recommended Objective 3.2.4.1.
- 308. The RPS (and section 6(a) of the Act) would also support (if not require) expansion of this objective to include the water above lake and riverbeds²⁵³, but we regard this as being addressed by Objective 3.2.4.6 (to the extent it is within the Council's functions to address).
- 309. Accordingly, the only recommended amendment is to rephrase this as an objective (renumbered 3.2.4.3), in line with the style adopted above, as follows:

"The natural character of the beds and margins of the District's lakes, rivers and wetlands is preserved or enhanced."

²⁵⁰ See e.g. Submissions 607, 615, 621, 716: Supported in FS 1097, FS1105, FS 1137 and FS1345

²⁵¹ Submissions 339, 706: Opposed in FS 1015, FS1162, FS1254 and FS 1287

²⁵² Submissions 519, 598: Supported in FS 1015 and FS1287: Opposed in FS1356

²⁵³ See also the Water Conservation (Kawarau) Order 1997, to the extent that it identifies certain rivers in the District as being outstanding by reason of their naturalness.

310. Objective 3.2.4.6 as notified read:

"Maintain or enhance the water quality and function of our lakes, rivers and wetlands."

- 311. A number of submissions supported the objective as notified. The only submission seeking a substantive amendment, sought to delete reference to water quality²⁵⁴.
- 312. A focus on maintaining or enhancing water quality is consistent with Objective A2 of the NPSFM 2014, which the Council is required to give effect to. While that particular objective refers to <u>overall</u> quality, the decision of the Environment Court in *Ngati Kahungunu Iwi Authority v Hawkes Bay Regional Council*²⁵⁵ does not suggest that any great significance can be read into the use of the word 'overall'.
- 313. Similarly, while the policies of the NPSFM 2014 are directed at actions to be taken by Regional Councils, where land uses (and activities on the surface of waterways) within the jurisdiction of the PDP, impinge on water quality, we think that the objectives of the NPSFM 2014 must be given effect by the District Council as well.
- 314. One might also note Objective 6.4.2 of the RPS, that the Council is also required to give effect to, and which similarly focuses on maintaining and enhancing the quality of water resources.
- 315. Accordingly, we do not recommend deletion of reference to water quality in this context. The only amendment that is recommended is stylistic in nature, to turn it into an objective (renumbered 3.2.4.4) as follows:

"The water quality and functions of the District's lakes, rivers and wetlands is maintained or enhanced."

316. Objective 3.2.4.7 as notified read:

"Facilitate public access to the natural environment."

- 317. Submissions on this objective included:
 - a. Support for the objective as is²⁵⁶;
 - b. Seeking that *"maintain and enhance"* be substituted for *"facilitate"* and emphasising public access *'along'* rivers and lakes²⁵⁷;
 - c. Inserting a link to restrictions on public access created by a subdivision or development²⁵⁸;
 - d. Substituting *"recognise and provide for"* for *"facilitate"*²⁵⁹.
- 318. Mr Paetz in his reply evidence recommended no change to this particular objective.
- 319. To the extent that there is a difference between facilitating something and maintaining or enhancing it (any distinction might be seen to be rather fine), the submissions seeking that

²⁵⁴ Submission 600: Supported in FS1209; Opposed in FS1034 and FS1040.

²⁵⁵ [2015] NZEnvC50

²⁵⁶ Submissions 378, 625, 640: Opposed in FS1049, FS1095 and FS1347

²⁵⁷ Submissions 339, 706: Supported in FS1097, Opposed in FS1254 and FS1287

²⁵⁸ Submission 600: Supported in FS1209, Opposed in FS1034

²⁵⁹ Submission 806

change were on strong ground given that Objective 6.4.7 of the RPS (and section 6(d) of the Act) refers to maintenance and enhancement of public access to and along lakes and rivers. We do not think, however, that specific reference is required to lakes and rivers, since they are necessarily part of the natural environment.

- 320. We reject the suggestion that the objective should *"recognise and provide for"* public access, essentially for the reasons set out above²⁶⁰.
- 321. In addition, while in practice, applications for subdivision and development are likely to provide the opportunity to enhance public access to the natural environment, we do not think that the objective should be restricted to situations where subdivision or development will impede existing public access. Any consent applicant can rely on the legal requirement that consent conditions fairly and reasonably relate to the consented activity²⁶¹ to ensure that public access is not sought in circumstances where access has no relationship to the subjectmatter of the application.
- 322. Lastly, the objective requires amendment in order that it identifies an environmental outcome sought.
- 323. In summary, we recommend that this objective (renumbered 3.2.4.5) be amended to read:

"Public access to the natural environment is maintained or enhanced."

324. Objective 3.2.4.8 as notified read:

"Respond positively to Climate Change".

- 325. Submissions on it included:
 - a. General support²⁶²;
 - b. Seeking its deletion²⁶³;
 - c. Seeking amendment to focus more on the effects of climate change²⁶⁴.
- 326. Mr Paetz recommended in his reply evidence that the objective remain as notified.
- 327. As already noted, the RPS contains a relatively limited focus on climate change, and might in that regard be considered deficient given the terms of section 7(i) of the Act (added to the Act after the RPS was made operative). The Proposed RPS contains a much more comprehensive suite of provisions on climate change and might, we believe, be regarded as providing rather more reliable guidance. The focus of the Proposed RPS, consistently with section 7(i), is clearly on responding to the effects of climate change. As the explanation to Objective 4.2 records, *"the effects of climate change will result in social, environmental and economic costs, and in some circumstances benefits".* The Regional Council's view, as expressed in the Proposed RPS, is that that change needs to be planned for.

²⁶⁰ Paragraph 58ff above

²⁶¹ Refer *Newbury District Council v Secretary of State for the Environment* [1981] AC 578 and the many cases following it in New Zealand

²⁶² Submissions 117, 339, 708: Opposed in FS 1162

²⁶³ Submission 807

²⁶⁴ Submissions 598, 806 and 807 (in the alternative): Supported in FS1287; Opposed in FS1034

- 328. Against that background, we had difficulty understanding exactly what the outcome is that this objective is seeking to achieve. The sole suggested policy relates to the interrelationship of urban development policies with greenhouse gas emission levels, and their contribution to global climate change. As such, this objective appears to be about responding positively to the causes of global climate change, rather than responding to its potential effects.
- 329. At least since the enactment of the Resource Management (Energy and Climate Change) Amendment Act 2004, the focus of planning under the Act has been on the effects of climate change rather than on its causes.
- 330. It also appeared to us that to the extent that the PDP could influence factors contributing to global climate change, other objectives (and policies) already address the issue.
- 331. Accordingly, as suggested by some of the submissions noted above, and consistently with both the Proposed RPS and section 7(i) of the Act, the focus of District Plan provisions related to climate change issues should properly be on the effects of climate change. The most obvious area²⁶⁵ where the effects of climate change are relevant to the final form of the District Plan is in relation to management of natural hazards. We have already discussed how that might be incorporated into the high level objectives of Chapter 3. While there are other ways in which the community might respond to the effects of climate change, these arise in the context of notified Policy 3.2.1.3.2. We consider Objective 3.2.4.8 is unclear and adds no value. While it could be amended as some submitters suggest, to focus on the effects of climate change, we consider that this would duplicate other provisions addressing the issues more directly. In our view, the better course is to delete it.
- 332. In summary, we consider that the objectives recommended for inclusion in Section 3.2.4 are individually and collectively the most appropriate way to achieve the purpose of the Act as it relates to the natural environment and ecosystems.

2.10. Section 3.2.5 Goal – Landscape Protection

333. As notified, this goal read:

"Our distinctive landscapes are protected from inappropriate development."

- 334. A number of submissions supported this goal.
- 335. Submissions seeking amendment to it sought variously:
 - a. Amendment to recognise the operational and locational constraints of infrastructure²⁶⁶.
 - a. Substitution of reference to the values of distinctive landscapes²⁶⁷.
 - b. Substitution of reference to the values of *'outstanding'* landscapes and insertion of reference to the adverse effects of inappropriate development on such values²⁶⁸.
- 336. A number of submissions also sought deletion of the whole of Section 3.2.5.
- 337. Mr Paetz did not recommend any amendment to this goal.

²⁶⁵ See Submission 117 in this regard

²⁶⁶ Submissions 251, 433: Supported in FS1029, FS1061 and FS1085

²⁶⁷ Submission 807

²⁶⁸ Submission 806

- 338. The RPS focuses on outstanding landscapes²⁶⁹, reflecting in turn the focus of section 6(b) of the Act. The Proposed RPS, however, has policies related to both outstanding and highly valued landscapes, with differing policy responses depending on the classification, within the umbrella of Objective 3.2 seeking that significant and highly-valued natural resources be identified, and protected or enhanced.
- 339. Like the Proposed RPS, the subject matter of Section 3.2.5 is broader than just the outstanding natural landscapes of the District. Accordingly, it would be inconsistent to limit the higher-level objective to those landscapes.
- 340. For the same reason, a higher-level objective seeking the protection of both outstanding natural landscapes and lesser quality, but still distinctive, landscapes goes too far, even with the qualification of reference to inappropriate development. As discussed earlier in this report, given the guidance of the Supreme Court in *King Salmon* as to the correct interpretation of qualifications based on reference to inappropriate subdivision use and development, it is questionable whether reference to inappropriate development in this context adds much. To that extent, we accept the point made in legal submissions for Trojan Helmet Ltd that section 6 and 7 matters should not be conflated by seeking to protect all landscapes.
- 341. The suggestion in Submissions 806 and 807 that reference might be made to the values of the landscapes in question is one way in which the effect of the goal/higher-level objective could be watered down. But again, this would be inconsistent with objectives related to outstanding natural landscapes, which form part of Section 3.2.5.
- 342. We recommend that these various considerations might appropriately be addressed if the goal/higher order objective were amended to read:

"The retention of the District's distinctive landscapes."

343. We consider that this is the most appropriate way to achieve the purpose of the Act in the context of a high-level objective related to landscapes.

2.11. Section 3.2.5 Objectives - Landscapes

344. Objective 3.2.5.1 as notified read:

"Protect the natural character of Outstanding Natural Landscapes and Outstanding Natural Features from subdivision, use and development."

- 345. This objective and Objective 3.2.5.2 following it (related to non-outstanding rural landscapes) attracted a large number of submissions, and evidence and submissions on them occupied a substantial proportion of the Stream 1B hearing. The common theme from a large number of those submitters and their expert witnesses was that Objective 3.2.5.1 was too protective of ONLs in particular, too restrictive of developments in and affecting ONLs, and would frustrate appropriate development proposals that are important to the District's growth²⁷⁰.
- 346. Some suggested that the objective as notified would require that all subdivision use and development in ONLs and ONFs be avoided.²⁷¹ If correct, that would have obvious costs to the

²⁶⁹ RPS, Objectives 5.4.3, 6.4.8

²⁷⁰ See e.g. Mr Jeff Brown's evidence at paragraph 2.3.

²⁷¹ E.g. Ms Louise Taylor, giving evidence for Matukituki Trust

District's economy and to future employment opportunities that would need to be carefully considered.

- 347. As already noted, a number of submissions sought the deletion of the entire Section 3.2.5²⁷².
 As regards Objective 3.2.5.1, many submitters sought reference be inserted to *"inappropriate"* subdivision, use and development²⁷³.
- 348. One submitter combined that position with seeking that adverse effects on natural character of ONLs and ONFs be avoided, remedied or mitigated, as opposed to their being protected²⁷⁴.
- 349. Another suggestion was that the objective be broadened to refer to landscape values and provide for adverse effects on those values to be avoided, remedied or mitigated²⁷⁵.
- 350. The Council's corporate submission sought specific reference to indigenous flora and fauna be inserted into this objective²⁷⁶.
- 351. Submission 810²⁷⁷ sought a parallel objective (and policy) providing for protection and mapping of wāhi tupuna.
- 352. The more general submissions²⁷⁸ seeking provision for infrastructure also need to be kept in mind in this context.
- 353. In his Section 42A Report, Mr Paetz sought to identify the theme underlying the submissions on this objective by recommending that it be amended to read:

"Protect the quality of the Outstanding Natural Landscapes and Outstanding Natural Features from subdivision, use and development."

- 354. His reasoning was that a focus solely on the natural character of ONLs and ONFs was unduly narrow and not consistent with "*RMA terminology*". He did not, however, recommend acceptance of the many submissions seeking insertion of the word '*inappropriate*' essentially because it was unnecessary "*in saying* '*Protect the quality of the outstanding natural landscapes and outstanding natural features from subdivision, use and development*', the '*inappropriate*' test is implicit i.e. Development that does not protect the quality will be inappropriate."²⁷⁹
- 355. By his reply evidence, Mr Paetz had come round to the view that the submitters on the point (and indeed many of the planning witnesses who had given evidence) were correct and that the word '*inappropriate*' ought to be added. He explained his shift of view on the basis that

E.g. Submissions 632, 636, 643, 669, 688, 693, 702: Supported in FS1097; Opposed in FS1219, FS1252, FS1275, FS1283 and FS1316

E.g. Submissions 355, 375, 378, 502, 519, 581, 598, 607, 615, 621, 624, 716, 805: Supported in FS1012, FS1015, FS1097, FS1117, FS1137, FS1282 and FS1287; Opposed in FS1049, FS1095 FS1282, FS1320 and FS1356

²⁷⁴ Submission 519: Supported in FS1015, FS1097 and FS1117; Opposed in FS1282 and 1356

²⁷⁵ Submissions 806 and 807

²⁷⁶ Submission 809: Opposed in FS1097

²⁷⁷ Supported in FS1098; Opposed in FS1132

²⁷⁸ Submissions 251 and 433: Supported in FS1029, FS1061 and FS1085

²⁷⁹ Section 42A Report at 12,103

that amendment would enable applicants "to make their case on the merits in terms of whether adverse impacts on ONFs or ONLs, including component parts of them, is justified"²⁸⁰.

- 356. Mr Paetz's Section 42A Report reflects the decision of the Supreme Court in the *King Salmon* litigation previously noted. His revised stance in his reply evidence implies that the scope of appropriate subdivision, use and development in the context of an objective seeking protection of ONLs and ONFs from inappropriate subdivision, use and development is broader than that indicated by the Supreme Court.
- 357. The legal basis for Mr Paetz's shift in position is discussed in the reply submissions of counsel for the Council. Counsel's reply submissions²⁸¹ emphasize the finding of the Supreme Court that section 6 does not give primacy to preservation or protection and draws on the legal submissions of counsel for the Matukituki Trust to argue that a protection against *'inappropriate'* development is not necessarily a protection against any development, but that including reference to it allows a case to be made that development is appropriate.
- 358. This in turn was argued to be appropriate in the light of the extent to which the district has been identified as located within an ONL or ONF (96.97% based on the notified PDP maps).
- 359. Although not explicitly saying so, we read counsel for the Council's reply submissions as supporting counsel for a number of submitters who urged us to take a '*pragmatic*' approach to activities within or affecting ONLs or ONFs²⁸².
- 360. Counsel for Peninsula Bay Joint Venture²⁸³ argued also ²⁸⁴ that Objective 3.2.5.1 failed to implement the RPS because the relevant objective in that document²⁸⁵ refers to protection of ONLs and ONFs *"from inappropriate subdivision, use and development".*
- 361. We agree that the objectives and policies governing ONFs and ONLs are of critical importance to the implementation of the PDP. While as at the date of the Stream 1B hearing, submissions on the demarcation of the ONLs and ONFs had yet to be heard, it was clear to us that a very substantial area of the district would likely qualify as either an ONL or an ONF. Dr Marion Read told us that this District was almost unique because the focus was on identifying what landscapes are not outstanding, rather than the reverse. As above, Council staff quantified the extent of ONLs and ONFs mapped in the notified PDP as 96.97%²⁸⁶.
- 362. Given our recommendation that there should be a strategic chapter giving guidance to the implementation of the PDP as a whole, the objective in the strategic chapter related to activities affecting ONLs and ONFs is arguably the most important single provision in the PDP.
- 363. For precisely this reason, we consider that this objective needs to be robust, in light of the case law and the evidence we heard, and clear as to what outcome is being sought to be achieved.

²⁸⁰ M Paetz, Reply Evidence at 5.23.

²⁸¹ At 6.6

²⁸² Mr Goldsmith for instance (appearing for Ayrburn Farms Ltd, Bridesdale Farms Ltd, Mt Cardrona Station) observed that elements of the existing planning regime for ONL's exhibited a desirable level of pragmatism.

²⁸³ Submission 378

²⁸⁴ Written submissions at paragraph 32

²⁸⁵ Objective 5.4.3

²⁸⁶ See QLDC Memorandum Responding to Request for Further Information Streams 1A & 1B, Schedule 3

364. The starting point is that, as already noted, the Supreme Court in *King Salmon* found that:

"We consider that where the term 'inappropriate' is used in the context of protecting areas from inappropriate subdivision, use or development, the natural meaning is that "inappropriateness" should be assessed by reference to what it is that is sought to be protected.²⁸⁷"

- 365. When we discussed the matter with Mr Gardner-Hopkins, at that point acting as counsel for Kawarau Jet Services, he agreed that we were duty bound to apply that interpretation, but having said that, in his submission, the point at which effects tip into being inappropriate takes colour from the wider policy framework and factual analysis.
- 366. That response aligns with the Environment Court's decision in *Calveley v Kaipara DC*²⁸⁸ that Ms Hill²⁸⁹ referred us to. That case concerned both a resource consent appeal and an appeal on a plan variation. In the context of the resource consent appeal, the Environment Court emphasised that when interpreting the meaning of *"inappropriate subdivision, use and development"* in a particular plan objective, it was necessary to consider the objective in context (in particular in the context of the associated policy seeking to implement it). In that case, the policy supported an interpretation of the objective that was consistent with the natural and ordinary meaning identified by the Supreme Court in *King Salmon,* as above. However, as the Environment Court noted, neither the objective nor the policy suggested that subdivision development inevitably must be inappropriate. The Court found²⁹⁰ that both the objective and policy recognised the potential for sensitively designed and managed developments to effectively protect ONL values and characteristics.
- 367. In that regard, it is worth noting that the Supreme Court in *King Salmon* likewise noted that a protection against *'inappropriate'* development is not necessarily protection against *'any'* development, but rather it allows for the possibility that there may be some forms of *'appropriate'* development²⁹¹. That comment was made in the context of the Supreme Court's earlier finding as to what inappropriate subdivision, use and development was, as above.
- 368. Ultimately, though, we think that the *Calveley* decision is of peripheral assistance because the issue we have to confront is whether this particular objective should refer to protection of ONLs and ONFs from inappropriate subdivision, use and development. The wording of the policy seeking to implement the objective is necessarily consequential on that initial recommendation. Accordingly, while we of course accept the Environment Court's guidance that a supporting policy might assist in the interpretation of the objective, the end result is somewhat circular given that we also have to recommend what form the supporting policy(ies) should take.
- 369. We should note that Ms Hill also referred us to the Board of Inquiry decision on the Basin Bridge Notice of Requirement, but we think that the Board of Inquiry's decision does not particularly assist in our inquiry other than to the extent that the Board recorded its view that

²⁸⁷ [2016] NZSC38 at [101]

²⁸⁸ [2014] NZEnvC 182

²⁸⁹ Counsel for Ayrburn Farm Estate Limited, Bridesdale Farm Developments Limited, Shotover Country Limited, Mt Cardrona Station Limited

²⁹⁰ At [132]

²⁹¹ King Salmon at [98]

it was obliged by the Supreme Court's decision to approach and apply Part 2 of the Act having regard to the natural meaning of *"inappropriate"* as above²⁹².

370. Objective 5.4.3 of the RPS that the PDP is required to implement (absent invalidity, incompleteness or ambiguity) seeks:

"To protect Otago's outstanding natural features and landscapes from inappropriate subdivision, use and development."

- 371. Objective 5.4.3 is expressed in almost exactly the same terms as section 6(b) of the Act. There is accordingly no question (in our view) that the RPS is completely consistent with Part 2 of the Act in this regard. It also means that cases commenting on the interpretation of section 6(b), and indeed the other subsections using the same phraseology, are of assistance in interpreting the RPS. In that regard, while, as the Environment Court in *Calveley* has noted, the term *"inappropriate"* might take its meaning in plans from other provisions that provide the broader context, in the context of both RPS Objective 5.4.3 and section 6, 'inappropriate' should clearly be interpreted in the manner that the Supreme Court has identified²⁹³.
- 372. As counsel for the Council noted in their reply submissions, the Supreme Court stated that section 6 does not give primacy to preservation or protection. We think however, that Counsel's submissions understate the position, because what the Supreme Court actually said was:

"Section 6 does not, we agree, give primacy to preservation or protection; it simply means that provision must be made for preservation and protection as part of the concept of sustainable management."²⁹⁴

- 373. The Supreme Court went on from that statement to say that a Plan could give primacy for preservation or protection and in the Court's view, that was what the NZCPS policies at issue had done.
- 374. The point that has troubled us is how in practice one could make provision for the protection, in this case of ONLs and ONFs, whether as part of the concept of sustainable management (or as implementing Objective 5.4.3), without actually having an objective seeking that ONLs and ONFs be protected. We discussed this point with Mr Gardner-Hopkins²⁹⁵ who submitted that while there has to be an element of protection and preservation of ONLs in the PDP, we had some discretion as to where to set the level of protection. Mr Gardner-Hopkins noted that the Supreme Court had implied that there were environmental bottom lines in Part 2, but that they were somewhat "saggy" in application.
- 375. We think that counsel may have been referring in this regard to the discussion at paragraph [145] of the Supreme Court's decision in which the Court found that even in the context of directive policies requiring avoidance of adverse effects, it was improbable that it would be necessary to prohibit an activity that has a minor or transitory adverse effect, even where the natural character sought to be preserved was outstanding.

²⁹² Final report and decision of the Board of Inquiry into the Basin Bridge Proposal at paragraph [188](c)

²⁹³ As the Basin Bridge Board of Inquiry found

²⁹⁴ King Salmon at [149]

²⁹⁵ At this point appearing for the Matukituki Trust

- 376. We think, therefore, that we would be on strong ground to provide in Objective 3.2.5.1, that ONLs and ONFs should be protected from adverse effects that are more than minor and/or not temporary in duration²⁹⁶. This approach would also meet the concern of a number of parties that the objective should not indicate or imply that all development in ONLs and ONFs is precluded²⁹⁷.
- 377. Based on our reading of the Supreme Court's decision in *King Salmon* however, if the adverse effects on ONLs and ONFs are more than minor and/or not temporary, it is difficult to say that the ONL or ONF, as the case may be, is being protected. Similarly, if the relevant ONL or ONF is not being protected, it is also difficult to see how any subdivision, use or development could be said to be 'appropriate'.
- 378. Even if we are wrong, and *King Salmon* is not determinative on the ambit of '*inappropriate subdivision use and development'*, we also bear in mind the general point we made above, based on the guidance of the Environment Court in its ODP decision C74/2000 at paragraph [10] that it was not appropriate to leave these policy matters for Council to decide on a case by case basis.
- 379. We do not accept the argument summarised above that was made for Peninsula Bay Joint Venture that because the RPS objective refers to inappropriate subdivision, use and development, so too must Objective 3.2.5.1. The legal obligation on us is to give effect to the RPS²⁹⁸. The Supreme Court decision in *King* Salmon confirms that that instruction means what it says. The Supreme Court has also told us, however, that saying that ONL's must be protected from inappropriate subdivision, use and development does not create an open-ended discretion to determine whether subdivision, use and development is 'appropriate' on a case-by-case basis. By contrast, it has held that any discretion is tightly controlled and must be referenced back to protection of the ONL or ONF concerned. Accordingly, omitting reference to inappropriate subdivision, use and development does not in our view fail to give effect to the RPS, because it makes no substantive difference to the outcome sought.
- 380. The Proposed RPS approaches ONLs and ONFs in a slightly different way. Policy 3.2.4 states that outstanding natural features and landscapes should be protected by, among other things, avoiding adverse effects on those values that contribute to the significance of the natural feature or landscape.
- 381. The Proposed RPS would certainly not support an open-ended reference to inappropriate subdivision, use and development. It does, however, support Mr Paetz's recommendation that the focus not be solely on the natural character of ONLs and ONFs. While we had some concerns as to the ambiguity that might result if Mr Paetz's initial recommendation (in his Section 42A Report) were accepted, and reference be made to the quality of ONLs and ONFs, we think he was on strong ground identifying that natural character is not the only quality of ONLs and ONFs. We note that the planning witness for Allenby Farms Limited and Crosshill Farms Limited, Mr Duncan White, supported the reference in the notified objective to natural character as being "the significant feature of ONLs and ONFs".

²⁹⁶ Mr White, planning witness for Allenby Farms Ltd and Crosshill Farms Ltd, supported that approach.

²⁹⁷ This was a rationale on which Mr Dan Wells, for instance, supported addition of the word 'inappropriate' to the notified objective.

²⁹⁸ Section 75(3)(c) of the Act

²⁹⁹ D White, EiC at 3.2

- 382. Mr White, however, accepted that the so-called *Pigeon Bay* criteria for landscapes encompassed a wide variety of matters, not just natural character.
- 383. Mr Carey Vivian suggested to us that the objective might refer to "*the qualities*" of ONLs and ONFs, rather than "*the quality*" as Mr Paetz had recommended. It seems to us, however, that broadening the objective in that manner would push it too far in the opposite direction.
- 384. In our view, some aspects of ONLs and ONFs are more important than others, as the Proposed RPS recognises. Desirably, one would focus on the important attributes of the particular ONL and ONF in question³⁰⁰. The PDP does not, however, identify the particular attributes of each ONL or ONF. The ODP, however, focuses on the landscape values, visual amenity values and natural character of ONLs in the Wakatipu Basin, and we recommend that this be the focus of the PDP objective addressing ONLs and ONFs more generally accepting in part a submission of UCES that, at least in this regard, there is value in rolling over the ODP approach.
- 385. Identifying the particular values of ONLs and ONFs of most importance also responds to submissions made by counsel for Skyline Enterprises Ltd and others that the restrictive provisions in the notified plan had not been justified with reference to the factors being protected.
- 386. An objective seeking no more than minor effects on ONLs and ONFs would effectively roll over the ODP in another respect. That is the policy approach in the ODP for ONLs in the Wakatipu Basin and for ONFs.
- 387. The structure of the ODP in relation to ONLs and ONFs is to have a very general objective governing landscape and visual amenity values, supported by separate policies for ONLs in the Wakatipu Basin, ONLs outside the Wakatipu Basin and ONFs. Many of the policies for the Wakatipu Basin ONLs and ONFs are identical. At least in appearance, the policies of the ODP are more protective of ONLs in the Wakatipu Basin than outside that area. The key policies governing subdivision and development outside the Wakatipu Basin focus on the capacity of the ONLs to absorb change, avoiding subdivision and development in those parts of the ONLs with little or no capacity to absorb change and allowing limited subdivision and development in those areas with a higher potential to absorb change. We note though that capacity to absorb change will be closely related to the degree of adverse effects when landscape and visual amenity values are an issue and so the difference between the two may be more apparent than real.
- 388. Submitters picked up on the different approach of the PDP from the ODP in this regard. UCES supported having a common objective and set of policies for ONLs across the district, utilising the objectives, and policies (and assessment matters and rules) in the ODP that apply to the ONLs of the Wakatipu Basin. When he appeared before us in Wanaka, counsel for Allenby Farms Limited, Crosshill Farms Limited and Mt Cardrona Station Limited, Mr Goldsmith, argued that when the Environment Court identified in its Decision C180/99 the desirability of a separate and more restricted policy regime for the Wakatipu Basin ONLs, it had good reason for doing so (based on the greater development pressures in the Wakatipu Basin, the extent of existing development activity and the visibility of the ONLs from the Basin floor). Mr Goldsmith submitted that there is no evidence that those factors do not still apply, and that accordingly the different policy approaches for Wakatipu Basin ONLs, compared to the ONL's in the balance of the District should be retained.

³⁰⁰ Refer the recommendations of Report 16

- 389. This relief was not sought by Mr Goldsmith's clients in their submissions and so we have regarded it as an example of a submitter (or in this case three submitters) seeking to rely on the collective scope provided by other unspecified submissions (i.e. the point discussed earlier in this report). In this particular case, the argument Mr Goldsmith pursued arguably falls within the jurisdiction created by the submissions already noted seeking deletion of the whole of Section 3.2.5 and we have accordingly considered it on its merits.
- 390. Discussing the point with us, Mr Goldsmith agreed that the Environment Court's key findings were based on evidence indicating a need for stringent controls on the Wakatipu Basin and a lack of evidence beyond that. While he agreed that the lack of evidence before the Environment Court in 1999 should not determine the result in 2016 (when we heard his submissions), Mr Goldsmith submitted that there was no evidence before us that the position has changed materially. We note, however, that Mr Haworth suggested to us that the contrary was the case, and that development pressure had increased significantly throughout the District since the ODI was written³⁰¹. Mr Haworth provided a number of examples of residential development having been consented in the ONLs of the Upper Clutha and also drew our attention to the tenure review process having resulted in significant areas of freehold land becoming available for subdivision and development within ONLs.
- 391. In addition, the Environment Court's decision in 1999 reflected the then understanding of the role of section 6(b) of the Act in the context of Part 2 as a whole³⁰². That position has now been overtaken by the Supreme Court's decision in *King Salmon*, that we have discussed extensively already. The Supreme Court's decision means that we must find a means to protect ONLs and ONFs as part of the implementation of the RPS and, in consequence, the sustainable management of the District's natural and physical resources. In that context, we think that a different policy regime between ONLs in different parts of the district might be justified if they varied in quality (if all of them are outstanding, but some are more outstanding than others). But no party sought to advance an argument (or more relevantly, called expert evidence) along these lines.
- 392. We accordingly do not accept Mr Goldsmith's argument. We find that it is appropriate to have one objective for the ONLs and ONFs of the District and that that objective should be based upon protecting the landscape and visual amenity values and the natural character of landscapes and features from more than minor adverse effects that are not temporary in nature.
- 393. We do not consider that reference is required to wahi tupuna given that this is addressed in section 3.2.7.
- 394. We record that we have considered the submission of Remarkables Park Limited³⁰³ and Queenstown Park Limited³⁰⁴ that, in effect, a similar approach to that in the ODP should be taken, with a very general objective supported by more specific policies. The structure of the PDP is, at this strategic level, one objective for ONLs and ONFs, and another objective for other rural landscapes. We regard that general approach as appropriate. Once one gets to the point of determining that there should be an objective that is specific to ONLs and ONFs, it is not

³⁰¹ J Haworth, Submissions and Evidence at page 16

³⁰² Refer C180/99 at paragraph [69]

³⁰³ Submission 806

³⁰⁴ Submission 807

appropriate, for the reasons already canvassed, that the outcome aspired to is one which provides for avoiding, remedying or mitigating adverse effects³⁰⁵.

- 395. The last point that we need to examine before concluding our recommendation is whether an objective that does not provide for protection of ONLs and ONFs from inappropriate subdivision, use and development fails to provide for critical infrastructure and/or fails to give effect to the NPSET 2008.
- 396. QAC expressed concern that an overly protective planning regime for ONLs and ONFs would constrain its ability to locate and maintain critical meteorological monitoring equipment that must necessarily be located at elevated locations around Queenstown Airport which are currently classified as ONLs or ONFs. QAC also noted that Airways Corporation operates navigational aids on similar locations which are critical to the Airport's operations³⁰⁶. QAC did not provide evidence though that suggested that the kind of equipment they were talking about would have anything other than a minor effect on the ONLs or ONFs concerned.
- 397. Transpower New Zealand also expressed concern about the potential effect of an overly protective regime for ONLs on the National Grid. The evidence for Transpower was that, there is an existing National Grid line into Frankton through the Kawarau Gorge and while the projected population increases would suggest a need to upgrade that line within the planning period of the PDP, the nature of the changes that would be required would be barely visible from the ground. The Transpower representatives who appeared before us accepted that that would be in the category of "*minor*" adverse effects. They nevertheless emphasised the need to provide for currently unanticipated line requirements that would necessarily have to be placed in ONLs given that the Wakatipu Basin is ringed with ONLs (assuming the notified plan provisions in this regard remain substantially unchanged). Counsel for Transpower, Ms Garvan, and Ms Craw, the planning witness for Transpower, drew our attention to Policy 2 of the NPSET 2008, which reads:

*"In achieving the purpose of the Act, decision-makers must recognise and provide for the effective operation, maintenance, upgrading and development of the electricity transmission network.*³⁰⁷*"*

398. They also emphasised the relevance of Policy 8 of the NPSET 2008, which reads as follows:

"In rural environments, planning and development of the transmission system should seek to avoid adverse effects on outstanding natural landscapes, areas of high natural character and areas of high recreation value and amenity and existing sensitive activities."

399. Ms Craw also referred us to the provisions of the Proposed RPS suggesting that the PDP is inconsistent with the Proposed RPS. We note in this regard that Policy 4.3.3 of the Proposed RPS reads:

³⁰⁵ We note the planning evidence of Mr Tim Williams in this regard: Mr Williams was of the opinion (stated at his paragraph 14) that high-level direction for protection and maintenance of the District's nationally and internationally revered landscapes was appropriate.

³⁰⁶ Consideration of such equipment now needs to factor in the provisions in the Proposed RPS indicating that it is infrastructure, whose national and regional significance should be recognised (Policy 4.3.2(e)).

³⁰⁷ The NPSET 2008 defines the electricity transmission network to be the National Grid.

"Minimise adverse effects from infrastructure that has national or regional significance, by all of the following:

...

(b) Where it is not possible to avoid locating in the areas listed in (a) above [which includes outstanding natural features and landscapes], avoiding significant adverse effects on those values that contribute to the significant or outstanding nature of those areas;..."

- 400. We tested the ambit of the relief Transpower was contending might be required to give effect to the NPSET 2008, by suggesting an unlikely hypothetical example of a potential new national grid route³⁰⁸ and inviting comment from Transpower's representatives as to whether the NPSET 2008 required that provision be made for it. Counsel for Transpower accepted that the PDP was not required to enable the National Grid in every potential location, but rejected any suggestion that the PDP need only provide for Transpower's existing assets and any known future development plans³⁰⁹.
- 401. We enquired of counsel whether, if the NPSET 2008 requires the PDP to enable the National Grid in circumstances where that would have significant adverse effects on ONLs or ONFs, the NPSET 2008 might itself be considered to be contrary to Part 2 and therefore within one of the exceptions that the Supreme Court noted in *King Salmon* to the general principle that a Council is not able to circumvent its obligation to give effect to a relevant National Policy Statement by a reference to an overall broad judgement under section 5.
- 402. We invited Counsel for Transpower New Zealand Limited to file further submissions on this point.
- 403. Unfortunately, the submissions provided by Counsel for Transpower did not address the fundamental point, which is that the Supreme Court expressly stated that:

".... If there was an allegation going to the lawfulness of the NZCPS, that would have to be resolved before it could be determined whether a decision-maker who gave effect to the NZCPS as it stood was necessarily acting in accordance with pt 2."³¹⁰

- 404. To the extent that counsel for Transpower relied on a recent High Court decision addressing the relevance of the NPSFM 2011 to a Board of Inquiry decision³¹¹, we note that the consistency or otherwise of the NPSFM 2011 with Part 2 of the Act was not an issue in that appeal. Rather, the point of issue was whether the Board of Inquiry had correctly given effect to the NPSFM 2011.
- 405. More recently, the High Court in *Transpower New Zealand Ltd v Auckland Council*³¹² has held that national policy statements promulgated under section 45 of the Act (like the NPSET) are not an exclusive list of relevant matters and do not necessarily encompass the statutory purpose. The High Court found specifically³¹³ that the NPSET is not as all-embracing of the Act's purpose set out in section 5 as is the New Zealand Coastal Policy Statement and that a decision-maker can properly consider the Act's statutory purpose, and other Part 2 matters,

³⁰⁸ From Frankton to Hollyford, via the Routeburn Valley

Addendum to legal submissions on behalf of Transpower New Zealand Limited dated 21 March 2016 at paragraph 2.

³¹⁰ King Salmon at [88]

³¹¹ Hawke's Bay and Eastern Fish and Game Council v Hawke's Bay RC [2015] 2 NZLR 688

³¹² [2017] NZHC 281

³¹³ Ibid at [84]

as well as the NPSET, when exercising functions and powers under the Act. As the Court observed, that does not mean we can ignore the NPSET; we can and should consider it and give it such weight as we think necessary.

- 406. Ultimately, we do not think we need to reach a conclusion as to whether the NPSET 2008 is consistent with Part 2 of the Act for the purposes of this report, because the NPSET 2008 does not expressly say that Transpower's development and expansion of the national grid may have significant adverse effects on ONLs or ONFs. Policy 8 says that Transpower must seek to avoid adverse effects, but gives no guidance as to how rigorously that policy must be pursued. Similarly, Policy 2 gives no indication as to the extent to which development of the National Grid must be provided for. It might also be considered that a contention that Transpower should be able to undertake developments with significant adverse effects on ONLs would be contrary to the Proposed RPS policy Ms Craw relied on (given that a significant adverse effect on ONLs will almost certainly be a significant adverse effect on the values that make the landscape outstanding).
- 407. In circumstances where Transpower did not present evidence suggesting any compelling need to provide for significant adverse effects of the National Grid on ONLs and ONFs, we do not think that the primary objective of the PDP should be qualified to make such provision.
- 408. We accept Mr Renton, giving evidence for Transpower, did suggest that there might be cause to route a National Grid line up the Cardrona Valley and over the Crown Range Saddle. However, he did not present this as anything more than a hypothetical possibility.
- 409. We note that the Environment Court came to a similar conclusion when considering the relevance of the NPSET 2008 to objectives and policies governing protection of indigenous biodiversity in the Manawatu-Wanganui Region, commenting³¹⁴:

"As with the NPSREG, we do not find that the NPSET gives electricity transmission activities so special a place in the order of things that it should override the regime that applies to indigenous biodiversity. In any case, we were not persuaded that this regime would present insurmountable obstacles to continuing to operate and expand the electricity transmission network to meet the needs of present and future generations."

410. In summary, while we think that there does need to be additional provision for infrastructure, including, but not limited to, the National Grid, in the more specific policies in Chapter 6 implementing this objective, we recommend that Objective 3.2.5.1 be amended to read as follows:

"The landscape and visual amenity values and the natural character of Outstanding Natural Landscapes and Outstanding Natural Features are protected from adverse effects of subdivision, use and development that are more than minor and/or not temporary in duration."

411. Turning to non-outstanding landscapes, Objective 3.2.5.2 as notified read:

"Minimise the adverse landscape effects of subdivision, use or development in specified Rural Landscapes."

412. A large number of submissions sought to amend this objective so as to create a greater range of acceptable adverse effects. Suggestions included:

³¹⁴ Day et al v Manawatu-Wanganui RC [2012] NZEnvC 182 at 3-127

- a. Substituting recognition of rural landscape values in conjunction with making provision for management of adverse effects³¹⁵;
- b. Providing for recognition of those values with no reference to adverse effects³¹⁶;
- c. Providing for management, or alternatively avoiding, remedying or mitigating of adverse effects³¹⁷;
- d. Inserting reference to inappropriate subdivision use and development³¹⁸;
- e. Shifting the focus from adverse landscape effects to adverse effects on natural landscapes³¹⁹;
- f. Incorporating reference to the potential to absorb change, among other things by incorporating current Objective 3.2.5.3 as a policy under this objective³²⁰.
- 413. In his Section 42A Report, Mr Paetz expressed the view that while the word 'minimise' was utilised in this objective to provide greater direction, that level of direction might not be appropriate in rural areas not recognised as possessing outstanding landscape attributes. He recommended alternative wording that sought to maintain and enhance the landscape character of the Rural Landscape Classification, while acknowledging the potential "for managed and low impact change". When Mr Paetz appeared to give evidence, we discussed with him whether the two elements of his suggested amended objective ('maintain and enhance' v 'managed and low impact change') were internally contradictory³²¹.
- 414. In his reply evidence, Mr Paetz returned to the point³²². He acknowledged that there is at least probably, some tension or ambiguity introduced by the combination of terms and revised his recommendation so that if accepted, the objective would read:

"The quality and visual amenity values of the Rural Landscapes [the amended term for the balance of rural areas that Mr Paetz recommended] *are maintained and enhanced."*

- 415. The common feature of the relief sought by a large number of the submissions summarised above is that, if accepted, they would have the result that the objective for non-outstanding rural landscapes would not identify any particular outcome against which one could test the success or otherwise of the policies seeking to achieve the objective.
- 416. We have discussed earlier the need for the PDP objectives to be meaningful and to identify a desired environmental outcome. Many of the submissions on this objective, if accepted, would not do that.
- 417. Accordingly, we do not recommend that those submissions be accepted, other than that they might be considered to be 'accepted in part' by our recommendation below.
- 418. The starting point for determining the appropriate objective for non-outstanding rural landscapes is to identify the provisions in the superior documents governing this issue. As

³¹⁵ Submissions 437, 456, 513, 522, 532, 534, 537, 608; Supported in FS1071, FS1097, FS1256, FS1286, FS1292, FS1322 and FS1349; Opposed in FS1034 and FS1120

³¹⁶ Submission 515, 531

³¹⁷ Submissions 502, 519, 598, 607, 615, 621, 624, 696, 716, 805: Supported in FS1012, FS1015, FS10976, FS1105 and FS1137; Opposed in FS 1282 and FS1356

³¹⁸ Submissions 502, 519, 696: Supported in FS1012, FS1015 and FS1097; Opposed in FS1282 and FS1356

Submissions 502, 519: Supported in FS1012, FS1015 and FS1097; Opposed in FS1282 and FS1356
 Submission 806

As Ms Taylor, giving planning evidence for Matukituki Trust, suggested to us was the case.

³²² M Paetz, Reply Evidence at 5.25

already discussed, the RPS focuses principally on protection of ONLs and ONFs. The only objectives applying to the balance of landscapes and features are expressed much more generally, with non-outstanding landscapes considered as natural resources (degradation of which is sought to be avoided, remedied or mitigated³²³) or land resources (the sustainable management of which is sought to be promoted³²⁴). In terms of the spectrum between more directive and less directive higher other provisions identified by the Supreme Court in *King Salmon*³²⁵, these objectives provide little clear direction, and consequently considerable flexibility in their implementation.

- 419. The national policy statements likewise do not determine the general objective for nonoutstanding landscapes, although both the NPSET 2008 and the NPSREG 2011, in particular need to be borne in mind.
- 420. The Proposed RPS is of rather more assistance. As previously noted, the Proposed RPS has policies both for ONLs and ONFs, and for highly valued (but not outstanding) natural features and landscapes, under the umbrella of an objective³²⁶ seeking that significant and highly-valued natural resources be "*identified, and protected or enhanced*".
- 421. Policy 3.2.5 clarifies that "*highly-valued*" natural features and landscapes are valued for their contribution to the amenity or quality of the environment.
- 422. Policy 3.2.6 states that highly-valued features and landscapes are protected or enhanced by *"avoiding significant adverse effects on those values which contribute to the high value of the natural feature* [or] *landscape"* and avoiding, remedying or mitigating other adverse effects.".
- 423. The approach of the Proposed RPS to identification of "*highly-valued*" natural features and landscapes appears consistent with the relevant provisions in Part 2 of the Act. The first of these is section 7(c) pursuant to which we are required to have particular regard to "the maintenance and enhancement of amenity values".
- 424. The second is section 7(f) of the Act, pursuant to which, we are required to have particular regard to "maintenance and enhancement of the quality of the environment".
- 425. These provisions were the basis on which the Environment Court determined the need to identify "visual amenity landscapes", which were separate from and managed differently to "other rural landscapes" in 1999. The Environment Court did not, however, identify which landscapes were in which category. In fact, it found that it had no jurisdiction to make a binding determination (for example, which might be captured on the planning maps³²⁷). In an earlier decision³²⁸, however, the Court observed that an area had to be of sufficient size to qualify as a 'landscape' before it could be classed as an ORL. It pointed to the Hawea Flats area as the obvious area most likely to qualify as an other rural landscape (ORL) and indicated that the area now known as the Hawthorn Triangle in the Wakatipu Basin might do so³²⁹.

RPS Objective 5.4.2

RPS Objective 5.4.1

³²⁵ King Salmon at [127]

³²⁶ Proposed RPS, Objective 3.2

Wakatipu Environmental Society Incorporated and Ors v Queenstown Lakes District Council C92/2001
 Lakes District Rural Landowners Society Incorporated and Ors v Queenstown Lakes District Council C75/2001

³²⁹ Refer paragraph [27]

- 426. We should address here an argument put to us by counsel for GW Stalker Family Trust and others that section 7(b) operates, in effect, as a counterweight to section 7(c).
- 427. Section 7(b) requires that we have particular regard, among other things, to "the efficient use and development of natural and physical resources". Mr Goldsmith characterised section 7(b) as encouraging an enabling regime allowing landowners to develop their land in order to generate social and economic benefits, and section 7(c) as acting as a brake on such development.
- 428. We do not accept that to be a correct interpretation either of section 7(b), or of its interrelationship with section 7(c), or indeed with the other subsections of section 7.
- 429. Our understanding of efficiency and of efficient use and development of natural and physical resources is that it involves weighing of costs and benefits of a particular proposal within an analytical framework. The Environment Court has stated that consideration of efficiency needs to take account of all relevant resources and desirably quantify the costs and benefits of their use, development and protection³³⁰. Quantification of effects on non-monetary resources like landscape values may not be possible³³¹ and the High Court has held that it is not necessary to quantify all benefits and costs to determine a resource consent application³³². We do not understand, however, the Court to have suggested that non-monetary costs are thereby irrelevant to the assessment of the most efficient outcome.
- 430. In a Proposed Plan context, we have the added direction provided by section 32 that quantification of costs and benefits is required if practicable. Irrespective of whether the relevant costs and benefits are quantified, though, we think it is overly simplistic to think that it is always more efficient to enable development of land to proceed. One of the purposes of the inquiry we are engaged upon is to test whether or not this is so.
- 431. It follows that the weighting given to maintenance and enhancement of amenity values in section 7(c) forms part of the weighing of costs and benefits, not a subsequent step to be considered once one has an initial answer based on a selective weighing of costs and benefits, so as potentially to produce a different conclusion.
- 432. In its earlier decision³³³, the Court emphasised the need to identify what landscapes fall within particular categories, as an essential first step to stating objectives and policies (and methods) for them³³⁴. We adopt that approach. While we acknowledge that the submissions on mapping issues are being resolved by a differently constituted Panel, we take the approach of the notified PDP as the appropriate starting point. In the Upper Clutha Basin, rural areas south of Lakes Hawea and Wanaka were generally (the Cardrona Valley is an exception) identified as RLC. Within the Wakatipu Basin (including the Crown Terrace), there are ONF's identified, but the bulk of the rural areas of the Basin are identified as Rural Land Classification (or RLC) on the PDP maps as notified.
- 433. The evidence of Dr Marion Read was that farming is the dominant land management mechanism in the rural areas of the District, but that there is an observable difference between the Wakatipu Basin and the Upper Clutha Basin; the latter is much more extensive farming

³³⁰ Lower Waitaki River Management Society Inc v Canterbury RC C80/2009

³³¹ Or not with any certainty

³³² Meridian Energy Ltd v Central Otago DC CIV 2009-412-000980

³³³ C180/99

³³⁴ See in particular paragraphs [57] and [97]

than intensive. Dr Read was careful to emphasise that her description of the Wakatipu Basin as being *"farmed"* did not imply that landholdings were being operated as economically viable farming enterprises. Rather, it was a question of whether the land use involved cropping, stocking, or other farming activities.

- 434. For this reason, she did not believe that her evidence was materially different from that of Mr Baxter, who was the only other landscape expert that we heard from. Mr Baxter's concern was to emphasise the extent to which rural living now forms part of the character of the Wakatipu Basin, but when we asked whether the Basin was still rural in character, he confirmed that his opinion was that it retained its pastoral character notwithstanding the extent of rural living developments. He also agreed that the balance of open space in the Basin was essential, drawing our attention in particular to the need to protect the uninterrupted depth of view from roads.
- 435. The evidence we heard from Dr Read and Mr Baxter also needs to be read in the light of the findings of the Environment Court in the chain of cases leading to finalisation of the ODP.
- 436. Even in 1999, the Environment Court clearly regarded rural living developments as having gone too far in some areas of the Wakatipu Basin. It referred to *"inappropriate urban sprawl"* on Centennial Road in the vicinity of Arrow Junction and along parts of Malaghan Road on its south side³³⁵. It concluded in relation to the non-outstanding landscapes of the Basin:

"In the visual amenity landscape (inside the outstanding natural landscape) structures can be built, with appropriate remedial work or mitigation down to some kind of density limit <u>that</u> <u>avoids inappropriate domestication</u>" [emphasis added]

- 437. We should note that a footnote linked to remedial work in the passage quoted states as an example of appropriate remedial work, removal of inappropriate houses in the adjoining natural landscape.
- 438. Elsewhere³³⁶ the Court described '*urban sprawl*' as a term referring to undesirable domestication of a landscape. The Court referred to domestication as being evidenced, among other things, by the chattels or fixtures (e.g. clothes lines/trampolines) that accumulate around dwelling houses.
- 439. The Court returned to this point in a subsequent decision³³⁷, agreeing with one of the expert witnesses who had given evidence before it that a stretch of the south side of Malaghan Road some 900 metres long containing 11 residential units within a rectangular area containing 22 hectares constituted *"inappropriate over-domestication"*. The Court stated that future development on this and other rural scenic roads, that form a ring around the Basin needed to be *"tightly controlled"*.
 - 440. Dr Read gave evidence that since then, a substantial number of building platforms have been consented in the Wakatipu Basin, and to a lesser extent in the Upper Clutha Basin, suggesting to us an even greater need for clear direction as to the environmental outcomes being sought by the PDP³³⁸.

³³⁵ See 180/99 at [136]

³³⁶ C180/99 at Paragraph [155]

³³⁷ C186/2000 at [38]

³³⁸ We note also the information to similar effect supplied under cover of counsel for the Council's memorandum dated 18 March 2016

- 441. Picking up on the Court's identification of over-domestication as the outcome that is not desired in rural areas, we think that the emphasis of the objective needs to be on rural character and amenity values, rather than as Mr Paetz suggested, the quality and visual amenity values so that it is directed at the aspects of environmental quality that are highly valued (employing the Proposed RPS test) and which are potentially threatened by further development.
- 442. Turning to the desired outcome, we have some concern that Policy 3.2.5 is both internally contradictory (combining a 'protect and enhance' focus with avoidance only of significant adverse effects) and inconsistent with sections 7(e) and 7(f) of the Act that support retention of a maintenance and enhancement outcome, notwithstanding the evidence we heard suggesting that this would pose too high a test.³³⁹
- 443. Put more simply, we think that the objective needs to be that rural areas remain rural in character. We note that rural character is mainly an issue of appearance, but not solely so³⁴⁰.
- 444. Policy 5.3.1 of the Proposed RPS supports that approach with its focus on enabling farming, minimising the loss of productive soils and minimising subdivision of productive rural land into smaller lots.
- 445. The need to provide greater direction suggests to us that there is merit in Queenstown Park Ltd's submission that Objective 3.2.5.3 might be incorporated as a component of Objective 3.2.5.2. The precise relief sought is that it be a policy but for reasons that will be apparent, we think that it might provide more value as an element of the Objective itself. As notified, Objective 3.2.5.3 read:

"Direct new subdivision, use or development to occur in those areas which have potential to absorb change without detracting from landscape and visual amenity values."

- 446. Most of the submissions on this objective were focussed on the word 'direct', seeking that it be softened to 'encourage'³⁴¹. Mr Chris Ferguson suggested in his planning evidence that should be "encourage and enable", but we could not identify any submission that would support that extension to the relief sought in submissions³⁴² and so we have not considered that possibility further.
- 447. One submitter³⁴³ sought that the ambit of this objective be limited to urban use or development.

³³⁹ E.g. from Mr Jeff Brown who supported a "recognise and manage" approach that in our view, would not clearly signal the desired outcome.

³⁴⁰ Mr Tim Williams suggested to us that spaciousness, peace and quiet and smell were examples of landscape values going beyond the visual, albeit that he was of the view that the visual values were the key consideration.

³⁴¹ Submissions 513, 515, 519, 522, 528, 531, 532, 534, 535, 537, 608: Supported in FS1015, FS1097, FS1256, FS1286, FS1292 and FS1322; Opposed in FS1034, FS1068, FS1071, FS1120, FS1282 and FS1356

³⁴² Mr Ferguson did not himself identify any submission he was relying on.

³⁴³ Submission 600: Supported in FS1209, Opposed in FS1034

- 448. Another submitter³⁴⁴ sought that the extent to which adverse effects were controlled be qualified by inserting reference to *'significant'* detraction from landscape and visual amenity values.
- 449. Some submissions³⁴⁵ suggested deleting reference to detraction from the identified values, substituting the words *"while recognising the importance of"*.
- 450. Another suggestion³⁴⁶ was to explicitly exempt development of location-specific resources.
- 451. Mr Paetz recommended acceptance of the submission that would limit the focus of the objective to urban activities. In his Section 42A Report Mr Paetz expressed the view that rural subdivision and development could be contemplated on more of a case by case, effects-based perspective, whereas it was more appropriate for urban development to be directed to particular locations "with a firmer policy approach taken on spatial grounds'.
- 452. For the reasons already expressed, we do not agree that subdivision, use and development should be the subject of a case by case merits assessment with little direction from the PDP. As Dr Read noted in her evidence before us, there is a problem with cumulative effects from rural living developments, particularly in the Wakatipu Basin. We consider that it is past time for the PDP to pick up on the Environment Court's finding in 1999 that there were areas of the Wakatipu Basin that required careful management, because they were already at or very close to the limit at which over domestication would occur.
- 453. Dr Read's report dated June 2014³⁴⁷ referenced in the section 32 analysis supporting Chapter 6 identifies the rural areas within the Wakatipu Basin where, in her view, further development should be avoided, as well as where increased development might be enabled, on a controlled basis.
- 454. The Hearing Panel considering submissions on the Rural Chapters (21-23) requested that the Council consider undertaking a structure planning exercise to consider how these issues might be addressed in greater detail. The Council agreed with that suggestion and the end result is a package of provisions forming part of the Stage 2 Variations providing greater direction on subdivision, use and development in the non-outstanding rural areas of the Wakatipu Basin. As at the date of our finalising this report, submissions had only just been lodged on those provisions and so it is inappropriate that we venture any comment on the substance of those provisions. However, we note that hearing and determination of those submissions will provide a mechanism for management of the adverse cumulative effects we have noted, even if the shape the provisions take is not currently resolved.
- 455. One side-effect of the rezoning of rural Wakatipu Basin land is that there now appears to be no non-outstanding Rural Zoned land in the Basin. Although some provisions of Chapter 6 (as notified) have been deleted or amended, our reading of key policies that remain (as discussed in Part D of this report) is that the landscape categories still only apply in the Rural Zone. We have not identified any submission clearly seeking that this position be changed so that the categorisations would apply more broadly.

³⁴⁴ Submission 643

³⁴⁵ Submissions 513, 515, 522, 528, 531, 532, 534, 535, 537: Supported in FS1097, FS1256, FS1286, FS1292 and FS1322; Opposed in FS1068, FS1071, FS1120

³⁴⁶ Submissions 519, 598: Supported in FS1015, FS1287; Opposed in FS1091, FS1282 and FS1356

³⁴⁷ Read Landscapes Ltd, 'Wakatipu Basin Residential Subdivision and Development Landscape Assessment'

- 456. It follows that this particular objective, together with other strategic objectives and policies referring to (as we recommend below they be described) Rural Character Landscapes, does not apply in practice in the Wakatipu Basin. If this is not what the Council intends, we recommend it be addressed in a further variation to the PDP.
- 457. Lastly, we agree with Submission 643 (and the planning evidence of Mr Wells) that some qualification is required to ensure that this is not a *'no development'* objective. That would not be appropriate in a non-outstanding rural environment.
- 458. Providing a complete exemption for location-specific resources would, however, go too far in the opposite direction. A provision of this kind could perhaps be justified with respect to use and development of renewable energy resources, relying on the NPSREG 2011, but we heard no evidence of any demand for such development in the non-outstanding rural areas of the District. In any event, the submission that such provision be made was advanced on behalf of mining interests who were clearly pursuing a different agenda.
- 459. Because the focus of this objective is on rural character and the landscapes in question are only a relatively small subset of the rural landscapes of the district, we recommend that the term utilised on the planning maps and in the PDP generally for these landscapes is '*Rural Character Landscapes*'.
- 460. In summary, for all of these reasons, we recommend that Objectives 3.2.5.2 and 3.2.5.3 be combined in an amended Objective 3.2.5.2 reading as follows:

"The rural character and visual amenity values in identified Rural Character Landscapes are maintained or enhanced by directing new subdivision, use or development to occur in those areas that have the potential to absorb change without materially detracting from those values."

461. Objective 3.2.5.4 as notified read as follows:

"Recognise there is a finite capacity for residential activity in rural areas if the qualities of our landscapes are to be maintained."

- 462. Most of the focus of submissions on this objective was on the word "*finite*". The issue, as it was put by Mr Tim Williams³⁴⁸ to us, is that without an identification of what that finite capacity is, and where current development is in relation to that capacity, the objective serves little purpose. Mr Williams supported greater direction as to which areas have capacity to absorb further development, and which areas do not³⁴⁹. Many of the submissions also sought that the objective provide for an appropriate future capacity for residential activity.
- 463. In his reply evidence, Mr Paetz recommended that this objective be revised to read:

³⁴⁸ Giving planning evidence for Skyline Enterprises Ltd, Totally Tourism Ltd, Barnhill Corporate Trustee Ltd & DE, ME Bunn & LA Green, AK and RB Robins & Robins Farms Ltd

As did Ms Robb, counsel for the parties Mr Williams was giving evidence for, and Mr Goldsmith, counsel for GW Stalker Family Trust and Others

"The finite capacity of rural areas to absorb residential development is considered so as to protect the qualities of our landscapes."

- 464. As restated, we do not consider the objective adds any value that is not already captured by our recommended revised Objective 3.2.5.2/3.
- 465. We recommend that it be deleted.
- 466. In summary, we consider that the objectives recommended are individually and collectively the most appropriate way to achieve the purpose of the Act as it relates to landscapes in the District.

2.12. Section 3.2.6 – Community Health and Safety

467. As notified, this goal read:

"Enable a safe and healthy community that is strong, diverse and inclusive for all people."

- 468. A number of submissions supported this goal.
- 469. Submission 197 opposed it on the basis that large employers in the District should be responsible for providing affordable accommodation for their employees.
- 470. Submission 806 sought removal of unnecessary repetition. The reasons provided for the submission suggest that the area of repetition referred to is in relation to urban development.
- 471. Submission 807 sought that the whole of Section 3.2.6 should be deleted, or in the alternative the number of objectives and policies should be significantly reduced.
- 472. Mr Paetz did not recommend any change to this goal.
- 473. The focus of the RPS (Objective 9.4.1) is on sustainable management of built environment as a means, among other things, to meet people's needs. This is both extremely general and more narrowly directed than the PDP goal. Policy 9.5.5 gets closer, with a focus on maintaining, and where practicable enhancing, quality of life, albeit that the means identified for doing so are generally expressed.
- 474. The Proposed RPS has a chapter entitled "Communities in Otago are resilient, safe and healthy"³⁵⁰. The focus of objectives in the chapter is on natural hazards, climate change, provision of infrastructure and the supply of energy, management of urban growth and development, and of hazardous substances. The following chapter is entitled "People are able to use and enjoy Otago's natural and built environment", with objectives focussing on public access to the environment, historic heritage resources, use of land for economic production and management of adverse effects.
- 475. Policy 1.1.3 of the Proposed RPS focuses more directly on provision for social and cultural wellbeing and health and safety, albeit in terms providing flexibility as to how this is achieved, except in relation to human health (significant adverse effects on which must be avoided).
- 476. We regard the higher level focus of these chapters as supporting the intent of this goal, and Policy 1.1.3 as providing guidance as to how it might be framed.

³⁵⁰ Proposed RPS, Chapter 4

- 477. At present, this goal is framed as a policy, commencing with a verb.
- 478. Looking at what outcome is being sought here and the capacity of the District Plan to achieve that outcome, we take the view that this particular higher-level objective is better framed in section 5 terms; emphasis is therefore required on people in communities providing for their social, cultural and economic well being and their health and safety. As above, this is also the direction Policy 1.1.3 of the Proposed RPS suggests.
- 479. So stated, there is an area of overlap with Goal/Objective 3.2.2 (as Submission 806 observes), but we nevertheless regard this as a valuable high-level objective, particularly for the non-urban areas of the District.
- 480. Accordingly, we recommend that this goal/high-level objective be reframed to read:

"The District's residents and communities are able to provide for their social, cultural and economic wellbeing and their health and safety."

481. We regard this, in conjunction with the other high-level objectives it has recommended, to be the most appropriate way to achieve the purpose of the Act.

2.13. Section 3.2.6 – Additional Objectives

- 482. We have already addressed Objectives 3.2.5.5, 3.2.6.1, 3.2.6.2 and 3.2.6.3, recommending that they be amalgamated into what was 3.2.2.1.
- 483. Objective 3.2.6.4 as notified read:

"Ensure planning and development maximises opportunities to create safe and healthy communities through subdivision and building design."

- 484. While the submissions on all of these objectives were almost universally in support, we view these matters, to the extent that they are within the ability of the PDP to implement³⁵¹, as being more appropriately addressed in the context of Chapter 4. We therefore accept the point made in Submission 807 summarised above, that the objectives in this section might be significantly pared back.
- 485. Although this leaves the higher-level objective without any more focused objectives unique to it, we do not regard this as an unsatisfactory end result. To the extent the goal/high-level objective relates to non-urban environments, these matters can be addressed in the more detailed plan provisions in other chapters. In summary, therefore, we are satisfied both the amendments and the relocation of the objectives in Section 3.2.6 we have recommended are the most appropriate way to achieve the purpose of the Act.

2.14. Section 3.2.7 – Goal and Objectives

486. Lastly in relation to Chapter 3 objectives, we note that the goal in Section 3.2.7 and the two objectives under that goal (3.2.7.1 and 3.2.7.2) are addressed in the Stream 1A Hearing Report (Report 2).

³⁵¹ Provision of community facilities is more a Local Government Act issue than a matter for the PDP.

487. The revised version of these provisions in the amended Chapter 3 attached to this Report as Appendix 1 shows the recommendations of that Hearing Panel for convenience.

2.15. Potential Additional Goals and Objectives

Before leaving the strategic objectives of the PDP, we should note submissions seeking entirely new goals and/or objectives. We have already addressed some of those submissions above.

- 488. A number of submitters³⁵² sought insertion of a 'goal' specifically related to tourism, generally in conjunction with a new strategic objective and policy. We have already addressed the submissions related to objectives and policies for tourism. While important to the District, ultimately we consider tourism is an aspect of economic development and therefore covered by (now) higher order objective 3.2.1. We therefore recommend rejection of these submissions.
- 489. The Upper Clutha Tracks Trust³⁵³ sought insertion of a new goal worded as follows:

"A world class network of trails that connects communities."

- 490. The submitter also sought a new objective to sit under that goal as well as a series of new policies.
- 491. The submitter did not appear so as to provide us with any evidential foundation for such change. In the absence of evidence, we do not regard the relief sought by the submitter as so obviously justified as a high-level objective of the PDP that it would recommend such amendments.
- 492. NZIA³⁵⁴ likewise sought insertion of a new goal, worded as follows:

"Demand good design in all development."

- 493. Mr Paetz did not recommend acceptance of this submission. While we acknowledge that good design is a worthwhile aspiration, we see it as an aspect of development that might more appropriately be addressed in more detailed provisions that can identify what good design entails. We will return to the point in the context of Chapter 4 rather than as a discrete high-level objective of its own. Accordingly, we do not recommend acceptance of this submission.
- 494. Slopehill Properties Limited³⁵⁵ sought a new objective (or policy) to enable residential units to be constructed outside and in addition to approved residential building platforms with a primary use of the increased density is to accommodate family. Mr Farrell gave planning evidence on this submission, supported by members of the Columb family who own property between Queenstown and Arthurs Point. Clearly, a case can be made to address situations like that of the Columb family where different generations of the same family seek to live in close proximity. The difficulty we see with an objective in the District Plan (or indeed a policy) providing for this situation is that there appears to be no safeguard against it being used on a large scale to defeat the objective seeking to retain the rural character of land outside existing

³⁵² Submissions 607, 615, 621, 677: Supported in FS1097, FS1105, FS1117, FS1137, FS1152, FS1153, FS1330 and FS1345; Opposed in FS1035, FS1074, FS1312 and FS1364

³⁵³ Submission 625: Supported in FS1097; Opposed in FS1347

³⁵⁴ Submission 238: Opposed in FS1107, FS1157, FS1226, FS1234, FS1239, FS1242, FS1248 and FS1249

³⁵⁵ Submission 854: Supported in FS1286; Opposed in FS1349

urban areas. Certainly, Mr Farrell was not able to suggest anything to us. Nor was Mr Farrell able to quantify the potential implications of such an objective for the District more broadly.

- 495. In summary, while we accept that the Columbs' personal situation is meritorious, we cannot recommend acceptance of their submission against that background.
- 496. In summary, having reviewed the objectives we have recommended, we consider that individually and collectively, they are the most appropriate way to achieve the purpose of the Act within the context of strategic objectives, for the reasons set out in this report.

3. POLICIES

497. Turning to the policies of Chapter 3, given the direction provided by section 32, the key reference point of our consideration of submissions and further submissions is whether they are the most appropriate means to achieve the objectives we have recommended.

3.1. Policy 3.2.1.1.3 – Visitor Industry

- 498. Consistent with our recommendation that the objectives should be reordered with the initial focus on the benefits provided by the visitor industry, we recommend that what was Policy 3.2.1.1.3 be the first policy.
- 499. As notified, that policy read:

"Promote growth in the visitor industry and encourage investment in lifting the scope and quality of attractions, facilities and services within the Queenstown and Wanaka central business areas."

- 500. The submissions on this policy all sought to expand its scope beyond the Queenstown and Wanaka central areas. Many submissions have sought that the focus be district-wide. One submission³⁵⁶ sought to link the promotion of visitor industry growth to maintenance of the quality of the environment.
- 501. When Real Journeys Limited appeared at the hearing, its representatives emphasised the need for provision for visitor accommodation facilities, not all of which could practically be located within the two town centres. They also took strong exception to the implication of Policy 3.2.1.1.3 that the quality of existing attractions, facilities and services for visitors (as distinct from their scope) needed improvement.
- 502. Mr Paetz recommended that the submissions be addressed by a minor amendment to the existing policy (to refer to Queenstown and Wanaka town centres rather than to their central business areas) consistent with his recommended objective, and a new policy framed as follows:

"Enable the use and development of natural and physical resources for tourism activity where adverse effects are avoided, remedied or mitigated".

503. We accept the thrust of the submissions and evidence we heard on this aspect of the PDP, that attractions, facilities and services for visitors are not and should not be limited to the Queenstown and Wanaka town centres. We also accept the logic of Mr Paetz's suggested

³⁵⁶ Submission 806

approach of providing for the visitor industry more broadly, but are concerned with the openended nature of the suggested broader policy.

- 504. In his Section 42A Report, Mr Paetz acknowledged that his recommending a policy focus on adverse effects being avoided, remedied or mitigated was not consistent with the general approach of the PDP seeking to minimise the use of that phrasing. He considered it appropriate in this context because the policy is not specific to the environmental effects it is concerned with. In Mr Paetz's view, a higher bar would be set in more sensitive landscapes or environments by other objectives and policies.
- 505. While this may be so, we consider that greater direction is required that this is the intention.
- 506. It seems to us that part of the issue is that visitor industry developments within the 'urban' areas of the district outside the Queenstown and Wanaka town centres raise a different range of issues to visitor industry developments in rural areas. In the former, the objectives and policies for the zones concerned provide more detailed guidance. In the latter, the strategic objectives and policies focused on landscape quality and rural character provide guidance. Policy 5.3.1(e) of the Proposed RPS might also be noted in this context it supports provision for tourism activities in rural areas "of a nature and scale compatible with rural activities". It is apparent to us that while some specific provision is required for visitor industry developments in rural areas, this is better located alongside other strategic policies related to the rural environment. We return to the point in that context.
- 507. We also identify some tension between a policy that seeks to '*promote growth*' in the visitor industry with recommended issues and objectives seeking to promote diversification in the District's economy. Consequently, we recommend that this wording be softened somewhat.
- 508. In summary, we recommend that Policy 3.2.1.1.3 be renumbered 3.3.1 as follows and amended to read as follows:

"Make provision for the visitor industry to maintain and enhance attractions, facilities and services within the Queenstown and Wanaka town centre areas and elsewhere within the District's urban areas and settlements at locations where this is consistent with objectives and policies for the relevant zone."

509. We consider that this policy, operating in conjunction with the other policies it will recommend, is the most appropriate way to achieve Objectives 3.2.1.1 and 3.2.1.2 as recommended above.

3.2. Policies 3.2.1.1.1 and 3.2.1.1.2 – Queenstown and Wanaka Town Centres

- 510. As notified these two policies read:
 - "3.2.1.1.1 Provide a planning framework for the Queenstown and Wanaka central business areas that enables quality development and enhancement of the centres as the key commercial hubs of the District, building on their existing functions and strengths.
 - 3.2.1.1.2 Avoid commercial rezoning that could fundamentally undermine the role of the Queenstown and Wanaka central business areas as the primary focus of the District's economic activity."
- 511. Submissions on these policies reflected the submissions on Objective 3.2.1.1 discussed above, seeking to expand its scope to recognise the role of Frankton's commercial areas in relation to

Queenstown, and Three Parks in relation to Wanaka. Willowridge Developments Ltd³⁵⁷ sought to confine both policies to a focus on the business and commercial areas of Queenstown and Wanaka. Queenstown Park Limited³⁵⁸ also sought to soften Policy 3.2.1.1.2 so that it was less directive. NZIA³⁵⁹ sought recognition that the Queenstown and Wanaka town centres play a broader role than just as commercial hubs.

- 512. In his reply evidence, Mr Paetz recommended:
 - a. Consequential changes in the wording based on his recommended objective, to refer to Queenstown and Wanaka town centres;
 - b. Amending Policy 3.2.1.1.1 to refer to the civic and cultural roles of the two town centres;
 - c. Deletion of the word 'fundamentally' from Policy 3.2.1.1.2;
 - d. Addition of four new policies recognising the role of Frankton commercial areas and the importance of Queenstown Airport, and a further policy focused on Three Parks.
- 513. Addressing first the suggested amendments to Policies 3.2.1.1.1 and 3.2.1.1.2, we agree with Mr Paetz's recommendations with only a minor drafting change. NZIA make a good point regarding the broader role of the town centres. Similarly, the word 'fundamentally' is unnecessary. Testing whether additional zoning could 'undermine' the role of the existing town centres already conveys a requirement for a substantial adverse effect.
- 514. We also agree that, provided the separate roles of the Frankton and Three Parks are addressed, a strong policy direction is appropriate.
- 515. As a result, we recommend that Policies 3.2.1.1.1. and 3.2.1.1.2 be renumbered and amended to read as follows:
 - "3.3.2 Provide a planning framework for the Queenstown and Wanaka town centres that enables quality development and enhancement of the centres as the key commercial, civic and cultural hubs of the District, building on their existing functions and strengths.
 - 3.3.3 Avoid commercial rezoning that could undermine the role of the Queenstown and Wanaka town centres as the primary focus for the District's economic activity."
- 516. We note that the provisions of the RPS related to management of the built environment³⁶⁰ are too high level and generally expressed to provide direction on these matters. Policy 5.3.3 of the Proposed RPS, however, supports provisions which avoid *"unplanned extension of commercial activities that has significant adverse effects on the central business district and town centres, including on the efficient use of infrastructure, employment and services."*
- 517. As regards the new policies suggested by Mr Paetz for Frankton and Three Parks, we agree with the recommendations of Mr Paetz with five exceptions.
- 518. We recommend that reference to Frankton not be limited to the commercial areas of that centre because existing industrial areas play an important local servicing role (as recognised by the revised recommended objective above) and Queenstown Airport has a much broader role than solely "commercial". We also consider that reference to "mixed-use' development

³⁵⁷ Submission 249: Opposed in FS1097

³⁵⁸ Submission 806: Supported in FS1012

³⁵⁹ Submission 238: Supported in FS1097 and FS1117; Opposed in FS1107, FS1157, FS1226, FS1234, FS1239, FS1241, FS1242, FS1248, FS1249

³⁶⁰ RPS, Section 9.4

nodes is unnecessary. Having broadened the policy beyond commercial areas, the uses are obviously "mixed".

- 519. Secondly, Mr Paetz recommended that recognition of Queenstown Airport refer to its *"essential"* contribution to the prosperity and *"economic"* resilience of the District.
- 520. While Queenstown Airport plays an extremely important role, we take the view that categorising it as "*essential*" would imply that it prevailed over all other considerations. Given the competing matters that higher order documents require be recognised and provided for (reflecting in turn Part 2 of the Act), we do not regard that as appropriate.
- 521. We have also taken the view that the nature of the contribution Queenstown Airport makes is not limited to its economic contribution. The evidence for QAC emphasised to us that Queenstown Airport is a lifeline utility under the Civil Defence Emergency Management Act 2002 with a key role in planning and preparing for emergencies, and for response and recovery in the event of an emergency. We accordingly recommend that the word "economic" be deleted from Mr Paetz's suggested policy.
- 522. In addition, we have determined that greater direction is required (consistent with the objective we have recommended) regarding the function of the Frankton commercial area in the context of Mr Paetz's suggested policy that additional commercial rezoning that would undermine that function be avoided.
- 523. It follows that we do not accept the suggestion of Mr Chris Ferguson in his evidence that the new Frankton policy should only constrain additional zoning within Frankton. Mr Paetz confirmed in response to our question that his intention was that the policy should extend to apply to areas outside Frankton most obviously Queenstown itself and we agree that this is appropriate.
- 524. Lastly, we do not think it necessary to refer to "*future*" additional commercial rezoning given that any additional rezoning will necessarily be in the future.
- 525. In summary, we recommend four new policies numbered 3.3.4-3.3.7 and worded as follows:

"Provide a planning framework for the Frankton urban area that facilitates the integration of the various development nodes.

Recognise that Queenstown Airport makes an important contribution to the prosperity and resilience of the District.

Avoid additional commercial rezoning that will undermine the function and viability of the Frankton commercial areas as the key service centre for the Wakatipu Basin, or which will undermine increasing integration between those areas and the industrial and residential areas of Frankton.

Provide a planning framework for the commercial core of Three Parks that enables large format retail development."

526. We are satisfied that collectively these policies are the most appropriate way, in the context of high-level policies, to achieve Objectives 3.2.1.2-4 that we have recommended.

3.3. Policies 3.2.1.2.1 – 3 – Commercial and Industrial Services

527. Policy 3.2.1.2.3 as notified read:

"Avoid non-industrial activities occurring within areas zoned for industrial activities."

- 528. Submissions on this policy sought to soften its effect in various ways. Mr Paetz recommended that Submission 361 be accepted with the effect that non-industrial activities related to or supporting industrial activities might occur within industrial zones, but otherwise that the policy not be amended.
- 529. Policy 5.3.4 of the Proposed RPS is relevant on this point. It provides for restriction of activities in industrial areas that, among other things, may result in inefficient use of industrial land.
- 530. We accept in principle that, given the guidance provided by the Proposed RPS, the lack of land available for industrial development, and the general unsuitability of land zoned for other purposes for industrial use, non-industrial activities in industrial zones should be tightly controlled.
- 531. The more detailed provisions governing industrial zones are not part of the PDP, being scheduled for consideration as part of a subsequent stage of the District Plan review. At a strategic level, we recommend acceptance of Mr Paetz's suggested amendment with the effect that this policy (renumbered 3.3.8) would read:

"Avoid non-industrial activities not ancillary to industrial activities occurring within areas zoned for industrial activities."

- 532. We consider that this policy is the most appropriate way, in the context of high-level policies, to achieve the aspects of Objectives 3.2.1.3 and 3.2.1.5 related to industrial activities.
- 533. Policies 3.2.1.2.1 and 3.2.1.2.2 need to be read together. As notified, they were worded as follows:

"Avoid commercial rezoning that would fundamentally undermine the key local service and employment function role that the larger urban centres outside of the Queenstown and Wanaka Central Business Areas fulfil.

Reinforce and support the role that township commercial precincts and local shopping centres fulfil in serving local needs."

- 534. Submissions on Policy 3.2.1.2.1 sought either its deletion³⁶¹ or significant amendment to focus it on when additional commercial rezoning might be enabled³⁶². Submissions on Policy 3.2.1.2.2 sought recognition of the role of industrial precincts in townships and broadening the focus beyond townships to commercial, mixed use and industrial zones generally, and to their role in meeting visitor needs³⁶³.
- 535. Mr Paetz recommended relatively minor amendments to these policies, largely consequential on his recommendation that the role of Frankton be recognised with a separate policy regime.

³⁶¹ Submission 608: Opposed in FS1034

³⁶² Submission 806

³⁶³ Submissions 726 and 806

- 536. Policy 5.3.3. of the Proposed RPS, already referred to in the previous section of our report, needs to be noted in this context also.
- 537. Logically, these policies should be considered in reverse order, addressing the positive role of township commercial precincts and local shopping centres first. We do not consider that it is necessary to both *"reinforce and support"* that role. These terms are virtually synonyms. We take the view, however, that greater direction is required in how such precincts and centres might be supported. We recommend reference to enabling commercial development that is appropriately sized for the role of those precincts and centres.
- 538. That is not to say that those areas do not have other roles, such as in meeting resident and visitor needs, and providing industrial services, but in our view, those are points of detail that can be addressed in the more detailed provisions of the PDP.
- 539. Mr Paetz suggested revision to Policy 3.2.1.2.1, to remove reference to the Queenstown and Wanaka town centres, would mean that there is an undesirable policy gap for centres within the Queenstown and Wanaka urban areas, but outside the respective town centres (apart from Frankton and Three Parks).
- 540. In summary, we recommend that these policies be renumbered 3.3.9 and 3.3.10, and amended to read:

"Support the role township commercial precincts and local shopping centres fulfil in serving local needs by enabling commercial development that is appropriately sized for that purpose.

Avoid commercial rezoning that would undermine the key local service and employment function role that the centres outside of the Queenstown and Wanaka town centres, Frankton and Three Parks fulfil."

541. We consider that these policies are the most appropriate way, in the context of high-level policies, to achieve objective 3.2.1.5.

3.4. Policies 3.2.1.3.1-2 – Commercial Capacity and Climate Change

- 542. As notified, these policies read:
 - "3.2.1.3.1 Provide for a wide variety of activities and sufficient capacity within commercially zoned land to accommodate business growth and diversification;
 - 3.2.1.3.2 Encourage economic activity to adapt to and recognise opportunities and risks associated with climate change and energy and fuel pressures."
- 543. Submissions on Policy 3.2.1.3.1 either supported the policy as is³⁶⁴ or sought that it be more overtly enabling³⁶⁵. One submission³⁶⁶ sought amendment to remove reference to capacity and to insert reference to avoiding, remedying or mitigating adverse effects.

³⁶⁴ Submissions 608: Opposed in FS1034

³⁶⁵ Submissions 615, 621, 716 and 807: Supported in FS1097, FS1105, FS1117, FS1137, FS1145

³⁶⁶ Submission 806

- 544. Submissions on 3.2.1.3.2 either supported the policy as is³⁶⁷ or sought to delete reference to opportunities, and to energy and fuel pressures³⁶⁸.
- 545. Mr Paetz recommended that the policies remain as notified.
- 546. We regard the current form of Policy 3.2.1.3.1 as appropriate. If it were amended to be more enabling, then reference would have to be made to management of adverse effects. Simply providing for avoiding, remedying or mitigating adverse effects on the environment, as suggested by Queenstown Park Limited, would provide insufficient direction for the reasons discussed already. The existing wording provides room for the nature of the provision referred to be fleshed out in more detailed provisions. We therefore recommend that Policy 3.2.1.3.1 be retained as notified other than to renumber it 3.3.11.
- 547. Turning to notified Policy 3.2.1.3.2, we have already discussed the provisions of both the RPS and the Proposed RPS related to climate change. While the former provides no relevant guidance, the Proposed RPS clearly supports the first part of the policy. While Policy 4.2.2(c) talks of encouraging activities that reduce or mitigate the effects of climate change, the reasons and explanation for the objective and group of policies addressing climate change as an issue note that it also provides opportunities. We therefore recommend rejection of the submission seeking deletion of reference to opportunities in this context.
- 548. We heard no evidence, however, of energy and fuel pressures such as would suggest that they need to be viewed in the same light as the effects of climate change.
- 549. Accordingly, we recommend renumbering Policy 3.2.1.3.2 as 3.3.12 and amending it to read:

"Encourage economic activity to adapt to and recognise opportunities and risks associated with climate change."

550. We consider that recommended Policies 3.3.11 and 3.3.12 are the most appropriate way, in the context of a package of high level policies, to achieve objectives 3.2.1.1, 3.2.1.2, 3.2.1.5, 3.2.1.6 and 3.2.1.9.

3.5. Policies 3.2.2.1.1 – 7 – Urban Growth

551. As notified, these policies provided for fixing of Urban Growth Boundaries (UGBs) around identified urban areas and detailed provisions as to the implications of UGBs both within those boundaries and outside them. In his Section 42A Report, Mr Paetz recommended that all of these policies be deleted from Chapter 3 because of the duplication they created with the more detailed provisions of Chapter 4. By his reply evidence, Mr Paetz had reconsidered that position and recommended that the former Policy 3.2.2.1.1 be reinserted, reading as follows:

"Apply Urban Growth Boundaries (UGBs) around the urban areas in the Wakatipu Basin (including Jacks Point), Arrowtown and Wanaka".

552. This policy also needs to be read with Mr Paetz's recommended amended Policy 3.2.5.3.1 reading:

"Urban development will be enabled within Urban Growth Boundaries and discouraged outside them."

³⁶⁷ Submission 806

³⁶⁸ Submission 598: Supported in FS1287

- 553. The effect of the suggested Policy 3.2.5.3.1 is to materially amend the notified Policy 3.2.2.1.2 which sought avoidance of urban development outside of the UGBs.
- 554. We agree with Mr Paetz's underlying recommendation that most of the policies formerly in Section 3.2.2 should be shifted and amalgamated with the more detailed provisions in Chapter 4, both to avoid duplication and to better focus Chapter 3 on genuinely '*strategic*' matters.
- 555. We also agree with Mr Paetz's recommendation that the decision as to whether there should be UGBs and the significance of fixing UGBs for urban development outside the boundaries that are identified, are strategic matters that should be the subject of policies in Chapter 3.
- 556. Submissions on Policies 3.2.2.1.1 and 3.2.2.1.2 covered the range from support³⁶⁹ to seeking their deletion³⁷⁰.
- 557. One outlier is the submission from Hawea Community Association³⁷¹ seeking specific reference to a UGB for Lake Hawea Township. Putting aside Lake Hawea Township for the moment, within the extremes of retention or deletion, submissions sought softening of the effect of UGBs³⁷² or seeking to manage urban growth more generally, without boundaries on the maps³⁷³.
- 558. The starting point, but by no means the finishing point, is that the ODP already contains a policy provision enabling the fixing of UGBs and the UGB has been fixed for Arrowtown after a comprehensive analysis of the site-specific issues by the Environment Court³⁷⁴. It is also relevant that Policy 4.5.1 of the Proposed RPS provides for consideration of the need for UGBs to control urban expansion, but does not require them.
- 559. The evidence for Council supported application of UGBs on urban design grounds (from Mr Bird) and in terms of protection of landscape and rural character values (Dr Read). The Council also rested its case on UGBs on infrastructure grounds and Mr Glasner's evidence set out the reasons why infrastructure constraints and the efficient delivery of infrastructure might require UGBs. However, his answers to the written questions that we posed did not suggest that infrastructure constraints (or costs) were actually an issue either in the Wakatipu Basin or the Upper Clutha Basin, where the principal demand for urban expansion exists. Specifically, Mr Glasner's evidence was that the only areas where existing or already planned upgrades to water supply and sewerage systems would not provide sufficient capacity for projected urban growth would be in Gibbston Valley and at Makarora. To that extent, Mr Glasner's responses tended to support the submissions we heard from Mr Goldsmith³⁷⁵. Mr Glasner did say, however, that the UGBs would be a key tool for long term planning, in terms of providing certainty around location, timing, and cost of infrastructure investments. We heard no expert evidence that caused us to doubt Mr Glasner's evidence in this regard.

³⁶⁹ Submission 719

³⁷⁰ Submission 806

³⁷¹ Submission 771, see also Submission 289 to the same effect

³⁷² Submission 807 seeking in the alternative provision for "limited and carefully managed opportunities for urban development outside the Urban Growth Boundary": Opposed in FS1346

³⁷³ Submission 608 – although at the hearing, counsel for Darby Planning LP advised it had withdrawn its opposition to UGBs: Opposed in FS1034

³⁷⁴ See Monk v Queenstown-Lakes District Council [2013] NZEnvC12

³⁷⁵ On this occasion, when appearing for Ayrburn Farm Estate Ltd, Bridesdale Farm Developments Ltd, Shotover Country Ltd and Mt Cardrona Station Ltd.

- 560. Mr Paetz also sought to reassure us that the areas within the currently defined UGBs are more than sufficient to provide for projected population increases³⁷⁶. Ultimately, however, that evidence goes more to the location of any UGBs (and to satisfying us that the NPSUDC 2016 is appropriately implemented) rather than the principle of whether there should be any at all (and is therefore a matter for the mapping hearings).
- 561. The evidence from submitters we heard largely either supported or accepted the principle of UGBs. Mr Dan Wells³⁷⁷ was a clear exception. He emphasised that unlike the historic situation in Auckland where the metropolitan limits have previously been *"locked in"* by being in the Regional Policy Statement, UGBs in a District Plan do not have the same significance, because they can be altered by future plan changes (including privately initiated plan changes). Mr Wells also expressed the view that a resource consent process was just as rigorous as a plan change and there was no reason why the PDP should preclude urban expansion by resource consent. Mr Wells noted, however, that both processes had to be addressing development at a similar scale for this to be the case. In other words, a resource consent application for a one or two section development would involve must less rigorous analysis than a Plan Change facilitating development of one hundred sections.
- 562. To us, the most pressing reason for applying UGBs is that without them, the existing urban areas within the District can be incrementally expanded by a series of resource consent applications at a small scale, each of which can be said to have minimal identifiable effects relative to the existing environment.
- 563. This is of course the classic problem of cumulative environmental effects and while a line on a map may be somewhat arbitrary, sometimes lines have to be drawn to prevent cumulative effects even when they cannot be justified on an "effects basis" at the margin³⁷⁸.
- 564. The other thing about a line on a map is that it is clear. While, in theory, a policy regime might have the same objective, it is difficult to achieve the necessary direction when trying to describe the scope of acceptable urban expansion beyond land which is already utilised for that purpose. It is much clearer and more certain if the policy is that there be no further development, which is why we regard it as appropriate in relation to urban creep in the smaller townships and settlements of the District, as discussed further below.
- 565. In summary, we conclude that UGBs do serve a useful purpose (in section 32 terms they are the most appropriate way in the context of a package of high-level policies to implement the relevant objective, (3.2.2.1), as we have recommended it be framed.
- 566. Accordingly, we recommend that with one substantive exception, and one drafting change discussed shortly, Policy 3.2.2.1.1 be retained.
- 567. The substantive exception arises from our belief that it is appropriate to prescribe a UGB around Lake Hawea Township. The Hawea Community Association³⁷⁹ sought that outcome and the representatives of the Association described the extent of consultation and community consensus to us on both imposition of a UGB and its location when they appeared

³⁷⁶ M Paetz, Reply Evidence at section 7

 ³⁷⁷ Giving evidence for Millbrook Country Club, Bridesdale Farm Developments and Winton Partners Fund
 ³⁷⁸ Compare *Contact Energy Limited v Waikato Regional Council* CIV2006-404-007655 (High Court –

Woodhouse J) at [69]-[83] in the context of setting rules around water quality limits

³⁷⁹ Submission 771

before us. They also emphasised that their suggested UGB provided for anticipated urban growth.

- 568. No submitter lodged a further submission opposing that submission and we recommend that it be accepted.
- 569. The more minor drafting change is that Policy 3.2.2.1.1 as recommended by Mr Paetz refers both to the urban areas in the Wakatipu Basin and to Arrowtown. Clearly Arrowtown is within the Wakatipu Basin. It is not in the same category as Jacks Point that is specifically mentioned for the avoidance of doubt. We recommend that specific reference to Arrowtown be deleted.
- 570. Accordingly, we recommend that this policy be renumbered (as 3.3.13) and amended to read:

"Apply Urban Growth Boundaries (UGBs) around the urban areas in the Wakatipu Basin (including Jacks Point), Wanaka, and Lake Hawea Township."

- 571. The second key question is how the PDP treats urban development outside the defined UGBs. There are two sides to this point. The first relates to the smaller townships and settlements of the District, where no UGB is proposed to be fixed. Putting aside Lake Hawea Township which we have recommended be brought within the urban areas defined by UGBs, these are Glenorchy, Kingston, Cardrona, Makarora and Luggate.
- 572. Policy 3.2.2.1.7 as notified related to these communities and provided:

"That further urban development of the District's small rural settlements be located within and immediately adjoining those settlements."

- 573. NZIA³⁸⁰ sought that urban development be confined to within the UGBs. Queenstown Park Limited³⁸¹ sought amendment of the policy to ensure its consistency with other policies related to UGBs.
- 574. Mr Paetz recommended that the policy provision in this regard sit inside Chapter 4 and be worded:

"Urban development is contained within existing settlements."

575. As notified, Policy 4.2.1.5 was almost identical to Policy 3.2.1.7. In that context, NZIA was the only submitter seeking amendment to the Policy; that it simply state:

"Urban development is contained."³⁸²

576. Clearly Mr Paetz is correct and the duplication between these two policies needs to be addressed³⁸³. We consider, however, that the correct location for this policy is in Chapter 3 because it needs to sit alongside the primary policy on UGBs. Secondly, it needs to be clear that this is a complementary policy. As recommended by Mr Paetz, the policy is in fact

³⁸⁰ Submission 238: Opposed in FS1097, FS1107, FS1157, FS1226, FS1234, FS1239, FS1241, FS1242, FS1248 and FS1249

³⁸¹ Submission 806

³⁸² Opposed in FS1107, FS1226, FS1234, FS1239, FS1241, FS1242, FS1248 and FS1249

³⁸³ Refer the Real Journeys Submission noted on the more general point of duplication

inconsistent with 3.2.2.1 because in the urban areas with UGBs, provision is made to varying degrees for further urban development outside the existing settled areas.

577. In summary, we recommend that the policy be renumbered (as 3.3.15) and read:

"Locate urban development of the settlements where no UGB is provided within the land zoned for that purpose."

- 578. We accept that there is an element of circularity in referring to the existing zone provisions in this regard, but we regard this as the most appropriate way to achieve Objectives 3.2.1.8, 3.2.2.1, 3.2.3.1, 3.2.5.1 and 3.2.5.2 (as those objectives bear upon the point) given that the Township Zone provisions are a matter assigned to a subsequent stage of the District Plan review.
- 579. The last substantive issue that needs to be addressed under this heading is the extent to which urban development is provided for outside UGBs (and outside the other existing settlements).
- 580. The starting point is to be clear what it is the PDP is referring to when policies focus on *"urban development"*.
- 581. The definition of urban development in the PDP as notified reads:

"Means any development/activity within any zone other than the rural zones, including any development/activity which in terms of its characteristics (such as density) and its effects (apart from bulk and location) could be established as of right in any zone; or any activity within an urban boundary as shown on the District Planning maps."

- 582. At first blush, this definition would suggest that any development within any of the many special zones of the PDP constitute *"urban development"* since they are not rural zones and the qualifying words in the second part of the definition do not purport to apply to all urban development. Similarly, no development of any kind within the rural zones is defined to be urban development. Given that one of the principal purposes of defining urban growth boundaries is to constrain urban development in the rural zones, the definition would gut these policies of any meaning.
- 583. This definition is largely in the same terms as that introduced to the Operative Plan by Plan Change 50. The Environment Court has described it, and the related definition of "*Urban Growth Boundary*" in the following terms³⁸⁴:

"A more ambivalent and circular set of definitions would be hard to find."

584. The Court found that urban development as defined means:

"... any development/activity which:

- a. Is of an urban type, that is any activity of a type listed as permitted or controlled in a residential, commercial, industrial or other non-rural zone; or
- *b.* Takes place within an "Urban Growth Boundary" as shown on the District's Planning Maps."

³⁸⁴ Monk v Queenstown-Lakes District Council [2013] NZEnvC12 at [20]

- 585. The Court also commented that a definition is not satisfactory if it relies on an exercise of statutory interpretation³⁸⁵.
- 586. We entirely agree.
- 587. When counsel for the Council opened the Stream 1A and 1B hearing, we asked Mr Winchester to clarify for us what the definition really meant. He accepted that it was unsatisfactory and undertook to revert on the subject. As part of the Council's reply, both counsel and Mr Paetz addressed the issue. Mr Paetz suggested, supported by counsel, that a revised definition adapted from the definition used in the Proposed Auckland Unitary Plan (as notified) should be used, reading as follows:

"Means development that by its scale, intensity, visual character, trip generation and/or design and appearance of structures, is of an urban character typically associated with urban areas. Development in particular special zones (namely Millbrook and Waterfall Park) is excluded from the definition."

588. This recommendation is against a background of a submission from Millbrook Country Club³⁸⁶ seeking that the definition be revised to:

"Means develop and/or activities which:

- a. Creates or takes place on a site of 1500m² or smaller; and
- b. Is connected to reticulated Council or community water and wastewater infrastructure; and
- c. Forms part of ten or more contiguous sites which achieve both (a) and (b) above; but
- d. Does not includes resort style development such as that within the Millbrook Zone."
- 589. We also note MacTodd's submission³⁸⁷ seeking that the definition be amended in accordance with the Environment Court's interpretation of the existing definition, as above.
- 590. Although counsel for Millbrook referred to the Proposed Auckland Unitary Plan definition of urban activities (as notified³⁸⁸) as part of his submissions³⁸⁹, it appears that Millbrook's formal submission had been drafted with an eye to the definition in the then Operative Auckland Regional Policy Statement that reads:

"Urban development – means development which is not of a rural nature. Urban development is differentiated from rural development by its scale, density, visual character, and the dominance of built structures. Urban development may also be characterised by a reliance on reticulated services (such as water supply and drainage), by its generation of traffic and includes activities (such as manufacturing), which are usually provided for in urban areas."

591. We also had the benefit of an extensive discussion with counsel for Millbrook, Mr Gordon, assisted by Mr Wells who provided planning evidence in support of the Millbrook submission, but not on this specific point.

³⁸⁵ See paragraph [24]

³⁸⁶ Submission 696

³⁸⁷ Submission 192

³⁸⁸ Noting that the Independent Hearing Panel recommended deletion of that definition, apparently on the basis that it did no more than express the ordinary and natural meaning of the term, and Auckland Council accepted that recommendation in its decisions on the Proposed Plan

As did counsel for Ayrburn Farm Estate Ltd and Others

- 592. A large part of that discussion was taken up in trying to identify whether the Millbrook development is in fact urban development, and if not, why not. Mr Gordon argued that Millbrook was something of a special case because it provides for activities that are neither strictly urban nor rural. He distinguished Jacks Point, which is contained within an existing UGB because it has provision in its structure planning for facilities like childcare, kindergartens, schools, convenience stores and churches, as well as being of a much larger scale than Millbrook.
- 593. We also had input from counsel for Darby Planning LP, Ms Baker-Galloway, on the point. She submitted that the definition should not be a quantitative approach, e.g. based on density, but should rather be qualitative in nature. Beyond that, however, she could not assist further.
- 594. We agree that quantitative tests such as those suggested by Millbrook are not desirable. Among other things, they invite developments that are designed around the quantitative tests (in this case, multiple 9 section developments or developments on sites marginally over 1500m²). We also note the example discussed in the hearing of houses on 2000-3000m² sites in Albert Town that are assuredly urban in every other respect.
- 595. We also have some difficulties with the definition suggested by Mr Paetz because some types of development are typically associated with urban areas, but also commonly occur in rural areas, such as golf courses and some industries. We think that there is value in the suggestion from Millbrook (paralleled in the referenced Operative Auckland Regional Policy Statement definition in this regard) that reference might be made to connections to water and wastewater infrastructure, but we do not think they should be limited to Council or community services. It is the reticulation that matters, rather than the identity of its provider. Jacks Point, for instance, has its own water and wastewater services, whereas Millbrook is connected to Council water supply and wastewater services.
- 596. Insofar as Millbrook sought an exclusion for *"resort style development"*, that rather begs the question; what is a resort?
- 597. Having regard to the submissions we heard from Millbrook, we think that the key characteristics of a resort are that it provides temporary accommodation (while admitting of some permanent residents) with a lower average density of residential development than is typical of urban environments, in a context of an overall development focused on on-site visitor activities. Millbrook fits that categorisation, but Jacks Point does not, given a much higher number of permanent residents, the geographical separation of the golf course from the balance of the development and the fact that the overall development is not focussed on on-site visitor activities. It is in every sense a small (and growing) township with a high-quality golf course.
- 598. The last point we have to form a view on is whether, as Mr Paetz recommends, the Waterfall Park Zone should similarly be excluded from the definition of urban development. Mr Paetz's reply evidence accepted that the density of a permitted development within the Waterfall Park Zone would be closer to urban development and made it clear that the entire Waterfall Park Zone is an anomaly; in his words:

"The sort of sporadic and ad hoc urban intensity zoning in the middle of the countryside that Council is looking to discourage through the PDP"³⁹⁰.

³⁹⁰ M Paetz, Reply Evidence at 6.16

- 599. The Waterfall Park Zone has not been implemented. We have no evidence as to the likelihood that it will be implemented and form part of the 'existing' environment in future. Certainly, given Mr Paetz's evidence, we see no reason why a clearly anomalous position should drive the wording of the PDP policies on urban development going forward.
- 600. For these reasons, we do not consider special recognition of Waterfall Park is required.
- 601. A separate Hearing Panel (Stream 10) will consider Chapter 2 (Definitions)of the PDP. That Hearing Panel will need to form a view on the matters set out above and form a final view in the light of the submissions and evidence heard in that stream, what the recommendation to Council should be.
- 602. For our part, however, we recommend to the Stream 10 Hearing Panel that the definition of urban development be retained to provide clarity on the appropriate interpretation of the PDP³⁹¹ and amended to read:

"Means development that is not of a rural character and is differentiated from rural development by its scale, intensity, visual character and the dominance of built structures. Urban development may also be characterised by a reliance on reticulated services such as water supply, wastewater and stormwater and by its cumulative generation of traffic. For the avoidance of doubt, a resort development in an otherwise rural area does not constitute urban development".

We further recommend that a new definition be inserted as a consequence of our recommendation as above:

"Resort" – means an integrated and planned development involving low average density of residential development (as a proportion of the developed area) principally providing visitor accommodation and forming part of an overall development focussed on on-site visitor activities."

- 603. We have proceeded on the basis that when the objectives and policies we have to consider use the term 'urban development', it should be understood as above.
- 604. Turning then to the more substantive issue, whether urban development, as defined, should be avoided or merely discouraged outside the UGBs and other existing settlements, Mr Paetz's recommendation that Policy 3.2.5.3.1 be amended to provide the latter appears inconsistent with his support for Policy 4.2.2.1 which reads:

"Urban Growth Boundaries define the limits of urban growth, ensuring that urban development is contained within those identified boundaries, and urban development is avoided outside of those identified boundaries."

605. Mr Paetz did not explain the apparent inconsistency, or indeed, why he had recommended that Policy 3.2.5.3.1 should be amended in this way.

³⁹¹ The need for clarity as to the classification of Millbrook and other similar resorts that might be established in future causes us to take a different view on the need for a definition than that which the Auckland Independent Hearings Panel came to.

- 606. Ultimately, we view this as quite a simple and straightforward question. Mr Clinton Bird, giving urban design evidence for the Council, aptly captured our view when he told us that you have either got an urban boundary or not. If you weaken the boundary, you just perpetuate urban sprawl.
- 607. This is the same approach that is taken in the Proposed RPS, which provides³⁹² that where UGBs are identified in a District Plan, urban development should be avoided beyond the UGB.
- 608. It follows that we favour a policy of avoidance of urban development outside of the UGB's, as provided for in the notified Policy 3.2.2.1.2. Our view is that any urban development in rural areas should be the subject of the rigorous consideration that would occur during a Plan Change process involving extension of existing, or creation of new, UGBs.
- 609. The revised definition we have recommended to the Stream 10 Panel provides for resort-style developments as being something that is neither urban nor rural and therefore sitting outside the intent of this policy.
- 610. In summary, and having regard to the amendments recommended to relevant definitions, we recommend retention of Policy 3.2.2.1.2 as notified (but renumbered 3.3.14) as being the most appropriate way, in the context of a package of high-level policies, in which to achieve Objectives 3.2.1.8, 3.2.2.1, 3.2.3.1, 3.2.5.1 and 3.2.5.2.

3.6. Section 3.2.2.2. Policies – Natural Hazards

611. As notified, policy 3.2.2.2.1 read:

"Ensure a balanced approach between enabling higher density development within the District's scarce urban land resource and addressing the risks posed by natural hazards to life and property."

- 612. The sole submission specifically on it³⁹³ sought its deletion or in the alternative, amendment *"for consistency with the RMA"*. The word *"addressing"* was the subject of specific comment the submitter sought that it be replaced by *"mitigated"*.
- 613. Although Mr Paetz recommended that this Policy be retained in Chapter 3 as notified, for the same reasons we have identified that the relevant objective should be amalgamated with other objectives relating to urban development, we think that this policy should be deleted from Chapter 3, and the substance of the issue addressed as an aspect of urban development in Chapter 4. We think this is the most appropriate way in the context of a package of high-level policies to achieve the objectives of the plan related to urban development.

3.7. Section 3.2.3.1 Policies – Urban Development

614. The policies all relate to a quality and safe urban development. As such, while Mr Paetz recommends that they remain in Chapter 3, for the same reasons as the more detailed urban development policies have been deleted and their subject matter addressed as part of Chapter 4, we recommend that the three policies in Section 3.2.3.1 all be deleted, and their subject matter be addressed as part of Chapter 4, that being the most appropriate way to achieve the objectives of the plan related to urban development.

3.8. Section 3.2.3.2 Policy – Heritage Items

³⁹² Proposed RPS, Policy 4.5.2

³⁹³ Submission 806

615. Policy 3.2.3.2.1 as notified read:

"Identify heritage items and ensure they are protected from inappropriate development."

- 616. Three submitters on this policy³⁹⁴ sought that the policy should be amended to state that protection of identified heritage items should occur in consultation with landowners and tenants.
- 617. Kāti Huirapa Rūnaka ki Puketeraki, Te Rūnanga o Ōtākou, Te Rūnanga o Moeraki, Hokonui Rūnanga ³⁹⁵ sought that the policy be expanded to refer to wāhi Tūpuna as well as heritage items.
- 618. Mr Paetz did not recommend any amendment to this policy.
- 619. The RPS has an objective identifying recognition and protection of heritage values as part of the sustainable management of the built environment³⁹⁶. The policy supporting this objective, however, focuses on identification and protection of *"regionally significant heritage sites"* from inappropriate subdivision, use and development. The RPS predates addition of section 6(f) of the Act³⁹⁷. The upgrading of historic heritage as an issue under Part 2 means, we believe, that the RPS cannot be regarded as authoritative on this point.
- 620. The Proposed RPS has a suite of policies supporting Objective 5.2, which seeks an outcome whereby historic heritage resources are recognised and contribute to the region's character and sense of identity. Policy 5.2.3, in particular, seeks that places and areas of historic heritage be protected and enhanced by a comprehensive and sequential set of actions. Those provisions include recognition of archaeological sites, wāhi tapu and wāhi taoka (taonga), avoidance of adverse effects, remedying other adverse effects when they cannot be avoided, and mitigating as a further fallback.
- 621. Unlike the previous policies, heritage items are not solely found in urban environments and therefore it is not appropriate to shift this policy into Chapter 4.
- 622. We do not recommend any amendments to it (other than to renumber it 3.3.16) for the following reasons:
 - a. While consultation with landowners is desirable, this is a matter of detail that should be addressed in the specific chapter governing heritage;
 - b. Addition to refer to wāhi tupuna is not necessary as identification and protection of wāhi tupuna is already governed by Section 3.2.7 (generally) and the more specific provisions in Chapter 5.
 - c. While the reference to inappropriate development provides limited guidance, the submissions on this policy do not provide a basis for greater direction as to the criteria that should be applied to determine appropriateness, for instance to bring it into line with the Proposed RPS approach.
- 623. In summary, given the limited scope for amendment provided by the submissions on this policy, we consider its current form is the most appropriate way to achieve Objectives 3.2.2.1 and 3.2.3.1 in the context of a package of high-level policies.

³⁹⁴ Submissions 607, 615 and 621: Supported in FS1105, FS1137 and FS1345

³⁹⁵ Submission 810: Supported in FS1098

³⁹⁶ RPS Objective 9.4.1(c)

³⁹⁷ And corresponding deletion of reference to historic heritage from section 7.

3.9. Section 3.2.4.2 Policies – Significant Nature Conservation Values

- 624. As notified, the two policies under this heading read:
 - "3.2.4.2.1 Identify areas of significant indigenous vegetation and significant habitats of indigenous fauna, referred to as Significant Natural Areas on the District Plan maps and ensure their protection.
 - 3.2.4.2.2 Where adverse effects on nature conservation values cannot be avoided, remedied or mitigated, consider environmental compensation."
- 625. Submissions on 3.2.4.2.1 either sought acknowledgement that significant natural areas might be identified in the course of resource consent application processes³⁹⁸ or sought to qualify the extent of their protection³⁹⁹.
- 626. Submissions on Policy 3.2.4.2.2 sought variously:
 - a. A clear commitment to avoidance of significant adverse effects and an hierarchical approach ensuring offsets are the last alternative considered⁴⁰⁰;
 - b. Amendment to make it clear that offsets are only considered as a last alternative to achieve no net loss of indigenous biodiversity and preferably a net gain⁴⁰¹;
 - c. To draw a distinction between on-site measures to avoid, remedy or mitigate adverse effects and environmental compensation "as a mechanism for managing residual effects"⁴⁰²;
- 627. Mr Paetz recommended no change to Policy 3.2.4.2.1, but that Policy 3.2.4.2.2. be deleted. His reasoning for the latter recommendation was partly because he accepted the points for submitters that Policy 3.2.4.2.2 was inconsistent with the more detailed Policy 33.2.1.8, but also because, in his view, the policy was too detailed for the Strategic Chapter⁴⁰³.
- 628. Mr Paetz cited a similar concern (that the relief sought is too detailed) as the basis to reject the suggestion that identification of significant natural areas might occur through resource consent processes.
- 629. The Department of Conservation tabled evidence noting agreement with Mr Paetz's recommendations.
- 630. Ms Maturin appeared to make representations on behalf of Royal Forest and Bird Protection Society. She maintained the Society's submission on Policy 3.2.4.2.1, arguing that the Policy was in fact inconsistent with more detailed policy provisions indicating that such areas would be identified through resource consent applications, and that the failure to note that would promote confusion, if not mislead readers of the PDP. She supported, however, Mr Paetz's recommendation that the following policy be deleted.

³⁹⁸ Submissions 339, 373, 706: Supported in FS1040; Opposed in FS1097, FS1162, FS1254, FS1287, FS1313, FS1342 and FS1347

³⁹⁹ Submissions 600 and 805: Supported in FS1209; Opposed in FS1034 and FS1040

⁴⁰⁰ Submission 339, 706: Supported in FS1313; Opposed in FS1015, FS1097, FS1162, FS1254 and FS1287

⁴⁰¹ Submission 373: Supported in FS1040; Opposed in FS1015, FS1097, FS1254, FS1287, FS1342 and FS1347

⁴⁰² Submission 598: Supported in FS1287; Opposed in FS1040

⁴⁰³ Section 42A Report at 12.89-12.90

- 631. In response to a question from us, Ms Maturin advised that the Society viewed any reference to environmental compensation or offsets as problematic and expressed the view that an applicant should provide a nationally significant benefit before offsets should even be considered.
- 632. Consideration of the submissions and evidence is against a background of the RPS having three objectives bearing on biodiversity issues:
 - a. Objective 10.4.1:

"To maintain and enhance the life-supporting capacity of Otago's biota."

b. Objective 10.4.2:

"To protect Otago's natural ecosystems and primary production from significant biological and natural threats."

- c. Objective 10.4.3: "To maintain and enhance areas with significant habitats of indigenous fauna."
- 633. Policy 10.5.2 should also be noted, providing for maintenance and where practicable enhancement of the diversity of Otago's significant indigenous vegetation and significant habitats of indigenous fauna meeting one of a number of tests (effectively criteria for determining what is significant).
- 634. Policy 3.2.2 of the Proposed RPS takes a more nuanced approach than does the RPS, following the same sequential approach as for landscapes (in Policy 3.2.4, discussed above). Policy 5.4.6, providing for consideration of offsetting of indigenous biological diversity meeting a number of specified criteria, also needs to be noted.
- 635. We agree with Mr Paetz's recommendation on Policy 3.2.4.2.1. The reality is if the Strategic Chapters have to set out every nuance of the more detailed provisions, there is no point having the more detailed provisions. We do not regard the fact that the more detailed provisions identify that significant natural areas may be identified through resource consent processes as inconsistent with Policy 3.2.4.2.1. Similarly, given the terms of the RPS and the Proposed RPS (and section 6(c) of the Act, sitting in behind them) we consider the policy is correctly framed, looking first and primarily to protection.
- 636. We are concerned, however, that the effect of Mr Paetz's recommendation that Policy 3.2.4.2.2 be deleted is that it leaves the protection of Significant Natural Areas as a bald statement that the more detailed provisions in Chapter 33 might be considered to conflict with.
- 637. In addition, none of the submissions on this specific point sought deletion of Policy 3.2.4.2.2. While the much more general UCES submission referred to already. provides scope to delete any provision of Chapter 3 (since it seeks deletion of the entire chapter) we prefer that the policies state more clearly the extent of the protection provided, and the circumstances when something less than complete protection might be acceptable, in line with the approach of the Proposed RPS.
- 638. Having said that, we take on board Ms Maturin's caution that this particular area is a veritable minefield for the unwary and that any policy has to be framed quite carefully.

- 639. The first point to make is that given the terms of the higher order documents, we think the submitters seeking a policy direction that significant adverse effects on Significant Natural Areas are not acceptable are on strong ground.
- 640. Secondly, submitters are likewise on strong ground seeking that it be clear that the first preference for non-significant adverse effects is that they be avoided or remedied. We are not so sure about referring to mitigation in the same light⁴⁰⁴.
- 641. While the High Court has provided guidance as to the distinction between mitigation and environmental offsets/environmental compensation⁴⁰⁵, we recommend that the policy sidestep any potential debate on the distinction to be drawn between the two.
- 642. Thirdly, the submission seeking a requirement for no net loss in indigenous biodiversity and preferably a net gain is consistent with the Proposed RPS (Policy 5.4.6(b)) and this also needs to be borne in mind.
- 643. Lastly, we recommend that the division between the two policies be shifted so that Policy 3.2.4.2.1 relates to the identification of Significant Natural Areas and Policy 3.2.4.2.2 outlines how those areas will be managed.
- 644. In summary, we recommend that the policies as notified be renumbered 3.3.17 and 3.3.18 and amended to read:

"Identify areas of significant indigenous vegetation and significant habitats of indigenous fauna as Significant Natural Areas on the District Plan maps (SNAs);

Protect SNAs from significant adverse effects and ensure enhanced indigenous biodiversity outcomes to the extent that other adverse effects on SNAs cannot be avoided or remedied."

3.10. Section 3.2.4.3 – Rare Endangered and Vulnerable Species

- 645. Policy 3.2.4.3.1 suggests a general requirement that development not adversely affect survival chances of rare, endangered or vulnerable species. Submissions sought variously:
 - a. Expansion of the policy to cover development "and use"⁴⁰⁶;
 - b. Qualifying the policy to limit *"significant"* adverse effects⁴⁰⁷;
 - c. Qualifying the policy to make it subject to the viability of farming activities not being impacted⁴⁰⁸; and
 - d. Retaining the policy as notified.
- 646. Given that we see these policies as the means to achieve recommended Objective 3.2.4.1, we do not consider it necessary or appropriate to insert an additional policy on maintenance of biodiversity as sought in submission 339 and 706⁴⁰⁹.

⁴⁰⁴ Although accepting that the Proposed RPS does so at Policy 5.4.6(a)

 ⁴⁰⁵ Refer Royal Forest & Bird Protection Society of New Zealand Inc v Buller District Council [2013] NZHC
 1346

⁴⁰⁶ Submissions 339 and 706: Opposed in FS1162

⁴⁰⁷ Submission 600: Supported in FS1209; Opposed in FS1034 and FS1040

⁴⁰⁸ Submission 701: Supported in FS1162

⁴⁰⁹ Opposed in FS1132, FS1162, FS1254 and FS1287

- 647. We have recommended the objective that this policy seeks to implement be deleted on the basis that it duplicates protection of areas with significant nature conservation values and the emphasis given elsewhere to maintenance of indigenous biodiversity.
- 648. Similar reasoning suggests that this policy is unnecessary. Any area which is relevant in any material way to the survival chances of rare, endangered or vulnerable species will necessarily be a significant natural area, as that term is defined. Consistently with that position, in the RPS policy discussed above (10.5.2), the fact that a habitat supports rare, vulnerable or endangered species is one of the specified criteria of significance. If any area falling within that description is not mapped as a SNA, then it should be so mapped so as to provide greater certainty both that the relevant objective will be achieved and for landowners, as to their ability to use land that is not mapped as a SNA. Accordingly, on the same basis as for the objective, we recommend that this policy be deleted, as being the most appropriate way, in combination with Policies 3.3.17 and 3.3.18, to achieve Objectives 3.2.1.7, 3.2.18, 3.2.4.1 and 3.2.4.3-4 inclusive as those objectives relate to indigenous biodiversity.

3.11. Section 3.2.4.4 Policies – Wilding Vegetation

649. As notified, policy 3.2.4.4.1 read:

"That the planting of exotic vegetation with the potential to spread and naturalise is banned."

- 650. A number of submissions sought retention or minor drafting changes to this policy. Federated Farmers⁴¹⁰ however sought that the effect of the policy be softened to refer to appropriate management and reduction of risks.
- 651. In his Section 42A Report, Mr Paetz recognised that the policy might be considered too absolute. He recommended that it be revised to read:

"Prohibit the planting of identified exotic vegetation with the potential to spread and naturalise."

- 652. As discussed in relation to Objective 3.2.4.4, wilding vegetation is a significant issue in the District. It is also quite a discrete point, lending itself to strategic direction⁴¹¹. We recommended that the objective aspired to is avoidance of wilding exotic vegetation spread. Management and reduction of risk would not achieve that objective, without a clear statement as to the outcome of management and/or the extent of risk reduction.
- 653. On the other hand, a prohibition of planting of exotic vegetation described only by the characteristic that it has potential to spread and naturalise would go too far. The public are unlikely to be able to identify all the relevant species within this very general description. Mr Paetz suggested limiting the prohibition to identified species⁴¹², but we think there also needs to be greater guidance as to what the extent of the '*potential*' for spread needs to be to prompt identification, to ensure that the costs of a prohibition are not excessive, relative to the benefits and to make the suggested prohibition practicable, in terms of RPS Policy 10.5.3. We note in this regard the submissions on behalf of Federated Farmers by Mr Cooper that some wilding species are important to farming in the District at higher altitudes. For the same

⁴¹⁰ Submission 600: Supported in FS1091 and FS1209; Opposed in FS1034 and FS1040

⁴¹¹ A combination of circumstances which leads us to reject the suggestion of Mr Farrell that this issue does not justify having a high-level policy addressing it.

⁴¹² Identified in this case meaning identified in the District Plan

reason, we consider there is room for a limited qualification of the policy prohibition, but only if wilding species can be acceptably managed for the life of the planting.

654. Accordingly, we recommend that Policy 3.2.4.4.1 be renumbered 3.3.27 and worded:

"Prohibit the planting of identified exotic vegetation with the potential to spread and naturalise unless spread can be acceptably managed for the life of the planting."

655. We consider that this policy wording is the most appropriate way to achieve Objective 3.2.4.2 in the context of a high-level policy,

3.12. Section 3.2.4.5 Policies – Natural Character of Waterways

656. Policy 3.2.4.5.1 as notified read:

"That subdivision and/or development which may have adverse effects on the natural character and nature conservation values of the District's lakes, rivers, wetlands and their beds and margins be carefully managed so that life-supporting capacity and natural character is maintained or enhanced."

- 657. The only amendments sought to this policy sought that reference be added to indigenous biodiversity⁴¹³.
- 658. Mr Paetz did not recommend any change to the policy as notified.
- 659. Objectives 6.4.3 and 6.4.8 of the RPS require consideration in this context. Objective 6.4.3 seeks to safeguard life supporting capacity through protecting water quality and quantity. Objective 6.4.8 seeks to protect areas of natural character and the associated values of wetlands, lakes, rivers and their margins. While these objectives are strongly protective of natural character and life-supporting capacity values, the accompanying policies are rather more qualified. Policy 6.5.5 promotes a reduction in the adverse effects of contaminant discharges through, in effect, a *'maintain and enhance'*, approach but with the rider *"while considering financial and technical constraints"*. Policy 6.5.6 takes a similarly qualified approach to wetlands with an effective acceptance of adverse effects that are not significant or where environmental 'compensation' (what we would now call off-setting) is provided. Lastly Policy 6.5.6 takes an avoid, remedy or mitigate approach to use and development of beds and banks of waterways, but poses maintenance (and where practicable enhancement) of life-supporting capacity as a further test.
- 660. As previously noted, the RPS predates the NPSFM 2014 and therefore, its provisions related to freshwater bodies must therefore be treated with some care. While the NPSFM 2014 is principally directed at the exercise of powers by regional councils⁴¹⁴, its general water quality objectives⁴¹⁵, seeking among other things, safeguarding of life supporting capacity and maintenance or improvement of overall water quality need to be noted. Objective C1 is also relevant, seeking improved integrated management of fresh water and use and development of land. From that perspective, we do not regard there being any fundamental inconsistency between the RPS and the subsequent NPSFM 2014, such as would require implementation of a different approach to that stated in the RPS.

⁴¹³ Submissions 339 and 706: Opposed in FS1015, FS1162, FS1254 and FS1287

⁴¹⁴ The policies are almost all framed in terms of actions regional councils are required to take

⁴¹⁵ Seeking among other things, safeguarding of the life supporting capacity and maintenance or improvement of overall water quality

- 661. The Kawarau WCO has a different focus to either RPS (operative or proposed) or the NPSFM 2014. It identifies the varying characteristics that make different parts of the catchment outstanding and for some parts of the catchment, directs their preservation as far as possible in their natural state, and for the balance of the catchment⁴¹⁶, directs protection of the characteristics identified as being present. The Kawerau WCO is principally targeted at the exercise of the regional council's powers. To the extent it is relevant to finalisation of the PDP, its division of the catchment, with different provisions applying to different areas, does not lend itself to being captured in a general policy applying across the District.
- 662. Lastly Policies 3.1.1 and 3.1.2 of the Proposed RPS take a *'maintain and enhance"* position for the different characteristics of water and the beds of waterways, respectively, in the context of an objective ⁴¹⁷ seeking that the values of natural resources are *"recognised, maintained or enhanced"*.
- 663. Against this background, we regard the adoption of the *'maintain or enhance'* test in the PDP policy as being both consistent with and giving effect to the relevant higher order documents.
- 664. An amendment to refer to indigenous biodiversity in this context would not reflect the form of the objective recommended, and so we do not support that change.
- 665. We do, however, recommend minor drafting amendments so that the policy be put more positively. We also do not consider that the word *"carefully"* adds anything to the policy since one would hope that all of the policies in the PDP will be implemented carefully.
- 666. Accordingly, we recommend that Policy 3.2.4.5.1 be renumbered 3.3.19 and amended to read:

"Manage subdivision and/or development that may have adverse effects on the natural character and nature conservation values of the District's lakes, rivers, wetlands and their beds and margins so that their life-supporting capacity and natural character is maintained or enhanced."

667. We consider that this policy is the most appropriate way in the context of a high-level policy to achieve the objectives of this chapter related to natural character and life supporting capacity of waterways and their margins (3.2.1.7, 3.2.4.1-4 inclusive, 3.2.5.1 and 3.2.5.2).

3.13. Section 3.2.4.6 Policies – Water Quality

668. As notified, policy 3.2.4.6.1 read:

"That subdivision and/or development be designed so as to avoid adverse effects on the water quality of lakes, rivers and wetlands in the District."

- 669. Submissions on the policy sought variously:
 - a. Provision for remediation or mitigation of adverse effects on water quality⁴¹⁸;
 - a. Restriction to urban development⁴¹⁹;

⁴¹⁶ Excluding the lower Dart River, the lower Rees River, and the lower Shotover River that have provisions permitting road works and flood protection works.

⁴¹⁷ Proposed RPS, Objective 3.1

⁴¹⁸ Submission 598: Supported in FS1287; Opposed in FS1040

⁴¹⁹ Submission 600: Supported in FS1209; Opposed in FS1034

- b. Avoidance of significant adverse effects⁴²⁰;
- c. Provision for remediation or mitigation where avoidance is not possible⁴²¹;
- d. Avoidance of significant adverse effects on water quality where practicable and avoidance, remediation or mitigation of other adverse effects⁴²²;
- e. Insert reference to adoption of best practice in combination with designing subdivision development and/or to avoid, remedy or mitigate adverse effects⁴²³.
- 670. Mr Paetz did not recommend any amendment to the policy as notified.
- 671. The same provisions of the RPS, the NPSFM 2014 and the Proposed RPS as were noted in relation to the previous policy are relevant in this context. We note in particular the qualifications inserted on the management of contaminant discharges in Policy 6.5.5 of the RPS.
- 672. The RPS also states⁴²⁴ a policy of minimising the adverse effects of land use activities on the quality and quantity of water resources.
- 673. We accept the general theme of the submissions seeking some qualification of the otherwise absolute obligation to avoid all adverse effects on water quality, irrespective of scale or duration, given that the practical mechanisms to manage such effects (riparian management and setbacks, esplanade reserves, stormwater management systems and the like) are unlikely to meet such a high hurdle, even if that could be justified on an application of section 32 of the Act.
- 674. We think there is value in the minimisation requirement the RPS directs in combination with a best land use management approach (accepting the thrust of Submission 807 in this regard) so as to still provide clear direction. We do not accept, however, that the policy should be limited to urban development given that the adverse effects of development of land on water quality are not limited to urban environments.
- 675. While a minimisation policy incorporates avoidance, if avoidance is practically possible, we consider there is value in emphasising that avoidance is the preferred position.
- 676. In summary therefore, we recommend that Policy 3.2.4.6 be renumbered 3.3.26 and amended to read:

"That subdivision and/or development be designed in accordance with best practice land use management so as to avoid or minimise adverse effects on the water quality of lakes, rivers and wetlands in the District."

677. We consider that this policy is the most appropriate way in the context of a high-level policy to achieve the objectives of this chapter related to water quality (3.2.1.8, 3.2.4.1 and 3.2.4.4).

3.14. Section 3.2.4.7 Policies – Public Access

678. Policy 3.2.4.7.1 as notified read:

⁴²⁰ Submission 768

⁴²¹ Submission 805

⁴²² Submission 635: Supported in FS1301

⁴²³ Submission 807

⁴²⁴ RPS, Policy 5.5.5

"Opportunities to provide public access to the natural environment are sought at the time of plan change, subdivision or development."

- 679. One submission seeking amendment to this policy⁴²⁵ sought to emphasise that any public access needs to be *'safe'* and would substitute the word *"considered"* for *"sought"*.
- 680. Another submission⁴²⁶ sought that specific reference be made to recreation opportunities.
- 681. Mr Paetz does not recommend any amendment to this policy.
- 682. Policy 6.5.10 of the RPS targets maintenance and enhancement of public access to and along the margins of water bodies. This is achieved through "*encouraging*" retention and setting aside of esplanade strips and reserves and access strips and identifying and providing for other opportunities to improve access. There are a number of exceptions specified in the latter case⁴²⁷, but the thrust of the policy is that exceptional reasons are required to justify restriction of public access.
- 683. Objective 5.1 of the Proposed RPS seeks maintenance and enhancement of public access of all areas of value to the community. Policy 5.1.1, supporting that objective, takes a similar approach to the RPS, directing maintenance and enhancement of public access to the natural environment unless one of a number of specified criteria apply.
- 684. Neither of the higher order documents require that all opportunities for enhancing public access be seized.
- 685. While reference to public safety would be consistent with both the RPS and the Proposed RPS, we do not consider that the amendments sought in Submission 519⁴²⁸ are necessary. The policy as it stands does not require public access, it suggests that public access be sought. Whether this occurs will be a matter for decision on a case by case basis, having regard as appropriate, to the regional policy statement operative at the time. The provisions of both the RPS and the Proposed RPS would bring a range of matters into play at that time, not just health and safety.
- 686. Similarly, we do not consider specific reference to recreational opportunities is required. Public access to the natural environment necessarily includes the opportunity to recreate, once in that environment (or that part of the natural environment that is publicly owned at least). If the motive underlying the submission is to enable commercial recreation activities then in our view, it needs to be addressed more directly, as an adjunct to provision for visitor industry activities, as was sought by Kawarau Jet Services Ltd⁴²⁹ in the form of a new policy worded:

"Provide for a range of appropriate Recreational and Commercial Recreational activities in the rural areas and on the lakes and rivers of the District."

687. The suggested policy does not identify what might be an appropriate range of activities, or how issues of conflict between commercial operators over access to the waterways of the

⁴²⁶ Submission 836: Supported in FS1097, FS1341 and FS1342

⁴²⁵ Submission 519: Supported in FS1015; Opposed in FS1356

⁴²⁷ Including health and safety

⁴²⁸ Supported by the evidence of Mr Vivian

⁴²⁹ Submission 307: Supported in FS1097, FS1235, FS1341

District (previously an issue in a number of Environment Court cases) might be addressed. For all that, the suggested policy has merit. We will discuss shortly the appropriate policy response to commercial recreation activities in rural areas generally. We think the more specific issue of commercial recreation activities on the District's waterways is more appropriately addressed in Chapter 6 and we will return to it there.

688. We therefore recommend only a minor drafting change to put the policy (renumbered 3.3.28) more positively as follows:

"Seek opportunities to provide public access to the natural environment at the time of plan change, subdivision or development."

689. We consider that this wording in the context of a high-level policy is the most appropriate way to achieve objective 3.2.4.5.

3.15. Section 3.2.4.8 – Policies – Climate Change

690. The sole policy under this heading read as notified:

"Concentrate development within existing urban areas, promoting higher density development that is more energy efficient and supports public transport, to limit increases in greenhouse gas emissions in the District".

- 691. Submissions seeking changes to this policy sought variously:
 - a. To be less directive, seeking encouragement where possible and deletion of reference to greenhouse gas emissions⁴³⁰;
 - b. Retaining the existing wording, but deleting the connection to greenhouse gas emissions⁴³¹;
 - c. Opposed it generally on the basis that suggested policy does not implement the objective⁴³².
- 692. Mr Paetz did not recommend any amendment to the policy.
- 693. We see a number of problems with this policy. As Submission 519 identified, not all development is going to be within existing urban areas. Quite apart from the fact that the UGBs provide for controlled growth of the existing urban areas, non-urban development will clearly take place (and is intended to take place) outside the UGBs.
- 694. If the policy were amended to be restricted to urban development, as we suspect is the intention, it would merely duplicate the UGB policies and be unnecessary.
- 695. In summary, we recommend that the most appropriate way to achieve the objectives of this chapter is if Policy 3.2.4.8.1 is deleted.
- 696. That is not to say that the PDP has no role to play in relation to climate change. We have already discussed where and how it might be taken into account in the context of Objective 3.2.4.8.

⁴³⁰ Submission 519: Supported in FS1015; Opposed in FS1356

⁴³¹ Submissions 519 and 598: Supported in FS1015 and FS1287; Opposed in FS1356

⁴³² Submission 798

- 697. Submission 117 sought a new policy to be applied to key infrastructure and new developments, relating to adaption to the effects of climate change. The submission specifically identified hazard management as the relevant adaptation.
- 698. We have already recommended specific reference to the need to take climate change into account when addressing natural hazard issues in the context of Objective 3.2.2.1.
- 699. We view further policy provision for adaption to any increase in natural hazard risk associated with climate change better dealt with as an aspect of management of development in both urban and rural environments rather than more generally. Accordingly, we will return to it in the context of our Chapter 4 and 6 reports.
- 700. We note that notified Policy 3.2.1.3.2 related to adaptation to climate change in other respects. We discuss that policy below.

3.16. Section 3.2.5 Policies - Landscape

- 701. As notified, Policy 3.2.5.1.1 related both to identification of ONLs and ONFs on the District Plan maps and to their protection.
- 702. In his Section 42A Report, Mr Paetz recommended that the policy be deleted on the basis that it duplicated matters that were better addressed in Chapter 6.
- 703. By his reply evidence, Mr Paetz had reconsidered that view and recommended that the first part of the policy, providing for identification of ONLs and ONFs on the plan maps, be reinstated.
- 704. Submissions on the policy as notified sought variously:
 - a. Either deletion of the ONL and ONF lines from the planning maps or alteration of their status so that they were indicative only⁴³³;
 - b. Qualifying the extent of protection to refer to inappropriate subdivision, use and development⁴³⁴;
 - c. Qualifying the reference to protection, substituting reference to avoiding, remedying or mitigating adverse effects, or alternatively management of adverse effects⁴³⁵.
- 705. The argument that ONLs and ONFs should not be identified on the planning maps rested on the contention (by Mr Haworth for UCES) that the lines as fixed are not credible. The exact location of any ONL and ONF lines on the planning maps is a matter for another hearing. However, we should address at a policy level the contention that there is an inadequate basis for fixing such lines and that establishing them will be fraught and expensive.
- 706. Dr Marion Read gave evidence on the work she and her peer reviewers undertook to fix the ONL and ONF lines. While Dr Read properly drew our attention to the fact that the exercise she had undertaken was not a landscape assessment from first principles, she clarified that qualification when she appeared before us. In Dr Read's view, the impact of not having worked from first principles was very minor in terms of the robustness of the outcome.

⁴³³ Submission 145: Supported in FS1097; Opposed in FS1162 and FS1254

⁴³⁴ Submissions 355, 519, 598, 600, 805: Supported in FS1015, FS1117, FS1209 and FS1287; Opposed in FS1034, FS1097, FS1282, FS1320 and FS1356

⁴³⁵ Submissions 519, 607, 615, 621, 624, 716: Supported in FS1015, FS1097, FS1105 and FS1137; Opposed by FS1282 and FS1356

- 707. That may well be considered something of an understatement given that Dr Read explained that she had gone back to first principles for all of the new ONL and ONF lines she had fixed. The areas where there might be considered a technical deficiency for failure to go back to first principles were where she had relied on previous determinations of the Environment Court.
- 708. We think it was both pragmatic and sensible on Dr Read's part that where the Environment Court had determined the location of an ONL or ONF line she took that as a given rather than reinventing that particular wheel. We asked a number of the parties who appeared before us if it was appropriate to rely on Environment Court decisions in this regard, and there was general agreement that it was⁴³⁶.
- 709. In summary, we do not accept the submission that the ONL and ONF lines are not credible. That is not to say that we accept that they are correct in every case and at every location. As above, that is a matter for differently constituted hearing panels to consider, but we are satisfied that the process that has been undertaken for fixing them is robust and can be relied upon unless and until credible expert evidence calls the location of those lines into question.
- 710. So far as the question of costs and benefits is concerned, Dr Read accepted in evidence before us that the process for confirming the lines set out in the planning maps will likely be fraught and expensive but as she observed, the current process where the status of every landscape (as an ONL, ONF, VAL or ORL) has to be determined as part of the landscape assessment for the purposes of a resource consent application is fraught and expensive. She did not know how one would go about trying to quantify and compare the relative costs of the two and neither do we.
- 711. What we do know is that the Environment Court found in 1999 that one could not properly state objectives and policies for areas of outstanding natural landscape unless they had been identified⁴³⁷. In that same decision, it is apparent that the Court approached the appeals on what ultimately became the ODP with considerable frustration that with certain notable exceptions, the parties appearing before it (including the Council) had not identified what they contended to be the boundaries of ONLs or ONFs. It appears⁴³⁸ that the only reason that the Court did not fix lines at that point was the amount of effort and time that it would take to undertake a comprehensive assessment of the District. We are not in that position. The assessment has been undertaken by Dr Read and her peer reviewers to arrive at the lines currently on the maps. All the parties who have made submissions on the point will have the opportunity to call expert evidence to put forward a competing viewpoint in the later hearings on mapping issues.
- 712. Most importantly, at the end of the process, the Council will have recommendations as to where those lines should be based on the best available evidence.
- 713. We accept that even after they are fixed, it will still be open to parties to contend that a landscape or feature not currently classified in the plan as an ONL or ONF is nevertheless outstanding and should be treated as such for the purposes of determination of a future

⁴³⁶ Mr Goldsmith for instance expressed that view (for Allenby Farms Ltd, Crosshill Farms Ltd and Mt Cardrona Station Ltd). We note however that some parties sought to draw a distinction between lines that had been drawn by the Court after a contested hearing of landscape experts and those that were the result of consent orders and/or where the issue was not contested.

⁴³⁷ C180/99 at [97]

⁴³⁸ From paragraph [99]

resource consent process⁴³⁹. Nevertheless, we think there is value in the PDP providing direction in this regard.

- 714. We also note that Policy 3.2.3 of the Proposed RPS directs that areas and values, among other things, of ONLs and ONFs be identified. We are required to have regard to that policy and that is exactly what the PDP does. It defines areas of ONLs and ONFs. We note the submission of Otago Regional Council in this regard⁴⁴⁰, supporting the identification of ONLs and ONFs, reflecting in turn the policies of the Proposed RPS directing identification of outstanding and highly-valued features and landscapes we have previously discussed⁴⁴¹.
- 715. In summary, we do not accept the UCES submission that the ONL/ONF lines should be deleted, or alternatively tagged as being indicative only.
- 716. The secondary question is whether if, as we would recommend, Policy 3.2.5.1.1 is retained, it, or a subsequent strategic policy in this part of Chapter 3, should specify what course of action is taken consequential on that identification or whether, as Mr Paetz recommends, those matters should be dealt with in Chapter 6.
- 717. In summary, we recommend that a separate policy be inserted following what was Policy 3.2.5.1.1 stating in broad terms that the policy is for management of activities affecting ONLs and ONFs. Quite simply, we see this as part of the strategic direction of the Plan. While Chapter 6 contains more detailed provisions, Chapter 3 should state the overall policy.
- 718. We have already discussed at some length the appropriate objective for ONLs and ONFs, considering as part of that analysis, the relevant higher order provisions, and concluding that the desired outcome should be that the landscape and visual amenity values and natural character of ONLs and ONFs are protected against the adverse effects of subdivision use and development that are more than minor and/or not temporary in duration.
- 719. To achieve that objective, we think it is necessary to have a high-level policy addressing the need to avoid more than minor adverse effects on those values and on the natural character of ONLs and ONFs that are not temporary in duration.
- 720. We have had regard to the many submissions we received at the hearing emphasising the meaning given to the term "*avoid*" by the Supreme Court in *King Salmon* (not allow or prevent the occurrence of⁴⁴²).
- 721. It was argued for a number of parties that an avoidance policy in relation to ONLs and ONFs would create a '*dead hand*' on all productive economic activities in a huge area of the District.
- 722. A similar '*in terrorem*' argument was put to the Supreme Court in *King Salmon* which rejected the contention that the interpretation they had given to the relevant policies of the NZCPS would be unworkable in practice⁴⁴³. The Court also drew attention to the fact that use and development might have beneficial effects rather than adverse effects.

⁴³⁹ Refer Unison Networks Limited v Hastings District Council CIV2007-485-896

⁴⁴⁰ Submission 798

⁴⁴¹ Proposed RPS, Policies 3.2.3 and 3.2.5

⁴⁴² [2014] NZSC38 at [93]

⁴⁴³ See [2014] NZSC38 at [144]-[145]

- 723. The evidence we heard was that many of the outstanding landscapes in the District are working landscapes. Dr Read's evidence is that the landscape character reflects the uses currently being made of it and in some cases, the character of the landscapes is dependent on it. Clearly continuation of those uses is not inconsistent with the values that lead to the landscape (or feature) in question being categorised as outstanding.
- 724. Our recommendation makes it clear that minor and temporary effects are not caught by this policy. That will permit changes to current uses that are largely consistent with those same values. If a proposal would have significant adverse effects on an ONL or an ONF, in our view and having regard to the obligation on us to recognise and provide for the preservation of ONLs and ONFs, that proposal probably should not gain consent.
- 725. In summary therefore, we recommend that there be two policies in relation to ONLs and ONFs in Chapter 3 (numbered 3.3.29 and 3.3.30) reading as follows:

"Identify the District's Outstanding Natural Landscapes and Outstanding Natural Features on the District Plan maps."

"Avoid adverse effects on the landscape and visual amenity values and natural character of the District's Outstanding Natural Landscapes and Outstanding Natural Features that are more than minor in extent and or not temporary in duration."

- 726. We consider that these policies are the most appropriate way to achieve Objective 3.2.5.1, in the context of the package of high-level policies recommended in this report.
- 727. Turning to non-outstanding landscapes, Policy 3.2.5.2.1 as notified read:

"Identify the district's Rural Landscape Classification on the District Plan maps, and minimise the effects of subdivision, use and development on these landscapes."

- 728. With the exception of UCES⁴⁴⁴, who submitted (consistently with its submission on Policy 3.2.5.1.1) that there should be no determinative landscape classifications on planning maps, most submitters accepted the first half of the policy (identifying the Rural Landscape Classification on the maps) and focussed on the consequences of that identification. Many submitters sought that adverse effects on these landscapes be avoided, remedied or mitigated either by amending the policy or by adding a stand-alone policy to that effect⁴⁴⁵. Some of those submitters also sought reference to inappropriate subdivision, use and development.
- 729. Another option suggested was to substitute 'manage' for 'minimise'⁴⁴⁶.
- 730. Mr Paetz recommended that the policy be deleted on the basis that both aspects of the policy were better addressed in Chapter 6.
- 731. We do not concur. Consequential on the recommendation as above, that the policies for ONLs and ONFs should state both the intention to identify those landscapes and features on the planning maps and separately and in broad terms, the course of action proposed, we consider

⁴⁴⁴ Submission 145: Supported in FS1097; Opposed in FS1162

⁴⁴⁵ Submissions 437, 456, 513, 515, 522, 531, 532, 534, 535, 537, 608, 643, 696, 805: Supported in FS1097, FS1256, FS1286, FS1292, and FS1322; Opposed in FS1034, FS1068, FS1071 and FS1120

Submission 519, 598: Supported in FS1015, FS1117 and FS1292; Opposed in FS1282 and FS1356

that it follows that Chapter 3 should also follow the same format for non-outstanding landscapes.

- 732. It is also consequential on the recommendations related to the ONL and ONF policies that that we do not recommend that the UCES submission be accepted. Having identified ONLs and ONFs on the planning maps, there seems to be little point in not identifying the balance of the rural landscape.
- 733. Accordingly, the only suggested changes are minor drafting issues and a change of terminology, consequential on the recommendation as above that these balance rural landscapes be termed Rural Character Landscapes so that the renumbered Policy 3.3.31 would read:

"Identify the District's Rural Character Landscapes on the District Plan Maps."

- 734. Turning to the consequences of identification, a number of the submitters on this policy noted the need for it to reflect the terminology and purpose of the Act. This is an example of the general point made at an earlier part of this report, where utilising the terminology of the Act provides no direction or guidance as to the nature of the course of action to be undertaken.
- 735. This is still more the case with those submissions seeking that adverse effects be managed.
- 736. For these reasons, we do not recommend acceptance of the relief sought in these submissions.
- 737. We do, however, accept that the focus on minimising adverse effects is not entirely satisfactory.
- 738. While we do not accept the opinion of Mr Ben Farrell (that a policy of minimising adverse effects is ambiguous), the relevant objective we have recommended seeks that rural character and amenity values in these landscapes be maintained and enhanced by directing new subdivision, use and development to occur in appropriate areas areas that have the potential to absorb change without materially detracting from those values.
- 739. We also have regard to notified Policy 6.3.5.1 which states that subdivision and development should only be allowed "where it will not degrade landscape quality or character, or diminish identified visual amenity values."
- 740. We think that particular policy goes too far, seeking no degradation of landscape quality and character and diminution of visual amenity values and needs to have some qualitative test inserted⁴⁴⁷, but the consequential effect of aligning the policy with the objective together with incorporating elements from Policy 6.3.5.1 is that the policy addressing activities in Rural Character Landscapes should be renumbered 3.3.32 and read:

"Only allow further land use change in areas of the Rural Character Landscape able to absorb that change and limit the extent of any change so that landscape character and visual amenity values are not materially degraded."

741. We consider that the recommended Policies 3.3.31 and 3.3.32 are the most appropriate way to achieve Objectives 3.2 1.9 and 3.2.5.2, in the context of the package of high-level policies recommended in this report.

⁴⁴⁷ To that extent we accept the substance of Submissions 456, 598 and 806 on Policy 6.3.5.1.

3.17. Section 3.2.5.3 – Policies – Urban Development

742. As notified, this policy read:

"Direct urban development to be within urban growth boundaries (UGBs) where these apply, or within the existing rural townships."

- 743. Mr Paetz recommended that this policy be amended to provide both for urban development within and outside UGBs.
- 744. Either in its notified form or as Mr Paetz has recommended it be amended, this policy entirely duplicates the policies discussed above related to urban development (the recommended revised versions of Policies 3.2.2.1.2 and 3.2.2.1.6).
- 745. Accordingly, we recommend that the most appropriate way to achieve the objectives of this chapter related to urban development is that it be deleted, consistent with the Real Journeys' submission that duplication generally be avoided.

3.18. Section 3.2.5.4 Policies – Rural Living

- 746. As notified, these two policies addressed provision for rural living as follows:
 - "3.2.5.4.1 Give careful consideration to cumulative effects in terms of character and environmental impact when considering residential activity in rural areas.
 - 3.2.5.4.2 Provide for rural living opportunities in appropriate locations."
- 747. There were two submissions on Policy 3.2.5.4.1, one seeking its deletion on the basis that it may conflict with case law related to weighting of cumulative effects, the permitted baseline and the future environment⁴⁴⁸ and the other seeking more effective guidance on how much development is too much⁴⁴⁹.
- 748. Most of the submissions on Policy 3.2.5.4.2 supported the policy in its current form. One submitter⁴⁵⁰ sought that the Council should continue with its plans to rezone land west of Dalefield Road to Rural Lifestyle or Rural Residential, but did not seek any specific amendment to the policy. Mr Paetz did not recommend any change to the wording of these policies.
- 749. While we do not support the submission seeking that Policy 3.2.5.4.1 be deleted, the submitter has a point in that the policy is expressed so generally that it may have consequences that cannot currently be foreseen. Notwithstanding that, clearly cumulative effects of residential activity is an issue requiring careful management, as we heard from Dr Read. The problem is that a policy indicating that cumulative effects will be given "careful consideration" is too non-specific as to what that careful consideration might entail. As Submission 806 suggests, greater clarity is required as to how it will operate in practice.
- 750. The policies of Section 6.3.2 (as notified) give some sense of what is required (acknowledging the finite capacity of rural areas to accommodate residential development, not degrading landscape character and visual amenity, taking into account existing and consenting

⁴⁴⁸ Submission 519: Supported in FS1015; Opposed in FS1356

⁴⁴⁹ Submission 806: Supported in FS1313

⁴⁵⁰ Submission 633

subdivision or development). We recommend that some of these considerations be imported into policy 3.2.5.4.1 to confine its ambit, and thereby address the submitter's concern.

- 751. One issue in contention was whether the description in the ODP of rural non-outstanding landscapes as being *"pastoral (in the poetic and picturesque sense rather than the functional sense) or Arcadian landscapes*^{"451} should be retained. Mr Goldsmith⁴⁵² argued that this description, which was coined by the Environment Court⁴⁵³, should be retained if circumstances have not changed.
- 752. The evidence of Dr Read was that this description has proven confusing, and has been interpreted as a goal, rather than as a description. Her June 2014 Report⁴⁵⁴ fleshed this out, suggesting that neither lay people nor professionals have had a clear understanding of what an arcadian landscape is, and that a focus on replicating arcadia has produced an English parkland character in some areas of the Wakatipu Basin that, if continued, would diminish the local indigenous character.
- 753. Dr Read also emphasised the need to acknowledge the differences between the character of the Upper Clutha Basin and the Wakatipu Basin.
- 754. Mr Goldsmith acknowledged those differences but suggested to us that the PDP treated the Wakatipu Basin as if it were the Hawea Flats, whereas his description of the ODP was that it did the reverse (i.e. treated the Hawea Flats as they were the Wakatipu Basin)⁴⁵⁵.
- 755. We take his point and have accordingly looked for a broader description that might exclude ONL's and ONF's (where the focus is necessarily on protection rather than enabling development), but capture both areas, while allowing their differences (and indeed the differences in landscape character within the Wakatipu Basin that Mr Goldsmith sought recognition for) to be taken into account.
- 756. Mr Jeff Brown⁴⁵⁶ suggested to us that the ultimate goal is met if the character of an area remains '*rural'*⁴⁵⁷, and therefore the test should be if the area retains a rural '*feel'*. While this comes perilously close to a test based on the '*vibe*^{'458}, we found Mr Brown's evidence helpful and have adapted his suggested approach to provide a more objective test.
- 757. The interrelationship with Policy 3.2.5.4.2 also needs to be noted. Better direction as to what a careful consideration of cumulative effects means, requires, among other things, identification of where rural living opportunities might be appropriate. As Submission 633 notes, one obvious way in which the PDP can and does identify such appropriate locations is through specific zones. Another is by providing greater direction of areas within the Rural Zone

⁴⁵¹ ODP 4.2.4(3)

⁴⁵² Addressing us on this occasion on behalf of GW Stalker Family Trust and others

⁴⁵³ In C180/99

^{454 &#}x27;Wakatipu Basin Residential Subdivision and Development: Landscape Character Assessment'

⁴⁵⁵ Legal Submissions for GW Stalker and others at 6.3(c)

⁴⁵⁶ Giving evidence on behalf of Ayrburn Farms Ltd, Bridesdale Farms Developments Ltd, Shotover Park Ltd and Trojan Helmet Ltd

⁴⁵⁷ NZIA's Submission 238 makes a similar point

⁴⁵⁸ Refer the film, 'The Castle' (1997)

where rural living developments are not appropriate⁴⁵⁹. We agree that a greater level of direction would assist plan users in this regard.

758. In summary, we recommend the following amendments to Policies 3.2.5.4.1 and 3.2.5.4.2 (renumbered 3.3.22 and 3.3.24), together with addition of a new Policy 3.3.23 as follows:

"Provide for rural living opportunities in areas identified on the District Plan maps as appropriate for rural living developments.

Identify areas on the District Plan maps that are not within Outstanding Natural Landscapes or Outstanding Natural Features and that cannot absorb further change, and avoid residential development in those areas.

Ensure that cumulative effects of new subdivision and development for the purposes of rural living does not result in the alteration of the character of the rural environment to the point where the area is no longer rural in character."

- 759. We consider that the combination of these policies operating in conjunction with recommended Policies 3.3.29-3.3.32, are the best way in the context of high-level policies to achieve Objectives 3.2.1.8, 3.2.5.1 and 3.2.5.2, as those objectives relate to rural living developments.
- 760. It is appropriate at this point that we address the many submissions we had before us from infrastructure providers seeking greater recognition of the needs of infrastructure.
- 761. Objective 3.2.1.9 discussed above is the reference point for any additional policies on infrastructure issues.
- 762. In the rural environment, the principal issue for determination is whether infrastructure might be permitted to have greater adverse effects on landscape values than other development, and if so, in what circumstances and to what extent. Consideration also has to be given as to whether recognition needs to be given at a strategic level to reverse sensitivity effects on infrastructure in the rural environment.
- 763. Among the suggestions from submitters, new policies were sought to enable the continued operation, maintenance, and upgrading of regionally and nationally significant infrastructure and to provide that such infrastructure should where practicable, mitigate its impacts on ONLs and ONFs ⁴⁶⁰.

⁴⁵⁹ Mr Goldsmith (on this occasion when appearing for GW Stalker Family Trust and Others) suggested to us that specific areas might be identified and nominated the north side of Malaghans Road and a portion of Speargrass Flat Road as potential areas that could be specifically identified as being unable to absorb further development, rather than relying on generic policies. Mr Ben Farrell similarly supported what he termed a finer grained approach to management of the Wakatipu Basin. We note that PDP Chapter 24 notified as part of the Stage 2 Variations seeks to provide greater guidance to development within the Wakatipu Basin

⁴⁶⁰ Submissions 251, 433: Supported in FS1077, FS1092, FS1097, FS1115, FS1121 and FS1211; Opposed in FS1040 and FS1132

- 764. Transpower New Zealand Limited⁴⁶¹ sought the inclusion of a new definition for regionally significant infrastructure which would include:
 - a. *"Renewable electricity generation facilities, where they supplied the National Electricity Grid and local distribution network; and*
 - b. The National Grid; and
 - c. The Electricity Distribution Network; and
 - d. Telecommunication and Radio Community facilities; and
 - e. Road classified as being of national or regional importance; and
 - f. Marinas and airports; and
 - g. Structures for transport by rail".
- 765. Transpower's focus on nationally and regionally significant infrastructure is consistent with Policy 4.3.2 of the Proposed RPS, which now reads:
 - a. *"Recognise the national and regional significance of all of the following infrastructure:*
 - b. Renewable electricity generation activities, where they supply the national electricity grid and local distribution network;
 - c. Electricity transmission infrastructure;
 - d. Telecommunication and radiocommunication facilities;
 - e. Roads classified as being of national or regional importance;
 - *f.* Ports and airports and associated navigation infrastructure;
 - g. Defence facilities;
 - h. Structures for transport by rail."
- 766. This policy wording differs from the corresponding policy (3.5.1) in the notified version of the Proposed RPS that was the relevant document at the date of hearing⁴⁶² in the following material respects:
 - a. (a) now applies to renewable electricity generation "activities", rather than facilities;
 - b. Reference to associated navigation infrastructure has been added to (e);
 - c. Recognition of defence facilities is new.

In addition, the term *'electricity transmission infrastructure'* is now defined to mean the National Grid (adopting the definition in the NPSET 2008).

- 767. The submission of Aurora Energy Limited⁴⁶³ suggested a different definition of regionally significant infrastructure that varied from both that suggested by Transpower and the Proposed RPS, but included among other things, electricity distribution networks, community water supply systems, land drainage infrastructure and irrigation and stock water infrastructure. Aurora also sought the inclusion of an additional definition for *'critical electricity lines'*⁴⁶⁴.
- 768. Mr Paetz's Section 42A Report largely adopted the *'definition'* of regionally significant infrastructure in the notified version of the Proposed RPS with the following changes:

⁴⁶¹ Submission 805: Supported in whole or in part in FS1077, FS1106, FS1121, FS1159, FS1208, FS1211, FS1253 and FS1340

⁴⁶² And that obviously formed the basis of the relief sought in the Transpower submission

⁴⁶³ Submission 635: Supported in whole or in part in FS1077, FS1097 and FS1211; Opposed in FS1132

⁴⁶⁴ Opposed in FS1301 and FS1322

- a. Mr Paetz recommended that renewable electricity generation facilities qualify where they are operated by an electricity operator (a defined term under the Electricity Act 1992) so as to exclude small and community-scale electricity generators;
- b. He suggested reference to 'designated' airports;
- c. He deleted reference to ports, there being none in a landlocked District;
- d. He deleted reference to rail structures, there being no significant rail lines within the District.
- 769. This recommendation produced considerable discussion and debate during the course of the hearing.
- 770. QAC pointed out that Glenorchy is a designated airport, but one would struggle to regard it as regionally significant. QAC agreed that reference might appropriately be limited to Queenstown and Wanaka airports.
- 771. Transpower New Zealand Limited expressed considerable concern that the National Grid was not specifically mentioned. We found this a little puzzling since the NPSET uses the term *'electricity transmission infrastructure'* and the National Grid clearly comes within that term (the NPSET 2008 in fact defines them to be one and the same thing). Also, quite apart from the NPSET 2008, no one could seriously contend that the National Grid was not regionally and nationally significant.
- 772. The discussion we had with representatives of Transpower did however, highlight an issue at the other end of the spectrum. While the Decisions Version of the Proposed RPS now puts it beyond doubt (by adopting the NPSET 2008 definition), the general term *'electricity transmission infrastructure'* could be argued to include every part of the electricity transmission network, down to individual house connections, which while extremely important to the individuals concerned, could not be considered regionally significant.
- 773. We invited the representative of Aurora Energy, Ms Dowd, to come back to us with further information on those parts of Aurora's electricity distribution network that might properly be included within the term regionally significant infrastructure. She identified those parts of the Aurora Network operating at 33kV and 66kV and four specific 11kV lines servicing specific communities. Ms Dowd also drew our attention to the fact that a number of other Regional Policy Statements and District Plans have a focus on "critical infrastructure".
- 774. In Mr Paetz's reply evidence, he suggested a further iteration of this definition to limit electricity transmission infrastructure to the National Grid (necessarily excluding any electricity transmission lines in the Aurora network), add reference to key centralised Council infrastructure, and refer only to Queenstown and Wanaka airports.
- 775. Having regard to the Proposed RPS, as we are bound to do, we take the view that the focus should primarily be on regionally significant infrastructure (not some more broad ranging description such as *'critical'* infrastructure).
- 776. Secondly, identification of '*regionally*' significant infrastructure is primarily a matter for the Regional Council, except where the Proposed RPS might be considered ambiguous or inapplicable.
- 777. We therefore agree with Mr Paetz that reference to ports and rail structures might be deleted.

- 778. We cannot recommend acceptance of Mr Paetz's suggestion that key Council infrastructure should be included. While it would satisfy the Aurora test of critical infrastructure, the Regional Council has not chosen to identify it as regionally significant and while critical to the District, it is difficult to contend that it has significance beyond the District boundaries.
- 779. For similar reasons, we do not recommend identifying particular aspects of the Aurora distribution network. Again, while they would meet a test of critical infrastructure from the District's perspective, the Regional Council has not identified them as 'regionally significant' in the Decisions Version of the Proposed RPS, the Regional Council has explicitly excluded electricity transmission infrastructure that does not form part of the National Grid. Mr Farrell's contention that tourism infrastructure should be included within 'regionally significant infrastructure' fails for the same reasons.
- 780. We also think that the reference to roads of national or regional significance can be simplified. These are the state highways.
- 781. Reference to Airports can, as QAC suggested, be limited to Queenstown and Wanaka Airports, but as a result of the amendment in the Proposed RPS to the relevant policy, reference should be made to associated navigation infrastructure.
- 782. We do not consider, however, that reference needs to be made to defence facilities. NZ Defence Force did not seek that relief in its submission⁴⁶⁵ which is limited to relief related to temporary activities (in Chapter 35), from which we infer the Defence Force has no permanent facilities in the District. Certainly, we were not advised of any.
- 783. Lastly, the representatives of Transpower New Zealand Limited advised us that there are no electricity generation facilities supplying the National Grid in the District. The Roaring Meg and Wye Creek hydro generation stations are embedded in the Aurora line network and the Hawea Control Structure stores water for the use of the large hydro generation plants at Clyde and Roxburgh (outside the District) but does not generate any electricity of its own. We think that having regard to Policy A of the NPSREG 2011, this aspect of the definition needs to be amended to recognise the national significance of those activities.
- 784. In summary, we recommend that the Stream 10 Hearing Panel consider a definition of regionally significant infrastructure for insertion into the PDP as follows:

"Regionally significant infrastructure – means:

- a. Renewable electricity generation activities undertaken by an electricity operator; and
- b. The National Grid; and
- c. Telecommunication and radiocommunication facilities; and
- d. State highways; and
- e. Queenstown and Wanaka Airports and associated navigation infrastructure."
- 785. This then leaves the question of the extent to which recognition of regionally significant infrastructure is required in the PDP.
- 786. Mr Paetz did not recommend an enabling approach to new infrastructure given the potential conflicts with section 6(a) and (b) of the Act.

⁴⁶⁵ Submission 1365

- 787. We appreciate his point. The Proposed RPS would not require that and in the extensive discussion earlier regarding the inter-relationship between significant infrastructure, in particular the National Grid, and the objective related to ONLs and ONFs, we concluded that the NPSET 2008 did not require provisions that would permit development of the National Grid in ways that would have significant adverse effects on ONLs and ONFs.
- 788. We do think, however, that it would be appropriate to provide some recognition to the locational constraints that infrastructure can be under.
- 789. Nor are locational constraints solely limited to infrastructure. The District has a number of examples of unique facilities developed for the visitor industry in the rural environment that by their nature, are only appropriate in selected locations. We have also already discussed submissions on behalf of the mining industry seeking to provide for the location-specific nature of mining⁴⁶⁶.
- 790. As with infrastructure, provisions providing for such developments cannot be too enabling, otherwise they could conflict with the Plan's objectives (and the relevant higher order provisions) related to the natural character of waterways, ONLs and ONFs and areas of indigenous vegetation and significant habitats of indigenous fauna. However, we consider that it is appropriate to make provision for such facilities.
- 791. Accordingly, we recommend that the following policy (numbered 3.3.25) be inserted:

"Provide for non-residential development with a functional need to locate in the rural environment, including regionally significant infrastructure where applicable, through a planning framework that recognises its locational constraints, while ensuring maintenance and enhancement of the quality of the rural environment."

- 792. So far as regionally significant (and other) infrastructure in rural areas is concerned, this general recognition will need to be augmented by more specific policies. We will return to the point in the context of Chapter 6.
- 793. We have also considered the separate question, as to whether specific provision needs to be made for reverse sensitivity effects on infrastructure (regionally significant or otherwise) at a strategic level, in the rural environment. Clearly the Proposed RPS (Policy 4.3.4) supports some policy provision being made and we accept that this is an issue that needs to be addressed. The only issue is where it is best covered. We have concluded that this is a matter that can properly be left for the Utilities and Subdivision Chapters of the PDP.
- 794. This leaves open the question of provision for infrastructure in urban environments. We have taken the view that with limited exceptions, the high-level policy framework for urban development should be addressed in an integrated manner in Chapter 4. Consistent with that position, we will return to the question of infrastructure in that context.
- 795. It follows that we consider that recommended Policy 3.3.25 is the most appropriate way to achieve Objectives 3.2.1.8, 3.2.1.9, 3.2.5.1 and 3.2.5.2 as they relate to locationally-constrained developments, supplemented by more detailed policies in Chapters 4, 27 and 30.

3.19. Section 3.2.5.5 Policies – Ongoing Agricultural Activities

796. As notified there are two related policies on this subject that read as follows:

Policy 5.3.5 of the Proposed RPS also supports recognition of mining in this context

- "3.2.5.5.1 Give preference to farming activity in rural areas except where it conflicts with significant nature conservation values;
- 3.2.5.5.2 Recognise that the retention of the character of rural areas is often dependent on the ongoing viability of farming and that evolving forms of agricultural land use which may change the landscape are anticipated."
- 797. These policies attracted a number of submissions.
- 798. Some submissions sought deletion of Policy 3.2.5.5.1⁴⁶⁷.
- 799. Many other submissions sought that Policy 3.2.5.5.1 be broadened to refer to "other activities that rely on rural resources."⁴⁶⁸
- 800. Some submissions sought deletion of the qualification referring to significant nature conservation values⁴⁶⁹.
- 801. Many of the same submitters sought that Policy 3.2.5.5.2 be broadened, again to refer to activities that rely on rural resources, and to expand the reference to agricultural land use to include "other land uses"⁴⁷⁰.
- 802. Other more minor changes of emphasis were also sought.
- 803. Consideration of these policies takes place against a background of evidence we heard from Mr Philip Bunn of the challenges farmers have in continuing to operate in the District, particularly in the Wakatipu Basin.
- 804. The theme of many of the submitters who appeared before us was to challenge the preference given to farming over other land uses. As such, this formed part of the more general case seeking recognition of non-farming activities in the rural environment, particularly visitor industry related activities and rural living, but also including recreational use⁴⁷¹.
- 805. We discussed with the counsel and expert planners appearing for those submitters the potential ambit of a reference to activities *"relying on rural resources"*. From the answers we received, this is a somewhat elastic concept, depending on definition. Some counsel contended, for instance, that rural living (aka houses) would satisfy the test of being reliant on rural resources⁴⁷².

 ⁴⁶⁷ Submissions 598, 608, 696: Supported in FS1097 and FS1287; Opposed in FS1034, FS1091, and FS1132
 ⁴⁶⁸ Submissions 345, 375, 437, 456, 513, 515, 522, 531, 532, 534, 535, 537: Supported in FS1097, FS1256, FS1286 and FS1322; Opposed in FS1068, FS1071, FS1120 and FS1282

⁴⁶⁹ Submissions 701 and 784: Supported in FS1162

 ⁴⁷⁰ Submissions 343, 345, 375, 437, 456, 515, 522, 531, 532, 534, 535: Supported in FS1097, FS1292 and FS1322; Opposed in FS1068, FS1071 and FS1282. See also Submissions 607, 615, 643; Supported in FS1097, FS1105and FS1077 to like effect

⁴⁷¹ See e.g. submission 836

⁴⁷² For example, Ms Wolt advanced that position, appearing for Trojan Helmet Ltd, and supported by Mr Jeff Brown's evidence. Mr Tim Williams, giving planning evidence for Skyline Enterprises Ltd, Totally Tourism Ltd, Barnhill Corporate Trustee Ltd & DE, ME Bunn & LA Green, AK & RB Robins & Robins Farm Ltd, Slopehill JV, expressed the same opinion from a planning perspective. By contrast Chris Ferguson, the planning witness for Darby Planning LP and Hansen Family Partnership, suggested that a slightly different test (functional need) would be met by rural contracting depots but not by '*rural living*'.

- 806. We have made recommendations above as to how use of rural land for rural living should be addressed at a strategic policy level. We therefore do not consider that changes are necessary to these policies to accommodate that point, particularly given the potential ambiguities and definitional issues which might arise.
- 807. Turning to use of rural land by the visitor industry, Policy 6.3.8.2 provides wording that in our view is a useful starting point. As notified, this policy read:

"Recognise that commercial recreation and tourism related activities locating within the rural zones may be appropriate where these activities enhance the appreciation of landscapes, and on the basis that they would protect, maintain or enhance landscape quality, character and visual amenity values."

- 808. This wording would respond to the evidence of Mr Jeff Brown on behalf of Kawarau Jet Services Limited supporting specific reference to commercial recreational activities in recreational areas and on lakes and rivers in the district⁴⁷³. We do not think that specific reference needs to be made to lakes and rivers in this context, as, with the exception of Queenstown Bay, they are all within the Rural Zone. As discussed above, any unique issues arising in relation to waterways can more appropriately be addressed in Chapter 6.
- 809. Policy 6.3.8.2 was supported by Darby Planning LP⁴⁷⁴, but a number of other submissions with interests in the visitor industry sector sought amendments to it. Some submissions⁴⁷⁵ sought that the policy refer only to managing adverse effects of landscape quality, character and visual amenity values. Others sought that the policy be more positive towards such activities. Real Journeys Limited⁴⁷⁶ for instance sought that the policy be reframed to encourage commercial recreation and tourism related activities that enhanced the appreciation of landscapes. Submissions 677⁴⁷⁷ and 696⁴⁷⁸ suggested a "*recognise and provide for*" type approach, combined with reference only to appreciation of the District's landscapes. Lastly, Submission 806 sought to remove any doubt that recreational and tourism related activities are appropriate where they enhance the appreciation of landscapes and have a positive influence on landscape quality, character and visual amenity values, as well as provision of access to the alpine environment.
- 810. Mr Barr did not recommend any change to this policy in the context of Chapter 6 and we were left unconvinced as to the merits of the other amendments sought in submissions. In particular, converting the policy merely to one which states the need to manage adverse effects does not take matters very far.
- 811. Similarly, appreciation of the District's landscapes is a relevant consideration, but too limited a test, in our view, for the purposes of a policy providing favourably for the visitor industry.
- 812. We have already discussed the defects of a *"recognise and provide for"* type approach in the context of the District Plan policies.

⁴⁷³ J Brown, EiC at 4.11

⁴⁷⁴ Submission 608: Opposed in FS1034

⁴⁷⁵ Submissions 610, 613: Supported in FS1097.

⁴⁷⁶ Submission 621: Supported in FS1097

⁴⁷⁷ Supported in FS1097; Opposed in FS1312

⁴⁷⁸ Supported in FS1097

- 813. Lastly, incorporation of provision of access to the alpine environment as being a precondition for appropriateness would push the policy to far in the opposite direction, excluding visitor industry activities that enable passive enjoyment of the District's distinctive landscapes.
- 814. In summary, we recommend that Policy 6.3.8.2 be shifted into Chapter 3, renumbered 3.3.21 but otherwise not be amended.
- 815. Reverting to farming activities in rural areas, we accept that the policy of giving preference to farming might go too far, particularly where it is not apparent what the implications are of that preference. Mr Paetz recommended that these two policies be amended to read:

"3.2.5.5.1 Enable farming activity in rural areas except where it conflicts with significant nature conservation values;

3.2.5.5.2 Provide for evolving forms of agricultural land use."

- 816. We agree that an enabling focus better expresses the underlying intent of the first policy (as well as being consistent with Policy 5.3.1 of the Proposed RPS), but we also think that some reference is required to landscape character, since as already discussed, not all farming activities are consistent with maintenance of existing landscape character.
- 817. We also think that while it is appropriate to enable changing agricultural land uses (to address the underlying issue of lack of farming viability), reference to landscape character has been lost, and that should be reinserted, along with reference to protection of significant nature conservation values.
- 818. We also see the opportunity for these two policies to be combined. We recommend one policy replace Policies 3.2.5.5.1 and 2, numbered 3.3.20 and worded as follows:

"Enable continuation of existing farming activities and evolving forms of agricultural land use in rural areas except where those activities conflict with significant nature conservation values or degrade the existing character of rural landscapes."

819. We are satisfied that recommended Policy 3.3.20 is the most appropriate way to achieve Objectives 3.2.1.1, 3.2.1.7, 3.2.1.8, 3.2.4.1, 3.2.5.1 and 3.2.5.2 in the context of a package of high-level policies and taking account of the additional policies we recommend for Chapter 6.

3.20. Section 3.2.6.3 Policies – Urban Development

820. Policies 3.2.6.3.1 and 3.2.6.3.2 related to the location and design of open spaces and community facilities. While Mr Paetz recommended that these policies remain as is, for similar reasons as above, we recommend that these are more appropriately deleted from Chapter 3 and their subject matter addressed in the context of Chapter 4.

3.21. Overall Conclusion on Chapter 3 Policies

821. We have considered all the of the policies we have recommended for this chapter. We are satisfied that individually and collectively, they are the most appropriate way to achieve the Chapter 3 policies at this high level, taking account of the additional policies we recommend for Chapters 4 and 6. We note that the revised version of Chapter 3 annexed as Appendix 1 contains three additional policies we have not discussed (3.3.33-35 inclusive). These policies are discussed in the Stream 1A Report and included in our revised Chapter 3 for convenience,

in order that the chapter can be read as a whole. Lastly, we consider that understanding of the layout of the policies would be assisted by insertion of headings to break up what would otherwise be a list of 35 policies on diverse subjects. We have therefore inserted headings intended to capture the various groupings of policies.

4. PART B RECOMMENDATIONS

- 822. Attached as Appendix 1 is our recommended Chapter 3.
- 823. In addition, as discussed in our report, we recommend to the Stream 10 Hearing Panel that the following new and amended definitions be included in Chapter 2:

"Nature Conservation Values – means the collective and interconnected intrinsic values of indigenous flora and fauna, natural ecosystems (including ecosystem services), and their habitats.

Regionally significant infrastructure - means:

- a. Renewable electricity generation activities undertaken by an electricity operator; and
- b. The National Grid; and
- c. Telecommunication and radio communication facilities; and
- d. State Highways; and
- e. Queenstown and Wanaka airports and associated navigation infrastructure.

Urban Development – means development which is not of a rural character and is differentiated from rural development by its scale, intensity, visual character and the dominance of built structures. Urban development may also be characterised by a reliance on reticulated services such as water supply, wastewater and stormwater and by its cumulative generation of traffic. For the avoidance of doubt, a resort development in an otherwise rural area does not constitute urban development.

Resort- means an integrated and planned development involving low average density of residential development (as a proportion of the developed area) principally providing temporary visitor accommodation and forming part of an overall development focused on onsite visitor activities."

824. Lastly, as discussed in the context of our consideration of Objective 3.2.5.2, if the Council intends that provisions related to the Rural Character Landscape apply in the Wakatipu Basin, and more generally, outside the Rural Zone, we recommend Council notify a variation to the PDP to make that clear.



The purpose of this Chapter is to set out the objectives and policies for managing the spatial location and layout of urban development within the District. This chapter forms part of the strategic intentions of this District Plan and will guide planning and decision making for the District's major urban settlements and smaller urban townships. This chapter does not address site or location specific physical aspects of urban development (such as built form) - reference to zone and District wide chapters is required for these matters.

The District experiences considerable growth pressures. Urban growth within the District occurs within an environment that is revered for its natural amenity values, and the District relies, in large part for its social and economic wellbeing on the quality of the landscape, open spaces and the natural and built environment. If not properly controlled, urban growth can result in adverse effects on the quality of the built environment, with flow on effects to the impression and enjoyment of the District by residents and visitors. Uncontrolled urban development can result in the fragmentation of rural land; and poses risks of urban sprawl, disconnected urban settlements and a poorly coordinated infrastructure network. The roading network of the District is under some pressure and more low density residential development located remote from employment and service centres has the potential to exacerbate such problems.

The objectives and policies for Urban Development provide a framework for a managed approach to urban development that utilises land and resources in an efficient manner, and preserves and enhances natural amenity values. The approach seeks to achieve integration between land use, transportation, services, open space networks, community facilities and education; and increases the viability and vibrancy of urban areas.

Urban Growth Boundaries are established for the key urban areas of Queenstown-Frankton, Wanaka, Arrowtown and Lake Hawea Township, providing a tool to manage anticipated growth while protecting the individual roles, heritage and character of these areas. Specific policy direction is provided for these areas, including provision for increased density to contribute to more compact and connected urban forms that achieve the benefits of integration and efficiency and offer a quality environment in which to live, work and play.

Objectives and Policies

- 4.2.1 Objective Urban Growth Boundaries used as a tool to manage the growth of larger urban areas within distinct and defendable urban edges. (from Policies 3.3.12 and 3.3.13)
- Policies 4.2.1.1 Define Urban Growth Boundaries to identify the areas that are available for the growth of the main urban settlements.
 - 4.2.1.2 Focus urban development on land within and at selected locations adjacent to the existing larger urban settlements and to a lesser extent, accommodate urban development within smaller rural settlements.
 - 4.2.1.3 Ensure that urban development is contained within the defined Urban Growth Boundaries, and that aside from urban development within existing rural settlements, urban development is avoided outside of those boundaries.

4.2

	4.2.1.4	Ensure Urban Growth	Boundaries encompass	s a sufficient area co	onsistent with:
--	---------	---------------------	----------------------	------------------------	-----------------

- a. the anticipated demand for urban development within the Wakatipu and Upper Clutha Basins over the planning period assuming a mix of housing densities and form;
- b. ensuring the ongoing availability of a competitive land supply for urban purposes;
- c. the constraints on development of the land such as its topography, its ecological, heritage, cultural or landscape significance; or the risk of natural hazards limiting the ability of the land to accommodate growth;
- d. the need to make provision for the location and efficient operation of infrastructure, commercial and industrial uses, and a range of community activities and facilities;
- e. a compact and efficient urban form;
- f. avoiding sporadic urban development in rural areas;
- g. minimising the loss of the productive potential and soil resource of rural land.
- 4.2.1.5 When locating Urban Growth Boundaries or extending urban settlements through plan changes, avoid impinging on Outstanding Natural Landscapes or Outstanding Natural Features and minimise degradation of the values derived from open rural landscapes
- 4.2.1.6 Review and amend Urban Growth Boundaries over time, as required to address changing community needs.
- 4.2.1.7 Contain urban development of existing rural settlements that have no defined Urban Growth Boundary within land zoned for that purpose.
- 4.2.2A Objective A compact and integrated urban form within the Urban Growth Boundaries that is coordinated with the efficient provision and operation of infrastructure and services.
- 4.2.2B Objective Urban development within Urban Growth Boundaries that maintains and enhances the environment and rural amenity and protects Outstanding Natural Landscapes and Outstanding Natural Features, and areas supporting significant indigenous flora and fauna. (From Policy 3.3.13, 3.3.17, 3.3.29)
- Policies 4.2.2.1 Integrate urban development with the capacity of existing or planned infrastructure so that the capacity of that infrastructure is not exceeded and reverse sensitivity effects on regionally significant infrastructure are minimised.

- 4.2.2.2 Allocate land within Urban Growth Boundaries into zones which are reflective of the appropriate land use having regard to:
 - a. its topography;
 - b. its ecological, heritage, cultural or landscape significance if any;
 - c. any risk of natural hazards, taking into account the effects of climate change;
 - d. connectivity and integration with existing urban development;
 - e. convenient linkages with public transport;
 - f. the need to provide a mix of housing densities and forms within a compact and integrated urban environment;
 - g. the need to make provision for the location and efficient operation of regionally significant infrastructure;
 - h. the need to provide open spaces and community facilities that are located and designed to be safe, desirable and accessible;
 - i. the function and role of the town centres and other commercial and industrial areas as provided for in Chapter 3 Strategic Objectives 3.2.1.2 3.2.1.5 and associated policies; and
 - j. the need to locate emergency services at strategic locations.
- 4.2.2.3 Enable an increased density of well-designed residential development in close proximity to town centres, public transport routes, community and education facilities, while ensuring development is consistent with any structure plan for the area and responds to the character of its site, the street, open space and surrounding area.
- 4.2.2.4 Encourage urban development that enhances connections to public recreation facilities, reserves, open space and active transport networks.
- 4.2.2.5 Require larger scale development to be comprehensively designed with an integrated and sustainable approach to infrastructure, buildings, street, trail and open space design.
- 4.2.2.6 Promote energy and water efficiency opportunities, waste reduction and sustainable building and subdivision design.
- 4.2.2.7 Explore and encourage innovative approaches to design to assist provision of quality affordable housing.
- 4.2.2.8 In applying plan provisions, have regard to the extent to which the minimum site size, density, height, building coverage and other quality controls have a disproportionate adverse effect on housing affordability.
- 4.2.2.9 Ensure Council-led and private design and development of public spaces and built development maximises public safety by adopting "Crime Prevention Through Environmental Design".
- 4.2.2.10 Ensure lighting standards for urban development avoid unnecessary adverse effects on views of the night sky.

- 4.2.2.11 Ensure that the location of building platforms in areas of low density development within Urban Growth Boundaries and the capacity of infrastructure servicing such development does not unnecessarily compromise opportunities for future urban development.
- 4.2.2.12 Ensure that any transition to rural areas is contained within the relevant Urban Growth Boundary.

Wakatipu Basin Specific Policies

4.2.2.13	Define the Urban Growth Boundary for Arrowtown, as shown on the District Plan Maps that preserves the existing urban character of Arrowtown and avoids urban sprawl into the adjacent rural areas.		
4.2.2.14	Define the Urban Growth Boundaries for the balance of the Wakatipu Basin, as shown on the District Plan Maps that:		
	a. are based on existing urbanised areas;		
	b. identify sufficient areas of urban development and the potential intensification of existing urban areas to provide for predicted visitor and resident population increases over the planning period;		
	c. enable the logical and sequenced provision of infrastructure to and community facilities in new areas of urban development;		
	d. avoid Outstanding Natural Features and Outstanding Natural Landscapes;		
	e. avoid sprawling and sporadic urban development across the rural areas of the Wakatipu Basin.		
4.2.2.15	Ensure appropriate noise boundaries are established and maintained to enable operations at Queenstown Airport to continue and to expand over time.		
4.2.2.16	Manage the adverse effects of noise from aircraft on any Activity Sensitive to Aircraft Noise within the airport noise boundaries while at the same time providing for the efficient operation of Queenstown Airport.		
4.2.2.17	Protect the airport from reverse sensitivity effects of any Activity Sensitive to Aircraft Noise via a range of zoning methods.	J	
4.2.2.18	Ensure that Critical Listening Environments of all new buildings and alterations and additions to existing buildings containing an Activity Sensitive to Aircraft Noise within the Queenstown Airport Air Noise Boundary or Outer Control Boundary are designed and built to achieve appropriate Indoor Design Sound Levels.		
4.2.2.19	Manage the adverse effects of noise from Queenstown Airport by conditions in Designation 2 including a requirement for a Noise Management Plan and a Queenstown Airport Liaison Committee.		
4.2.2.20	Ensure that development within the Arrowtown Urban Growth Boundary provides:		
	a. an urban form that is sympathetic to the character of Arrowtown, including its scale, density, layout and legibility, guided by the Arrowtown Design Guidelines 2016;		

- b. opportunity for sensitively designed medium density infill development in a contained area closer to the town centre, so as to provide more housing diversity and choice and to help reduce future pressure for urban development adjacent or close to Arrowtown's Urban Growth Boundary;
- c. a designed urban edge with landscaped gateways that promote or enhance the containment of the town within the landscape, where the development abuts the urban boundary for Arrowtown;
- d. for Feehley's Hill and land along the margins of Bush Creek and the Arrow River to be retained as reserve areas as part of Arrowtown's recreation and amenity resource;
- e. recognition of the importance of the open space pattern that is created by the inter-connections between the golf courses and other Rural Zone land.
- 4.2.2.21 Rural land outside of the Urban Growth Boundaries is not used for urban development until further investigations indicate that more land is needed to meet demand for urban development in the Wakatipu Basin and a change to the Plan amends the Urban Growth Boundary and zones additional land for urban development purposes.

Upper Clutha Basin Specific Policies

- 4.2.2.22 Define the Urban Growth Boundaries for Wanaka and Lake Hawea Township, as shown on the District Plan Maps that:
 - a. are based on existing urbanised areas;
 - b. identify sufficient areas of urban development and the potential intensification of existing urban areas to provide for predicted visitor and resident population increases in the Upper Clutha Basin over the planning period;
 - c. have community support as expressed through strategic community planning processes;
 - d. utilise the Clutha and Cardrona Rivers and the lower slopes of Mt. Alpha as natural boundaries to the growth of Wanaka; and
 - e. avoid sprawling and sporadic urban development across the rural areas of the Upper Clutha Basin.
- 4.2.2.23 Rural land outside of the Urban Growth Boundaries is not used for urban development until further investigations indicate that more land is needed to meet demand for urban development in the Upper Clutha Basin and a change to the Plan amends the Urban Growth Boundary and zones additional land for urban development purposes.

QUEENSTOWN LAKES DISTRICT COUNCIL

Hearing of Submissions on Proposed District Plan Report 3 Report and Recommendations of Independent Commissioners Regarding Chapter 3, Chapter 4 and Chapter 6

> <u>Commissioners</u> Denis Nugent (Chair) Lyal Cocks Cath Gilmour Trevor Robinson Mark St Clair

PART C - CHAPTER 4

5. OVERVIEW

- 825. The stated purpose of this chapter is to set out the objectives and policies for managing the spatial location and layout of urban development within the District. It is closely linked to Objectives 3.2.2.1 and 3.2.3.1 and to the policies relating to those objectives. The reader is referred to the discussion of those provisions in Part B of this report.
- 826. Consideration of the submissions on Chapter 4 necessarily occurs against the background of the recommendations we have already made in relation to those higher-level provisions, among other things:
 - a. That urban growth boundaries (UGBs) should be defined for the existing urban areas of the Wakatipu Basin, Wanaka and Lake Hawea Township:
 - b. That urban development, as defined, should occur within those urban growth boundaries and within the existing zoned areas for smaller settlements, and avoided outside those areas;
 - c. That many of the existing policies in Chapter 3 should be deleted and that the matters addressed by those policies be amalgamated with the existing policies of Chapter 4 in a way that avoids unnecessary duplication.
- 827. It follows that submissions seeking that Chapter 4 should be entirely or almost entirely deleted from the Plan, or alternatively that reference to urban growth boundaries should be deleted⁴⁷⁹ must necessarily be rejected. As with similarly broad submissions on Chapter 3, seeking its deletion, such submissions however set an outer limit of the *'collective scope'* of submissions (and the jurisdiction for our recommendations).
- 828. We note also that suggestions that the possibility of urban development occurring outside UGBs be acknowledged⁴⁸⁰ are inconsistent with the recommendations we have already made.
- 829. Submitter 335 raised a slightly different point, suggesting that it needs to be made clear that UGBs are not a permanent fixture.
- 830. Our view is that this point is already addressed in the policies related to UGBs see in particular Policy 4.2.2.5.
- 831. We also note another general submission⁴⁸¹ that Chapter 4 should be amended to avoid repetition with Chapter 3. We agree with that submission in principle, while noting that in some cases a degree of repetition may provide context for the more detailed policies in Chapter 4. To an extent, this has already been addressed by our recommendations to delete a number of policies in Chapter 3 addressing urban growth issues⁴⁸², but this will be a matter for review on a provision by provision basis.

⁴⁷⁹ Submissions 414, 653, 807, 842: Supported in FS1255; Opposed in FS1071

⁴⁸⁰ E.g. Submission 806: Supported in FS1313

⁴⁸¹ Submission 806

⁴⁸² This also addresses the suggestion by Mr Nicholas Geddes, giving evidence for Clark Fortune McDonald and Associates, that if Chapter 3 achieves the desired outcome, there is no merit in having Chapter 4.

832. Mr Dan Wells, giving planning evidence for Bridesdale Farm Developments Ltd and Winton Partners Funds Management (No 2) Ltd suggested to us that Chapter 4 might be clarified and cut down⁴⁸³. While our recommendation that some of the urban development policies of Chapter 3 be imported into Chapter 4 will necessarily have the opposite effect, we agree in principle with that suggestion also and will keep it in mind in the discussion that follows.

6. CHAPTER 4 TEXT

6.1. Section 4.1 – Purpose

- 833. The initial statement of purpose in Chapter 4 attracted a limited number of submissions. QAC⁴⁸⁴ sought inclusion of specific recognition of airport related issues. NZIA⁴⁸⁵ sought reference to ecological responsiveness and the quality of the built environment as additional matters on which the District relies together with a change to the last line of section 4.1 to refer to the legibility of compact and connected urban forms enhancing identity and allowing for diversity and adaptability.
- 834. Transpower⁴⁸⁶ sought specific reference to the benefits of well-planned urban growth and land use for regionally significant infrastructure such as the national grid, as well as more detailed wording changes.
- 835. Mr Paetz did not recommend any changes to the Statement of Purpose.
- 836. This is a very general introduction focussing on the key aspects of Chapter 4. We do not see the need to refer specifically either to Queenstown Airport or to other regionally significant infrastructure in this context, given that they are addressed already in Chapter 3, and will be addressed in the policies of Chapter 4.
- 837. We accept that the term 'environmental image' is neither particularly clear nor helpful. However, we do not regard the alternative wording suggested by NZIA ('ecological responsiveness and quality of the built environment') as entirely satisfactory either. We are unsure what it means to be ecologically responsive, but agree that some reference could usefully be made both to the natural environment (which includes all relevant aspects of 'ecology') and the built environment.
- 838. Similarly, the benefits of a more compact and connected urban form need, in our view, to link back both to the previous paragraphs which refer to the issues uncontrolled urban development has for infrastructure and the roading network, and to the strategic objectives and policies in Chapter 3, which we have recommended. The latter focus on a built environment that among other things provides "desirable and safe places to live, work and play"⁴⁸⁷. Reference could also usefully be made to the quality of the built environment for contributing to that outcome. The same sentence refers to 'specific policy'. This would more clearly and correctly refer to 'policy direction' given that there is more than one policy addressing the point.

⁴⁸³ The submissions Mr Wells was addressing took a somewhat broader approach, seeking deletion of Section 4.1, Objectives 4.2.2-4.2.4 and the related policies

⁴⁸⁴ Submission 433: Supported in FS1077; Opposed in FS1097 and FS1117

⁴⁸⁵ Submission 238: Opposed in FS1107, FS1226, FS1234, FS1239, FS1241, FS1242, FS1248 and FS1249

⁴⁸⁶ Submission 805: Supported in FS1211

⁴⁸⁷ Recommended new Objective 3.2.2.1

- 839. The text requires consequential amendment to recognise our Chapter 3 recommendations as regards the greater recognition given to the Frankton area as a discrete urban centre and the addition of a UGB for Lake Hawea Township. The reference to urban centres also requires amendment to avoid confusion with the Chapter 3 objectives focussing on the role of town centres.
- 840. As regards other aspects of detail, however, we regard the existing text of Section 4.1 as being fit for purpose.
- 841. In summary, we recommend that "the natural and built environment" be substituted for "environmental image" in the second paragraph and that the last paragraph of 4.1 be amended to read:

"Urban Growth Boundaries are established for the key urban areas of Queenstown-Frankton-Jacks Point, Wanaka, Arrowtown and Lake Hawea Township, providing a tool to manage anticipated growth while protecting the individual roles, heritage and character of these areas. Specific policy direction is provided for these areas, including provision for increased density to contribute to more compact and connected urban forms that achieve the benefits of integration and efficiency, and offer a quality built environment in which to live, work and play."

But that otherwise, no further amendments are required.

6.2. Section 4.2 – Objectives and Policies – Ordering and Layout

- 842. The format of Chapter 4 as notified was that it had six objectives, of which two (4.2.1 and 4.2.3) related to the manner in which urban development would occur, one (4.2.2) related to the use of UGBs, and three objectives (4.2.4-4.2.6) related to location specific urban growth issues for Queenstown, Arrowtown and Wanaka respectively.
- 843. Reflecting the logic of Chapter 3, we regard the establishment of UGBs as the first point for consideration, followed by management of urban growth more generally. Accordingly, we propose that what was Objective 4.2.2 should be the first objective in Chapter 4 and the discussion following adopts that approach.

6.3. Objective 4.2.2 and related policies – Urban Growth Boundaries

844. As notified, Objective 4.2.2. read:

"Urban Growth Boundaries are established as a tool to manage the growth of major centres within distinct and defendable urban edges".

- 845. Submissions seeking changes to this objective principally sought its deletion (as part of a broader opposition to the use of UGBs)⁴⁸⁸. For the reasons stated above, these submissions must necessarily be rejected given our earlier recommendations.
- 846. Other submissions sought acknowledgement of potential for extensions to the UGB, or alternatively urban activities outside the UGB⁴⁸⁹.

⁴⁸⁸ Submission 608 for instance sought its deletion, along with Policies 4.2.2.1-5: Opposed in FS1034

⁴⁸⁹ Submission 807: Supported in FS1324, FS1244 and FS1348

- 847. A related but more specific submission⁴⁹⁰ sought specific recognition of the outer growth boundary for Wanaka as established by the Wanaka 2020 structure planning process as providing a longer-term limit on urban growth in that community. We will come back to Submission 773 in the context of the objectives and policies related to the Wanaka UGB.
- 848. Addressing the general propositions advanced in Submission 807, the potential for amendments to UGBs is a matter for future decision makers considering plan changes. Notified Policy 4.2.2.5 already addressed the point of concern to the submitter, and as we will discuss in a moment, we accept other submissions suggesting that the rationale for the UGBs that have been defined needs to be specified with greater particularity in order to provide a reference point for such future Plan Change decisions. We do not think, therefore, that amendment is required to the objective on this account. The request for acknowledgement of the potential for urban development outside UGBs is, however, inconsistent with the recommendations discussed above and must necessarily be rejected.
- 849. Mr Paetz did not recommend any amendments to this objective. In summary, the only amendments we recommend to Objective 4.2.2 are those consequential on earlier recommendations:
 - a. With recommended Policy 3.3.12 addressing establishment of UGBs, the complementary role of this objective is to speak to the outcome from their use;
 - b. With the expansion of UGBs to include Lake Hawea Township, the description of them as managing growth of "*major centres*" is no longer appropriate.
- 850. Accordingly, we recommend that the objective be numbered 4.2.1 and amended to read:

"Urban Growth Boundaries used as a tool to manage the growth of larger urban areas within distinct and defendable urban edges."

- 851. We regard this formulation as the most appropriate way to achieve the purpose of the Act in relation to managing urban growth, having regard to our recommendations on amendments to the provisions in Chapter 3.
- 852. Turning to the policies related to this objective, notified Policy 4.2.2.1 read:

"Urban Growth Boundaries define the limits of urban growth, ensuring that urban development is contained within those identified boundaries, and urban development is avoided outside of those identified boundaries."

- 853. Putting aside the general submissions seeking deletion of all provisions in Chapter 4 related to UGBs, which have been addressed already, the only submission specifically on this policy sought its retention.
- 854. Mr Paetz did not recommend any amendment to it.
- 855. We consider that the policy would be better expressed if it started with a verb rather than, as at present, being more framed as an outcome (i.e. objective).
- 856. As a matter of formatting, we consider that the policies would flow more logically if the first policy stated the proposed course of action (defining UGBs) more succinctly and that a second policy captured in greater detail how that proposed course of action would be pursued.

⁴⁹⁰ Submission 773

Accordingly, we recommend that the second half of Policy 4.2.2.1 be transferred into a new policy.

- 857. Addressing the first limb of the policy then, it appears to us to be too broadly stated. UGBs provide the limits of urban development for the settlements where they are defined. While the bulk of urban development will occur in those settlements, some urban development will occur in the smaller settlements with no UGB.
- 858. In summary, we recommend that Policy 4.2.2.1 be renumbered 4.2.1.1 and amended to read:

"Define Urban Growth Boundaries to identify the areas that are available for the growth of the main urban settlements."

859. Before addressing the exact wording of the proposed new policy, we consider notified Policy 4.2.1.1, which relates to the location of urban development and as such is more appropriately considered under this objective at this point. As notified, it read:

"Land within and adjacent to the major urban settlements will provide the focus for urban development, with a lesser extent accommodated within smaller rural townships."

- 860. Aside from the general submissions already noted and addressed, the only submission specifically on this policy was that of NZIA⁴⁹¹ seeking to delete reference to land '*adjacent to*' major urban settlements and any reference to urban development in the smaller townships.
- 861. Mr Paetz recommended acceptance of the first element of the NZIA submission but not the second.
- 862. We have already observed that the UGBs are drawn in a way that provides for urban growth in selected locations within the UGB adjacent to existing built up areas. While submissions on the maps (and therefore the exact location of the UGBs) are the subject of later hearings, it would be inappropriate to exclude reference to land adjacent to those settlements given the need (as discussed shortly) for UGBs to provide for future growth of urban areas. Having said that, it also needs to be clear that existing urban settlements cannot grow outwards in all directions. In the case of Queenstown, for instance, the topography and the outstanding landscape values of much of the surrounding land effectively preclude that as an option.
- 863. In addition, as with the previous policy, we consider it would be better reframed to commence with a verb so as not to be stated as an outcome, and the same consequential amendment is required (to broaden the reference to major urban settlements).
- 864. Lastly, and for consistency, we consider the reference should be to smaller rural *'settlements'*. We also recommend some minor amendments to the language at the end of the policy so it reads more easily.
- 865. In summary, we recommend that the second half of Policy 4.2.1.1 be relocated, renumbered 4.2.1.2, and amended to read:

"Focus urban development on land within and at selected locations adjacent to the existing larger urban settlements, and to a lesser extent, accommodate urban development within smaller rural settlements."

⁴⁹¹ Submission 238: Opposed in FS1107, FS1226, FS1234, FS1239, FS1241, FS1242, FS1248, and FS1249

- 866. Reverting to our desire to capture the purpose of UGB's, the first point is that it needs to start with a verb and project a course of action. The second point is that given that the recommended Policy 4.2.2.1 (renumbered 4.2.1.1) refers to defining UGBs, the same language should be employed. Lastly the exception provided for in Chapter 3 (urban growth within smaller rural settlements) needs to be acknowledged as a consequential change.
- 867. The end result is a new policy numbered 4.2.1.3 that would read:

"Ensure that urban development is contained within the defined Urban Growth Boundaries, and that aside from urban development within existing rural settlements, urban development is avoided outside of those boundaries."

- 868. It is acknowledged that this policy largely repeats Policies 3.3.14 and 3.3.15, but we regard that as helpful in this context, so that the policies can be read in a logical way without reference back to Chapter 3.
- 869. Accordingly, we recommend a new policy worded as above, be inserted.
- 870. The next logical issue to address is to identify the general considerations that bear on identification of the location of UGBs. A number of policies in the PDP are relevant to this including:
 - "4.2.2.2 Urban Growth Boundaries are of a scale and form which is consistent with the anticipated demand for urban development over the planning period, and the appropriateness of the land to accommodate growth.
 - 4.2.2.4 Not all land within Urban Growth Boundaries will be suitable for urban development such as (but not limited to) land with ecological, heritage or landscape significance; or land subject to natural hazards. The form and location of urban development shall take account of site specific features or constraints to protect public health and safety.
 - 4.2.1.6 Avoid sporadic urban development that would adversely affect the natural environment, rural amenity or landscape values; or compromise the viability of a nearby township.
 - 4.2.1.7 Urban development maintains the productive potential and soil resource of rural land."
- 871. Addressing each of these in turn, the only submission specifically on Policy 4.2.2.2⁴⁹² supports the provision. Submissions seeking its deletion as part of a broader submission seeking deletion of all of the policies in this section⁴⁹³ do, however, need to be noted, since they set the outer limits of the jurisdiction for any changes we might recommend.

 ⁴⁹² Submission 238. While a number of Further Submissions oppose this submission, they provide no jurisdiction for any alternative policy for the reasons discussed in Section 1.7 of this Report.
 ⁴⁹³ Such as submission 608: Opposed in E51024

⁴⁹³ Such as submission 608: Opposed in FS1034

- 872. The only submission specifically seeking an amendment to Policy 4.2.2.4 is that of Kāti Huirapa Rūnaka ki Puketeraki, Te Rūnanga o Ōtākou, Te Rūnanga o Moeraki, Hokonui Rūnanga ⁴⁹⁴, seeking reference to the significance of land to Manawhenua.
- 873. Policy 4.2.1.6 was the subject of four substantive submissions. The first⁴⁹⁵ sought that it be limited to avoiding sporadic urban development. The second⁴⁹⁶ sought its deletion. The last two⁴⁹⁷ sought recognition of the adverse effects of uncontrolled and sporadic urban development on public transport and other infrastructure.
- 874. Policy 4.2.1.7 attracted two substantive submissions seeking its amendment. The first⁴⁹⁸ sought that it be amended to refer to minimising the loss of high value soils within rural areas. The second⁴⁹⁹ sought either deletion of the policy or its amendment to delete reference to *"productive"* potential and *"soil"* resources.
- 875. Mr Paetz recommended three changes to these policies. The first was to insert reference to intensification of urbanisation in Policy 4.2.2.4. The second was to recognise potential adverse effects of sporadic urban development on the efficiency and functionality of infrastructure in Policy 4.2.1.6. The third suggested amendment was to insert reference in Policy 4.2.1.7 to the location of urban development, so that it maintains the productive potential and soil resource of rural land.
- 876. We also note the planning evidence of Mr Jeff Brown⁵⁰⁰ suggesting the need for criteria for expansion of UGBs including:
 - a. Efficient provision of development capacity;
 - b. Feasible, efficient and cost-effective provision of infrastructure;
 - c. Support for public transport, walking and cycling;
 - d. Avoidance of areas with significant landscape, ecological or cultural values or with significant hazard risks;
 - e. Avoidance, remediation or mitigation of urban/rural conflicts; and
 - f. Boundaries aligning with landscape boundaries or topographical features or with roads, electricity lines/corridors or aircraft flight paths.
- 877. While the focus of Mr Brown's evidence was on Policy 4.2.2.5, which we will discuss shortly, we regard his evidence as pulling together criteria that might equally be relevant to the initial location of UGBs, as to their future expansion.
- 878. We also note the guidance provided by the higher order documents. The RPS provisions related to the built environment⁵⁰¹ are expressed too generally to be of any great assistance. Policy 4.5.1 of the Proposed RPS, however, has rather more concrete provisions on how urban growth and development should be managed, including:
 - a. "Ensuring there is sufficient residential, commercial and industrial land capacity, to cater for the demand for such land, over at least the next 20 years;

⁴⁹⁴ Submission 810

⁴⁹⁵ Submission 238: Opposed in FS1107, FS1226, FS1234, FS1239, FS1241, FS1242, S1248 and FS1249

⁴⁹⁶ Submission 608: Opposed in FS1034

⁴⁹⁷ Submissions 719 and 798

⁴⁹⁸ Submission 608: Opposed in FS1034

⁴⁹⁹ Submission 836

⁵⁰⁰ J Brown, EiC at [5.4]

⁵⁰¹ See in particular RPS Policy 9.5.5

- b. Coordinating urban growth and development in the extension of urban areas with relevant infrastructure development programmes, to provide infrastructure in an efficient and effective way;
- c. Identifying future growth areas and managing the subdivision, use and development of rural land outside these areas to achieve all of the following:
 - *i. Minimise adverse effects on rural activities and significant soils;*
 - *ii. Minimise competing demands for natural resources;*
 - *iii.* Maintain or enhance significant biological diversity, landscape or natural character values;
 - *iv.* Maintain important cultural or historic heritage values;
 - v. Avoid land with significant risk from natural hazards;
- d. Considering the need for urban growth boundaries to control urban expansion;
- e. Ensuring efficient use of land;
- f. Encouraging the use of low or no emission heating systems;
- g. Giving effect to the principles of good urban design in Schedule 5;
- *h.* Restricting the location of activities that may result in adverse sensitivity effects on existing activities."
- 879. The RPS and the Proposed RPS must now be read in the light of the NPSUDC 2016. We have approached the NPSUDC 2016 on the basis⁵⁰² that while not totally clear, both Queenstown and Wanaka are *"urban environments"* as defined in the NPSUDC 2016, and that all objectives and policies of the document apply, because Queenstown is a *"high-growth area"*.
- 880. The view expressed by counsel for the Council is that at a general level, the objectives and policies of the NPSUDC 2016 are given effect by the provision of the PDP. Counsel's Memorandum did not discuss the extent to which the strategic chapters, as opposed to the balance of the PDP, do so, but did identify that the objectives and policies of the NPSUDC 2016 are pitched at a relatively high level *"direction setting"* as she put it. We agree with that general description. The objectives and policies of the NPSUDC are a long way from the prescriptive NZCPS provisions considered by the Supreme Court in *King Salmon*, or even the relatively prescriptive provisions of the NPSET 2008⁵⁰³.
- 881. Even so, Objectives OA1 and OA2 clearly bear upon consideration of the policies of the PDP set out above:
 - "OA1: Effective and efficient urban environments that enable people and communities and future generations to provide for their social, economic, cultural and environmental wellbeing;
 - OA2 Urban environments that have sufficient opportunities for the development of housing and business land to meet demand, and which provide choices that will meet the needs of people and communities and future generations for a range of dwelling types and locations, working environments and places to locate businesses."
- 882. Policy PA1 is an exception to the relative generality of the NPSUDC, requiring that local authorities ensure that sufficient housing and business land development capacity is feasible

⁵⁰² As advised by counsel for the Council in her memorandum of 3 March 2017

⁵⁰³ Adopting the High Court's description of Policy 10 discussed below in Section 6.4

and zoned to meet demand over the short to medium term (10 years from now)⁵⁰⁴. The policy provides further that land development capacity sufficient to meet demand over the long term (10-30 years) is "*identified*" in relevant plans.

- 883. There are obvious overlaps between the matters identified in both the Proposed RPS Policy 4.5.1 and the NPSUDC 2016 objectives and policies, and between those provisions and Mr Brown's suggested criteria. Although, having determined that we would support the notified proposal for identification of UGBs, some of the matters identified are in our view better dealt with in the policies governing the form of development within UGBs.
- 884. Taking all of these matters into account, we are of the view that the four policies noted above need to be collapsed into one comprehensive policy. All relate to the process for fixing UGBs in various ways, although we accept that Policy 4.2.2.4 (and Mr Paetz's suggested amendment to add reference to intensification) also relates to the nature of urban development within UGBs once they are fixed.
- 885. Starting with Policy 4.2.2.2, it is currently framed as an outcome (i.e. objective) rather than a policy. It needs to commence with a verb. The purpose of the policy is to state the criteria that will determine where UGBs should be. That sense needs to come through.
- 886. We also regard a statement that UGBs should be of a "scale and form" to meet anticipated demand as over-complicating the issue. UGBs are lines on a map. They have no scale and form. The land within them has scale and form, and in this regard, the UGBs have to encompass a sufficient area of suitable land to give effect to the NPSUDC 2016. Again, we think that the policy should be simplified and clarified in this regard.
- 887. Another obvious point is that the policy talks of meeting demand without saying where the demand might be located. The reality is that all the UGBs are either in the Wakatipu Basin or the Upper Clutha Basin and the evidence we heard was that that was where the demand for urban development is also. It would be pointless as well as impractical to provide for large-scale urban development at Kingston, for instance, in order to meet demand in Queenstown over the planning period. The policy should acknowledge that practical reality.
- 888. It also appears clear to us that fixing UGBs in order to meet anticipated demand necessarily requires an assumption as to the density of development that will occur within those boundaries. One of the policies we have recommended be deleted from Chapter 3, by reason of the overlap/duplication with Chapter 4 policies, is Policy 3.2.2.1.5, which as notified, read: *"Ensure UGBs contain sufficiently suitable zoned land to provide for future growth and a diversity of housing choice."*
- 889. Another policy we have recommended be deleted from Chapter 3 is Policy 3.2.4.8.1, which as notified, read:

"Concentrate development within existing urban areas, promoting higher density development that is more energy efficient and supports public transport, to limit increases in greenhouse gas emissions in the District."

890. A third policy, we have recommended be deleted from Chapter 3 is Policy 3.2.6.2.1, reading:

⁵⁰⁴ The Policy has provisions relating to provision of infrastructure that are matters for Council to address in its other capacities

"Promote mixed densities of housing in new and existing urban communities."

891. Yet another related Chapter 3 policy is 3.2.2.1.6:

"Ensure that zoning enabled effective market competition through distribution of potential housing supply across a large number and range of ownerships, to reduce the incentive for land banking in order to address housing supply and affordability."

- 892. Submissions on Policy 3.2.2.1.5 varied between seeking its deletion⁵⁰⁵, seeking greater clarity as to the relationship between UGBs and zoning⁵⁰⁶ and seeking reference to community activities and facilities as well as to housing⁵⁰⁷. Consideration of this policy now also has to take the requirements of the NPSUDC 2016 into account.
- 893. Submissions on Policy 3.2.4.8.1 ranged from seeking to soften the extent of direction⁵⁰⁸, delete reference to greenhouse gas emissions⁵⁰⁹ and challenging the relationship drawn between a positive response to climate change and concentration of future development within existing urban areas⁵¹⁰.
- 894. There were no submissions specifically on Policy 3.2.6.2.1, but a number of submissions sought deletion of Policy 3.2.2.1.6⁵¹¹. We read those submissions as reacting to the implied criticism of land developers in the District. As Submission 91 observed, owners of land can defer development, or decide not to develop it at all for a variety of perfectly valid reasons.
- 895. Having said that, whatever the motivation for land remaining undeveloped, planning for future growth needs to take account of it and seek to mitigate its influence on land supply and demand dynamics by ensuring competition in the supply of land.
- 896. The theme of these four policies is that development within UGBs should desirably be compact, energy efficient, involve a mix of housing densities and housing forms, and be enabled by a competitive land supply market. We agree with the point made in Submission 524 that the focus cannot solely be on housing needs and recommend that all these considerations be imported into the combined Policy 4.2.1.6/4.2.1.7/4.2.2.2/4.2.2.4.
- 897. The notified Policy 4.2.2.2 refers to the relevance of the appropriateness of the land to accommodate growth without saying what matters might be relevant to determining appropriateness in this context.
- 898. Policy 4.2.2.4 provides greater guidance as to what matters are likely to be relevant. In that regard, we think that Kati Huirapa Runaka ki Puketeraki, Te Runanga o Otakou, Te Runanga o Moeraki and Hokonui Runanga have a valid point suggesting that cultural constraints need to be borne in mind at this point (as Mr Brown acknowledged and Proposed RPS Policy 4.5.1 provides for) and we recommend that the combined policy reflect that (but not using the term Manawhenua, given the submitter's advice in the Stream 1A hearing that that is no longer

⁵⁰⁵ Submissions 608 and 807: Opposed in FS1034

⁵⁰⁶ Submission 806

⁵⁰⁷ Submission 524: Supported in FS1059

⁵⁰⁸ Submission 519: Supported in FS1015; Opposed in FS1356

⁵⁰⁹ Submissions 519, 598: Supported in FS1015 and FS1287; Opposed in FS1356

⁵¹⁰ Submission 798

⁵¹¹ Submissions 91, 249, 608 and 807: Opposed in FS1034

sought). In addition, while an obvious constraint on urban development in the Queenstown context, in particular, it is worth making reference to the topography as a relevant factor.

- 899. Policy 4.2.1.6 seeks to avoid sporadic urban development for a range of reasons, many of which overlap with considerations identified in Policy 4.2.2.4. The inter-relationship between fixing UGBs and the efficient provision and operation of infrastructure is, however, an additional matter worthy of noting (as Mr Brown accepted, and Mr Paetz recommended).
- 900. Turning to the relevance of the matters currently covered in Policy 4.2.1.7, we think that Submission 628 has a point, seeking to soften the focus on not losing productive rural land and the accompanying soil resource. The reality is that if all soil resources/productive rural land were to be preserved, no urban development on rural land would be possible. We accept, therefore, that minimising the loss of productive soils and the soil resource is an appropriate focus. It is also consistent with the suggested approach in Policy 4.5.1 of the Proposed RPS.
- 901. Stitching all these various policy elements together in one coherent policy, we recommend that Policies 3.2.2.1.5, 3.2.2.1.6, 3.2.4.8.1, 3.2.6.4.1, 4.2.1.6, 4.2.1.7, 4.2.2.2 and 4.2.2.4 be combined in one policy numbered 4.2.1.4 to read as follows:

"Ensure urban growth boundaries encompass a sufficient area consistent with:

- a. the anticipated demand for urban development within the Wakatipu and Upper Clutha Basins over the planning period assuming a mix of housing densities and form;
- b. ensuring the ongoing availability of a competitive land supply for urban purposes;
- c. the constraints on development of the land such as its topography, its ecological, heritage, cultural or landscape significance; or the risk of natural hazards limiting the ability of the land to accommodate growth;
- d. the need to make provision for the location and efficient operation of infrastructure, commercial and industrial uses, and a range of community activities and facilities;
- e. a compact and energy efficient urban form;
- f. avoiding sporadic urban development in rural areas;
- g. minimising the loss of the productive potential and soil resource of rural land."
- 902. Although our suggested policy, as above, notes the relevance of landscape issues as a potential constraint on urban development, we consider that this is deserving of more specific guidance, given the significance of landscape values both for their own sake and as a contributor to the economic prosperity of the District.
- 903. Notified Policy 6.3.1.7 read:

"When locating urban growth boundaries or extending urban settlements through plan changes, avoid impinging on Outstanding Natural Landscapes or Outstanding Natural Features and minimise degradation of the values derived from open rural landscapes."

- 904. Given that this policy relates to UGBs and urban growth generally, we regard it as more appropriately located in Chapter 4.
- 905. The submissions on it sought variously its deletion⁵¹², or alternatively, that the policy provide for avoiding, remedying or mitigating the effects of any impingement on ONLs or ONFs⁵¹³.

⁵¹² Submission 806

⁵¹³ Submission 378: Supported in FS1097; Opposed in FS1049, FS1095 and FS1282

- 906. Mr Duncan White, giving planning evidence for Allenby Farms Ltd and Crosshill Farms Ltd initially suggested that reference to ONFs should be deleted from this policy, given that there are existing examples of ONFs within UGBs.
- 907. However, he accepted in discussions with us that his suggested relief did not follow from that inconsistency, and withdrew that aspect of his evidence.
- 908. Mr Wells was on rather stronger ground supporting Mr Goldsmith's legal argument that protection for ONFs (and ONLs) is conferred by other provisions in the PDP and that UGBs served a different purpose in effect to fix the outer limits of urban development. As Mr Wells noted, there are existing examples of ONFs sitting within the mapped UGBs. While some of those apparent inconsistencies may yet be resolved, that does suggest that the wording of this policy needs to be reconsidered. Having said that, given the strategic objective we have recommended related to ONLs and ONFs (3.2.5.1), clearly deletion of this policy would be inappropriate. Moreover, it is difficult to conceive that urban development could have anything other than a more than minor adverse effect if located on ONLs or ONFs and accordingly, in our view, an avoid, remedy or mitigate policy would similarly be inappropriate (quite apart from the lack of direction it provides).
- 909. In our view, the solution is to link the fixing of a UGB more clearly to the extent and location of urban development.
- 910. Accordingly, we recommend that notified Policy 6.3.1.7 be shifted into this part of Chapter 4, renumbered 4.2.1.5 and be amended to read;

"When locating Urban Growth Boundaries or extending urban settlements through plan changes, avoid urban development impinging on Outstanding Natural Landscapes or Outstanding Natural Features and minimise degradation of the values derived from open rural landscapes."

911. Policy 4.2.2.5, as notified read:

"Urban Growth Boundaries may need to be reviewed and amended over time to address changing community needs."

- 912. The only submission specifically on it⁵¹⁴ supported the provision. Mr Paetz recommended no amendment to it.
- 913. Mr Goldsmith⁵¹⁵ submitted to us that this policy undermines the whole concept of UGBs and that it is difficult to know what it achieves. We think the first point is not correct it merely acknowledges the practical reality that future plan changes have the ability to alter UGBs. There is more to the second point given that the policies in the Plan do not and cannot constrain future plan changes, but providing clearer criteria for fixing the location of UGBs both generally, as above, and at a more site specific basis⁵¹⁶, will provide a better starting point for such future processes. We think therefore that there is a role for this policy.

⁵¹⁴ Submission 238: Opposed in FS1107, FS1226, FS1234, FS1239, FS1241, FS1242, S1248 and FS1249 ⁵¹⁵ On this occasion, when representing Averyurn Farm Estates Ltd. Bridesdale Farm Developments Ltd.

⁵¹⁵ On this occasion, when representing Ayrburn Farm Estates Ltd, Bridesdale Farm Developments Ltd, Shotover Country Ltd and Mt Cardrona Station Ltd

⁵¹⁶ As Mr Goldsmith in fact urged on us, when appearing for a different group of submitters

914. At present, this policy is not framed as a course of action. It does not commence with a verb. It is more framed as a statement of fact, although the course of action it envisages is reasonably obvious and therefore reinstating it as a course of action is a minor change. We therefore recommend that this Policy be renumbered 4.2.1.6 and reframed to the same effect as follows:

"Review and amend Urban Growth Boundaries over time as required to address changing community needs."

915. Lastly under this objective, we note Policy 4.2.1.5 which as notified read:

"Urban development is contained within or immediately adjacent to existing settlements."

916. The only submission on this policy seeking amendment to it⁵¹⁷ sought that the submission state simply:

"Urban development is contained."

- 917. Mr Paetz recommended that the words "*or immediately adjacent to*" be deleted from the policy.
- 918. To the extent that this policy could be read as applying to those urban settlements for which a UGB has been defined, it simply duplicates Policy 4.2.1.1 (renumbered 4.2.1.2). We regard it as having a role in guiding urban development within the smaller rural settlements, but agree with Mr Paetz that describing such development as being possible in areas *"immediately adjacent to"* existing rural settlements is not satisfactory. At one level, it is too confining (read literally) and at another, insufficiently clear, because it does not give any guidance as to where an existing rural settlement might be considered to end.
- 919. We do not regard the relief sought in Submission 238 as being particularly helpful. It would be even less clear, if adopted.
- 920. The Policy we have recommended in Chapter 3 related to development of the smaller rural settlements is to direct that urban development be located within the land zoned for that purpose (recommended Policy 3.3.15). We recommend that this be the basis for revision of Policy 4.2.1.5. While involving a level of duplication, again, we regard this as appropriate in this context, so that Chapter 4 does not have holes in it that have to be filled by a reference back to Chapter 3.
- 921. In summary, therefore, we recommend that Policy 4.2.1.5 be renumbered 4.2.1.7 and amended to read:

"Contain urban development in existing rural settlements that have no defined Urban Growth Boundary within land zoned for that purpose."

922. We have reviewed the policies recommended in this section and consider that individually and collectively they are the most appropriate way to achieve Objective 4.2.1.1.

6.4. Objectives 4.2.1 and 4.2.3 and related policies – Urban Development and Urban Form

923. We consider that these two objectives need to be considered together. As notified, they read:

⁵¹⁷ Submission 238: Opposed in FS1107, FS1226, FS1234, FS1239, FS1242, FS1248 and FS1249

- "4.2.1 Urban development is coordinated with infrastructure and services and is undertaken in a manner that protects the environment, rural amenity and outstanding natural landscapes and features.
- 4.2.3 Within Urban Growth Boundaries, provide for a compact and integrated urban form that limits the lateral spread of urban areas, and maximises the efficiency of infrastructure operation and provision."
- 924. Submissions seeking amendments to Objective 4.2.1 included as relief:
 - a. Deletion of Section 4.2.1 entirely⁵¹⁸;
 - a. Seeking provision that infrastructure development either be sized for all foreseeable growth or be able to be adapted to meet same and that people in residential zones should be within a given distance to key amenities⁵¹⁹;
 - b. Restricting the objective to focus solely on coordination with infrastructure and services⁵²⁰;
 - c. Amending reference to protecting aspects of the environment and substituting *"maintains or enhances"*⁵²¹;
 - d. Amending the reference to protecting aspects of the environment and substituting *"maintains and where appropriate enhances"*, along with limiting the focus further to just adjoining land⁵²²;
 - e. Substituting "integrated" for "coordinated"⁵²³;
 - f. Adding reference to urban growth as well as urban development and including reference to protection of infrastructure⁵²⁴;
 - g. Including reference to indigenous flora and fauna⁵²⁵.
- 925. The only amendment recommended by Mr Paetz is to substitute "integrated" for "coordinated".
- 926. Turning to Objective 4.2.3, submissions seeking amendment to the objective were limited to a request to refer to urban areas rather than UGBs⁵²⁶ and an amendment to refer to development, operation and use of infrastructure⁵²⁷.
- 927. Mr Paetz did not recommend any amendment to this objective.
- 928. We consider that the overlap in the focus of both of these objectives on infrastructure and services means that they should be revised to separate out infrastructure considerations in one objective, and other relevant points in a second objective.
- 929. Looking first at aspects that might be drawn from Objective 4.2.1 we do not understand there to be any meaningful difference between the words "*integrated*" and "*co-ordinated*". While

⁵²² Submission 635

⁵¹⁸ Submission 285

⁵¹⁹ Submission 117

⁵²⁰ Submission 608: Opposed in FS1034

⁵²¹ Submission 378: Supported in FS1097; Opposed in FS1044 and FS1095

⁵²³ Submission 719

⁵²⁴ Submission 805

⁵²⁵ Submission 809

⁵²⁶ Submission 608: Opposed in FS1034

⁵²⁷ Submission 635

there is some merit in consistency of terminology⁵²⁸, an objective referring to integration with infrastructure would read awkwardly when combined with reference to *"a compact and integrated urban form"*, drawn from Objective 4.2.3.

- 930. We consider that the submitters focussing on the extent of protection for the environment and rural amenity have a point. It would be more appropriate if some of those aspects were maintained and enhanced⁵²⁹, in line with recommended Objective 3.2.5.2, but protection is appropriate for ONLs and ONFs given the terms of recommended Objective 3.2.5.1.
- 931. We do not accept the suggestion that this objective refer to protection of all indigenous flora and fauna, as sought by Submission 809. Consistent with Proposed RPS Policy 4.5.1 (and indeed section 6(c) of the Act), the focus should be on significant areas and habitats.
- 932. In terms of those aspects of infrastructure and services urban development needs to coordinate/integrate with, we consider that Objective 4.2.3 correctly focuses on the efficient provision and operation of infrastructure and services. We do not see any meaningful difference between that and the relief sought in Submission 635 (development, operation and use).
- 933. Lastly, given the recommended terms of Objective 4.2.2 (now renumbered 4.2.1) and the related policies, urban development will necessarily occur within UGBs. Accordingly, we consider that the focus might more appropriately be on a compact and integrated urban form, as per Objective 4.2.3.
- 934. Combining these various considerations in objectives that are framed as environmental outcomes, we recommend that the replacement objectives for 4.2.1 and 4.2.3 be worded as follows:

"A compact and integrated urban form within the Urban Growth Boundaries that is coordinated with the efficient provision and operation of infrastructure and services.

Urban development within the Urban Growth Boundaries that maintains and enhances the environment and rural amenity, and protects Outstanding Natural Landscapes, Outstanding Natural Features and areas supporting significant indigenous flora and fauna."

- 935. We consider that collectively, these two objectives are the most appropriate way to achieve the purpose of the Act.
- 936. Because the policies that follow seek to achieve both of these objectives, we have numbered them 4.2.2A and 4.2.2B, to make that clear.
- 937. Policy 4.2.1.2 as notified read:

"Urban development is integrated with existing public infrastructure, and is designed and located in a manner consistent with the capacity of existing networks."

- 938. Submissions on it included:
 - a. Seeking its deletion⁵³⁰;

⁵²⁸ As Mr MacColl suggested to us, giving evidence for NZTA

⁵²⁹ As Ms Taylor, giving evidence for Peninsula Bay JV, suggested

⁵³⁰ Submission 238: Opposed in FS1107, FS1226, FS1234, FS1239, FS1241, FS1242, FS1248 and FS1249

- b. Amending it to include reference to reverse sensitivity effects on significant infrastructure⁵³¹;
- c. Adding reference to planned expansion of infrastructure networks⁵³²;
- d. Deleting the requirement that infrastructure must necessarily be public in nature⁵³³;
- e. Support for it as currently proposed⁵³⁴.
- 939. Mr Paetz did not recommend any change to this policy.
- 940. We recommend that this policy be reframed so it commences with a verb and therefore identifies a clear course of action, rather, than as at present, being stated as an environmental outcome/objective.
- 941. We accept the point made in Submission 635. Not all relevant infrastructure is public infrastructure. The evidence we heard was that some existing urban areas were serviced by private infrastructure (Jacks Point). Similarly, the local electricity line network is not "*public*" infrastructure. Nor is it obvious why it should matter who owns any relevant infrastructure. In our view, the policy should not constrain development by reference to the capacity of *'public'* infrastructure.
- 942. Similarly, Submission 608 makes a valid point suggesting that urban development might take account of planned infrastructure enhancements.
- 943. Given our recommendation as to the wording of the objective sought to be implemented by this policy, we also agree that some reference to reverse sensitivity effects on infrastructure, particularly regionally significant infrastructure, is appropriate. We do not, however, accept that all adverse effects on regionally significant infrastructure should be avoided given the interpretation of a policy focus on *'avoiding'* adverse effects in *King Salmon*. While the High Court has described Policy 10 of the NPSET as *"relatively prescriptive⁵³⁵*, it does not purport to require avoidance in all cases. (Policy 10 refers to managing activities to avoid reverse sensitivity effects *"to the extent reasonably possible"*). As the High Court noted, where development already exists, it will not generally be possible to avoid reverse sensitivity effects. It may, however, be reasonably possible to avoid further compromising the position.
- 944. The Proposed RPS likewise does not provide for avoidance of all reverse sensitivity effects on regionally significant infrastructure. Policy 4.3.4 has a tiered approach, providing for avoidance of significant adverse effects and avoiding, remedying or mitigating other effects. To the extent there is a difference between the two higher order documents, we consider that we should take our lead from the NPSET 2008, that being the document we are required to give effect to.
- 945. We therefore consider that adverse effects on infrastructure should be minimised this being the extent of restriction we consider to be *"reasonably possible"*.
- 946. Consideration of Policy 4.2.1.2 also needs to take account of Policy 4.2.3.4 which as notified, read:

⁵³¹ Submission 271 and 805: Supported in FS1121, FS1211 and FS1340: Opposed in FS1097 and FS1117

⁵³² Submission 608: Opposed in FS1034

⁵³³ Submission 635

Submission 719

⁵³⁵ Transpower New Zealand Ltd v Auckland Council NZHC 281 at [85]

"Urban development occurs in locations that are adequately serviced by existing public infrastructure, or where infrastructure can be efficiently upgraded."

- 947. Submissions on this Policy varied from those seeking its deletion⁵³⁶, amendment to delete the requirement for infrastructure to be '*public'*⁵³⁷ and amendment to make reference to potential adverse effects on regionally significant infrastructure⁵³⁸. Mr Paetz did not recommend any change to this policy.
- 948. Policy 4.2.3.4 almost entirely overlaps and duplicates Policy 4.2.1.2. We do not consider that two policies are required to say the same thing.
- 949. Notified Policy 4.2.3.5 also relates to the inter-relationship between urban development and infrastructure. It read:

"For urban centres where Urban Growth Boundaries apply, new public infrastructure networks are limited exclusively to land within defined Urban Growth Boundaries."

- 950. Submissions on this policy ranged from support⁵³⁹ to seeking its deletion⁵⁴⁰. On this occasion, there was no middle ground.
- 951. Mr Paetz did not recommend any change to the Policy.
- 952. This Policy seems to us to be misconceived. While it might work as intended in Wanaka, where the UGB defines a single urban area, working out from the existing township, the urban areas defined by UGBs in the Wakatipu Basin are in fact a series of geographically separated areas and infrastructure (both public and private) must necessarily connect those separate geographical areas and therefore be located outside the UGBs. We would not wish to preclude expansion of existing infrastructure merely because it is not located within a UGB. We see that as being counterproductive, potentially defeating expansion of urban development into appropriate new areas.
- 953. We should note at this point the emphasis in Policy 4.5.2 of the Proposed RPS on staging development or releasing land sequentially where UGBs have been defined. While staging of development would promote greater efficiency of land use and infrastructure, we do not have the evidence, nor, we think, the jurisdiction to recommend how it might be provided for in any systematic way within the defined UGBs⁵⁴¹. Accordingly, we can take it no further.
- 954. In summary, we recommend Policies 4.2.3.4 and 4.2.3.5 be deleted and Policy 4.2.1.2 be renumbered 4.2.2.1 and amended to read:

"Integrate urban development with existing or planned infrastructure so that the capacity of that infrastructure is not exceeded and reverse sensitivity effects on regionally significant infrastructure are minimised."

⁵³⁶ Submission 807

⁵³⁷ Submission 635

⁵³⁸ Submission 805: Supported in FS1211

⁵³⁹ Submission 238: Opposed in FS1107, FS1226, FS1234, FS1239, FS1241, FS1242, S1248 and FS1249

⁵⁴⁰ Submissions 805 and 807

⁵⁴¹ This is a different concept to the suggestion discussed elsewhere that the outer urban boundary identified in the Wanaka Structure Plan might be recognised in the PDP

955. Policy 4.2.2.3 as notified, read:

"Within Urban Growth Boundaries, land is allocated into various zones which are reflective of the appropriate land use."

- 956. The only submissions on this policy supported its current form and Mr Paetz did not recommend any further amendments.
- 957. Aside from the need to reformulate the policy so it commences with a verb and more clearly states a proposed course of action, we have no particular issue with this policy, so far as it goes. The problem with it is that it leaves at large the identification of considerations that would determine what land uses are appropriate. We have already referred to a number of policies that have a dual role, guiding the location of UGBs and the nature of the urban development that might occur within them.
- 958. Policy 4.2.3.1 is relevant in this context. As notified, it read:

"Provide for a compact urban form that utilises land and infrastructure in an efficient and sustainable manner, ensuring:

- a. Connectivity and integration;
- b. The sustainable use of public infrastructure;
- c. Convenient linkages to the public and active transport network; and
- d. Housing development does not compromise opportunities for commercial or community facilities in close proximity to centres."
- 959. Submissions on it included:
 - a. Support while querying the meaning of the fourth bullet point⁵⁴²;
 - b. Seeking addition of provision to ensure reverse sensitivity effects on significant infrastructure is avoided⁵⁴³;
 - c. Broadening of the reference to infrastructure so it is not limited to public infrastructure⁵⁴⁴;
 - d. Amendment to refer to connectivity and integration "of land use and transport"⁵⁴⁵;
 - e. Amendment to the reference to public infrastructure, substituting regionally significant infrastructure, and making specific provision for the national grid⁵⁴⁶.
- 960. Mr Paetz did not recommend any change to this policy.
- 961. We view many aspects of Policy 4.2.3.1 as already subsumed within other policies. The query in Submission 238 as to the meaning of the fourth bullet point raises a fair point given the emphasis in Policy 4.2.3.2 on enabling an increased density of residential development close to town centres, community and education facilities. They do not appear to be consistent.
- 962. However, it is desirable to retain specific reference to connectivity and integration, and to linkages with public transport. NZTA's submission suggests though that reference to the first needs to be refined so it is clearer that connectivity and integration relates to the links between existing developed areas and new areas of urban development generally, not just to

⁵⁴² Submission 238: Opposed in FS1107, FS1226, FS1234, FAS1239, FS1241, FS1242, FS1248 and FS1249

⁵⁴³ Submission 271

⁵⁴⁴ Submission 635: Supported in FS1121; Opposed in FS1097 and FS1117

⁵⁴⁵ Submission 719: Supported in FS1097

⁵⁴⁶ Submission 805: Supported in FS1211

transport (the latter being addressed by what was the third bullet of Policy 4.2.3.1). We recommend deletion of reference in this context to linkages to active transport networks, since that is addressed separately by notified policy 4.2.1.4., discussed further below. The other aspect of Policy 4.2.3.1 that we consider deserves specific reference is the interrelationship between land zoning and infrastructure. As some of the submitters on the policy note, the policy is not focussed on reverse sensitivity effects and we consider that some reference is required to such effects.

- 963. Some commentary is also required on the role of zoning for open spaces. Open spaces (and community facilities) are addressed in two closely related policies in Section 3.2.6.3 that we have recommended be deleted from Chapter 3. As notified they read:
 - "3.2.6.3.1 Ensure that open spaces and community facilities are accessible for all people;
 - 3.2.6.3.2 That open spaces and community facilities are located and designed to be desirable, safe, accessible places."
- 964. The submissions specifically on these policies variously supported their retention⁵⁴⁷, sought that reference be inserted to multiple use⁵⁴⁸, or sought (in the alternative) that 'community activities' be substituted for 'community facilities'' ⁵⁴⁹. The purpose of the latter change was to ensure that the policy is read to include educational facilities. To the extent there is any ambiguity, we think (as the submitter sought as their primary relief) that this is better dealt with in the definition of community facility given that the policies are about places rather than activities. We therefore refer that point for the consideration of the Stream 10 Hearing Panel.
- 965. In the context of defining what land uses are appropriate, clearly desirable, safe, and accessible open spaces and community facilities ought to be on that list. We therefore recommend that the substance of these policies be retained, amended to fit that altered context. The altered context also means, in our view, that it is not necessary to refer to multiple use of open space areas generally, or use for the purposes of infrastructure, which was the point of submission 805.
- 966. Policy 4.2.2.4 also needs to be considered in this context. While the matters it covers are important, in our view, we agree with the evidence we heard from Ms Louise Taylor that health and safety is not the only consideration for determining the appropriate form and location of urban development; those matters need to be factored into the consideration of a broader range of matters determining the appropriateness of the form urban development takes. As discussed above, while implicit, it is worth making specific reference to the topography, which is both an obvious constraint on urban development and a defining feature of the local environment. As discussed earlier, in the context of our consideration of Objective 3.2.4.8 and Policy 3.2.4.8.1, the inter-relationship between natural hazards and climate change also needs to be noted⁵⁵⁰.
- 967. We also bear in mind the strategic objectives and policies related to the function and role of the town centres and other commercial and industrial areas. We consider that those objectives and policies likewise need to be brought to bear in identifying appropriate land uses.

⁵⁴⁷ Submissions 378 and 806: Opposed in FS1049 and FS1095

⁵⁴⁸ Submission 805

⁵⁴⁹ Submission 524

⁵⁵⁰ Accepting the substance of the relief sought in Submission 117.

- 968. Aside from the submission for Kati Huirapa Runaka ki Puketeraki, Te Runanga o Otakou, Te Runanga o Moeraki and Hokonui Runanga ⁵⁵¹that we have already commented on, we also reflect on the evidence we heard from the New Zealand Fire Service Commission⁵⁵² regarding provision for emergency services. In our report on Chapter 3 issues, we recommended rejection of a submission by the Fire Service that a new objective be inserted into Section 3.2.1 providing for emergency services on the basis that this was more appropriately dealt with in the more detailed provisions⁵⁵³. In our view, this is the appropriate location for that recognition.
- 969. In summary, we recommend that Policy 4.2.2.3 be renumbered 4.2.2.2 and expanded to amalgamate material from other policies (in particular 3.2.3.6.1, 3.2.6.3.2, 4.2.1.6, 4.2.2.4 and 4.2.3.1) to read as follows:

"Allocate land within Urban Growth Boundaries into zones that are reflective of the appropriate land use having regard to:

- a. its topography;
- b. its ecological, heritage, cultural or landscape significance, if any;
- c. any risk of natural hazards, taking into account the effects of climate change;
- d. connectivity and integration with existing urban development;
- e. convenient linkages to public transport;
- *f.* the need to provide a mix of housing densities and form within a compact and integrated urban environment;
- g. the need to provide open spaces and community facilities that are located and designed to be safe, desirable and accessible;
- h. the function and role of the town centres and other commercial and industrial areas as provided for in Chapter 3 strategic objectives 3.2.1.2 3.2.1.5 and associated policies;
- *i.* the need to make provision for the location and efficient operation of regionally significant infrastructure;
- *j.* the need to locate emergency services at strategic locations."
- 970. We regard this reformulated policy as appropriately addressing the request in the Council's corporate submission⁵⁵⁴ for a new policy targeting optimisation of ecosystem services.
- 971. Policy 4.2.3.2 as notified read:

"Enable an increased density of residential development in close proximity to town centres, public transport routes, community and education facilities."

972. This policy needs also to be considered against the background of Policy 4.2.1.3, which read:

"Encourage a higher density of residential development in locations that have convenient access to public transport routes, cycle ways or are in close proximity to community and education facilities."

⁵⁵¹ Submission 810

⁵⁵² Submission 438: Supported in FS1160

⁵⁵³ Refer paragraph 213 above

⁵⁵⁴ Submission 383

- 973. Submissions on Policy 4.2.3.2 sought either its deletion⁵⁵⁵ or recognition of the need to avoid, remedy or mitigate the adverse effects of increased density⁵⁵⁶.
- 974. Submitter 208 made the same submission in relation to Policy 4.2.1.3. The only other submissions on that policy supported its current form.
- 975. Mr Paetz did not recommend any amendment to either of these policies.
- 976. When the representatives of Submitter 208 appeared before us, they elaborated on this submission, clarifying their concern that increased density of residential development might be out of step with the existing character of residential areas, leading to a loss of residential amenity. The submitter's concern in this regard overlaps with its submission on Policy 3.2.3.1.1., which usefully might be considered in this context. As notified it read:

"Ensure development responds to the character of its site, the street, open space and surrounding area, whilst acknowledging the necessity of increased densities and some change in the character in certain locations."

- 977. Submissions on it sought variously that reference to good design be included⁵⁵⁷, that acceptance of change be qualified to limit situations where it is appropriate and where adverse effects can be avoided, remedied or mitigated⁵⁵⁸, and that it be deleted (along with the Objective 3.2.3.1 and the other policies supporting it)⁵⁵⁹.
- 978. As we have already noted, Mr Walsh who provided a brief of planning evidence for this submitter, was unable to appear before us but provided answers in writing to a series of questions that we posed to tease out aspects of his evidence. Mr Walsh agreed with Mr Clinton Bird, who provided evidence for the Council, that Queenstown's surrounds are the dominant feature of the character of the area, but also considered that the buildings of Queenstown urban area have an influence on the appreciation of those surroundings. Mr Walsh also emphasised the value of good urban design⁵⁶⁰.
- 979. We think that these are valid points, but where Mr Walsh's evidence suffered was in being somewhat elusive as to what exactly the character of Queenstown's residential areas was, and how it might be adversely affected by more intensive development, other than in a very general way. Expert opinion on these issues was mixed⁵⁶¹, but we accept both that good design will assist in minimising adverse effects from increased densities and that urban character needs to be given some policy recognition to ensure that to the extent there is an identifiable local character, it is taken into account.

⁵⁵⁵ Submission 807

⁵⁵⁶ Submission 208

⁵⁵⁷ Submission 238: Opposed in FS1107, FS1157, FS1226, FS1234, FS1239, FS1241, FS1244, FS1248 and FS1249

⁵⁵⁸ Submission 208

⁵⁵⁹ Submissions 806 and 807

⁵⁶⁰ A point also made by the representatives of NZIA who appeared at the Stream 1B hearing

⁵⁶¹ Mr Bird was rather dismissive of the architectural merit of existing development in Queenstown and Frankton, and regarded that of Wanaka as having even less to recommend it. The representatives of NZIA by contrast emphasised the intensity of urban development in Queenstown and Wanaka as creating a character of its own, particularly in the town centres. We also note the submissions made on behalf of DJ and EJ Cassells, The Bulling Family, the Bennett family, M Lynch and Friends of Wakatipu Gardens and Reserves that the urban area adjacent to the Gardens has a special character and that it and other areas with special character or heritage values deserve policy recognition.

- 980. We therefore recommend that elements of Policy 3.2.3.1.1 (which we have recommended be deleted from Chapter 3) be incorporated into this policy.
- 981. We also note the evidence we heard from Mr Nicholas Geddes addressing a related point on behalf of Clark Fortune McDonald. Mr Geddes drew attention to the apparent inconsistency between a policy focus on increased density of residential development and the basis on which the Jacks Point development had proceeded. We think that Mr Geddes likewise made a valid point and that these policies need to acknowledge that in areas governed by existing structure plans, increased density of residential development may not be appropriate.
- 982. That said, clearly Policies 4.2.1.3 and 4.2.3.2 need to be collapsed together. There is significant overlap between the two and the matters they cover can be captured in one policy.
- 983. In summary, therefore, we recommend one combined policy numbered 4.2.2.3 to replace what was formerly Policies 4.2.1.3, 4.2.3.2 and 3.2.3.1.1, reading as follows:

"Enable an increased density of well-designed residential development in close proximity to town centres, public transport routes, community and education facilities, while ensuring development is consistent with any structure plan for the area and responds to the character of its site, the street, open space and surrounding area."

984. Policy 4.2.1.4 as notified, read:

"Development enhances connections to public recreation facilities, reserves, open space and active transport networks."

- 985. The only submissions specifically on this policy supported its continued inclusion. Mr Paetz did not recommend any amendment to it.
- 986. For our part we have no difficulty with the substance of the policy. At present, however, it is stated as an outcome/objective. It needs to commence with a verb. Further, in the context of a policy to achieve an urban development objective, it ought to be clear that what it is talking about is indeed urban development. Lastly, the scope for urban development to achieve this policy will depend on the scale and location. Small scale development may have no opportunity to enhance connectivity in the urban environment. The policy needs to recognise that practical reality.
- 987. For these reasons, we recommend that this policy be renumbered 4.2.2.4 and amended to read:

"Encourage urban development that enhances connections to public recreation facilities, reserves, open space and active transport networks."

988. Picking up on the point made above, while small scale urban development may have little scope to achieve the PDP's strategic aspirations, large scale development has much greater opportunity to make a positive contribution to achievement of those strategic objectives. Policy 3.2.3.1.2 sought to recognise that, providing:

"That larger scale development is comprehensively designed with an integrated and sustainable approach to infrastructure, buildings, street, trail and open space design."

- 989. Submissions on it sought variously its deletion⁵⁶², and that reference be inserted to comprehensive design *"according to best practice design principles"*⁵⁶³.
- 990. We do not regard a generalised reference to best practice design principles as being particularly helpful without some indication as to what those principles are, or where they may be found enunciated, but do think this policy is valuable in this context for its emphasis on comprehensive planning of larger-scale development. The Proposed RPS goes further, suggesting that specified principles of good urban design be given effect⁵⁶⁴. However, this is one of many aspects of the Proposed RPS that is the subject of appeal and thus it is unclear at present whether we can rely on the currently specified principles of good urban design or even that there will continue to be a schedule specifying such principles (in order that they might then be cross referenced in the PDP which would be the obvious way to give substance and clarity to the relief NZIA sought). Accordingly, we recommend that Policy 3.2.3.1.2 be shifted into Chapter 4 and renumbered 4.2.2.5, only amended to commence it with a verb, so that it indicates more clearly the proposed course of action, as follows:

"Require larger scale development to be comprehensively designed with an integrated and sustainable approach to infrastructure, buildings, street, trail and open space design.".

- 991. The NZIA submission did, however, highlight the need for the District Plan to provide additional guidance in terms of identifying best practice design guidelines that should be employed. NZIA also reminded us that the Council is a signatory to the NZ Urban Design Protocols. We note also Council's own submission⁵⁶⁵ promoting development of a Residential Design Guide to help reinforce design expectations. As the Council submission noted, incorporation of a design guide may require a variation to the PDP and we note that a variation to include design guidelines for Arrowtown now forms part of the PDP. For our part, we think that there is value in such design guides and recommend that the Council progress development of design guides for the other urban areas of the District in order that they might be incorporated into the PDP by future variations/plan changes. If the Proposed RPS, when finalised, still has a schedule of good urban design principles, then obviously that schedule should be drawn on as the basis for such guidelines.
- 992. In the interim, Policy 3.2.3.1.3 has the potential to provide some guidance in this area. As notified, it read:

"Promote energy and water efficiency opportunities, waste reduction and sustainable building and subdivision design."

993. Aside from Submissions 806 and 807, seeking that all the policies under Objective 3.2.3.1 be deleted, there were no submissions seeking its amendment. Submission 806 queried, in the alternative, the effectiveness of all three policies and whether they might be better addressed within specific zones.

⁵⁶² Submissions 806 and 807

⁵⁶³ Submission 238: Opposed in FS1107, FS1157, FS1226, FS1234, FS1239, FS1241, FS1244, FS1248 and FS1249

⁵⁶⁴ Proposed RPS, Policy 4.5.1(g), cross referencing Schedule 5 to the Proposed RPS. See also Policy 4.5.3 encouraging the use of the specified good urban design principles more directly.

⁵⁶⁵ Submission 383

- 994. We take the view that while generally expressed, this particular policy does add value to implementation of the Chapter 4 objectives we have recommended. It is also consistent with Policies 4.5.4 and 4.5.5 of the Proposed RPS, encouraging use of low impact design principles and that subdivision and development be designed to reduce the effect of the region's colder climate. Given that no alternative wording has been suggested for its consideration, we recommend Policy 3.2.3.1.3 be shifted to Chapter 4 and renumbered 4.2.2.6, but otherwise not be amended.
- 995. We have already discussed a number of policies formerly located in Chapter 3 that, in our view, are more appropriately located in Chapter 4. At this point, we should discuss three further such policies. The first is Policy 3.2.6.2.3, which, as notified, read:

"Explore and encourage innovative approaches to design to provide access to affordable housing."

- 996. The only submissions specifically on this policy supported its continued inclusion. Once again though, this policy along with the balance of Section 3.2.6, is the subject of a more general submission seeking the deletion of the entire section, or a significant reduction in the number of objectives and policies⁵⁶⁶.
- 997. Mr Paetz recommended that the word "provide" be substituted by "help enable". The point of Mr Paetz's recommendation is to make the obvious point that design can only make a contribution to provision of affordable housing. We also note a theme of the NZIA submissions, reinforced when its representatives appeared before us, that affordable housing did not need to be, and should not be, of substandard quality. We accept that point also. With those qualifications, however, and with a little grammatical tweaking to make it read more easily, we consider that this is a policy that adds some value to the package of urban development policies we are considering.
- 998. In summary, we recommend that Policy 3.2.6.2.3 be shifted from Chapter 3 into this part of Chapter 4, renumbered 4.2.2.7, and be amended to read:

"Explore and encourage innovative approaches to design to assist provision of quality affordable housing."

999. The second policy notified in Chapter 3 that we consider is more appropriately located at this point of Chapter 4 is Policy 3.2.6.1.2. As notified, that policy read:

"In applying plan provisions, have regard to the extent to which minimum size, density, height, building coverage and other controls influence Residential Activity affordability."

- 1000. The only submission specifically on this policy⁵⁶⁷ sought addition of reference to utilisation of community land by the Council for housing development to deliver quality affordable housing.
- 1001. Mr Paetz did not recommend any amendment to this policy.
- 1002. We recognise that the NZIA submission makes some valid points. Reducing the cost of housing construction does not ensure the availability of affordable housing, and a focus solely on affordability may risk a series of low quality developments creating slum-like conditions. The

⁵⁶⁶ Submission 807

⁵⁶⁷ Submission 238: Opposed in FS1107, FS1157, FS1226, FS1234, FS1241, FS1242, FS1248 and FS1249

potential for affordability issues to be addressed by use of community land is, however, a matter for Council to consider under the Local Government Act. As regards the broader issues raised by NZIA, in terms of the functions of the territorial authority under this Act, and the role of the District Plan, we regard it as being important to have regard to the impact regulation has on affordability, while not losing sight of desirability of not allowing concerns about affordability to be used as an excuse to promote poor quality developments. Both considerations have to be balanced against one another. We recommend that this tension be captured in this context with appropriate policy wording.

- 1003. The NZIA submission referred to *'housing'* rather than *'residential activity'*. We view the former as identifying the subject matter more clearly and simply than the notified policy.
- 1004. Accordingly, we recommend that Policy 3.2.6.1.2 be shifted and relocated to this part of Chapter 4, renumbered 4.2.2.8 and amended to read:

"In applying plan provisions, have regard to the extent to which the minimum site size, density, height, building coverage and other quality controls have a disproportionate adverse effect on housing affordability."

1005. The third policy in Chapter 3 that we consider would add value if relocated into this context is Policy 3.2.6.4.1 which as notified, read:

"Ensure Council-led and private design and development of public spaces and built development maximises public safety by adopting "Crime Prevention Through Environmental Design."

- 1006. This policy was not the subject of any submission seeking its amendment and Mr Paetz did not recommend any amendment to it.
- 1007. Accordingly, we recommend that Policy 3.2.6.4.1 be relocated to this part of Chapter 4 and renumbered 4.2.2.9 but not otherwise amended.
- 1008. We have reviewed the other policies related to urban development that we have recommended be deleted from Chapter 3. The level of overlap if not duplication between the existing and amended policies we have recommended for Chapter 4 and the balance of deleted Chapter 3 policies means that we do not consider that they would add value in implementing our recommended Objectives 4.2.2A and 4.2.2B.
- 1009. We should, however, note submissions seeking recognition of the maintenance of the ability to view and appreciate the naturalness of the night sky and to avoid unnecessary light pollution in Chapter 3⁵⁶⁸. While we do not consider that this matter passes the rigorous requirement for inclusion in the overarching strategic chapter, we think this is matter that might appropriately be considered in the context of new urban development, as an aspect of maintaining and enhancing the environment. Clearly, protection of the night sky cannot be pressed too far the evidence for QAC emphasised the importance of navigation lights for its operations but the submission focussed on avoiding unnecessary light pollution, which we consider, strikes the right balance. In section 32 terms, it is the most appropriate way to achieve the relevant objective.

⁵⁶⁸ Submissions 340 and 568.

1010. Accordingly, we recommend a new policy be inserted into Chapter 4, renumbered 4.2.2.10, and worded as follows:

"Ensure lighting standards for urban development avoid unnecessary adverse effects on views of the night sky."

- 1011. The same point arises also in the rural environment, and so we address it also in our Chapter 6 report.
- 1012. Proposed Policy 4.2.3.3 as notified read:

"Low density development does not compromise opportunities for future urban development."

- 1013. The only submission specifically on this policy⁵⁶⁹ sought clarification as to how it would operate.
- 1014. Mr Paetz recommended that this policy be deleted in his Section 42A Report. Although Mr Paetz's report did not explain his reasoning, when we discussed it with him, he explained that where land has been zoned for a certain intensity he thought it problematic to allow subsequent reconsideration of that position, notwithstanding the apparent inefficiency in land use. Mr Paetz emphasised that it was important to recognise that within the defined UGBs, there is a variable demand for residential development. In his words, it is not all about high density.
- 1015. While Mr Paetz's recommendation could not be considered out of scope given more general submissions seeking deletion of the whole of Chapter 4, we consider that the policy does have a valid role in ensuring efficient use of the limited amount of land identified as appropriate for urban development. We agree with Mr Paetz that once low density development has occurred, it is problematic to impose intensification requirements. That is why, in fact, this policy is required, to ensure that where low density development occurs within UGBs, it is designed with an eye to subsequent potential infill development. The key aspects of design that determine the ability to accommodate infill development are the location of building platforms and the capacity of infrastructure (including roading), and we consider that these aspects should be referred to, to provide the clarification that NZIA seeks. Having said that, there is a practical limit to the extent future options can be preserved that needs to be acknowledged.
- 1016. In addition, as originally framed, the policy is expressed too broadly. It should apply only within UGBs, otherwise it might be read as constraining development of rural areas by reference to the demands of urban development that the PDP (as we recommend it be amended) seeks to avoid and that may well never occur.
- 1017. Lastly, the policy as notified was framed as an outcome/objective. It needs to start with a verb to state a course of action that will be followed.
- 1018. In summary, we recommend that Policy 4.2.3.3 be retained, renumbered 4.2.2.11, and clarified as sought by Submission 238 as follows:

⁵⁶⁹ Submission 238: Opposed in FS1107, FS1226, FS1234, FS1239, FS1241, FS1242, FS1248 and FS1249

"Ensure that the location of building platforms in areas of low density development within Urban Growth Boundaries and the capacity of infrastructure servicing such development do not unnecessarily compromise opportunities for future urban development."

1019. Following that theme, Policy 4.2.3.7 as notified read:

"The edges of Urban Growth Boundaries are managed to provide a sensitive transition to rural areas."

- 1020. This Policy attracted a number of submissions ranging from seeking its deletion⁵⁷⁰, support for the Policy as proposed⁵⁷¹, detailed amendments to more clearly identify what adverse effects are being managed at the interface of urban/rural areas⁵⁷², and lastly, seeking recognition that a sensitive transition may not be appropriate⁵⁷³. The last submission drew attention to experience of rural residential zoning being based around the edge of urban areas in this district, and then failing to withstand development pressure. This submission suggests that in many cases, a hard urban edge is a better and more defendable approach.
- 1021. Mr Paetz recommended that this policy be retained but qualified to make it clear that the desired transition be addressed within UGBs. That suggested amendment reflected the discussion we had with both Mr Paetz and with Mr Bird as to where the transition needed to occur. Both agreed that if one accepted the principle of UGBs, the desired transition should occur within those boundaries.
- 1022. We agree in principle with Mr Paetz's recommendation, largely for the practical reasons that Submission 836 draws attention to.
- 1023. We consider, however, that Submission 836 is correct in another respect. There are existing situations where it is impractical to contemplate a sensitive transition from urban to rural activities. Much of the existing urban area of inner Queenstown township is already built hard up to the UGB as it is, with the land (or water Lake Wakatipu is the boundary for much of the town) on the rural side of the boundary being classified as an ONL. That position is not going to change and nor should it in our view. The policy therefore has to accommodate the fact that there will not be a sensitive transition in all cases. On the other hand, further development of Wanaka township towards the Cardrona Valley invites an appropriate transition from urban to rural activities.
- 1024. Lastly, while we think that the changes sought in Submission 608 would put too much detail around this policy, we regard the word *'sensitive'* as somewhat problematic because of the lack of clarity as to what exactly it might mean in any given case.
- 1025. In summary, we recommend that Policy 4.2.3.7 be renumbered 4.2.2.12 and amended to read:

"Ensure that any transition to rural areas is contained within the relevant Urban Growth Boundary".

1026. Policy 4.2.3.8 as notified read:

⁵⁷⁰ Submission 238 and 807: Supported in FS1097; Opposed in FS1107, FS1226, FS1234, FS1239, FS1241, FS1242, FS1248 and FS1249

⁵⁷¹ Submission 600: Supported in FS1209: Opposed in FS1034

⁵⁷² Submission 608: Opposed in FS1034

⁵⁷³ Submission 836

"Land Use within the Air Noise Boundary or Outer Control Boundary of the Queenstown Airport is managed to prohibit or limit the establishment of Activities Sensitive to Aircraft Noise."

- 1027. Submissions on this policy ranged from supporting the policy in whole or in part⁵⁷⁴, seeking its deletion⁵⁷⁵ and seeking amendment to soften its effect⁵⁷⁶.
- 1028. We heard extensive evidence on the significance of Queenstown Airport, and on the terms of Plan Change 35 (to the ODP and that, as at the date of our hearing, it was nearing finalisation) that address management of reverse sensitivity effects on the airport. Mr Winchester submitted for the Council that while we are not bound by the outcome of the Plan Change 35 process, we should give it careful consideration given the amount of work that went into it and the very recent nature of the Environment Court's consideration of these issues. We agree with that submission.
- 1029. Mr Paetz recommended that this particular policy be deleted and replaced by more specific policies under the heading of Objective 4.2.4, which relates to urban growth within the Queenstown UGB. We agree that this is the more logical place to provide for reverse sensitivity issues associated with Queenstown Airport.
- 1030. Accordingly, we recommend that Policy 4.2.3.8 be deleted. We will return to Queenstown Airport Issues as part of our consideration of Objective 4.2.4 and the policies related to it.
- 1031. In summary, we consider that the policies we have recommended are the most appropriate way to implement Objectives 4.2.2A and 4.2.2B, given they will be supplemented by the area specific policies discussed below.

6.5. Area Specific Objectives and Policies – Sections 4.2.4 – 4.2.6

- 1032. As notified, Chapter 4 provided three objectives outlining the outcomes sought in Queenstown, Arrowtown and Wanaka respectively:
 - *"4.2.4 Manage the scale and location of urban growth in the Queenstown urban growth boundary;*
 - 4.2.5 Manage the scale and location of urban growth in the Arrowtown urban growth boundary;
 - 4.2.6 Manage the scale and location of urban growth in the Wanaka urban growth boundary."
- 1033. Many of the submissions on these objectives related to the location of the UGB in each case and have been considered in the appropriate mapping hearings. Submissions made on Objective 4.2.4 specifically sought that the first word be *'confine'* rather than *'manage'*⁵⁷⁷, its

⁵⁷⁴ Submissions 238, 271 and 433: Supported in FS1077, Opposed in FS1097, FS1107, FS1117, FS1226, FS1234, FS1239, FS1241, FS1242, FS1248 and FS1249

⁵⁷⁵ Submission 807

⁵⁷⁶ Submission 751: Supported in FS1061; Opposed in FS1061 and FS1340

⁵⁷⁷ Submission 238: Supported in FS1097 and FS1117; Opposed in FS1107, FS1226, FS1234, FS1239, FS1241, FS1242, FS1248 and FS1249

amendment to refer to the Queenstown urban area rather than the Queenstown UGB⁵⁷⁸ and the deletion of the objective (and the associated policies)⁵⁷⁹.

- 1034. A number of submissions on Objective 4.2.5 likewise focused on the location of the UGB and will need to be considered in the mapping hearings. We note specifically Submission 285 seeking that the UGB for Arrowtown (4.2.5.1), be deleted. Most other submissions supported retention of the objective in its current form.
- 1035. Submissions on Objective 4.2.6 followed a similar pattern. Submission 608 sought reference to the Wanaka urban area rather than the Wanaka UGB⁵⁸⁰.
- 1036. We note also the submission by that submitter that the diagrams identifying the UGBs for Wanaka and Queenstown should be deleted.
- 1037. Mr Paetz did not recommend any change to these three objectives.
- 1038. For our part, we regard these three objectives as adding no value to the PDP. Currently they are all framed as policies (courses of action) rather than objectives, but more importantly, they provide no clear outcome against which policies can be managed other than that there will be a UGB at each location; something which is not necessary given the terms of Objective 4.2.2 (renumbered 4.2.1).
- 1039. We recommend that these three objectives might appropriately be deleted.
- 1040. We also recommend acceptance of Submission 608, that the diagrams showing the UGBs should likewise be deleted. The diagrams are at too large a scale to be useful and merely duplicate the much more detailed and useful information provided by the planning maps. Although Submission 608 was limited to the Wanaka and Queenstown UGB diagrams, we recommend deletion of the Arrowtown diagram as well for consistency. As above, the diagram duplicates information on the planning maps and therefore falls within the category of duplication that the Real Journeys' submission sought to be removed.
- 1041. Policy 4.2.4.1 as notified read:

"Limit the spatial growth of Queenstown so that:

- a. The natural environment is protected from encroachment by urban development;
- b. Sprawling of residential suburbs into rural areas is avoided;
- c. Residential settlements become better connected through the coordinated delivery of infrastructure and community facilities;
- d. Transport networks are integrated and the viability of public and active transport is improved;
- e. The provision of infrastructure occurs in a logical and sequenced manner;
- *f.* The role of Queenstown Town Centre as a key tourism and employment hub is strengthened;
- g. The role of Frankton in providing local, commercial and industrial services is strengthened."
- 1042. That might be compared with the comparable policy for Arrowtown (4.2.5.1), which read:

⁵⁷⁸ Submission 608: Opposed in FS1034

⁵⁷⁹ Submission 807

⁵⁸⁰ Opposed in FS1034

"Limit the spatial growth of Arrowtown, so that:

- a. Adverse effects of development outside the Arrowtown urban growth boundary are avoided;
- b. The character and identity of the settlement, and its setting within the landscape is preserved or enhanced."
- 1043. Lastly, one might also have regard to Policy 4.2.6.1 which read:

"Limit the spatial growth of Wanaka so that:

- a. The rural character of key entrances to the town is retained and protected, as provided by the natural boundaries of the Clutha River and Cardrona River;
- b. A distinction between urban and rural areas is maintained to protect the quality and character of the environment and visual amenity;
- c. Ad hoc development of rural land is avoided;
- d. Outstanding Natural Landscapes and Outstanding Natural Features are protected from encroachment by urban development."
- 1044. The submissions specifically on Policy 4.2.4.1 included:
 - Support for the policy, with suggested changes to expand on the description of Queenstown Town Centre and to make additional reference to Frankton as a separate township with its own identity⁵⁸¹;
 - b. Amendment to refer to the outward expansion of the Queenstown urban area into the surrounding rural environment (rather than spatial growth), and to narrow reference to the natural environment⁵⁸²;
 - c. Amendment of the reference to infrastructure to focus on where the cost burden falls⁵⁸³;
 - d. Amendment to refer to integration of both land use and transport networks⁵⁸⁴;
 - e. Amendment to provide that development should enable the efficient use of public transport services⁵⁸⁵.
- 1045. Policy 4.2.5.1 is not the subject of any submission specifically seeking amendment to it.
- 1046. Policy 4.2.6.1 is the subject of submissions seeking that the reference to protection of ONLs and ONFs from encroachment by urban development is replaced by a focus on avoiding, remedying or mitigating the effects of urban development within those areas⁵⁸⁶, focusing the policy on outward expansion of the Wanaka urban area into the surrounding rural environment (rather than on spatial growth) and removal of reference to ad hoc development of rural land⁵⁸⁷.
- 1047. These specific submissions also need to be read against the background of more general submissions seeking that Chapter 4 be deleted in whole or in large part⁵⁸⁸.

⁵⁸¹ Submission 238: Supported in FS1097 and FS1117; Opposed in FS1107, FS1226, FS1234, FS1239, FS1241, FS1242, FS1248 and FS1249

⁵⁸² Submission 608: Opposed in FS1034

⁵⁸³ Submission 608: Opposed in FS1034

⁵⁸⁴ Submission 719: Supported in FS1079

⁵⁸⁵ Submission 798

⁵⁸⁶ Submission 378: Supported in FS1097; Opposed in FS1049 and FS1095

⁵⁸⁷ Submission 608; Opposed in FS1034

⁵⁸⁸ Submissions 414, 653, 807 842: Supported in FS1255; Opposed in FS1071

- 1048. The only amendment to these three policies Mr Paetz recommended was the addition of reference to integration of land use and transport networks in Policy 4.2.4.1, as sought in Submission 719.
- 1049. When he appeared before us, Mr Goldsmith⁵⁸⁹ critiqued these policies focussing on their largely generic nature and what he asserted to be a lack of evidence to support key points. He argued that the urban settlement patterns of Wanaka and the Wakatipu Basin were quite different and that the policies governing urban growth needed to reflect those differences.
- 1050. In relation to Wanaka, Mr Goldsmith argued that a more robust site specific policy regime would acknowledge and reference the extent of Wanaka Community Planning processes that has been undertaken identifying the actual threat of urban growth that Wanaka faces, identify any structural constraints relevant to a Wanaka UGB, reference any specific adjoining ONL that requires additional protection, identify the time period being planned for and identify intended or desirable limitations on extension of the Wanaka UGB during the identified planning period.
- 1051. His critique of Policy 4.2.4.1 argued there was a lack of evidence to support the different elements of policy, particularly those related to provision of infrastructure. He also drew attention to the apparent lack of connection between the last two bullet points (focussing on the role of Queenstown and Frankton respectively) on the location of a UGB.
- 1052. In relation to Policy 4.2.5.1, Mr Goldsmith queried what the first bullet point quoted above actually meant, but accepted that the second bullet point correctly identifies the real (and in his submission, probably the only) reason for the Arrowtown UGB.
- 1053. We note in passing that none of Mr Goldsmith's clients lodged submissions or further submissions on these policies. His argument in relation to them was presumably premised on the 'collective scope' argument provided, in particular, by general submissions seeking deletion of all of Chapter 4. For this reason, we have considered his submissions on their merits.
- 1054. We consider there is merit in some (but not all) of Mr Goldsmith's criticisms of Policies 4.2.4.1, 4.2.5.1 and 4.2.6.1. They do suffer from being excessively generic, and therefore provide little guidance as to the basis on which the existing UGBs have been determined or on which future plan changes considering amendment to the UGBs (or identification of new UGBs) might be undertaken.
- 1055. We also take the view that the area specific policies might be better compartmentalised into Wakatipu Basin specific policies and Upper Clutha Basin specific policies. This would have two benefits. The first is that while Arrowtown has discrete issues and a clear rationale for its UGB, that policy needs to be put in the context of the urban growth policies applied to the balance of the Wakatipu Basin. As Mr Goldsmith drew to our attention, the Arrowtown UGB does not purport to provide for the level of anticipated population growth that might occur in the absence of a UGB. Rather, the intention is that the UGBs provided in the balance of the Wakatipu Basin will meet the anticipated demand for housing across the Basin. Similarly, broadening the focus of what is currently Policy 4.2.6.1 is a necessary consequence of the

⁵⁸⁹ Initially in his capacity as counsel for Allenby Farms Limited (Submission 502) Crosshill Farm Limited (Submission 531) and Mt Cardrona Station Limited (Submission 407) and then as counsel for Ayrburn Farm Estate Limited (Submission 430), Bridesdale Farm Developments Limited (655), Shotover Country Limited (528) and Mt Cardrona Station Limited (Submission 407)

recommendation we have made that Lake Hawea Township should be defined by a UGB, given the interrelationship of the economy of that township and the Wanaka Township.

- 1056. To make that division clear, we recommend that appropriate headings be placed in this part of Chapter 4 to differentiate Wakatipu Basin specific policies from the Upper Clutha Basin specific policies.
- 1057. Turning to the content of the Wakatipu Basin-specific policies, we start with Arrowtown. Policy 4.2.5.1 seeks to avoid adverse effects of development outside the Arrowtown UGB. As Mr Goldsmith observed, this leaves it open to speculation as to what sort of adverse effects the policy is focussed on.
- 1058. In the context of defining a UGB, the adverse effects in question are those of uncontrolled urban sprawl. We think the policy should say that. The second limb of the policy, emphasising the desire to retain the character and identity of the Arrowtown settlement is clearly well accepted. We consider it might be stated more simply and clearly, but this is an issue of drafting rather than substance.
- 1059. Lastly, while we have recommended that the UGB diagrams be deleted, in favour of just relying on the planning maps to identify the location of UGBs, it would be helpful to the readers of Chapter 4 if they were directed to the District Plan maps to find the relevant UGB.
- 1060. We therefore recommend a cross reference be inserted in the policy.
- 1061. In summary, we recommend a new policy intended to state more clearly the course of action Policy 4.2.5.1 seeks to implement, worded as follows:

"Define the urban growth boundary for Arrowtown, as shown on the District Plan Maps, that preserves the existing character of Arrowtown and avoids urban sprawl into the adjacent rural areas."

- 1062. Turning to the balance of the Wakatipu Basin, it is apparent that the areas defined by UGBs are based on existing or consented areas of urban development. Policy 4.2.4.1's focus on avoidance of sprawling developments into rural areas is likewise an obvious issue.
- 1063. The existing focus on protecting the natural environment from encroachment by urban development needs clarification. In the context of the Wakatipu Basin, it is not all of the natural environment, but rather ONLs and ONFs that are the focus.
- 1064. Also, a key, but currently unacknowledged, rationale for the UGBs that have been defined, is making sufficient provision both within existing developed areas and future greenfield areas to accommodate predicted population increases over the planning period. As above, this is a key differentiating feature as between Arrowtown and the balance of the Wakatipu Basin. This is broader than just providing for sufficient areas of new housing to accommodate residential needs. The NPSUDC 2016 emphasises the need for a broader focus, including in particular, on working environments. Community well-being also requires provision of community (including recreation) facilities.
- 1065. We agree, however, with Mr Goldsmith's submission that policies seeking to recognise and protect the role of Queenstown and Frankton town centres are not relevant to the fixing of UGBs.

- 1066. Mr Goldsmith also argued that there was no evidence that infrastructure constraints were relevant to the fixing of UGBs. We have already noted⁵⁹⁰ that the answers Mr Glasner provided to our written questions tended to support that contention, but that his evidence also identified that the ability to identify where urban growth would occur (and when) is a key determinant in the efficient rollout of Council infrastructure. That evidence supports recognition of the desirability of a logical and sequenced provision of infrastructure as currently provided for in Policy 4.2.3.1⁵⁹¹. We agree with that position in principle, but we consider that the way it is framed needs to be reframed to recognise that while planning for urban growth can make the efficient provision of the infrastructure easier to accomplish, it cannot ensure that it occurs.
- 1067. The reference in the existing policy to coordination of infrastructure and community facilities (so as to promote better connected residential areas) raises the same issue.
- 1068. We recommend that these considerations be combined in a single policy linking the definition of UGBs in the Wakatipu Basin with enabling logical and sequenced provision both of infrastructure and community facilities.
- 1069. Lastly, although the emphasis given to integration of transport networks was supported by a number of submissions, the current pattern of urban development (and UGBs) in the balance of the Wakatipu Basin, with a series of geographically separated residential areas, does not lend itself to integrated transport planning. Nor is it obvious how UGBs would be relevant to achieving such integration, or to improving public and active transport viability, other than by precluding further sporadic development which in our view is better addressed more directly via other policies we have recommended (see Policies 4.2.1.2, 4.2.2.14 and 4.2.2.22).
- 1070. Similarly, while it is desirable that these separated residential settlements become better connected, the relevance of the UGBs to that outcome was not apparent to us.
- 1071. In summary, we recommend that the appropriate policy to implement the objectives in Chapter 3 and 4 related to urban development in the Wakatipu Basin other than Arrowtown is numbered 4.2.2.14 and reads as follows:

"Define the urban growth boundaries for the balance of the Wakatipu Basin, as shown on the District Plan Maps, that:

- a. are based on existing urbanised areas;
- b. provide sufficient areas of urban development and the potential intensification of existing urban areas to accommodate predicted visitor and resident population increases over the planning period;
- c. enable the logical and sequenced provision of infrastructure to and community facilities in new areas of urban development.
- d. avoid Outstanding Natural Features and Outstanding Natural Landscapes;
- e. avoid sprawling and sporadic urban development across rural areas of the Wakatipu Basin."
- 1072. Policy 4.2.4.2 as notified read:

⁵⁹⁰ See the Chapter 3 (Part B)section of our report at [555]

⁵⁹¹ We note that although Darby Planning LP (Submission 608) sought to amend that aspect of the Policy, Mr Ferguson giving evidence for the submitter noted his acceptance of Mr Glasner's evidence on this point.

"Ensure the development within the Queenstown Urban Growth Boundary:

- a. Provides a diverse supply of residential development to cater for the needs of residents and visitors;
- *b.* Provides increased density and locations close to key public transport routes and with convenient access to the Queenstown town centre;
- *c.* Provides an urban form that is sympathetic to the natural setting and enhances the quality of the built environment;
- d. Provides infill development as a means to address future housing demand;
- e. Provides a range of urban land uses that cater for the foreseeable needs of the community;
- *f.* Maximises the efficiency of the existing infrastructure networks and avoids expansion of networks before it is needed for urban development;
- g. Supports the co-ordinated planning for transport, public open space, walkways and cycleways and community facilities;
- h. Does not diminish the qualities of significant landscape features."
- 1073. Submissions on this policy were largely supportive, but seeking specific amendments:
 - a. To provide more emphasis on existing urban character and require that adverse effects of intensification be avoided, remedied or mitigated⁵⁹²;
 - b. To achieve a high quality urban environment responsive to the context of its surroundings, is respectful of view shafts, enhances and promotes Horne Creek and does not diminish the quality of other significant landscape features⁵⁹³;
 - c. To avoid reverse sensitivity effects on significant infrastructure⁵⁹⁴;
 - d. That refer to coordinated planning of education facilities⁵⁹⁵;
 - e. To delete reference to the UGB⁵⁹⁶;
 - f. To provide a more enabling approach to expansion of infrastructure networks⁵⁹⁷;
 - g. To add reference to wāhi tupuna⁵⁹⁸.
- 1074. The problem we have with Policy 4.2.4.2 is the extent of overlap and duplication with the policies in what is now Section 4.2.2. It also appears to us that Policy 4.2.4.2 over reaches in seeking to ensure a series of positive outcomes that at most, the District Plan can only encourage through an enabling zone and rule framework. From our perspective, the more general policies of what is now Section 4.2.2 better recognise the functions of the Council and the extent to which the District Plan can facilitate positive outcomes.
- 1075. We note also that the evidence of Mr Glasner did not support policies focussed on avoiding expansion of infrastructure networks within existing areas earmarked for urban development.
- 1076. In summary, we recommend that Policy 4.2.4.2 be deleted as not adding value to implementation of the relevant objectives (renumbered 4.2.2A and 4.2.2B).
- 1077. Policy 4.2.4.3 and 4.2.4.4 relate to Queenstown Airport issues. As notified, those policies read:

⁵⁹² Submission 208

⁵⁹³ Submission 238: Opposed in FS1107, FS1226, FS1234, FS1239, FS1241, FS1242, FS1248 and FS1249

⁵⁹⁴ Submissions 271 and 805: Supported in FS1097 and FS1117; Opposed in FS1079 and FS1211

⁵⁹⁵ Submission 524

⁵⁹⁶ Submission 608: Opposed in FS1034

⁵⁹⁷ Submission 635

⁵⁹⁸ Submission 810

- "4.2.4.3. Protect the Queenstown Airport from reverse sensitivity effects, and maintain residential amenity, through managing the effects of aircraft noise within critical listening environments or new or altered buildings within the Air, Noise, Boundary or Outer Control Boundary.
- 4.2.4.4 Manage the adverse effects of noise from Queenstown Airport by conditions in Designation 2 including the requirement for a Noise Management Plan and a Queenstown Airport Liaison Committee."
- 1078. We also recall that notified Policy 4.2.3.8 addressed Queenstown Airport related to noise issues and we have recommended that be addressed at this juncture.
- 1079. Submissions on these policies ranged from querying whether they were expressed too strongly in favour of the airport⁵⁹⁹, seeking that the effect of the policies be strengthened⁶⁰⁰, to seeking to differentiate existing residential areas from rural and industrial areas and to add a new objective and policies on the subject⁶⁰¹.
- 1080. These provisions were the subject of extensive evidence and submission. Representatives of QAC emphasised to us that the Environment Court has only just resolved the final form of Plan Change 35 addressing these issues (as at the conclusion of the Stream 1 hearing, there was one issue only outstanding⁶⁰²) and counsel argued that the PDP ought not to deviate substantively from the result of Plan Change 35. The planning evidence from both Mr Kyle and Ms O'Sullivan for QAC suggested that there were substantive differences in meaning and outcome between Plan Change 35 and the PDP, both as notified, and as recommended by Council staff in the Section 42A Report.
- 1081. While, as counsel for the Council noted in his submissions, we are not legally bound by the outcome of the Plan Change 35 process, there is obvious sense in our being guided by the Environment Court as to how best to deal with reverse sensitivity effects on the airport's operations in the absence of cogent evidence justifying an alternative approach. By contrast, Council staff appearing before us indicated that while they recommended changes from the wording of Plan Change 35, there was no intention for the end result to be substantively different. As already noted, we sought to reduce the issues in contention by directing expert caucusing.
- 1082. By the end of the hearing, Mr Paetz recommended a suite of objectives and policies addressing the issue and reflecting his discussions with the representatives of QAC and other stakeholders. The objectives recommended by Mr Paetz were in fact policies, not specifying an environmental outcome. We do not think objectives are necessary in this context given our recommendation that the objective governing urban development within UGBs is that it be integrated with provision and operation of infrastructure and services, of which Queenstown Airport is obviously one example.
- 1083. We accept, however, the policies that Mr Paetz recommended, renumbered 4.2.3.15-18 inclusive, with minor wording changes as follows:

⁵⁹⁹ Submission 238: Opposed in FS1077, FS1107, FS1226, FS1234, FS1239, FS1241, FS1242, FS1248 and FS1249

⁶⁰⁰ Submission 271: Opposed in FS1097,FS1117 and FS1270

⁶⁰¹ Submission 433: Supported in FS1077; Opposed in FS1097 and FS1117

⁶⁰² As at the date of our finalising this report, the Council's website noted that it was still under appeal.

"Ensure appropriate noise boundaries are established and maintained to enable operations at Queenstown Airport to continue and to expand over time.

Manage the adverse effects of noise from aircraft on any Activity Sensitive to Aircraft Noise within the airport noise boundaries while at the same time providing for the efficient operation of Queenstown Airport.

Protect the airport from reverse sensitivity effects of any Activity Sensitive to Aircraft Noise via a range of zoning methods.

Ensure that Critical Listening Environments of all new buildings and alterations and additions to existing buildings containing an Activity Sensitive to Aircraft Noise within the Queenstown Airport Air Noise Boundary or Outer Control Boundary are designed and built to achieve appropriate Indoor Design Sound Levels."

- 1084. Mr Paetz did not recommend retention of existing Policy 4.2.4.4. Although the policy does no more than record the terms of the QAC designation, we consider that it provides a useful role for stakeholders reading the provisions related to Queenstown Airport to highlight the relevance of those designation provisions. Accordingly, we recommend that it be renumbered 4.2.2.19, but otherwise be retained unamended.
- 1085. Policy 4.2.5.2 provides guidance as to the nature of development within the Arrowtown UGB. Unlike Policy 4.2.4.2, the policy is quite detailed as to what it is seeking to achieve and Arrowtown-specific.
- 1086. The only submission specifically on this policy sought reference to coordinated planning for transport, public open space, walkways and cycleways, and community and education facilities⁶⁰³.
- 1087. Mr Paetz did not recommend any amendment to this policy. Subsequent to the hearing, the Council resolved to amend this policy⁶⁰⁴ to update the reference to the Arrowtown Design Guidelines to reflect notification of revised Design Guidelines in 2016 (Variation 1 to the PDP) and the recommendations on that variation are set out in Report 9B⁶⁰⁵. We consider that as amended, this is an appropriate policy to assist implementation of recommended Objectives 4.2.2A and 4.2.2B, subject only to correction of a cross reference to the Rural General zone, renumbering it 4.2.2.20 and some minor drafting changes. We do not recommend the amendments sought in submission 524 which are generic in nature and would largely duplicate recommended Policy 4.2.2.2. As a result, the wording recommended is:

"Ensure that development within the Arrowtown Urban Growth Boundary provides:

- a. an urban form that is sympathetic to the character of Arrowtown, including its scale, density, layout and legibility, guided by the Arrowtown Design Guidelines 2016;
- b. opportunity for sensitively designed medium density infill development in a contained area closer to the town centre, so as to provide more housing diversity and choice and to help reduce future pressure for urban development adjacent or close to Arrowtown's Urban Growth Boundary;

⁶⁰³ Submission 524: Supported in FS1061

⁶⁰⁴ Pursuant to Clause 16(2)

⁶⁰⁵ Section 6.1 in that Report

- c. a designed urban edge with landscaped gateways that promote or enhance the containment of the town within the landscape, where the development abuts the urban boundary for Arrowtown;
- d. for Feehley's Hill and land along the margins of Bush Creek and the Arrow River to be retained as reserve areas as part of Arrowtown's recreation and amenity resource; and
- e. recognition of the importance of the open space pattern that is created by the interconnections between the golf courses and other Rural Zone land."
- 1088. We note in passing that if the changes proposed in the Stage 2 Variations remain substantively as at present, Policy 4.2.2.2(e) will require consequential amendment.
- 1089. Lastly, in relation to policies governing urban development in the Wakatipu Basin, we recommend a new policy be inserted to clarify the role of UGBs and the process for providing for additional urban development land.
- 1090. As will be seen shortly, notified Policy 4.2.6.2 provides such guidance for development of rural land outside of the Wanaka UGB. We consider that exactly the same considerations would apply to development of rural land outside the UGBs of the Wakatipu Basin.
- 1091. The need for such a policy is consequential on our recommendation that urban development outside of UGBs be avoided.
- 1092. We recommend that this issue be addressed by Policy 4.2.2.21, reading:

"Rural land outside of the Urban Growth Boundaries is not used for urban development until further investigations indicate that more land is needed to meet demand for urban development in the Wakatipu Basin and a change to the Plan amends the Urban Growth Boundary and zones additional land for urban development purposes."

- 1093. We regard this as largely implicit in the objectives and policies we have recommended as above, but for similar reasons to other policies, we feel that providing this guidance would assist stakeholders reading Chapter 4 as a standalone guide to urban-development.
- 1094. Turning to the Upper Clutha area, we accept Mr Goldsmith's submission that Policy 4.2.6.1 needs to be more closely directed towards the specific situation in Wanaka (and now Lake Hawea Township, given our recommendation that a UGB be defined for that township). We also accept that a key feature of the Upper Clutha Basin is that long standing strategic community planning processes, identifying the boundaries to both Wanaka and Lake Hawea Township, have occurred and have widespread community support. We note in passing that we do not accept the criticism of Mr Dan Wells giving planning evidence for Bridesdale Farm Developments Ltd and Winton Partners Funds Management (No 2) Ltd, regarding the efficacy of community based structure plans as an expression of local opinion.
- 1095. In the case of Wanaka, we also consider that specific reference should be made to the natural boundaries provided by the Clutha and Cardrona Rivers, and Mount Alpha. Policy 4.2.6.1 refers to the rural character of the key entrances provided by the two rivers. We think that Mr Goldsmith's critique of that particular provision is well founded but we also agree with him that these key natural features (along with Mount Alpha) do have an important role just not the role currently identified in the policy.

- 1096. As with Wakatipu Basin UGBs, it is clear that the existing UGB for Wanaka and that proposed by submitters for Lake Hawea are based on the existing urbanised area and are drawn with the intention of meeting anticipated population growth over the planning period. The policy should say that, and that the UGB has a role in avoiding sprawling and sporadic urban development across rural areas.
- 1097. In summary, we recommend the following policy, numbered 4.2.2.22, to replace existing Policy 4.2.6.1:

"Define the urban growth boundaries for Wanaka and Lake Hawea Township, as shown on the District Plan Maps, that:

- a. are based on existing urbanised areas;
- b. provide sufficient areas of urban development and the potential intensification of existing urban areas to accommodate the predicted visitor and resident population increases in the Upper Clutha Basin over the planning period;
- c. have community support as expressed through strategic community planning processes;
- d. utilise the Clutha and Cardrona Rivers and the lower slopes of Mount Alpha as natural boundaries to the growth of Wanaka; and
- e. avoid sprawling and sporadic urban development across the rural areas of the Upper Clutha Basin."
- 1098. Policy 4.2.6.2 contains provisions seeking to guide development within the Wanaka UGB. As with the comparable policy for Queenstown (4.2.4.2) the suggested policy largely duplicates the more general policies we have recommended in 4.2.2.1 4.2.2.12. Hence, while submissions specifically on this policy are largely supportive, we do not view it as adding any great value to implementation of recommended Objective 4.2.2. and recommend that it be deleted.
- 1099. Lastly, existing Policy 4.2.6.2 reads:

"Rural land outside of the urban growth boundaries is not developed until further investigations indicate that more land is needed to meet demand."

- 1100. Submissions vary from seeking that this aspect of the policy be expressed with greater finality (that rural land should not be developed irrespective of demand⁶⁰⁶) to submissions seeking that it be deleted⁶⁰⁷.
- 1101. We also bear in mind submissions seeking that the UGB should not be regarded as being set in stone⁶⁰⁸ and in the case of Wanaka should specifically identify the Outer Growth Boundary identified in the Wanaka 2020 structure plan process as the longer-term limit on urban sprawl⁶⁰⁹.
- 1102. We do not regard it as necessary to explicitly incorporate the Outer Growth Boundary at this time given the proposed recognition of the relevance of strategic community planning processes to fixing of the Wanaka UGB. We also consider that it is unrealistic to close the door on urban growth irrespective of demand in Wanaka. The situation is different to that in

⁶⁰⁶ Submission 69 and 795: Opposed in FS1012

⁶⁰⁷ Submission 608: Opposed in FS1034

⁶⁰⁸ Submission 335

⁶⁰⁹ Submission 773

Arrowtown, where a confined urban settlement pattern is sought to be preserved for reasons of urban character and the amenity that results from that character.

1103. Having said that, we regard it as important that the process by which the UGBs now being fixed might be changed should be clear. Accordingly, we recommend the same wording as for the comparable Wakatipu Basin Policy, numbered 4.2.2.23 and reading as follows:

"Rural land outside of the Urban Growth Boundaries is not used for urban development until further investigations indicate that more land is needed to meet demand for urban development in the Upper Clutha Basin and a change to the Plan amends the Urban Growth Boundary and zones additional land for urban development purposes."

1104. We consider that the area-specific policies we have recommended individually, and collectively with the policies in the balance of Section 4.2.2 ,are the most appropriate way to achieve Objectives 4.2.2A and 4.2.2B.

7. PART C - RECOMMENDATIONS

- 1105. We have set out in Appendix 1 the objectives and policies we are recommending for Chapter 4.
- 1106. We also draw the Council's attention to our recommendation⁶¹⁰ that it develop urban design guidelines for the balance of the Wakatipu Basin, Wanaka and Lake Hawea Township, drawing on any guidance in the Proposed RPS following resolution of the appeals on that document, and introduce those guidelines into the PDP by variation/plan change.

⁶¹⁰ At paragraph [985] above

LANDSCAPES AND RURAL CHARACTER



Values

The purpose of this chapter is to provide greater detail as to how the landscape, particularly outside urban settlements, will be managed in order to implement the strategic objectives and policies in Chapter 3. This chapter needs to be read with particular reference to the objectives in Chapter 3, which identify the outcomes the policies in this chapter are seeking to achieve. The relevant Chapter 3 objectives and policies are identified in brackets following each policy.

Landscapes have been categorised to provide greater certainty of their importance to the District, and to respond to regional policy and national legislation. Categorisations of landscapes will provide decision makers with a basis to consider the appropriateness of activities that have adverse effects on those landscapes.

6.2

The District's landscapes are of significant value to the people who live in, work in or visit the District. The District relies in a large part for its social and economic wellbeing on the quality of the landscape, open spaces and the natural and built environment. Those landscapes also have inherent values, particularly to tangata whenua.

The landscapes consist of a variety of landforms created by uplift and glaciations, which include mountains, ice-sculpted rock, scree slopes, moraine, fans, a variety of confined and braided river systems, valley floors and lake basins. These distinct landforms remain easily legible and strong features of the present landscape.

Indigenous vegetation also contributes to the quality of the District's landscapes. While much of the original vegetation has been modified, the colour and texture of indigenous vegetation within these landforms contribute to the distinctive identity of the District's landscapes.

The open character of rural land is a key element of the landscape character that can be vulnerable to degradation from subdivision, development and non-farming activities. The prevalence of large farms and landholdings contributes to the open space and rural working character of the landscape. The predominance of open space over housing and related domestic elements is a strong determinant of the character of the District's rural landscapes.

Some rural areas, particularly those closer to the Queenstown and Wanaka urban areas and within parts of the Wakatipu Basin, have an established pattern of housing on smaller landholdings. The landscape character of these areas has been modified by vehicle accesses, earthworks and vegetation planting for amenity, screening and shelter, which have reduced the open character exhibited by larger scale farming activities.

While acknowledging these rural areas have established rural living and development, and a substantial amount of further subdivision and development has already been approved in these areas, the landscape values of these areas are vulnerable to degradation from further subdivision and development. Areas where rural living development is at or is approaching the finite capacity of the landscape need to be identified if the District's distinctive rural landscape values are to be sustained. Areas where the landscape can accommodate sensitive and sympathetic rural living developments similarly need to be identified.

The lakes and rivers both on their own and, when viewed as part of the distinctive landscape, are a significant element of the national and international identity of the District and provide for a wide range of amenity and recreational opportunities. They are nationally and internationally recognised as part of the reason for the District's importance as a visitor destination, as well as one of the reasons for residents to belong to the area. Managing the landscape and recreational values on the surface of lakes and rivers is an important District Plan function.

Landscapes have been categorised into three classifications within the Rural Zone. These are Outstanding Natural Landscapes (ONL) and Outstanding Natural Features (ONF), where their use, development and protection are a matter of national importance under Section 6 of the RMA. The Rural Landscapes (RLC) makes up the remaining Rural Zoned land and has varying types of landscape character and amenity values. Specific policy and assessment matters are provided to manage the potential effects of subdivision and development in these locations ¹.

6.3 Policies

Rural Landscape Categorisation

- 6.3.1 Classify the Rural Zoned landscapes in the District as:
 - a. Outstanding Natural Feature (ONF);
 - b. Outstanding Natural Landscape (ONL);
 - c. Rural Character Landscape (RCL) (3.2.5.1, 3.2.5.2, 3.3.29, 3.3.31).
- 6.3.2 Exclude identified Ski Area Sub-Zones and the area of the Frankton Arm located to the east of the Outstanding Natural Landscape line as shown on the District Plan maps from the Outstanding Natural Feature, Outstanding Natural Landscape and Rural Character Landscape categories applied to the balance of the Rural Zone and from the policies of this chapter related to those categories. (3.2.1.1, 3.4.4.4, 3.3.21).
- 6.3.3 Provide a separate regulatory regime for the Gibbston Valley (identified as the Gibbston Character Zone), Rural Residential Zone, Rural Lifestyle Zone and the Special Zones within which the Outstanding Natural Feature, Outstanding Natural Landscape and Rural Character Landscape categories and the policies of this chapter related to those categories do not apply unless otherwise stated. (3.2.1.1, 3.2.1.7, 3.2.1.8, 3.2.5.2, 3.3.20-24, 3.3.32).

Managing Activities in the Rural Zone, the Gibbston Character Zone, the Rural Residential Zone and the Rural Lifestyle Zone

- 6.3.4 Avoid urban development and subdivision to urban densities in the rural zones. (3.2.2.1, 3.2.5.1, 3.2.5.2, 3.3.13-15, 3.3.23, 3.3.30, 3.3.32).
- 6.3.5 Ensure that the location and direction of lights does not cause excessive glare and avoids unnecessary degradation of views of the night sky and of landscape character, including of the sense of remoteness where it is an important part of that character. (3.2.5.1, 3.2.5.2, 3.3.19, 3.3.20, 3.3.30, 3.3.32).
- 6.3.6 Ensure the District's distinctive landscapes are not degraded by production forestry planting and harvesting activities. (3.2.1.8, 3.2.5.1, 3.2.5.2, 3.3.19, 3.3.29, 3.3.31).
- 6.3.7 Enable continuation of the contribution low-intensity pastoral farming on large landholdings makes to the District's landscape character. (3.2.1.7, 3.2.5.1, 3.2.5.2, 3.3.20).

- 6.3.8 Avoid indigenous vegetation clearance where it would significantly degrade the visual character and qualities of the District's distinctive landscapes. (3.2.1.8, 3.2.5.1, 3.2.5.2, 3.3.19, 3.3.30, 3.3.32).
- 6.3.9 Encourage subdivision and development proposals to promote indigenous biodiversity protection and regeneration where the landscape and nature conservation values would be maintained or enhanced, particularly where the subdivision or development constitutes a change in the intensity in the land use or the retirement of productive farm land. (3.2.1.7, 3.2.4.1, 3.2.5.1, 3.2.5.2, 3.3.19, 3.3.20, 3.3.30, 3.3.32).
- 6.3.10 Ensure that subdivision and development in the Outstanding Natural Landscapes and Rural Character Landscapes adjacent to Outstanding Natural Features does not have more than minor adverse effects on the landscape quality, character and visual amenity of the relevant Outstanding Natural Feature(s). (3.2.5.1, 3.3.30).
- 6.3.11 Encourage any landscaping to be ecologically viable and consistent with the established character of the area. (3.2.1.8, 3.2.5.1, 3.2.5.2, 3.3.30, 3.3.32).

Managing Activities in Outstanding Natural Landscapes and on Outstanding Natural Features

6.3.12	Recognise that subdivision and development is inappropriate in almost all locations in Outstanding Natural Landscapes and on Outstanding Natural Features, meaning successful applications will be exceptional cases where the landscape or feature can absorb the change and where the buildings and structures and associated roading and boundary changes will be reasonably difficult to see from beyond the boundary of the site the subject of application. (3.2.1.1, 3.2.5.1, 3.3.21, 3.3.30).
6.3.13	Ensure that the protection of Outstanding Natural Features and Outstanding Natural Landscapes includes recognition of any values relating to cultural and historic elements, geological features and matters of cultural and spiritual value to tangata whenua, including töpuni and wahi tūpuna. (3.2.3.1, 3.2.5.1, 3.2.7.1, 3.3.16, 3.3.30, 3.3.33 - 35, Chapter 5).
6.3.14	Recognise that large parts of the District's Outstanding Natural Landscapes include working farms and accept that viable farming involves activities that may modify the landscape, providing the quality and character of the Outstanding Natural Landscape is not adversely affected. (3.2.1.7, 3.2.1.8, 3.2.4.1, 3.2.5.1, 3.3.20, 3.3.30).
6.3.15	The landscape character and amenity values of Outstanding Natural Landscapes are a significant intrinsic, economic and recreational resource, such that new large scale renewable electricity generation or new large scale mineral extraction development proposals are not likely to be compatible with them. (3.2.5.1, 3.3.25, 3.3.30).
6.3.16	Maintain the open landscape character of Outstanding Natural Features and Outstanding Natural Landscapes where it is open at present. (3.2.1.7, 3.2.1.8, 3.2.4.1, 3.2.5.1, 3.3.20-21, 3.3.30).
6.3.17	Locate, design, operate and maintain regionally significant infrastructure so as to seek to avoid adverse effects on Outstanding Natural Landscapes and Outstanding Natural Features, while acknowledging that location constraints and/or the nature of the infrastructure may mean that this is not possible in all cases. (3.2.1.9, 3.2.5.1, 3.3.25, 3.3.30).
6.3.18	In cases where it is demonstrated that regionally significant infrastructure cannot avoid adverse effects on Outstanding Natural Landscapes and Outstanding Natural Features, avoid significant adverse effects and minimise other adverse effects on those landscapes and features. (3.2.1.9, 3.2.5.1, 3.3.25, 3.3.30).

Managing Activities in Rural Character Landscapes

- 6.3.19 Recognise that subdivision and development is unsuitable in many locations in Rural Character Landscapes and successful applications will need to be, on balance, consistent with the objectives and policies of the Plan. (3.2.1.1, 3.2.1.7, 3.2.5.2, 3.3.20-24, 3.3.32).
- 6.3.20 Encourage plan changes applying Rural Lifestyle and Rural Residential Zones to land as the appropriate planning mechanism to provide for any new rural lifestyle and rural residential developments in preference to ad-hoc subdivision and development and ensure these zones are located in areas where the landscape can accommodate the change. (3.2.1.8, 3.2.5.2, 3.3.22, 3.3.24, 3.3.32).
- 6.3.21 Require that proposals for subdivision or development for rural living in the Rural Zone take into account existing and consented subdivision or development in assessing the potential for adverse cumulative effects. (3.2.1.8, 3.2.5.2, 3.3.23, 3.3.32).
- 6.3.22 Have particular regard to the potential adverse effects on landscape character and visual amenity values where further subdivision and development would constitute sprawl along roads. (3.2.1.1, 3.2.1.7, 3.2.5.2, 3.3.21, 3.3.24-25, 3.3.32).
- 6.3.23 Ensure incremental changes from subdivision and development do not degrade landscape quality or character, or important views as a result of activities associated with mitigation of the visual effects of proposed development such as screen planting, mounding and earthworks. (3.2.1.1, 3.2.1.8, 3.2.5.2, 3.3.21, 3.3.24, 3.3.32).
- 6.3.24 Locate, design, operate and maintain regionally significant infrastructure so as to seek to avoid significant adverse effects on the character of the landscape, while acknowledging that location constraints and/or the nature of the infrastructure may mean that this is not possible in all cases. (3.2.1.9, 3.2.5.2, 3.3.25, 3.3.32).
- 6.3.25 In cases where it is demonstrated that regionally significant infrastructure cannot avoid significant adverse effects on the character of the landscape, such adverse effects shall be minimised. (3.2.1.9, 3.2.5.2, 3.3.25, 3.3.22).
- 6.3.26 Avoid adverse effects on visual amenity from subdivision, use and development that:
 - a. is highly visible from public places and other places which are frequented by members of the public generally (except any trail as defined in this Plan); or
 - b. forms the foreground for an Outstanding Natural Landscape or Outstanding Natural Feature when viewed from public roads. (3.2.1.1, 3.2.1.8, 3.2.5.1, 3.2.5.2, 3.3.20-21, 3.3.24-25, 3.3.30, 3.3.32).
- 6.3.27 In the Wakatipu Basin, avoid planting and screening, particularly along roads and boundaries that would degrade openness where such openness is an important part of its landscape quality or character. (3.2.1.1, 3.2.1.8, 3.2.5.2, 3.3.20-21, 3.3.24-25, 3.3.32).
- 6.3.28 In the Upper Clutha Basin, have regard to the adverse effects from subdivision and development on the open landscape character where it is open at present. (3.2.1.1, 3.2.1.8, 3.2.5.2, 3.3.20-21, 3.3.24-26, 3.3.32).
- 6.3.29 Encourage development to utilise shared accesses and infrastructure, and to locate within the parts of the site where it will minimise disruption to natural landforms and to rural character. (3.2.1.1, 3.2.1.8, 3.3.21, 3.3.24, 3.3.32).

Managing Activities on Lakes and Rivers

- 6.3.30 Control the location, intensity and scale of buildings, jetties, moorings and infrastructure on the surface and margins of water bodies and ensure these structures maintain or enhance landscape quality and character, and amenity values. (3.2.1.1, 3.2.4.1, 3.2.4.3, 3.2.5.1, 3.2.5.2, 3.3.19, 3.3.21, 3.3.26, 3.3.30, 3.3.32).
- 6.3.31 Recognise the character of the Frankton Arm including the established jetties and provide for these on the basis that the visual qualities of the District's distinctive landscapes are maintained and enhanced. (3.2.4.3, 3.2.5.1, 3.3.30).
- 6.3.32 Recognise the urban character of Queenstown Bay and provide for structures and facilities providing they protect, maintain or enhance the appreciation of the District's distinctive landscapes. (3.2.1.1, 3.2.4.1, 3.2.4.4, 3.2.5.1, 3.2.5.2, 3.3.19, 3.3.21, 3.3.30, 3.3.32).
- 6.3.33 Provide for appropriate commercial and recreational activities on the surface of water bodies that do not involve construction of new structures. (3.2.1.1, 3.2.4.4, 3.2.5.1, 3.2.5.2, 3.3.21, 3.3.30, 3.3.32).

6.4 Rules

- 6.4.1 The Landscape Chapter and Strategic Direction Chapter's objectives and policies are relevant and applicable in all zones where landscape values are at issue.
 6.4.2 The landscape assessment matters do not apply to the following within the Rural Zone:
 - a. ski Area Activities within the Ski Area Sub Zones.;
 - b. the area of the Frankton Arm located to the east of the Outstanding Natural Landscape line as shown on the District Plan maps;
 - c. the Gibbston Character Zone;
 - d. the Rural Lifestyle Zone;
 - e. the Rural Residential Zone¹.

¹. Greyed out text indicates the provision is subject to variation and is therefore is not part of the Hearing Panel's recommendations.

QUEENSTOWN LAKES DISTRICT COUNCIL

Hearing of Submissions on Proposed District Plan Report 3 Report and Recommendations of Independent Commissioners Regarding Chapter 3, Chapter 4 and Chapter 6

> <u>Commissioners</u> Denis Nugent (Chair) Lyal Cocks Cath Gilmour Trevor Robinson Mark St Clair

PART D - CHAPTER 6

8. OVERVIEW

- 1107. The purpose of this chapter is to recognise the landscape as a significant resource to the District which requires protection from inappropriate activities that could degrade its qualities, character and values. General submissions on Chapter 6 included requests that the entire chapter, or alternatively the objectives and policies in the chapter, be deleted and either replaced with the provisions already in section 4.2 of the ODP or unspecified elements thereof⁶¹¹.
- 1108. Some of these submissions made quite specific suggestions as to desired amendments to the existing section 4.2 of the ODP. Others were more generalised. A variation was in submissions such as submissions 693⁶¹² and 702 asking that Chapter 6 be deleted, and parts amalgamated with the Rural Chapter Section.
- 1109. Collectively, these submissions provide a broad jurisdiction to amend Chapter 6.
- 1110. We have addressed at some length in the context of our discussion of submissions on Chapter 3 whether it is appropriate to revert to the approach taken in the ODP to landscape management and have concluded that while a number of aspects of the ODP remain both relevant and of considerable assistance, the changed circumstances some 17 years after the initial key decision of the Environment Court on the form of the ODP⁶¹³ mean that a more strategic, directive approach is required. The commentary provided by Mr Barr in his Section 42A Report on Chapter 6 provides additional support for this view.
- 1111. Accordingly, we do not recommend wholesale changes to Chapter 6 to bring it into line with the ODP. Nor do we recommend it be amalgamated into the rural chapters. We consider it provides valuable strategic direction, consistent with the general structure of the PDP, with separate 'strategic' chapters. At an overview level, though, we recommend that the title of the chapter be amended to "Landscapes and Rural Character" to more correctly describe its subject matter. We regard this as a minor non-substantive change.
- 1112. Another theme of submissions on landscape issues was that the PDP's provisions were too protective of landscape values and existing activities that contribute to those values⁶¹⁴. In his evidence, Mr Jeff Brown put to us the proposition that growth will inevitably affect landscape values, that this needed to be accepted and that the focus of PDP needed to be on appropriate management of those effects⁶¹⁵. Counsel for Skyline Enterprises Ltd and others, Ms Robb, put a similar proposition to us, submitting⁶¹⁶:

 ⁶¹¹ Submissions 145, 632, 636, 643, 669, 688, 693, 702: Opposed in FS1097, FS1162, FS1254 and FS1313
 ⁶¹² Supported in FS1097

⁶¹³ C180/99

⁶¹⁴ See e.g. Submission 806

⁶¹⁵ J Brown, EiC at [2.2]

 ⁶¹⁶ Summary of legal submissions for Skyline Enterprises Ltd, Totally Tourism Ltd, Barnhill Corporate
 Trustee Ltd, DE, ME Burn and LA Green, AK and RB Robins and Robins Farm Ltd and Slopehill JV at 6.1. 6.3

"The regime does not recognise the fundamental need for development to accommodate inevitable growth (both in the tourism and living sectors) or that certain development will contribute to people and communities' appreciation of the District.

The assumption to be gained from the PDP is that Council is trying to protect rural areas from any development (other than productive rural activity) when in fact that is not what the PDP should be striving to achieve, at all.

Overall the PDP does not strike an appropriate balance between the protection, use and development of all resources. Accordingly, it is not the most appropriate regime to achieve the purpose of the Act."

- 1113. Such submissions raise questions of the extent to which the PDP can and should provide for growth.
- 1114. We posed the question to Ms Black, who gave evidence on behalf of Real Journeys Ltd, whether it might be time to put out the "full up" sign at the entrance to Queenstown, rather than seek to cater for an ever-expanding influx of visitors to the District. Her initial reaction was one of surprise that one could contemplate such a position. Having reflected on the point, she suggested that it was very difficult to stop development. She drew our attention to the economic benefits to other districts from the number of visitors drawn to Queenstown and Wanaka, and also to the national objectives of the tourism industry.
- 1115. All of these matters are worthy of note, but Ms Black accepted also that there is a risk of too much development in the District *'killing the golden goose'*. Ms Black's opinion might also be contrasted with the view expressed by Mr Goldsmith⁶¹⁷ that Queenstown can't just keep growing.
- 1116. Overlaid on these considerations is now the NPSUDC 2016 which aims "to ensure that planning decisions enable the supply of housing needed to meet demand" while not anticipating "development occurring with disregard to its effect"⁶¹⁸.
- 1117. Ultimately, it is about arriving at the best balance we can between the use, development and protection of the District's natural and physical resources⁶¹⁹, while complying with the legal obligations the Act imposes.
- 1118. We have not considered submissions⁶²⁰ that although nominally on Chapter 6, in fact raise issues outside the Council's jurisdiction.
- 1119. Lastly, we note that our consideration of submissions on Chapter 6 needs to take into account the variation of some of its provisions notified on 23 November 2017. At a purely practical level, to the extent that the Stage 2 Variations delete or amend parts of Chapter 6, we do not need to make recommendations on those parts and existing submissions on them have been automatically transferred to the variation hearing process, by virtue of Clause 16B(1) of the First Schedule to the Act.

⁶¹⁷ When giving submissions for Ayrburn Farms Ltd, Bridesdale Farm Ltd, Shotover Country Ltd and Mt Cardrona Station Ltd

⁶¹⁸ NPSUDC 2016 Forward at pages 3 and 4

⁶¹⁹ Noting that that was how Ms Robb concluded her submissions – putting her position in terms of how the PDP had struck that balance.

⁶²⁰ See Submission 380

1120. Our recommended version of Chapter 6 in Appendix 1 therefore shows the provisions of the notified Chapter the subject of the Stage 2 Variation greyed out, to differentiate them from the provisions we recommend.

8.1. Section 6.1 - Purpose

- 1121. This section provides a general outline of the Purpose of the chapter as whole.
- 1122. The only submission seeking specific amendments to it was that of NZIA⁶²¹ seeking that it also refer to urban landscapes.
- 1123. Mr Barr recommended only drafting changes in his Section 42A Report.
- 1124. The primary focus of Chapter 6 is on rural landscapes, and the visual amenity issues in urban areas are dealt with in Chapter 4, and the more detailed provisions of Part Three of the PDP. However, Chapter 6 is not solely on rural landscapes and we accept that some amendment to the Statement of Purpose in Section 6.1 is appropriate to recognise that.
- 1125. In addition, submissions on Chapter 3 discussed above⁶²² sought greater guidance on the relationship between Chapter 3 and the balance of the PDP. We have recommended an amendment to Section 3.1 to provide such guidance. As a consequential measure, we recommend that parallel changes should be made to Section 6.1.
- 1126. Lastly, the second paragraph of Section 6.1 requires amendment in various respects:
 - a. It is something of an overstatement to say categorisation of landscapes will provide certainty of their importance to the District. We recommend inserting the word "greater" to make it clear that this is an issue of degree;
 - b. The reference to regional legislation needs to be corrected. The relevant instruments are Regional Policy Statements;
 - c. Saying that categorisation of landscapes has been undertaken "to align with" regional [policy] and national legislation is somewhat misleading. Certainly, categorisation of landscapes aligns with the Proposed RPS, but it would be more correct to say that categorisation of landscapes "responds to" regional policy and national legislation;
 - d. The reference to the RMA at the end of the second paragraph appears an unnecessary duplication, as well as lacking clarity. Given the specific reference to ONLs and ONFs, this is shorthand for consideration of adverse effects.
- 1127. In summary, we recommend that the Statement of Purpose be amended to read as:

"The purpose of this chapter is to provide greater detail as to how the landscape, particularly outside urban settlements, will be managed in order to implement the strategic objectives and policies in Chapter 3. It needs to be read with particular reference to the objectives in Chapter 3, which identify the outcomes the policies in this chapter are seeking to achieve.

Landscapes have been categorised to provide greater certainty of their importance to the District, and to respond to regional policy and national legislation. Categorisations of landscapes will provide decision makers with a basis to consider the appropriateness of activities that have adverse effects on those landscapes."

⁶²¹ Submission 238: Opposed in FS1107, FS1226, FS1234, FS1239, FS1241, FS1242, FS1248 and FS1249

⁶²² Submissions 179, 191, 781: Supported in FS1121; Opposed in FS1132

8.2. Section 6.2 - Values

- 1128. Section 6.2 contains a general discussion of landscape values that provide the background to the objectives and policies that follow in the balance of the chapter.
- 1129. Submissions on Section 6.2 include:
 - a. Requesting that it be more descriptive and acknowledge the inherent values of the District's rural landscapes, especially ONLs and ONFs⁶²³;
 - b. Requesting it acknowledge urban landscapes and their values, and that references to farmland, farms and farming activities be amended⁶²⁴;
 - c. Requesting it acknowledge the role of infrastructure and the locational constraints that activity has⁶²⁵;
 - d. Requesting that it note the form of landscape Council wishes to retain and plan for a variety of future housing in both urban and rural areas⁶²⁶;
 - e. Requesting it acknowledge the appropriateness of rural living, subject to specified preconditions⁶²⁷;
 - f. Requesting insertion of a broader acknowledgement of activities that might be enabled in rural locations⁶²⁸;
 - g. Support for its current text⁶²⁹ or its intent⁶³⁰.
- 1130. Mr Barr recommended an amendment to the text to acknowledge that there is some, albeit limited, capacity for rural living in appropriate locations in rural areas, but otherwise recommends only minor drafting changes.
- 1131. We also record that the Stage 2 Variations delete the final (eighth) paragraph of the notified Section 6.2. Our recommended version of Chapter 6 accordingly shows that paragraph as greyed out, and we have not addressed submissions on it.
- 1132. We accept NZIA's request that reference in the fourth paragraph to productive farmland be amended to "*rural land*". While Dr Marion Read noted in her evidence the relationship of farming to rural character, its open character is not related to the productivity of the land. Otherwise, we do not recommend acceptance of the NZIA submissions, reflecting the fact that the primary focus of the chapter is on rural landscapes.
- 1133. We agree with Mr Barr that some acknowledgement of rural living is required. We take the view, however, that the amendments to the sixth paragraph of Section 6.2 need to be a little more extensive than Mr Barr suggests. If the discussion is going to acknowledge that rural living is appropriate in some locations, it needs to provide greater guidance as to where those locations might be (and equally where the locations are where such development would not be appropriate). We do not consider that the broader acknowledgement requested in submission 608 is required in an introductory discussion.

⁶²⁸ Submission 608: Supported in FS1097, FS1154 and FS1158; Opposed in FS1034

⁶²³ Submission 110: Opposed in FS1097

⁶²⁴ Submission 238: Opposed in FS1107, FS1226, FS1234, FS1238, FS1241, FS1242, FS1248, FS1249 and FS1255

⁶²⁵ Submissions 251, 433, 805: Supported in FS1077, FS1092, FS1097, FS1115 and FS1117

⁶²⁶ Submission 442

⁶²⁷ Submissions 375, 430, 437, 456: Supported in FS1097; Opposed in FS1084, FS1087, FS1160 and FS1282

⁶²⁹ Submission 600: Opposed in FS1034

⁶³⁰ Submission 755

- 1134. Similarly, we do not recommend that specific reference be made to infrastructure requirements in this context. While these issues are important and need to be addressed in the policies of Chapter 6, this introductory discussion does not purport to discuss every matter addressed in the substantive provisions that follow, nor need it to do so.
- 1135. We acknowledge that landscapes have inherent values, and agree that such values might be acknowledged.
- 1136. Other submissions are expressed too generally for us to base substantive amendments on.
- 1137. The first paragraph of Section 6.2 uses the term '*environmental image*'. The same term was used in Section 4.1 and we have recommended that *"the natural and built environment"* be substituted in that context. For consistency, the same amendment should be made in this context.
- 1138. The fifth paragraph refers to rural areas closer to Queenstown and Wanaka town centres as having particular characteristics. It would be more accurate to refer to rural areas closer to Queenstown and Wanaka urban areas.
- 1139. In summary, we recommend the following changes to Section 6.2:
 - a. Substitute *"the natural and built environment"* for *"environmental image"* at the end of the first paragraph and add a further sentence:

"Those landscapes also have inherent values, particularly to tangata whenua."

- b. Substitute "rural land" for "productive farmland" in the first line of the fourth paragraph;
- c. Substitute reference to "urban areas" for "town centres" in the fifth paragraph;
- d. Amend the sixth paragraph to read as follows:

"While acknowledging these areas have established rural living and development, and a substantial amount of further subdivision and development has already been approved in these areas, the landscape values of these areas are vulnerable to degradation from further subdivision and development. Areas where rural living development is at or approaching the finite capacity of the landscape need to be identified if the District's distinctive rural landscape values are to be sustained. Areas where the landscape can accommodate sensitive and sympathetic rural living developments similarly need to be identified."

8.3. Section 6 Objectives

- 1140. A number of submissions have been made on the objectives of Chapter 6. Mr Barr recommended one objective be deleted and that amendments be made to the balance. We have taken a broader view of the matter.
- 1141. The objectives all overlap with the objectives of Chapter 3, insofar as the latter address landscape values and rural character. The submissions on the objectives, if accepted, would not materially alter this position⁶³¹. The Chapter 3 objectives already specify the desired end result and our view is that Chapter 6 need only specify additional policies to assist achievement of those broad objectives.

⁶³¹ Many submissions, if accepted, would make the objectives inconsistent with the direction provided in Chapter 3, or alternatively would make them generalised to the point where they provide no meaningful assistance in achieving the purpose of the Act.

- 1142. In summary, therefore, to avoid duplication⁶³² we recommend deletion of all of the objectives in Chapter 6 as being the most appropriate way to achieve the purpose of the Act, as it relates to landscape and rural character.
- 1143. We have generally classified the many submissions seeking to soften the effects of the objectives as notified in a multitude of different ways as 'Accepted in Part'.
- 1144. Some submitters have sought additional objectives be inserted into Chapter 6. In particular, NZIA⁶³³ requests addition of a new objective framed:

"Recognise the importance of high quality town centre landscapes within the District's natural landscape."

- 1145. We do not recommend that this objective be inserted for the following reasons:
 - a. It is not framed as an objective (an environmental end point) and it is difficult to discern how it could be redrafted in order to do so.
 - b. The urban areas of the District are too small to constitute a landscape in their own right⁶³⁴.
 - c. As above, the principal focus of Chapter 6 is on rural landscapes.
- 1146. None of the other objectives suggested appeared to us to add value against the background of the provisions recommended in Chapter 3.

8.4. Policies – Categorising Rural Landscapes

- 1147. As notified, Policies 6.3.1.1.and 6.3.1.2 provided for identification of ONLs and ONFs on the planning maps and classification of Rural Zoned landscapes as ONL, ONF and Rural Landscape Classification.
- 1148. The only submissions specifically seeking changes to them, sought their deletion⁶³⁵, identification of the balance of rural landscapes on the planning maps⁶³⁶ and a change in the label for those rural landscapes⁶³⁷.
- 1149. Policy 6.3.1.1 duplicated recommended Policy 3.3.29 and accordingly, we recommend that it be deleted.
- 1150. As regards Policy 6.3.1.2, the notified version of Chapter 6 has a number of other provisions relating to the landscape classifications: Policy 6.3.8.3 and 6.3.8.4 together with Rules 6.4.1.2-4. It is appropriate that those provisions be considered here, subject to the effect of the Stage 2 Variations.
- 1151. As notified, Policy 6.3.8.3 read:

⁶³² Consistent with Real Journeys Limited's submission (Submission 621)

⁶³³ Submission 238: Supported in FS1097; Opposed in FS1107, FS1226, FS1234, FS1239, FS1241, FS1242, FS1248 and FS1249

⁶³⁴ See the discussion for example in *Lakes District Rural Landowners Society Inc and Ors v Queenstown Lakes District Council* C75/2001 at paragraph 7 on the need for a '*landscape*' to meet a minimum areal requirement.

⁶³⁵ Submission 806

⁶³⁶ Submission 761

⁶³⁷ Submissions 375 and 456: Opposed in FS1282

"Exclude identified Ski Area Sub-Zones from the landscape categories and full assessment of the landscape provisions while controlling the impact of the ski field structures and activities on the wider environment."

1152. Policy 6.3.8.4 read:

"Provide a separate regulatory regime for the Gibbston Valley, identified as the Gibbston Character Zone, in recognition of its contribution to tourism and viticulture while controlling the impact of buildings, earthworks and non-viticulture related activities on the wider environment."

- 1153. Lastly, Rules 6.4.1.2-4 read:
 - *"6.4.1.2 The landscape categories apply only to the Rural Zone. The Landscape Chapter and Strategic Directions Chapter's objectives and policies are relevant and applicable in all zones where landscape values are in issue.*
 - 6.4.1.3 The landscape categories do not apply to the following within the Rural Zones:
 - a. Ski Area Activities within the Ski Area Sub-Zones;
 - b. The area of the Frankton Arm located to the east of the Outstanding Natural Landscape Line as shown on the District Plan maps;
 - c. The Gibbston Character Zone;
 - d. The Rural Lifestyle Zone;
 - e. The Rural Residential Zone.
 - 6.4.1.4 The landscape categories apply to lakes and rivers. Except where otherwise stated or shown on the Planning Maps, lakes and rivers are categorised as Outstanding Natural Landscapes."
- 1154. The Stage 2 Variations have made amendments to both Rules 6.4.1.2 and 6.4.1.3, which will need to be considered as part of the hearing process for these variations. Specifically:
 - a. The first sentence of Rule 6.4.1.2 has been deleted;
 - b. The first line of Rule 6.4.1.3 has been amended to refer to landscape "assessment matters" rather than landscape "categories";
 - c. Rules 6.4.1.3 c., d. and e. have been deleted.
- 1155. The submissions on the provisions quoted included:
 - a. Support for exclusion of the ski areas from landscape categories⁶³⁸;
 - b. A request to extend the ski area exclusion to include access corridors, delete reference to environmental controls and add recognition of the importance of these areas⁶³⁹;
 - c. A request to extend the ambit of Rule 6.4.1.2 to exclude Chapter 6 from having any application outside the Rural Zone⁶⁴⁰;
 - d. A request for clarification as to whether landscape classification objectives and policies apply to special zones like Millbrook⁶⁴¹;
 - e. A request for clarification that landscape classification objectives and policies do not apply to the Rural Lifestyle Zone and the Rural Residential Zone⁶⁴²;

⁶³⁸ Submissions 608, 610, 613: Opposed in FS1034

⁶³⁹ Submission 806: Supported in FS1229

⁶⁴⁰ Submissions 443 and 452

⁶⁴¹ Submission 696

⁶⁴² Submissions 669 and 694

- f. A request to revise the drafting of Rule 6.4.1.2 and 6.4.1.3 to more clearly express what is included or excluded⁶⁴³;
- g. A request to add the Hydro Generation Zone as a further zone excluded from the landscape classifications⁶⁴⁴;
- h. A request to add reference to trails undertaken by the Queenstown Trail or Upper Clutha Tracks Trusts⁶⁴⁵;
- i. A request to delete Rule 6.4.1.4 or clarify the reference to ONLs⁶⁴⁶.
- 1156. Mr Barr recommended deletion of Rules 6.4.1.2 and 6.4.1.4 and amendment of Rule 6.4.1.3 to refer to landscape assessment matters (rather than landscape categories) and to delete reference in the Rule to the Gibbston Character Zone, the Rural Lifestyle Zone and the Rural Residential Zone. Some of those recommendations have been overtaken by the Stage 2 Variations and do not need to be considered further. Mr Barr did not recommend amendment to the two policies noted above (which are not the subject of the Stage 2 Variations).
- 1157. We found these provisions collectively exceedingly confusing, overlapping, and, in part, contradictory. It is not surprising there were so many submissions seeking clarification of them.
- 1158. Mr Barr's recommendations did not materially assist and, in one view, confused the matter still further by implying that while the landscape assessment criteria apply only in the Rural Zone, the landscape categorisations as ONL, ONF and Rural Character Landscape (as relabelled) apply as shown on the planning maps, with the sole exceptions of the Ski Area Sub-Zones and the Gibbston Valley Character Zone (by virtue of Policies 6.3.8.3 and 6.3.8.4). That would mean all of the special zones, the Rural Lifestyle Zone and the Rural Residential zone are subject to the landscape categorisations. Inclusion of the special zones would in turn be inconsistent with Mr Barr's recommended revised Policy 6.3.1.1. (that like notified Policy 6.3.1.2) indicates that the intention is to classify the *"Rural Zoned Landscapes"*. On the face of the matter, land in the Rural Lifestyle Zone and the Rural Residential Zone would not qualify as *"Rural Zoned landscapes"* either (given it refers to *"Rural Zoned"* rather than *"rural zoned"* landscapes).
- 1159. The effect of the Stage 2 Variations is to remove the explicit statements in Section 6.2 and Rule 6.4.1.2 that the landscape categories apply only in the Rural Zone, but does not change notified Policy 6.3.1.2.
- 1160. Last, but not least, as some submitters pointed out at the hearing, the planning maps identify ONFs within special zones in Arrowtown and at Jacks Point. The Stage 2 Variations do not change that position either.
- 1161. Stepping back from the explicit and implicit statements in the PDP regarding application of the landscape categories, we make the following observations:
 - a. The Planning Maps do not clearly or consistently identify the boundaries of the areas denoted ONL, ONF and (particularly) RLC (now RCL) in all locations.
 - b. Land in the Rural Residential and Rural Lifestyle Zones has been identified as such either because it is already developed or because it has the capacity (in landscape terms) to absorb a greater density of development than the balance of rurally zoned areas. If more

⁶⁴³ Submission 836: Supported in FS1085

⁶⁴⁴ Submission 580: Opposed in FS1040

⁶⁴⁵ Submission 671

⁶⁴⁶ Submission 836

land is identified as appropriately having one or other of these zones applied to it following the mapping hearings, it will be for the same reasons. While the objectives and policies of Chapter 22 refer to the potential for such zones to be located in sensitive landscapes, and have provisions to address that situation, those provisions are not framed with reference to the landscape categories.

- c. The Gibbston Character Zone has its own specific provisions to manage landscape character and there might similarly be considered to be a case for it to sit outside the categorisation process as a result;
- d. The special zones are just that, "special". They vary in nature, but a common feature is that landscape provisions have already been taken into account in identifying the land as subject to a special zone. In addition, to the extent that Mr Barr's recommended relief would or might have the effect that special zones are subject to the landscape classifications, we consider there is no scope to make that change. Submission 836 (that Mr Barr has relied upon), seeks only non- substantive drafting changes. As regards the specific request by Contact Energy Ltd to add specific reference to the Hydro Generation Zone, this is neither necessary nor appropriate. The Hydro Generation Zone is a 'special' zone under the ODP. Assuming it retains that status in subsequent stages of the District Plan process, it will be excluded automatically. More to the point, if we were to list that particular zone, we would presumably have to list all the special zones, to avoid the implication that they were not excluded;
- e. The Frankton Arm is not readily considered under a classification that seeks to retain its rural character. It is obviously not "*rural*". As such, it might appropriately be excluded from the classification process entirely, having been identified as not outstanding. That raises questions in our minds as to the apparent classification of a large section of the Hawea River, and the lower section of the Cardrona River, above its confluence with the Clutha, as Rural Character Landscapes, but those rivers might be considered small enough that the policies related to that classification are still applicable;
- f. The fact that the District Plan maps show parts of ONFs in Arrowtown and Jacks Point respectively as being within special zones is an anomaly if the intention is that all ONFs and ONLs be managed in accordance with the objectives and policies governing ONLs and ONFs. The special zone at Arrowtown will be considered as part of a subsequent stage of the District Plan review and we recommend the area occupied by the ONF be zoned Rural as part of that process. The Jacks Point Structure Plan already recognises the landscape values of the areas currently identified as ONF and ONL within the boundary of the zone, with provisions precluding development in those areas, reinforced by the recommended provisions of Chapter 41, and so there is not the same imperative to address it.
- g. The fact that the PDP maps shows ONL and ONF lines as extending into residential zones appears to be an error, given the provisions of the PDP already noted. We discussed the incursion of the Mt Iron ONF line into the residential zoned land on the west side of the mountain with Mr Barr and he advised it was a mapping error. We will treat that (and the other examples we noted) as being something to be addressed in the mapping hearings, assuming there is jurisdiction and evidence to do so.
- h. Although perpetuating the ODP in this regard, the exclusion for the Ski Area Sub-Zones is anomalous because it is contrary to case law⁶⁴⁷ holding that the inquiry as to whether a landscape is outstanding is a discrete issue that needs to be resolved on landscape grounds, and that the planning provisions are a consequence of its categorisation as outstanding, not the reverse. Counsel for Darby Planning LP argued that the ski areas were properly excluded from the ONL classification because they are not *'natural'*. That may be the case (Darby Planning did not adduce expert evidence to support that contention), but the ski areas appear too small to constitute a separate *'landscape'* based

⁶⁴⁷ Man O'War Station Limited v Auckland Council [2015] NZHC 767: Affirmed [2017] NZCA 24

on the tests previously applied by the Environment Court. In any event, we have no submission that would give us jurisdiction to delete the exclusion for the ski area subzones in Policy 6.3.8.3⁶⁴⁸ and thus we only note it as an anomaly. The Council should consider whether it is necessary to initiate a variation in this regard;

- i. Given the *Man O'War* decisions (referred to above) though, the submissions for Queenstown Park Limited⁶⁴⁹ and Queenstown Trails Trusts seeking additional exclusions from the consequences of classification as ONL (or ONF) cannot be accepted.
- 1162. We also note that it was not at all clear to us whether the contents of Section 6.4.1 are correctly described as *"rules"*.
- 1163. While section 76(4) of the Act is silent as to what a rule in a District Plan may do, normally rules govern activities having an adverse effect on the environment. Rules 6.4.1.2-4 quoted above are (as the heading for Section 6.4.1 suggests) essentially explanations as to how policies should be interpreted and applied. Rule 6.4.1.1. is a clarification of the term "subdivision and development". Rule 6.4.1.5 is similarly a clarification as to the applicability of the objectives and policies of the landscape chapter to utilities. Mr Barr recommended, in any event, that it be deleted as it is not necessary.
- 1164. Mr Barr recommended in his reply evidence that Section 6.4 might more appropriately be headed Implementation Methods. That recommendation has now been overtaken by the Stage 2 Variations, meaning that Rules 6.4.1.2-3 must remain in Chapter 6, as amended, for future consideration. We consider, however, that the content of Rule 6.4.1.4 would more appropriately be addressed in policies in common with notified Policies 6.3.8.3 and 6.3.8.4. Rule 6.4.1.1 might appropriately be shifted to the definition section (Chapter 2). Currently that rule reads:

"The term 'subdivision and development' includes subdivision, identification of building platforms, any buildings and associated activities such as roading, earthworks, lighting, landscaping, planting and boundary fencing and access/gateway structures".

- 1165. A submission was made on this *'rule'* by PowerNet Limited⁶⁵⁰ seeking that *"subdivision and development"* should not include *"infrastructure structures and activities that are not associated with the subdivision and development"*.
- 1166. It is not clear whether the submitter seeks an exclusion from the policies in Chapter 6 for infrastructure that is associated with subdivision and development (read literally that would be the effect of the submission, if accepted). If that is the intention, we do not accept it. It is important that the effects of a subdivision be considered holistically. It would be unrealistic and undesirable if, for instance, the effects of a subdivision on landscape character were considered without taking into account the effects of the internal roading network necessitated by the subdivision. No amendment is necessary for infrastructure not associated with the subdivision and development because the existing rule only includes "associated" activities as it is.
- 1167. In summary, we recommend no change to the rule, but that it be shifted to Chapter 2. The end result will of course be the same.

⁶⁴⁸ The exclusion formerly in Rule 6.4.1.2(a) has been effectively removed by the Stage 2 Variations.

⁶⁴⁹ Submission 806

⁶⁵⁰ Submission 251: Supported in FS1092 and FS1097

- 1168. We agree with Mr Barr that Rule 6.4.1.5 is an unnecessary duplication and should be deleted.
- 1169. Turning then as to how Rule 6.4.1.4 might be amalgamated into the policies along with 6.3.8.3 and 6.3.8.4, we have no jurisdiction to expand notified Policy 6.3.1.2 to apply beyond the Rural Zone. Its deletion (as sought in Submission 806) would have the effect that the landscape categories would not have any policy support indicating where they apply. Given the deletions from the text of Chapter 6 accomplished by the Stage 2 Variations and the lack of consistency in the planning maps identifying their location, we do not regard that as a satisfactory outcome the lack of clarity, legitimately the subject of a number of submissions, would be exacerbated.
- 1170. We do not regard retention of Policy 6.3.1.2 as inconsistent with the varied provisions notified in November 2017. While Rule 6.4.1.2, as revised by the Stage 2 Variations, states that the objectives and policies of Chapters 3 and 6 apply in all zones where landscape values are in issue, that application presumably must depend on the terms of the relevant objective or policy. Recommended Objective 3.2.5.1 for instance will not apply to landscapes that are not ONL's.
- 1171. In summary, therefore, we recommend that Policy 6.3.1.2 be renumbered 6.3.1, and refer to Rural Character Landscapes, but otherwise be retained unamended, and that two amended policies numbered 6.3.2 and 6.3.3 be inserted to follow it, building on existing policies as follows:

"Exclude identified Ski Area Sub-Zones and the area of the Frankton Arm located to the east of the Outstanding Natural Landscape line as shown on the District Plan maps from the Outstanding Natural Feature, Outstanding Natural Landscape and Rural Character Landscape landscape categories applied to the balance of the Rural Zone.

Provide a separate regulatory regime for the Gibbston Character Zone, Rural Residential Zone, Rural Lifestyle Zone and the Special Zones within which the Outstanding Natural Feature, Outstanding Natural Landscape and Rural Character Landscape landscape categories, and the policies of this chapter related to those categories, do not apply unless otherwise stated."

- 1172. While the two policies have a similar end result and could potentially be collapsed together, we consider there is some value in differentiating the zones that have discrete chapters in the PDP outlining how they are to be managed, from the Ski Area Sub-Zones and the Frankton Arm that are part of the Rural Zone.
- 1173. We recommend that Rule 6.4.1.4 should be deleted, as a consequence.
- 1174. We consider that these policies, operating in conjunction with the policies of Chapter 3 related to categorisation of landscapes are the most appropriate way to achieve Objectives 3.2.1.1, 3.2.1.7, 3.2.1.8, 3.2.5.1 and 3.2.5.2 at a strategic level, having regard to the jurisdictional limitations on our consideration of these matters.

8.5. Policies – Managing Activities in the Rural Zones

1175. Consequential on the suggested deletion of the objectives in this chapter, there is a need to organise the policies flowing from categorisation of rural landscapes into a logical order. We recommend that this be done first by grouping the policies managing activities throughout the

rural zones (that is, within the Rural, Rural Residential, Rural Lifestyle and Gibbston Character Zones); secondly by gathering the policies that are specific to managing activities in ONLs and ONFs; thirdly by grouping together policies related to managing activities in RCLs; and lastly by grouping together the policies related to managing activities related to lakes and rivers. We recommend that this division be made clear by including suitable headings as follows:

- a. "Managing Activities in the Rural Zone, the Gibbston Character Zone, the Rural Residential Zone and the Rural Lifestyle Zone;
- b. Managing Activities in Outstanding Natural Landscapes and on Outstanding Natural Features;
- c. Managing Activities in Rural Character Landscapes;
- d. Managing Activities on Lakes and Rivers".
- 1176. Insertion of headings for the balance of the chapter requires a new heading for the three policies related to land categorisation that we have already recommended. We recommend the heading *"Rural Landscape Categorisation"* be inserted.
- 1177. Turning to the policies falling under the first bullet pointed heading above, the first that requires consideration is what was formerly numbered Policy 6.3.1.5, which read:

"Avoid urban subdivision and development in the rural zones."

1178. Submissions on this policy sought a wide range of relief from its deletion to significant amendments. Mr Barr recommended its amendment to read:

"Discourage urban subdivision and urban development in the rural zones."

- 1179. The substance of this policy has already been addressed in the context of our Chapter 3 report above and we have recommended that urban development outside the defined UGBs and existing settlements where UGBs have not been defined should be avoided. It follows that we recommend that all of the submissions on this policy (apart from the single submission seeking its retention) be rejected. The only amendment we recommend to the policy is to clarify what is meant by "urban subdivision".
- 1180. Accordingly, we recommend that Policy 6.3.1.5 be renumbered 6.3.4 and amended to read:

"Avoid urban development and subdivision to urban densities in the rural zones".

1181. The second policy common to all of the rural zones is Policy 6.3.1.8 which as notified, read:

"Ensure that the location and direction of lights does not cause glare to other properties, roads, and public places or the night sky."

1182. Submissions on this policy sought variously its deletion⁶⁵¹, shifting provision for lighting into the rural chapter⁶⁵², carving out an exception for navigation and safety lighting⁶⁵³, and generally to give greater prominence to the significance of the night sky as a key aspect of the District's natural environment⁶⁵⁴.

⁶⁵¹ Submission 761

⁶⁵² Submission 806

⁶⁵³ Submission 621: Supported in FS1097; Opposed in FS1282

⁶⁵⁴ Submission 340

- 1183. We also note a separate submission seeking recognition of the maintenance of the ability to view and appreciate the naturalness of the night sky and to avoid unnecessary light pollution in Chapter 3⁶⁵⁵. As discussed in Part C of our r report, while we do not consider that this passes the rigorous requirement for inclusion in Chapter 3, we have taken this submission into account in this context.
- 1184. Mr Barr recommended the policy be amended to read:

"Ensure that the location and direction of lights avoids degradation of the night sky, landscape character and sense of remoteness where it is an important part of that character."

- 1185. As Submission 568 (G Bisset) pointed out, the issue under this policy is views of the night sky (rather than degradation of the night sky per se). The night sky itself cannot be impacted by any actions taken on the ground.
- 1186. Second, we think that Real Journeys is correct, and provision needs to be made for navigation and safety lighting. We suggest that the policy refer to "*unnecessary*" degradation of views of the night sky. We also take on board a point made by Mr Ben Farrell in his evidence, that Mr Barr's recommendation omitted reference to glare, the minimisation of which is important to night-time navigation on Lake Wakatipu.
- 1187. Mr Barr's reasoning⁶⁵⁶ was that zone provisions control glare. However, in our view, some reference to glare is required at broader policy level. Again though, it is not all glare that needs to be avoided.
- 1188. We also think that Mr Barr's suggested reformulation treats loss of remoteness as a discrete issue when (where applicable) it is an aspect of landscape character. It might also be seen to introduce some ambiguity as to what the qualifier (where it is an important part of that character) refers to. This can be avoided with a little redrafting.
- 1189. Accordingly, we recommend that Policy 6.3.1.8 be renumbered 6.3.5 and amended to read:

"Ensure that the location and direction of lights does not cause excessive glare and avoids unnecessary degradation of views of the night sky and landscape character, including of the sense of remoteness where it is an important part of that character."

1190. Policy 6.3.1.9 as notified read:

"Ensure the District's distinctive landscapes are not degraded by forestry and timber harvesting activities."

1191. One submission on this policy sought clarification of linkages with provisions related to indigenous vegetation and biodiversity and as to the extent of any limitations on timber harvesting⁶⁵⁷. Another submission sought that the policy be deleted in this context and shifted to the rural chapter⁶⁵⁸.

⁶⁵⁵ Submission 568

⁶⁵⁶ In the Section 42A Report at page 22

⁶⁵⁷ Submission 117

⁶⁵⁸ Submission 806

1192. We do not recommend the latter as this is a landscape issue common to all rural zones. We do recommend minor changes responding to Submission 117, to make it clear that this policy has no connection to indigenous vegetation or biodiversity provisions and to limit the breadth of the reference to timber harvesting (which might otherwise be seen as inconsistent with the policy focus on controlling wilding species). Accordingly, we recommend that Policy 6.3.1.9 be renumbered 6.3.6 and amended to read:

"Ensure the District's distinctive landscapes are not degraded by production forestry planting and harvesting activities."

1193. Policy 6.3.1.10, as notified, read:

"Recognise that low-intensity pastoral farming on large land holdings contributes to the District's landscape character."

- 1194. Submissions on this policy sought variously deletion of specific reference to pastoral farming and to the size of land holdings⁶⁵⁹, deletion of the reference to the size of land holdings⁶⁶⁰, deletion of the policy entirely or its amendment to recognise that it is the maintenance of landscape values that contributes to landscape character⁶⁶¹.
- 1195. Mr Barr did not recommend any change to his policy. Consequent with our recommendations in relation to notified Policy 3.2.5.5.1, we recommend that the focus of this policy should be enabling low intensity pastoral farming to continue its contribution to landscape character. While it is understandable that submitters take the view that many activities contribute to rural landscape character, large pastoral land holdings in the District have a particular role in this regard and we consider it is appropriate that they be recognised. We also consider no specific reference is required to more intensive farming⁶⁶², since the policy does not purport to enable that.
- 1196. In summary, we recommend that Policy 6.3.1.10 be renumbered 6.3.7 and amended to read:

"Enable continuation of the contribution low-intensity pastoral farming on large land holdings makes to the District's landscape character."

1197. Policy 6.3.7.2, as notified, read:

"Avoid indigenous vegetation clearance where it would significantly degrade the visual character and qualities of the District's distinctive landscapes."

1198. Submissions on this policy sought variously its deletion⁶⁶³, its retention⁶⁶⁴ or softening the policy to refer to avoiding, remedying or mitigating indigenous vegetation clearance⁶⁶⁵ or

⁶⁵⁹ Submission 238: Supported in FS1097; Opposed in FS1107, FS1226, FS1234, FS1239, FS1241, FS1242, FS1248 and FS1249

⁶⁶⁰ Submission 600: Supported in FS1209; Opposed in FS1034 and FS1282

⁶⁶¹ Submission 806

⁶⁶² See e.g. Submission 110

⁶⁶³ Submission 806

⁶⁶⁴ Submission 600: Supported in FS1209; Opposed in FS1034

⁶⁶⁵ Submissions 519 and 598 (the latter in tandem with deletion of the word "*significantly*"): Supported in FS1015, FS1097 and FS1287; Opposed in FS1356

alternatively to significant ONFs and ONLs⁶⁶⁶. Mr Barr did not recommend any change to the policy as notified.

- 1199. Given that the focus of the policy is on significant degradation to visual character and landscape qualities, we take the view that an avoidance policy is appropriate. It could be amended to expand its focus (as Submission 598 suggests) but we see little value in an "avoid, remedy or mitigate" type policy in this context. We also consider that the policy has broader application than just indigenous vegetation in ONLs and on ONFs (that are significant by definition).
- 1200. Accordingly, we recommend no change to this policy, other than to renumber it 6.3.8.
- 1201. Policy 6.3.7.1, as notified, read:

"Encourage subdivision and development proposals to promote indigenous biodiversity protection and regeneration where the landscape and nature conservation values would be maintained or enhanced, particularly where the subdivision or development constitutes a change in the intensity in the land use or the retirement of productive farm land."

- 1202. Two submissions⁶⁶⁷ sought amendment to this policy that it refers to 'biodiversity' rather that 'nature conservation' values, and recognise that values might change over time. Mr Barr recommended that it remain as notified and, other than renumbering it 6.3.9, we concur. Given the revised definition of 'nature conservation values' we consider it an appropriate focus in this context. Similarly, we consider the policy already contemplates change.
- 1203. We also consider that this policy provides adequate support at a high level for offsetting, fleshed out by the provisions of Chapters 21 and 33. We therefore concur with Mr Barr's view that no new policy on the subject⁶⁶⁸ is required.
- 1204. Policies 6.3.8.1 and 6.3.8.2 related to tourism infrastructure, commercial recreation and tourism related activities. Policy 6.3.8.1 provided for acknowledgement of tourism infrastructure. 6.3.8.2 involved recognition of the appropriateness of commercial recreation and tourism related activities. Most of the submissions on these policies were supportive, seeking amendments to extend their ambit.
- 1205. We have recommended that Policy 6.3.8.2 be shifted into the Strategic Chapter to better recognise the importance of these matters. We do not see Policy 6.3.8.1 as adding any value independently of 6.3.8.2 and accordingly both should be deleted from this chapter, as a consequential change.
- 1206. Policy 6.3.3.2 as notified read:

"Ensure that subdivision and development in the Outstanding Natural Landscapes and Rural Landscapes adjacent to Outstanding Natural Features would not degrade the landscape quality, character and visual amenity of Outstanding Natural Features."

⁶⁶⁶ Submission 378: Opposed in FS1049 and FS1282

⁶⁶⁷ Submissions 378 and 806: Opposed in FS1049 and FS1282

As sought in Submission 608: Supported in FS1097 and FS1117; Opposed in FS1015 and FS1034

- 1207. Submissions on this policy sought variously minor drafting changes⁶⁶⁹, clarification that a significant degree of degradation is required⁶⁷⁰ and its deletion⁶⁷¹.
- 1208. Mr Barr did not recommend any change to this policy.
- 1209. We have considered whether this policy should properly extend to subdivision and development in the Rural Residential, Rural Lifestyle and Gibbston Character Zones. While Mr Carey Vivian suggested an amendment that would have this effect, given the limited scope of submissions on this policy, an extension of its ambit would in our view be outside scope and require a variation. Having considered that possibility on its merits, we do not recommend such a variation be advanced. Land is zoned Rural Lifestyle, or Rural Residential in the knowledge that that zoning involves acceptance of a greater density of development than the Rural Zone. If land is adjacent to an ONF, that proximity, and the potential for adverse effects on the ONF should be considered at the point the land is zoned. The Gibbston Character Zone is not adjacent to an ONF, and so the issue does not arise for land in the Gibbston Valley.
- 1210. Returning to the notified form of Policy 6.3.3.2, we regard degradation as importing a more than minor adverse effect, but for clarity, recommend that the policy be amended to say that. We have considered the evidence as to alternative ways in which a qualitative element might be introduced into this policy. Ms Louise Taylor⁶⁷² suggested adding "*as a whole*", so as to give it a spatial dimension. Mr Carey Vivian suggested that the test be whether the landscape quality and visual amenity "*values*" of the ONF are adversely affected. Given the objective sought to be achieved (3.2.5.1), we consider a *'more than minor adverse effect'* test is a more appropriate test. We also think that a more than minor adverse effect would, in all likelihood degrade an ONF *'as a whole'* and adversely affect the values that make it significant⁶⁷³. The only other amendments we would recommend are consequential (to refer to Rural Character Landscapes and renumber it 6.3.10) and clarification (to make it clear that the focus is on the ONF to which subdivision and development is adjacent).
- 1211. Accordingly, we recommend that this Policy be amended to read:

"Ensure that subdivision and development in the Outstanding Natural Landscapes and Rural Character Landscapes adjacent to Outstanding Natural Features does not have more than minor adverse effects on the landscape quality, character and visual amenity of the relevant Outstanding Natural Feature(s)."

1212. Policy 6.3.5.4 as notified read:

"Encourage any landscaping to be sustainable and consistent with the established character of the area."

1213. The only submissions specifically on this policy sought its retention. Mr Barr recommended one minor change, to clarify that the reference to sustainability in this context is not the broad concept in section 5 of the Act, but rather relates to whether landscaping is viable.

⁶⁷⁰ Submissions 519 and 598: Supported in FS1015, FS1097 and FS1287; Opposed in FS1282 and FS1356

Giving evidence for Matukituki Trust

⁶⁶⁹ Submission 375: Opposed in FS1097 and FS1282

⁶⁷¹ Submissions 355 and 598: Supported in FS1287; Opposed in FS1282 and FS1320

⁶⁷³ The focus of Proposed RPS, Policy 3.2.4

1214. We agree with the thinking behind that suggested change, but consider it could be made clearer. Accordingly, we recommend that this Policy be renumbered 6.3.11 and amended to read:

"Encourage any landscaping to be ecologically viable and consistent with the established character of the area."

1215. In summary, having reviewed the policies in this section, we consider that individually and collectively with the policies both in Chapter 3 and in the balance of this chapter, they are the most appropriate way to achieve the objectives in Chapter 3 relevant to use, development and protection of the rural areas of the District at a strategic level.

8.6. Policies – Managing Activities in ONLs and on ONFs

1216. As notified, Policy 6.3.1.3 read:

"That subdivision and development proposals located within the Outstanding Natural Landscape, or an Outstanding Natural Feature, be assessed against the assessment matters in provisions 21.7.1. and 21.7.3 because subdivision and development is inappropriate in almost all locations meaning successful applications will be exceptional cases."

- 1217. Submissions on this policy included:
 - a. Seeking that the Policy be restricted to a cross reference to the assessment matters⁶⁷⁴;
 - b. Seeking to delete reference to the assessment matters, but retain the emphasis on subdivision and development being generally inappropriate⁶⁷⁵;
 - c. Seeking to delete it entirely⁶⁷⁶;
 - d. Seeking to amend the concluding words to soften the expectations as the number of locations where developments will be inappropriate⁶⁷⁷;
 - e. Seeking to amend the policy to state the intention to protect ONLs or ONFs from inappropriate subdivision, use or development⁶⁷⁸;
 - f. Seeking to qualify the policy to provide specifically for infrastructure with its own test, or alternatively add a new policy the same effect⁶⁷⁹.
- 1218. In his reply evidence, Mr Barr recommended this policy be amended to read:

"That subdivision and development proposals located within the Outstanding Natural Landscape, or an Outstanding Natural Feature, be assessed against the assessment matters in provisions 21.7.1 and 21.7.3 because subdivision development is inappropriate in almost all locations within the Wakatipu Basin, and inappropriate in many locations throughout the districtwide Outstanding Natural Landscapes."

⁶⁷⁴ Submissions 249, 355, 502, 519, 621: Supported in FS1012, FS1015 and FS1097; Opposed in FS1282, FS1320 and FS1356

⁶⁷⁵ Submissions 375, 437, 456: Opposed in FS1015, FS1097, FS1160 and FS1282

⁶⁷⁶ Submissions 624, 806

⁶⁷⁷ Submissions 598: Supported in FS1097, FS1117 and FS1287; Opposed in FS1282

⁶⁷⁸ Submission 581: Supported in FS1097; Opposed in FS1282

⁶⁷⁹ Submissions 251, 805: Supported in FS1092, FS1097 and FS1115; Opposed in FS1282

- 1219. The recommended amendment recognises a distinction drawn in the initial Environment Court decision on the ODP⁶⁸⁰ between the reduced capacity of the Wakatipu Basin ONLs to absorb change, compared to the ONLs in the balance of the District⁶⁸¹.
- 1220. A number of the planning witnesses who appeared at the hearing criticised this policy as notified as inappropriately prejudicing applications yet to be made. Ms Louise Taylor suggested to us for instance that such predetermination was inconsistent with the caselaw applying a *'broad judgment'* to resource consent applications.
- 1221. Mr Tim Williams noted also that there were a number of examples where developments in ONLs had been found to be appropriate. While Mr Williams did not say so explicitly, the implication was that it is not factually correct that appropriate development in an ONL is an exceptional case.
- 1222. As against those views, Mr John May gave evidence suggesting that the notified policy was both realistic and reflected the sensitivity and value of the District's landscapes.
- 1223. The Environment Court thought it was necessary to make comment about the likelihood of applications being successful in the ODP to make it clear that the discretionary activity status afforded activities in ONLs and ONFs under the ODP did not carry the usual connotation that such activities are potentially suitable in most if not all locations in a zone⁶⁸². The Environment Court made it clear that, were this not able to be stated, a more restrictive, non-complying activity would be appropriate.
- 1224. Mr Goldsmith⁶⁸³ submitted to us that the existing reference to appropriate development in ONLs being an exceptional case originated from the Environment Court's identification of the ONLs in the Wakatipu Basin as requiring a greater level of protection. He also submitted that elevation of the existing provision into a policy required justification and evidence⁶⁸⁴.
- 1225. We do not think Mr Goldsmith's first point is factually correct. While the initial consideration in the Environment Court's mind might have been the vulnerability of the Wakatipu Basin ONLs, the ODP text the Court approved reads:

"... in or on outstanding natural landscapes and features, the relevant activities are inappropriate in almost all locations within the zone, **particularly** within the Wakatipu Basin or in the Inner Upper Clutha area..." [Emphasis added]

1226. On the second point, we do not think elevation from a provision explaining the rule status ascribed to a policy requires justification in the sense Mr Goldsmith was arguing. Clearly the Environment Court thought that was the position as a fact. Whether it should now be expressed as a policy turns on whether that is the most appropriate way to achieve the relevant objective (3.2.5.1) which we have already found to be the most appropriate way to achieve the purpose of the Act. This is the basis on which we have approached the matter.

⁶⁸⁰ C180/99 at [136]

⁶⁸¹ See ODP Section 1.5.3iii(iii)

⁶⁸² Refer the discussion in Lakes District Rural Landowners Society Inc v Queenstown Lakes District Council C75/2001 at 41-46

⁶⁸³ When appearing for Ayrburn Farm Estate Ltd, Bridesdale Farm Developments Ltd, Shotover Country Ltd and Mt Cardrona Station Ltd. Mr Brown gave planning evidence supporting that submission.

⁶⁸⁴ Mr Carey Vivian also drew our attention to the way in which the language had been changed from the ODP, and expressed the view that it made little sense as a policy.

- 1227. As regards Ms Taylor's 'broad judgment' point, we rely on the confirmation provided by the Supreme Court in *King Salmon* that plan policies may emphasise protection rather than use and development consistently with the purpose of the Act, depending on the circumstances. We also note more recent authority⁶⁸⁵ holding that reference back to Part 2 of the Act⁶⁸⁶ is only required where plan provisions are invalid, incomplete or unclear.
- 1228. For our part, we had a problem with Policy 6.3.1.3 (and Policy 6.3.1.4 that follows it) because of the way they refer to assessment matters. As Ms Taylor observed⁶⁸⁷, the role of assessment matters is to assist implementation of policies in a plan. We do not consider that it is appropriate that assessment matters act as quasi-policies. If they are effectively policies, they should be stated as policies in the Plan.
- 1229. We also consider it would be more helpful to explain not just that successful applications will be exceptional, but also to give some guidance as to what characteristics will determine whether they will be successful. As Mr Vivian observed, merely stating the general point makes little sense as a policy. The capacity to absorb change is clearly one important factor refer notified Policy 6.3.4.1. The ODP identifies as another important touchstone (in the context of the policies governing ONLs in the Wakatipu Basin and ONFs) whether buildings and structures and associated roading and boundary developments are reasonably difficult to see. Mr Haworth (arguing in support of the more general UCES submission seeking that the ODP provisions governing development in rural areas should be retained in preference to the PDP provisions) was particularly critical of the loss of this criterion, and we consider it to be an aspect of the ODP that could usefully be carried over into the PDP.
- 1230. There is, however, one issue with the ODP wording. The ODP provides no indication of the viewpoint from which changes to the landscape must be reasonably difficult to see. This is surprising given that in the initial Environment Court decision on the ODP, the Environment Court observed:

"Further, even if one considers landscapes in the loose sense of 'views of scenery' the first question that arises is as to where the view is from. One cannot separate the view from the viewer and their viewpoint."⁶⁸⁸

- 1231. The specific question of how this particular criterion should be framed was considered in a later decision in the sequence finalising the ODP⁶⁸⁹.
- 1232. From that decision, it appears that the Council proffered a test of visibility based on what could be seen "outside the property they are located on". Mr Goldsmith, then acting for a number of parties on the ODP appeals, is recorded as having argued that that qualification was otiose⁶⁹⁰. Counsel for the Council, Mr Marquet, is recorded as having argued that they protected landowners' rights.

⁶⁸⁵ *RJ Davidson Family Trust v Marlborough District Council* [2017] NZHC 52

⁶⁸⁶ And therefore to a broad judgment on the application of section 5

⁶⁸⁷ As part of her evidence on behalf of X-Ray Trust Ltd.

⁶⁸⁸ C180/99 at [74]

⁶⁸⁹ C74/2000

⁶⁹⁰ That is, serving no useful purpose

- 1233. The Court took the position⁶⁹¹ that the views enjoyed by neighbours should not be determinative, and directed that the qualification be deleted.
- 1234. With respect to the reasoning of the Environment Court, the problem we see with the end result is that without definition of the viewpoint, reasonable visibility should presumably be determined from every relevant point. Moreover, virtually nothing will be *"reasonably difficult to see"* if one views it from sufficiently close range (unless a development takes place entirely underground). The point of having a visibility test depends on having a viewpoint that is far enough away to provide a developer with an opportunity to construct a development that meets the test. Clearly that will not be possible in all cases, nor, perhaps, in many cases.
- 1235. But the developer needs to have that opportunity, otherwise the policy becomes one which, as counsel and witnesses for a number of submitters contended was the case with the existing PDP policies in relation to development in ONLs, can never be met.
- 1236. In summary, we think that the test needs to be what is reasonably difficult to see "from beyond the boundary of the site the subject of application". The location of the boundary of the site in relation to the development will of course vary according to the circumstances. The land beyond the boundary might be privately or publicly owned. We considered specifying visibility from a public viewpoint (i.e. a road). Given, however, that the purpose of this requirement is ultimately to provide better definition of more than minor adverse effects of subdivision, use and development on (among other things) visual amenity values of ONLs (refer recommended Objective 3.2.5.1), this would not be the most appropriate way to achieve the objective in section 32 terms.
- 1237. Any alternative viewpoint would necessarily be arbitrary (some specified minimum distance perhaps) and somewhat unsatisfactory for that reason.
- 1238. In summary, therefore, we recommend that Policy 6.3.1.3 be renumbered 6.3.12 and amended to read:

"Recognise that subdivision and development is inappropriate in almost all locations in Outstanding Natural Landscapes and on Outstanding Natural Features, meaning successful applications will be exceptional cases where the landscape or feature can absorb the change and where the buildings and structures and associated roading and boundary changes are reasonably difficult to see from beyond the boundary of the site the subject of application."

1239. Policy 6.3.1.12, as notified read:

"Recognise and provide for the protection of Outstanding Natural Features and Landscapes with particular regard to values relating to cultural and historic elements, geological features and matters of cultural and spiritual value to Tangata Whenua including Tōpuni."

1240. Submissions on this policy sought variously its deletion⁶⁹², introduction of reference to inappropriate subdivision, use and development both with and without reference to the

⁶⁹¹ C74/2000 at [15]

⁶⁹² Submissions 621 and 806: Opposed in FS1282

specific values currently identified⁶⁹³, reference to a method that would identify the values in question⁶⁹⁴, and expansion of the policy to include reference to Wāhi Tupuna⁶⁹⁵

- 1241. When Mr Barr appeared at the hearing, we asked why it was appropriate to refer to the specific values noted in this policy as a subset of all of the values that ONLs and ONFs might have. He explained that the intention was to capture the values that might not be obvious, and he recommended no change to the policy.
- 1242. Mr Barr makes a good point, that these particular values would not be obvious to the casual observer. As is discussed in the Hearing Panel's Stream 1A report (Report 2), consultation with Tangata Whenua is an important mechanism by which one can identify cultural elements in a landscape that would not otherwise be obvious. On that basis, we think it appropriate in principle to identify the significance of these particular values.
- 1243. For the same reason, we do not think it necessary or appropriate to insert reference to a method whereby the Council will identify all the values in question. In the case of cultural values at least, while the mapping of Wāhi Tupuna planned as part of a later stage in the District Plan review process will assist, it is primarily the responsibility of applicants for resource consent to identify whether and what values are present in landscapes that might be affected by their proposals.
- 1244. Submitter 810 makes a valid point, seeking reference to wāhi tupuna. The representatives of the submitter who gave evidence as part of the Stream 1A hearing indicated that there was likely to be an overlap in practice between ONLs and wāhi tupuna. Chapter 5 addresses the protection of wāhi tupuna, but if this policy is going to make specific reference to tōpuni as a matter of cultural and spiritual value to tangata whenua, we think that reference should also be made to wāhi tupuna.
- 1245. We have already discussed at length the utility of a qualification of policies such as this by reference to inappropriate subdivision, use and development. In summary, given the interpretation of that term by Supreme Court in its *King Salmon* decision, we do not think that it would materially alter the effect of a policy such as this.
- 1246. Having said that, we do have a problem with the existing wording in that recommended Objective 3.2.5.1. and Policy 3.3.29 already *"recognise and provide for"* the protection of ONLs and ONFs. The role of this policy is to flesh out how Objective 3.2.5.1 is achieved beyond what Policy 3.3.29 already says. To avoid that duplication, we recommend that the policy be renumbered 6.3.13 and reframed slightly to read:

"Ensure that the protection of Outstanding Natural Features and Outstanding Natural Landscapes includes recognition of any values relating to cultural and historic elements, geological features and matters of cultural and spiritual value to tangata whenua, including tōpuni and wāhi tupuna."

1247. Policy 6.3.4.2 as notified read:

⁶⁹³ Submissions 355 and 806: Supported in FS1097; Opposed in FS1282 and FS1320

⁶⁹⁴ Submission 355: Supported in FS1097; Opposed in FS1282 and FS1320

⁶⁹⁵ Submission 810 (noting that the other aspect of the relief sought by this submitter – referring to Manawhenua rather than Tangata Whenua – was withdrawn by the submitter by submitters representatives when they appeared in the Stream 1A Hearing)

"Recognise that large parts of the District's Outstanding Natural Landscapes include working farms and accept that viable farming involves activities which may modify the landscape, providing the quality and character of the Outstanding Natural Landscapes is not adversely affected."

- 1248. Only one submitter sought amendments specifically to this policy, seeking that it be broadened to enable any uses that might modify the landscape⁶⁹⁶.
- 1249. Mr Barr did not recommend any change to this policy. We concur.
- 1250. In the part of our report addressing Chapter 3, we recommended that the viability of farming be identified as a specific issue to be addressed by the strategy objectives and policies of that chapter. The same reasoning supports this policy.
- 1251. We do not consider it is appropriate to provide an open-ended recognition for any changes to ONLs. We do not think such recognition would be consistent with recommended Objective 3.2.5.1. We note also that Mr Jeff Brown, giving evidence on behalf of submitter 806 among others, did not support the relief sought in this submission.
- 1252. Mr Tim Williams suggested that reference might be made to other land uses, while retaining reference to the quality and character of the ONLs. While that approach is not open to the obvious objection above, we regard the extent to which non-farming activities in ONLs are accommodated as something generally best left for determination under the more general policies of Chapter 3. We discuss possible exceptions to that position below.
- 1253. Accordingly, we recommend that policy 6.3.4.2 be renumbered 6.3.14 but otherwise adopted with only a minor grammatical change to read:

"Recognise that large parts of the District's Outstanding Natural Landscapes include working farms and accept that viable farming involves activities that may modify the landscape, providing the quality and character of the Outstanding Natural Landscapes is not adversely affected."

1254. Policy 6.3.3.1 of the PDP as notified read:

"Avoid subdivision and development on Outstanding Natural Features that does not protect, maintain or enhance Outstanding Natural Features."

- 1255. Submitters on this policy sought that it be deleted or alternatively qualified to refer to qualities of the relevant ONFs, to refer to inappropriate subdivision and development, or to have less of an avoidance focus. Although Mr Barr did not recommend any change to this policy, we view it as duplicating recommended Policy 3.3.30 and therefore recommend that it be deleted as adding no additional value.
- 1256. Policy 6.3.4.4. as notified read:

"The landscape character and amenity values of the Outstanding Natural Landscape are a significant intrinsic, economic and recreational resource, such that large scale renewable electricity generation or new large scale mineral extraction development proposals including

⁶⁹⁶ Submission 806

windfarm or hydro energy generation are not likely to be compatible with the Outstanding Natural Landscapes of the District".

- 1257. Submissions on this policy largely opposed it. The view was expressed that the policy inappropriately predetermines the outcome of resource consent applications yet to be made.
- 1258. Mr Barr recommended one minor change to make it clear that the policy refers to '*new*' large scale renewable electricity generation proposals.
- 1259. Mr Vivian suggested to us that there was a need to balance the landscape values affected against the positive benefits of renewable electricity generation.
- 1260. At least in the case of ONLs and ONFs, we do not think there is scope for the balancing process Mr Vivian had in mind.
- 1261. Mr Napp, appearing for Straterra⁶⁹⁷ sought to persuade us that the Waihi and Macraes mines provided examples of large scale proposals with well-developed restoration protocols. Mr Napp, however, accepted that the nature of the terrain any open cast mine would encounter in this District would make reinstatement a difficult proposition and that it was hard to imagine any large open cast mining proposal in an ONL would be consentable. While Mr Napp emphasised that modern mining techniques are much less destructive of the landscape than was formerly the case, we think that the existing policy wording still leaves room for an exceptional proposal. Mr Napp also did not seek to persuade us that there was any great likelihood of such a proposal being launched within the planning period.
- 1262. Mr Druce, appearing as the representative of Contact Energy⁶⁹⁸, likewise indicated that that company was not anticipating any new generation being installed in the Upper Clutha Catchment. Given the terms of the Water Conservation Order on the Kawarau River and its tributaries (as recently extended to include the Nevis River), there would thus appear to be no likelihood of any new large hydro generation facilities being constructed in the District within the planning period either.
- 1263. The policy refers specifically to wind farm or hydro energy developments. We do not think that specific reference is necessary given the definition of renewable electricity generation in the NPSREG 2011. We think that a new large scale solar electricity generation plant would be equally unlikely to be compatible with the values of ONLs and the resources to fuel any other renewable electricity generation project are not available within the District.
- 1264. We also find the duplicated reference to ONLs somewhat clumsy and consider it could be shortened without loss of meaning.
- 1265. Accordingly, we recommend that this policy be renumbered 6.3.15 and amended to read:

"The landscape, character and amenity values of the Outstanding Natural Landscapes are a significant intrinsic, economic, and recreational resource, such that new large scale renewable electricity generation or new large-scale mineral extraction development proposals are not likely to be compatible with them."

⁶⁹⁷ Submission 598

⁶⁹⁸ Submission 580

- 1266. In relation to activities in ONLs and ONFs, Trojan Helmet Limited⁶⁹⁹ sought that the notified Policy 6.3.5.6 (which applied to non-outstanding landscapes and emphasised the relevance of open landscape character where it is open at present), be shifted so as to apply to ONLs. As the submitter noted, this is already a policy of the ODP. Mr Jeff Brown supported that position in his evidence.
- 1267. We will address the relevance of open landscape character in non-outstanding landscapes shortly, but in summary, we agree that open landscape character is an aspect both of ONLs and ONFs that should be emphasised.
- 1268. Accordingly, we recommend that this submission be accepted and that a new policy related to managing activities of ONLs and ONFs numbered 6.3.16 be inserted as follows:

"Maintain the open landscape character of Outstanding Natural Landscapes and Outstanding Natural Features where it is open at present."

- 1269. Another area where submissions sought new policies was in relation to recognition of infrastructure. We heard extensive evidence and legal argument from both Transpower New Zealand Limited and QAC seeking greater recognition of the significance of infrastructure and the locational constraints it is under. Representatives for Transpower also emphasised the relevance of the NPSET 2008 to this issue.
- 1270. We have already discussed at some length the latter point, but in summary, we recognise that greater recognition for regionally significant infrastructure is desirable.
- 1271. Mr Barr recommended that a new Policy 6.3.1.12 be inserted reading:

"Regionally significant infrastructure shall be located to avoid, remedy or mitigate degradation of the landscape, while acknowledging location constraints, technical or operational requirements."

- 1272. We agree that the correct focus, consistent with Policy 4.3.2 and 4.3.3 of the Proposed RPS, is on regionally significant infrastructure. We have already commented on the appropriate definition of that term⁷⁰⁰.
- 1273. When we discussed this policy wording with Mr Barr, he explained that reference to *"acknowledging"* locational constraints was intended to mean something between just noting them and enabling infrastructure to proceed as a result of such constraints. He was reluctant, however, to recommend qualifiers that, in his view, would require a significant amplification of the text.
- 1274. We also bear in mind the reply evidence of Mr Paetz who, after initially been supportive of an alternative policy wording (in the context of Chapter 3) providing for mitigation of the impacts of regionally significant infrastructure on ONLs and ONFs where practicable, came to the view that this would not be likely to allow the Council to fulfil its functions in terms of sections 6(a) and 6(b) of the Act.

⁶⁹⁹ Submission 437: Supported (in part) in FS1097

⁷⁰⁰ Refer our discussion of this issue at Section 3.18 above.

1275. We note the comments of the Environment Court in its initial ODP decision⁷⁰¹ rejecting a *"where practicable"* exclusion for infrastructure effects on ONLs. The Court stated:

"That is not a correct approach. The policy should be one that gives the Council the final say on location within Outstanding Natural Features."

- 1276. We record that counsel for Transpower Limited appeared reluctant to accept that even a *"where practicable"* type approach would be consistent with the NPSET 2008 formulation, *"seek to avoid"*. For the reasons stated in our Chapter 3 report, we do not agree with that interpretation of the NPSET 2008.
- 1277. Having regard to the fact that we are considering what policies would most appropriately give effect to our recommended Objectives 3.2.1.9 and 3.2.5.1, we think it follows that the policy cannot permit significant adverse effects on ONLs and ONFs.
- 1278. Similarly, and consistently with the NPSET 2008, we think the initial approach should be to seek to avoid all adverse effects. Where adverse effects cannot be avoided, we think that they should be reduced to the smallest extent practically possible; i.e. minimised.
- 1279. In summary, therefore, we recommend insertion of two new policies numbered 6.3.17 and 6.3.18, worded as follows:

"Locate, design, operate and maintain regionally significant infrastructure so as to seek to avoid adverse effects on Outstanding Natural Landscapes and Outstanding Natural Features, while acknowledging that location constraints and/or the nature of the infrastructure may mean that this is not possible in all cases.

"In cases where it is demonstrated that regionally significant infrastructure cannot avoid adverse effects on Outstanding Natural Landscapes and Outstanding Natural Features, avoid significant adverse effects and minimise other adverse effects on those landscapes and features."

- 1280. We recognise that this leaves a potential policy gap for infrastructure that does not fall within the definition of regionally significant infrastructure. We consider the issues posed by such infrastructure are appropriately addressed in the more detailed provisions of Chapters 21 and 30. This is also consistent with our recommendation above that the former Rule 6.4.1.1 be converted to a new definition. As a result, the provision of infrastructure associated with subdivision and development will be considered at the same time as the development to which it relates.
- 1281. Submission 608⁷⁰² also sought a new policy providing for offsetting for wilding tree control within ONLs and ONFs. The submitter did not provide evidence supporting the suggested policy, relying on the reasons in its submission which, while advocating for the policy, did not explain how it would work in practice. Mr Barr recommended against its acceptance. As he put it, it seemed "the submitter wishes to trade the removal of a pest for accepting degradation of the landscape resource". We agree. In the context of ONLs and ONFs, whose protection we are required to recognise and provide for, we would require considerable convincing that this is an appropriate policy response, including but not limited to a cogent section 32AA analysis, which the submitter did not provide.

⁷⁰¹ C180/99 at [72]

⁷⁰² Supported in FS1097 and FS1117; Opposed in FS1015 and FS1034

1282. Lastly under this heading, we note that Policy 6.3.1.7 as notified read:

"When locating urban growth boundaries or extending urban settlements though plan changes, avoid impinging on Outstanding Natural Landscapes or Outstanding Natural Features and minimise disruption to the values derived from open rural landscapes."

- 1283. Mr Barr recommended a minor drafting change to this policy. For our part, and for the reasons discussed in our Chapter 4 report, we view this as a matter that is more appropriately dealt with in Chapter 4. We recommend that it be deleted from Chapter 6 and the submissions on it addressed in the context of Chapter 4.
- 1284. In summary, having reviewed the policies in this section, we consider that individually and collectively with the policies of Chapter 3 and those in the balance of this chapter, these policies are the most appropriate way, at a strategic level, to achieve the objectives in Chapter 3 relevant to use, development and protection of ONLs and ONFs principally Objective 3.2.5.1, but also including Objectives 3.2.1.1, 3.2.1.7, 3.2.1.9, 3.2.3.1, 3.2.4.1 and 3.2.7.1.

8.7. Policies – Managing Activities in Rural Character Landscapes

1285. Policy 6.3.1.4, as notified, read:

"That subdivision and development proposals located within the Rural Landscape be assessed against the assessment matters in provisions 21.7.2 and 21.7.3 because subdivision and development is inappropriate in many locations in these landscapes, meaning successful applications will be, on balance, consistent with the assessment matters."

- 1286. This policy attracted a large number of submissions. Submissions included:
 - a. Seeking deletion of the policy⁷⁰³;
 - b. That it refer only to assessment against the assessment matters⁷⁰⁴;
 - c. Deleting reference to the assessment matters and providing for adverse effects to be avoided, remedied or mitigated⁷⁰⁵;
 - d. Qualifying the application of the policy by reference to the requirements of regionally significant infrastructure⁷⁰⁶.
- 1287. Mr Barr recommended that the word *"inappropriate"* be substituted by *"unsuitable"* but otherwise did not recommend any changes to this policy.
- 1288. For the reasons set out above in relation to Policy 6.3.1.3, we do not support a policy cross referencing the assessment criteria. The reference point should be the objectives and policies of the PDP. We also do not support a policy that refers simply to avoidance, remediation or mitigation of adverse effects. For the reasons set out at the outset of this report, such a policy would provide no guidance, and would not be satisfactory.
- 1289. We accept that regionally significant infrastructure raises particular issues. We recommend that those issues be dealt with in new and separate policies, which will be discussed shortly.

⁷⁰³ Submission 806

⁷⁰⁴ Submissions 355, 761: Supported in FS1097; Opposed in FS1282 and FS1320

⁷⁰⁵ Submissions 437, 456, 513, 515, 522, 531, 532, 534, 535, 537, 608: Supported in FS1097, FS1256, FS1286, FS1292 and FS1322; Opposed in FS1034, FS1120 and FS1160

⁷⁰⁶ Submissions 635, 805: Opposed in FS1282

- 1290. We accept Mr Barr's suggested minor drafting change.
- 1291. In summary, we recommend that Policy 6.3.1.4 be renumbered 6.3.19 and reworded as follows:

"Recognise that subdivision and development is unsuitable in many locations in these landscapes and successful applications will need to be, on balance, consistent with the objectives and policies of the Plan."

1292. Policy 6.3.1.6, as notified, read:

"Enable rural lifestyle living through applying Rural Lifestyle Zone and Rural Residential Zone plan changes in areas where the landscape can accommodate change".

- 1293. A number of submissions on this policy sought amendments so it would refer to "*rural living*" rather than "*rural lifestyle living*", deleting specific reference to the Rural Residential and Rural Lifestyle Zones, and adding reference to "*carefully considered applications for subdivision and development for rural living*", or similar descriptions.
- 1294. Millbrook Country Club⁷⁰⁷ sought to broaden the focus of the policy to include resort activities and development.
- 1295. Queenstown Park Ltd⁷⁰⁸ sought that reference be added to the positive effects derived from rural living.
- 1296. Mr Barr initially recommended some recognition for resort zone plan changes in his Section 42A Report, but when we discussed the matter with him, accepted that given there is no *"Resort Zone"* as such, the matter needed further consideration⁷⁰⁹.
- 1297. In his reply evidence, Mr Barr discussed the issue more generally. He characterised some of the planning evidence for submitters seeking to rely on the extent to which the landscape character of the Wakatipu Basin has been and will continue to be affected by consented development as reading like *'the horse has bolted'* and that this position should be accepted. Mr Barr did not agree. He relied on Dr Read's evidence where she had stated that the ODP had not succeeded in appropriately managing adverse cumulative effects. We asked Dr Read that specific question: whether the horse had bolted? She did not think so, or that management of the cumulative effects of rural living in the Wakatipu Basin was a lost cause, and neither do we⁷¹⁰. However, it is clearly an issue that requires careful management.
- 1298. Mr Barr recommended in his reply evidence that this policy be reframed as follows:

"Encourage rural lifestyle and rural residential zone plan changes in preference to ad-hoc subdivision and development and ensure these occur in areas where the landscape can accommodate change."

⁷⁰⁷ Submission 696

⁷⁰⁸ Submission 806

⁷⁰⁹ Mr Chris Ferguson suggested in his evidence that the reference be to Special Zones for this reason

⁷¹⁰ That conclusion also accords with Mr Baxter's evidence that while the Wakatipu Basin is not composed of working farms any more, lots of properties in the Basin still look like farms, from which we infer they still have an identifiably *'rural'* character.

- 1299. We largely accept the thinking underpinning Mr Barr's recommendation. It follows that we do not accept the many submissions insofar as they sought that reference be made to rural living being enabled through resource consent applications (the epitome of ad-hoc development). Indeed, this policy is focussing on plan changes as an appropriate planning mechanism, in preference to development by a resource consent application. If anything, we think that needs to be made clearer.
- 1300. We do not think that specific reference needs to be made to plan reviews as an alternative planning mechanism to plan changes (as suggested by Mr Ferguson). On any plan review including management of residential development in rural areas, all of these issues will be considered afresh.
- 1301. Ideally also, this policy would refer to the new zone (the Wakatipu Basin Lifestyle Precinct) proposed in the Stage 2 Variationss, but we cannot presume that zoning will be confirmed after the hearing of submissions on the variations, and we lack jurisdiction to do so in any event.
- 1302. In summary, therefore, we recommend that Policy 6.3.1.6 be renumbered 6.3.20 and reworded as follows:

"Encourage Rural Lifestyle and Rural Residential Zone Plan Changes as the planning mechanism to provide for any new rural lifestyle and rural residential developments in preference to ad-hoc subdivision and development and ensure these zones are located in areas where the landscape can accommodate the change."

1303. Policy 6.3.2.3 as notified read:

"Recognise that proposals for residential subdivision or development in the Rural Zone that seek support from existing and consented subdivision or development have potential for adverse cumulative effects. Particularly where the subdivision and development would constitute sprawl along roads."

- 1304. Submissions on this policy included:
 - a. Seeking deletion of the final sentence referring to sprawl along roads⁷¹¹;
 - b. Seeking to insert reference to inappropriate development in the Rural Zone⁷¹²;
 - c. Seeking to delete this policy and the one following it, and substitute a policy that would ensure incremental subdivision and development does not degrade landscape character or visual amenity values including as a result of 'mitigation' of adverse effects⁷¹³.
- 1305. When Mr Barr appeared, we asked him what the words "*seeking support*" were intended to refer to, and he explained that this was intended to be a reference to the "*existing environment*" principle recognised in the case law⁷¹⁴. In his reply evidence, Mr Barr sought to make this clearer. He also recommended acceptance of a submission seeking deletion of the last sentence of the Policy, given that it duplicates matters covered in Policy 6.3.2.4.

⁷¹¹ Submission 456

⁷¹² Submission 600: Supported in FS1209; Opposed in FS1034

⁷¹³ Submission 761: Opposed in FS1015

⁷¹⁴ Acknowledging the observations of the High Court in *Royal Forest and Bird Protection Society v Buller District Council* [2013] NZHC1324 at [13] and following regarding the inappropriateness of it as a description of the relevant legal principles.

- 1306. We largely accept Mr Barr's recommendation. The exception is that we think that the reference to "*residential subdivision or development*" would benefit from clarification. The term 'rural living' was used extensively in the planning evidence we heard and we suggest that as an appropriate descriptor. We do not accept the suggestion in Submission 761 for the reasons set out in our discussion of the appropriate strategic policy in Chapter 3 governing rural character landscapes, a general policy of '*no degradation*' would in our view go too far.
- 1307. However, we think there is room for a more restrictive approach to *'mitigation'* of proposed developments, which is also suggested in this submission, but which more properly relates to Policy 6.3.2.5. This is addressed shortly.
- 1308. In summary, we recommend Policy 6.3.2.3 be renumbered 6.3.21 and amended to read:

"Require that proposals for subdivision or development for rural living in the Rural Zone take into account existing and consented subdivision or development in assessing the potential for adverse cumulative effects."

1309. Policy 6.3.2.4 as notified read:

"Have particular regard to the potential adverse effects on landscape character and visual amenity values from infill within areas with existing rural lifestyle development or where further subdivision and development would constitute sprawl along roads."

- 1310. Apart from Submission 761 already noted, submissions included a suggestion that reference to infill be deleted⁷¹⁵.
- 1311. Mr Barr recommended that that submission be accepted. We agree. To the extent the policy seeks to manage the adverse effects of infill development, this is caught by Policy 6.3.2.3 (now 6.3.21) and as Mr Jeff Brown noted in his evidence, the assessment should be the same for *'infill'* as for *'outfill'*. Accordingly, we recommend that the policy be renumbered 6.3.22 and worded:

"Have particular regard to the potential adverse effects on landscape, character and visual amenity values where further subdivision and development would constitute sprawl along roads."

1312. Policy 6.3.2.5 as notified read:

"Ensure incremental changes from subdivision and development do not degrade landscape quality, character or openness as a result of activities associated with mitigation of the visual effects of a proposed development such as a screening planting, mounding and earthworks."

- 1313. Submissions included:
 - a. Seeking deletion of the policy⁷¹⁶;
 - a. Seeking to delete or amend reference to "openness"⁷¹⁷;
 - b. Amending the policy to require a significant effect or to focus on significant values⁷¹⁸;

⁷¹⁵ Submission 456

⁷¹⁶ Submission 378: Opposed in FS1049 and FS1282

⁷¹⁷ Submissions 437, 456: Supported in FS1097; Opposed in FS1160

⁷¹⁸ Submissions 598 and 621: Supported in FS1287; Opposed in FS1282

- c. Seeking that specific reference to mitigation be deleted⁷¹⁹
- d. Softening the policy to be less directive⁷²⁰.
- 1314. Mr Barr did not recommend any changes to the policy as notified.
- 1315. As noted above in the discussion of the relief sought in Submission 761, we take the view that *'mitigation'* of adverse effects from subdivision and development should not be permitted itself to degrade important values. Clearly landscape quality and character qualify.
- 1316. The submissions challenging reference to openness in this context, however, make a reasonable point. The policy overlaps with others referring to openness and this duplication is undesirable. The submission of Hogans Gully Farming Ltd⁷²¹ suggested that "important views" be substituted. We regard this suggestion as having merit, since it captures an additional consideration.
- 1317. We also find the term *"screening planting"* difficult to understand. We think the intention is to refer to *"screen planting"*.
- 1318. In summary, therefore, we recommend that this policy be renumbered 6.3.23 and read:

"Ensure incremental changes from subdivision and development do not degrade the landscape quality or character, or important views, as a result of activities associated with mitigation of the visual effects of proposed development such as screen planting, mounding and earthworks."

- 1319. As above, we recognise that provision also needs to be made for regionally significant infrastructure in the management of activities in RCLs. Many of the considerations discussed above in relation to recognising the role of infrastructure in relation to the ONL policies also apply although clearly, given the lesser statutory protection for RCLs, a more enabling policy is appropriate in this context.
- 1320. Having said that, we still regard it as appropriate that infrastructure providers should seek to avoid significant adverse effects on the character of RCLs.
- 1321. In summary, we recommend that two new policies be inserted in this part of the PDP numbered 6.3.24 and 25, reading:

"Locate, design, operate and maintain regionally significant infrastructure so as to seek to avoid significant adverse effects on the character of the landscape, while acknowledging that location constraints and/or the nature of the infrastructure may mean that this is not possible in all cases.

In cases where it is demonstrated that regionally significant infrastructure cannot avoid significant adverse effects on the character of the landscape, such adverse effects shall be minimised."

1322. Policy 6.3.5.2 as notified read:

⁷¹⁹ Submission 621: Opposed in FS1282

⁷²⁰ Submission 696

⁷²¹ Submission 456

"Avoid adverse effects from subdivision and development that are:

- Highly visible from public places and other places which are frequented by members of the public generally (except any trail as defined in this Plan); and
- Visible from public roads."
- 1323. Again, a large number of submissions were made on this policy. Most of those submissions sought that the policy provide for avoiding, remedying or mitigating adverse effects (paralleling the ODP in this regard). Some submissions⁷²² sought deletion of visibility from public roads as a test.
- 1324. One submitter⁷²³ sought greater clarity that this policy relates to subdivision and development on RCLs. Another submitter⁷²⁴ sought reference be inserted to "*inappropriate subdivision, use and development*".
- 1325. Lastly, Transpower New Zealand Limited⁷²⁵ sought an explicit exclusion for regionally significant infrastructure.
- 1326. Having initially (in his Section 42A Report) recommended against any change to the notified policy, Mr Barr recommended in his reply evidence that this policy be qualified in two ways first to provide for avoiding, remedying or mitigating adverse effects, and secondly to limit the policy to focussing on visibility from public *'formed'* roads.
- 1327. We accept the point underlying the many submissions on this policy that avoiding adverse effects (given the clarification the Supreme Court has provided as to the meaning of "avoid" in *King Salmon*) poses too high a test when the precondition is whether a subdivision and development is visible from any public road. On the other hand, if the precondition is that the subdivision and development is "highly visible" from public places, we take the view that an avoidance approach is appropriate, because of the greater level of effect.
- 1328. The first bullet in Policy 6.3.5.2 also needs to be read in the light of the definition of trails, given that trails are excluded from the list of relevant public places.
- 1329. The current definition of trail reads:

"Means any public access route (excluding (a) roads and (b) public access easements created by the process of tenure review under The Crown Pastoral Land Act) legally created by way of grant of easement registered after 11 December 2007 for the purpose of providing public access in favour of the Queenstown Lakes District Council, the Crown or any of its entities."

1330. There are no submissions on this definition. However, we consider clarification is desirable as to the exclusions noted (which are places, the visibility from which will be relevant to the application of notified Policy 6.3.4.2). Among other things, we recommend that the status of public access routes over reserves be clarified. Such access routes will not be the subject of a grant of easement and so this is not a substantive change.

⁷²² E.g. Submissions 513, 515, 531, 537, 608: Supported in FS1097, FS1256, FS1286 and FS1292; Opposed in FS1034

⁷²³ Submission 761: Opposed in FS1015

⁷²⁴ Submission 806

⁷²⁵ Submission 805

1331. In summary, we recommend to the Stream 10 Hearing Panel that the definition of trail be amended to read:

"Means any public access route legally created by way of a grant of easement registered after 11 December 2007 for the purpose of providing public access in favour of the Queenstown Lakes District Council, the Crown or any of its entities, and specifically excludes:

- a. Roads, including road reserves;
- b. Public access easements created by the process of a tenure review under the Crown Pastoral Land Act; and
- c. Public access routes over any reserve administered by Queenstown Lakes District Council, the Crown or any of its entities."
- 1332. Returning to Policy 6.3.4.2, Mr Goldsmith⁷²⁶ sought to justify constraining the policy to refer to public formed roads on the basis that the policy should not apply to roads that were not actually used. He accepted, however, that paper roads were used in the District as cycle routes and agreed that visibility from such routes was something the policy might focus on.
- 1333. For the same reason, we do not accept Mr Barr's recommendation that the policy refer to public formed roads.
- 1334. Rather than insert an 'avoid, remedy or mitigate' type policy or some variation thereof (Mr Jeff Brown suggested "avoid or appropriately mitigate"), we prefer to provide greater direction by limiting the scope of the policy in other ways.
- 1335. Given that public roads are public places (and as such, would be used when testing whether a proposal would be highly visible), we recommend greater focus on narrowing the description of roads that are relevant for this aspect of the policy. To us, the key roads where visibility is important are those where the land adjoining the road forms the foreground for ONLs or ONFs. Effects on visual amenity from such roads are important because they diminish the visual amenity of the ONL or ONF.
- 1336. The second way in which we suggest the restrictiveness of the policy might be lessened is to make it clear that what is in issue are adverse effects on visual amenity, rather than any other adverse effects subdivision and development might have.
- 1337. Lastly, we recommend that the focus of the policy should be on subdivision, <u>use</u> and development as suggested in Submission 806. For the reasons set out above, we do not consider adding the word *"inappropriate"* would materially change the meaning of the policy.
- 1338. In summary, we recommend that Policy 6.3.5.2 be renumbered 6.3.26 and amended to read:

"Avoid adverse effects on visual amenity from subdivision, use and development that:

- a. is highly visible from public places and other places which are frequented by members of the public generally (except any trail as defined in this Plan); or
- b. forms the foreground for an Outstanding Natural Landscape or Outstanding Natural Feature when viewed from public roads."
- 1339. Policies 6.3.5.3 and 6.3.5.6 both deal with the concept of openness. As notified, they read:

⁷²⁶ Then appearing for GW Stalker Family Trust (Submission 535) and others.

- "6.3.5.3 Avoiding planting and screening, particularly along roads and boundaries, which would degrade openness where such openness is an important part of the landscape, quality or character;
- 6.3.5.6 Have regard to the adverse effects from subdivision and development on the open landscape character where it is open at present."
- 1340. Submissions on Policy 6.3.5.3 included:
 - a. Seeking amendment to refer to significant adverse effects on existing open landscape character⁷²⁷;
 - b. Seeking to substitute reference to views rather than openness, combined with emphasising that it is the appreciation of landscape quality or character which is important^{728;}
 - c. Seeking to reframe the policy to be enabling of planting and screening where it contributes to landscape quality or character⁷²⁹.
- 1341. Many submitters sought deletion of the policy in the alternative. One submitter⁷³⁰ sought that reference be made to inappropriate subdivision use and development.
- 1342. A similar range of submissions were made on Policy 6.3.5.6.
- 1343. A number of parties appearing before us on these policies emphasised to us the finding of the Environment Court in its 1999 ODP decision that protection of the open character of landscape should be limited to ONLs and ONFs and that non-outstanding landscapes might be improved both aesthetically and ecologically by appropriate planting⁷³¹.
- 1344. We note that the Court also mentioned views from scenic roads as an exception which might justify constraints on planting, so clearly in the Court's mind, it was not a legal principle that admitted of no exceptions.
- 1345. More generally, we think that open landscape character is not just an issue of views as many submitters suggest, although clearly views are important to visual amenity, and that a differentiation needs to be made between the floor of the Wakatipu Basin, on the one hand, and the Upper Clutha Basin on the other. It appears to us that the Environment Court's comments were made in the context of evidence (and argument) regarding the Wakatipu Basin. In that context, and on the evidence we heard, the focus should be on openness where it is important to landscape character (i.e. applying notified policy 6.3.5.3). We note that the Stage 2 Variations provide detailed guidance of the particular landscape values of different parts of the Wakatipu Basin.
- 1346. Dr Read identified the different landscape character of the Wakatipu Basin compared to the Upper Clutha Basin in her evidence, with the former being marked by much more intensive use and development, as well as being more enclosed, whereas the Upper Clutha Basin is marked by more extensive farming activities and is much bigger. She noted though that on

⁷²⁷ Submission 356: Supported in FS1097

⁷²⁸ Submissions 437, 456, 513, 515, 522, 531, 537, 608: Supported in FS1097, FS1256, FS1286 and FS1292; Opposed in FS1034

⁷²⁹ Submission 806

⁷³⁰ Submission 513

⁷³¹ C180/99 at [154]

the Hawea Flat, existing shelter belts mean that while more open, the Upper Clutha Basin is not as open as one might think.

1347. In summary, we recommend that Policies 6.3.5.3 and 6.3.5.6 be renumbered 6.3.27 and 6.3.28 and amended to read as follows:

"In the Wakatipu Basin, avoid planting and screening, particularly along roads and boundaries, that would degrade openness where such openness is an important part of its landscape quality or character.

In the Upper Clutha Basin, have regard to the adverse effects from subdivision and development on the open landscape character where it is open at present."

1348. Policy 6.3.5.5 as notified read:

"Encourage development to utilise shared accesses and infrastructure, to locate within the parts of the site where they will be least visible, and have the least disruption of the landform and rural character."

- 1349. Submissions on this policy sought variously, qualification to reflect what is operationally and technical feasible⁷³² and to delete reference to visibility substituting reference to minimising or mitigating disruption to natural landforms and rural character⁷³³.
- 1350. Mr Barr recommended acceptance of the substance of the latter submission. We agree. Visibility is dealt with by other policies and should not be duplicated in this context. However, saying both minimise or mitigate would make the policy unclear. Consistent with the existing wording, minimisation is the correct focus.
- 1351. We do not consider that qualification is necessary to refer to operational and technical feasibility given that the policy only seeks to encourage the desired outcomes.
- 1352. We do accept, however, that the focus should be on 'natural' landforms, as opposed to any landforms that might have been created artificially.
- 1353. In summary, we recommend that Policy 6.3.5.5 be renumbered 6.3.29 and amended to read:

"Encourage development to utilise shared accesses and infrastructure, and to locate within the parts of the site where it will minimise disruption to the natural landform and to rural character."

1354. Policy 6.3.4.1 as notified read:

"Avoid subdivision and development that would degrade the important qualities of the landscape, character and amenity, particularly where there is little or no capacity to absorb change."

1355. While Mr Barr recommended that this policy be retained as is, the amendments we have recommended to notified Policy 6.3.1.3 (in relation to ONLs and ONFs) means that Policy

⁷³² Submission 635

⁷³³ Submission 836: Supported in FS1097

6.3.4.1 no longer serves a useful purpose. Accordingly, it should be deleted as a consequential change.

1356. The same reasoning prompts us to recommend deletion of Policy 6.3.1.11 which as notified, read:

"Recognise the importance of protecting the landscape character and visual amenity values particularly as viewed from public places."

- 1357. This policy has effectively been overtaken by the package of policies we have recommended and should be deleted as a consequential change.
- 1358. Policy 6.3.1.11 was almost identical to notified Policy 6.3.4.3 which read:

"Have regard to adverse effects on landscape character and visual amenity values as viewed from public places, with emphasis on views from formed roads."

- 1359. It too should be deleted as a consequential change.
- 1360. Policy 6.3.5.1 as notified read:

"Allow subdivision and development only where it will not degrade landscape quality or character, or diminish the visual amenity values identified for any Rural Landscape."

- 1361. While Mr Barr recommended that this policy remain as is, it overlaps (and conflicts) with Policy 3.3.32 that we have recommended.
- 1362. Accordingly, we recommend that this policy be deleted as a consequential change.
- 1363. Lastly, under this heading, we should discuss Policies 6.3.2.1 and 6.3.2.2, which relate to residential development in the rural zones. As notified, these policies read respectively:

"Acknowledge that subdivision and development in the rural zones, specifically residential development, has a finite capacity if the District's landscape quality, character and amenity values are to be sustained.

Allow residential subdivision only in locations where the District's landscape character and visual amenity would not be degraded."

- 1364. While Mr Barr recommended that these policies be retained, we have a number of issues with them. As discussed in the context of Objective 3.2.5.2, a Plan provision referring to finite capacity for development is of little use without a statement as to where the line is drawn, and where existing development is in relation to the line. More materially, the two policies purport to govern development across the rural zones and therefore encompasses ONLs, ONFs and Rural Character Landscapes. We have endeavoured to emphasise the different tests that need to be applied, depending on whether a landscape is an ONL (or ONF) or not.
- 1365. Last but not least, these policies overlap (and in some respects conflict) with other policies we have recommended in Chapter 3 (specifically 3.3.21-23, 3.3.30 and 3.3.32) and in Chapter 6 (specifically 6.3.12). Therefore, we recommend they be deleted.

1366. In summary, having reviewed the policies in this section, we consider that individually and collectively with the policies of Chapter 3 and the balance of this chapter, these policies are the most appropriate way, at a strategic level, to achieve the objectives in Chapter 3 relevant to use, development and protection of landscapes that are not ONLs or ONFs – principally Objective 3.2.5.2 but also including Objectives 3.2.1.1, 3.2.1.7, 3.2.1.8, 3.2.1.9, 3.2.3.1, 3.2.4.1 and 3.2.7.1.

8.8. Policies – Managing Activities on Lakes and Rivers

1367. Policy 6.3.6.1 as notified read:

"Control the location, intensity and scale of buildings, jetties, moorings and utility structures on the surface and margins of water bodies and ensure these structures maintain or enhance the landscape quality, character and amenity values."

- 1368. Submissions on this policy sought variously:
 - a. Qualification of amenity values to refer to "visual amenity values"⁷³⁴;
 - a. Deletion of the latter part of the policy identifying the nature of the controls intended⁷³⁵;
 - b. Qualifying the reference to enhancement so that it occurs "where appropriate"⁷³⁶;
 - c. Qualifying the policy so it refers to management rather than controlling, identifies the importance of lakes and rivers as a resource and refers to avoiding, remedying or mitigating effects⁷³⁷.
- 1369. Mr Barr recommended that the word *"infrastructure"* be substituted for utility structures as the only suggested change to this policy. This is more consistent with the terminology of the PDP and we do not regard it as a substantive change.
- 1370. Against the background of recommended Objective 3.2.4.3, which seeks that the natural character of the beds and margins of lakes, rivers and wetlands is preserved or enhanced, it is appropriate that buildings on the surface and margins of water bodies are controlled so as to assist achievement of the objective. For the same reason, a generalised "avoid, remedy or mitigate" policy is not adequate.
- 1371. We also do not consider that adding the words "*where appropriate*" will provide any additional guidance to the application of the policy.
- 1372. Further, we do not agree that reference to amenity values should be qualified and restricted to just visual amenity. To make that point clear requires a minor drafting change.
- 1373. We also recommend that the word "the" before landscape be deleted to avoid any ambiguity as to which values are in issue. Again, we consider that this is a minor non-substantive change.
- 1374. In summary, we recommend that these, together with the drafting change suggested by Mr Barr be the only substantive amendments, with the result that the policy, now renumbered 6.3.30, would read as follows:

⁷³⁴ Submission 110

⁷³⁵ Submission 621

⁷³⁶ Submission 635

⁷³⁷ Submission 766 and 806: Supported in FS1341

"Control the location, intensity and scale of buildings, jetties, moorings and infrastructure on the surface and margins of water bodies and ensure these structures maintain or enhance landscape quality and character, and amenity values."

1375. Policy 6.3.6.2 as notified read:

"Recognise the character of the Frankton Arm including the established jetties and provide for these on the basis that the visual qualities of the District's distinctive landscapes are maintained and enhanced."

- 1376. Submissions on this policy included:
 - a. A request to refer to the "*modified*" character of the Arm and to delete reference to how the Arm should be managed⁷³⁸.
 - b. A request to provide greater guidance as to how this policy will be applied to applications for new structures and activities and to support the importance of providing a water based public transport system⁷³⁹
- 1377. Mr Barr did not recommend any change to this policy.
- 1378. We consider that, as with Policy 6.3.6.1, the relief suggested in Submission 621 would not be consistent with Objective 3.2.4.5. Having said that, to the extent that the existing character of the Frankton Arm is modified, the policy already provides for that. To the extent that other submissions seek greater guidance on how this policy might be applied, it is supplemented by more detailed provisions in the Rural Zone Chapter.
- 1379. Accordingly, we do not recommend any changes to this policy other than to renumber it 6.3.31.
- 1380. Policy 6.3.6.3 as notified read:

"Recognise the urban character of Queenstown Bay and provide for structures and facilities providing they protect, maintain or enhance the appreciation of the District's distinct landscapes."

- 1381. Submissions on this policy sought to delete the proviso⁷⁴⁰ and to seek additional guidance along the same lines as sought for the previous policy⁷⁴¹
- 1382. Mr Barr did not recommend any change.
- 1383. With one minor exception, we agree. A policy that recognises and provides for something with no indication of the extent of that provision is not satisfactory, as it provides no guidance to the implementation of the PDP. However, as with the previous policy, more detailed guidance is provided in the relevant zone chapter⁷⁴².

⁷³⁸ Submission 621

⁷³⁹ Submissions 766 and 806: Supported in FS1341

⁷⁴⁰ Submission 621

⁷⁴¹ Submissions 766, 608 and 806: Supported in FS1341

⁷⁴² Chapter 12: Queenstown Town Centre Zone

1384. The exception noted above relates to the reference to "*distinct*" landscapes in the policy. This appears to be a typographical error. The term should be "*distinctive*". Correcting that error, the policy we recommend, renumbered 6.3.31, is:

"Recognise the urban character of Queenstown Bay and provide for structures and facilities providing they protect, maintain or enhance the appreciation of the District's distinctive landscapes."

1385. It is notable that the three policies we have just reviewed under the heading Lakes and Rivers all relate to structures and other facilities on the surface and margins of the District's water bodies. There is no policy specifically relating to the use of the surface of the District's water bodies. That omission was the subject of comment in the evidence. We have already discussed the submission of Kawarau Jet Services Limited⁷⁴³ seeking a new policy worded:

"Provide for a range of appropriate Recreational and Commercial Recreational activities in the rural areas and on the lakes and rivers of the District."

- 1386. In the part of this report discussing Chapter 3⁷⁴⁴, we said that we thought it appropriate that commercial recreation activities in rural areas be addressed there and that the specific issue of commercial recreation activities on the District's waterways be addressed in Chapter 6. We also note the submission of Real Journeys Limited⁷⁴⁵ seeking, as part of greater recognition for tourism activities at a policy level, protection for "*existing transport routes and access to key visitor attractions from incompatible uses and development of land and water*".
- 1387. Mr Ben Farrell provided evidence on this submission. Mr Farrell supported the concept proposed in the Real Journeys' submission that there be a separate chapter for water, as he described it, *"to more appropriately recognise and provide for the significance of fresh water"*.
- 1388. When Mr Farrell appeared at the hearing in person, he clarified that what he was suggesting was greater emphasis on water issues and that this might be achieved either by a separate chapter, or at least a separate suite of provisions. He summarised his position as being one where he was not seeking substantive change in the provisions, but rather to focus attention on it as an issue. He noted specifically that the landscape provisions seemed silent on water.
- 1389. We concur that there appears insufficient emphasis on water issues in Chapter 6. We have endeavoured to address that by appropriate headings, but we think that the Kawarau Jet submission points the way to a need to address both recreational and commercial use of the District's waterways in policy terms.
- 1390. Having said that, we think that there are flaws with the relief Kawarau Jet has sought. As the Real Journeys' submission indicates, one of the issues that has to be confronted in the implementation of the PDP is competition for access to the District's waterways. A policy providing for a range of activities on lakes and rivers could be read as implying that every waterway needs to accommodate a range of activities, whereas the reality is that in many situations, access is constrained because the waterways in question are not of sufficient breadth or depth to accommodate all potential users.

⁷⁴³ Submission 307

Refer Section 3.14 above

⁷⁴⁵ Submission 621

- 1391. The Kawarau Jet submission does not provide a sufficient jurisdictional basis for us to recommend direction on how these issues should be resolved. The Real Journeys' submission gets closer to the point, but only addresses some of the issues. One point that can be made is that any general policy is not intended to cut across the more detailed policies already governing structures. Other than that however, while we would prefer a more directive policy, we have concluded that the best that can be done in the context of Chapter 6 is a policy that provides a framework for more detailed provisions in Chapters 12 and 21.
- 1392. We also do not consider that commercial use should be limited to commercial recreation that would exclude water taxis and ferry services, and we do not consider there is a case for doing that.
- 1393. Accordingly, we recommend a new policy numbered 6.3.33, worded as follows:

"Provide for appropriate commercial, and recreational activities on the surface of water bodies that do not involve construction of new structures."

- 1394. Contact Energy⁷⁴⁶ sought a new policy, seeking to recognise changes to landscape values on a seasonal basis resulting from electricity generation facilities. The submitter's focus is obviously on changes to levels and flows in Lake Hawea and the Hawea River resulting from operation of the Hawea Control Structure. Those activities are regional council matters and we do not consider the proposed policy is required in this context.
- 1395. In summary, within the jurisdictional limits we are working within, we consider that the policies we have recommended in relation to lakes and rivers are the most appropriate way, at a strategic level, to achieve the objectives of Chapter 3 applying to waterways specifically Objectives 3.2.1.1, 3.2.1.7, 3.2.4.1, 3.2.4.3, 3.2.4.4, 3.2.5.1 and 3.2.5.2.
- 1396. We have also stood back and reflected on the policies and other provisions of Chapter 6 as a whole. For the reasons set out above, we consider that individually and collectively the policies are the provisions recommended represent the most appropriate way to achieve the objectives of Chapter 3 relevant to landscape and rural character.

9. PART D RECOMMENDATIONS

- 1397. As with Chapters 3 and 4, Appendix 1 contains our recommended Chapter 6.
- 1398. In addition, we recommend⁷⁴⁷ that the Stream 10 Hearing Panel consider addition of a new definition of 'subdivision and development' be inserted in Chapter 2, worded as follows:

"Subdivision and Development - includes subdivision, identification of building platforms, any buildings and associated activities such as roading, earthworks, lighting, landscaping, planting and boundary fencing and access/gateway structures".

1399. We also recommend⁷⁴⁸ the Stream 10 Hearing Panel consider amendment of the existing definition of 'trail' as follows:

⁷⁴⁶ Submission 580: Opposed in FS1040

⁷⁴⁷ Refer the discussion of this point at Section 8.4 above.

⁷⁴⁸ Refer in this instance to Section 8.7above.

Trail – means any public access route legally created by way of a grant of easement registered after 11 December 2007 for the purpose of providing public access in favour of the Queenstown Lakes District Council, the Crown or any of its entities, <u>and specifically excludes:</u>

- a. <u>roads, including road reserves;</u>
- *d.* public <u>access easements created by the process of tenure review under the Crown Pastoral</u> Land Act; and
- *e.* public <u>access routes over any reserve administered by Queenstown Lakes District Council,</u> <u>the Crown or any of its entities</u>

27 SUBDIVISION & DEVELOPMENT



27.1 Purpose

Subdivision and the resultant development enables the creation of new housing and land use opportunities, and is a key driver of the District's economy. The council will support subdivision that is well designed, is located in the appropriate locations anticipated by the District Plan with the appropriate capacity for servicing and integrated transportation.

All subdivision requires resource consent unless specified as a permitted activity. It is recognised that subdivisions will have a variable nature and scale with different issues to address. Good subdivision design, servicing and the appropriate management of natural hazards are underpinned by a shared objective to create healthy, attractive and safe places.

Good subdivision can help to create neighbourhoods and places that people want to live or work within, and should also result in more environmentally responsive development that reduces car use, encourages walking and cycling, and maximises access to sunlight.

Good subdivision design will be encouraged by the use of the QLDC Subdivision Design Guidelines 2015. The QLDC Subdivision Design Guidelines includes subdivision and urban design principles and outcomes that give effect to the objectives and policies of the Subdivision and Strategic Directions Chapters, in both designing and assessing subdivision proposals in urban areas. Proposals at odds with this document are not likely to be consistent with the policies of the Subdivision and Strategic Directions chapters, and therefore, may not achieve the purpose of the Act. Some aspects of the Subdivision Design Guidelines may be relevant to rural subdivisions.

The QLDC Land Development and Subdivision Code of Practice provides assistance in the design of subdivision and development infrastructure in the District and should also be considered by subdivision applicants.

The Council uses its Development Contributions Policy set out in its 10 Year Plan to fix the contributions payable by subdividers for infrastructure upgrades. That policy operates in parallel with the provisions of this chapter and should also be referred to by subdivision consent applicants.

The subdivision chapter is the primary method to ensure that the District's neighbourhoods are quality environments that take into account the character of local places and communities.

27.2

Objectives and Policies - District Wide

27.2.1 **Objective** - Subdivision that will enable quality environments to ensure the District is a desirable place to live, visit, work and play.

- Policies **27.2.1.1** Require subdivision infrastructure to be constructed and designed so that it is fit for purpose, while recognising opportunities for innovative design.
 - **27.2.1.2** Enable urban subdivision that is consistent with the QLDC Subdivision Design Guidelines 2015, recognising that good subdivision design responds to the neighbourhood context and the opportunities and constraints of the application site.
 - **27.2.1.3** Require that allotments are a suitable size and shape, and are able to be serviced and developed for the anticipated land use under the applicable zone provisions.

- **27.2.1.4** Discourage non-compliance with minimum allotment sizes. However, where minimum allotment sizes are not achieved in urban areas, consideration will be given to whether any adverse effects are mitigated or compensated by providing:
 - a. desirable urban design outcomes;
 - b. greater efficiency in the development and use of the land resource;
 - c. affordable or community housing.
- **27.2.1.5** Recognise that there is an expectation by future landowners that the key effects of and resources required by anticipated land uses will have been resolved through the subdivision approval process.
- **27.2.1.6** Ensure the requirements of other relevant agencies are fully integrated into the subdivision development process.
- **27.2.1.7** Recognise there will be certain subdivision activities, such as boundary adjustments, that will not require the provision of services.

27.2.2 Objective - Subdivision design achieves benefits for the subdivider, future residents and the community.

- Policies **27.2.2.1** Ensure subdivision design provides a high level of amenity for future residents by aligning roads and allotments to maximise sunlight access.
 - **27.2.2.2** Ensure subdivision design maximises the opportunity for buildings in urban areas to front the road.
 - **27.2.2.3** Locate open spaces and reserves in appropriate locations having regard to topography, accessibility, use and ease of maintenance, while ensuring these areas are a practicable size for their intended use.
 - 27.2.2.4 Urban subdivision shall seek to provide for good and integrated connections and accessibility to:
 - a. existing and planned areas of employment;
 - b. community facilities;
 - c. services;
 - d. trails;
 - e. public transport; and
 - f. existing and planned adjoining neighbourhoods, both within and adjoining the subdivision area.

- **27.2.2.5** Urban subdivision design will integrate neighbourhoods by creating and utilising connections that are easy and safe to use for pedestrians and cyclists and that reduce vehicle dependence within the subdivision.
- **27.2.2.6** Encourage innovative subdivision design that responds to the local context, climate, landforms and opportunities for views or shelter.
- **27.2.2.7** Promote informal surveillance for safety in urban areas through overlooking of open spaces and transport corridors from adjacent sites and dwellings and by effective lighting.
- **27.2.2.8** Manage subdivision within the National Grid Corridor or near to electricity distribution lines to facilitate good amenity and urban design outcomes, while minimising potential adverse effects (including reverse sensitivity effects) on the National Grid and avoiding, remedying or mitigating potential adverse effects (including reverse sensitivity effects) on electricity distribution lines.

27.2.3 **Objective** - The potential of small scale and infill subdivision in urban areas is recognised and provided for while acknowledging their design limitations.

- Policies **27.2.3.1** Accept that small scale subdivision in urban areas, (for example subdivision involving the creation of fewer than four allotments), and infill subdivision where the subdivision involves established buildings, might have limited opportunities to give effect to policies 27.2.2.4, 27.2.2.5 and 27.2.2.7.
 - **27.2.3.2** While acknowledging potential limitations, encourage small scale and infill subdivision in urban areas to:
 - a. ensure lots are shaped and sized to allow adequate sunlight to living and outdoor spaces, and provide adequate on-site amenity and privacy;
 - b. where possible, locate lots so that they over-look and front road and open spaces;
 - c. avoid the creation of multiple rear sites, except where avoidance is not practicable;
 - d. where buildings are constructed with the intent of a future subdivision, encourage site and development design to maintain, create and enhance positive visual coherence of the development with the surrounding neighbourhood;
 - e. identify and create opportunities for connections to services and facilities in the neighbourhood.

27.2.4 Objective - Natural features, indigenous biodiversity and heritage values are identified, incorporated and enhanced within subdivision design.

- Policies **27.2.4.1** Incorporate existing and planned waterways and vegetation into the design of subdivision, transport corridors and open spaces where that will maintain or enhance biodiversity, riparian and amenity values.
 - **27.2.4.2** Ensure that subdivision and changes to the use of land that result from subdivision do not reduce the values of heritage features and other protected items scheduled or identified in the District Plan.
 - **27.2.4.3** Encourage subdivision design to protect and incorporate archaeological sites or cultural features, recognising these features can contribute to and create a sense of place. Where applicable, have regard to Maori culture and traditions in relation to ancestral lands, water, sites, wāhi tapu and other taonga.
 - **27.2.4.4** Encourage initiatives to protect and enhance landscape, vegetation and indigenous biodiversity by having regard to:
 - a. whether any landscape features or vegetation are of a sufficient value that they should be retained and the proposed means of protection;
 - b. where a reserve is to be set aside to provide protection to vegetation and landscape features, whether the value of the land so reserved should be off-set against the development contribution to be paid for open space and recreation purposes.

27.2.5 **Objective** - Infrastructure and services are provided to new subdivisions and developments.

Transport, Access and Roads

topographical features.

Policies
27.2.5.1 Integrate subdivision roading with the existing road networks in a safe and efficient manner that reflects expected traffic levels and the provision for safe and convenient walking and cycling. For the purposes of this policy, reference to 'expected traffic levels' refers to those traffic levels anticipated as a result of the zoning of the area in the District Plan.
27.2.5.2 Ensure safe and efficient pedestrian, cycle and vehicular access is provided to all lots created by subdivision and to all developments.
27.2.5.3 Provide linkages to public transport networks, and to trail, walking and cycling networks, where useful linkages can be developed.
27.2.5.4 Ensure the physical and visual effects of subdivision and roading are minimised by utilising existing

- **27.2.5.5** Ensure appropriate design and amenity associated with roading, vehicle access ways, trails and trail connections, walkways and cycle ways are provided for within subdivisions by having regard to:
 - a. the location, alignment, gradients and pattern of roading, vehicle parking, service lanes, access to lots, trails, walkways and cycle ways, and their safety and efficiency;
 - b. the number, location, provision and gradients of access ways and crossings from roads to lots for vehicles, cycles and pedestrians, and their safety and efficiency;
 - c. the standard of construction and formation of roads, private access ways, vehicle crossings, service lanes, walkways, cycle ways and trails;
 - d. the provision and vesting of corner splays or rounding at road intersections;
 - e. the provision for and standard of street lighting, having particular regard to siting and location, the provision for public safety and the avoidance of upward light spill adversely affecting views of the night sky;
 - f. the provision of appropriate tree planting within roads;
 - g. any requirements for widening, formation or upgrading of existing roads;
 - h. any provisions relating to access for future subdivision on adjoining land;
 - i. the provision and location of public transport routes and bus shelters.

Water supply, stormwater, wastewater

27.2.5.6 All new lots shall be provided with connections to a reticulated water supply, stormwater disposal and/or sewage treatment and disposal system, where such systems are available or should be provided for.

Water

- **27.2.5.7** Ensure water supplies are of a sufficient capacity, including fire fighting requirements, and of a potable standard, for the anticipated land uses on each lot or development.
- **27.2.5.8** Encourage the efficient and sustainable use of potable water by acknowledging that the Council's reticulated potable water supply may be restricted to provide primarily for households' living and sanitation needs and that water supply for activities such as irrigation and gardening may be expected to be obtained from other sources.
- **27.2.5.9** Encourage initiatives to reduce water demand and water use, such as roof rain water capture and use and greywater recycling.
- **27.2.5.10** Ensure appropriate water supply, design and installation by having regard to:
 - a. the availability, quantity, quality and security of the supply of water to the lots being created;
 - b. water supplies for fire fighting purposes;
 - c. the standard of water supply systems installed in subdivisions, and the adequacy of existing supply systems outside the subdivision;
 - d. any initiatives proposed to reduce water demand and water use.

Stormwater

27.2.5.11 Ensure appropriate stormwater design and management by having regard to:

- a. any viable alternative designs for stormwater management that minimise run-off and recognises stormwater as a resource through re-use in open space and landscape areas;
- b. the capacity of existing and proposed stormwater systems;
- c. the method, design and construction of the stormwater collection, reticulation and disposal systems, including connections to public reticulated stormwater systems;
- d. the location, scale and construction of stormwater infrastructure;
- e. the effectiveness of any methods proposed for the collection, reticulation and disposal of stormwater runoff, including opportunities to maintain and enhance water quality through the control of water-borne contaminants, litter and sediments, and the control of peak flow.
- **27.2.5.12** Encourage subdivision design that includes the joint use of stormwater and flood management networks with open spaces and pedestrian/cycling transport corridors and recreational opportunities where these opportunities arise and will maintain the natural character and ecological values of wetlands and waterways.

Wastewater

- **27.2.5.13** Treat and dispose of sewage in a manner that:
 - a. maintain public health;
 - b. avoids adverse effects on the environment in the first instance; and
 - c. where adverse effects on the environment cannot be reasonably avoided, mitigates those effects to the extent practicable.
- **27.2.5.14** Ensure appropriate sewage treatment and disposal by having regard to:
 - a. the method of sewage treatment and disposal;
 - b. the capacity of, and impacts on, the existing reticulated sewage treatment and disposal system;
 - c. the location, capacity, construction and environmental effects of the proposed sewage treatment and disposal system.
- **27.2.5.15** Ensure that the design and provision of any necessary infrastructure at the time of subdivision takes into account the requirements of future development on land in the vicinity.

Energy Supply and Telecommunications

- **27.2.5.16** Ensure adequate provision is made for the supply and installation of reticulated energy, including street lighting, and communication facilities for the anticipated land uses while:
 - a. providing flexibility to cater for advances in telecommunication and computer media technology, particularly in remote locations;

- ensure the method of reticulation is appropriate for the visual amenity and landscape values of the area by generally requiring services are underground, and in the context of rural environments where this may not be practicable, infrastructure is sited in a manner that minimises visual effects on the receiving environment;
- c. generally require connections to electricity supply and telecommunications systems to the boundary of the net area of the lot, other than lots for access, roads, utilities and reserves.

Easements

- **27.2.5.17** Ensure that services, shared access and public access is identified and managed by the appropriate easement provisions.
- **27.2.5.18** Ensure that easements are of an appropriate size, location and length for the intended use of both the land and easement.

27.2.6 **Objective** - Esplanades created where opportunities arise.

- Policies **27.2.6.1** Create esplanade reserves or strips where they would provide nature conservation, natural character, natural hazard mitigation, infrastructural or recreational benefits. In particular, Council will encourage esplanades where they:
 - a. are important for public access or recreation, would link with existing or planned trails, walkways or cycleways, or would create an opportunity for public access;
 - b. have high actual or potential value with regard to the maintenance of indigenous biodiversity;
 - c. comprise significant indigenous vegetation or significant habitats of indigenous fauna;
 - d. are considered to comprise an integral part of an outstanding natural feature or outstanding natural landscape;
 - e. would benefit from protection, in order to safeguard the life supporting capacity of the adjacent lake and river;
 - f. would not put an inappropriate burden on Council, in terms of future maintenance costs or issues relating to natural hazards affecting the land.
 - **27.2.6.2** Use opportunities through the subdivision process to improve the level of protection for the natural character and nature conservation values of lakes and rivers, as provided for in Section 230 of the Act.

27.2.7 **Objective** - Boundary adjustments, cross-lease and unit title subdivision are provided for.

Policies **27.2.7.1** Enable cross-lease and unit title subdivision of existing units in urban areas without the need to obtain resource consent where there is no potential for adverse effects associated with the change in boundary location.

- 27.2.7.2 Ensure boundary adjustment, cross-lease and unit title subdivisions are appropriate with regard to:
 - a. the location of the proposed boundaries;
 - b. in rural areas, the location of boundaries with regard to approved residential building platforms, existing buildings, and vegetation patterns and existing or proposed accesses;
 - c. boundary treatment;
 - d. the location and terms of existing or proposed easements or other arrangements for access and services.

27.3 Location-specific objectives and policies

In addition to the district wide objectives and policies in Part 27.2, the following objectives and policies relate to subdivision in specific locations.

Peninsula Bay

27.3.1 **Objective** - Ensure effective public access is provided throughout the Peninsula Bay land.

- Policies **27.3.1.1** Ensure that before any subdivision or development occurs within the Peninsula Bay Lower Density Suburban Residential Zone, a subdivision consent has been approved confirming easements for the purposes of public access through the Open Space Zone.
 - **27.3.1.2** Within the Peninsula Bay site, to ensure that public access is established through the vesting of reserves and establishment of easements prior to any further subdivision.
 - **27.3.1.3** Ensure that easements for the purposes of public access are of an appropriate size, location and length to provide a high quality, recreational resource, with excellent linkages, and opportunities for different community groups.

Kirimoko

27.3.2 Objective - A liveable urban environment that achieves best practice in urban design; the protection and incorporation of landscape and environmental features into the design of the area; and high quality built form.

- Policies **27.3.2.1** Protect the landscape quality and visual amenity of the Kirimoko Block and preserve sightlines to local natural landforms.
 - **27.3.2.2** Protect the natural topography of the Kirimoko Block and incorporate existing environmental features into the design of the site.
 - **27.3.2.3** Ensure that urban development of the site is restricted to lower areas and areas of concealed topography, such as gullies and that visually sensitive areas such as the spurs are left undeveloped.
 - **27.3.2.4** Ensure the provision of open space and community facilities that are suitable for the whole community and that are located in safe and accessible areas.
 - **27.3.2.5** Develop an interconnected network of streets, footpaths, walkways and open space linkages that facilitate a safe, attractive and pleasant walking, cycling and driving environment.
 - **27.3.2.6** Provide for road and walkway linkages to neighbouring developments.
 - **27.3.2.7** Ensure that all roads are designed and located to minimise the need for extensive cut and fill and to protect the natural topographical layout and features of the site.
 - **27.3.2.8** Minimise disturbance of existing native plant remnants and enhance areas of native vegetation by providing linkages to other open space areas and to areas of ecological value.
 - **27.3.2.9** Design for stormwater management that minimises run-off and recognises stormwater as a resource through re-use in open space and landscape areas.
 - **27.3.2.10** Require the roading network within the Kirimoko Block to be planted with appropriate trees to create a green living environment appropriate to the areas.

Large Lot Residential A Zone between Studholme Road and Meadowstone Drive.

27.3.3 Objective - Landscape and amenity values of the zone's low density character and transition with rural areas be recognised and protected.

- Policies **27.3.3.1** Have regard to the impact of development on landscape values of the neighbouring rural areas and features of these areas, with regard to minimising the prominence of housing on ridgelines overlooking the Wanaka township.
 - **27.3.3.2** Subdivision and development within land located on the northern side of Studholme Road shall have regard to the adverse effects of development and associated earthworks on slopes, ridges and skylines.

Bob's Cove Rural Residential Zone (excluding sub-zone)

27.3.4 **Objective** - The special character of the Bob's Cove Rural Residential Zone is recognised and provided for.

Policies **27.3.4.1** In order to maintain the rural character of the zone, any required street lighting shall be low in height from the ground, of reduced lux spill and directed downwards to avoid adverse effects on views of the night sky.

Ferry Hill Rural Residential Sub-Zone

27.7.6 Objective - Maintain and enhance visual amenity values and landscape character within and around the Ferry Hill Rural Residential Sub-Zone.

- Policies **27.7.6.1** At the time of considering a subdivision application, the following matters shall be had particular regard to:
 - a. The subdivision design has had regard to minimising the number of accesses to roads;
 - b. the location and design of on-site vehicular access avoids or mitigates adverse effects on the landscape and visual amenity values by following the natural form of the land to minimise earthworks, providing common driveways and by ensuring that appropriate landscape treatment is an integral component when constructing such access;

- c. the extent to which plantings with a predominance of indigenous species enhances the naturalness of the escarpment within Lots 18 and 19 as shown on the Concept Development Plan for the Ferry Hill Rural Residential sub-zone;
- d. The extent to which the species, location, density, and maturity of the planting is such that residential development in the Ferry Hill Rural Residential sub-zone will be successfully screened from views obtained when travelling along Tucker Beach Road¹.

Wyuna Station Rural Lifestyle Zone

27.3.5 **Objective** - Provision for a deferred rural lifestyle zone on the terrace to the east of, and immediately adjoining, the Glenorchy Township.

Policies **27.3.5.1** Prohibit or defer development of the zone until such a time that:

- a. the zone can be serviced by a reticulated wastewater disposal scheme within the property that services both the township and proposed zone. This may include the provision of land within the zone for such purpose; or
- b. the zone can be serviced by a reticulated wastewater disposal scheme located outside of the zone that has capacity to service both the township and proposed zone; or
- c. the zone can be serviced by an on-site (individual or communal) wastewater disposal scheme no sooner than two years from the zone becoming operative on the condition that should a reticulated scheme referred to above become available and have capacity within the next three years then all lots within the zone shall be required to connect to that reticulated scheme.

27.3.6 Objective - Subject to Objective 27.3.5, rural living development is enabled in a way that maintains the visual amenity values that are experienced from the Glenorchy Township, Oban Street and the Glenorchy-Paradise Road.

Policies

- **27.3.6.1** The subdivision design, identification of building platforms and associated mitigation measures shall ensure that built form and associated activities within the zone are reasonably inconspicuous when viewed from Glenorchy Township, Oban Street or the Glenorchy-Paradise Road. Measures to achieve this include:
 - a. prohibiting development over the sensitive areas of the zone via building restriction areas;
 - b. appropriately locating buildings within the zone, including restrictions on future building bulk;
 - c. using excavation of the eastern part of the terrace to form appropriate building platforms;
 - d. using naturalistic mounding of the western part of the terrace to assist visual screening of development;

- e. using native vegetation to assist visual screening of development;
- f. the maximum height of buildings shall be 4.5m above ground level prior to any subdivision development.
- **27.3.6.2** Maintain and enhance the indigenous vegetation and ecosystems within the building restriction areas of the zone and to suitably and comprehensively maintain these areas into the future. As a minimum, this shall include:
 - a. methods to remove or kill existing wilding exotic trees and weed species from the lower banks of the zone area and to conduct this eradication annually;
 - b. methods to exclude and/or suitably manage pests within the zone in order to foster growth of indigenous vegetation within the zone, on an ongoing basis;
 - c. a programme or list of maintenance work to be carried out on a year to year basis on order to bring about the goals set out above.

Jacks Point Zone

27.3.7 Objective - Subdivision occurs consistent with the Jacks Point Structure Plan.

- Policies **27.3.7.1** Ensure that subdivision and development achieves the objectives and policies located within Chapter 41.
 - **27.3.7.2** Within the R(HD) Activity Areas, subdivision design shall provide for the following matters:
 - a. the development and suitability of public transport routes, pedestrian and cycle trail connections within and beyond the Activity Area;
 - b. mitigation measures to ensure that no building will be highly visible from State Highway 6 or Lake Wakatipu;
 - c. road and street designs;
 - d. the location and suitability of proposed open spaces;
 - e. commitments to remove wilding trees.
 - **27.3.7.3** Within the R(HD-SH) Activity Areas, minimise the visual effects of subdivision and future development on landscape and amenity values as viewed from State Highway 6.
 - **27.3.7.4** Within the R(HD) Activity Area, in the consideration of the creation of sites sized less than 550m², particular regard shall be given to the following matters and whether they should be given effect to by imposing appropriate legal mechanism of controls over:
 - a. building setbacks from boundaries;
 - b. location and heights of garages and other accessory buildings;

- c. height limitations for parts of buildings, including recession plane requirements;
- d. window locations;
- e. building coverage;
- f. roadside fence heights.
- **27.3.7.5** Within the OS Activity Areas shown on the Jacks Point Zone Structure Plan, implement measures to provide for the establishment and management of open space, including native vegetation.
- 27.3.7.6 Within the R(HD) A E Activity Areas, ensure cul-de-sacs are straight (+/- 15 degrees).
- **27.3.7.7** In the Hanley Downs areas where subdivision of land within any Residential Activity Area results in allotments less than 550m2 in area:
 - a. such sites are to be configured:
 - i. with good street frontage;
 - ii. to enable sunlight to existing and future residential units;
 - iii. to achieve an appropriate level of privacy between homes;
 - b. parking, access and landscaping are to be configured in a manner which:
 - i. minimises the dominance of driveways at the street edge;
 - ii. provides for efficient use of the land;
 - iii. maximises pedestrian and vehicular safety; and.
 - iv. addresses nuisance effects such as from vehicle lights.
 - c. subdivision design should ensure:
 - i. public and private spaces are clearly demarcated, and ownership and management arrangements are proposed to appropriately manage spaces in common ownership.
 - d. consideration is to be given as to whether design parameters are required to be secured through an appropriate legal mechanism. These are height, building mass, window sizes and locations, building setbacks, fence heights, locations and transparency, building materials and landscaping.

Waterfall Park

27.3.8 Objective – Subdivision that provides for a range of visitor, residential and recreational facilities, sympathetic to the natural setting and has regard to location specific opportunities and constraints identified within the Waterfall Park Structure Plan.

Policies **27.3.8.1** Enable subdivision which provides for appropriate, integrated and orderly development in accordance with the Waterfall Park Structure Plan located within Section 27.13.

Millbrook

27.3.9 Objective – Subdivision that provides for resort development while having particular regard to landscape, heritage, ecological, water and air quality values.

Coneburn Industrial

27.3.10 Objective - Subdivision that creates opportunities for industrial activities and Service activities to occur.

- Policies **27.3.10.1** Enable subdivision which provides for a combination of lot sizes and low building coverage to ensure that this area is retained for yard based industrial and service activities as well as smaller scale industrial and service activities.
 - **27.1.10.2** Require the establishment, restoration and ongoing maintenance of the open space areas (shown on the Coneburn Structure Plan located in Section 27.13) to:
 - a. visually screen development using the planting of native species;
 - b. retain existing native garden species unless they are wilding;
 - c. give effect to the Ecological Management Plan required by Rule 44.4.12 so its implementation occurs at the rate of development within the Zone.
 - **27.10.4.3** Ensure subdivision works and earthworks results in future industrial and service development (buildings) being difficult to see from State Highway 6.
 - **27.10.4.4** At the time of subdivision ensure that there is adequate provision for road access, onsite parking (staff and visitors) and loading and manoeuvring for all types of vehicle so as to cater for the intended use of the site.

Policies **27.3.9.1** Enable subdivision which provides for appropriate, integrated and orderly development in accordance with the Millbrook Structure Plan located within Section 27.13.

- **27.10.4.5** Ensure subdivision creates lots and sites that are capable of accommodating development that meets the relevant zone standards for the Coneburn Industrial Zone.
- **27.10.4.6** Ensure that shared infrastructure (water, wastewater and stormwater) is provided, managed, and maintained if development cannot connect to Council services.
- **27.10.4.7** Require safe accesses to be provided from the State Highway into the Zone at the rate the Zone is developed.

West Meadows Drive

27.3.11 Objective - The integration of road connections between West Meadows Drive and Meadowstone Drive.

- Policies **27.3.11.1** Enable subdivision at the western end of West Meadows Drive which has a roading layout that is consistent with the West Meadows Drive Structure Plan.
 - **27.3.11.2** Enable variances to the West Meadows Drive Structure Plan on the basis that the roading layout results in the western end of West Meadows Drive being extended to connect with the roading network and results in West Meadows Drive becoming a through-road.

Frankton North

- 27.3.12 Objective Subdivision of the Medium Density Residential and Business Mixed Use Zones on the north side of State Highway 6 between Hansen Road and Quail Rise enables development integrated into the adjacent urban areas while minimising traffic impacts on the State Highway.
- Policies **27.3.12.1** Limit the roading access to Frankton North to Hansen Road, Ferry Hill Drive or the Hawthorne Drive/SH6 roundabout.
 - **27.3.12.2** Ensure subdivision and development enables access to the roading network from all sites in the Frankton North Medium Density Residential and Business Mixed Use Zones and is of a form that accounts for long-term traffic demands without the need for subsequent retrofitting or upgrade.
 - **27.3.12.3** Ensure subdivision and development in the Frankton North Medium Density Residential and Business Mixed Use Zones provides, or has access to, a safe and legible walking and cycling environment adjacent to and across the State Highway linking to other pedestrian and cycling networks.

27.4.1 District Wide

The rules of the zone the proposed subdivision is located within are applicable. Attention is drawn to the following District Wide chapters.

1	Introduction	2	Definitions	3	Strategic Direction
4	Urban Development	5	Tangata Whenua	6	Landscapes and Rural Character
25	Earthworks	26	Historic Heritage	28	Natural Hazards
29	Transport	30	Energy and Utilities	31	Signs
32	Protected Trees	33	Indigenous Vegetation	34	Wilding Exotic Trees
35	Temporary Activities and Relocated Buildings	36	Noise	37	Designations
	Planning Maps				

27.4.2 Earthworks associated with subdivision

27.4.2.1 Earthworks undertaken for the development of land associated with any subdivision shall not require a separate resource consent under the rules of the District Wide Earthworks Chapter, but shall be considered against the matters of control or discretion of the District Wide Earthworks Chapter as part of any subdivision activity².

27.4.3 Natural Hazards

27.4.3.1 The Natural Hazards Chapter of the District Plan sets a policy framework to address land uses and natural hazards throughout the District. All subdivision is able to be assessed against a natural hazard through the provisions of section 106 of the RMA. In addition, in some locations natural hazards have been identified and specific provisions apply.

27.5

Rules - Subdivision

27.5.1 All subdivision requires resource consent unless specified as a permitted activity. The abbreviations set out below are used in the following tables. Any activity which is not permitted (P) or prohibited. (PR) requires resource consent.

Р	Permitted	С	Controlled	RD	Restricted Discretionary
D	Discretionary	NC	Non-Complying	PR	Prohibited

Where an activity falls within more than one rule, unless stated otherwise, its status shall be determined by the most restrictive rule.

	Boundary Adjustments	
27.5.2	An adjustment to existing cross-lease or unit title due to:	Р
	a. an alteration to the size of the lot by alterations to the building outline;	
	b. the conversion from cross-lease to unit title; or	
	c. the addition or relocation of an accessory building;	
	providing the activity complies with all other provisions of the District Plan or has obtained a land use consent.	
	Advice Note:	
	In order to undertake such a subdivision a certificate of compliance (s139 of the Act) will need to be obtained (see s223(1)(b)).	

	Boundary Adjustments	Activity Status
27.5.3	For boundary adjustment subdivision activities where there are two or more existing lots which each have separate Certificates of Title, new lots may be created by subdivision for the purpose of an adjustment of the boundaries between the existing lots, provided:	С
	a. in the case of the Rural, Gibbston Character and Rural Lifestyle Zones the building platform is retained in its approved location;	
	b. no additional or relocated residential building platform is identified and approved as part of a boundary adjustment within Rural, Gibbston Character and Rural Lifestyle Zones;	
	c. no additional separately saleable lots are created;	
	d. the areas of the resultant lots either comply with the minimum lot size requirement for the zone (where applicable) or where any lot does not comply with an applicable minimum lot size requirement for the zone, the extent of such non-compliance is not increased; and	
	e. lots must be immediately adjoining each other.	
	Control is reserved to:	
	a. the location of the proposed boundaries;	
	b. boundary treatment;	
	c. easements for existing and proposed access and services.	
27.5.4	For boundary adjustments that either:	RD
	a. involve any site that contains a heritage or any other protected item identified on the District Plan maps; or	
	b. are within the urban growth boundary of Arrowtown;	
	where there are two or more existing lots which each have separate Certificates of Title, new lots may be created by subdivision for the purpose of an adjustment of the boundaries between the existing lots, provided:	
	a. no additional separately saleable lots are created;	
	b. the areas of the resultant lots comply with the minimum lot size requirement for the zone;	
	c. lots must be immediately adjoining each other;	
	Discretion is restricted to:	
	a. the impact on the heritage values of the protected item;	
	b. the maintenance of the historic character of the Arrowtown Residential Historic Management Zone;	
	c. the location of the proposed boundaries;	
	d. boundary treatment;	
	e. easements for access and services.	

	Unit Title or Leasehold Subdivision Advision	Activity Status
27.5.5	Where land use consent is approved for a multi unit commercial or residential development, including visitor accommodationCdevelopment, and a unit title or leasehold (including cross lease) subdivision is subsequently undertaken in accordance with the approvedIland use consent, provided:C	
	a. all buildings must be in accordance with an approved land use resource consent;	
	b. all areas to be set aside for the exclusive use of each building or unit must be shown on the survey plan, in addition to any areas to be used for common access or parking or other such purpose;	
	c. all service connections and on-site infrastructure must be located within the boundary of the site they serve or have access provided by an appropriate legal mechanism.	
	Control is reserved to:	
	a. the effect of the site design, size, shape, gradient and location, including existing buildings, manoeuvring areas and outdoor living spaces;	
	b. the effects of and on infrastructure provision.	
	This rule does not apply a subdivision of land creating a separate fee simple title.	
	The intent is that it applies to subdivision of a lot containing an approved land use consent, in order to create titles in accordance with that consent.	

	Subdivision Activities - District Wide	Activity Status
27.5.6	Any subdivision that does not fall within any rule in this section 27.5.	D

	Subdivision Activities - District Wide	Activity Status
27.5.7	All urban subdivision activities, unless otherwise provided for, within the following zones:	RD
	1. Lower Density Suburban Residential Zone;	
	2. Medium Density Residential Zone;	
	3. High Density Residential Zone;	
	4. Town Centre Zones;	
	5. Arrowtown Residential Historic Management Zone;	
	6. Large Lot Residential Zone;	
	7. Local Shopping Centre;	
	8. Business Mixed Use Zone;	
	9. Airport Zone - Queenstown.	
	Discretion is restricted to:	
	a. subdivision design and any consequential effects on the layout of lots and on lot sizes and dimensions;	
	b. Internal roading design and provision, relating to access to and service easements for future subdivision on adjoining land, and any consequential effects on the layout of lots, and on lot sizes and dimensions;	
	c. property access and roading;	
	d. esplanade provision;	
	e. the adequacy of on site measures to address the risk of natural and other hazards on land within the subdivision;	
	f. fire fighting water supply;	
	g. water supply;	
	h. stormwater design and disposal;	
	i. sewage treatment and disposal;	
	j. energy supply and telecommunications, including adverse effects on energy supply and telecommunication networks;	
	k. open space and recreation;	
	I. ecological and natural values;	
	m. historic heritage;	
	n. easements.	
	For the avoidance of doubt, where a site is governed by a Structure Plan, that is included in the District Plan, subdivision activities shall be assessed in accordance with Rule 27.7.1.	

	Subdivision Activities - District Wide	Activity Status
27.5.8	All subdivision activities, unless otherwise provided for, in the District's Rural Residential and Rural Lifestyle Zones F	RD
	Discretion is restricted to:	
	a. in the Rural Lifestyle Zone, the location and size of building platforms and in respect of any buildings within those building platforms:	
	i. external appearance;	
	ii. visibility from public places;	
	iii. landscape character; and	
	iv. visual amenity.	
	b. subdivision design and any consequential effects on the layout of lots and on lot sizes and dimensions;	
	c. internal roading design and provision, relating to access and service easements for future subdivision on adjoining land, and any consequential effects on the layout of lots and on lot sizes and dimensions;	
	d. property access and roading;	
	e. esplanade provision;	
	f. the adequacy of on site measures to address the risk of natural and other hazards on land within the subdivision;	
	g. fire fighting water supply;	
	h. water supply;	
	i. stormwater disposal;	
	j. sewage treatment and disposal;	
	k. energy supply and telecommunications including adverse effects on energy supply and telecommunication networks;	
	I. open space and recreation;	
	m. ecological and natural values;	
	n. historic heritage;	
	o. easements.	
27.5.9		
27.5.10	Subdivision of land in any zone within the National Grid Corridor except where any allotment identifies a building platform to be located within the National Grid Yard.	RD
	Discretion is restricted to:	
	a. impacts on the operation, maintenance, upgrade and development of the National Grid;	
	b. the ability of future development to comply with NZECP34:2001;	
	c. the location, design and use of any proposed building platform as it relates to the National Grid transmission line.	
27.5.11	All subdivision activities in the Rural and Gibbston Character Zones and Airport Zone - Wanaka, unless otherwise provided for.	D

	Subdivision Activities - District Wide	Activity Status		
27.5.12	The subdivision of land containing a heritage or any other protected item scheduled in the District Plan.	D		
	This rule does not apply to boundary adjustments under Rule 27.5.4.			
27.5.13	The subdivision of land identified on the planning maps as a Heritage Area.			
27.5.14	The subdivision of a site containing a known archaeological site.	D		
27.5.15	Subdivision that would alter, or create a new boundary within a Significant Natural Area scheduled in the District Plan.	D		
27.5.16	A Unit Titles Act subdivision lodged concurrently with an application for building consent, or land use consent.	D		
27.5.17	Within the Jacks Point Zone, subdivision that does not comply with the minimum lot areas specified in Part 27.6 and the zone and location specific rules in Part 27.7, excluding:	D		
	a. in the R(HD) activity area, where the creation of lots less than 380m ² shall be assessed under Rule 27.7.5.2 (as a restricted discretionary activity).			
27.5.18	Within the Coneburn Industrial Zone Activity Area 2a, subdivision which does not comply with the minimum lot areas specified in Part 27.6.			
27.5.19	Subdivision that does not comply with the minimum lot areas specified in Part 27.6 with the exception of the Jacks Point Zone which is assessed pursuant to Rule 27.5.17 and Coneburn Industrial Zone Activity Area 2a which is assessed pursuant to Rule 27.5.18.			
27.5.20	A subdivision under the Unit Titles Act not falling within Rules 27.5.5 or 27.5.16 where the building is not completed (meaning the applicable code of compliance certificate has not been issued), or building consent or land use consent has not been granted for the buildings.			
27.5.21	The further subdivision of an allotment that if undertaken as part of a previous subdivision would have caused that previous subdivision to exceed the minimum average density requirements for subdivision in the Rural Lifestyle Zone or the Rural Residential Zone.	NC		
27.5.22	The subdivision of land resulting in the division of a building platform.	NC		
27.5.23	The subdivision of a residential flat from a residential unit.			
27.5.24	Any subdivision of land in any zone within the National Grid Corridor, which does not comply with Rule 27.5.10.	NC		
27.5.25	Subdivision that does not comply with the standards related to servicing and infrastructure under Rule 27.7.15.	NC		

27.6

Rules - Standards for Minimum Lot Areas

27.6.1 No lots to be created by subdivision, including balance lots, shall have a net site area or where specified, an average net site area less than the minimum specified.

Zone		Minimum Lot Area
Town Centres		No minimum
Local Shopping Centre		No minimum
Business Mixed Use		200m ²
Airport		No minimum
Coneburn Industrial	Activity Area 1a	3000m ²
	Activity Area 2a	1000m ²
Residential	High Density	450m ²
	Medium Density	250m ²
	Lower Density Suburban	450m ²
		Within the Queenstown Airport Air Noise Boundary and Outer Control Boundary: 600m ²
	Arrowtown Residential Historic Management	800m ²
	Large Lot Residential A	2000m ²
	Large Lot Residential B	4000m ²
Rural	Rural	No minimum
	Gibbston Character	
Rural Lifestyle	Rural Lifestyle	One hectare providing the average lot size is not less than 2 hectares.
		For the purpose of calculating any average, any allotment greater than 4 hectares, including the balance, is deemed to be 4 hectares.
	Rural Lifestyle Deferred A and B ³	No minimum, but each of the two parts of the zone identified on the planning map shall contain no more than two allotments.
	Rural Lifestyle Buffer ⁴	The land in this zone shall be held in a single allotment.
Rural Residential	Rural Residential	4000m ²
	Rural Residential Bob's Cove sub-zone	No minimum, providing the total lots to be created, inclusive of the entire area within the zone shall have an average of 4000m ² .
	Rural Residential Ferry Hill Subzone⁵	4000m ² with no more than 17 lots created for residential activity.

^{3,4,5} Greyed out text indicates the provision is subject to variation and is therefore not part of the Hearing Panel's recommendations.

Zone		Minimum Lot Area
	Rural Residential Camp Hill	4000m ² with no more than 36 lots created for residential activity
Jacks Point	Residential Activity Areas	380m ²
		In addition, subdivision shall comply with the average density requirements set out in Rule 41.5.8.
Millbrook		No minimum
Waterfall Park		No minimum

Advice Note:

Non-compliance with the minimum lot areas specified above means that a subdivision will fall under one of Rules 27.5.17-19, depending on its location.

27.6.2 Lots created for access, utilities, roads and reserves shall have no minimum size.

27.7 Zone - Location Specific Rules

	Zone and Location Specific Rules	Activity Status				
27.7.1	Subdivision consistent with a Structure Plan that is included in the District Plan.	C				
	Control is reserved to:					
	a. subdivision design and any consequential effects on the layout of lots and on lot sizes and dimensions;					
	b. internal roading design and provision, and any consequential effects on the layout of lots, and on lot sizes and dimensions;					
	c. property access and roading;					
	d. esplanade provision;					
	e. the adequacy of on site measures to address the risk of natural and other hazards on land within the subdivision;					
	f. fire fighting water supply;					
	g. water supply;					
	h. stormwater design and disposal;					
	i. sewage treatment and disposal;					
	j. energy supply and telecommunications, including adverse effects on energy supply and telecommunication networks;					
	k. open space and recreation; and					
	I. ecological and natural values;					
	m. historic heritage;					
	n. easements;					
	o. any additional matters relevant to achievement of the objectives and policies in part 27.3 of this Chapter.					
27.7.2	Kirimoko					
	27.7.2.1 In addition to those matters of control listed under Rule 27.7.1 when assessing any subdivision consistent with the principal roading layout depicted in the Kirimoko Structure Plan shown in part 27.13, the following shall be additional matters of control:	C				
	a. roading layout;					
	b. the provision and location of walkways and the green network;					
	c. the protection of native species as identified on the structure plan as green network.					

	Zone and	Location Specific Rules	Activity Status
	27.7.2.2	Any subdivision that does not comply with the principal roading layout and reserve net-work depicted in the Kirimoko Structure Plan included in Part 27.13 (including the creation of additional roads, and/or the creation of access ways for more than 2 properties).	NC
	27.7.2.3	Any subdivision of land zoned Rural proposed to create a lot entirely within the Rural Zone, to be held in a separate certificate of title.	NC
	27.7.2.4	Any subdivision of land described as Lots 3 to 7 and Lot 9 DP300734, and Lot 1 DP 304817 (and any title derived therefrom) that creates more than one lot that has included in its legal boundary land zoned Rural.	NC
27.7.3	Bob's Cov	ve Rural Residential Sub-Zone	
	27.7.3.1	Activities that do not meet the following standards:	NC
		a. boundary planting – Rural Residential sub-zone at Bobs Cove:	
		 within the Rural Residential sub-zone at Bobs Cove, where the 15 metre building Restriction Area adjoins a development area, it shall be planted in indigenous tree and shrub species common to the area, at a density of one plant per square metre; and 	
		ii. where a building is proposed within 50 metres of the Glenorchy-Queenstown Road, such indigenous planting shall be established to a height of 2 metres and shall have survived for at least 18 months prior to any residential buildings being erected.	
		b. development areas and undomesticated areas within the Rural Residential sub-zone at Bob's Cove:	
		i. within the Rural Residential sub-zone at Bob's Cove, at least 75% of the zone shall be set aside as undomesticated area, and shown on the Subdivision Plan as such, and given effect to by consent notice registered against the title of the lots created, to the benefit of all lot holders and the Council;	
		ii. at least 50% of the 'undomesticated area' shall be retained, established, and maintained in indigenous vegetation with a closed canopy such that this area has total indigenous litter cover. This rule shall be given effect to by consent notice registered against the title of the lot created, to the benefit of the lot holder and the Council;	
		iii. the remainder of the area shall be deemed to be the 'development area' and shall be shown on the Subdivision Plan as such, and given effect to by consent notice registered against the title of the lots created, to the benefit of all holders and the Council;	
		iv. the landscaping and maintenance of the undomesticated area shall be detailed in a landscaping plan that is provided as part of any subdivision application. This Landscaping Plan shall identify the proposed species and shall provide details of the proposed maintenance programme to ensure a survival rate of at least 90% within the first 5 years; and	
		 v. this area shall be established and maintained in indigenous vegetation by the subdividing owner and subsequent owners of any individual allotment on a continuing basis. Such areas shall be shown on the Subdivision Plan and given effect to by consent notice registered against the title of the lots; 	
		vi. any lot created that adjoins the boundary with the Queenstown-Glenorchy Road shall include a 15 metre wide building restriction area, and such building restriction area shall be given effect to by consent notice registered against the title of the lot created, to the benefit of the lot holder and the Council.	

	Zone and	Location Specific Rules	Activity Status
27.7.4	Ladies Mile		
	27.7.4.1	Subdivision of land situated south of State Highway 6 ("Ladies Mile") and southwest of Lake Hayes that is zoned Lower Density Suburban Residential or Rural Residential as shown on the Planning Maps and that does not meet the following standards:	NC
		a. the landscaping of roads and public places is an important aspect of property access and subdivision design. No subdivision consent shall be granted without consideration of appropriate landscaping of roads and public places shown on the plan of subdivision.	
		b. no separate residential lot shall be created unless provision is made for pedestrian access from that lot to public open spaces and recreation areas within the land subject to the application for subdivision consent and to public open spaces and rural areas ad-joining the land subject to the application for subdivision consent.	
27.7.5	Jacks Poi	nt	
	27.7.5.1	Subdivision Activity failing to comply with the Jacks Point Structure Plan located within Section 27.13. For the purposes of interpreting this rule, the following shall apply:	D
		a. a variance of up to 120m from the location and alignment shown on the Structure Plan of the Primary Road, and their intersection with State Highway 6, shall be acceptable;	
		b. Public Access Routes and Secondary Roads may be otherwise located and follow different alignments provided that any such alignment enables a similar journey;	
		 subdivision shall facilitate a road connection at each Key Road Connection shown on the Structure Plan to enable vehicular access to roads which connect with the Primary Roads, provided that a variance of up to 50m from the location of the connection shown on the Structure Plan shall be acceptable; 	
		d. Open Spaces are shown indicatively, with their exact location and parameters to be established through the subdivision process.	

	Zone and	Location Specific Rules	Activity Status
	27.7.5.2	Subdivision failing to comply with the 380m2 minimum lot size for subdivision within the Hanley Downs part of the Jacks Point Zone.	RD
		Discretion is restricted to:	
		a. subdivision design and any consequential effects on the layout of lots and on lot sizes and dimensions;	
		b. internal roading design and provision, and any consequential effects on the layout of lots, and on lot sizes and dimensions;	
		c. property access and roading;	
		d. esplanade provision;	
		e. the adequacy of on site measures to address the risk of natural and other hazards on land within the subdivision;	
		f. fire fighting water supply;	
		g. water supply;	
		h. stormwater design and disposal;	
		i. sewage treatment and disposal;	
		j. energy supply and telecommunications, including adverse effects on energy supply and telecommunication networks;	
		k. open space and recreation; and	
		I. ecological and natural values;	
		m. historic heritage;	
		n. easements;	
		o. location and height of buildings, or parts of buildings, including windows;	
		p. configuration of parking, access and landscaping.	
	27.7.5.3	Subdivision within the OSR-North Activity Area of the Jacks Point Zone that does not, prior to application for subdivision consent being made:	NC
		 provide to the Council noise modelling data that identifies the 55dB Ldn noise contour measured, predicted and assessed in accordance with NZS 6805:1992 Airport Noise Management and Land Use Planning and NZS 6801:2008 Acoustics – Measurement of Environmental Sound, by a person suitably qualified in acoustics, based on any consented operations from the airstrip on Lot 8 DP443832; and 	
		b. register a consent notice on any title the subject of subdivision that includes land that is located between the 55 dB Ldn contour and the airstrip preventing any ASAN from locating on that land.	
27.7.6	Millbrook	Resort Zone	
	27.7.6.1	Any subdivision of the Millbrook Resort Zone that is inconsistent with the Millbrook Resort Zone Structure Plan contained in Section 27.13.	D

	Zone and	Location Specific Rules	Activity Status	
27.7.7	Coneburn Industrial			
	27.7.7.1	Subdivision not in general accordance with the Coneburn Industrial Structure Plan located in Section 27.13.	NC	
		For the purposes of this rule:		
		a. any fixed connections (road intersections) shown on the Structure Plan may be moved no more than 20 metres;		
		b. any fixed roads shown on the Structure Plan may be moved no more than 50 metres in any direction;		
		c. the boundaries of any fixed open spaces shown on the Structure Plan may be moved up to 5 metres.		
	27.7.7.2	Subdivision failing to comply with any of the following:	NC	
		a. consent must have been granted under Rule 44.4.10 for landscaping of the Open Space Area shown on the Structure Plan in accordance with an Ecological Management Plan prior to lodgement of the subdivision application;		
		 subdivision of more than 10%, in area, of the Activity Areas shown on the Structure Plan shall not occur unless the work required under the Ecological Management Plan consented under Rule 44.4.10 has been completed on not less than 25% of the Open Space Area shown on the Structure Plan; 		
		c. subdivision of more than 25%, in area, of the Activity Areas shown on the Structure Plan shall not occur unless the work required under the Ecological Management Plan consented under Rule 44.4.10 has been completed on not less than 50% of the Open Space Area shown on the Structure Plan;		
		d. subdivision of more than 50%, in area, of the Activity Areas shown on the Structure Plan shall not occur unless the work required under the Ecological Management Plan consented under Rule 44.4.10 has been completed on not less than 100% of the Open Space Area shown on the Structure Plan.		
	27.7.7.3	Subdivision whereby prior to the issue of a s224(c) certification under the Act for any subdivision of any land within the zone:	NC	
		 a. prior to the Northern Access Point being constructed as a Priority T Intersection (Austroads Guide to Road Design (Part 4A)) and being available for public use every subdivision of any land within the zone must contain a condition requiring that the Northern Access Point be constructed as a Priority T Intersection (Austroads Guide to Road Design (Part 4A)) and be available for public use prior to issue of a s.224(c) certificate; 		
		b. any subdivision of land within the Activity Areas 1a and 2a which, by itself or in combination with prior subdivisions of land within the zone, involves subdivision of more than 25% of the land area of Activity Areas 1a and 2a must include a condition requiring the construction of the Southern Access Point as a Priority T intersection (Austroads Guide to Road Design (Part 4A)) and that it be available for public use prior to issue of a s.224(c) certificate, unless the Southern Access Point has been constructed and is available for public use at the time the consent is granted.		

	Zone and	Location Specific Rules	Activity Status
27.7.8	West Meadows Drive		
	27.7.8.1	Subdivision of lots zoned Lower Density Suburban Residential at the western end of West Meadows Drive identified in Section 27.13.6 which is consistent with the West Meadows Drive Structure Plan in Section 27.13.	С
		Control is reserved to:	
		a. the matters of control listed under Rule 27.7.1; and	
		b. roading layout.	
	27.7.8.2	Subdivision of lots zoned Lower Density Suburban Residential at the western end of West Meadows Drive identified in Section 27.13.6 that is inconsistent with the West Meadows Drive Structure Plan in Section 27.13.	D
27.7.9	Frankton	North	RD
	27.7.9.1	All subdivision activity in the Business Mixed Use Zone and Medium Density Residential Zone located north of State Highway 6 between Hansen Road and Ferry Hill Drive that complies with the following standards in addition to the requirements of Rule 27.5.7:	
		a. access to the wider roading network shall only be via one or more of:	
		i. Hansen Road;	
		ii. Ferry Hill Drive; and/or	
		iii. Hawthorne Drive/State Highway 6 roundabout.	
		b. no subdivision shall be designed so as to preclude an adjacent site complying with clause a.	
		Discretion is restricted to:	
		a. safe and effective functioning of the State Highway network;	
		 b. integration with other access points through the zones to link up to Hansen Road, Ferry Hill Drive or the Hawthorne Drive/State Highway 6 roundabout; 	
		c. integration with pedestrian and cycling networks, including those across the State Highway.	
	27.7.9.2	Any subdivision activity in the Business Mixed Use Zone and Medium Density Residential Zone located north of State Highway 6 between Hansen Road and Ferry Hill Drive that does not comply with Rule 27.7.9.1.	NC

Ferry Hill Rural Residential sub-zone

- **27.8.6.1** Notwithstanding any other rules, any subdivision of the Ferry Hill Rural Residential sub-zone shall be in accordance with the subdivision design as identified in the Concept Development Plan for the Ferry Hill Rural Residential sub-zone.
- **27.8.6.2** Lots 18 and 19 as shown on the Concept Development Plan for the Ferry Hill Rural Residential sub-zone shall be retained for Landscape Amenity Purposes and shall be held in undivided shares by the owners of Lots 1-8 and Lots 11-15 as shown on the Concept Development Plan.
- **27.8.6.3** Any application for subdivision consent shall:
 - a. provide for the creation of the landscape allotments(s) referred to in rule 27.8.6.2 above;
 - b. be accompanied by details of the legal entity responsible for the future maintenance and administration of the allotments referred to in rule 27.8.6.2 above;
 - c. be accompanied by a Landscape Plan that shows the species, number, and location of all plantings to be established, and shall include details of the proposed timeframes for all such plantings and a maintenance programme. The landscape Plan shall ensure:
 - i. that the escarpment within Lots 18 and 19 as shown on the Concept Development Plan for the Ferry Hill Rural Residential sub-zone is planted with a predominance of indigenous species in a manner that enhances naturalness; and
 - ii. that residential development is subject to screening along Tucker Beach Road.
- **27.8.6.4** Plantings at the foot of, on, and above the escarpment within Lots 18 and 19 as shown on the Concept Development Plan for the Ferry Hill Rural Residential sub-zone shall include indigenous trees, shrubs, and tussock grasses.
- **27.8.6.5** Plantings elsewhere may include maple as well as indigenous species.
- **27.8.6.6** The on-going maintenance of plantings established in terms of rule 27.8.6.3 above shall be subject to a condition of resource consent, and given effect to by way of consent notice that is to be registered on the title and deemed to be a covenant pursuant to section 221(4) of the Act.
- **27.8.6.7** Any subdivision shall be subject to a condition of resource consent that no buildings shall be located outside the building platforms shown on the Concept Development Plan for the Ferry Hill Rural Residential sub-zone. The condition shall be subject to a consent notice that is registered on the title and deemed to be a covenant pursuant to section 221(4) of the Act.
- **27.8.6.8** Any subdivision of Lots 1 and 2DP 26910 shall be subject to a condition of resource consent that no residential units shall be located and no subdivision shall occur on those parts of Lots 1 and 2 DP 26910 zoned Rural General and identified on the planning maps as a building restriction area. The condition shall be subject to a consent notice that is to be registered and deemed to be a covenant pursuant to section 221(4) of the Act⁶.

⁶ Greyed out text indicates the provision is subject to variation and is therefore not part of the Hearing Panel's recommendations.

- **27.7.10** In the following zones, every allotment created for the purposes of containing residential activity shall identify one building platform of not less than 70m² in area and not greater than 1000m² in area.
 - a. Rural Zone;
 - b. Gibbston Character Zone;
 - c. Rural Lifestyle Zone;
- **27.7.11** The dimensions of lots in the following zones, other than for access, utilities, reserves or roads, shall be able to accommodate a square of the following dimensions:

Zone		Minimum Dimensions (m = Metres)
Residential	Medium Density	12m x 12m
	Large Lot	30m x 30m
	All others	15m x 15m
Rural Residential	Rural Residential (inclusive of sub-zones)	30m x 30m

27.7.12 Subdivision applications not complying with either Rule 27.7.10 or Rule 27.7.11 shall be non-complying activities.

27.7.13 Subdivision associated with infill development

The specified minimum allotment size in Rule 27.6.1, and minimum dimensions in Rule 27.11 shall not apply in the High Density Residential Zone, Medium Density Residential Zone and Lower Density Suburban Residential Zone where each allotment to be created, and the original allotment, all contain at least one established residential unit (established meaning a Building Code of Compliance Certificate has been issued or alternatively where a Building Code of Compliance Certificate has not been issued, construction shall be completed to not less than the installation of the roof).

27.7.14 Subdivision associated with residential development on sites less than 450m² in the Lower Density Suburban Residential Zone

- **27.7.14.1** In the Lower Density Suburban Residential Zone, the specified minimum allotment size in Rule 27.6.1 shall not apply in cases where the residential units are not established, providing;
 - a. a certificate of compliance is issued for a residential unit(s); or
 - b. a resource consent has been granted for a residential unit(s).

In addition to any other relevant matters pursuant to s221 of the Act, the consent holder shall register on the Computer Freehold Register of the applicable allotments:

- b. the maximum building height shall be 5.5m (applies to the additional undeveloped lot to be created).
- c. there shall be not more than one residential unit per lot (applies to all lots).
- **27.7.14.2** Rule 27.7.14.1 shall not apply to the Lower Density Suburban Residential Zone within the Queenstown Airport Air Noise Boundary and Outer Control Boundary as shown on the planning maps.

27.7.15 Standards related to servicing and infrastructure

Water

27.7.15.1 Subject to Rule 27.15.3, all lots, other than lots for access, roads, utilities and reserves except where irrigation is required, shall be provided with a connection to a reticulated water supply laid to the boundary of the net area of the lot, as follows:

To a Council or community owned and operated reticulated water supply:

- a. all Residential, Business, Town Centre, Local Shopping Centre Zones, and Airport Zone Queenstown;
- b. Rural Residential Zones at Wanaka, Lake Hawea, Albert Town, Luggate and Lake Hayes;
- c. Millbrook Resort Zone and Waterfall Park Zone.
- **27.7.15.2** Where any reticulation for any of the above water supplies crosses private land, it shall be accessible by way of easement to the nearest point of supply.
- **27.7.15.3** Where no communal owned and operated water supply exists, all lots other than lots for access, roads, utilities and reserves, shall be provided with a potable water supply of at least 1000 litres per day per lot.

Telecommunications/Electricity

- **27.7.15.4** Electricity reticulation must be provided to all allotments in new subdivisions (other than lots for access, roads, utilities and reserves).
- **27.7.15.5** Telecommunication services must be available to all allotments in new subdivisions in the Rural Zone, Gibbston Character Zone and Rural Lifestyle Zone (other than lots for access, roads, utilities and reserves).
- **27.7.15.6** Telecommunication reticulation must be provided to all allotments in new subdivisions in zones other than the Rural Zone, Gibbston Character Zone and Rural Lifestyle Zone (other than lots for access, roads, utilities and reserves).

Rules - Esplanade Reserve Exemptions

27.8.1 Esplanade reserves or strips shall not be required where a proposed subdivision arises solely due to land being acquired or a lot being created for a road designation, utility or reserve or in the case of activities authorised by Rule 27.5.2.

27.9 Assessment Matters for Resource Consents

27.9.1 Boundary Adjustments

In considering whether or not to impose conditions in respect to boundary adjustments under Rule 27.5.3 and in considering whether or not to grant consent or impose conditions in respect to boundary adjustments under 27.5.4, the Council shall have regard to, but not be limited by, the following assessment criteria:

27.9.1.1 Assessment Matters in relation to Rule 27.5.3 (Boundary Adjustments)

- a. whether the location of the proposed boundaries is appropriate, including in relation to their relationship to approved residential building platforms, existing buildings and vegetation patterns and existing or proposed accesses;
- b. whether the site design, size, shape, gradient and location, including existing buildings, manoeuvring areas and outdoor living spaces:
 - i. is able to accommodate development in accordance with the relevant district-wide and zone rules; and
 - ii. the potential effects on the safety of pedestrians and cyclists and other users of the space or access;
- c. whether any landscape features or vegetation, including mature forest, on the site are of a sufficient amenity value that they should be retained and if so, the proposed means for their protection;
- d. the extent to which Policies 27.2.1.7, 27.2.3.2, 27.2.5.10, 27.2.5.11, 27.2.5.14 and 27.2.7.2 are achieved.

27.9.1.2 Assessment Matters in relation to Rule 27.5.4 (Boundary Adjustments involving Heritage Items and within Arrowtown's urban growth boundary)

- a. whether the location of the proposed boundaries is appropriate, including in relation to their relationship to existing buildings and vegetation patterns and existing or proposed accesses;
- b. whether the site design, size, shape, gradient and location, including existing buildings, manoeuvring areas and outdoor living spaces:
 - i. is able to accommodate development in accordance with the relevant district-wide and zone rules; and
 - ii. the potential effects on the safety of pedestrians and cyclists and other users of the space or access;
- c. whether any landscape features or vegetation, including mature trees, on the site are of a sufficient amenity value that they should be retained and, if so, the proposed means for their protection;
- d. the effect of subdivision on any places of heritage value including existing buildings, archaeological sites and any areas of cultural significance.
- e. where lots are being amalgamated within the Medium Density Residential Zone and Lower Density Suburban Residential Zone, the extent to which future development will affect the historic character of the Arrowtown Residential Historic Management Zone;
- f. the extent to which Policies 27.2.1.7, 27.2.3.2, 27.2.4.2, 27.2.4.4, 27.2.5.10, 27.2.5.11, 27.2.5.14 and 27.2.7.2 are achieved.

27.9.2 Controlled Unit Title and Leasehold Subdivision Activities

In considering whether or not to impose conditions in respect to unit title or leasehold subdivision under Rule 27.5.5, the Council shall have regard to, but not be limited by, the following assessment criteria:

27.9.2.1 Assessment Matters in relation to Rule 27.5.5 (Unit Title or Leasehold Subdivision)

- a. whether all buildings comply with an approved resource consent;
- b. whether the location of the proposed boundaries is appropriate, including in relation to their relationship to existing buildings and existing or proposed accesses;
- c. whether the site design, size, shape, gradient and location, including existing buildings, manoeuvring areas and outdoor living spaces:
 - i. is able to accommodate development in accordance with the relevant district-wide and zone rules; and
 - the potential effects the safety of pedestrians and cyclists and other users of the space or access;
- d. the effects of and on infrastructure provision;
- e. The extent to which Policies 27.2.1.7, 27.2.3.1, 27.2.3.2, 27.2.5.10, 27.2.5.11 and 27.2.5.14 are achieved.

27.9.3 Restricted Discretionary Activity Subdivision Activities

In considering whether or not to grant consent or impose conditions under Rules 27.5.7 and 27.5.8, the Council shall have regard to, but not be limited by, the following assessment criteria:

27.9.3.1 Assessment Matters in relation to Rule 27.5.7 (Urban Subdivision Activities)

- a. whether lot sizes and dimensions are appropriate in respect of widening, formation or upgrading of existing and proposed roads and any provisions required for access for future subdivision on adjoining land;
- b. consistency with the principles and outcomes of the QLDC Subdivision Design Guidelines;
- c. whether any landscape features or vegetation, including mature forest, on the site are of a sufficient amenity value that they should be retained and the proposed means for their protection;
- d. the effect of subdivision on any places of heritage value including existing buildings, archaeological sites and any areas of cultural significance;
- e. whether the location, alignment, gradients and pattern of roading, service lanes, pedestrian accessways and cycle ways is appropriate, including as regards their safety and efficiency;
- f. the extent to which the provision for open space and recreation is consistent with the objectives and policies of the District Plan relating to the provision, diversity and environmental effects of open spaces and recreational facilities;
- g. whether the purposes for the creation of esplanade reserves or strips set out in section 229 of the Act are achieved;
- h. whether services are to be provided in accordance with Council's Code of Practice for Subdivision
- i. whether effects on electricity and telecommunication networks are appropriately managed;
- j. whether appropriate easements are provided for existing and proposed access and services.
- k. the extent to which Policies 27.2.1.1, 27.2.1.2, 27.2.1.3, 27.2.3.2, 27.2.4.4, 27.2.5.5, 27.2.5.6, 27.2.5.10, 27.2.5.11, 27.2.5.14, 27.2.5.16 and 27.2.6.1 are achieved.

27.9.3.2 Assessment Matters in relation to Rule 27.5.8 (Rural Residential and Rural Lifestyle Subdivision Activities)

- a. the extent to which the design maintains and enhances rural living character, landscape values and visual amenity;
- b. the extent to which the location and size of building platforms could adversely affect adjoining non residential land uses;
- c. whether and what controls are required on buildings within building platforms to manage their external appearance or visibility from public places, or their effects on landscape character and visual amenity;
- d. the extent to which lots have been orientated to optimise solar gain for buildings and developments;
- e. whether lot sizes and dimensions are appropriate in respect of widening, formation or upgrading of existing and proposed roads and any provision required for access for future subdivision on adjoining land.

- f. whether any landscape features or vegetation, including mature forest, on the site are of a sufficient amenity value that they should be retained and the proposed means for their protection;
- g. the effect of subdivision on any places of heritage value including existing buildings, archaeological sites and any areas of cultural significance;
- h. whether the location, alignment, gradients and pattern of roading, service lanes, pedestrian accessways and cycle ways is appropriate, including as regards their safety and efficiency;
- i. the extent to which the provision for open space and recreation is consistent with the objectives and policies of the District Plan relating to the provision, diversity and environmental effects of open spaces and recreational facilities;
- j. whether the purposes for the creation of esplanade reserves or strips set out in section 229 of the Act are achieved;
- k. whether services are to be provided in accordance with Council's Code of Practice for Subdivision;
- I. whether effects on electricity and telecommunication networks are appropriately managed;
- m. whether appropriate easements are provided for existing and proposed access and services;
- n. where no reticulated water supply is available, whether sufficient water supply and access to water supplies for firefighting purposes in accordance with the New Zealand Fire Service Fire Fighting Water Supplies Code of Practice SNZ PAS 4509:2008 is provided.
- o. the extent to which Policies 27.2.1.2, 27.2.4.4, 27.2.5.4, 27.2.5.5, 27.2.5.10, 27.2.5.11, 27.2.5.14, 27.2.5.16 and 27.2.6.1 are achieved.

27.9.5 Restricted Discretionary Activity - Subdivision Activities within National Grid Corridor

In considering whether or not to grant consent or impose conditions in respect to subdivision activities under Rules 27.5.10, the Council shall have regard to, but not be limited by, the following assessment criteria:

27.9.5.1 Assessment Matters in relation to Rule 27.5.10. (National Grid Corridor)

- a. whether the allotments are intended to be used for residential or commercial activity;
- b. the need to identify a building platform to ensure future buildings are located outside the National Grid Yard;
- c. the ability of future development to comply with NZECP34:2001;
- d. potential effects of the location and planting of vegetation on the National Grid;
- e. whether the operation, maintenance and upgrade of the National Grid is restricted;
- f. the extent to which Policy 27.2.2.8 is achieved.

27.9.6 Controlled Subdivision Activities – Structure Plan

In considering whether or not to impose conditions in respect to subdivision activities undertaken in accordance with a structure plan under Rules 27.7.1 and 27.7.2.1, the Council shall have regard to, but not be limited by, the following assessment criteria:

27.9.6.1 Assessment Matters in relation to Rule 27.7.1

- a. consistency with the relevant location specific objectives and policies in part 27.3;
- b. the extent and effect of any minor inconsistency or variation from the relevant structure plan.

29.9.6.2 Assessment Matters in relation to Rule 27.7.2.1 (Kirimoko)

- a. the assessment criteria identified under Rule 27.7.1;
- b. the appropriateness of any earthworks required to create any road, vehicle accesses, of building platforms or modify the natural landform;
- c. the appropriateness of the design of the subdivision including lot configuration and roading patterns and design (including footpaths and walkways);
- d. whether provision is made for creation and planting of road reserves
- e. whether walkways and the green network are provided and located as illustrated on the Structure Plan for the Kirimoko Block in part 27.13;
- f. whether native species are protected as identified on the Structure Plan as green network;
- g. The extent to which Policies 27.3.2.1 to 27.3.2.10 are achieved.

27.9.7 Restricted Discretionary Activity-Subdivision Activities within the Jacks Point Zone

In considering whether or not to grant consent or impose conditions in respect to subdivision activities under Rule 27.7.5.2, the Council shall have regard to, but not be limited by, the following assessment criteria:

27.9.7.1 Assessment Matters in relation to Rule 27.7.5.2 (Jacks Point)

- a. the assessment criteria identified under Rule 27.7.1 as it applies to the Jacks Point Zone;
- b. the visibility of future development from State Highway 6 and Lake Wakatipu;
- c. the appropriateness of the number, location and design of access points;
- d. the extent to which nature conservation values are maintained or enhanced;
- e. the adequacy of provision for creation of open space and infrastructure;
- f. the extent to which Policy 27.3.7.1 is achieved;
- g. the extent to which sites are configured:

- i. with good street frontage;
- ii. to enable sunlight to existing and future residential units;
- iii. to achieve an appropriate level of privacy between homes.
- h. the extent to which parking, access and landscaping are configured in a manner which:
 - i. minimises the dominance of driveways at the street edge;
 - ii. provides for efficient use of the land;
 - iii. maximises pedestrian and vehicular safety;
 - iv. addresses nuisance effects such as from vehicle lights.
- i. the extent to which subdivision design satisfies:
 - i. public and private spaces are clearly demarcated, and ownership and management arrangements are proposed to appropriately manage spaces in common ownership.
- j. whether design parameters are required to be secured through an appropriate legal mechanism. These are height, building mass, window sizes and locations, building setbacks, fence heights, locations and transparency, building materials and landscaping.

27.9.8 Controlled Activity-Subdivision Activities on West Meadows Drive

In considering whether or not to impose conditions in respect to subdivision activities under Rule 2**7.7.8.1**, the Council shall have regard to, but not be limited by, the following assessment criteria:

27.9.8.1 Assessment Matters in relation to Rule 27.7.8.1

- a. the assessment criteria identified under Rule 27.7.1 as they apply to the West Meadows Drive area.
- b. the extent to which the roading layout integrates with the operation of West Meadows Drive as a throughroad.

27.10 Rules - Non-Notification of Applications

Applications for all controlled and restricted discretionary activities shall not require the written approval of other persons and shall not be notified or limited notified except:

- a. where the site adjoins or has access onto a State Highway;
- b. where the Council is required to undertake statutory consultation with iwi;
- c. where the application falls within the ambit of Rule 27.5.4;
- d. where the application falls within the ambit of Rule 27.5.10 and the written approval of Transpower New Zealand Limited has not been obtained to the application.

27.11 Advice Notes

27.11.1 State Highways

27.11.1.1 Attention is drawn to the need to obtain a Section 93 notice from the New Zealand Transport Agency for all subdivisions with access onto state highways that are declared Limited Access Roads (LAR). Refer to the Designations Chapter of the District Plan for sections of state highways that are LAR as at August 2015. Where a subdivision will change the use, intensity or location of the access onto the state highway, subdividers should consult with the New Zealand Transport Agency.

27.11.2 Esplanades

27.11.2.1 The opportunities for the creation of esplanades are outlined in objective and policies 27.2.7. Unless otherwise stated, section 230 of the Act applies to the standards and process for creation of esplanade reserves and strips.

27.11.3 New Zealand Electrical Code of Practice for Electrical Safe Distances

27.11.3.1 Compliance with the New Zealand Electrical Code of Practice for Electrical Safe Distances ("NZECP34:2001") is mandatory under the Electricity Act 1992. All activities regulated by NZECP34, including any activities that are otherwise permitted by the District Plan must comply with this legislation.

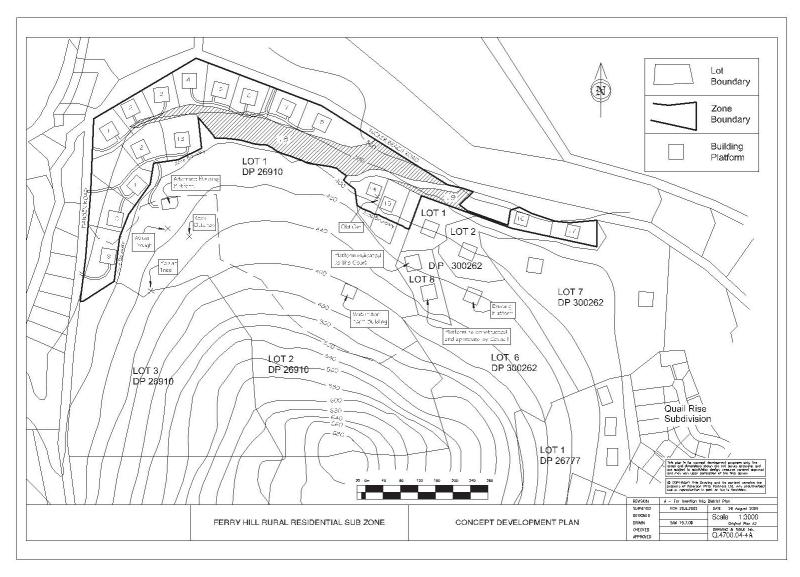
27.12 Financial Contributions

The Local Government Act 2002 provides the Council with an avenue to recover growth related capital expenditure from subdivision and development through development contributions. The Council forms a development contribution policy as part of its 10 Year Plan and actively imposes development contributions via this process.

The Council acknowledges that Millbrook Country Club has already paid financial contributions for water and sewerage for demand up to a peak of 5000 people. The 5000 people is made up of hotel guests, day staff, visitors and residents. Should demand exceed this then further development contributions will be levied under the Local Government Act 2002.

27.13 Structure Plans

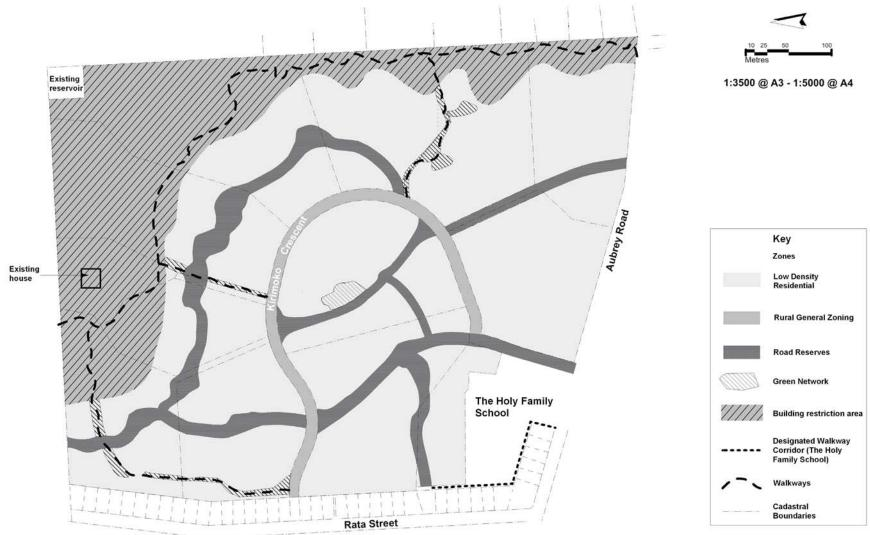
Ferry Hill Rural Residential Subzone⁶



° Greyed out text indicates the provision is subject to variation and is therefore is not part of the Hearing Panel's recommendations.

27.13.1 Kirimoko Structure Plan

Kirimoko Block - Wanaka - Structure Plan



October 2007 Revision C (Following submissions to QLDC)

Jacks Point Resort Zone Structure Plan

LEGEND

"----- Outstanding Natural Landscape Line

Activity Area

---- Public Access Route (location indicative)

- - - Secondary Road Access (location indicative)

---- Primary Road Access (location indicative)

Key Road Connections (location indicative)

State Highway Mitigation

OVERLAYS

Highway Landscape Protection Area

Peninsula Hill Landscape Protection Area

Lake Shore Landscape Protection Area

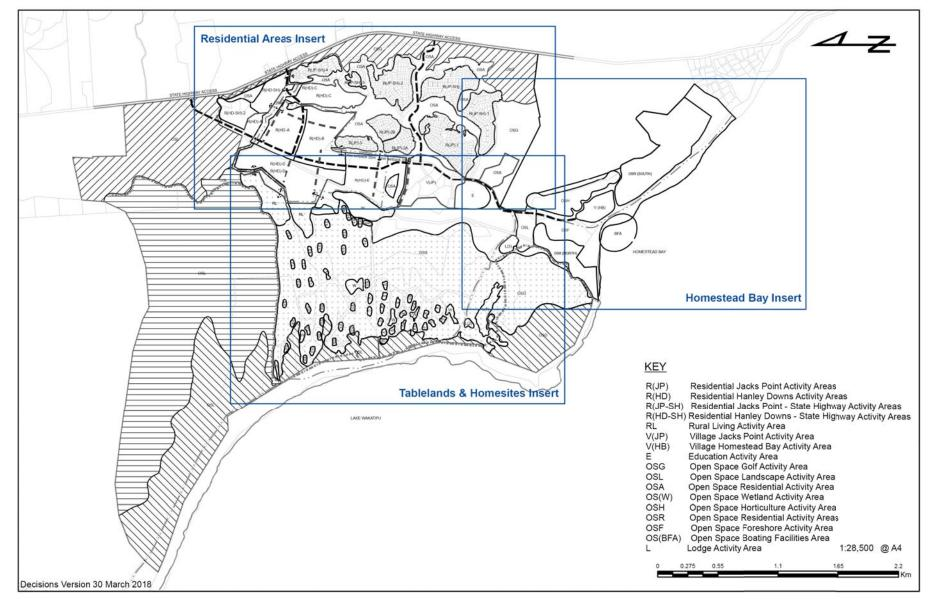
Tablelands Landscape Protection Area

KEY

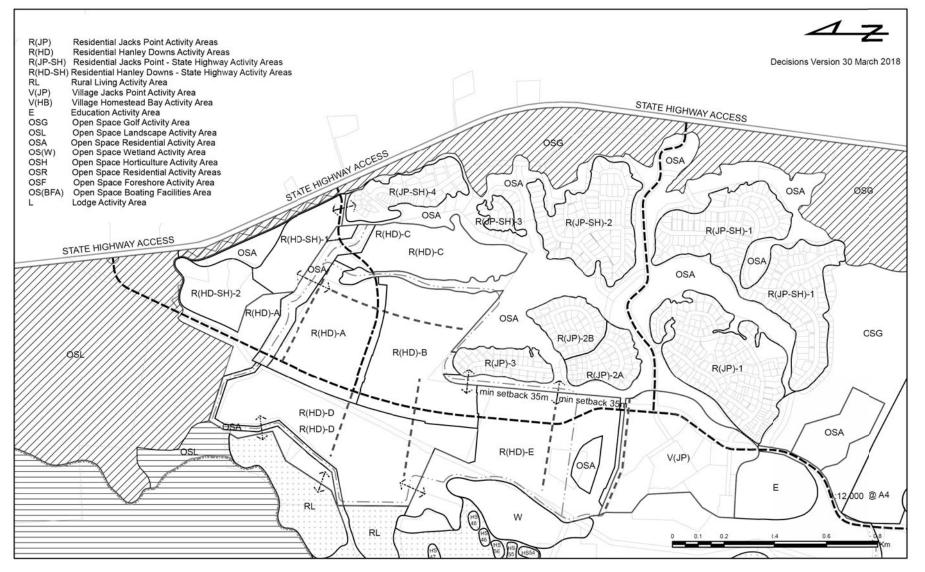
R(JP)	Residential Jacks Point Activity Areas
R(HD)	Residential Hanley Downs Activity Areas
R(JP-SH)	Residential Jacks Point - State Highway Activity Areas
R(HD-SH	Residential Hanley Downs - State Highway Activity Areas
RL	Rural Living Activity Area
V(JP)	Village Jacks Point Activity Area
V(HB)	Village Homestead Bay Activity Area
E	Education Activity Area
OSG	Open Space Golf Activity Area
OSL	Open Space Landscape Activity Area
OSA	Open Space Residential Activity Area
OS(W)	Open Space Wetland Activity Area
OSH	Open Space Horticulture Activity Area
OSR	Open Space Residential Activity Areas
OSF	Open Space Foreshore Activity Area
OS(BFA)	Open Space Boating Facilities Area
L	Lodge Activity Area

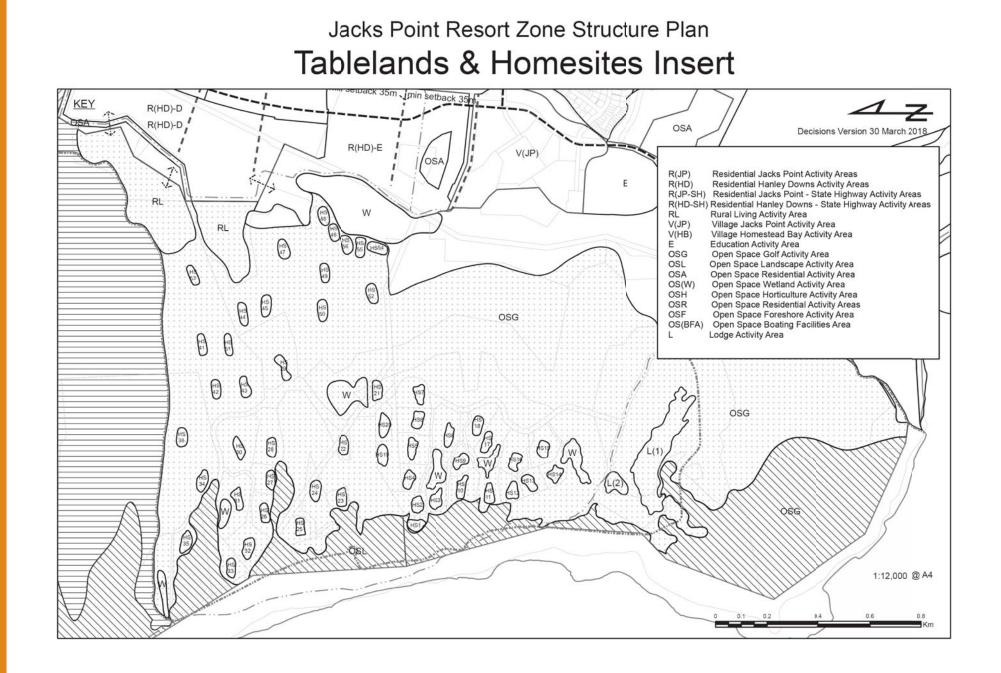
Decisions Version 30 March 2018

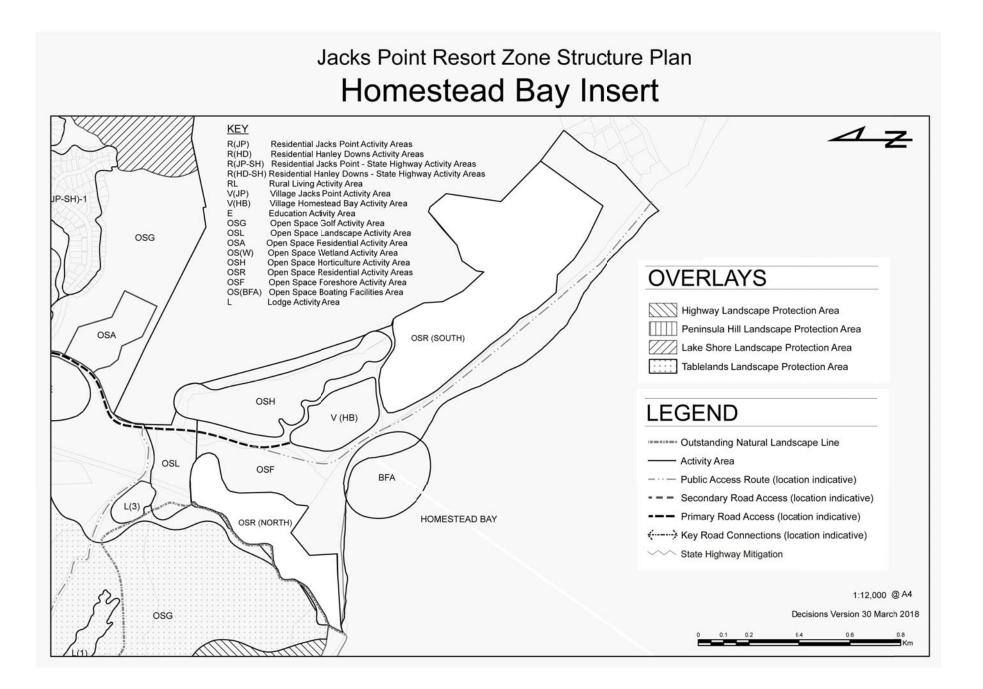
Jacks Point Resort Zone Structure Plan



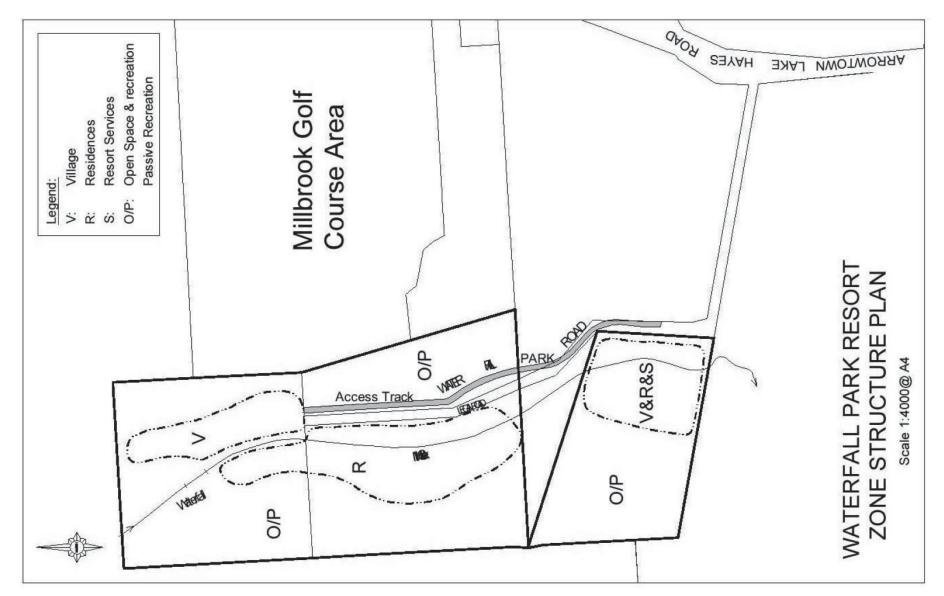
Jacks Point Resort Zone Structure Plan Residential Areas Insert





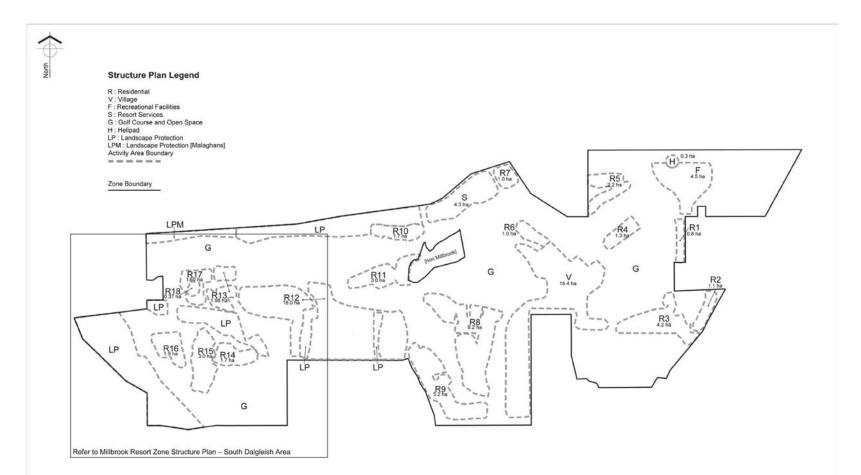


27.13.3 Waterfall Park Structure Plan

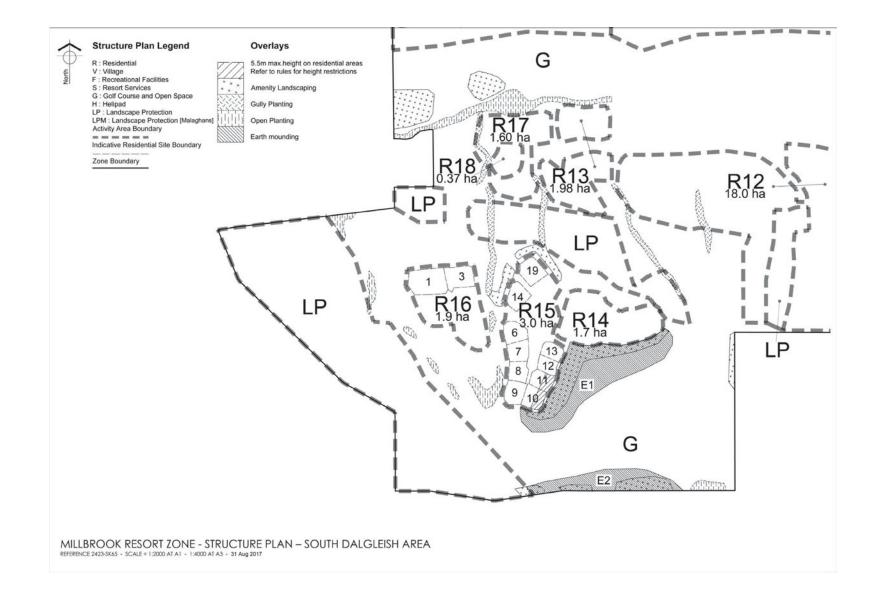


27 - 50

27.13.4 Millbrook Structure Plan

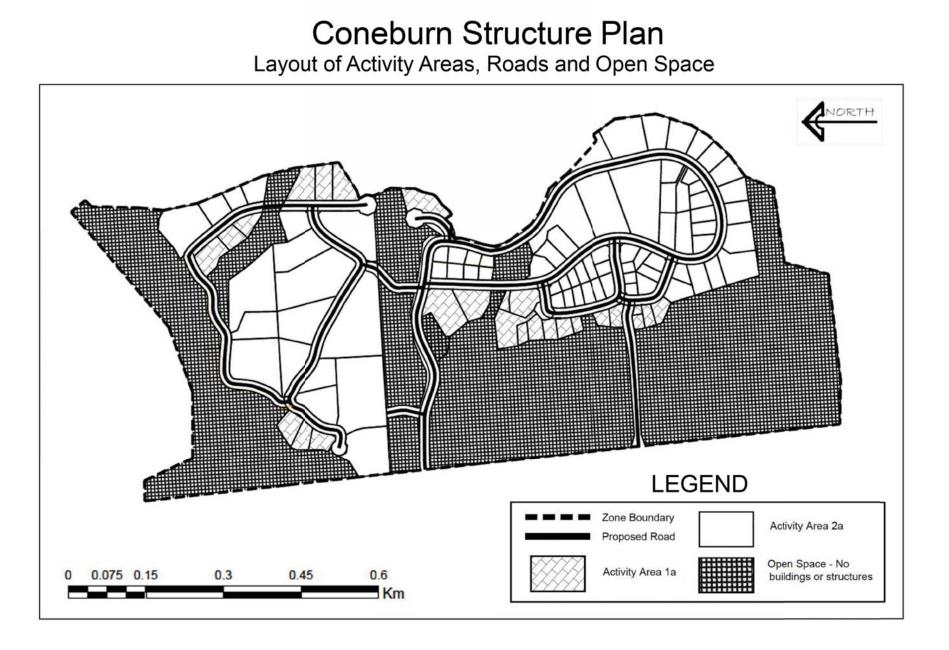


MILLBROOK RESORT ZONE - STRUCTURE PLAN REFERENCE 2423-5K40 - SCALE = 1:5000 AT A1 - 1:10000 AT A3 - 31 Aug 2017



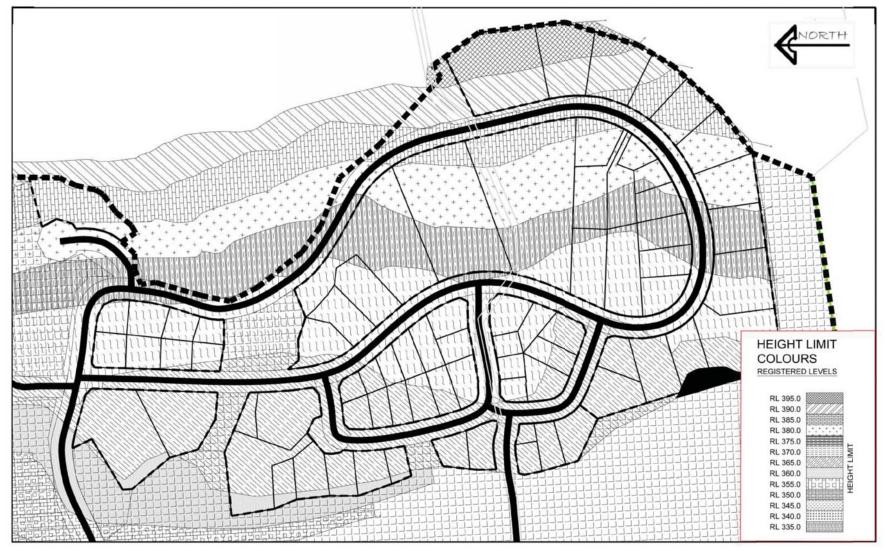
27 – 52

27.13.5 Coneburn Industrial Structure Plan



Coneburn Structure Plan

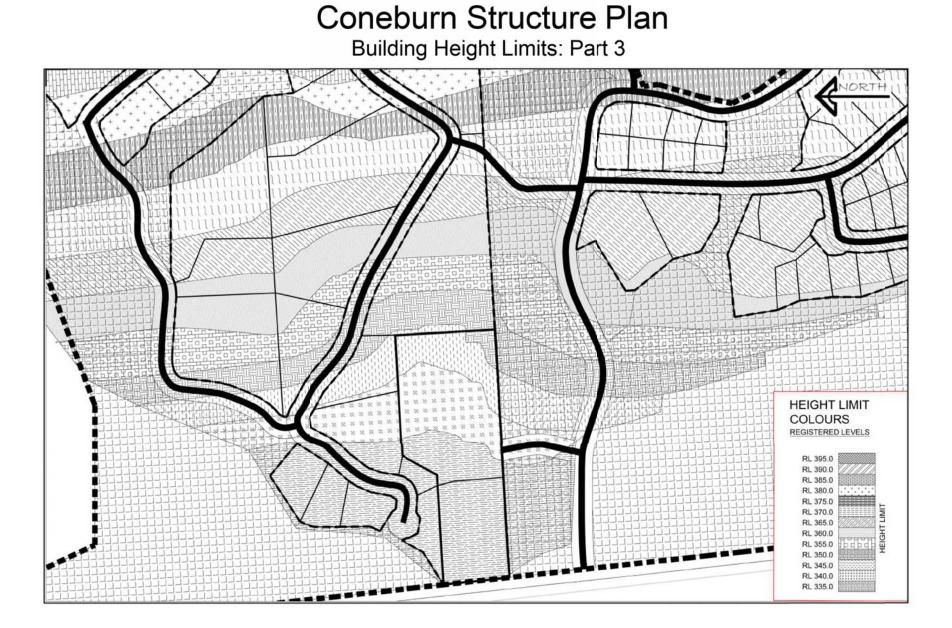
Building Height Limits: Part 1



Coneburn Structure Plan

Building Height Limits: Part 2



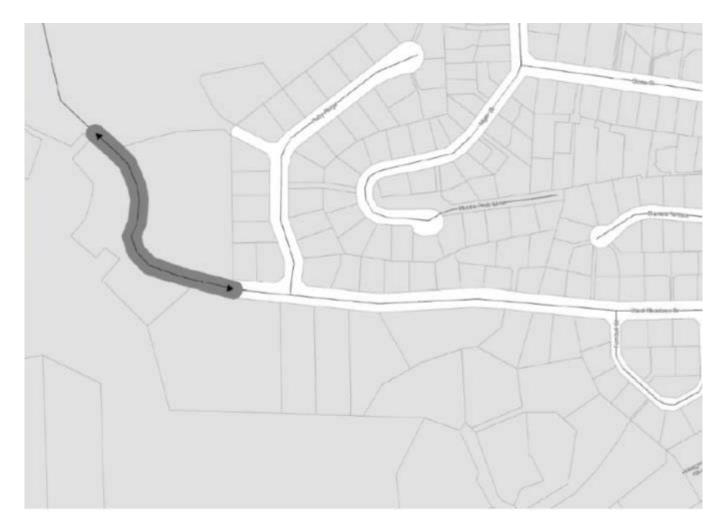


27.13.6 West Meadows Drive Structure Plan

Area of Lower Density Suburban Residential zoned land the subject of the West Meadows Structure Plan



West Meadows Drive Structure Plan



QUEENSTOWN LAKES DISTRICT COUNCIL

Hearing of Submissions on Proposed District Plan

Report 7

Report and Recommendations of Independent Commissioners Regarding Chapter 27 – (Subdivision and Development)

> Commissioners Denis Nugent (Chair) Trevor Robinson Scott Stevens

TABLE OF CONTENTS

1.	PRELIMINARY MATTERS	3
1.1	Terminology in this Report	3
1.2	Topics Considered	3
1.3	Hearing Arrangements	4
1.4	Procedural Steps and Issues	6
1.5	Stage 2 Variations	7
1.6	Statutory Considerations	7
1.7	Scope Issue – Activity Status of Residential Subdivision and Development within ONLs and ONFs.	
1.8	General Matters	19
2.	DEFAULT ACTIVITY STATUS	23
2.1	Controlled Activity?	
		25
_		
3.	PURPOSE	
3.1	Section 27.1 - Purpose	36
4.	SECTION 27.2 – OBJECTIVES AND POLICIES	41
4.1	General	
4.2	Objective 27.2.1 and Policies Following	
4.3	Objective 27.2.2 and Policies Following	
4.4	Objective 27.2.3 and Policies Following	
4.5	Objective 27.2.4 and Policies Following	
4.6	Objective 27.2.5 and Policies Following	
4.7	Objective 27.2.6 and Policies Following	
4.8	Objective 27.2.7 and Policies Following	79
4.9	Objective 27.2.8 and Policies Following	81
5.	SECTION 27.7 - LOCATION-SPECIFIC OBJECTIVES AND POLICIES	. 84
5.1	General	
5.2	Objectives 27.7.1 and 27.7.2, and Policies Following those objectives	
5.3	Objective 27.7.4 and Policies Following	
5.4	Objective 27.7.5 and Policies Following	
5.5	Objective 27.7.6 and Policies Following	
5.6	Objective 27.7.7 and Policies Following	
5.7	Objective 27.7.8 and Policies Following	88
5.8	Objective 27.7.9 and Policies Following	88
5.9	Objectives 27.7.10-13 Inclusive	88
5.10	Objective 27.7.14 and Policies Following	89
5.11	Objective 27.7.17 and Policies Following	
5.12	Objective 27.7.19 and Policies Following	
5.13	Conclusion on Location and Zone-Specific Objectives and Policies	91
6.	SECTION 27.3 - OTHER PROVISIONS AND RULES	92
6.1	27.3.1 – District Wide Provisions	
6.2	27.3.2 – Earthworks Associated with Subdivision	
6.3	27.3.3 – Zones Exempt from PDP and Subdivision Chapter	
6.4	Section 27.11 – Natural Hazards	
6.5	Conclusion	

7. 7.1 7.2 7.3 7.4	SECTION 27.4 - RULES – SUBDIVISION. Introduction Boundary Adjustments Unit Title or Leasehold Subdivision District Wide Subdivision Rules			
8.	SECTION 27.5 - RULES – STANDARDS FOR SUBDIVISION ACTIVITIES	107		
8.1	Rule 27.5.1 – Minimum Lot Sizes			
8.2	Zone and Location Specific Rules			
8.3	Building Platform and Lot Dimensions			
8.4	Infill subdivision			
8.5	Servicing and Infrastructure Requirements			
8.6	Exemptions	123		
8.7	Assessment Criteria			
8.8	Notification	126		
8.9	Section 27.10 – Rules – General Provisions	129		
8.10				
8.11				
8.12	Conclusions on Rules	131		
9.	SUMMARY OF RECOMMENDATIONS TO OTHER HEARING STREAMS	131		
10.	SUMMARY OF RECOMMENDATIONS	131		
Appendix 1 – Recommended Revised Chapter 27 Appendix 2 – Recommendations on Submissions and Further Submissions				

Appendix 3 – Summary of Additional Recommendations to Council

1. PRELIMINARY MATTERS

1.1 Terminology in this Report

1. Throughout this report, we use the following abbreviations:

Act	Resource Management Act 1991 as it was prior to the enactment of the Resource Legislation Amendment Act 2017
Clause 16(2)	Clause 16(2) of the First Schedule to the Act
Council	Queenstown Lakes District Council
NPSET 2008	National Policy Statement for Electricity Transmission 2008
ODP	the Operative District Plan for the Queenstown Lakes District as at the date of this report
ONF	Outstanding Natural Feature(s)
ONL	Outstanding Natural Landscape(s)
PDP	Stage 1 of the Proposed District Plan for Queenstown Lakes District as publicly notified on 26 August 2015
Proposed RPS	the Proposed Regional Policy Statement for the Otago Region as modified by decisions on submissions and dated 1 October 2016
Proposed RPS (notified)	the Proposed Regional Policy Statement for the Otago Region dated 23 May 2015
QAC	Queenstown Airport Corporation
RPS	the Operative Regional Policy Statement for the Otago Region dated October 1998
UCES	Upper Clutha Environmental Society
Stage 2 Variations	the variations, including changes to the existing text of the PDP, notified by the Council on 23 November 2017

1.2 Topics Considered

- 2. The subject matter of this hearing was Chapter 27 of the PDP (Hearing Stream 4).
- 3. Chapter 27 sets out objectives, policies, rules and other provisions related to subdivision and development.
- 4. As notified, it was set out under the following major headings:
 - a. 27.1 Purpose;
 - b. 27.2 Objectives and Policies;
 - c. 27.3 Other Provisions and Rules;

- d. 27.4 Rules Subdivision;
- e. 27.5 Rules Standards for Subdivision Activities;
- f. 27.6 Rules Exemptions;
- g. 27.7 Location Specific Objectives, Policies and Provisions;
- h. 27.8 Rules Location Specific Standards;
- i. 27.9 Rules Non-Notification of Applications;
- j. 27.10 Rules General Provisions;
- k. 27.11 Rules Natural Hazards;
- I. 27.12 Financial Contributions.

1.3 Hearing Arrangements

- 5. Hearing of Stream 4 took place over five days. The Hearing Panel sat in Queenstown on 25-26 July and 1-2 August 2016 inclusive and in Wanaka on 17 August 2016.
- 6. The parties we heard on Stream 4 were:

Council:

- Sarah Scott (Counsel)
- Garth Falconer
- David Wallace
- Nigel Bryce

Millbrook Country Club Limited¹ and RCL Queenstown Pty Limited²:

• Daniel Wells

Roland and Keri Lemaire-Sicre³:

• Keri Lemaire-Sicre

G W Stalker Family Trust, Mike Henry, Mark Tylden, Wayne French, Dave Finlin, Sam Strain⁴, Ashford Trust⁵, Bill and Jan Walker Family Trust⁶, Byron Ballan⁷, Crosshill Farms Limited⁸, Robert and Elvena Heywood⁹, Roger and Carol Wilkinson¹⁰, Slopehill Joint Venture¹¹, Wakatipu Equities Limited¹², Ayrburn Farm Estate Limited¹³, FS Mee Developments Limited¹⁴:

- Warwick Goldsmith (Counsel)
- Alexander Reid
- ¹ Submission 696
- ² Submission 632/Further Submission 1296
- ³ Further Submission 1068
- ⁴ Submissions 534 and 535
- ⁵ Further Submission 1256
- ⁶ Submission 532/Further Submissions 1259 and 1267
- ⁷ Submission 530
- ⁸ Submission 531
- ⁹ Submission 523/Further Submission 1273
- ¹⁰ Further Submission 1292
- ¹¹ Submission 537/Further Submission 1295
- ¹² Submission 515/Further Submission 1298
- ¹³ Submission 430
- ¹⁴ Submission 525

- Jeff Brown (also on behalf of Hogan Gully Farming Limited¹⁵, Dalefield Trustee Limited¹⁶, Otago Foundation Trust Board¹⁷, and Trojan Helmet Limited¹⁸):
- Ben Farrell

New Zealand Transport Agency¹⁹:

• Tony MacColl

Darby Planning LP²⁰, Soho Ski Area Limited²¹, Treble Cone Investments Limited²², Lake Hayes Limited²³, Lake Hayes Cellar Limited²⁴, Mt Christina Limited²⁵, Jacks Point Residential No.2 Limited, Jacks Point Village Holdings Limited, Jacks Point Developments Limited, Jacks Point Land Limited, Jacks Point Land No.2 Limited, Jacks Point Management Limited, Henley Downs Land Holdings Limited, Henley Downs Farms Holdings Limited, Coneburn Preserve Holdings Limited, Willow Pond Farm Limited²⁶, Glendhu Bay Trustees Limited²⁷, Hansen Family Partnership²⁸:

- Maree Baker-Galloway (Counsel)
- Chris Ferguson
- Hamish McCrostie (17 August only)

NZ Fire Service Commission²⁹ and Transpower New Zealand Limited³⁰:

- Ainsley McLeod
- Daniel Hamilton (Transpower only)

Queenstown Park Limited³¹ and Remarkables Park Limited³²:

• John Young (Counsel)

UCES³³:

• Julian Haworth

Federated Farmers of New Zealand³⁴:

- Kim Riley
- Phil Hunt
- ¹⁵ Submission 456
- ¹⁶ Submission 350
- ¹⁷ Submission 406
- ¹⁸ Further Submission 1157
- ¹⁹ Submission 719
- ²⁰ Submission 608
- ²¹ Submission 610
- ²² Submission 613
- ²³ Submission 763
- ²⁴ Submission 767
- ²⁵ Submission 764
- ²⁶ Submission 762
- ²⁷ Submission 583
- ²⁸ Submission 751
- ²⁹ Submission 438/Further Submission 1125
- ³⁰ Submission 805/Further Submission 1301
- ³¹ Submission 806/Further Submission 1097
- ³² Submission 807/Further Submission 1117
- ³³ Submission 145/Further Submission 1034
- ³⁴ Submission 600/Further Submission 1132

Ros and Dennis Hughes³⁵:

- Ros Hughes
- Dennis Hughes

QAC³⁶:

- Rebecca Wolt and Ms Needham (Counsel)
- Kirsty O'Sullivan

Patterson Pitts Partners (Wanaka) Limited³⁷

- Duncan White
- Mike Botting

Aurora Energy Limited³⁸:

- Bridget Irving (Counsel)
- Nick Wyatt
- 7. Evidence was also pre-circulated by Ulrich Glasner (for Council), Joanne Dowd (for Aurora Energy Limited³⁹), Carey Vivian (for Cabo Limited⁴⁰, Jim Veint⁴¹, Skipp Williamson⁴², David Broomfield⁴³, Scott Conway⁴⁴, Richard Hanson⁴⁵, Brent Herdson and Joanne Phelan⁴⁶), and Nick Geddes (for Clark Fortune McDonald & Associates Limited⁴⁷).
- 8. Mr Glasner was unable to attend the hearing and his evidence was adopted by David Wallace who appeared in his stead at the hearing.
- 9. Ms Dowd was unable to travel to the hearing due to an unfortunate accident. In lieu of her attendance, we provided written questions for Ms Dowd, to which she responded in a Supplementary Statement of Evidence dated 5 August 2016.
- 10. Messrs Vivian and Geddes were excused attendance at the hearing.
- 11. Mr Jonathan Howard also provided a statement on behalf of Heritage New Zealand Pouhere Taonga⁴⁸ and requested that it be tabled.

1.4 Procedural Steps and Issues

12. The hearing of Stream 4 proceeded based on the general pre-hearing directions made in the memoranda summarised in Report 1.

- ⁴⁴ Submission 467
- ⁴⁵ Submission 473

³⁵ Submission 340

³⁶ Submission 433/Further Submission 1340

³⁷ Submission 453

³⁸ Submission 635/Further Submission 1121

³⁹ Submission 635/Further Submission 1121

⁴⁰ Submission 481

⁴¹ Submission 480

⁴² Submission 499

⁴³ Submission 500

⁴⁶ Submission 485

⁴⁷ Submission 414

⁴⁸ Submission 426

- 13. Other procedural directions made by the Chair in relation to this hearing were:
 - a. Consequent on the Hearing Panel's Memorandum dated 1 July 2016 requesting that Council undertake a planning study of the Wakatipu Basin (Noted in Report 1), a Minute was issued directing that if the Council agreed to the Hearing Panel's request⁴⁹, submissions relating to the minimum lot sizes for the Rural Lifestyle Zone would be deferred to be heard in conjunction with hearing the results of the planning study and granting leave for any submitter in relation to the minimum lot size in the Rural Lifestyle Zone to apply to be heard within Hearing Stream 4 if they considered that their submission was concerned with the zone provisions as they apply throughout the District⁵⁰;
 - b. Granting leave for Mr Farrell's evidence to be lodged on or before 4pm on 20 July 2016;
 - c. Granting leave for Ms Dowd's evidence to be lodged on or before noon on 3 August 2016, waiving late notice of Aurora Energy Ltd.'s wish to be heard and directing that Ms Dowd supply written answers to any questions we might have of Ms Dowd on or before noon on 16 August 2016;
 - d. During the course of the hearing of submissions and evidence on behalf of Darby Planning LP and others, the submitters were given leave to provide additional material on issues that had arisen during the course of their presentation. Supplementary legal submissions and a supplementary brief of evidence of Mr Ferguson were provided. Ms Baker-Galloway, Mr Ferguson and Mr Hamish McCrostie appeared on 17 August to address the matters covered in this supplementary material.
 - e. Directing that submissions on Chapter 27 specific to Jacks Point Resort Zone would not be deferred;
 - f. Admitting a memorandum dated 18 August 2016 on behalf of UCES into the hearing record;
 - g. Extending time for Council to file its written reply to noon on 26 August 2016.

1.5 Stage 2 Variations

- 14. On 23 November 2017, Council publicly notified the Stage 2 Variations. Relevantly to the preparation of this report, the Stage 2 Variations included changes to a number of provisions in Chapter 27.
- 15. Clause 16B(1) of the First Schedule to the Act provides that submissions on any provision the subject of variation are automatically carried over to hearing of the variation.
- 16. Accordingly, the provisions of Chapter 27 the subject of the Stage 2 Variations have been reproduced as notified, but 'greyed out' in the revised version of Chapter 27 attached as Appendix 1 to this report, in order to indicate that those provisions did not fall within our jurisdiction

1.6 Statutory Considerations

- 17. The Hearing Panel's Report 1 contains a general discussion of the statutory framework within which submissions and further submissions on the PDP have to be considered, including matters that have to be taken into account, and the weight to be given to those matters. We have had regard to that report when approaching our consideration of submissions and further submissions on Chapter 27.
- 18. Some of the matters identified in Report 1 are either irrelevant or have only limited relevance to the objectives, policies and other provisions of Chapter 27. The National Policy Statement

⁴⁹ The Hearing Panel was advised by Memorandum dated 8 July 2016 from counsel for the Council that the Council would undertake the study requested

⁵⁰ In the event, no such application was received

for Renewable Electricity Generation 2011 and the National Policy Statement for Freshwater Management 2014 are in this category. The NPSET 2008 and the NPSUDC 2016, however, are of direct relevance to some provisions of Chapter 27. The NPSUDC 2016 was gazetted after the hearing of submissions and further submissions concluded and the Chair sought written input from the Council as to whether the Council considered the provisions of the PDP that had already been the subject of hearings gave effect to the NPSUDC 2016. Counsel for the Council's 3 March 2017 memorandum concluded that the provisions of the PDP gave effect to the majority of the objectives and policies of the NPSUDC 2016, and that updated outputs from the Council's dwelling capacity model to be presented at the mapping hearings would contribute to the material demonstrating compliance with Policy PA1 of the document. We note specifically counsel for the Council's characterisation of the provisions of the NPSUDC 2016 as 'high level' or 'direction setting' rather than as providing detailed requirements. The Chair provided the opportunity for any submitter with a contrary view to express it but no further feedback was obtained. We discuss in some detail later in this report the provisions necessary to give effect to the NPSUDC.

19. In his Section 42A Report, Mr Bryce drew our attention to particular provisions of the RPS. He noted in particular Objectives 5.4.1-5.4.4 that he described as promoting sustainable management of Otago's land resource by:

"<u>Objective 5.4.1</u>

To promote sustainable management of Otago's land resource, in order:

- a. To maintain and enhance the primary production capacity and life-supporting capacity of land resources; and
- b. To meet the present and reasonably foreseeable needs of Otago's people and communities;

Objective 5.4.2

To avoid, remedy or mitigate degradation of Otago's natural physical resources resulting from activities utilising the land resource;

Objective 5.4.3

To protect Otago's outstanding natural features and landscapes from inappropriate subdivision, use and development."

- 20. He also noted Objective 9.3.3 and 9.4.3 (Built environment) and the related policies as being relevant as seeking "to avoid, remedy or mitigate the adverse effects of Otago's built environment on Otago's natural and physical resources, and promote the sustainable management of infrastructure."
- 21. Mr Bryce also drew to our attention a number of provisions of the Proposed RPS (notified). By the time we came to consider our report, decisions had been made by Otago Regional Council on this document which superseded the provisions referred to us by Mr Bryce. We have accordingly had regard to the Proposed RPS provisions dated 1 October 2016.
- 22. We note, in particular, the following objectives of the Proposed RPS:

<u>Objective 1.1</u>

Recognise and provide for the integrated management of natural and physical resources to support the wellbeing of people and communities in Otago.

Objective 2.1

The principles of Te Tiriti o Waitangi are taken into account in resource management processes and decisions.

Objective 2.2

Kai Tahu values, interests and customary resources are recognised and provided for.

Objective 3.1

The values of Otago's natural resources are recognised, maintained and enhanced.

Objective 3.2

Otago's significant and highly-valued natural resources are identified, and protected or enhanced.

Objective 4.1

Risk that natural hazards poised to Otago communities are minimised.

Objective 4.2

Otago's communities are prepared for and able to adapt to the effects of climate change.

Objective 4.3

Infrastructure is managed and developed in a sustainable way.

Objective 4.4

Energy supplies to Otago's communities are secure and sustainable.

Objective 4.5

Urban growth and development is well designed, reflects local character and integrates effectively with adjoining urban and rural environments.

Objective 5.1

Public access to areas of value to the community is maintained or enhanced.

Objective 5.2

Historic heritage resources are recognised and contribute to the region's character and sense of identity.

<u>Objective 5.3</u> Sufficient land is managed and protected for economic production.

<u>Objective 5.4</u> Adverse effects of using and enjoying Otago's natural and physical resources are minimised.

- 23. For each of the above objectives, there are specified policies that also need to be taken into account. Some of the policies of the Proposed RPS are particularly relevant to subdivision and development. We note at this point:
 - a. Policy 1.1.2 Economic wellbeing: Provide for the economic wellbeing of Otago's people and communities by enabling the use and development of natural and physical resources only if the adverse effects of those

activities on the environment can be managed to give effect to the objectives and policies of the Regional Policy Statement;

b. Policy 2.1.2 Treaty principles:

Ensure that local authorities exercise their functions and powers, by:...g) Ensuring that District and Regional Plans:

- *i.* Give effect to the Nga Tahu Claims Settlement Act 1998;
- *ii.* Recognise and provide for statutory acknowledgement areas in Schedule 2;
- *lii* Provide for other areas in Otago that are recognised as significant to Kai Tahu....;
- c. Policy 2.2.2 Recognising sites of cultural significance:

"Recognise and provide for wahi tupuna, as described in Schedule 1C by all of the following:

- a. Avoiding significant adverse effects on those values which contribute to wahi tupuna being significant;
- b. Avoiding, remedying, or mitigating other adverse effects on wahi tupuna;
- c. Managing those landscapes and sites in a culturally appropriate manner."
- d. Policy 3.1.7 Soil values:

"Manage soils to achieve all of the following:....

f) Maintain or enhance soil resources for primary production....."

e. Policy 3.2.18 Managing significant soil:

"Protect areas of significant soil, by all of the following:....

c) Recognising that urban expansion on significant soils may be appropriate due to location and proximity to existing urban development and infrastructure...."

f. Policy 4.1.5 Natural hazard risk:

"Manage natural hazard risk to people and communities, with particular regard to all of the following:

- a. The risk posed, considering the likelihood and consequences of natural hazard events;
- b. The implications of residual risk, including the risk remaining after implementing or undertaking risk reduction and hazard mitigation measures;
- c. The community's tolerance of that risk, now and in the future, including the community's ability and willingness to prepare for and adapt to that risk, and to respond to an event;
- d. The changing nature of tolerance to risk;
- e. Sensitivity of activities to risk;
- g. Policy 4.3.2 Nationally and regionally significant infrastructure:

"Recognise the national and regional significance of all of the following infrastructure:

- a. Renewable electricity generation activities, where they supply the National Electricity Grid and local distribution network;
- b. Electricity transmission infrastructure;
- c. Telecommunication and radiocommunication facilities;
- d. Roads classified as being of national or regional importance;
- e. Ports and airports and associated navigation infrastructure;
- f. Defence facilities;
- g. Structures for transport by rail."
- h. Policy 4.3.4 Protecting nationally and regionally significant infrastructure:

"Protect the infrastructure of national or regional significance, by all the following:

- a. Restricting the establishment of activities that may result in reverse sensitivity effects;
- b. Avoiding significant adverse effects on the functional needs of such infrastructure;
- c. Avoiding, remedying or mitigating other adverse effects on the functional needs of such infrastructure;
- d. Protecting infrastructure corridors from sensitive activities, now and for the future."
- i. Policy 4.4.5 Electricity distribution infrastructure:

"Protect electricity distribution infrastructure, by all the following:

- a. Recognise the functional needs of electricity distribution activities;
- b. Restricting the establishment of activities that may result in reverse sensitivity effects;
- c. Avoiding, remedying or mitigating adverse effects from other activities on the functional needs of that infrastructure;
- *d.* Protecting existing distribution corridors for infrastructure needs, now and for the future;
- j. Policy 4.5.1 Managing for urban growth and development

"Manage urban growth and development in a strategic and co-ordinated way, by all of the following.....

- c. Identifying future growth areas and managing subdivision, use and development of rural land outside these areas to achieve all of the following:
 - *i. Minimise adverse effects on rural activities and significant soils;*
 - *ii. Minimise competing demands for natural resources;*
 - *iii.* Maintain or enhance significant biological diversity, landscape or natural character values;
 - *iv.* Maintain important cultural historic heritage values;
 - v. Avoid land with significant risk from natural hazards;....
- e. Ensuring efficient use of land...
- g. Giving effect to the principles of good urban design in Schedule 5;
- h. Restricting the location of activities that may result in reverse sensitivity effects on existing activities."
- k. Policy 4.5.3 Urban design:

"Encourage the use of Schedule 5 good urban design principles in the subdivision and development of urban areas."

I. Policy 4.5.4: Low impact design:

"Encourage the use of low impact design techniques in subdivision and development to reduce demand on stormwater, water and wastewater infrastructure and reduce potential adverse environmental effects."

m. Policy 4.5.5: Warmer buildings:

"Encourage the design of subdivision and development to reduce the adverse effects of the region's colder climate, and higher demand and costs for energy, including maximising the passive solar gain."

n. Policy 5.3.1: Rural activities:

"Manage activities in rural areas, to support the region's economy in communities, by all of the following:

- a. Minimising the loss of significant soils;
- b. Restricting the establishment of activities in rural areas that may lead to reverse sensitivity effects;
- c. Minimising the subdivision of productive rural land to smaller lots that may result in rural residential activities;
- d. Providing for other activities that have a functional need to locate in rural areas, including tourism and recreational activities that are of a nature and scale compatible with rural activities."
- 24. The Proposed RPS is a substantial document. Noting the above policies does not mean that the other policies in the Proposed RPS are irrelevant. We have taken all objectives and policies of the Proposed RPS into account and discuss them further, when relevant to specific provisions.
- 25. Mr Bryce reminded us of the existence of the Iwi Management Plans noted in Report 1. He did not, however, draw our attention to any particular provision of any of those Plans as being relevant to the matters covered in Chapter 27 and no representatives of the Iwi appeared at the hearing.
- 26. Consideration of submissions and further submissions on Chapter 27 has also necessarily taken account of the Hearing Panel's recommendations in Reports 2 and 3 as to appropriate amendments to the Strategic Chapters of the PDP (that is to say Chapters 3, 4, 5 and 6. We note in particular the following provisions:

Objective 3.2.2.1:

"Urban Development occurs in a logical manner so as to:

- a. promote a compact, well designed and integrated urban form;
- b. build on historical urban settlement patterns;
- c. achieve a built environment that provides desirable, healthy and safe places to work and play;
- d. minimise the natural hazard risk taking into account the predicted effects of climate change;
- e. protect the District's rural landscapes from sporadic and sprawling development;
- *f.* ensure a mix of housing opportunities including access to housing that is more affordable for residents to live in;
- g. contain a high quality network of open spaces and community facilities; and

h. be integrated with existing, and planned future, infrastructure."

Policy 3.3.24

"Ensure that cumulative effects of new subdivision and development for the purposes of rural living does not result in the alteration of the character of the rural environment to the point where the area is no longer rural in character."

Policy 3.3.26

"That subdivision and/or development be designed in accordance with best practice land use management so as to avoid or minimise adverse effects on the water quality of lakes, rivers and wetlands in the District."

- 27. The tests posed in section 32 form a key part of our review of the objectives, policies, rules and other provisions of Chapter 27 of the PDP. We refer to and adopt the discussion of section 32 in the Hearing Panel's Report 3. In particular, for the same reasons as are set out in Report 3, we have incorporated our evaluation of changes to the notified Chapter 27 into the report that follows rather than provide a separate evaluation meeting the requirements of section 32AA.
- 28. We note that the material provided to us by the Council did not include a quantitative analysis of costs and benefits either of the notified Chapter 27, or of the subsequent changes Mr Bryce proposed to us. We queried counsel for the Council on this aspect when she opened the hearing and were told that Council did not have the information to undertake such an analysis. None of the submitters who appeared before us provided us with quantitative evidence of costs and benefits of the amendments they proposed either. When we discussed with Ms Baker-Galloway whether her clients would be able to provide us with such evidence, she advised that any information they could provide would necessarily be limited to their own sites and therefore too confined to be useful.
- 29. We have accordingly approached the application of section 32(2) on the basis that a quantitative evaluation of costs and benefits of the different alternatives put to us is not practicable.
- 1.7 Scope Issue Activity Status of Residential Subdivision and Development within ONLs and ONFs
- 30. The submissions and evidence of Mr Julian Haworth at the hearing on behalf of UCES sought that residential subdivision and/or development within ONLs and ONFs should be ascribed non-complying activity status. We discussed with Mr Haworth during his appearance whether we had jurisdiction to entertain his request given the terms on which the submission filed by UCES on the PDP had been framed. Mr Haworth's subsequent Memorandum of 18 August drew our attention to the potential relevance of a further submission made by UCES (on a submission by Darby Planning LP) to this issue.
- 31. In the legal submissions in reply on behalf of the Council, it was submitted that there was no scope for us to consider the UCES request in this regard.
- 32. Mr Haworth requested that we make a decision specifically on this point. In summary, we have concluded that counsel for the Council is correct and we have no jurisdiction to entertain Mr Haworth's request on behalf of UCES. Our reasons follow.

- 33. The legal submissions on behalf of counsel for the Council in reply summarised the legal principles relevant to determining the scope of our inquiry⁵¹.
- 34. In summary, a two stage inquiry is required:
 - a. What do submissions on the PDP provisions seek? and
 - b. Is what submissions on the PDP seek itself within the scope of the inquiry put colloquially, are they "on" the PDP?
- 35. The second point arises in relation to proposed plans that are limited by subject matter or by geography. Here, there is no doubt that Chapter 27 provides rules that govern residential subdivision within ONLs and ONFs as defined by other provisions in the PDP and so, subject to possible issues arising from the interpretation of the High Court decision in *Palmerston North City Council v Motor Machinists Limited*⁵², the UCES request would not fail a jurisdictional inquiry on that ground.
- 36. The larger issue turns on what it is that are sought by submissions. In determining this question, the cases establish a series of interpretative principles summarised by counsel for the Council as follows:
 - a. The paramount test is whether or not amendments [sought to a Proposed Plan] are ones which are raised by and within the ambit of what is fairly and reasonably raised in submissions on the PDP. This would usually be a question of degree to be judged by the terms of the PDP and the content of submissions⁵³.
 - b. Another way of considering the issue is whether the amendment can be said to be a "foreseeable consequence" of the relief sought in a submission; the scope to change a Plan is not limited by the words of the submission⁵⁴;
 - c. Ultimately, it is a question of procedural fairness, and procedural fairness extends to the public as well as to the submitter⁵⁵."
- 37. Thus far, we agree that counsel for the Council's submissions accurately summarised the relevant legal principles. Those submissions, however, go on to discuss whether a submitter may rely on the relief sought by another submitter, on whose submission they have not made a further submission, in order to provide scope for their request. The Hearing Panel has previously received submissions on this point in both the Stream 1 and Stream 2 hearings from counsel for the Council. Counsel's Stream 4 reply submissions cross referenced the legal submissions in reply in the Stream 2 hearing and submitted that:

"To the extent that a submitter has not sought relief in their submission and/or has not made a further submission on specific relief, it is submitted that the submitter could not advance relief."

38. This is contrary to the position previously put to the Hearing Panel by counsel for the Council. Those previous submissions said that while a submitter cannot derive standing to appeal decisions on a Proposed Plan by virtue of the submissions of a third party that they have not

⁵¹ Refer Council Reply legal submissions at 13.2-13.4

⁵² [2014] NZRMA 519

⁵³ *Countdown Properties (Northland) Limited v Dunedin City Council* [1994] NZRMA 145, and 166

⁵⁴ Westfield (NZ) Ltd v Hamilton City Council [2004] NZRMA 556, and 574-575

⁵⁵ Ibid, at 574

lodged a further submission on, if a submitter advances submissions and/or evidence before the Hearing Panel in relation to relief sought by a second submitter, the Hearing Panel can properly consider those submissions/evidence. This is based on the fact that the Hearing Panel's jurisdiction to make recommendations is circumscribed by the limits of all of the submissions that have been made on the Proposed Plan. In a subsequent hearing (on Stream 10), counsel for the Council confirmed that her position was correctly stated in the Stream 1 and 2 hearings.

- 39. It follows that if any submission, properly construed, would permit us to alter the status of residential subdivision and development within ONLs and ONFs to non-complying, we should consider Mr Haworth's submissions and evidence on that point, although we accept that if jurisdiction to consider the point depends on a submission other than that of UCES, and on which UCES made no further submission, that might go to the weight we ascribe to Mr Haworth's submissions and evidence (a related submission made by counsel for the Council).
- 40. As the Hearing Panel noted in its Report 3, we do not need to consider whether, if we conclude some third party's submission provides jurisdiction, UCES will have jurisdiction to appeal our decision on the point, that being a matter properly for the Environment Court, if and when the issue arises.
- 41. Focussing then on the provisions of the notified PDP as the starting point, the activity status of subdivisions was governed by Rules 27.4.1-27.4.3 inclusive.
- 42. Rule 27.4.1. was a catchall rule providing that all subdivision activities are discretionary activities, except otherwise as stated.
- 43. Rule 27.4.2 specified a number of subdivision activities that were non-complying activities. Residential subdivision within ONLs and ONFs may have been deemed to be non-complying under one of the subparts of Rule 27.4.2 (e.g. because it involved the subdivision of a building platform), but not generally so.
- 44. Rule 27.4.3 provided that subdivision undertaken in accordance with a structure plan or spatial layout plan identified in the District Plan had restricted discretionary activity status. The structure plans and special layout plans identified in the District Plan are of limited areas in the District. Clearly, they do not cover all of the ONLs and ONFs as mapped in the notified PDP.
- 45. It follows that as notified, residential subdivisions within ONLs and ONFs would usually fall within the default classification provided by Rule 27.4.1 and be considered as discretionary activities.
- 46. UCES did not make a submission seeking amendment to any of Rules 27.4.1-27.4.3 inclusive. The submission that Mr Haworth referred us to focusses on the section 32 reports supporting the PDP. Paraphrasing the reasons for the UCES submission in this regard, they noted:
 - a. The section 32 reports do not refer to non-complying status in relation to residential subdivision and development;
 - b. A March 2015 draft of the PDP proposed to make residential subdivision and development non-complying within ONLs and ONFs;
 - c. A 2009 monitoring report referred to non-complying status within ONLs and ONFs as an option;
 - d. Failure to discuss the issue is a critical flaw in the section 32 analysis.

47. The relief sought by UCES in relation to this submission was worded as follows:

"The Society, seeks that the S.32 Landscape Evaluation Report be re-written containing discussion of the costs and benefits associated with the option of residential subdivision and development becoming non-complying versus the option of it being discretionary, as required by S.32 of the Act and especially S.32(2).

The S.32 Landscape Evaluation Report, once rewritten, should then be publicly notified. The Society seeks that the 40 working day submission period should apply to the rural part of the Proposed District Plan from the date of renotification of the rewritten S.32 Landscape Evaluation Report."

48. In the summary of submissions publicly notified by the Council, the UCES submission was listed as a submission on Rule 27.4.1. The summary of submission read:

"Expresses concern regarding the Discretionary Activity status within Outstanding Natural Landscapes and Outstanding Natural Features; and the change from a proposed noncomplying activity status which was indicated in the March 2015 Draft District Plan. The Society seeks that the s32 Landscape Evaluation Report be re-written containing discussion of the costs and benefits associated with the option of residential subdivision and development becoming non-complying versus discretionary. The s.32 Landscape Evaluation Report should then be publicly notified with a 40 working day submission period."

- 49. Against this background, counsel for the Council submitted that amendment to the activity status of subdivision in the manner sought by UCES was not a reasonably foreseeable consequence of the UCES submissions and relief. In particular, it was argued that other submitters could not have identified that non-complying status was a likely or even possible consequence of the relief and, as such, could be prejudiced by the outcome now sought by UCES.
- 50. Counsel did not, however, explain how her submission could be reconciled against the fact that there were two further submissions⁵⁶ that state the further submitters' opposition to the UCES position that subdivision in ONLs and ONFs be non-complying. We note also that a third further submission⁵⁷ opposed the relief described within the summary of submissions, while stating that this was not part of the package of relief sought in UCES's submission.
- 51. We think that the last further submission (from Darby Planning LP) made a valid point. The summary of submissions recorded a position being taken in the UCES submission that, at best, is implicit. The further submitters similarly seem to have read between the lines in the summary of submissions, inferring where the argument might go, rather than reading what the submission actually said. It should not be necessary for interested parties to guess where a submission might be taken. While submissions are not to be read literally or legalistically, the substance of what is sought should be reasonably clear.
- 52. Stepping back and looking at the submission, we think it was misconceived from the outset. While a submission may attack the way in which a section 32 evaluation has been carried out, as we observed to Mr Howarth at the hearing, this is only a means to an end. The reason for attacking the section 32 evaluation is to form the basis of a challenge to the objective, policy, rule or other method supposedly supported by the section 32 evaluation. The link between

⁵⁶ Further Submissions 1029 and 1097

⁵⁷ Further Submission 1313

the two is illustrated by section 32A of the Act which states that a challenge to a plan provision on the basis that the section 32 evaluation is flawed may only be made in a submission **on the Plan⁵⁸**. The section 32 analysis is not part of the PDP.

- 53. The solution to a flawed section 32 evaluation is to reassess the Plan provision sought to be changed, not to renotify the section 32 evaluation and to give the general public another opportunity to make submissions on the Plan.
- 54. Counsel for the Council also pointed out that the UCES submission referred only to the potential that on such renotification, submissions would be invited on the rural provisions of the Plan. While technically correct, we do not think that that is decisive.
- 55. The point that we are more concerned about is that on a fair and reasonable reading of the UCES submission (and indeed the summary of that submission), the public would have thought that at worst there would be another opportunity to make submissions before the activity status of residential submissions in ONLs and ONFs was changed to be more restrictive.
- 56. Given the advice we have received on the extent of the District currently mapped as ONL or ONF (nearly 97%), the relief now sought by UCES is a highly significant change. There is in our view considerable potential that interested parties would not have been as assiduous in reading 'between the lines' of the UCES submission as the further submitters referred to above and would be prejudiced by our embarking on a consideration of the merits of non-complying status applying to subdivision and development for residential purposes within ONLs and ONFs.
- 57. We have considered Mr Howarth's alternative point, made in his 18 August memorandum, which relies on a UCES further submission on Darby Planning LP's submission in relation to Rule 27.4.1.
- 58. The Darby Planning submission sought that Rule 27.4.1 be amended so that the default status for subdivisions is a controlled status unless otherwise stated. The submission suggested a number of areas of control as consequential changes to the proposed change of status.
- 59. The UCES further submission stated in relation to aspects of the Darby Planning submission related to subdivision and development:

"The Society opposes the entire submission in paragraphs 23-29, and in particular the request that rural subdivisions and development become a controlled activity. The Society seeks that this part of the submission is entirely disallowed."

60. The further submission went on, however, to note the potential significance of proposed legislative changes which, if adopted, would have the result that discretionary activity subdivisions would not be publicly notified⁵⁹, and stated:

"The Society is changing its position from that in its Primary Submission and it now seeks that all rural zone subdivision and development becomes non-complying."

61. The first thing to note is that UCES viewed this as a change from its primary submission. Clearly, the Society did not regard its submission as already raising this relief.

⁵⁸ See clause 6 of the First Schedule to the Act. Emphasis added.

⁵⁹ The provision in question was Clause 125 of the Resource Legislation Amendment Bill 2015

- 62. Addressing the ability of a further submission to provide a jurisdictional basis for the relief sought, a further submission is not an appropriate vehicle to advise of substantive changes of position. This point is considered in greater detail in the Hearing Panel's Report 3, but in summary, clause 8(2) of the First Schedule to the Act states that a further submission must be limited to a matter in support of or in opposition to the relevant submission.
- 63. Clearly this particular further submission was in opposition to the relevant submission. It sought that the relevant submission be disallowed. If the Darby Planning LP submission was disallowed, the end result would be that Rule 27.4.1 would remain as notified, that is to say that unless otherwise stated, subdivision activities in ONLs and ONFs would be discretionary activities. A further submission cannot found jurisdiction in the manner that Mr Haworth sought.
- 64. We have considered, given the discussion above, whether any other submissions might provide jurisdiction for the relief now sought by UCES. There were a very large number of submissions seeking that Rule 27.4.1 be amended. The vast majority of those submissions sought, like Darby Planning LP, that the default status for subdivisions in the District be controlled activity status. Clearly those submissions do not provide jurisdiction for the relief UCES sought. They sought to move the rule in the opposite direction to that which UCES sought.
- 65. There are a number of more general submissions that sought that the entire Chapter 27 of the PDP be deleted and replaced with Chapter 15 of the ODP⁶⁰. Under Chapter 15 of the ODP, the only non-complying subdivision activities are those falling within Rule 15.2.3.4. That rule related to a series of specific situations and does not support the UCES relief either.
- 66. Having reviewed all of the submissions on these Rules, none that we can identify provide jurisdictional support for the relief now sought by UCES.
- 67. We have therefore concluded that the altered relief now sought by UCES is outside the scope of any submission and cannot be considered further as the basis for any recommendation we might make on the final form of Chapter 27.
- 68. Before leaving the point, we should observe that had we identified any jurisdictional basis for Mr Haworth's submissions, there is considerable merit in the point he sought to make.
- 69. The Hearing Panel's Report 3 canvassed the material relevant to the strategic objectives and policies governing activities within and affecting ONLs and ONFs and concluded that the appropriate response would provide a high level of protection to those landscapes and features.
- 70. Against that background, discretionary activity status for subdivision and development associated with new residential activities being established in ONL's and ONFs appears somewhat incongruous. The Environment Court identified in relation to the ODP that discretionary activity status was an issue and sought to make it clear that that status had been applied in that context to activities in ONLs and ONFs because those activities are

⁶⁰ E.g. Submissions 497, 512, 513, 515, 520, 522, 523, 525, 527, 529, 530, 531, 532, 534, 535, 536, 537, 608

inappropriate in almost all locations within the zone⁶¹. As the Court noted⁶², it was necessary to displace the inferences that would otherwise follow from discretionary activity status. The Court also observed that if it had not been able to make clear that discretionary activity status was being used in that manner, non-complying status would have been appropriate.

- 71. In our view, it would be more consistent with the policy framework we have recommended, and arguably more transparent, if subdivision and development for the purposes of residential activities in ONLs and ONFs was a non-complying activity. Had we had jurisdiction, we would likely have recommended non-complying status for residential subdivision and development in ONLs and ONFs for this reason.
- 72. Mr Haworth drew our attention to another reason why, in our view, Council should consider this issue further.
- 73. At the time of our hearing, Parliament had before it the Resource Legislation Amendment Bill 2015. Among the amendments proposed was a change to the notification provisions that, as Mr Haworth observed, would mean that other than in special circumstances applications for subdivision consents would not be publicly notified unless they were non-complying activities. Mr Haworth expressed concern that this result would apply to residential development within the ONLs and ONFs. As noted above, this foreshadowed legislative change prompted a change in position from UCES.
- 74. The Resource Legislation Amendment Bill was enacted⁶³ in April 2017. As we read them, the notification provisions would have the same effect as those of the Bill that Mr Haworth drew to our attention.
- 75. We infer that this legislative change reflects the usual implications to be drawn from discretionary activity status discussed by the Environment Court in its 2001 decision, rather than the special meaning in the ODP, which has effectively been rolled over into the PDP.
- 76. We do not regard it as satisfactory that other than in exceptional circumstances, residential subdivision and development in ONLs and ONFs is considered on a non-notified basis given the national interest⁶⁴in their protection and the intent underlying discretionary activity status in this situation. We recommend that Council initiate a variation to the PDP to alter the rule status of this activity to non-complying.

1.8 General Matters

- 77. There are a number of general submissions that we should consider at the outset. The first are the submissions that sought that Chapter 27 be deleted and replaced with Chapter 15 of the ODP. We have already noted the submissions in question in the context of our discussion of the UCES scope issue.
- 78. The equivalent rule to rule 27.4.1 in the ODP is Rule 15.2.8.1 which provides that the default status for subdivision is controlled activity status. This was at the heart of the huge bulk of submissions that we have considered on Chapter 27 and, indeed, much of the evidence and submissions we heard; namely that the default status under the ODP should not be changed.

⁶¹ ODP 1.5.3(iii)(iii)

⁶² Lakes District Landowners Society Inc v QLDC C75/2001 at [43-46]

⁶³ As the Resource Legislation Amendment Act 2017

⁶⁴ Section 6, of course, identifies it as being a matter of national interest

- 79. The broad relief sought in a number of submissions (that Chapter 27 revert to Chapter 15 of the ODP) necessarily includes the narrower point (as to the default status of subdivision activities). We will consider the broad point first, and address the narrower point in the next section.
- 80. The other set of general submissions that we should address at the outset are those that sought that the structure of the Chapter 27 be amended so it is consistent with other zones, including using tables, and ensuring that all objectives and policies are located at the beginning of the section⁶⁵.
- 81. Other general submissions worthy of note are submissions 693 and 702, which suggested that the objectives and policies in Chapter 27 be reordered to make it clear which are solely applicable to urban areas, and submission 696, which sought that the number of objectives and policies in Chapter 27 be reduced.
- 82. Submission 817 sought that objectives D1 and D4 of the National Policy Statement for Freshwater Management 2014 be implemented in Chapter 27.
- 83. Lastly Submission115 sought general but more substantive relief related to provision for cycleways and pathways, and reserves.
- 84. Looking first at the question as to whether Chapter 27 should simply be deleted and Chapter 15 of the ODP substituted, the evidential foundation for this submission is contained in the evidence of Messrs Brown, Ferguson and Farrell. Mr Goldsmith summarised their evidence as being that the "ODP CA [standing for Controlled Activity] regime is not complex and works well."
- 85. That might be contrasted with the view set out in the section 32 report underpinning Chapter 27 which stated⁶⁶ that the ODP subdivision chapter is complicated and unwieldy. Mr Bryce, who gave planning evidence for the Council, noted the section 32 analysis, but focused his evidence more on the substance of the ODP Chapter 15 provisions that we will come to shortly.
- 86. Mr Goldsmith likewise sought to distinguish between the format of Chapter 15 and the substance. He accepted that the format of Chapter 15 could be improved and described⁶⁷ that aspect of the matter as follows:

"Format refers to the structure of the existing ODP Chapter 15 which follows the 'sieve' structure of the rest of the ODP. The 'sieve' structure is the approach which does not detail activity status in the likes of a Table, but requires activity status to be determined by reviewing a considerable number of plan provisions to see which layer of the multi-layered 'sieve' (each layer containing different size holes) catches the activity in question. This is a somewhat complex and counter-intuitive approach. It is acknowledged that the alternative PDP approach, classifying activities by reference to Tables, is clearer, more easily understood, and preferable. That is not challenged."

87. As against that somewhat negative viewpoint, Mr Goldsmith suggested to us⁶⁸ that one of the virtues of the ODP Chapter 15 is that *"it is easy to find and apply the relevant Chapter 15*

⁶⁵ See Submissions 632, 636, 643, 688, 693, and 702. Submission 632 was the subject of a number of further submissions, but they do not appear to relate to this aspect of the submission.

⁶⁶ Section 32 Evaluation at page 8

⁶⁷ Legal submissions for GW Stalker Family Trust and others at page 3.

⁶⁸ Ibid at page 4

objectives and policies. It is rarely necessary to have recourse outside Chapter 15 to the land use Residential, RR and RL Zones." At least in that regard, the broader structure of the PDP needs to be acknowledged. Unlike the ODP, the PDP seeks to provide strategic direction in its early chapters which guides the implementation of more detailed chapters of the PDP like Chapter 27. In Report 3, the Hearing Panel for that Stream recommended that submissions seeking that the strategic chapters be deleted and the PDP revert to the ODP approach be rejected.

- 88. The corollary of that recommendation is that Chapter 27 cannot operate as a code entirely separated from the balance of the PDP. Broader strategic objectives and policies need to be taken into account.
- 89. Further, if the subdivision chapter were to revert to the format of Chapter 15, that would be out of step with the chapters of the PDP governing specific zones which take a similar approach to Chapter 27 (indeed, some general submissions noted already seek that the format of Chapter 27 be moved even more closely into line with those other chapters).
- 90. Lastly, when considering the merits of the way in which Chapter 15 is constructed, we note that the final form of Chapter 15 was the subject of extensive negotiations as part of the resolution of the Environment Court appeals on the ODP. The Court confirmed the final form of Chapter 15 in a consent order, but commented⁶⁹:

"The amendments to Section 15 have been the subject of a somewhat circuitous process of assessment, reassessment and finally confirmation by the parties. Having considered the amended Section 15 now confirmed by the parties, I find that it achieves the aim of consistency with Section 5 of the plan in substance, even if its form still appears somewhat incongruous and unwieldy when compared with the rest of the Plan."

- 91. This is hardly a ringing endorsement, such as would prompt us to reconsider the wisdom of a different format to the PDP approach that the parties we heard from appeared to accept is clearer and more easily understood, as well as being more consistent with the way the balance of the PDP is structured.
- 92. In summary, we recommend that the general submissions that sought Chapter 15 of the ODP be substituted for Chapter 27 be rejected. We emphasise that that is not the same thing as rejecting the submissions that sought incorporation of key elements of the existing ODP approach (in particular the controlled activity status for subdivisions generally). As Mr Goldsmith aptly put it, this is an issue of substance that needs to be distinguished from the format of the provisions.
- 93. Turning to the general submissions already noted, which sought that the structure of Chapter 27 be amended so that it has all objectives and policies together and utilises tables, those submissions were a response to the notified Chapter 27 which exhibited the following features:
 - a. It separated general objectives and policies (in section 27.2) from location-specific objectives and policies (in section 27.7);
 - b. Consequential on that division, the standards for subdivision activities were separated in a similar manner, with general standards in section 27.5 and location-specific standards in section 27.8;
 - c. The general standards in section 27.5 are a mixture of text and tabulated standards.

⁶⁹ Wakatipu Environmental Society Inc & Others v Queenstown Lakes District Council C89/2005 at [8]

- 94. In each of these respects, Chapter 27 is out of step with the detailed chapters in the balance of the PDP and Mr Bryce recommended that it be reformatted, as suggested by the submitters.
- 95. While consistency in formatting of the PDP is desirable, we also consider that the altered format suggested by Mr Bryce is both more logical and easier to follow. Accordingly, we agree with Mr Bryce and recommend that those submissions be accepted.
- 96. One consequence of such a significant reorganisation of the chapter is that it becomes difficult to track substantive changes sought in submissions, because of course, the submissions relate to the numbering in the notified chapter. In our discussion of submissions following, we will refer principally to the provision number in the submission (which in turn reflects the notified chapter), but provide in brackets the number of the comparable provision in our reformatted and revised version attached in Appendix 1.
- 97. The remaining general submissions noted above can be addressed more briefly.
- 98. As regards the submissions that sought that objectives and policies be reordered and labelled to make it clear which are solely applicable to urban areas, we formed the view during the course of the hearing that there is an undesirable degree of uncertainty as to when particular policies related just to the urban environment, given that this appeared to be the intention. We asked Mr Bryce to consider the merits of separating the district-wide objectives and policies into urban and rural sections⁷⁰. Section 3 of Mr Bryce's reply evidence canvassed the point. Mr Bryce's opinion was that while there was some merit in a separation of objectives and policies into rural and urban sections, a number of the objectives and policies apply to both, making such separation problematic. We accept Mr Bryce's point, that a complete separation is not feasible, but we think that much more clarity is required for those objectives and policies that do not apply to both rural and urban environments, as to what it is that they do apply to.
- 99. In summary, therefore, we recommend acceptance in part of the general submissions we have noted. We do not think a further reordering is required or desirable, but we accept that a number of the objectives and policies need to be amended to remove the ambiguity that currently exists. We will discuss the exact amendments we propose as we work through the provisions of Chapter 27.
- 100. While we accept the desirability of keeping the number of objectives and policies to a minimum, the Millbrook submission seeking that the number be reduced is framed too generally to be of assistance. RCL Queenstown Pty Ltd⁷¹ provided more targeted relief, listing the objectives and policies it thought should be deleted. However, Mr Wells, who gave evidence for both Millbrook and RCL, expressed broad satisfaction with the amendments Mr Bryce had recommended. While he expressed the views that further refinement might be made, he did not advance that point further, discussing specific provisions. It follows that while we have kept an eye on the potential for further culling of the objectives and policies beyond Mr Bryce's recommendations, so to minimise duplication, we have no evidential basis on which we could recommend a substantial reduction in the number of objectives and policies in Chapter 27.

⁷⁰ Following the precedent set by the Independent Hearing Panel on the Proposed Auckland Unitary Plan 71

Submission 632

- 101. As regards Submission 817, the submission is non-specific as to what changes might appropriately be made to Chapter 27 and the submitter did not provide us with any evidence that would assist further. Mr Bryce recommended an amendment to Policy 27.2.5.12 to provide greater linkage between subdivision management and water quality in part to address this submission. We accept that suggested change. Having reviewed the point afresh, we have not identified any other respects in which the Chapter would be amended to properly give effect to the provisions of the National Policy Statement identified by the submitter.
- 102. Lastly, addressing Submission 115 Mr Bryce recommended its rejection. We concur. Provision for cycleways, pathways and reserves is a point of detail to be assessed on a case by case basis under the framework of the objectives and policies of Chapter 27.

2. DEFAULT ACTIVITY STATUS

2.1 Controlled Activity?

- 103. A logical analysis of the submissions on Chapter 27 would start with the objectives, move to the policies, and then consider the rules to implement those policies. In this case, however, the default activity status for subdivisions dominated the submissions and was almost the sole issue in contention at the hearing. Accordingly, although it may appear counter-intuitive, we have decided to address this issue first.
- 104. As already noted, Rule 27.4.1 of the notified subdivision chapter provided that all subdivision activities would be discretionary activities, except as otherwise stated.
- 105. Although Rules 27.4.2 and 27.4.3 provided for non-complying and restricted discretionary activities respectively, these rules addressed a series of specific situations that, with one exception, were likely to be a small subset of subdivision applications. The exception was the provision in Rule 27.4.2 that subdivision not complying with the standards in sections 27.5 and 27.8 should be non-complying (other than in the Jacks Point Zone).
- 106. It follows that on the basis of the PDP as notified, the overwhelming majority of subdivisions that met the Chapter 27 standards would be considered as discretionary activities. One submitter supported the notified provisions⁷². Two other submissions⁷³ supported discretionary activity status for subdivision in the low density residential zone. A very large number of submitters opposed Rule 27.4.1⁷⁴. Most of those submitters sought that the default activity status be 'controlled'. Many submitters either proffered consequential changes such as suggested matters to which Council's control might be limited or sought consequential changes both to the rule and to the objectives and policies of Chapter 27 more generally.
- 107. Many submissions sought controlled activity status on a more targeted basis. Submission 591 sought controlled activity status for all subdivisions in the urban zones. Other submitters⁷⁵ sought controlled activity status in one or more of the urban zones. Another group of submissions focussed on the rural zones seeking that subdivision in the Rural Residential

⁷² Refer Submission 21

⁷³ Submissions 406 and 427: Opposed in FS1262

⁷⁴ The tabulated summary of the submissions and further submissions either on Rules 27.4.1-3 generally or specifically on Rule 27.4.1 occupied some 25 pages of Appendix 2 to Mr Bryce's Section 42A Report.
⁷⁵ Section 42A Report.

⁷⁵ E.g. Submissions 249, 336, 395,399, 485, 488: Supported in FS1029, FS1061 and FS1270

and/or Rural Lifestyle zones be controlled⁷⁶. A number of submitters⁷⁷ nominated the Rural Zone as an exception to a general controlled activity position, suggesting subdivisions in that zone should remain as discretionary activities. Some submissions focussed on the special zones seeking that subdivision in the Millbrook⁷⁸ or Jacks Point⁷⁹ Zone should be controlled activities. Oher variations were a submission that sought that subdivision within a proposed new subdivision at Coneburn be controlled⁸⁰ and a submission that sought that subdivisions for infill housing (one lot only) in all zones be controlled⁸¹. A group of infrastructure providers⁸² sought that subdivision for utilities be a controlled activity.

- 108. Some submitters were less definitive in the relief sought. Submission 748 sought either controlled or restricted discretionary activity status for complying subdivisions. Submission 277 suggested an even more nuanced position with subdivision of land in the 'Rural General Zone' being discretionary and a mix of controlled and restricted discretionary activity subdivision rules "for rural living areas and residential zones".
- 109. Some submissions sought more confined relief in the alternative. Submission 610 for instance sought a new rule providing that subdivision within the Ski Area Sub-Zones should be controlled if its primary relief (controlled activity status for all subdivisions except as otherwise stated) was rejected⁸³.
- 110. Many submitters did not consider the relevance of standards/conditions to activity status. Read literally, they would have the effect that all subdivisions, irrespective of subdivision design, would be controlled activities to which consent could not be refused. Many others referred to the need to comply with subdivision standards either explicitly (e.g. referring to minimum lot size requirements) or more generally. Many submitters also recognised the need for consequential amendments if the default activity status changed, in particular to the objectives and policies.
- 111. We have approached this issue as one of principle, considering first what the default activity status for subdivisions should be across all zones before considering (later in this report) whether particular zones (or sub-zones), or alternatively, particular types of subdivisions, need to be recognised as having characteristics warranting either more or less restrictive subdivision activity status as the case may be. Because of the breadth of the submissions on this point, a virtually infinite number of permutations would be within jurisdiction between the notified position (default discretionary status subject to specified exceptions) and all subdivisions being 'controlled' without any standards or other requirements. To keep our report within reasonable bounds, we have restricted our consideration of alternative options to those

⁷⁸ Submissions 234, 346, 541: Opposed in FS1266

 ⁷⁶ Submissions 219,283, 345, 350, 360, 396, 401, 402, 403, 415, 416, 430, 467, 476, 500, 820: Supported in FS1097, FS1164 and FS1206; Opposed in FS1034, FS1050, FS1082, FS1084, FS1086, FS1087, FS1089, FS1099, FS1199, FS1133 and FS1146

 ⁷⁷ Submissions 336, 497, 512, 513, 515, 520, 522, 523, 525, 527, 529, 530, 531, 532, 534, 535, 537, 608:
 Supported in FS1029, FS1125, FS1164, FS1259, FS1260, FS1267, FS1286, FS1322 and FS1331; Opposed in FS1034, FS1068, FS1071, FS1092, FS1097, FS1117 and FS1120

⁷⁹ Submission 567

⁸⁰ Submission 361 – although the reasons for this submission appear to link it to a parallel submission on notified rule 27.5.2.1 because it refers to a house already being established, prior to subdivision-Supported in FS1118 and FS1229; Opposed in FS1296

⁸¹ Submission 169

⁸² Submissions 179, 191, 421 and 781: Supported in FS1121

⁸³ Supported in FS1125

specifically the subject of submissions or which were canvassed during the course of the hearing.

- 112. The rationale for default discretionary status was set out in the Section 32 Evaluation accompanying the notified PDP. The key points made in the Section 32 Evaluation were that, in the view of the authors, the ODP contains insufficient emphasis on good subdivision and development design, that the ODP subdivision chapter is ineffective in encouraging good subdivision design, and that discretionary activity status would help focus on the importance of good quality subdivision design⁸⁴.
- 113. Mr Bryce reviewed the arguments as to the appropriate default subdivision status in his
- 114. Section 42A Report, concluding that the section 32 analysis had not demonstrated that a discretionary activity regime was necessarily the best mechanism to respond to subdivision in all zones. Specifically, Mr Bryce recorded his opinion that subdivisions in the Rural Residential and Rural Lifestyle Zones, and within the District's urban areas do not require the broad assessment that would follow from discretionary activity status⁸⁵.
- 115. Equally, however, Mr Bryce was of the opinion that a default controlled activity rule, as sought by a large number of submitters, would be not be particularly effective in responding to subdivision development within the District⁸⁶.
- 116. Mr Bryce saw subdivision and development within areas the subject of structure plans or spatial layout plans as being in a category of their own, justifying controlled activity status. Likewise, he recommended a controlled activity rule covering boundary adjustments. At the other end of the range, Mr Bryce recommended that subdivision and development within the Rural Zone should be a discretionary activity because of the range of potential issues in those areas. The recommendation in his Section 42A Report was, however, that the default activity status for both urban subdivision and development, and subdivision and development within the Rural Residential and Rural Lifestyle Zones, should be Restricted Discretionary (but with separate rules for each to recognise the differences between them)⁸⁷. Consequent on his recommendation, Mr Bryce suggested revised rule provisions specifying the areas within which discretion was retained, based on the areas of control sought in submissions seeking controlled activity status.
- 117. The argument presented for submitters at the hearing, principally by Mr Goldsmith and Ms Baker-Galloway, supported by expert planning evidence, rested on a number of related considerations, including:
 - a. The ODP regime based on a default controlled activity status had worked reasonably well.
 - b. The ODP regime provided certainty for developers. By contrast, the PDP regime created significant uncertainty.
 - c. While restricted discretionary activity status was an improvement on full discretionary status, the ambit of the matters for discretion was such that it was not materially different to a full discretionary activity status. In particular, retention of discretion over subdivision lot sizes was of particular concern because lot sizes ultimately determined the economic return from an investment in a subdivision.

⁸⁴ Refer section 32 evaluation at pages 10 and 33

⁸⁵ Section 42 Report at 10.28

⁸⁶ Section 42 Report at 10.30

⁸⁷ Noting that Mr Bryce recommended other targeted Restricted Discretionary rules

- d. The Council's reliance on urban design assessments was flawed. To the extent that analysis indicated poor urban design, that was for reasons that had little or nothing to do with the subdivision activity rule status.
- e. Further, to the extent that issues of poor urban design in the past had been identified, those issues could be addressed within a controlled activity framework.
- f. The concern expressed by Mr Wallace in his evidence for Council regarding the need to retain control over road widths could be addressed under section 106 of the Act.
- g. The statistics presented by Mr Bryce as to the percentage of subdivision applications in fact considered as 'controlled' under the ODP were misleading.
- 118. Other views that we received included evidence on behalf of two leading survey consultancies in the District. Mr Geddes on behalf of Clark Fortune McDonald and Co indicated that the recommendations of Mr Bryce's Section 42A Report largely resolved that submitter's concerns. Mr Duncan White, giving evidence for Patterson Pitts likewise supported a restricted discretionary activity rule.
- 119. Mr Vivian, giving evidence on behalf of a number of submitters, also generally supported Mr Bryce's recommendations. We note, in particular, Mr Vivian's observation that while it is easy to critique urban design of historic subdivisions, it is a lot harder to ascertain if those subdivisions could have been improved had a different class of rule been applied to them at the time they were consented. Notwithstanding that qualification, Mr Vivian saw merit in a restricted discretionary activity regime, certainly for urban subdivisions, although he recommended some alterations to the proposed matters for discretion in a restricted discretionary activity rule applying to Rural Residential and Rural Lifestyle subdivisions.
- 120. We did not hear evidence from infrastructure providers seeking to support controlled activity status specifically for utilities.
- 121. At the opening of the hearing, counsel for the Council advised that Mr Bryce had reflected on the evidence which had been pre-circulated and had formed the view that discretion over lot sizes, averages and dimensions should be deleted from his proposed restricted discretionary activity rule.
- 122. Mr Goldsmith frankly acknowledged that if this revised recommendation were accepted, then he would accept a restricted discretionary activity rule on behalf of his clients. Ms Baker-Galloway, however, maintained an objection in principle to the restricted discretionary activity rule proposed on behalf of the submitters she represented.
- 123. As the hearing proceeded, the matters in dispute were progressively narrowed. We would like to express our thanks, in particular, to Mr Bryce for his readiness to consider ways in which his recommendations might be refined to meet the concerns of submitters, while still achieving the policy objectives that underpinned the notified subdivision provisions.
- 124. Stepping back from the issues in contention, the evidence of Mr Falconer suggests to us that, for whatever reason, the ODP provisions have not been successful in driving high quality urban design. In Mr Falconer's words, while there is some variability between subdivision, generally they are very mediocre. He thought it was particularly concerning that there were no very good examples of urban design. Against the background where, as Mr Brown noted in his evidence, the PDP has a much greater urban design flavour, especially when coupled with the strategic direction provided in Chapters 3 and 4, this suggests to us a need for something to change.

- 125. While there is an issue (as counsel argued) whether previous mediocre urban design is the product of subdivision activity status, we have considerable difficulty with the argument put to us by both Mr Goldsmith and Ms Baker-Galloway that good design might be enforced within a controlled activity framework. Ms Baker-Galloway cited case law to us suggesting that conditions on subdivisions might produce different lot sizes and subdivisions that look different from what is proposed⁸⁸. However, when we discussed the point with Ms Baker-Galloway, she agreed that the ambit of valid conditions is ultimately an issue of degree, which will determine whether particular issues are able to be controlled by a condition.
- 126. Accordingly, while counsel are correct, and the case law gives the consent authority considerable latitude to impose conditions on a resource consent application, so long as the conditions do not effectively prevent the activity taking place⁸⁹, in our view, the efficacy of those powers depends on the quality of what it is that one starts with. If the starting product is a reasonable quality design, then there will probably be scope to improve that design through discussion between the applicant and Council staff, and imposition of conditions as required to 'tweak' the design. By contrast, if the starting point is a poor quality subdivision design from a consent applicant who refuses to proffer a significantly changed (and improved) design, then in our view, it is neither practically nor legally possible for the Council to redesign a subdivision application by condition.
- 127. The clearest example of a need for discretion over subdivision design where the Council might need to require potentially significant changes to an applicant's design appeared to be in the width and location of internal roading networks. Mr Wallace summarised his evidence, when we discussed it with him, as being that there is no single formula to identify suitable roadworks based solely on the size of the subdivision.
- 128. As regards the specific issue of road widths and access issues, both Mr Goldsmith and Ms Baker-Galloway argued that this could be addressed under section 106(1)(c). That provision provides the Council with jurisdiction to refuse a subdivision consent application irrespective of the activity status of the subdivision in circumstances, among other things, where "sufficient provision has not been made for legal and physical access to each allotment to be created by the subdivision". Ms Baker-Galloway however could not point us to a case which has held that section 106 extends as far as road widths, as opposed to the existence of a practicable legal access.
- 129. She also accepted that section 106 would not answer a point that we discussed both with a number of the planning witnesses and with counsel who appeared before us that arises when the most efficient (in some cases the only practicable) access to adjacent subdividable land is via the road network of the subdivision. This situation has arisen in the past in the District⁹⁰.
- 130. Ultimately, though, we see the potential application of section 106 as something of a red herring. If section 106 confers the power to refuse a subdivision consent application, there is no practical difference if the District Plan similarly provides a discretion to refuse the consent on the same grounds, and good reason why it should do so so applicants are more aware of that possibility. As Mr Goldsmith frankly acknowledged, the concern on the part of submitters

⁸⁸ She relied in particular on *Dudin v Whangarei District Council* A022/07 and *Mygind v Thames-Coromandel District Council* [2010] NZ EnvC 34

⁸⁹ Refer Aqua King Limited v Marlborough District Council (1998) 4ELRNZ 385 at [23]

⁹⁰ In Subdivision Consent RM130588 (Larchmont)

is that that position is not 'leveraged' to carve out a greater ambit for subdivision consents to be rejected than section 106 would provide.

- 131. Mr Goldsmith called valuation evidence from Mr Alexander Reid to support his submission that an excessively wide discretion (certainly the full discretionary status in the notified PDP provisions) would have a chilling effect on the economics of subdivision in the District by reason of the inability to obtain land valuations on which banks and other financiers might rely.
- 132. Mr Reid's evidence was helpful because he confirmed that uncertainty in consent outcomes is ultimately an issue of degree. If there is some, but not great, uncertainty, then valuers (and banks) will accept that.
- 133. We discussed with Mr Reid specifically the statistics that Mr Bryce had provided to us which suggested that under the ODP, approximately half the applications for subdivision consent in residential zones, and the Rural Residential Zone (and substantially more than half of the applications in the Rural Lifestyle Zone and deferred Rural Lifestyle Zone) were actually considered on the basis that they were either discretionary or non-complying. Mr Reid's evidence was that he had never regarded there being a great risk of subdivision not occurring in those zones and thus it had not been an issue to value the land⁹¹.
- 134. We discussed with Mr Jeff Brown and Mr Chris Ferguson whether the difference between controlled activity status and restricted discretionary activity status would have cost implications for applicants. Mr Brown's view was that costs would generally not vary, provided the points of control and discretion were the same. Mr Ferguson pointed out the potential, if the ability to decline under a restricted discretionary rule were used to force an outcome, for transaction costs to increase. He also identified the potential for a different outcome to have cost implications.
- 135. We had difficulty reconciling Mr Ferguson's reasoning with the legal submissions we heard from both Mr Goldsmith and Ms Baker-Galloway that the same outcomes could be achieved under a controlled activity regime as with a restricted discretionary activity regime, unless the outcome Mr Ferguson was referring to was that consent applications would be declined.
- 136. Perhaps more importantly, Mr Ferguson agreed that the time and cost for compiling a high quality application would likely not vary greatly either way.
- 137. Taking these matters into consideration, we have formed the following views.
- 138. First, we agree with Mr Bryce's recommendation that the full discretionary default subdivision rule in the notified Chapter 27 is not the most appropriate way in which to achieve the objectives of the PDP or (to the extent that those objectives might envisage that status) the most appropriate way to achieve the purpose of the Act. For zones in which development is envisaged, with the scale of development the subject of minimum standards, the increase in uncertainty for subdivision applicants is, in our view, not justified by the potential environmental issues that a subdivision that complies with those minimum standards might raise.

⁹¹ A view supported by the updated information provided in Mr Bryce's reply indicating that in the 6 years between 2009 and 2015 one subdivision consent application only had been declined after the exercise of the right of appeal, where applicable.

- 139. We also regard full discretionary status as being inconsistent with the strategic direction contained in Part Two of the Plan which seeks to enable urban development within defined Urban Growth Boundaries (recommended Policy 3.3.14) and to recognise the Rural Lifestyle and Rural Residential Zones as the appropriate planning mechanism to provide for new Rural Lifestyle and Rural Residential developments (recommended Policy 6.3.0).
- 140. Secondly, we agree with Mr Bryce's recommendation that there are a number of exceptions to that general position, where retention of full discretionary activity status is justified, most obviously in the Rural and Gibbston Character Zones⁹². Those zones have no minimum lot sizes and rely on the exercise of a broad discretion to ensure that subdivision and development is consistent with the objectives and policies applying to those areas. Submitters advanced the case at the hearing that the Ski Area Sub-Zones needed to be considered separately from the balance of the Rural Zone, having characteristics justifying controlled activity status for subdivisions. We will discuss that point separately. We also discuss the other exceptions later in this report.
- 141. Thirdly, we agree with Mr Bryce's recommendation that while controlled activity status may be appropriate in some specific situations, the most appropriate way to achieve the objectives of the PDP is to provide that the default activity status for subdivisions in both Urban Zones and the Rural Residential and Rural Lifestyle Zones should be restricted discretionary activity. We did not hear evidence justifying a different approach to Rural Residential and Rural Lifestyle Zones compared to urban residential zones, or indeed to distinguishing between different residential zones. The evidence we heard, as summarised above, is that the relative costs (between restricted discretionary and controlled activity status) are only likely to be material in the case of poor quality applications. In our view, the need for Council to be able to demand high quality outcomes, and to not have to accept poor applications, are key reasons for restricted discretionary activity status.
- 142. We do not regard utilities as one of the situations where controlled activity status would be appropriate. While subdivisions will on occasion solely relate to utilities, provision for utilities is an essential component of all subdivisions and in our view, the discretion to refuse consent (where applicable) needs to extend to the utility component. The important point (as Submission 179 notes as justification for controlled activity status) is that subdivisions for utilities are not subject to the minimum lot sizes specified for other subdivisions and this is achieved in our recommended Rules 27.6.2 and 27.7.11.
- 143. Fourthly, particular attention needs to be paid to limiting the matters in respect of which discretion is reserved to minimise the uncertainty for subdivision consent applicants, while providing the framework to best ensure good quality subdivision design outcomes.
- 144. As already noted, Mr Bryce recommended two restricted discretionary activity rules in his reply evidence to replace Rule 27.4.1 as notified. The first (now numbered 27.5.7 in our recommended version of Chapter 27) was recommended to read as follows:

"All urban subdivision activities, unless otherwise stated, within the following zones:

- 1. Low Density Residential Zones;
- 2. Medium Density Residential Zones;

⁹² Noting our previous finding that in those parts of the Rural Zone classified as ONL or ONF, residential subdivision and development might appropriately be classified as a non-complying activity and recommending Council consider initiating a variation to achieve that result.

- 3. High Density Residential Zones;
- 4. Town Centre Zones;
- 5. Arrowtown Residential Historic Management Zone;
- 6. Large Lot Residential Zones;
- 7. Local Shopping Centres;
- 8. Business Mixed Use Zones;
- 9. Queenstown Airport Mixed Use Zone.

Discretion is restricted to the following:

- Lot sizes and dimensions in respect of internal roading design and provision, relating to access and service easements for future subdivision on adjoining land;
- Subdivision design and layout of lots;
- Property access and roading;
- Esplanade provision;
- On site measures to address the risk of natural and other hazards on land within the subdivision;
- Fire fighting water supply;
- Water supply;
- Stormwater design and disposal;
- Sewage treatment and disposal;
- Energy supply and telecommunications;
- Open space and recreation; and
- Ecological and natural values;
- Historic heritage;
- Easements; and
- Bird strike and navigational safety.

For the avoidance of doubt, where a site is governed by a Structure Plan, spatial layout plan or concept development plan that is identified in the District Plan, subdivision activity should be assessed in accordance with Rule 27.7.1."

145. The second rule recommended by Mr Bryce in his reply (now numbered 27.5.8) would read as follows:

"All subdivision activities in the District's Rural Residential and Rural Lifestyle Zones."

Discretion is restricted to all of the following:

- In the Rural Lifestyle Zone the location of building platforms;
- Lot sizes and dimensions in respect of internal roading design and provision,
- relating to access and service easements for future subdivision on adjoining land;
- Subdivision design and lot layout;
- Property access and roading;
- Esplanade provision;
- On site measures to address the risk of natural and other hazards on land within the subdivision;
- Fire fighting water supply;
- Water supply;
- Stormwater disposal;
- Sewage treatment and disposal;
- Energy supply and telecommunications;

- Open space and recreation;
- Ecological and natural values;
- Historic heritage;
- Easements; and
- Bird strike and navigational safety."
- 146. These two suggested rules are virtually identical the only difference in the matters to which discretion is reserved is recognition of the need to consider the location of building platforms in the Rural Lifestyle Zone but like Mr Bryce, we think there is value in separating the rules related to subdivision in Urban Zones from those applying in the Rural Residential and Rural Lifestyle Zones, if only for clarity of coverage to lay readers of the Plan.
- 147. Looking first at the proposed urban subdivision rule, we recommend a minor change to the introductory wording to refer to activities otherwise *"provided for"* rather than otherwise *"stated"*. The latter suggests a more explicit reference than may always be the case.
- 148. Consequential changes are also required arising from recommended changes to the names of different zones in other reports to the Lower Density Suburban Residential Zone and the Airport Zone Queenstown respectively.
- 149. In terms of the matters in respect of which discretion is restricted, as Mr Bryce indicated, the list of matters is largely drawn from the submissions that suggested matters for control, in the context of a proposed controlled activity rule. As Mr Goldsmith acknowledged to us at the hearing, most of these are a standard list of matters that have to be considered on any subdivision application.
- 150. We therefore propose to discuss on an exceptions basis, the matters where Mr Bryce proposed amended wording, inserted additional considerations, or the one point that he proposed be deleted from the rule.
- 151. As above, much of the discussion at the hearing focussed on the first proposed matter of discretion. Having initially (at the opening of the Council case) formed the view that this matter might be entirely deleted, Mr Bryce came around to the view that limited provision for a discretion over lot sizes and dimensions was appropriate, to address the specific issue discussed during the course of the hearing of the need for access to adjoining subdivisable land.
- 152. We think that the debate at the hearing got a little side-tracked by the concerns of submitters about the ambit of any discretion over lot sizes. While important, the principal consideration justifying reservation of discretion is the need to promote quality subdivision design. We propose that should be the first matter listed.
- 153. As above, Mr Bryce's suggested matter of discretion is "subdivision design and layout of lots". We regard the layout of lots as an aspect of subdivision design rather than a discrete issue in its own right. If the subdivision design changes, for whatever reason, the layout of lots, and indeed lot sizes (in m²) and dimensions (i.e. shape) will change correspondingly. Mr Goldsmith had no problem with that in principle. The concern he was expressing was of an explicit and separate discretion over lot sizes.
- 154. To put that beyond doubt, we think it would be helpful to reframe this first and primary matter of discretion as follows:

"subdivision design and any consequential effects on the layout of lots, and on lot sizes and dimensions."

- 155. Like Mr Bryce, we consider that the potential need to require access to adjoining subdivisable land is a discrete issue that needs specific discretion to enable it to be properly considered. Mr Bryce's suggested drafting focussing on lot sizes and dimensions, whereas, to us, this is the consequence of a discretion over internal roading design and provision. As well as being more logical, putting it that way round assists in meeting the concerns expressed for submitters. We also think it would also be helpful if the same consequential flow-on effect on lot layouts were identified as with subdivision design.
- 156. In summary, we recommend that the relevant point of discretion be amended to read:

"internal roading design and provision relating to access to and service easements for future subdivision on adjoining land, and any consequential effects on the layout of lots, and on lot sizes and dimensions."

- 157. The submissions we received focussed only on property access. Like Mr Bryce, we think that the focus might more explicitly be on roading as the primary means of property access.
- 158. The submissions likewise focussed solely on "natural hazards". We agree with Mr Bryce's recommendation that in the context of restricted discretionary activity, the ambit of potential action required should be stated more clearly it is about onsite measures to address the risk of both natural and other hazards on land within the subdivision rather than, for instance, attempts to address natural hazards at source. It is both unreasonable and impracticable to contemplate a subdivision applicant having responsibility, for instance, for mitigating the causes of flooding that is the result of natural processes occurring offsite.
- 159. In our view, it also needs to be made clear that it is not just a choice of what on-site measures are taken to mitigate natural hazard risk. In some cases, precisely because it is beyond the control of any subdivision applicant to control natural hazards at source, all available mitigation steps would still be insufficient to enable subdivision and development of the scale and in the manner proposed to proceed. We therefore recommend that the point of discretion should refer to "the adequacy" of on-site measures to address natural hazard risk.
- 160. The submissions we received suggested *"stormwater disposal"* as a matter of control. We agree with Mr Bryce's recommendation that discretion needs to be retained over the design of stormwater management, not just its disposal.
- 161. Mr Bryce recommended two new matters of discretion, being "ecological and natural values" and "historic heritage". Given the identification of those values and the objectives and policies of the Plan (not to mention the provisions of the Proposed RPS quoted above that sit behind them, they are obvious additions.
- 162. Lastly, Mr Bryce recommended addition of "bird strike and navigational safety".
- 163. This addition reflected submissions we heard from QAC seeking recognition of the potential for the development associated with subdivision to cause a potential safety issue at Queenstown Airport (principally) due to bird strike. QAC both made legal submissions and called planning evidence on the need for PDP provisions to discourage activities attracting birds that might give rise to a bird strike risk.

- 164. We had some difficulty with QAC's case in this regard. Ms Kirsty O'Sullivan, giving expert planning evidence for QAC, advised us that the essential issue was with stormwater ponds that might form part of a subdivision design attracting birds that roost in the Shotover Delta.
- 165. At the hearing, we sought to explore with QAC's representatives the extent to which bird strike is already an issue given the location of the municipal wastewater facilities in close proximity to the eastern end of the runway, on the opposite side of the runway to Shotover Delta. The initial advice we received from Ms O'Sullivan was that bird strike was not an issue at present because QAC knows about current flight paths. Subsequently, however, after we sought input on where subdivision-related development might pose a risk of bird strike, we were advised that most reported bird strikes had been on the airfield, but that there have been reports of near misses further afield. We were also advised that the highest recorded bird strike was at 30,000 feet and that it was difficult to define the relevant area in a spatial sense.
- 166. We found this unhelpful to say the least. QAC were seeking examination of potential bird strike issues as a discrete matter of discretion on all urban subdivisions, so as to enable a case by case assessment. My Bryce also recommended that this be a matter of discretion in both urban areas and in the Rural Lifestyle and Rural Residential Zones.
- 167. The only way in which a subdivision consent applicant could address that issue would be by obtaining expert ornithological evidence as to the potential impact of the proposed subdivision and development on the existing pattern of bird flights and expert aviation evidence on the potential risk to aircraft within the District where they might intersect with the predicted flight-paths of birds. The collective costs involved, given that this would need to be considered on every subdivision application in urban areas and in the Rural Lifestyle and Rural Residential Zone if Mr Bryce's recommendation were accepted, might well be substantial, but we were not provided with any quantification of those costs⁹³.
- 168. While any threat to aircraft safety is of course a matter for considerable concern, we regard it as incumbent on QAC to provide us with expert evidence that would enable us to evaluate whether the risks that subdivision and development might pose to aircraft movements justified the imposition of those costs. At the very least, we would have expected QAC to produce expert evidence on where birds currently roost, the current flight-paths of birds to and from those roosting areas, and the nature and scale of future subdivision and development sufficient to materially alter those flight-paths in a manner with the potential to create a risk to aircraft. Demonstrably, Ms O'Sullivan was not equipped to provide evidence on these matters. And to be fair to her, she did not suggest she could do so other than at a very general level.
- 169. We inquired of QAC whether it had taken a position on the recently reviewed earthworks provisions of the ODP, given our understanding that birds are attracted by newly excavated earthworks. We were advised that QAC had made submissions on those provisions, but those submissions were not accepted and QAC did not pursue the matter.
- 170. Had QAC provided us with the evidential basis to do so, we might well have recommended a focus on effects on bird strike and navigational safety within some defined distance from the

⁹³ Mr Bryce identified that the addition of new matters of discretion would add costs in the s32AA evaluation attached to his reply evidence, but did not comment on the potential quantum of such costs. Ms O'Sullivan did not comment on the cost implications for applicants of the relief she supported.

flight paths into and out of Queenstown Airport, recognising a potentially greater risk in such areas (QAC told us existing spray irrigation at the end of the runway at Wanaka had not created an issue at Wanaka Airport and provided no information as to the position at the smaller facilities). As it was, QAC did not provide us with an adequate evidential foundation either for the planning relief sought, or for some more targeted response.

- 171. In summary, we do not agree with Mr Bryce's recommendation that the default rules contain a recognition of potential bird strike risk as a separate area of discretion.
- 172. Submissions seeking a controlled activity rule suggested that "the nature, scale, and adequacy of environmental protection measures associated with earthworks" be an additional matter of control. Mr Bryce did not recommend that earthworks be a matter for discretion. Rather, his recommendation was that a cross reference be inserted to provisions of the earthworks chapter of the ODP. We think there are good reasons to treat earthworks as a separate issue under the rules. We will revert to that point when we address Mr Bryce's recommendations in that regard.
- 173. We do, however, consider that there is a case for an additional matter of discretion based on the submissions and evidence we heard for Aurora Energy Ltd⁹⁴. We explore the issues raised in much greater detail in the context of the policies related to subdivision and development affecting electricity distribution lines⁹⁵. Mr Bryce recommended a new rule governing subdivision and development in close proximity to 'sub-transmission' lines. We discuss that recommendation later in this report also. In summary, we do not regard it as either necessary or efficient to have a standalone rule, but we do consider it necessary to preserve a discretion on subdivision applications that might be exercised in accordance with recommended Policy 27.2.2.8.
- 174. Having identified the desirability of an additional point of discretion, we then considered whether it should be limited to effects on electricity distribution lines. Mr Bryce's draft rule considers *"Energy supply and telecommunications"* together. While the rationale for that discretion is (we think) related to the adequacy of the infrastructural arrangements, the same logic would apply to reverse sensitivity effects on telecommunication networks as on energy networks both are essential local infrastructure.
- 175. Accordingly, we recommend that the relevant matter of discretion be amended to read:

"energy supply and telecommunications, including adverse effects on energy supply and telecommunication networks."

- 176. The suggested rule is stated to apply within the Low Density Residential Zone and the Queenstown Airport Mixed Use Zone. The Stream 6 Hearing Panel has recommended that the name of the Low Density Residential Zone be changed to the Lower Density Suburban Residential Zone. The Stream 8 Panel has recommended the Queenstown Airport Mixed Use Zone, as the term is used in Chapter 27, be changed to the Airport Zone Queenstown. We therefore recommend use of those titles for those zones here, and elsewhere in Chapter 27 where they are referred to.
- 177. Lastly, we recommend that the language introducing the matters of discretion be tightened in this and the other Restricted Discretionary rules in Chapter 27 and that the specified matters

⁹⁴ Submission 71

⁹⁵ Refer the discussion of our recommended Policy 27.2.2.8

be individually identified using an alphanumeric list for ease of subsequent reference. Again, this is a recommended general change. We also recommend that generally listing of sub-parts of policies or rules by identified by alphanumeric lists.

- 178. Turning to the parallel rule (now numbered 27.5.8), providing for subdivision in the Rural Residential and Rural Lifestyle Zones, the opening words, describing the ambit of the rule, need to provide for the operation of other rules in the rule package in the same way as Mr Bryce's recommended urban subdivision rule; that is to say, it needs the words *"unless otherwise provided for"* inserted into it.
- 179. As above, the only additional point of discretion Mr Bryce recommended in this rule was reference to building platforms in the Rural Lifestyle Zone. At the hearing, we discussed with both Mr Bryce and Mr Jeff Brown whether the size of building platforms might be an issue. Currently the zone standards for the Rural, Gibbston and Rural Lifestyle Zones⁹⁶ require identification of one building platform between 70m² in area and 1000m² in area per lot where allotments are created for the purposes of containing residential activity.
- 180. Mr Brown confirmed that in principle, both the location and size of building platforms are the issue in the Rural Lifestyle Zone, but he could not recall any consent holder trying to fill out building platforms to the full 1000m². Mr Goldsmith drew our attention to the fact that this issue was canvassed in the hearings on the rural chapters (the Stream 2 hearing). In that hearing, Mr Paddy Baxter, an expert landscape architect, suggested to the Hearing Panel that design controls might be appropriate for larger sized houses.
- 181. Relevant design controls in this context are those contributing to the visibility and external appearance of buildings constructed within approved building platforms since it is these matters that affect the ability of the landscape to absorb new or altered buildings.
- 182. We also note that Rule 22.4.2 provides that where a building is constructed or altered outside an approved building platform in the Rural Lifestyle Zone the Council retains discretion over external appearance, visibility from public places, landscape character and visual amenity. Logically, these matters should be equally relevant to the decision whether to approve building platforms (within which buildings might be constructed or altered as permitted activities).
- 183. Accordingly, we recommend that the relevant point of discretion be expanded to read:

"in the Rural Lifestyle Zone, the location and size of building platforms and in respect of any buildings within those building platforms:

- a. external appearance;
- b. visibility from public places;
- c. landscape character; and
- d. visual amenity.
- 184. In all other respects, the same conclusions about the matters in respect of which discretion is reserved follow as for subdivision in the urban zones.

⁹⁶ Rule 27.5.1.1 of the notified Chapter and 27.7.12.1 of our recommended revised Chapter

185. As already noted, a number of submissions identified the need for the objectives and policies of Chapter 27 to be amended to reflect any changes to the default rules related to subdivision. Accordingly, it is appropriate that we move now to address first the introductory statement of the purpose of Chapter 27 (in Section 27.1) and then the objectives and policies, before returning to the package of rules.

3. PURPOSE

3.1 Section 27.1 - Purpose

- 186. Section 27.1, as its title suggests, is designed to set out the purpose of Chapter 27. Submissions on it sought variously:
 - a. Addition of reference to the protection of areas and features of significance and to passive solar design of dwellings⁹⁷;
 - b. Deletion of reference to subdivision being discretionary, to be replaced with a statement that subdivision in zoned areas is controlled⁹⁸;
 - c. Deletion of reference to logic⁹⁹;
 - d. Deletion of reference to the Land Development and Subdivision Code of Practice and Subdivision Design Guidelines¹⁰⁰;
 - e. Clarification that Chapter 27 does not apply to the Remarkables Park Zone and the proposed Queenstown Park Special Zone¹⁰¹;
 - f. Drawing attention to the relationship between subdivision and land use, softening the description of the relationship between subdivision and desirable community outcomes, deletion of specific reference to management of natural hazards and insertion of identification of the role of subdivision in provision of services¹⁰².
- 187. Mr Bryce recommended the following changes to the notified version of Section 27.1:
 - a. Consequential on his recommendation that the default status of subdivisions be restricted discretionary activity, the reference to all subdivision requiring resource consent as a discretionary activity should be amended;
 - b. Deletion of reference to subdivision design being underpinned by logic;
 - c. Separation of reference to the Subdivision Design Guidelines from the Land Development and Subdivision Code of Practice, recognising the focus of the Subdivision Design Guidelines on urban design and pitching the role of the Code of Practice as providing a best practice guideline;
 - d. Deletion of reference to provisions in other chapters governing assessment of subdivision;
 - e. Insertion of reference to the Council's development contributions policy.
- 188. We do not consider that the opening words of Section 27.1 need to place greater emphasis on the inter-relationship between subdivision and land use. In our view, the opening paragraph already draws that connection.
- 189. The reference in Section 27.1 to all subdivision requiring resource consent as a discretionary activity was problematic even on the basis of the notified Chapter 27, given that Rule 27.4.2

⁹⁷ Submission 117

⁹⁸ Submissions 288, 442, 806: Supported in FS1097

⁹⁹ Submission 383

¹⁰⁰ Submissions 567 and 806

¹⁰¹ Submission 806

¹⁰² Submission 806

provided for non-complying activities and Rule 27.4.3 provided for restricted discretionary activities. We have already addressed the appropriate default rule activity status, recommending that it be restricted discretionary. It follows that the existing text of Section 27.1 requires amendment. We agree with Mr Bryce's suggestion that the statement should read that "all subdivision requires resource consent unless specified as a permitted activity".

- 190. We also agree with Mr Bryce's recommendation that reference to logic in the second paragraph might appropriately be deleted. Without amplification as to what a logical subdivision design might involve, such as is contained in proposed Objective 3.2.2.1, this is likely to be unhelpful.
- 191. We do not, however, consider that the entire sentence in which that reference is made need be deleted. Given the overlap with recommended Objective 3.2.2.1, stating that good subdivision design is underpinned by an objective of creating healthy, attractive and safe places is a suitable comment. We do agree, however, that some qualification of the reference to management of natural hazards is required since as currently framed, the text provides no indication of how natural hazards should be managed. The Proposed RPS contains a comprehensive suite of provisions around natural hazard management. In the context of a general introduction to the subdivision and development section, it would be difficult to capture all of the nuances of the Proposed RPS position. We recommend therefore that the introduction talk about "appropriate" management of natural hazards.
- 192. We agree with the suggestion in Submission 806 that the opening words to paragraph 3 should state that good subdivision "*can help to create*" desirable outcomes. It is unduly ambitious to think that good subdivision will necessarily achieve these matters on its own.
- 193. We do not consider that reference to passive solar design of dwellings is required given the existing reference in the third paragraph to maximising access to sunlight. Similarly, in relation to the relief sought in Submission 117, reference to protection of areas and features of significance is an unnecessary level of detail. These matters are covered more appropriately in the objectives and policies following.
- 194. As regards the degree to which the Subdivision Design Guidelines and the Land Development and Subdivision Code of Practice are referenced, this matter overlaps with how they are addressed in the balance of the chapter.
- 195. Counsel for the Council noted that both of these documents had been incorporated by reference under Part 3 of Schedule 1 of the Act. As counsel noted, the advantage of incorporating documents by reference in this way is that they can then be referenced in the PDP without needing to be annexed to it. As counsel also pointed out, however, the downside of such referencing is that the document cannot thereafter be changed without the reference to it also being changed through the mechanism of a Plan Change.
- 196. Mr Wallace produced a copy of the current Code of Practice for us. It is both a lengthy and highly detailed document and Mr Wallace highlighted the fact that it is a "*live, ever evolving document*" and that he anticipated that it would be amended and readopted by Council before the close of 2016. Nor would this be the only amendment. In his words, "there will be an ongoing process of updating the Code of Practice to ensure evolving best practice is captured in the document"¹⁰³.

¹⁰³ D Wallace, Evidence at 4.2

- 197. Against this background, the recommendation of Mr Bryce was that specific reference to the Code of Practice should be removed from the relevant policy (27.2.1.1).
- 198. This recommendation produced a degree of puzzlement from the representatives of submitters who appeared before us, given that the Code of Practice is referred to in the ODP generically and, as far as the submitters could ascertain, this has never been seen as posing a legal issue in the past notwithstanding that the Code of Practice has been updated from time to time.
- 199. Mr Goldsmith did not seek to contradict counsel for the Council's submissions. Rather his approach was to query why reference to the Code of Practice is a problem now if it has never previously been a problem. Ms Baker-Galloway noted that in the litigation on the Horizons One-Plan, the High Court had no difficulty with a generic reference to the OVERSEER nutrient model in the One-Plan, notwithstanding that new versions of the model would be produced¹⁰⁴.
- 200. As we understand the argument for the Council, it is the additional step of incorporating the Code of Practice by reference that has created the legal issue.
- 201. The High Court decision referred to us quoted a section of the Environment Court's decision on the One-Plan querying whether a model like OVERSEER is written material within the meaning of clause 30 of the First Schedule (so as to be able to be incorporated by reference). It appears to us also that the High Court's decision turned on the fact that the One-Plan did not require use of OVERSEER. Rather it was mentioned as one means by which the Plan's provisions might be complied with.
- 202. We do not, therefore, regard the High Court's decision as supporting an explicit policy reference to the Code of Practice as something that is required to be complied with (as notified Policy 27.2.1.1 currently does), given the Council's intention that the Code of Practice will change.
- 203. Mr Duncan White gave evidence for Paterson Pitts noting that submitter's concern with the notified provisions given the lack of external input into the content of the Code of Practice. We agree that this is problematic, even if the legal concerns expressed by counsel for the Council could be overcome.
- 204. Mr Goldsmith drew our attention to a possible concern that removing reference to the Code of Practice, when in practice the Council will rely on the current version of the document. In his submission, this might mislead readers of the PDP who are not as a result aware that there is a large and very detailed document sitting outside the PDP which has, in Mr Goldsmith's words, "a very significant influence on the subdivision design consent process".
- 205. Ultimately though, Mr Goldsmith expressed himself as being ambivalent as to where the Code of Practice is referenced as long as it is referenced somewhere in the PDP. He took the pragmatic view that any rules and policies referring to the adequacy or appropriateness of infrastructure and service provision would then enable the Code of Practice to be referenced during the processing of a subdivision application.
- 206. We discussed the concern Mr Goldsmith had identified with counsel for the Council who agreed that the Code of Practice might appropriately be referred to in the introductory sections, provided it has not been incorporated by reference. We think that is the best solution, but it faces the problem that, of course, the Council has already resolved to

¹⁰⁴ Discussed in *Horticulture New Zealand v Manawatu-Wanganui Regional Council* [2013] NZHC 2492 at [106]-[115]

incorporate the Code of Practice (2015) version by reference. We recommend that Council resolve that that document should cease to be incorporated by reference.

207. Assuming the Council does so resolve, we further recommend that the existence of a Code of Practice be highlighted in Section 27.1, but in a separate paragraph to the discussion of the Subdivision Design Guidelines that we will come to shortly. Mr Bryce drafted a sentence to insert on the end of the fourth paragraph of section 27.1 reading:

"The purpose of the QLDC Land Development and Subdivision Code of Practice is to provide a best practice guideline for subdivision and development infrastructure in the District."

- 208. Mr Bryce's suggestion did not capture what we had in mind because it assumed an understanding of what the Code of Practice was and failed to convey the critical point, which is that subdivision applicants need to consult the document.
- 209. Accordingly, we recommend that a new paragraph be inserted following the existing paragraph 4 reading:

"The QLDC Land Development and Subdivision Code of Practice provides assistance in the design of subdivision and development infrastructure in the District and should also be considered by subdivision applicants."

- 210. Consequential deletions of reference to the Code of Practice in the existing text of the fourth paragraph will be required.
- 211. The Subdivision Design Guidelines did not attract the same concern regarding the need for ongoing change. While Mr Goldsmith critiqued the Subdivision Guidelines, the thrust of his point seemed to be that they were a little trite and overlapped with the existing policies. As against that view, Mr Falconer gave evidence for the Council indicating his view that the Design Guidelines are well founded, helpful and provide a concise checklist for the layout and broad scale design of subdivisions¹⁰⁵. To the extent that Mr Dan Wells critiqued the illustrated design contained in the Subdivision Design Guidelines, Mr Falconer described those criticisms to us as matters of detail, not raising major issues.
- 212. Mr Falconer did, however, accept that the Subdivision Design Guidelines would benefit from being extended in scope.
- 213. Given Mr Falconer's undoubted expertise and experience in the field of subdivision and urban design, we accept his opinion as to the value of the Subdivision Design Guidelines, and are satisfied that Section 27.1 should acknowledge their role. The only amendments we recommend to the text suggested by Mr Bryce are to make it a little clearer that the Guidelines are principally focused on development in urban areas, but that some aspects may be relevant to rural subdivisions.
- 214. We do not think it is helpful to state on a piecemeal basis that Chapter 27 does not apply to the Remarkables Park Zone and the requested Queenstown Park Special Zone as Queenstown Park Limited proposes. We discussed with counsel from the Council how Chapter 27, once finalised, will interrelate with the ODP subdivision provisions that will continue to apply in a number of zones (including the Remarkables Park Zone, which forms part of the ODP). We will discuss this issue in greater detail in our consideration of the notified Section 27.3. For the same reason, however, we agree with Mr Bryce's recommendation that what was the first part

¹⁰⁵ G Falconer, Evidence at paragraph 2.1

of the fifth paragraph of Section 27.1 should delete reference to provisions for assessment of subdivisions outside Chapter 27.

215. Lastly, Mr Bryce recommended that a paragraph be inserted on the end of Section 27.1 as a consequential change resulting from his recommendation that reference to the Development Contributions Policy be deleted from Policy 27.2.5.11 (same numbering in notified version), reading:

"Infrastructure upgrades necessary to support subdivision in future development are to be undertaken and paid for by subdividers and developers in accordance with the Council's 10 Year Plan Development Contribution Policy."

- 216. The difficulty we have with the suggested addition to Section 27.1 is that it assumes an understanding of the role of the Development Contributions Policy and records the current policy set under the Local Government Act, which may change during the lifetime of the PDP.
- 217. Accordingly, we recommend that Mr Bryce's suggestion not be accepted, but rather that a new paragraph 6 be inserted in section 27.1 reading as follows:

"The Council uses its Development Contributions Policy set out in its 10 Year Plan to fix the contributions payable by subdividers for infrastructure upgrades. That policy operates in parallel with the provisions of this chapter and should be referred to by subdivision consent applicants."

218. We have discussed each of the amendments we have recommended to Section 27.1 above. The end result, accepting the suggested changes, is that the introductory section of Chapter 27 related to its purpose would read as follows:

"Subdivision and the resultant development enables the creation of new housing and land use opportunities, and is a key driver of the District's economy. The council will support subdivision that is well designed, is located in the appropriate locations anticipated by the District Plan with the appropriate capacity for servicing and integrated transportation.

All subdivision requires resource consent unless specified as a permitted activity. It is recognised that subdivisions will have a variable nature and scale with different issues to address. Good subdivision design, servicing and the appropriate management of natural hazards are underpinned by a shared objective to create healthy, attractive and safe places.

Good subdivision can help to create neighbourhoods and places that people want to live or work within, and should also result in more environmentally responsive development that reduces car use, encourages walking and cycling, and maximises access to sunlight.

Good subdivision design will be encouraged by the use of the QLDC Subdivision Design Guidelines 2015. The Subdivision Design Guidelines includes subdivision and urban design principles and outcomes that give effect to the objectives and policies of the Subdivision and Strategic Directions Chapters, in both designing and assessing subdivision proposals in urban areas. Proposals at odds with this document are not likely to be consistent with the policies of the Subdivision and Strategic Directions chapters, and therefore, may not achieve the purpose of the RMA. Some aspects of the Subdivision Design Guidelines may be relevant to rural subdivisions. The QLDC Land Development and Subdivision Code of Practice provides assistance in the design of subdivision and development infrastructure in the District and should also be considered by subdivision applicants.

The Council uses its Development Contributions Policy set out in its 10 Year Plan to fix the contributions payable by subdividers for infrastructure upgrades. That policy operates in parallel with the provisions of this chapter and should be referred to by subdivision consent applicants.

The subdivision chapter is the primary method to ensure that the District's neighbourhoods are quality environments that take into account the character of local places and communities."

219. We are satisfied that as amended, this introductory statement is the most appropriate way to achieve the objectives of Chapter 27 that we are about to discuss, given the alternatives open to us.

4. SECTION 27.2 – OBJECTIVES AND POLICIES

4.1 General

- 220. We have already discussed the general submissions seeking that the objectives and policies more clearly identify where they are limited in scope either to urban or rural environments. The only other general submission that we need to discuss at the outset of our consideration of the objectives and policies in Chapter 27 is that of Transpower New Zealand Limited¹⁰⁶ that sought a new objective related to reverse sensitivity effects on the national grid.
- 221. Mr Bryce recommended that the suggested objective not be inserted into Chapter 27, on the basis that Transpower's relief would more appropriately be addressed by a new policy seeking to achieve existing Objective 27.2.2.
- 222. The relief sought by Transpower was in fact framed as a course of action (i.e. as a policy) rather than as an environmental outcome (i.e. as an objective) and Ms Ainsley McLeod, giving planning evidence for Transpower, accepted that this was the appropriate way for Transpower's concern to be addressed. We concur.
- 223. Before considering the first objective and the policies related to it, we should note that the existing objectives and policies were supported by a number of submitters, either as is, or generally, but subject to specific points of concern¹⁰⁷.

4.2 Objective 27.2.1 and Policies Following

224. Turning to Objective 27.2.1, as notified, it read:

"Subdivision will create quality environments that ensure the District is a desirable place to live, visit, work and play."

225. Submissions seeking changes to Objective 27.2.1 sought variously:

¹⁰⁶ Submission 805: Supported in FS1121 and FS1211

¹⁰⁷ See submissions 453, 586, 775 and 803: Supported in FS1117

- a. Reference be made to "high" quality environments¹⁰⁸;
- b. Rewording to read:

*"The formative role of subdivision creating quality environments is recognised through attention to design and servicing needs."*¹⁰⁹

- c. Soften the wording so it states that subdivision will "help to" create quality environments¹¹⁰.
- 226. By his reply evidence, Mr Bryce had come to the view that the objective might appropriately be amended in line with the thinking underlying the third of the submissions only substituting *"enable"* for *"create"*.
- 227. We largely agree. We do not think it is necessary to add a second adjective. Referring to quality environments already conveys the message that Submission 238 sought.
- 228. We consider that the more comprehensive amendment sought in Submission 632 would obscure rather than clarify the outcome sought in this objective. Accordingly, we do not recommend that that be accepted.
- 229. As we have noted in our discussion of Section 27.1, however, the PDP needs to be realistic as to what subdivision can deliver in terms of desirable outcomes. Ultimately, it is one of a number of contributing factors that create quality environments. Accordingly, we agree with Mr Bryce's suggested amendment and recommend the objective be retained with only a minor grammatical change, as follows:

"Subdivision that will enable quality environments to ensure the District is a desirable place to live, visit, work and play."

- 230. Given the range of alternatives open to us, we consider that this objective aligns well with recommended Objective 3.2.2.1 and is accordingly the most appropriate way in which to achieve the purpose of the Act in this context.
- 231. Policy 27.2.1.1 as notified read:

"Require subdivision to be consistent with the QLDC Land Development and Subdivision Code of Practice, while recognising opportunities for innovative design."

232. A number of submissions on it sought its deletion¹¹¹. Some of these submissions focussed on the fact that the Code of Practice can be changed without consultation¹¹². A number of other submissions focussed on the interrelationship between this and other policies, and the default discretionary rule status¹¹³.

¹⁰⁸ Submission 238: Opposed in FS1107, FS1157, FS1226, FS1234, FS1239, FS1241, FS1242, FS1248 and FS1249

¹⁰⁹ Submission 632: Supported in FS1097; Opposed in FS1217, FS1219, FS1252, FS1275, FS1277, FS1283 and FS1316

¹¹⁰ Submission 806

¹¹¹ Submissions 248, 453, 567, 632 and 806: Supported in FS1097; Opposed in FS1217, FS1219, FS1252, FS1275, FS1277, FS1283 and FS1316

¹¹² See in particular Submission 453: Supported in FS1097

¹¹³ E.g. Submissions 248 and 567: Supported in FS1097 and FS1117

- 233. Mr Bryce recommended that reference to the Code of Practice be deleted, largely for the reasons discussed above in the context of Section 27.1, and that the policy require subdivision infrastructure (the subject of the Code of Practice) be designed so as to be fit for purpose.
- 234. We concur. It is not efficient to have a policy that refers to a document that is likely to be superseded a number of times during the life of the PDP. That will only necessitate a series of future plan changes.
- 235. The addition we have recommended that Section 27.1 address the sole substantive concern expressed to us, that readers of the PDP might not appreciate the role of the Code of Practice.
- 236. Accordingly, we recommend that Mr Bryce's suggested amendments to Policy 27.2.1.1 be accepted, subject only to minor grammatical changes, so that it would read:

"Require subdivision infrastructure to be constructed and designed so that it is fit for purpose, while recognising opportunities for innovative design."

237. Policy 27.2.1.2 as notified read:

"Support subdivision that is consistent with the QLDC Subdivision Design Guidelines, recognising that good subdivision design responds to the neighbourhood context and the opportunities and constraints of the application site."

- 238. This policy attracted opposition from the same submitters and for largely the same reasons as are summarised above in relation to Policy 27.2.1.1.
- 239. Mr Bryce distinguished this policy from the previous one on the basis that it was unlikely that the subdivision guidelines would need to be updated as regularly as the Code of Practice. Based on the evidence of Mr Falconer summarised earlier, we agree that the Subdivision Design Guidelines play a valuable role that should be recognised in the policies of Chapter 27. The concern expressed in Submission 453 is addressed by the fact that, having been incorporated by reference, the Subdivision Design Guidelines can effectively only now be changed by means of a publicly notified Plan Change.
- 240. Mr Bryce recommended in his reply evidence two amendments to the notified policy: the first to clarify what "*support*" means in this context and the second to be clear that the document referenced is the 2015 version of the Subdivision Design Guidelines. We agree with those amendments. The only further amendments we would recommend are a minor grammatical change and insertion of reference to urban subdivision, to make it clear, as sought by the general submissions already noted, that this is one of the policies that is specific to urban subdivision.
- 241. Accordingly, we recommend that Policy 27.2.1.2 read as follows:

"Enable urban subdivision that is consistent with the QLDC Subdivision Design Guidelines 2015, recognising that good subdivision design responds to the neighbourhood context and the opportunities and constraints of the application site."

242. Policy 27.2.1.3 as notified read:

"Require that allotments are a suitable size and shape, and are able to be serviced and developed to the anticipated land use of the applicable zone."

- 243. Two submissions sought changes to this policy, one to delete reference to development and to make consequential changes¹¹⁴ and the other to delete the opening words "*require that*"¹¹⁵.
- 244. Mr Bryce did not recommend any change to this policy. We agree with his reasoning. The ability to develop an allotment for the anticipated land use will be one of the key factors that determines whether an allotment is a suitable size and shape. Deleting the opening words would mean that the policy ceases to be a course of action and would rather state an outcome (i.e. objective). We recommend only minor grammatical changes, so that the policy would read:

"Require that allotments are a suitable size and shape, and are able to be serviced and developed for the anticipated land use under the applicable zone provisions."

245. Notified policy 27.2.1.4 reads:

"Where minimum allotment sizes are not proposed, the extent any adverse effects are mitigated or compensated by achieving:

- a. Desirable urban design outcomes;
- b. Greater efficiency in development and use of the land resource;
- c. Affordable or community housing."
- 246. One submission sought it be deleted¹¹⁶. Another submission queried whether the word "proposed" should be replaced with "achieved"¹¹⁷. A third submission¹¹⁸ suggested that the opening words should read, "where small lot sizes are proposed, the extent....".
- 247. Mr Bryce agreed with the submitters seeking amendments that the policy is unclear and requires clarification. What it is actually seeking to address, as Submission 453 surmised, is the position where the minimum allotment sizes are not achieved. We agree with Mr Bryce that the initial point that needs to be made is that failure to comply with minimum allotment sizes is not a desirable state of affairs. In some circumstances in the urban environment (and we think it needs to be made clear that it is the urban environment), that may nevertheless be acceptable based on the criteria identified in the policy.
- 248. In summary, we recommend acceptance of Mr Bryce's suggested amended policy wording with one addition (to focus the second part of the policy on urban environments) and minor reformatting changes. It would therefore read as follows:

"Discourage non-compliance with minimum allotment sizes. However, where minimum allotment sizes are not achieved in urban areas, consideration will be given to whether any adverse effects are mitigated or compensated by providing:

a. desirable urban design outcomes.

¹¹⁴ Submission 632: Opposed in FS1217, FS1219, FS1252, FS1275, FS1277, FS1283 and FS1316

¹¹⁵ Submission 806

¹¹⁶ Submission 632: Opposed in FS1217, FS1219, FS1252, FS1275, FS1277, FS1283 and FS1316

¹¹⁷ Submission 453

¹¹⁸ Submission 806

- b. greater efficiency in the development and use of the land resource.
- c. affordable or community housing."
- 249. Policy 27.2.1.5 as notified, read:

"The Council recognises that there is an expectation by future landowners that the effects and resources required of anticipated land uses will have been resolved through the subdivision approval process."

- 250. Submission 453 sought a minor grammatical change so that the policy would refer to effects and resources required "by" anticipated land uses. Submissions 632¹¹⁹ and 806 sought deletion of this policy. The latter submission suggested that it was not framed as a policy.
- 251. Mr Bryce recommended that the minor grammatical change sought by Submission 453 be accepted but otherwise that the policy remain unamended.
- 252. For our part, we think that Submission 806 made a valid point. The policy needs to start with a verb to express a course of action.
- 253. We also have a concern that subdivision consent processes will not necessarily resolve all effects of anticipated land uses. That is what land use consent applications are for.
- 254. To state more clearly what course of action the policy envisages being undertaken, it should start with the words "recognise that". That might be considered to rather beg the question as to how that recognition might be implemented. We think the answer to that rhetorical question is that it will be implemented through the subdivision approval process considering these matters. The end result we have in mind sits between the outcome sought by submitters and the status quo.
- 255. In summary, therefore, we recommend that Policy 27.2.1.5 be amended to read:

"Recognise that there is an expectation by future landowners that the key effects of and resources required by anticipated land uses will have been resolved through the subdivision approval process."

256. Policy 27.2.1.6, as notified, read:

"Ensure the requirements of other relevant agencies are fully integrated into the subdivision development process."

- 257. The only submission seeking change to this policy sought its deletion¹²⁰. Mr Bryce acknowledged that it might be argued that this policy is not necessary to give effect to the notified Objective 27.2.1, but considered that it was still helpful in guiding PDP users. We concur and note that Mr Wells, who gave evidence for submitter 632, did not provide any reasons why this particular policy should be deleted.
- 258. Accordingly, we recommend that Policy 27.2.1.6 be retained without amendment.

¹¹⁹ Opposed in FS1217, FS1219, FS1252, FS1275, FS1277, FS1283 and FS1316

¹²⁰ Submission 632: Opposed in FS1217, FS1219, FS1252, FS1275, FS1277, FS1283 and FS1316

259. Policy 27.2.1.7, as notified, read:

"Recognise there will be certain subdivision activities, such as boundary adjustments, that are undertaken only for ownership purposes and will not require the provision of services."

- 260. The sole submission seeking a change to this policy¹²¹ sought that it be amended to ensure that boundary adjustments are not subject to the discretionary activity rule [i.e. notified Rule 27.4.1] and are exempt from the policies relating to provision of services.
- 261. Mr Bryce did not recommend any change to this policy specifically in response to the concern expressed in Submission 806. Mr Bryce drew our attention to his separate discussion of rules related to boundary adjustments, but in summary, took the view that the policy already states that some subdivision activities and in particular boundary adjustments, will not require the provision of services. We agree. The only amendment we recommend is one suggested by Mr Bryce in his reply evidence, following a discussion we had with him, that reference to *"ownership purposes"* should be deleted. We are not at all sure what that means and we think that there might be a number of purposes that would justify a boundary adjustment. We do not regard that as a substantive change since the motivation of the applicant is not material to the course of action the policy identifies.
- 262. Accordingly, we recommend that Policy 27.2.1.7 be amended to read:

"Recognise there will be certain subdivision activities, such as boundary adjustments, that will not require the provision of services."

- 263. Mr Bryce recommended two new policies for this objective, the first relating to subdivision of a residential flat from a residential unit, and the second relating to subdivision of land resulting in division of a residential building platform. As Mr Bryce explained in his reply evidence, these suggested new policies (27.2.1.8 and 27.2.1.9) arose from a discussion we had with him regarding the apparent lack of any policy support for non-complying activity rules governing these activities. Mr Bryce confirmed our concern that there is something of a policy vacuum as regards these activities and, as such, non-complying rule status is somewhat illusory if there are no directly applicable objectives and policies, it is difficult to imagine that an application would ever not pass through the second statutory gateway in section 104D(1)(b). Put simply, if there are no objectives and policies that the application could be contrary to, the conclusion would inevitably be that the statutory precondition is satisfied. This is an unsatisfactory position in the structuring of Chapter 27 which ought to be filled and we agree with Mr Bryce that the corollary of a non-complying activity is a policy indicating that generally, these activities should be avoided.
- 264. However, the fact that there is a policy vacuum is not a sufficient justification for new policies to be inserted into the chapter, certainly where they would have a substantive effect on the implementation of the PDP's provisions, in the absence of a submission seeking that relief.
- 265. In this case, there does not appear to be any submission seeking policies along the lines suggested by Mr Bryce and there is only one submission on the relevant rules¹²² related to Rule 27.4.2(d) as notified (Rule 27.5.19 in our revised chapter). That submission, however, sought only that the rule be clarified. While we have approached the issue on the basis that a

¹²¹ Submission 806

¹²² Submission 453

submission on a rule could provide a jurisdictional basis for consequential changes to objectives and policies if such changes can be said to be fairly and reasonably raised in the submission¹²³, the submission in this case was associated with more general relief seeking that subdivisions around existing buildings should be controlled activities. We do not consider that the submission gives any jurisdiction for firming up on the non-complying status of the activity through a supporting policy.

- 266. Accordingly, we have concluded that while worthwhile, we do not have jurisdiction to accept Mr Bryce's recommendations in this regard.
- 267. For these reasons, the Chair recommended to the Council that policies be introduced by way of variation to address this policy gap in his Minute dated 22 May 2017. Having reviewed the policies recommended as above, we have concluded that they are the most appropriate way to achieve Objective 27.2.1, given the alternatives open to us, and the jurisdictional limitations we have discussed.

4.3 Objective 27.2.2 and Policies Following

268. Objective 27.2.2. as notified read:

"Subdivision design achieves benefits for the subdivider, future residents and the community."

- 269. One submitter¹²⁴ sought that this objective be deleted. The evidence presented by the submitter did not seek to support this submission with detailed reasons. Given that the only other submissions on the objective sought its retention, we agree with Mr Bryce's recommendation that it should remain as notified. As Mr Bryce recorded¹²⁵, the objective gives effect to the Proposed RPS (see in particular Objective 4.5) and the strategic direction of the PDP (see in particular recommended Objective 3.2.2.1). We therefore conclude that Objective 27.2.2 in its notified form is the most appropriate way to achieve the purpose of the Act in this context.
- 270. Policy 27.2.2.1, as notified read:

"Ensure subdivision design provides a high level of amenity for future residents by aligning roads and allotments to maximise sunlight access."

271. The only submission seeking to change this policy ¹²⁶ sought that it be reworded to read:

"Encourage roads and allotments to align in a manner that maximises sunlight access."

- 272. Mr Bryce did not recommend that the suggested amendment be made. As he observed, it would weaken the outcome sought. That does not necessarily mean that it is not the most appropriate way to achieve the objective, but in this case, the evidence the submitter called did not support the relief sought. Indeed, Mr Wells pronounced himself broadly satisfied with the amendments Mr Bryce had recommended, and his reasons for his recommendations.
- 273. Accordingly, we likewise recommend no change to the suggested policy.

¹²³ Refer the Legal advice received by the Hearing Panel from Meredith Connell dated 9 August 2016

¹²⁴ Submission 632: Opposed in FS1217, FS1219, FS1252, FS1275, FS1277, FS1283 and FS1316

¹²⁵ Updated Section 42A Report at 18.48

¹²⁶ Submission 632: Opposed in FS1217, FS1219, FS1252, FS1275, FS1277 and FS1283 and FS1316

274. Policy 27.2.2 as notified, read:

"Ensure subdivision design maximises the opportunity for buildings to front the road."

- 275. There were no submissions on this policy and Mr Bryce recommended that it remain as notified.
- 276. For our part, we think amendment is required in line with the general submissions already noted, to make it clear that this policy applies to urban subdivisions, but otherwise agree that no change to it is required.
- 277. Accordingly, we recommend that the policy be amended to read:

"Ensure subdivision design maximises the opportunity for buildings in urban areas to front the road."

278. Policy 27.2.2.3 as notified read:

"Open spaces and reserves are located in appropriate locations having regard to topography, accessibility, use and ease of maintenance, and are a practicable size for their intended use."

- 279. Submission 632¹²⁷ sought that this policy be reworded to be more direct, starting with the verb *"locate"*.
- 280. The Council's corporate submission¹²⁸ sought that reference to "*use*" and "*practicable* size" be deleted from the policy.
- 281. Mr Bryce supported the relief sought by Submission 632 in substance, while suggesting a grammatical change to better express the intent, having regard to the altered wording. Mr Bryce did not support the Council's submission on the basis that size is relevant to future use.
- 282. We agree with Mr Bryce's recommendation for the reasons that he set out in his evidence¹²⁹. The stance advocated in the Council's submission might in our view also be considered inconsistent with Policy 27.2.1.3. Accordingly, we recommend that Policy 27.2.2.3 be reworded to read:

"Locate open spaces and reserves having regard to topography, accessibility, use and ease of maintenance, while ensuring these areas are a practicable size for their intended use."

283. Policy 27.2.2.4 as notified read:

"Subdivision will have good and integrated connections and accessibility to existing and planned areas of employment, community facilities, services, trails, public transport in adjoining neighbourhoods."

284. Submission 524 sought that reference to community activities be inserted into this policy. Submission 632¹³⁰ sought a more comprehensive amendment so that the policy would read:

¹²⁷ Opposed in FS1217, FS1219, FS1252, FS1275, FS1277, FS1283 and FS1316

¹²⁸ Submission 809

¹²⁹ Updated Section 42A Report at 18.50 and 18.52

¹³⁰ Opposed in FS1217, FS1219, FS1252, FS1275, FS1277, FS1283 and FS1316

"Design subdivisions to achieve connectivity between employment locations, community facilities, services, recreation facilities and adjoining neighbourhoods."

- 285. Mr Bryce recommended acceptance of the suggestion in Submission 524 and rejection of the more comprehensive amendment sought in Submission 632 on the basis that the latter would weaken the outcomes sought in the policy. He did accept, however, that the policy needed to be expressed as a course of action rather than as an outcome, which we considered was a positive feature of that submission.
- 286. Mr Bryce also recommended expansion of the reference to adjoining neighbourhoods to make it clear that the neighbourhoods in question might be planned neighbourhoods, and that they might be either within the subdivision area or adjoining it. Having initially recommended that reference to trail connections be inserted¹³¹, after discussion with us at the hearing, Mr Bryce came around to the view that this was unnecessary given the initial reference to connections at the start of the policy. We agree with his position on both points, and with the reformatting Mr Bryce suggested, to have a numbered list of the matters being connected (subject in the latter case to some minor reformatting to standardise the style of the sub-policies with the balance of the Chapters).
- 287. We therefore largely accept Mr Bryce's recommendations. It follows that we do not consider additional changes are required to address submissions 625 and 671¹³². We also do not agree that reference needs to be made to community activities rather than community facilities. The point being made in Submission 524 is that the current definition of "community facilities" is anomalous and needs to be corrected, among other things to include educational facilities. We agree with the underlying point (which has already been discussed in the Hearing Panel's Report 3). There are two ways in which the issue can be addressed. The definition of "community facilities" could be revised and expanded. Alternatively, and more simply, the existing definition could simply be deleted. We prefer the latter approach. The existing definition serves no purpose (there is no community facility subzone in the PDP) and in its ordinary natural meaning, community facilities would include recreational facilities, which would address another point made in Submission 632. Accordingly, we recommend to the Hearing Panel on Stream 10 that the definition of "community facilities" be deleted.
- 288. Lastly, this is another policy that is specific to the urban environment, and this also needs to be made clear.
- 289. In summary, therefore, we recommend that Policy 27.2.2.4 be reworded to read:

"Urban subdivision *shall seek to provide for good and integrated connections and accessibility to:*

- a. existing and planned areas of employment;
- b. *community facilities;*
- c. services;
- d. trails;
- e. public transport; and
- f. existing and planned neighbourhoods both within and adjoining the subdivision area."

¹³¹ Mr Bryce thought that this would address the relief sought in submissions 625 and 671 (seeking recognition in a policy for the need for trails as part of the subdivision process)

¹³² We therefore recommended acceptance of Further Submission 1347

290. Policy 27.2.2.5 as notified read:

"Subdivision design will provide for safe walking and cycling connections that reduce vehicle dependence within the subdivision."

291. The only submission seeking to amend this policy was Submission 632¹³³, which sought that it be reworded to read:

"Encourage walking and cycling and discourage vehicle dependence through safe connections between and within neighbourhoods."

292. We think that consideration of this policy needs to occur in tandem with consideration of the following Policy (27.2.2.6) which read as notified:

"Subdivision design will integrate neighbourhoods by creating and utilising connections that are easy and safe to use for pedestrians and cyclists."

- 293. Submission 632 sought that that policy be deleted¹³⁴. When we discussed these two policies with Mr Bryce, he agreed with our initial view that there is a significant degree of duplication between them. Mr Bryce recommended that they be combined into one policy in his reply evidence. We concur.
- 294. To that extent, we agree also with the thinking underlying Submission 632.
- 295. We agree, however, with Mr Bryce that the wording proposed in Submission 632 would soften the policy too much, and thus would not be the most appropriate way to achieve the objective.
- 296. We therefore agree with Mr Bryce's suggested rewording save that this is another urban focussed policy. We therefore recommend an amendment to make that clear.
- 297. In summary, we recommend that policies 27.2.2.5 and 27.2.2.6 be combined as new Policy 27.2.2.5 reading as follows:

"Urban subdivision design will integrate neighbourhoods by creating and utilising connections that are easy and safe to use for pedestrians and cyclists, and that reduce vehicle dependence within the subdivision."

298. Policy 27.2.2.7 as notified read:

"Encourage innovative subdivision design that responds to the local context, climate, land forms and opportunities for views or shelter."

- 299. The only submission seeking to amend this policy¹³⁵ sought deletion of the word *"innovative"*.
- 300. Mr Bryce did not recommend that that submission be accepted, and the submitter did not pursue the point when they appeared at the hearing. When we discussed the matter with Mr Bryce, he agreed that reference to innovative design was not necessary in the policy, but he felt that innovation was something to be encouraged. We agree and, accordingly, we

¹³³ Opposed in FS1217, FS1219, FS1252, FS1275, FS1277, FS1283 and FS1316

¹³⁴ Opposed in FS1217, FS1219, FS1252, FS1275, FS1277, FS1283 and FS1316

¹³⁵ Submission 453

recommend that the policy remain without change (other than by being renumbered 27.2.2.6).

301. Policy 27.2.2.8 as notified, read:

"Encourage informal surveillance of streets and the public realm for safety by requiring that the minority of allotments within a subdivision are fronting, or have primary access to, cul-desacs and private lanes."

- 302. Submission 632¹³⁶ sought that this policy be deleted. Mr Bryce did not recommend any amendment to it.
- 303. In our view, this policy needs to be considered in tandem with the following policy (27.2.2.9) which as notified, read:

"Encourage informal surveillance for safety by ensuring open spaces and transport corridors are visible and overlooked by adjacent sites and dwellings."

304. Submission 632 was again the only submission seeking substantive change to Policy 27.2.2.9, so that it would read:

"Promote safety through overlooking of open spaces and transport corridors from adjacent sites and dwellings and effective lighting."

- 305. Mr Bryce supported this relief in part. The exception was that he thought that retaining specific reference to *'informal surveillance"* provided greater clarity.
- 306. Stepping back from these policies, we think there is substantial duplication between them. Streets in the public realm are open spaces (as well as being transport corridors). We agree with Mr Bryce that the concept of information surveillance is a helpful one. However, we also think that there is a case for informal surveillance of cul-de-sacs and private lanes on safety grounds.
- 307. Lastly, this is another policy that is specific to urban areas and this should be made clear.
- 308. In summary, therefore, we recommend acceptance of Submission 632 by deletion of notified Policy 27.2.2.8 and acceptance in part of that submitter's relief in relation to the following policy, so that the end result is one policy, renumbered 27.2.2.7, reading:

"Promote informal surveillance for safety in urban areas through overlooking of open spaces and transport corridors from adjacent sites and dwellings and by effective lighting."

- 309. In his Section 42A Report, Mr Bryce recommended inclusion of another policy addressing subdivision near electricity transmission corridors with reference to amenity and urban design outcomes and to minimising potential reverse sensitivity effects.
- 310. Mr Bryce's recommendation reflected his consideration of a submission by Transpower New Zealand Limited¹³⁷ seeking a new objective of reverse sensitivity effects on the National Grid.

¹³⁶ Opposed in FS1217, FS1219, FS1252, FS1275, FS1277, FS1283 and FS1316

¹³⁷ Submission 805: Supported in FS1211

As already discussed, Mr Bryce recommended that this matter be addressed through a new policy supporting objective 27.2.2. Also as above, we agreed with that recommendation.

- 311. Ms McLeod gave evidence for Transpower supporting, in principle, Mr Bryce's recommendation, but seeking amendments to the language that he had suggested. Specifically, Ms McLeod suggested that the policy be specific to the National Grid (she opposed, in particular, an amendment to expand it to cover the Aurora Line Network), broadening it to talk about potential direct effects on the National Grid, not just reverse sensitivity effects, and lastly amending it to require avoidance of such effects, rather than their minimisation. She was of the opinion that these amendments were necessary to better give effect to the NPSET 2008.
- 312. We also need to consider, in this context, the relief sought by Aurora Energy Limited¹³⁸, which was addressed in the submissions of Ms Irving and the evidence of Ms Dowd. Aurora had already sought, in the Stream 1B hearing, recognition of what it described as critical electricity lines (66kV 33kV and 11Kv sub-transmission and distribution lines of strategic importance to its line network, and to its customers). Aurora sought a new policy that would read:

"Avoid, remedy or mitigate reverse sensitivity effects on infrastructure."

- 313. In his reply evidence, Mr Bryce agreed with the amendments suggested by Ms McLeod in her evidence and recommended that the policy be expanded to cater for sub-transmission lines, as sought by Aurora. Mr Bryce drew on recommendations which Mr Barr had made to the Hearing Panel considering Chapter 30 (Stream 5) of the PDP suggesting that the Aurora's sub-transmission lines needed to be specifically recognised through an amended policy and rule framework.
- 314. In its Report 3, the Hearing Panel recommended that the primary focus at a strategic level should be on regionally significant infrastructure. Further, that identification of what is regionally significant should primarily be a matter for the Regional Council. The Hearing Panel noted in this regard that the Proposed RPS deliberately excludes electricity transmission infrastructure that does not form part of the National Grid when identifying infrastructure that is regionally significant.
- 315. As Ms Irving put to us, however, the fact that the Regional Council has not chosen to class Aurora's line network (or components thereof) as being regionally significant, does not mean that the PDP should not provide for it at a more detailed level. Ms Irving also drew to our attention provisions of the Proposed RPS making provision for electricity distribution infrastructure. We note in particular Policy 4.4.5 of the Proposed RPS which states:

"Protect electricity distribution infrastructure, by all of the following:

- a. Recognising the functional needs of electricity distribution activities;
- b. Restricting the establishment of activities that may result in reverse sensitivity effects;
- c. Avoiding, remedying or mitigating adverse effects from other activities on the functional needs of that infrastructure;
- d. Protecting existing distribution corridors for infrastructure needs, now and for the future."

¹³⁸ Submission 635: Supported in FS1211

316. Mr Bryce's recommendation in his reply evidence was that the appropriate policy to pick up on these issues should read:

"Manage subdivision within or near to electricity transmission corridors and electricity subtransmission lines to facilitate good amenity and urban design outcomes, while avoiding potential adverse effects (including reverse sensitivity effects) on the National Grid and electricity sub-transmission lines."

- 317. We have a number of difficulties with that suggested policy wording. First, focussing on the National Grid and on what is required to implement the NPSET 2008, policy 10 of that document requires that "decision-makers must to the extent reasonably possible manage activities to avoid reverse sensitivity effects on the electricity transmission network and to ensure that operation, maintenance, upgrading, and development of the electricity transmission network is not compromised."
- 318. As noted in the report of the Hearing Panel considering Chapter 4¹³⁹ inclusion of the qualifier "to the extent reasonably possible" means that this is not the same thing as requiring that all adverse effects be avoided, given the guidance we have from the Supreme Court in *King Salmon* as to what the latter means. The Hearing Panel's conclusion was that it was both consistent with the NPSET 2008 and appropriate that reverse sensitivity effects on regionally significant infrastructure be minimised. We take the same view in this context.
- 319. We do agree though with Ms McLeod and Mr Bryce that the focus should not solely be on reverse sensitivity effects. Certainly, with the National Grid, direct effects need to be managed so as to avoid compromising the operation, maintenance, upgrading and development of the National Grid *"to the extent reasonably possible"*.
- 320. Turning to the Aurora Network, while the Regional Council has confirmed that it is not regionally or nationally significant, it is clearly important to the health and wellbeing of the District's people and communities.
- 321. Neither the Proposed RPS nor Aurora's own submission would, however, support a policy of avoiding reverse sensitivity effects on the Aurora line network.
- 322. As above, the Proposed RPS talks in terms of avoiding, remedying or mitigating adverse effects from other activities "on the functional needs" of electricity distribution infrastructure. Aurora's submission, as above, seeks that reverse sensitivity effects be avoided, remedied or mitigated.
- 323. The other point to note is that the Proposed RPS addresses the requirements of electricity distribution infrastructure which it defines as *"lines and associated equipment used for the conveyance of electricity on lines other than lines that are part of the National Grid."*
- 324. In other words, it makes no distinction between different elements of line networks like those of Aurora. Accordingly, we take the view that introducing some subset of the Aurora Network (e.g. sub-transmission lines) is likely only to promote confusion, especially given that Aurora's own submission does not seek a higher level of protection from reverse sensitivity effects than the Proposed RPS would require for the entire distribution network. We note also that the Hearing Panel considering Chapter 30 (Report 8) has recommended that Aurora's submissions

¹³⁹ Report 3 at [937]

(and the Staff Recommendation) that sub-transmission lines be recognised in separate objectives, policies and rules in that chapter not be accepted.

- 325. We also think that the reference to electricity transmission corridors needs to be clarified. Policy 11 of the NPSET 2008 requires identification of buffer corridors around elements of the National Grid and Ms McLeod agreed that the appropriate reference in the rules would be to the National Grid Corridor. We consider that this policy should likewise refer to the National Grid Corridor. Also, having defined a buffer corridor, the focus should be on activities within that corridor. It is only other electricity lines, where a corridor has not been defined, where nearby subdivision might be an issue.
- 326. In summary, we recommend that a new policy be inserted as 27.2.2.8 reading:

"Manage subdivision within the National Grid Corridor or near to electricity distribution lines to facilitate good amenity and urban design outcomes, while minimising potential adverse effects (including reverse sensitivity effects) on the National Grid and avoiding, remedying or mitigating adverse effects (including reverse sensitivity effects) on electricity distribution lines."

- 327. Submission 632¹⁴⁰ sought a new policy in this section related to heritage values. Mr Bryce's view was that that matters the policy would address were already adequately covered in existing policies. We concur see in particular the policies related to Objective 27.2.4 that we will discuss shortly.
- 328. The other submission seeking a new policy in this part of the Chapter we should discuss at this time is that of Queenstown Airport Corporation¹⁴¹ seeking a new policy that would discourage activities "that encourage the congregation of birds within aircraft flight paths."
- 329. This is of course linked to the point we discussed in the context of the default subdivision rules, as to whether the potential bird strike should be a matter of discretion reserved for consideration.
- 330. While, as already noted, Mr Bryce recommended that provision should be made in the rules as sought by QAC, he did not reconsider the recommendation in his Section 42A Report that this was not an appropriate matter for a new policy.
- 331. For our part, the same reasoning that prompted us to reject the QAC submission in the context of a specific discretion of the rules leads us to the view that it should not be provided for in a policy either. Put simply, QAC did not provide us with the evidential foundation for a policy and having decided that it is not appropriate to leave it as a discretion within the rules, it would be inconsistent to insert a policy to the same effect.
- 332. Accordingly, we recommend that the QAC submission be rejected.
- 333. Having reviewed the policies discussed above and the alternatives open to us, we record our view that policies 27.2.1-27.2.8 recommended above are the most appropriate way in which to achieve Objective 27.2.2.

¹⁴⁰ Opposed in FS1217, FS1219, FS1252, FS1275, FS1277, FS1283 and FS1316

¹⁴¹ Submission 433: Opposed in FS1097 and FS1117

4.4 Objective 27.2.3 and Policies Following

334. Objective 27.2.3 as notified read as follows:

"Recognise the potential of small scale and infill subdivision while acknowledging that the opportunities to undertake comprehensive design are limited."

- 335. Submissions seeking to *amend* this objective sought either to soften the last phrase (to say that opportunities may be limited *"in some circumstances"*)¹⁴² or to convert it into a policy with slightly amended wording¹⁴³.
- 336. Mr Bryce considered that the notified objective does indeed read like a policy. Rather than converting it to a policy, however, as sought by Submission 632, he recommended amendments to reframe it as an outcome. Mr Bryce's suggested rewording also addressed the point taken in Submission 208. While the Hearing Panel has had difficulty in other contexts with the language now recommended by Mr Bryce (recognise and provide for)¹⁴⁴, the following policies flesh out how small-scale and infill subdivision might be recognised and provided for and thus, in this context, we regard it as acceptable. We do think that the focus of the objective is on the potential of small scale and infill subdivision in urban areas and that this should be made clear. Small scale subdivision in rural areas raises different, and not necessarily positive, issues. Otherwise, we recommend that Mr Bryce's wording be accepted with only minor grammatical changes, with the result that the objective would read:

"The potential of small scale and infill subdivision in urban areas is recognised and provided for while acknowledging their design limitations."

- 337. For the reasons set out above, and given the jurisdictional limitations on our choosing any alternative rewording, we consider that this objective is the most appropriate way to achieve the purpose of the Act as it relates to small scale and infill subdivision.
- 338. Policy 27.3.2.1, as notified, read as follows:

"Acknowledge that small scale subdivision, (for example subdivision involving the creation of fewer than four allotments) and infill subdivision where the subdivision involves established buildings, might have limited opportunities to give effect to policies 27.2.2.4, 27.2.2.6 and 27.2.2.8."

- 339. There were no submissions seeking amendment to this policy and Mr Bryce recommended that the sole submission supporting it¹⁴⁵ be accepted on the basis that the policy provided clear guidance and was effective in guiding plan users as the intent of the objective. He therefore recommended that the policy be retained as notified, other than to revise the numbering of the policy cross references to reflect other recommendations.
- 340. We agree in substance with that position. As with the objective, we think that the policy is focussing on small scale subdivision in urban areas (that is the focus of the cross-referenced

¹⁴² Submission 208

¹⁴³ Submission 632: Opposed in FS1217, FS1219, FS1252, FS1275, FS1277, FS1283 and FS1316

¹⁴⁴ Refer Report 3 at Section 1.9

¹⁴⁵ Submission 691

policies). It should make that clear. The only other amendment we suggest is to clarity what "acknowledgement" means in this context. Logically, it must mean that the design limitations are accepted.

341. Accordingly, we recommend that the policy be slightly amended from Mr Bryce's recommendation to read:

"Accept that small scale subdivision in urban areas, (for example subdivision involving the creation of fewer than four allotments), and infill subdivision where the subdivision involves established buildings, might have limited opportunities to give effect to policies 27.2.2.4, 27.2.2.5 and 27.2.2.7."

342. Policy 27.2.3.2 as notified read:

"While acknowledging potential limitations, encourage small scale and infill subdivision to:

- Ensure lots are shaped and sized to allow adequate sunlight to living in outdoor spaces, and provide adequate on-site amenity and privacy;
- Where possible, locate lots so that they over-look and front road and open spaces;
- Where possible, avoid the creation of multiple rear sitesWhere buildings are constructed with the intent of a future subdivision, encourage site and development design to maintain, create and enhance positive visual coherence of the development with the surrounding neighbourhood;
- Identify and create opportunities for connections to services and facilities in the neighbourhood."
- 343. The only submissions seeking amendment of this policy sought variously *qualification* of the third bullet point to insert a practicability test¹⁴⁶ or its deletion¹⁴⁷.
- 344. Mr Bryce recommended that the substance of Submission 453 be accepted. He preferred, however, to delete all reference to *possibilities*. Mr Bryce also recommended reformatting so that, rather than setting subparagraphs as bullet points, numbered sub policies be used.
- 345. The evidence advanced by Submitter 632 did not support the relief sought on this policy and we thus have no evidential basis to consider its deletion.
- 346. We agree with Mr Bryce's preference that the policy not speak in terms of what is possible, but rather in terms of what is practicable. We also agree that alphanumeric listing sub-policies, will assist future reference to them, subject to minor reformatting for consistency. As with the objective, however, the application of the policy should be related to urban subdivision.
- 347. Accordingly, we recommend that Policy 27.2.3.2 be reworded as follows:

"While acknowledging potential limitations, encourage small scale and infill subdivision in urban areas to:

¹⁴⁶ Submission 453

¹⁴⁷ Submission 632: Opposed in FS1217, FS1219, FS1252, FS1275, FS1277, FS1283 and FS1316

- a. ensure lots are shaped and sized to allow adequate sunlight to living areas and outdoor spaces, and provide adequate on-site amenity and privacy;
- b. where possible, locate lots so that they over-look and front road and open spaces;
- c. avoid the creation of multiple rear sites, except where avoidance is not practicable;
- d. where buildings are constructed with the intent of a future subdivision, encourage site and development design to maintain, create and enhance positive visual coherence of the development with the surrounding neighbourhood;
- e. identify and create opportunities for connections to services and facilities in the neighbourhood."
- 348. Having considered the alternatives open to us, we have concluded that Policies 27.2.3.1 and 27.2.3.2 as amended above, are the most appropriate way in which to achieve Objective 27.2.3.

4.5 Objective 27.2.4 and Policies Following

- 349. Objective 27.2.4 as notified read: *"Identify, incorporate and enhance natural features and heritage"*.
- 350. A number of submissions supported this objective¹⁴⁸. One submission sought its deletion¹⁴⁹. Another submission¹⁵⁰ sought that the objective be reworded to read:

"Identify and where possible incorporate and enhance natural features and heritage values within subdivision design."

- 351. Mr Bryce recommended rejection of the submission seeking deletion of this objective, pointing to strategic objectives seeking to protect heritage values¹⁵¹. Mr Bryce, however, thought elements of the relief sought in Submission 806 should be accepted to refer to heritage values and to reference subdivision design and that the term "*natural features*" be clarified so as to remove the potential that it might be seen as restricted to ONFs. Mr Bryce noted in this regard that the policies seeking to achieve this objective focussed, among other things, on biodiversity values. Mr Bryce also recommended that the objective be restructured to be expressed as an outcome rather than a course of action.
- 352. Mr Bryce did not specifically discuss the request in Submission 806 that the objective be qualified by a reference to what is possible. We do not consider that the outcome sought needs to be softened in the manner suggested. While it is obviously correct that subdivision design cannot enhance, for instance, natural features in all cases, it does not mean that that should not be the aspiration of the PDP. It is for the policies to provide a more nuanced course of action.
- 353. Accordingly, we agree with Mr Bryce's recommendations with the result that Objective 27.2.4 would be revised to read:

"Natural features, indigenous biodiversity and heritage values are identified, incorporated and enhanced within subdivision design."

¹⁴⁸ Submissions 117, 339, 426 and 706: Opposed in FS1162

¹⁴⁹ Submission 632: Opposed in FS1217, FS1219, FS1252, FS1275, FS1277, FS1283 and FS1316

¹⁵⁰ Submission 806

¹⁵¹ Refer recommended Objective 3.2.3.2

- 354. We consider that this objective is the most appropriate way to achieve the purpose of the Act in this context having regard to the strategic objectives we have recommended in Chapter 3 and the alternatives available to us.
- 355. Policy 27.2.4.1 as notified read:

"Enhance biodiversity, riparian and amenity values by incorporating existing and planned waterways and vegetation into the design of subdivision, transport corridors and open spaces."

356. Submissions seeking substantive amendment to this policy included a request that it commence *"where possible and practical enhance...."*¹⁵², seeking that the words *"and protecting"* be added¹⁵³, and seeking its amendment to read:

*"Incorporate existing and planned waterways and vegetation into the design of subdivision, transport corridors and open spaces, as a means of mitigating effects and where possible enhancing biodiversity, riparian and amenity values."*¹⁵⁴

- 357. Mr Bryce did not recommend acceptance of a policy seeking to soften the focus on enhancement of relevant values. Addressing Submission 453 specifically, he felt that the relief sought would weaken the intent of the policy which, in his view, responded to the outcomes of the strategic directions in Chapter 3 and was consistent with sections 6(a) and 7(c) of the Act.
- 358. By the same token, however, Mr Bryce did not recommend acceptance of Submission 809 since that would be going further than the notified objective that the policy seeks to achieve.
- 359. While we understand and agree with Mr Bryce's reasoning, in principle, we do not consider that he has addressed the fundamental issue posed by Submissions 453 and 806, namely that it will not always be possible to achieve enhancement of biodiversity, riparian and amenity values through subdivision design. Removal of existing vegetation may also, in some cases, be desirable as a means to enhance biodiversity values given that that term will encompass everything from pristine indigenous bush to wilding pines and gorse. Similarly, if an existing waterway is low in natural values, its incorporation into subdivision design may not be desirable.
- 360. The qualifications suggested in Submissions 806 (*"where possible"*) and 453 (*"where possible and* practical") go too far, however, and, as Mr Bryce notes, would weaken the intent of the policy.
- 361. To address these points, we recommend that the policy be revised to read:

"Incorporate existing and planned waterways and vegetation into the design of subdivision, transport corridors and open spaces where that will maintain or enhance biodiversity, riparian and amenity values."

362. Policy 27.2.4.2 as notified, read:

¹⁵² Submission 453

¹⁵³ Submission 809: Opposed in FS1097

¹⁵⁴ Submission 806

"Ensure that subdivision and changes to the use of land that results from subdivision do not reduce the values of heritage items and protected features scheduled or identified in the District Plan."

- 363. Submissions on this policy either supported it¹⁵⁵ or sought its deletion¹⁵⁶.
- 364. Mr Bryce noted the direct connection between the policy and the notified objective and accordingly recommended that the policy remain in its existing form.
- 365. We agree that the policy responds directly to the objective and should be retained. Consequent on the Hearing Panel's recommendations in relation to management of heritage values¹⁵⁷ we recommend minor changes to be consistent with the recommended form of Chapter 26, as follows:

"Ensure that subdivision and changes to the use of land that result from subdivision do not reduce the values of heritage features and other protected items scheduled or identified in the District Plan."

366. Policy 27.2.4.3 as notified read:

"The Council will support subdivision design that includes the joint use of stormwater and flood management networks with open spaces and pedestrian/cycling transport corridors and recreational opportunities where these opportunities arise."

- 367. Submissions on this policy ranged between support for it in its current form¹⁵⁸, its deletion¹⁵⁹, its amendment to address situations where joint use may not be appropriate because of resulting adverse effects on the environment¹⁶⁰, and amendment to remove the focus on the Council's actions, substituting "*encourage*" at the front of the policy¹⁶¹.
- 368. Mr Bryce supported the policy direction of this policy, but recommended that it be relocated to fall under Objective 27.2.5. Given that that objective relates to infrastructure and services, including stormwater and flood management, we agree. We will return to the point in that context. Accordingly, we accept Mr Bryce's recommendation and recommend that the policy should be deleted from section 27.2.4.
- 369. Policy 27.2.4.4 as notified read:

"Encourage the protection of heritage and archaeological sites, and avoid the unacceptable loss of archaeological sites."

370. Submissions on this policy either sought its deletion¹⁶² or clarification of what "*unacceptable loss*" means¹⁶³.

¹⁵⁵ Submissions 339, 706: Opposed in FS1162

¹⁵⁶ Submission 632: Opposed in FS1217, FS1219, FS1252, FS1275, FS1277, FS1283 and FS1316

¹⁵⁷ See Section 6.5 of Report 4

¹⁵⁸ Submissions 339 and 706: Opposed in FS1162

¹⁵⁹ Submission 632: Opposed in FS1217, FS1219, FS1252, FS1275, FS1277, FS1283 and FS1316

¹⁶⁰ Submission 117 – noting that the Summary of Submissions did not correctly record the relief sought in this submission.

¹⁶¹ Submission 806

¹⁶² Submission 632: Opposed in FS1217, FS1219, FS1252, FS1275, FS1277, FS1283 and FS1316

¹⁶³ Submission 806

- 371. Mr Bryce recommended that this policy be retained in his Section 42A Report while agreeing with Submission 806 that the term "*unacceptable loss*" was not easily defined. Mr Bryce drew attention, in particular, to the strength of the intention underlying the policy. When we discussed the point with him, he accepted that the term is problematic, but frankly acknowledged that he was having difficulty identifying an alternative form of words that was suitable. When he returned to the point in reply, Mr Bryce drew on the Council staff reply on Chapter 26 suggesting that the term "*unacceptable*" should be deleted and the policy amended to focus on avoidance in the first instance, and to mitigation proportionate to the level of significance of the feature where avoidance cannot reasonably be amended.
- 372. Mr Bryce also suggested that the opening words of the policy should be "*provide for*" rather than "*encourage*" on the basis that this would better align with the provisions of the Act.
- 373. While Mr Bryce's suggested amendment to this policy does indeed provide the clarification which Submission 806 sought, we have a degree of unease regarding the extent to which this policy will have moved if we accept Mr Bryce's recommendation on that relatively slender jurisdictional base. We note that Submission 806 suggested (in the reasons for the relief sought) that regard should be had to the relative significance of the archaeological site when determining what loss is unacceptable, but Mr Bryce suggests moving that concept some distance. We are also concerned about the proposed amendment to the start of the policy which would make it more restrictive without any submission having sought that end result.
- 374. Standing back from these concerns, we note that there is significant duplication between this policy and the notified Policies 27.2.4.2 (addressing retention of the values of heritage features) and 27.2.4.6 (regarding protection of archaeological sites). We have come to the view that rather than attempt to massage an unsatisfactory policy with limited assistance from submissions suggesting viable alternatives, the better course is to delete this policy and rely on the other policies just noted to address heritage and archaeological aspects of the relevant objective. We therefore recommend that notified Policy 27.2.4.4 be deleted (i.e. that Submission 632 be accepted).
- 375. Policy 27.2.4.5 as notified read:

"Ensure opportunity for the input of the applicable agencies where the subdivision and resulting development could modify or destroy any archaeological sites."

- 376. The only submissions on this policy¹⁶⁴ sought its deletion.
- 377. Mr Bryce recommended that those submissions be accepted on the basis that the policy simply duplicates a process already entrenched in the Act and in other legislation. In particular, in his view, the Act would replicate the statutory requirements under the Heritage New Zealand Pouhere Taonga Act 2014.
- 378. We agree with Mr Bryce's reasoning. As he notes, the proposed rules of Chapter 27 provide for consideration whether Heritage New Zealand is an affected party in any given case. Heritage New Zealand exercises control over modification or destruction of archaeological sites under its own Act and we do not think it is necessary to provide for its involvement in a policy of this kind. We also note that Heritage New Zealand was not among the further submitters opposing deletion of this policy.

¹⁶⁴ Submissions 632 and 806: Opposed in FS1217, FS1219, FS1252, FS1275, FS1277, FS1283 and FS1316

- 379. We therefore recommend deletion of notified Policy 27.2.4.5.
- 380. Policy 27.2.4.6 as notified, read:

"Encourage subdivision design to protect and incorporate archaeological sites or cultural features, recognising these features can contribute to and create a sense of place. Where applicable, have regard to Maori culture and traditions in relation to ancestral lands, water, sites, wahi tapu and other taonga."

- 381. One submission sought deletion of this policy¹⁶⁵. Another submission sought its amendment to refer to protection of archaeological sites or cultural features where possible¹⁶⁶.
- 382. Mr Bryce did not recommend acceptance of either submission. In his view, the notified policy is effective in implementing the outcomes of the relevant objective. As regards the amendments sought in Submission 806, Mr Bryce suggested to us that they did not adequately respond to sections 6(e) and 6(f) of the Act.
- 383. We agree with Mr Bryce's reasoning, while noting that he might also have drawn support for his position from the Proposed RPS. Given our recommendation, as above, that notified Policy 27.2.4.4 be deleted, it is important that the provision for protection of archaeological sites and cultural features in Policy 27.2.4.6 be retained. Indeed, were there jurisdiction to consider it, the provisions noted by Mr Bryce, along with the Proposed RPS, would have justified, if anything, a more directive policy stance. As regards the specific concern expressed in Submission 806 that provision for cultural features is problematic if they are not clearly identified, we understand this will be addressed in a subsequent stage of the District Plan review process.
- 384. Accordingly, we recommend that notified Policy 27.2.4.6 be retained unamended, other than to renumber it 27.2.4.3.
- 385. Notified Policy 27.2.4.7 read:

"Encourage initiatives to protect and enhance landscape, vegetation and indigenous biodiversity by having regard to:

- a. Whether any landscape features or vegetation are of a sufficient value that they should be retained and the proposed means of protection;
- b. Where a reserve is to be set aside to provide protection to vegetation and landscape features, whether the value of the land so reserved should be off-set against the development contribution to be paid for open space and recreation purposes."
- 386. Submissions seeking change to this policy sought amendment to the wording of the second bullet point to make offsetting more certain¹⁶⁷, amendment to the second bullet point to

¹⁶⁵ Submission 632: Opposed in FS1217, FS1219, FS1252, FS1275, FS1277, FS1283 and FS1316

¹⁶⁶ Submission 806

¹⁶⁷ Submission 453

express it in a slightly different way¹⁶⁸ and extension of the policy to encourage initiatives for provision of public access to natural features and heritage¹⁶⁹.

- 387. Mr Bryce did not support any of the suggested changes on the basis that none of them would make the notified policy any more effective.
- 388. We agree with that recommendation. The development contribution is imposed under the Local Government Act. Accordingly, it would be inappropriate for a policy in the PDP to purport to constrain how it should operate. Like Mr Bryce, we are unconvinced that the wording amendments suggested in Submission 809 improve the policy. Lastly, submitter 806 provided no evidence that would provide us with a basis for accepting the extent of the proposed extension to the policy.
- 389. In summary, we therefore recommend that notified Policy 27.2.4.7 be retained unamended other than to renumber it 27.2.4.4 and to convert the bullet points of the notified version to alphanumeric sub-paragraphs, together with minor reformatting.
- 390. Lastly under Objective 27.2.4, the Council's corporate submission¹⁷⁰ sought inclusion of a new policy to support the objective that would read:

"Ensure that new subdivision and developments recognise, incorporate and where appropriate, enhance existing established protected vegetation and where practicable ensure that this activity does not adversely impact on protected vegetation."

- 391. The suggested new policy is opposed on the basis that it is unnecessary.
- 392. In his Section 42A Report, Mr Bryce recommended acceptance of an amended version of the suggested new policy deleting the final clause commencing *"and where practicable"*. In Mr Bryce's view, such a policy would better give effect to what was the notified section 3.2.4 goal (and is now recommended Objective 3.2.4).
- 393. When we discussed the point with him, we expressed some concern that the policy lacked guidance as to the criteria for determining appropriateness. Mr Bryce agreed that this was a gap in the proposed wording. In his reply evidence, Mr Bryce recommended deleting the term *"where appropriate"*, substituting a reference to *"suitable measures to enhance existing established protected indigenous vegetation"* and inserting further guidance as to what suitable measures might include such things as protective fencing, destocking, removal of existing wilding species and invasive weeds or active ecological restoration.
- 394. Mr Bryce's suggested addition to the policy rather tended to miss the point we were making, namely that the policy needed to identify when it would be appropriate to require enhancement measures.
- 395. Mr Bryce's suggested addition also takes the policy a significant distance further than the relief proposed in Submission 809.
- 396. Stepping back from the detail, Mr Bryce did not explain to us why, if indigenous vegetation was already protected, it was necessary to ensure its enhancement in this context. It seems

¹⁶⁸ Submission 809

¹⁶⁹ Submission 806

¹⁷⁰ Submission 809: Opposed in FS1097

to us that these matters are better addressed in the policies establishing the protection of indigenous vegetation.

- 397. In summary, we do not agree that this policy, or some amendment thereof is the most appropriate way in which to achieve Objective 27.2.4. Accordingly, we do not recommend its inclusion.
- 398. Having reviewed the four policies we have recommended as above, we consider that collectively, having regard to the alternatives open to us, they represent the most appropriate way to achieve Objective 27.2.4.

4.6 Objective 27.2.5 and Policies Following

399. Notified Objective 27.2.5 read:

"Require infrastructure and services are provided to lots and developments in anticipation of the likely effects of land use activities on those lots and within overall developments."

- 400. A number of submissions supported this objective. Submissions seeking substantive change to it included those seeking its deletion¹⁷¹, a request to delete reference to likely effects¹⁷² and a request to make that deletion combined with a statement that subdivision development not adversely affect the National Grid¹⁷³.
- 401. Mr Bryce's consideration of this objective started with the observation (that we agree with) that although supposedly an objective, it does not read like an outcome statement.
- 402. In addition, given the range of policies specified in this section of Chapter 27, we do not consider that reference to likely effects of land use activities accurately captures the intention underlying this provision (as evidenced by the policies seeking to achieve it).
- 403. It follows that, like Mr Bryce, we largely accept the relief sought in Submission 635.
- 404. While we accept the need to ensure that subdivision and development that might potentially affect the National Grid needs to be managed in accordance with the NPSET 2008, this objective (or the policies under it¹⁷⁴) does not seem to be the correct vehicle for that management given that it focusses on infrastructure and services to lots and developments rather than the effects of subdivision and development. We note that Ms McLeod, giving evidence on behalf of Transpower New Zealand Ltd, agreed with Mr Bryce's recommendation that the amendments sought in Submission 805 not be accepted.
- 405. Lastly, given that provision of infrastructure and services to new lots is a key aspect of the management of subdivision and development, it would clearly not be appropriate or consistent with the purpose of the Act to delete this objective.
- 406. Ideally the objective would give some guidance as to the nature and extent of infrastructure and services provided to new subdivisions and developments, but the requirements of subdivisions are so many and varied in this regard that a concise summary of the desired outcome is a challenge. Mr Bryce did not recommend that we go down that path and none of

¹⁷¹ Submission 632: Opposed in FS1217, FS1219, FS1252, FS1275, FS1277, FS1283 and FS1316

¹⁷² Submission 635: Opposed in FS1097

¹⁷³ Submission 805

Addressing the relief sought in Submissions 635 and 805, supported in FS1211 in this regard

the submissions seeking amendment to the objective provided any suggestions that we could adopt or adapt.

407. In summary, therefore, we accept Mr Bryce's recommendation that Objective 27.2.5 should be amended to state simply:

"Infrastructure and services are provided to new subdivisions and developments."

- 408. For the reasons set out above, given the alternatives open to us, we consider this objective the most appropriate way to achieve the purpose of the Act in this context.
- 409. The first group of five policies under Objective 27.2.5 relate to transport, access and roads.
- 410. Policy 27.2.5.1 as notified read:

"Integrate subdivision roading with the existing road networks in an efficient manner that reflects expected traffic levels and the provision for safe and convenient walking and cycling."

- 411. Submissions on it variously sought its retention¹⁷⁵, and an amendment to refer to both safe and efficient integration of roading¹⁷⁶.
- 412. We note also Submission 798¹⁷⁷, requesting that in considering subdivisions and development, provisions require the inclusion of links and connections to public transport and infrastructure, not just walking and cycling linkages.
- 413. Mr Bryce recommended acceptance of the wording amendments sought in Submission 805. He noted that the relief sought in Submission 798 is provided for within Policy 27.2.5.3. Lastly, Mr Bryce recommended an amendment to refer to potential traffic levels rather than expected traffic levels – to reflect the fact that the Code of Practice states that development design *"shall ensure connectivity to properties and roads that have been developed, or that have the potential to be developed in the future."*
- 414. This recommendation prompted us to discuss with Mr Wallace how potential traffic levels might be ascertained. Mr Wallace's response was that, in his mind, it was linked to the PDP zoning, which sets out what is anticipated by the PDP.
- 415. In his reply evidence, Mr Bryce picked up on Mr Wallace's evidence and suggested a clarification be inserted to this effect.
- 416. We agree with Mr Bryce's recommendation that Submission 719 should be accepted and that Submission 798 is appropriately addressed in another policy. We do not think, however, that the suggested amendment substituting '*potential*' for '*expected*' is necessary, particularly if it implies a substantive change to the policy unsupported by a submission seeking that relief. Given Mr Wallace's clarification (which we think is helpful), the traffic levels of relevance are those that are expected into the future, having regard to the zoning of the area. We think a slight amendment is required of the suggested clarification because the PDP zoning does not itself anticipate or provide for traffic levels. Traffic levels are the result of the zone provisions being implemented. We regard this as a minor non-substantive change.

¹⁷⁵ Submission 632: Opposed in FS1217, FS1219, FS1252, FS1275, FS1277, FS1283 and FS1316

¹⁷⁶ Submission 719

¹⁷⁷ Supported in FS1097

417. In summary, therefore, we recommend that Policy 27.2.5.1 be amended to read:

"Integrate subdivision roading with the existing road networks in a safe and efficient manner that reflects expected traffic levels and the provision for safe and convenient walking and cycling.

For the purposes of this policy, reference to 'expected traffic levels' refers to those traffic levels anticipated as a result of the zoning of the area in the District Plan."

418. Notified Policy 27.2.5.2 read:

"Ensure safe and efficient pedestrian, cycle and vehicular access is provided to all lots created by subdivision and to all developments."

- 419. The only substantive change sought to this policy¹⁷⁸ would specify that access is along roads and delete reference to developments.
- 420. Mr Bryce did not recommend acceptance of the suggested changes because he did not believe that they made the policy more effective.
- 421. We agree. Safe and efficient pedestrian and cycle access to lots might not necessarily be along roads and the evidence for Submitter 632 did not explain to us why reference to developments should be deleted.
- 422. Accordingly, we recommend retention of Policy 27.2.5.2 unamended.
- 423. Policy 27.2.5.3 as notified read:

"Provide trail, walking, cycle and public transport linkages, where useful linkages can be developed."

424. The only submission seeking a material change to this policy was Submission 632, seeking its deletion¹⁷⁹. Once again, the submitter did not seek to support this position in evidence. Mr Bryce did not recommend acceptance of that submission, but he did suggest that Submission 798 noted above might appropriately be addressed by a reordering of this policy to shift reference to public transport to the front of the policy. We agree with Mr Bryce's view that with some minor grammatical amendments, the suggested revisions make the policy clearer. Accordingly, we recommend that Policy 27.2.5.3 be revised to read:

"Provide linkages to public transport networks, and to trail, walking and cycling networks, where useful linkages can be developed."

425. Policy 27.2.5.4 as notified read:

"The design of subdivision and roading networks to recognise topographical features to ensure the physical and visual effects of subdivision and roading are minimised."

¹⁷⁸ Submission 632: Opposed in FS1217, FS1219, FS1252, FS1275, FS1277, FS1283 and FS1316

¹⁷⁹ Opposed in FS1217, FS1219, FS1252, FS1275, FS1277, FS1283 and FS1316

426. The policy is the subject of two substantive submissions. The first¹⁸⁰ opposed the policy as being too open to differring interpretations. The second¹⁸¹ suggested that it be revised to read:

"Encourage the design of subdivision and roading networks to recognise and accommodate pre-existing topographical features where this will not compromise design outcomes and the efficient use of land."

- 427. Mr Bryce recommended revision of the policy to the format suggested in Submission 632, but did not accept the substantive shift from ensuring to encouraging, or the deletion of reference to minimising effects.
- 428. We agree with Mr Bryce's recommendation with only a minor grammatical change. Given the policy already focuses on minimising effects, in our view, it provides sufficient flexibility for subdividers.
- 429. In summary, therefore, we recommend that Policy 27.2.5.4 be revised to read:

"Ensure the physical and visual effects of subdivision and roading are minimised by utilising existing topographical features."

430. Policy 27.2.5.5 as notified read:

"Ensure appropriate design and amenity associated with roading, vehicle accessways, trails, walkways and cycle ways within subdivisions by having regard to:

- a. Location, alignment, gradients and pattern of roading, vehicle parking, service lanes, access to lots, trails, walkways and cycle ways, and their safety and efficiency;
- b. The number, location, provision and gradients accessways and crossings from roads to lots for vehicles, cycles and pedestrians, and their safety and efficiency;
- c. The standard of construction and formation of roads, private accessways, vehicle crossings, service lanes, walkways, cycle ways and trails;
- d. The provision and vesting of corner splays or rounding at road intersections;
- e. The provision for and standard of street lighting, having particular regard to the avoidance of upward light spill;
- *f.* The provision of appropriate tree planting within roads;
- g. Any requirements for widening, formation or upgrading of existing roads;
- *h.* Any provisions relating to access for future subdivision on adjoining land;
- i. The provision of public transport routes and bus shelters."
- 431. Submissions on this policy seeking changes to it sought variously:
 - a. Consideration be given in subdivision design to other species¹⁸²;
 - b. Amendment to require old and replacement lighting to be downward facing using energy efficient lightbulbs¹⁸³;
 - c. Amendment of the final bullet point to add a cross reference to Council transport strategies¹⁸⁴;

¹⁸⁰ Submission 453

¹⁸¹ Submission 632: Opposed in FS1217, FS1219, FS1252, FS1275, FS1277, FS1283 and FS1316

¹⁸² Submission 117

¹⁸³ Submission 289

¹⁸⁴ Submission 453

- d. Deletion of the policy¹⁸⁵;
- e. Addition of reference to links and connections to public transport services and infrastructure¹⁸⁶.
- 432. Mr Bryce did not recommend additional reference to Council transport strategies, noting that the transport section of the PDP will be reviewed as part of a subsequent stage of the District Plan review process. He was also of the view that the amendment recommended to the notified Policy 27.2.5.3 would address the Otago Regional Council's submission noted above¹⁸⁷. He did, however, recommend an amendment to the final bullet point to reference linkages to public transport routes to address this submission.
- 433. As regards Submission 289, Mr Bryce was of the view that the outcome sought by the submitter is both impractical and would constitute a significant policy shift that would in turn require significantly more detailed Section 32 evaluation before adoption. Mr Bryce did, however, recommend that reference be added to siting and location of lighting and to the night sky.
- 434. Mr Bryce also drew our attention to a new policy sought in Submission 632, overlapping with and effectively amending the fifth bullet point in Policy 27.2.5.5, so that it would refer to the inter-relationship between lighting and public safety and substitute the word *'reduce'* for *'avoidance'*. Mr Bryce recommended acceptance of the former but not the latter.
- 435. Mr Bryce did not specifically address the relief sought in Submission 117. For our part, we think that Objective 27.2.4 and the recommended revisions to the policies supporting that objective already address the substance of the submission.
- 436. We largely agree with Mr Bryce's recommendations regarding the balance of submissions on the policy. So far as provision for lighting is concerned, Mr and Mrs Hughes appeared at the hearing to address their submissions on steps required to protect the District's night sky. Most of their evidence and submissions in fact related to Chapters 3 and 6 and will be considered by the Hearing Panel in that context. They supported the existing lighting provisions in Chapter 27.
- 437. We agree with Mr Bryce's view that more analysis would be required of costs and benefits before Submission 289 could be accepted in its entirety. We agree, however, that with minor grammatical amendments, reference to siting and location, and to public safety are desirable improvements to this sub-policy.
- 438. Like Mr Bryce, we do not accept the suggestion in Submission 632 that the focus should be on reduction of upward light spill. Rather, we recommend that the policy should be more effectsbased. In Report 3, the Hearing Panel has recommended that provisions related to the night sky focus on views of the night sky¹⁸⁸. We recommend a similar focus in this context.
- 439. We do not accept Mr Bryce's suggestion as to how Submission 798 might be incorporated into the ninth bullet point. The submission sought inclusion of links and connections to public transport services and infrastructure as a matter for consideration in relation to subdivision and development, not just walking and cycling linkages. For most subdivisions, it is the location

¹⁸⁵ Submission 632: Opposed in FS1217, FS1219, FS1252, FS1275, FS1277, FS1283 and FS1316

¹⁸⁶ Submission 798

¹⁸⁷ Ibid

¹⁸⁸ Report 3 at Section 8.5

of public transport routes which will determine the ability to link/connect to public transport. We recommend that that be the focus of amendment to the ninth bullet point.

- 440. Mr Bryce also recommended that reference be made to trail connections to address Submissions 625 and 671 that we have already discussed, and that the words "are provided for" are inserted to provide clarity as to how having regard to the listed matters will ensure the outcomes desired. We agree with Mr Bryce's recommendation in this regard, and with his suggested formatting change to convert the bullet points to a numbered list. We also recommend minor reformatting for consistency.
- 441. Focusing on the areas of substantive change to the policy, we therefore recommend that it read:

"Ensure appropriate design and amenity associated with roading, vehicle accessways, trails and trail connections, walkways and cycle ways within subdivisions are provided for by having regard to:...

- e. the provision for and standard of street lighting, having particular regard to siting and location, the provision for public safety, and the avoidance of upward light spill adversely affecting views of the night sky...
- *i.* the provision and location of public transport routes and bus shelters"
- 442. Before leaving access issues, we should note Submission 275 that sought a policy providing for reduced access widths in the High Density Residential Zone. Mr Bryce did not specifically address this submission and the submitter did not provide evidence to support its submission, which appeared counter-intuitive to us. Be that as it may, we do not have an evidential basis to recommend acceptance of the relief sought.
- 443. The next group of policies in this section of the chapter relate to water supply, stormwater and wastewater (referred to as the 'three waters' in Mr Wallace's evidence). The format of the policies is that Policy 27.2.5.6 deals with the three waters collectively. Then follow discrete policies on each of "water", "stormwater" and "wastewater".
- 444. Policy 27.2.5.6 as notified read:
- 445. "All new lots shall be provided with connections to a reticulated water supply, stormwater disposal and/or sewage treatment and disposal system, where such systems are available or should be provided for."
- 446. This submission is supported in one submission¹⁸⁹. A second submission¹⁹⁰ queried the position if systems aren't available, asking whose responsibility it is to provide those systems in that situation.
- 447. Mr Bryce did not recommend any change to this policy. We agree with this recommendation. The answer to the question posed in Submission 117 is that the more specific policies following address the point.
- 448. Submission 632 sought a new policy on a related point providing that when connected to Council infrastructure, capacity in the system should be ensured or necessary upgrades

¹⁸⁹ Submission 438

¹⁹⁰ Submission 117

reasonably expected to occur. Mr Bryce did not discuss it specifically, and the submitter's evidence did not address it. It seems to us, however, that the capacity of the Council's infrastructure is considered at an earlier point than subdivision. In general, land should not be zoned for development if infrastructure capacity is not available (or likely to be available) to service it. Accordingly, we do not consider the suggested policy is necessary, particularly in the absence of evidence setting out its costs and benefits.

- 449. Accordingly, we recommend that Policy 27.2.5.6 be retained unamended.
- 450. Addressing the policies specifically related to water, the first policy is 27.2.5.7 which, as notified, read:

"Ensure water supplies are of a sufficient capacity, including firefighting requirements, and of a potable standard, for the anticipated land uses on each lot or development."

- 451. The only submissions on this policy¹⁹¹ sought its retention. Mr Bryce did not recommend any change to the policy and we agree with that recommendation.
- 452. Accordingly, we recommend that Policy 27.2.5.7 be retained unamended.
- 453. Policy 27.2.5.8 as notified, read:

"Encourage the efficient and sustainable use of potable water by acknowledging that the Council's reticulated potable water supply may be restricted to provide primarily for households' living and sanitation needs and that water supply for activities such as irrigation and gardening may be expected to be obtained from other sources."

- 454. Submission 117 agreed with this policy but suggested that the rules of the PDP needed to be consistent with it ensuring, for instance, that height requirements on water collection tanks not effectively prohibit collection of rainwater.
- 455. Submission 289¹⁹² also supported the policy but suggested that existing houses could be encouraged to install water tanks.
- 456. Submission 632¹⁹³ sought the deletion of the policy.
- 457. Mr Bryce did not recommend any change to the policy. We agree. The point made in Submission 117 is relevant, but needs to be considered in the context of the rules of the PDP.
- 458. The relief sought in Submission 289 is beyond the scope of provisions addressing subdivision and development.
- 459. Lastly, Submission 632 was not supported by the evidence we heard on behalf of the submitter and we have no basis on which to recommend deletion of the policy.
- 460. Accordingly, we recommend that Policy 27.2.5.8 be retained unamended.
- 461. Policy 27.2.5.9 as notified, read:
- ¹⁹¹ Submissions 438 and 632: Opposed in FS1217, FS1219, FS1252, FS1275, FS1277, FS1283 and FS1316

¹⁹² Supported in FS1125

¹⁹³ Opposed in FS1217, FS1219, FS1252, FS1275, FS1277, FS1283 and FS1316

"Encourage initiatives to reduce water demand and water use, such as roof rain water capture and use and greywater recycling."

- 462. Submissions on it opposed the policy on the basis variously that the issue is better addressed as part of the building process rather than through controls on subdivision¹⁹⁴, sought to introduce a practicality qualification¹⁹⁵ and sought that a similar provision be applied to existing houses¹⁹⁶.
- 463. Mr Bryce did not recommend acceptance of either Submission 453 or Submission 632. Mr Bryce noted in particular that in some circumstances, particularly where subdivisions are undertaken at locations not connected to a reticulated water supply, it would be appropriate to address water conservation at the subdivision stage. He also observed that the policy seeks to encourage the outcome rather than require it. We agree with Mr Bryce. The policy enables consideration of water conservation. If it is premature or impractical in a particular case, the policy accommodates that. As with the submission made on the previous policy, the relief sought in Submission 289 does not relate to subdivision and development.
- 464. Accordingly, we recommend that Policy 27.2.5.9 be retained unamended.
- 465. Policy 27.2.5.10 as notified read:

"Ensure appropriate water supply, design and installation by having regard to:

- a. The availability, quantity, quality and security of the supply of water to the lots being created;
- b. Water supplies for firefighting purposes;
- c. The standard of water supply systems installed in subdivisions, and the adequacy of existing supply systems outside the subdivision;
- d. Any initiatives proposed to reduce water demand and water use."
- 466. Submissions on this policy consisted of a submission from New Zealand Fire Service seeking that it specifically refer to the Fire Service Code of Practice for the definition of what adequate water supplies for firefighting purposes might require¹⁹⁷ and a request that it be deleted¹⁹⁸.
- 467. Submission 632 was not supported by evidence when the submitter appeared before us and given the obvious relevance of the matters addressed in the policy to subdivision and development, we need say no more about it.
- 468. New Zealand Fire Service, however, did appear to support its submission. Ms McLeod gave evidence explaining why, in her view, it was appropriate to reference the relevant New Zealand Standard¹⁹⁹ (referred to in turn in the Fire Service Code of Practice).

¹⁹⁴ Submission 453

¹⁹⁵ Submission 632: Opposed in FS1217, FS1219, FS1252, FS1275, FS1277, FS1283 and FS1316

¹⁹⁶ Submission 289

¹⁹⁷ Submission 438: FS1097 queried the need for the suggested reference

¹⁹⁸ Submission 632: Opposed in FS1217, FS1219, FS1252, FS1275, FS1277, FS1283 and FS1316

¹⁹⁹ SNZ PAS 4509:2008

- 469. Ms McLeod drew attention to the desirability of referencing the standard to eliminate any possible confusion that might arise as a result of an existing agreement between the Council and the Fire Service Commission providing for alternatives not covered by SNZ PAS 4509:2008.
- 470. In his reply evidence, Mr Bryce remained of the view that this was not necessary, but noted that he had recommended that SNZ PAS 4509:2008 be integrated into the assessment matters supporting the redrafted rule.
- 471. We agree with Mr Bryce's recommendation on this point. We consider that it is better that the policy remain broadly expressed. SNZ PAS 4509:2008 is referenced in the Land Development and Subdivision Code of Practice. We have already discussed the desirability of generalising reference to that document and we think the same logic applies to the Standard the Fire Service seeks to include. The concerns expressed by the Fire Service are in our view adequately addressed by the more detailed provisions, including the recommended assessment matter that Mr Bryce drew our attention to.
- 472. In summary, we recommend retention of Policy 27.2.5.10 unamended, save only for reformatting the bullet pointed matters as a numbered list and decapitalising the first word in each part.
- 473. Policy 27.2.5.11, as notified, read:

"Ensure that the provision of any necessary additional infrastructure for water supply, stormwater disposal and/or sewage treatment and disposal and the upgrading of existing infrastructure is undertaken and paid for subdividers and developers in accordance with the Council's 10 Year Plan Development Contributions Policy."

- 474. Submissions addressing this policy included Submission 117 which stated, somewhat enigmatically, that the policy "*needs long-term foresight*". We are unsure what that means, and the submitter did not appear at the hearing to provide clarification.
- 475. Other submissions opposed the policy. One submitter stated that the costs it covers should be covered by development contributions²⁰⁰. Submission 632²⁰¹ simply sought its deletion.
- 476. Mr Bryce's initial response to Submission 453²⁰² was to accept that referencing the Development Contribution Policy within Policy 27.5.2.11 is not necessarily required, but he considered that the guidance the policy provided assisted with implementation of the PDP. Mr Bryce suggested, however, that specific reference to the Development Contribution Policy be deleted in his reply evidence.
- 477. We do not think that assists. If anything, it exacerbates the issue identified in Submission 453 as the implication of Policy 27.2.5.11, as amended, would be that this policy would operate separately from the Development Contribution Policy. From Mr Bryce's evidence, we do not understand that to be the intention.
- 478. We have already addressed the Development Contribution Policy in the context of Section 27.1. For the reasons set out in our discussion of the purpose of Chapter 27, we think that

²⁰⁰ Submission 453: Supported in FS1117

²⁰¹ Opposed in FS1217, FS1219, FS1252, FS1275, FS1277, FS1283 and FS1316

²⁰² Section 42A Report at 18.140

greater clarity is required that development contributions are fixed in parallel with PDP, and independently of it. Accordingly, we recommend that Policy 27.2.5.11 be deleted.

479. Turning to stormwater arrangements, notified Policy 27.2.5.12 read:

"Ensure appropriate stormwater design and management by having regard to:

- a. Recognise and encourage viable alternative design for stormwater management that minimises run-off and recognises stormwater as a resource through re-use in open space and landscape areas;
- b. The capacity of existing and proposed stormwater systems;
- c. The method, design and construction of the stormwater collection, reticulation and disposal systems, including connections to public reticulated stormwater systems;
- d. The location, scale and construction of stormwater infrastructure;
- e. The effectiveness of any methods proposed for the collection, reticulation and disposal of stormwater run-off, including the control of water-borne contaminants, litter and sediments, and the control of peak flow."
- 480. Submission 117 sought inclusion of provision in the policy to manage organic contaminants and heavy metals to mitigate adverse effects on water bodies. The submission also advocates expert design including a "treatment train" approach.
- 481. Submission 289 supported the policy but sought that stormwater collection from roads in particular be designated so that it does not run into lakes and rivers.
- 482. Submission 453 sought that the policy be qualified by the words "where possible and practical".
- 483. Mr Bryce did not recommend acceptance of Submission 453 on this point. In his view, the policy already provides for a broad range of stormwater design options.
- 484. Mr Bryce likewise did not recommend acceptance of Submission 289. In Mr Bryce's view, the engineering evidence of the Council indicated that the relief sought was not practicable. Mr Bryce, however, noted that the fifth bullet point already addressed the substance of much of the relief the submitter sought through controlling water-borne contaminants, litter and sediments. In relation to that fifth bullet point, Mr Bryce also drew our attention to the relief sought in Submission 632²⁰³ in the form of a new policy seeking that stormwater be managed *"to provide for public safety and where opportunities exist to maintain and enhance water quality"*. Mr Bryce recommended that elements of this suggested policy be incorporated into the fifth bullet point of policy 27.2.5.12 and thereby also address what is now recommended Objective 3.2.4.4.
- 485. In addition, Mr Bryce recommended an amendment to the first bullet point to correct a grammatical issue with the way the introduction of the policy moves into the specific matter covered by that bullet point.
- 486. As with other policies, Mr Bryce recommended that the bullet point matters be converted to a numbered list.

²⁰³ Opposed in FS1217, FS1219, FS1252, FS1275, FS1277, FS1283 and FS1316

- 487. We largely agree with Mr Bryce's recommendations on this policy, including his suggested reformatting in line with changes to previously policies. We think though that a further grammatical tweak is required to the first bullet point so it scans properly.
- 488. As regards to the fifth bullet point, we consider that with the amendments recommended by Mr Bryce, it goes part way to meeting the relief sought in Submission 117. That submitter did not appear to explain or support her submission and we do not think that we have an evidential basis to push this policy further towards treatment of stormwater in the absence of a proper quantification of costs and benefits, as required by section 32 of the Act.
- 489. In summary, therefore, and focussing on areas of suggested amendment, we recommend that the notified Policy 27.2.5.12 be renumbered 27.2.5.11 and amended to read:

"Ensure appropriate stormwater design and management by having regard to:

- a. any viable alternative designs for stormwater management that minimise run-off and recognise stormwater as a resource through re-use in open space and landscape areas;...
- e. the effectiveness of any methods proposed for the collection, reticulation and disposal of stormwater run-off, including opportunities to maintain and enhance water quality through the control of water-borne contaminants, litter and sediments, and the control of peak flow."
- 490. Mr Bryce recommended insertion of a revised form of Policy 27.2.4.3 at this point. We have already discussed the form of the notified policy and the submissions on it²⁰⁴.
- 491. Mr Bryce did not recommend acceptance of the submissions on Policy 27.2.4.3 although we note that his Section 42A Report addressed a different submission to that in fact made in Submission 117 on this point (due presumably to an error in the summary of submissions).
- 492. Mr Bryce did recommend an addition to the policy to qualify it by reference to the acceptability of maintenance and operation requirements to Council if assets are to be vested.
- 493. The suggested addition itself raised questions in our mind that we discussed with Mr Wallace

 seeking to ascertain what tests the Council would in fact employ to determine acceptability.
 As a result, Mr Bryce recommended a lengthy clarification be added to the policy as to the meaning of that term.
- 494. The end result, were Mr Bryce's recommendations to be accepted, would shift the policy a significant distance from where it started. Nor do we think that the additions suggested by Mr Bryce respond to the submissions on Policy 27.2.4.3.
- 495. Going back to those submissions, we agree with the suggestion in Submission 806 that the focus of the policy should not be on what the Council will or will not do. The focus should be on subdivision design, rather than the Council's actions.
- 496. We also think that Submitter 117 had a point when she observed that joint use may not always be desirable, on environmental grounds (i.e. a different point to the one Mr Bryce seeks to add). We do not think it would be helpful to add a generalised reference to appropriateness, but an effects-based test would address the point the submitter was making.

²⁰⁴ Refer paragraph 359-361 above

- 497. While we understand that Mr Bryce's suggestions reflect a concern on the part of Council that this provision might be utilised by subdividers to try and off-load residual waste land onto Council, we do not consider that the policy would commit Council to accept vesting of such land where it is not fit for purpose or would impose unreasonable costs on the Council. However, if this is a concern, we recommend that it be addressed by a variation. We do not consider that the submissions on the policy provide a proper basis for the amendments Mr Bryce recommends.
- 498. Responding to those submissions, we recommend that the relocated Policy 27.2.4.3 be renumbered 27.2.5.12 and amended to read:

"Encourage subdivision design that includes the joint use of stormwater and flood management networks with open spaces and pedestrian/cycling transport corridors and recreational opportunities where these opportunities arise and will maintain the natural character and ecological values of wetlands and waterways."

499. Turning to wastewater policies, notified policy 27.2.5.13 read:

"Treating and disposing of sewage is provided for in a manner that is consistent with maintaining public health and avoids or mitigates adverse effects on the environment."

- 500. The only submission on the policy²⁰⁵ sought amendments obviously designed to make the policy more succinct without altering its meaning. Mr Bryce recommended that the submission be accepted.
- 501. When we discussed this particular policy with Mr Bryce at the hearing, he agreed with a concern we expressed that an open-ended reference to avoiding or mitigating adverse effects might provide insufficient guidance to ensure adverse effects are minimised. Accordingly, Mr Bryce suggested in his reply evidence that the policy might explicitly state that adverse effects should be avoided in the first instance and, where this is not reasonably possible, minimised "to an extent that is proportionate to the level of significance of the effects".
- 502. While we consider Mr Bryce's suggested additions would improve the policy, given the limited ambit for amendment provided by Submission 632, we think that clarification of what the existing reference to avoiding or mitigating adverse effects should be taken to mean should more closely reflect the caselaw²⁰⁶.
- 503. In summary, we recommend that notified Policy 27.2.5.13 be renumbered 27.2.5.14 and revised to read:

"Treat and dispose of sewage in a manner that:

- a. maintains public health;
- b. avoids adverse effects on the environment in the first instance; and
- *c.* where effects on the environment cannot be reasonably avoided, mitigates those adverse effects to the extent practicable."
- 504. If the Council determines that greater certainty is required as to the level of mitigation provided under this policy, we recommend that it explore a variation to the PDP.

²⁰⁵ Submission 632: Opposed in FS1217, FS1219, FS1252, FS1275, FS1277, FS1283 and FS1316

²⁰⁶ Refer for instance *Winstone Aggregates Ltd v Papakura District Council* A049/2002

505. Notified Policy 27.2.5.14 read:

"Ensure appropriate sewage treatment and disposal by having regard to:

- The method of sewage treatment and disposal;
- The capacity of, and impacts on, the existing reticulated sewage treatment and disposal system;
- The location, capacity, construction and environmental effects of the proposed sewage treatment and disposal system."
- 506. The only submission on this policy²⁰⁷ sought its deletion. The submitter did not support this aspect of its submission in the evidence we heard (rather the contrary in fact) and Mr Bryce did not recommend any substantive change to the policy, much less its deletion. We agree.
- 507. Accordingly, we recommend that notified Policy 27.2.5.14 be renumbered 27.2.5.15 and reformatted to contain a list of numbered sub points starting in each case without a capital letter, but otherwise retained unamended.
- 508. Notified Policy 27.2.5.15 read:

"Ensure that the design and provision of any necessary infrastructure at the time of subdivision takes into account the requirements of future development on land in the vicinity."

- 509. The only submission on this policy²⁰⁸ sought an addition to state that such upgrades would be credited against development contributions.
- 510. Mr Bryce recommended the submission be rejected. We agree. Given that development contributions are assessed under the Council's Development Contribution Policy promulgated under the Local Government Act, it is inappropriate that a policy in the PDP should seek to constrain how that development contribution policy is implemented. While we understand the concern developers might have that they might be required to "over spec" the infrastructure they install for the benefit of third parties, the policy is framed in a way that prompts consideration of future needs, rather than directing any particular outcome, thereby enabling negotiation of appropriate financial arrangements between the parties.
- 511. Accordingly, we recommend that notified Policy 27.2.5.15 be retained unamended, other than by renumbering it 27.2.5.16.
- 512. The following policy, 27.2.5.16 in the notified Chapter 27, related to energy supply and telecommunications. As notified, it read:

"To ensure adequate provision is made for the supply and installation of reticulated energy, including street lighting, and communication facilities for the anticipated land uses while:

- Providing flexibility to cater for advances in telecommunication and computer media technology, particularly in remote locations;
- Ensure the method of reticulation is appropriate for the visual amenity values of the area by generally requiring services are underground;
- Have regard to the design, location and direction of lighting to avoid upward light spill, recognising the night sky is an element that contributes to the District's sense of place;

²⁰⁷ Submission 632: Opposed in FS1217, FS1219, FS1252, FS1275, FS1277, FS1283 and FS1316

²⁰⁸ Submission 453

- Generally require connections to electricity supply and telecommunication systems to the boundary of the net area of the lot, other than lots for access, roads, utilities and reserves."
- 513. This policy was supported by the telecommunication submitters. Substantive amendments were sought in Submission 635²⁰⁹ which sought to qualify the reference to underground reticulation, so it would apply *"where technically and operationally feasible"*. Submission 632²¹⁰ sought deletion of reference to underground reticulation and street lighting, along with amendments to generalise the reference to technology, soften the reference to amenity values, and shift the third bullet point into a separate policy. We have already discussed the last point, in the context of recommended Policy 27.2.5.5.
- 514. When we discussed this policy with Mr Bryce, he accepted that typically, telecommunication and electricity line services would not be undergrounded in rural environments and thus the second bullet point needed reconsideration. He also agreed with our suggestion that the range of relevant issues in deciding whether services should be undergrounded should extend to include landscape values.

These considerations prompted Mr Bryce to recommend that the second bullet point be amended to read:

"Ensure the method of reticulation is appropriate for the visual amenity and landscape values of the area by generally requiring services are underground and in the context of rural environments where this may not be practicable, infrastructure is sited in a manner that does not adversely impact upon visual amenity and landscape values of the receiving environment."

- 515. We discussed also with Mr Bryce the application of the fourth bullet point in rural environments where a residential building platform has been identified. Mr Bryce's advice was that typically in such cases, infrastructure connections would be to the building platform where there is one.
- 516. Mr Bryce also recommended specific reference be made in the fourth bullet point to services being supplied to residential building platforms.
- 517. Addressing these matters in turn, we agree that reference should be made to landscape values. We do not consider this a material change because the operative requirement (that reticulation is generally underground) is not altered, other than in the manner we are about to discuss.
- 518. We think that Mr Bryce is correct, and that some qualification of that position is required to recognise the impracticality of undergrounding telecommunication and electricity line services throughout the rural environment. Similarly, while we agree that there needs to be a limit on acceptance of over-ground utilities in the rural environment, we consider a policy of effectively no adverse impacts on visual amenity and landscape values would be too onerous given the generally high (if not outstanding) landscape values of almost the entire District. We recommend, therefore, a policy of minimising visual effects on the receiving environment.
- 519. As regards Mr Bryce's suggestion (responding constructively to the point we had raised) that the fourth bullet point extend the obligation to provide services from lot boundaries to residential building platforms (where they exist), upon reflection, we have determined that

²⁰⁹ Aurora Energy Limited

²¹⁰ Opposed in FS1217, FS1219, FS1252, FS1275, FS1277, FS1283 and FS1316

this would impose an obligation that the submissions on this policy would not justify. We remain of the view that this is a desirable amendment to Chapter 27 and thus we recommend that the Council institute a variation of Chapter 27 to insert Mr Bryce's recommended addition to the fourth bullet point reading:

"Where the subdivision provides for a residential building platform, the proposed connections to electricity supply and telecommunications systems shall be established to the residential building platform."

520. Accordingly, aside from numbering the bulleted sub-points of Policy 27.2.5.16 and starting each without a capital letter, renumbering it 27.2.5.17 and commencing the policy with the word "Ensure", the only amendments we recommend are to shift the third bullet point into Policy 27.2.5.5, amended as outlined above, and to amend the second sub-point so that it would read:

"ensure the method of reticulation is appropriate for the visual amenity and landscape values of the area by generally requiring services are underground and in the context of rural environments where this may not be practicable, infrastructure is sited in a manner that minimises adverse visual effects on the receiving environment."

521. The final two policies in this section of the PDP relate to easements. The first, notified Policy 27.2.5.17, read:

"Ensure that services, shared access and public access is identified and managed by the appropriate easement provisions."

522. The second, notified Policy 27.2.5.18, read:

"Ensure that easements are of an appropriate size, location and length for the intended use."

- 523. One submission²¹¹ sought that both policies be deleted. Another submission²¹² sought that they be retained. Mr Bryce recommended their retention because they give effect to the direction of notified Objective 27.2.5 by ensuring easements are provided and are of an appropriate size, location and length.
- 524. We agree with Mr Bryce's recommendation. We also agree with his suggestion (responding to a question we had) that the second policy might be amended to clarify its effect by adding *"of both the land and easement"* on the end. We do not regard that as a substantive change.
- 525. Accordingly, we recommend that notified Policies 27.2.5.17 and 27.2.5.18 be amended as above and renumbered to align with recommended changes above, but otherwise retained.
- 526. Having considered all of the policies recommended (27.2.5.1-18 inclusive), we consider that collectively they are the most appropriate way to achieve Objective 27.2.5 given the alternatives available to us.
- 4.7 Objective 27.2.6 and Policies Following
- 527. Objective 27.2.6 as notified, read:

²¹¹ Submission 632: Opposed in FS1217, FS1219, FS1252, FS1275, FS1277, FS1283 and FS1316

²¹² Submission 635

"Cost of services to be met by subdividers."

528. It needs to be read together with the two supporting policies, the first of which (27.2.6.1) read:

"Require subdividers and developers to meet the costs of the provision of new services or the extension or upgrading of existing services (including head works), that are attributable to the effects of the subdivision or development, including where applicable:

- Roading, walkways and cycling trails;
- Water supply;
- Sewage collection, treatment and disposal;
- Stormwater collection, treatment and disposal;
- Trade waste disposal;
- Provision of energy;
- Provision of telecommunications and computer media;
- Provision of reserves and reserve improvements."
- 529. The second policy (27.2.6.2) read:

"Contributions will be in accordance with the Council's 10 Year Plan Development Contributions Policy."

- 530. Submission 632²¹³ sought that the objective and both policies be deleted. Submission 285 sought to qualify the objective so that the obligation on developers and subdividers would only arise when existing services were up to standard. Submission 600²¹⁴ supported the objective. Submission 719 supported both the objective and the first policy. Submission 632 sought in the alternative to amend Policy 27.2.6.2 to emphasise that development contributions were managed through the Local Government Act.
- 531. Mr Bryce recommended amendments to the policies to shift reference to the Development Contribution Policy into the start of Policy 27.2.6.1, delete the existing Policy 27.2.6.2 but otherwise to retain the objective and first policy.
- 532. His reasoning was that these provisions assist in making PDP users aware of the need for development contributions and that upgrading of existing infrastructure is a consequence of subdivision development activity.
- 533. We disagree. The Development Contribution Policy operates under the Local Government Act in parallel with the PDP. As we have discussed in the context of other policies referring to development contributions, retaining provisions purporting to direct when and how development contributions will be collected blurs that distinction and creates the possibility that those provisions might be read as creating an independent right to levy financial contributions.
- 534. Mr Bryce's explanation of the utility of the existing Objective 27.2.6 and the related policies suggested to us that their sole function is to operate as advice notes rather than objectives and policies.

²¹³ Opposed in FS1217, FS1219, FS1252, FS1275, FS1277, FS1283 and FS1316

²¹⁴ Supported in FS1209; Opposed in FS1034

535. Given our recommendation that Section 27.1 be amended to cross reference the Development Contribution Policy and emphasise the need for subdivision applicants to be aware of it, and the existence of a separate provision (notified section 27.12) providing further clarification of the position, we consider that this objective and the related policies serve no useful purpose. We recommend that they be deleted.

4.8 Objective 27.2.7 and Policies Following

536. Notified objection 27.2.7 read:

"Create esplanades where opportunities arise."

- 537. One submission sought its deletion²¹⁵. Two submissions²¹⁶ supported the objective.
- 538. Mr Bryce did not support the deletion of the objective. In his view, it provided guidance on a relevant matter identified in sections 229 and 230 of the Act as to the purpose and meaning of Esplanade Reserves and Strips.
- 539. We agree in principle with Mr Bryce, but consider that the objective needs to be reframed. Starting with a verb, it expresses a course of action rather than an outcome. Accordingly, we recommend that the objective be renumbered 27.2.6 and amended to read:

"Esplanades created where opportunities arise."

- 540. We do not regard this as a substantive change. We consider the amended objective to be the most appropriate way to achieve the purpose of the Act as it relates to provision of esplanade reserves and strips.
- 541. Policy 27.2.7.1 as notified read:

"Create esplanades reserves or strips where opportunities exist, particularly where the subdivision is of large-scale or has an impact on the District's landscape. In particular, Council will encourage esplanades where they:

- are important for public access or recreation, would link with existing or planned trails, walkways or cycles ways, or would create an opportunity for public access; have high actual or potential value with regard to the maintenance of indigenous biodiversity;
- comprise significant indigenous vegetation or significant habitats of indigenous fauna;
- are considered to comprise an integral part of an outstanding natural feature or landscape;
- would benefit from protection, in order to safeguard the life supporting capacity of the adjacent lake and river;
- would not put an inappropriate burden on the Council, in terms of future maintenance costs or issues related to natural hazards affecting the land."
- 542. The only submission seeking substantive change to this policy²¹⁷ sought that it be significantly shortened to read:

"Create esplanades reserves or strips where they would provide nature conservation, natural character, natural hazard mitigation, infrastructural or recreational benefits."

²¹⁵ Submission 632: Opposed in FS1217, FS1219, FS1252, FS1275, FS1277, FS1283 and FS1316

²¹⁶ Submissions 373 and 378: Opposed in FS1049, FS1095 and FS1347

²¹⁷ Submission 632: Opposed in FS1217, FS1219, FS1252, FS1275, FS1277, FS1283 and FS1316

- 543. Mr Bryce recommended to us that Submission 632 be accepted in part he thought that the amendments proposed made the broad policy clearer, but recommended that the six subpoints be retained as providing greater guidance.
- 544. We agree with Mr Bryce's recommendation. We think that the sub-points in the notified policy contained important signposts as to when esplanade reserves or strips should be a priority, or alternatively where, notwithstanding other benefits, there is good reason that they not be created. We therefore recommend that Policy 27.2.7.1 be renumbered 27.2.6.1, but otherwise largely be revised as recommended by Mr Bryce. The only additional amendments we propose are minor grammatical changes. The revised policy would therefore read:

"Create esplanade reserves or strips where they would provide nature conservation, natural character, natural hazard mitigation, infrastructural or recreational benefits. In particular, Council will encourage esplanades where they:

- a. are important for public access or recreation, would link with existing or planned trails, walkways or cycles ways, or would create an opportunity for public access;
- b. have high actual or potential value with regard to the maintenance of indigenous biodiversity;
- c. comprise significant indigenous vegetation or significant habitats and indigenous fauna;
- d. are considered to comprise an integral part of an outstanding natural feature or outstanding natural landscape;
- e. would benefit from protection, in order to safeguard the life supporting capacity of the adjacent lake or river;
- *f.* would not put an inappropriate burden on the Council, in terms of future maintenance costs or issues related to natural hazards affecting the land."
- 545. When we discussed esplanade reserves and strips with Mr Bryce, we identified that there appeared to be a gap in the policy coverage providing guidance as to the circumstances where an esplanade reserve or strip would otherwise be required under section 230 of the Act and a waiver is sought either to reduce the width of an esplanade reserve or to avoid the requirement to create an esplanade reserve or strip at all. Mr Bryce accepted that this was an apparent vacuum in the policies and undertook to cover the point in reply.
- 546. In his reply evidence, Mr Bryce suggested a new policy which would address these matters worded as follows:

"Avoid reducing the width of esplanade reserves or strips, or the waiving of the requirement to provide an esplanade reserve or strip, except where the following apply:

- a. Safe public access and recreational use is already possible and can be maintained for the future;
- b. It can be demonstrated that a full width esplanade reserve or strip is not required to maintain the natural functioning of adjoining rivers or lakes;
- c. A reduced width in certain locations can be offset by an increase in width and other locations or areas, which would result in a positive public benefit in terms of access and recreation."
- 547. We have no issues with the form of the suggested new policy. We think it would be a desirable change to the notified Chapter 27 that would fill an evident policy gap.
- 548. However, we cannot identify any submission which would provide jurisdiction for making this change. In the Chair's 22 May 2017 Minute, this was identified as a point that would merit the

Council addressing by way of variation. The Chair's Minute also suggested that such a variation may also usefully provide guidance as to when the Council would prefer an esplanade strip as opposed to an esplanade reserve and identify the considerations that would come into play if a large lot were the subject of a subdivision.

549. Notified Policy 27.2.7.2 read:

"To use opportunities through the subdivision process to improve the level of protection for the natural character and nature conservation values of lakes and rivers, as provided for in section 230 of the Resource Management Act 1991."

- 550. The sole submission on this policy seeking change to it was that of submitter 632 proposing its deletion²¹⁸.
- 551. Mr Bryce did not recommend acceptance of that submission. His opinion was that the policy responded to matters raised under section 229-230 of the Act and therefore should be retained.
- 552. Given that the evidence for submitter 632 did not support the submission on this point, we have no basis to disagree with Mr Bryce. Accordingly, we recommend that notified Policy 27.2.7.2 be renumbered 27.2.6.2, but otherwise retained unamended, save only for minor grammatical changes (to delete the word "To" at the start of the policy and to refer to protection "of" the natural character and nature conservation values of lakes and rivers) and the substitute reference to "the Act".
- 553. Considering our recommended policies 27.2.6.1 and 27.2.6.2 collectively, we consider that these policies are the most appropriate means to achieve our recommended Objective 27.2.6 given the alternatives available to us.

4.9 Objective 27.2.8 and Policies Following

554. Notified Objective 27.2.8 read:

"Facilitate boundary adjustments, cross-lease and unit title subdivision, and where appropriate, provide exemptions from the requirement of esplanade reserves."

- 555. Submissions on this objective variously supported in its current form²¹⁹ sought that the reference to exemptions for esplanade reserves be deleted²²⁰, sought recognition that boundary adjustments do not create a demand for services and should be treated as controlled activities²²¹, and sought the deletion of the objective²²².
- 556. Mr Bryce recommended acceptance of Submission 383 on the basis that the objective as notified reads more like a policy than an outcome statement. As such, in his view, it needed to be recast focussing on the outcome, which is provision for boundary adjustments, cross leases and unit title subdivisions. We agree with that approach.

²¹⁸ Opposed in FS1217, FS1219, FS1252, FS1275, FS1277, FS1283 and FS1316

²¹⁹ Submission 370

²²⁰ Submission 383

²²¹ Submission 806

²²² Submission 632: Opposed in FS1217, FS1219, FS1252, FS1275, FS1277, FS1283 and FS1316

- 557. We do not support deletion of the objective which would then provide no policy support for a more favourable rule framework than might otherwise be the case. As will be seen in due course, we support recognising the characteristics of boundary adjustments, cross leases and unit titles as either creating few or no environmental impacts (or demand for services as Submission 806 identified) or as facilitating urban development within urban areas, and thereby assisting achievement of the strategic objectives of the Plan. For the same reason, we agree with Mr Bryce's proposed rejection of Submission 632 on this point.
- 558. In summary, therefore, we recommend that notified Objective 27.2.8 be renumbered 27.2.7 and revised to read:

"Boundary adjustments, cross-lease and unit title subdivisions are provided for."

- 559. We consider that this objective is the most appropriate way to achieve the purpose of the Act in this context, given the alternatives available to us.
- 560. Policy 27.2.8.1 as notified read:

"Enable minor cross-lease and unit title subdivision of existing units without the need to obtain resource consent where there is no potential for adverse effects associated with a change in boundary location."

- 561. The only submission specifically on this policy²²³ sought its retention.
- 562. Mr Bryce, however, recommended an additional sentence be added to the policy noting that the intention is not to enable subdivision of approved residential building platforms in Rural and Rural Lifestyle Zones by this means. We support that clarification as an aspect of the general point discussed earlier regarding the need to be clear when policies apply only in urban environments. This is an example of an urban-focused policy. However, we think the point could be made rather more succinctly.
- 563. We also recommend a minor amendment to the notified version of Policy 27.2.8.1 to delete the word '*minor*'. We think that is unnecessary given the policy requirement that there be no potential for adverse effects.
- 564. In summary, therefore, we recommend that Policy 27.2.8.1 be renumbered 27.2.7.1 and revised to read:

"Enable cross-lease and unit title subdivision of existing units in urban areas without the need to obtain resource consent where there is no potential for adverse effects associated with the change in boundary location."

565. Policy 27.2.8.2 as notified, read:

"Ensure boundary adjustment, cross-lease and unit title subdivisions are appropriate with regard to:

- a. The location of the proposed boundary;
- b. In rural areas, the location of boundaries with regard to approved residential building platforms, existing buildings, and vegetation patterns and existing or proposed accesses;
- c. Boundary treatment;

²²³ Submission 632: Opposed in FS1217, FS1219, FS1252, FS1275, FS1277, FS1283 and FS1316

- d. Easements for access and services."
- 566. The only submission that sought amendment to this policy²²⁴ focused on the fourth bullet point, seeking that it be altered to read:

"The location of existing or proposed accesses and easements for access and services."

- 567. Mr Bryce recommended acceptance of that submission on the basis that the second bullet point already refers to existing or proposed accesses and amendment to the fourth bullet point would provide more effective linkage between the two.
- 568. While we agree there is merit in referring to both existing and proposed accesses in the fourth bullet point (because the second bullet point is limited to rural areas), we think the point might be made more simply. We also think it would be a mistake to limit consideration just to the location. Unlike fee simple titles, easements depend for their efficacy on the extent of the rights created by the easement. The existing wording would already cover that and so, if it is expanded to specifically include reference to location, we consider that specific reference to the terms of any easements (or other arrangements for that matter) is also required.
- 569. In summary, we recommend that the policy be renumbered 27.2.7.2, the list converted to numbered sub-points with the first word in lower case (consistent with our recommendations regarding the formatting of other policies) and the fourth sub-point be amended to read: *"the location and terms of existing or proposed easements or other arrangements for access and services."*
- 570. Mr Bryce also suggested addition of a further policy under this heading relating to unit title, strata title or cross lease subdivisions of existing approved buildings with land use consents permitting multi-unit commercial or residential development including visitor accommodation development.
- 571. This suggested new policy was discussed in Mr Bryce's reply evidence²²⁵. This is a point we queried Mr Bryce about when he appeared at the hearing. As Mr Bryce noted, putting aside 'minor' cross-lease and unit title subdivisions addressed in (now) Policy 27.2.7.1, only renumbered Policy 27.2.7.2 provides any specific reference to unit title subdivision and even then, the policy is weighted towards boundary adjustments. While we agree with Mr Bryce's view that unit title and cross-lease subdivisions are an important method for enabling the further intensification of urban areas provided for in the Plan's strategic objectives, we do not think that there is jurisdiction to recommend addressing this shortcoming through a new policy. Certainly, we have not identified a submission which would provide such jurisdiction and Mr Bryce's reply evidence suggests that there is no submission seeking a stand-alone policy of this kind.
- 572. This is another area where the Chair suggested in his 22 May 2017 Minute that a variation is warranted to correct a shortcoming in the notified PDP provisions.
- 573. During the course of the hearing, we discussed with the Council's representatives the absence of a policy framework for Structure Plans. This was discussed in Mr Bryce's reply evidence at section 9. Mr Bryce considered specifically the desirability of greater certainty as to what a structure plan is and what a structure plan must include in order to receive the benefit of

²²⁴ Submission 719

²²⁵ At paragraph 2.5

controlled subdivision activity status (as sought in the legal submissions of Ms Baker-Galloway).

- 574. Mr Bryce's evidence was that no submissions specifically sought introduction of a policy framework and definition to support the application of structure plans. Accordingly, while he supported the idea that policies might provide for structure plans, his conclusion was that there was no scope to do so in the current process.
- 575. We agree with that conclusion²²⁶. Accordingly, this also was included in the Chair's 22 May 2017 Minute, so that the detailed provisions of Chapter 27 that depend on the existence of structure plans might sit within an appropriate policy framework.
- 576. We consider the recommended policies as above are collectively the most appropriate way to achieve recommended objective 27.2.7, given the alternatives available to us.
- 577. Before leaving our discussion of the district-wide objectives and policies, we should note submission 238²²⁷ that sought a new objective be inserted: *"Discourage subdivision adjacent to Urban Growth Boundaries"*.
- 578. Mr Bryce recommended rejection of the submission on the basis that the underlying point is already suitably addressed in Chapters 3 and 4. We agree. Given the coverage at a higher level, we see no value in an additional objective overlapping, but not identical to the provisions recommended in Chapters 3 and 4, particularly given that it would be unsupported by any policy in Chapter 27.

5. SECTION 27.7 - LOCATION–SPECIFIC OBJECTIVES AND POLICIES

5.1 General

- 579. We have already noted the general submissions seeking reconfiguration of Chapter 27, among other things, to shift the location-specific objectives and policies forward in Chapter 27 so that they follow the general objectives and policies. As above, we agree with Mr Bryce's recommendation that this reconfiguration would assist the clarity of the chapter and bring into line with other chapters of the PDP.
- 580. As Mr Bryce noted²²⁸, what was section 27.7 contained location-specific objectives, policies "and provisions". The provisions in question either explicitly set out matters of discretion or identified relevant matters to be taken into account examples are notified Sections 27.7.3, 27.7.6.1, 27.7.7.4, 27.7.14.2, 27.7.18.1 and 27.7.20. We agree with Mr Bryce's observation that it is difficult to determine whether these are policies or rules, and like him, we consider that they are generally better shifted into a new table of location-specific provisions as part of the reconfiguration responding to the submissions on the point, in order to remove any uncertainty as to their purpose and status. We recommend revision of Chapter 27 accordingly.
- 581. Looking generally at the location-specific objectives and policies that remain, having shifted the text (including the section heading and introductory words that precede notified Objective 27.7.1) into a new Section 27.3, we consider that some further reformatting would assist the clarity of the PDP for the reader. Accordingly, rather than the subject matter being stated

²²⁶ While noting that later in this report, we recommend a limited definition of Structure Plans to remove the need to refer in each case to the entire range of documents serving the same purpose.

²²⁷ Opposed in FS1107, FS1157, FS1226, FS1234, FS1239, FS1241, FS1242, FS1248 and FS1249

²²⁸ Section 48A Report at 22.6

within the body of the objective, we recommend that in each case this be a heading that precedes the relevant objective and policies. Our recommended revised Chapter 27 shows this change, which we do not regard as substantive in nature.

5.2 Objectives 27.7.1 and 27.7.2, and Policies Following those objectives

- 582. Turning to the text of the objectives and policies, many were not the subject of submission and there is no aspect that we need to consider further. We propose, therefore, to address the location-specific objectives and policies on an exceptions basis.
- 583. Accordingly, the first provision that we need to mention is notified Objective 27.7.1 (renumbered 27.3.1) which relates to Peninsula Bay. Although Mr Bryce did not recommend any substantive amendments to it²²⁹, we consider that some rewording is required to more clearly express it as an outcome, that is to say as an objective.
- 584. Accordingly, we recommend that the word *"ensure"* be deleted with the result that the objective would read:

"Effective public access is provided throughout the Peninsula Bay land."

585. We do not regard this as a substantive change. For the same reason, we recommend that notified Objective 27.7.2 (renumbered 27.3.2) related to Kirimoko be reworded to read:

"A liveable urban environment is created that achieves best practice in urban design; the protection and incorporation of landscape and environmental features into the design of the area; and high quality built form."

- 586. In his Section 42A Report, Mr Bryce discussed a submission²³⁰ from the Council Parks Team seeking that notified Policy 27.7.2.8 (now 27.3.2.8) be revised so that rather than seeking minimisation of disturbance to existing native plant remnants, disturbance be avoided.
- 587. Mr Bryce recommended rejection of this submission on the basis that it is not necessary to appropriately give effect to the relevant objective and may not be achievable in all instances.
- 588. We heard no evidence from any other representative of Council that would provide a basis on which we might disagree with Mr Bryce. Accordingly, we recommend rejection of Submission 809 in this respect.
- 589. Policy 27.7.2.3 (renumbered 27.3.2.3), as notified, read:

"Ensure that urban development of the site is restricted to lower areas and areas of concealed topography, such as gullies (all zoned Low Density Residential) and that visually sensitive areas such as the spurs are left undeveloped (building line restriction area)."

590. The words in brackets are both unnecessary and out of place. The provision of a favourable zoning, or building line restrictions, as the case may be, are matters for the rules which implement the policy. We recommend that in each case, the words in brackets are deleted.

²²⁹ Mr Bryce did, however, recommend deletion of a cross reference to an ODP objective in the notified version of Section 27.7.1, referring to concerns about its validity. While we agree with that concern, the issue has been overtaken by the Stage 2 Variations.

²³⁰ Submission 809

The end result does not alter the meaning of the policy and therefore we regard it as a minor change within the scope of Clause 16(2).

5.3 Objective 27.7.4 and Policies Following

591. Notified Objective 27.7.4 (renumbered now 27.3.3) read as follows:

"Objective – Large Lot Residential Zone between Studholme Road and Meadowstone Drive – ensure protection of landscape and amenity values in recognition of the zone's low density character and transition with rural areas."

592. Mr Bryce recommended that this be reconfigured so that it is expressed as an outcome rather than a course of action. We agree both with the need to revise the objective and with the revised wording Mr Bryce suggests. Taking account of the insertion of a heading to identify the subject-matter of the objective, amended to reflect the recommendation of the Stream 6 Hearing Panel that the Large Lot Residential Zone be split into "A" and "B" zones, we recommend that this objective be reframed as:

"Landscape and amenity values of the zone's low density character and transition with rural areas be recognised and protected."

- 593. Submissions²³¹ sought that the word "*ridgelines*" in notified Policy 27.7.4.1 (now Policy 27.3.3.1) be substituted by the words "*skyline ridges*". Mr Bryce did not recommend acceptance of that submission and we agree. The submitters did not appear to support their submission and it is not apparent to us that the amended wording would result in a policy which more appropriately gives effect to the relevant objective.
- 594. Notified Policy 27.7.4.2. (renumbered 27.3.3.2)) read:

"Subdivision and development within land identified as 'Urban Landscape Protection' by the 'Wanaka Structure Plan 2007' shall have regard to the adverse effects of development and associated earthquakes on slopes, ridges and skylines."

- 595. We discussed with Mr Bryce the appropriateness of a cross reference to the Wanaka Structure Plan given the reasoning of the Council's position with respect to the Land Development and Subdivision Code of Practice. Like the Code of Practice, the Wanaka Structure Plan sits outside the PDP. It is also not a Structure Plan in the sense referred to in other PDP provisions in that it does not guide the development of specific areas. Rather, as Mr Bryce put it, it is an expression of the strategic intent of Council which has legal effect because its provisions are incorporated into the PDP.
- 596. Mr Bryce addressed the point in his reply evidence²³² and suggested that the best course was to delete reference to the Structure Plan and to describe the area concerned.
- 597. Mr Bryce also noted that there is a submission specifically seeking deletion of the relevant policy and the *'Urban Landscape Protection Line'* referred to in it²³³.
- 598. Mr Bryce recommended that further specific policy direction for this area be considered as part of the residential hearing stream.

²³¹ Submissions 65 and 74

²³² N Bryce, Reply Statement at 2.23-2.26

²³³ Submission 335

- 599. The Hearing Panel on the Residential Zone Stream (Stream 6) has not recommended any consequential changes to this policy and we agree with Mr Bryce's recommendations as to how it might be amended.
- 600. It follows that we recommend that what is now Policy 27.3.3.2 be reworded as:

"Subdivision and development within land located on the north side of Studholme Road shall have regard to the adverse effects of development and associated earthworks on slopes, ridges and skylines."

- 5.4 Objective 27.7.5 and Policies Following
- 601. Notified Objective 27.7.5 read:

"Objective – Bobs Cove Rural Residential Zone (excluding sub-zone) – Recognise the special character of the Bob's Cove Rural Residential Zone."

602. Mr Bryce recommended a grammatical change so that this objective also reads as an outcome statement. While we would prefer an outcome statement that was somewhat clearer as to the nature of the outcome being sought, in the absence of any submission on the point, we do not consider a more substantive amendment is possible. Accordingly, we agree with Mr Bryce's suggestion, with the result that we recommend that the objective (renumbered as 27.3.4) be reworded as:

"The special character of the Bob's Cove Rural Residential Zone is recognised and provided for."

603. Notified Policy 27.7.5.1 (renumbered 27.3.4.1) read:

"Have regard to the need to provide for street lighting in the proposed subdivision. If street lighting is required in the proposed subdivision to satisfy the Council standards, then in order to maintain the rural character of the zone, the street lighting shall be low in height from the ground, of reduced lux spill and directed downwards to avoid adverse effects on the night sky."

- 604. Mr Bryce identified that this policy contained a level of duplication that could be resolved without altering the policy meaning.
- 605. We agree with the desirability of expressing this policy more succinctly. However, we consider Mr Bryce's revision inadvertently altered the meaning by omitting reference to "required" street lighting. That would imply that street lighting is required at all locations. We recommend a further revision of the wording to address that point. The only additional amendment we recommend is consequential on changes to other PDP provisions, recognising that the night sky is not affected by light on the ground. What is affected are views of the night sky. Accordingly, we recommend that what is now Policy 27.3.4.1 would read:

"In order to maintain the rural character of the Zone, any required street lighting shall be low in height from the ground, of reduced lux spill and directed downwards to avoid adverse effects on views of the night sky."

5.5 Objective 27.7.6 and Policies Following

606. Notified Objective 27.7.6 related to the Ferry Hill Rural Residential Sub-Zone. Both the objective and Policy 27.7.6.1 following it are proposed to be deleted (and replaced) in the Stage 2 Variations, so we need say no more about it.

5.6 Objective 27.7.7 and Policies Following

607. Notified Objective 27.7.7 and its associated policies related solely to the Makarora Rural Lifestyle Zone. As the Hearing Panel hearing the mapping submissions in the Upper Clutha (Stream 12) has recommended all the land which was proposed to be zoned Rural lifestyle at Makarora be zoned Rural²³⁴, this objective and these policies can be deleted as a consequential amendment. Thus, we recommend their deletion.

5.7 Objective 27.7.8 and Policies Following

- 608. Notified Objective 27.7.8 (renumbered 27.3.5) relates to the Wyuna Station Rural Lifestyle Zone. Mr Bryce did not recommend any change to this policy, but consistent with other amendments he has recommended to objectives, we consider that some grammatical reformatting is required to express it more clearly as an outcome.
- 609. Accordingly, we recommend that this objective be revised to read:

"Provision for a deferred Rural Lifestyle Zone on the terrace to the east of, and immediately adjoining, the Glenorchy Township."

5.8 Objective 27.7.9 and Policies Following

- 610. Notified Objective 27.7.9 is also related to the Wyuna Station Rural Lifestyle Zone. Mr Bryce recommended that this objective be reworded to be expressed more as an outcome. Consistent to our approach in relation to other objectives, we agree with Mr Bryce both in this regard and in relation to his correction of a cross reference to what is now objective 27.3.5²³⁵.
- 611. The only additional change required is a minor punctuation tweak. Accordingly, we recommend that what is now Objective 27.3.8, be reworded to read:

"Subject to Objective 27.3.5, rural living development is enabled in a way that maintains the visual amenity values that are experienced from the Glenorchy Township, Oban Street and the Glenorchy-Paradise Road"."

5.9 Objectives 27.7.10-13 Inclusive

612. Notified Objectives 27.7.10-13 inclusive were not actually objectives at all. In each case they were labelled "*Objective – Industrial B Zone*". Under the label "*policies*" for each, there is no policy either, just a note that this was reserved for Stage 2 of the PDP review. In effect, these are merely placeholders that in our view serve no useful purpose. Mr Bryce initially recommended their deletion, but following a discussion we had with him, querying whether any submission had sought that relief, resiled on that view. We too have reflected on the position, and have concluded that while no submission sought that outcome, it nevertheless open to us to recommend that the '*objective*' and '*policies*' in each case be deleted. Precisely because these provisions do not say anything, we do not regard this as a substantive change.

Refer Report 16.17

Accepting in this regard submission 481

5.10 Objective 27.7.14 and Policies Following

613. Notified Objective 27.7.14 (renumbered Objective 27.3.7) read:

"Objective - Jacks Point Zone – Subdivision shall have regard to identified location-specific opportunities and constraints."

614. Mr Bryce recommended that this objective be revised to read:

"Objective – Jacks Point Zone – Subdivision shall have regard to identified location specific opportunities and constraints identified within the Jacks Point Structure Plan located within Chapter 41."

- 615. Mr Bryce did not explain the rationale for this change in his evidence proper. In his section 32 evaluation, he expressed the view that it was an administrative modification to cross refer the Structure Plan located in Chapter 41 that would result in efficiencies in PDP implementation.
- 616. Given that the first policy under this objective cross referred the objectives and policies in Chapter 41 that make extensive reference to the Jacks Point Structure Plan, we do not consider it a material change to clarify that the opportunities and constraints referred to are those identified within the Structure Plan, as indeed Mr Bryce advised was the intent.
- 617. We consider that the desired outcome could be expressed more succinctly as:

"Subdivision occurs consistent with the Jacks Point Structure Plan."

- 618. As notified, Objective 27.7.14 was supported by 8 policies. Mr Bryce recommended the first notified policy be retained, the second (27.7.14.2) be transferred to the Rule governing compliant subdivision within the Jacks Point Zone (now 27.7.1) and the remaining six to the section he drafted (discussed below) providing assessment criteria.
- 619. We agree with those recommendations in the first two respects. However, the rule to which the suggested assessment criteria relate applied to non-compliance with standards for conservation areas within the Jacks Point Zone and the former policies apply to activity areas, not including those conservation areas. We consider the best approach is to retain them as policies supporting Objective 27.3.7, amended as required so that they read as policies. We regard the changes in wording and formatting required as minor changes within Clause 16(2) of the First Schedule.
- 620. Addressing the submissions on these policies, Submission 762²³⁶ sought a new heading for Policy 27.7.14.2 recognising that it provided matters of discretion. This has effectively been granted through Mr Bryce's suggested reorganisation of provisions.
- 621. Submission 632²³⁷ sought that Policy 27.7.14.5 related to subdivisions below 380m² on the Hanley Downs portion of the zone. While we accept the need for the relevant rule (now 27.7.5.2) to provide for smaller sections in that area, we consider that the policy guidance should start at a higher point.

²³⁶ Opposed in FS1217, FS1219, FS1252, FS1277, FS1283, and FS1316

²³⁷ Opposed in FS1217, FS1219, FS1252, FS1275, FS1277, FS1283 and FS1316

- 622. Submission 632²³⁸ also sought deletion of both Policies 27.7.14.7 and 27.7.14.8 related to culde-sacs and configuration of sites, parking, access and landscaping. Mr Bryce did not recommend deletion of these provisions. Mr Wells, giving evidence for the submitter, identified the first as having merit, but suggested it could be dealt with under more general provisions. He did not appear to address the latter submission specifically. Given that position, we prefer to be clearer as to the desired approach, and recommend retention of these provisions, but amended as above.
- 623. Mr Bryce recommended inclusion of two new policies in this section reading:

"Enable subdivision which provides for appropriate, integrated and orderly development in accordance with the Jacks Point Structure Plan located within Chapter 41.

The extent to which the subdivision achieves the matters of control listed under Rule 27.7.4 and as they relate to the Jacks Point Structure Plan located within Chapter 41."

- 624. We think the first suggested policy is unnecessary because the objectives and policies located within Chapter 41, and cross referred in renumbered Policy 27.3.7.1, already enable subdivision in accordance with the Structure Plan.
- 625. The second suggested policy is framed as an assessment criterion rather than a policy.
- 626. Accordingly, we do not recommend inclusion of either of the two new policies that Mr Bryce suggested.

5.11 Objective 27.7.17 and Policies Following

- 627. Notified Objective 27.7.17²³⁹ related to Waterfall Park. There were no submissions specifically on this objective²⁴⁰ and Mr Bryce did not recommend any change to it.
- 628. We consider that minor grammatical changes would better identify the outcome sought by this objective and that, for the same reasons as apply in relation to the Jacks Point objective just noted, it would be desirable to cross reference the Waterfall Park Structure Plan.
- 629. Accordingly, we recommend that Objective 27.7.17 be renumbered 27.3.8 and reworded to read:

"Subdivision that provides for a range of visitor, residential and recreational facilities, sympathetic to the natural setting and has regard to location specific opportunities and constraints identified within the Waterfall Park Structure Plan."

630. Mr Bryce recommended no change to notified policy 27.7.17.1 other than consequential renumbering. The policy refers to the Waterfall Park Structure Plan as being located within Chapter 42. As we will discuss later in this report in greater detail, we consider that all of the Structure Plans relevant to the subdivision rules and policies should be located in Chapter 27. Accordingly, we recommend that that cross reference be amended accordingly.

²³⁸ Opposed in FS1217, FS1219, FS1252, FS1275, FS1277, FS1283 and FS1316

²³⁹ There were no Objectives 27.7.15 and 27.7.16

²⁴⁰ Other than seeking that it be shifted to accompany the other objectives and policies in Chapter 27 (Submission 696)

631. Mr Bryce recommended a new policy under this objective framed in a similar manner to the second policy he suggested for the Jacks Point Zone. For the same reasons as above, we do not recommend inclusion of a policy that is framed as an assessment criterion.

5.12 Objective 27.7.19 and Policies Following

632. Notified Objective 27.7.19 related to the Millbrook Special Zone. There were no submissions on the wording of this objective²⁴¹ and Mr Bryce did not recommend any change to it other than renumbering it to reflect his suggested reorganisation of the chapter. For our part, aside from renumbering it 27.3.9 to reflect our recommendations as above, we recommend a minor grammatical change to more clearly express the objective as an outcome, so that it be worded:

"Subdivision that provides for resort development while having particular regard to landscape, heritage, ecological, water and air quality values."

- 633. Notified Policy 27.7.19.1 is framed in a similar manner to the parallel policy related to Waterfall Park. Mr Bryce did not recommend any change to it (other than consequential renumbering). For the same reasons as above, we recommend that the renumbered Policy 27.3.9.1 should cross reference the Millbrook Structure Plan located within Chapter 27.
- 634. As for Jacks Point and Waterfall Park, Mr Bryce recommended a new policy be inserted related to the extent to which the subdivision achieves the matters of control listed in the relevant rule. For the same reasons as above, we do not recommend inclusion of such a policy.
- 635. As a result of the recommendations of the Stream 13 Hearing Panel²⁴², an objective and some seven policies are included to address subdivision activities within a new (Coneburn Industrial) zone. These have been inserted in a new Section 27.3.10.
- 636. Similarly, two new objectives and related policies have been inserted as 27.3.11 and 27.3.12 governing subdivision in the West Meadows Drive area of Wanaka and the Frankton North area, consequent on the recommendations of the Stream 12 and 13 Hearing Panels²⁴³ respectively.

5.13 Conclusion on Location and Zone-Specific Objectives and Policies

637. Looking overall at the location-specific objectives and policies, we have a concern that many of these provisions have been rolled over from the ODP with no apparent thought having been given to whether they remain appropriate. Many of the policies, in particular, relate to actions apparently taken in the past or referenced to such past actions. Renumbered Policy 27.3.1.1 refers, for instance, to actions being taken before any subdivision or development occurs within the Peninsula Bay Lower Density Suburban Residential Zone. Our understanding is that development of the Zone has already proceeded. We wonder whether that policy is effectively 'spent'. Similarly, Policy 27.3.7.1 seeks prohibition or deferral of development of the Wyuna Station Rural Lifestyle Zone until such time as one of three servicing options is undertaken. Mr Bryce confirmed to us that the intention is not that, by restating the existing policy, there should be an opportunity to move to a different wastewater disposal option, as appears to be the effect of restating the policy in the same form as appears in the ODP.

Although it appears Submission 696 may have been misdirected, referring variously to Objective 27.7.17, Policy 27.7.17.1 and Section 27.7.18.1, that all relate to Waterfall Park.

Refer Report 17-8 Part F

²⁴³ Refer Reports 16.2 at Section 2.11 and Report 17-6 Parts A, B and C

- 638. Given the paucity of submissions on this part of Chapter 27, it was beyond the scope of our inquiry to address these matters. However, we recommend that the Council undertake a complete review of the location-specific objectives and policies to determine whether they are necessary and appropriate having regard to development that may already have occurred within the respective zones. To the extent that the outcome of such a review is a finding that one or more of the objectives and/or policies needs to be amended or deleted, we recommend that this be part of a variation to the PDP.
- 639. We record, however, that we have considered each of the recommended objectives in this section of Chapter 27 and that, with the amendments and deletions recommended, the resulting objectives are the most appropriate way in which to achieve the purpose of the Act, given the alternatives available to us.
- 640. We further record that we have considered the policies in this section and again, having regard to the alternatives available to us, we consider that, in each case, the policies supporting the location-specific objectives recommended, are the most appropriate means to achieve those objectives.

6. SECTION 27.3 - OTHER PROVISIONS AND RULES

6.1 27.3.1 – District Wide Provisions

- 641. The purpose of notified Section 27.3 was evidently to provide clarification as to the relationship between Chapter 27 and the balance of the PDP, and to describe the interrelationship of Chapter 27 with the ODP. Section 27.3.1 as notified outlined a number of district wide chapters of relevance to the application of Chapter 27.
- 642. The only submission on Section 27.3.1²⁴⁴ sought that specific emphasis be given to Chapter 30 as it relates to subdivision use and development near the National Grid. Mr Bryce did not recommend acceptance of that submission on the basis that issues related to the National Grid were more properly identified in the substantive provisions of Chapter 27 and because drawing out Chapter 30 would give it too much emphasis when all the district-wide chapters need to be considered. We agree with Mr Bryce's analysis on both counts. Mr Bryce recommended only minor cosmetic changes to Section 27.3.1.
- 643. For our part, we thought that the distinction drawn between provisions within Stage 1 of the PDP and ODP provisions (or "Operative" provisions as Mr Bryce suggested) in Section 27.3.1 was unhelpful given that following resolution of any appeals on the PDP, its provisions will form part of the ODP. In addition, the chapter heading of Chapter 6 listed in the table following needs to be amended to reflect recommendations of the Hearing Panel hearing submissions on that chapter. Lastly, chapter headings affected by the Stage 2 Variations need to be noted in italics pending decisions as part of that process.
- 644. As a consequence, we recommend deletion of the second sentence of notified Section 27.3.1 (now renumbered 27.4.1), deletion of reference to provisions being in the ODP in the table following, and amendment of the reference to Chapter 6 (so that it is entitled *"Landscapes and Rural Character"*).

²⁴⁴ Submission 805

6.2 27.3.2 – Earthworks Associated with Subdivision

- 645. Notified Section 27.3.2 contained 'clarification' as to the status of earthworks associated with subdivision activities. The intention appeared to be that earthworks form part of the consideration of subdivision applications, but be considered in terms of matters of control and discretions contained in the District Wide Earthworks Chapter.
- 646. We identified this as raising a number of difficult issues. Fortunately perhaps, our need to grapple with those issues has been overtaken by the Stage 2 Variations which have proposed an amendment to 27.3.2. We need therefore address it no further.

6.3 27.3.3 – Zones Exempt from PDP and Subdivision Chapter

647. Section 27.3.3 of the notified PDP listed a number of zones under the heading:

"Zones exempt from the Proposed District Plan and subdivision chapter."

- 648. The first list (in notified Section 27.3.3.1) listed certain zones²⁴⁵ which did not form part of the PDP Stage 1 and in respect of which the Subdivision Chapter does not apply. The second list (in notified Section 27.3.3.2) referred to the three special zones the subject of Chapters 41-43 of the PDP and stated that they were the exception and that the balance of the special zones within Chapter 12 of the ODP were excluded from the operation of the Subdivision Chapter.
- 649. In its Report 2, the Hearing Panel discussed the lack of clarity generally, if not confusion, as to the matters covered by the PDP, of which these provisions are but one example. The Hearing Panel suggested to counsel for the Council that rather than have provisions buried in the Subdivision Chapter explaining what matters were within the purview of the PDP and what matters were not was not helpful and that it would assist the reader if such clarification were provided in the opening sections of the PDP. The answer the Hearing Panel received from the Council's representatives was that the Council preferred not to make a statement as to what matters were covered by the PDP in the introductory sections of the PDP, because that would only get overtaken by subsequent plan changes, necessitating that the explanation would itself need to be changed. The advice we had from counsel was that Council preferred to provide such clarification by means of explanations on the Council website.
- 650. The same logic would suggest that Section 27.3.3 should be deleted, because it raises the same issues as a clarification in the introductory sections would have done.
- 651. We had other issues with this part of the Chapter. We do not think it is helpful to refer to the PDP: Stage 1 given that at the completion of this process, the final form of the PDP will then form part of the ODP. While we note the advice received subsequently²⁴⁶ that Council's intention is that the provisions of the PDP, once operative, will be held in a separate volume of the District Plan applying to most but not all of the District, it will still not be correct to describe that volume as the "Proposed District Plan".
- 652. For the same reason, we do not think it is helpful to refer to Chapter 12 of the ODP given that, upon the PDP becoming operative, Chapter 12 will contain provisions related to Queenstown Town Centre, and not the special zones intended to be referred to by notified Section 27.3.3.2.

²⁴⁵ Frankton Flats A, Frankton Flats B, Remarkables Park, Mount Cardrona Station, Three Parks, Kingston Village Special Zone, Open Space Zone

²⁴⁶ Counsel for the Council's Memorandum dated 23 November 2016

- 653. Mr Bryce sought to resolve at least some of these issues by suggesting deletion of reference to the PDP Stage 1 in notified Section 27.3.3.1, but created new issues by suggesting insertion of a reference to Chapter 15 of the ODP.
- 654. Subsequently the provisions have been overtaken in part (as regards reference to the Open Space Zone) by the Stage 2 Variations.
- 655. The only submissions on this part of Chapter 27 sought variously an amendment to the heading²⁴⁷ and insertion of a reference to a proposed new zone in notified provision 27.3.3.2²⁴⁸. This is not a promising basis for clarification of the complex position we have described above.
- 656. Our concerns in relation to this section were effectively overtaken by the advice we received²⁴⁹ that Council had determined that the appropriate way to resolve the difficulties in determining what plan provisions apply to what land is to insert clarification by way of plan variation under clause 16A. The Council's resolution of 25 May 2017 (discussed in Report 1) withdrawing a number of the zones listed in notified 27.3.3.1 from the PDP is an additional consideration.
- 657. Against that background, we recommend that Section 27.3.3 be deleted from Chapter 27 in effect, so Council can start, in effect, with a 'blank slate'. We regard this as a minor non substantive change because, to the extent section 27.3.3 records that Chapter 27 does not apply to zones not part of the PDP, it does no more than state the position as we believe it to be in any event. We discuss this further in Section 8.1 below.

6.4 Section 27.11 – Natural Hazards

- 658. Section 27.11 discussed the role of the Natural Hazards Chapter of the District Plan. Because renumbered Section 27.4 operates as a 'catchall' of other relevant provisions in the PDP, we consider Section 27.11 should form part of the provisions referenced in Section 27.4. There was only one submission on Section 27.11²⁵⁰, which sought that it reference section 106 of the Act. We are a little unclear as to the point of the submission given that Section 27.11 already does reference section 106.
- 659. Be that as it may, we recommend that notified Section 27.11 is shifted into a subsection of renumbered Section 27.4 (as 27.4.3), but otherwise be left unamended.

6.5 Conclusion

660. We have considered the provisions recommended for renumbered Section 27.4 as a whole. We consider that collectively, they are the most appropriate means to achieve the objectives of the PDP as they relate to subdivision and development, given the alternatives available to us in this context.

²⁴⁷ Submission 580

²⁴⁸ Submission 806

²⁴⁹ In counsel for the Council's 23 November 2016 Memorandum

²⁵⁰ Submission 806

7. SECTION 27.4 - RULES – SUBDIVISION

7.1 Introduction

- 661. Before commencing a review of the submissions on the rules of Chapter 27 as notified, we note that Mr Bryce suggested that consequent on reformatting of the rules he had suggested, there needed to be an initial introductory statement regarding the rules. We agree both with the need for explanation and the suggested text. Our recommended revised Chapter 27 shows the new text as Section 27.5.1.
- 662. We also consider that it is desirable to provide for the situation that might potentially arise when an activity falls within more than one rule. In such cases, unless stated otherwise in the rules, activity status should be determined by the most restrictive rule, and so we recommend the following be added:

"Where an activity falls within more than one rule unless stated otherwise, its status shall be determined by the most restrictive rule."

7.2 Boundary Adjustments

- 663. The next rule requiring consideration is notified Rule 27.6.1.1. This is a permitted activity rule for certain boundary adjustments. The only submissions that sought amendment to the notified rule were from the survey companies²⁵¹ seeking variously acknowledgement of the requirement for a Certificate of Compliance under section 223 of the Act and a minor grammatical change to improve the English.
- 664. Mr Bryce recommended acceptance of the former point and suggested also a clarification of the reference in the notified rule to a resource consent (to identify what type of resource consent is required). We accept both recommendations in substance, but we think both the wording and the formatting suggested by Mr Bryce needs a little massaging. Specifically, the cross reference should be to a *'land use consent'* so as to pick up on the language of section 87(a) of the Act and the formatting needs to make it clear that this rule relates to one activity that might arise in a number of different situations. The cross reference to section 223 needs to be framed more clearly as an advice note drawing attention to the fact that this is a collateral obligation. Lastly, we recommend that the minor grammatical change suggested in Submission 370 be accepted.
- 665. The end result is that we recommend that renumbered **Permitted Activity** Rule 27.5.2 be framed as follows:

"An adjustment to an existing cross-lease or unit title due to:

- a. an alteration to the size of the lot by alterations to the building outline;
- b. the conversion from cross-lease to unit title: or
- c. the addition or relocation of an accessory building;

providing the activity complies with all other provisions of the District Plan or has obtained a land use consent.

Advice Note

In order to undertake such a subdivision, a Certificate of Compliance (s139 of the Act) will need to be obtained (see s223(1)(b))."

²⁵¹ Submissions 370 and 453

- 666. In his Section 42A Report, Mr Bryce noted a number of submissions²⁵² seeking provision for boundary adjustments not falling within notified Rule 27.6.1.1 as a controlled activity. Mr Bryce noted that under the notified Plan, such boundary adjustments would fall within the default discretionary rule already discussed. In Mr Bryce's view, boundary adjustments are an important and frequently utilised mechanism (he cited a statistic provided in the section 32 evaluation to the effect that of 677 subdivisions advanced between 2009 and 2015, 125 were boundary adjustments). Accordingly, Mr Bryce recommended inclusion of a new controlled activity rule for boundary adjustments. Mr Bryce felt, however, that boundary adjustments within the Arrowtown urban limits, and on sites containing heritage or other protected or scheduled items should be dealt with under a different rule with a greater level of discretion he recommended a new restricted discretionary activity rule for such boundary adjustments.
- 667. We agree with Mr Bryce that there is a case for a less regulated approach to boundary adjustments than in the notified plan, that most boundary adjustments can appropriately be considered as controlled activities (subject to suitable conditions) and that a greater level of discretion is required for sites with identified sensitivity, or more generally in Arrowtown (but still short of full discretionary status).
- 668. Focussing on the new controlled activity rule, Mr Bryce largely recommended acceptance of the proposed matters of control suggested in the submissions subject to some drafting changes to express them more clearly. We discussed with Mr Bryce whether there needed to be an additional precondition requiring that lots be immediately adjoining each other to avoid the rule being used in situations that while technically able to be described as boundary adjustments, create additional issues. Mr Bryce agreed that that was a desirable additional precondition. We also consider that the situations proposed Rule 27.5.3 addresses might be expanded on to cover the situation where the existing lots already do not comply with the specified minimum lot areas. Subject to that point, we recommend inclusion of a new **Controlled Activity** rule numbered 27.5.3, with only minor additional rephrasing and reformatting from that suggested by Mr Bryce, reading as follows:

"For boundary adjustment subdivision activities where there are two or more existing lots which each have separate Certificates of Title, new lots may be created by subdivision for the purpose of an adjustment of the boundaries between the existing lots, provided:

- a. in the case of Rural, Gibbston Character and Rural Lifestyle Zones, any approved building platform is retained in its approved location;
- b. no additional or relocated residential building platform is identified and approved as part of a boundary adjustment within the Rural, Gibbston Character and Rural Lifestyle Zones;
- c. no additional separately saleable lots are created;
- d. the areas of the resultant lots either comply with the minimum lot size requirement for the zone (where applicable) or where any lot does not comply with an applicable minimum lot size requirement for the zone, the extent of such non-compliance is not increased; and
- e. lots must be immediately adjoining each other.

²⁵² Submissions 532, 534, 535, 762, 763, 767, 806: Supported in FS1097, FS1157, FS1259, FS1267 and FS1322; Opposed in FS1068, FS1071, FS1217, FS1219, FS1252, FS1277, FS1283 and FS1316

Control is reserved to:

- a. the location of the proposed boundaries;
- *b. boundary treatment;*
- c. easements for existing and proposed access and services."
- 669. Similarly, we largely accept Mr Bryce's recommendation of a new restricted discretionary activity rule. Amendment is, however, required to adjust the language recommended by Mr Bryce, to make it clear that this is indeed a restricted discretionary rule reference to reservation of control is therefore not appropriate. The only additional changes we consider necessary are to separate the two situations where the rules apply (for clarity), to emphasise that the focus should be on heritage or other protected items identified on the PDP maps, to provide certainty, insertion of the same precondition regards boundary adjustments involving sites that are not adjacent as in Rule 27.5.3, and minor grammatical and formatting changes.
- 670. Accordingly, we recommend inclusion of a new **Restricted Discretionary Activity** rule numbered 27.5.4, worded as follows:

"For boundary adjustments that either:

- a. involve any site that contains a heritage or other protected item identified on the District Plan maps; or
- b. any boundary adjustment within the Urban Growth Boundary, of Arrowtown

where there are two or more existing lots which each have separate Certificates of Title, new lots may be created by subdivision for the purpose of an adjustment of the boundaries between the existing lots, provided:

- a. no additional separately saleable lots are created;
- b. the areas of the resultant lots comply with the minimum lot size requirement of the zone;
- c. lots must be immediately adjoining each other.

Discretion is restricted to:

- a. the impact on the heritage values of the protected item;
- b. the maintenance of the historic character of the Arrowtown Residential Historical Management Zone;
- c. the location of the proposed boundaries;
- d. boundary treatment;
- e. easements for access and services."
- 671. Establishing rules governing boundary adjustments with conditions on their application requires consideration of the position should those conditions not be met. For boundary adjustments within the urban zones covered by the PDP, non-complying boundary adjustments will fall within the new default rule (25.5.7) discussed earlier, and will therefore be considered as restricted discretionary activities. While this is the same status as activities within Rule 25.5.4, there are a much more extensive list of matters over which discretion is reserved and so we do not view this as inappropriate. Likewise, non-complying boundary adjustment within the Rural Residential and Rural Lifestyle Zones will fall within the new Rule 25.5.8. Lastly, non-complying boundary adjustments within the Rural and Gibbston Character Zones will be considered as discretionary activities under Rule 27.5.11, reflecting the greater potential sensitivity of land in those zones.

7.3 Unit Title or Leasehold Subdivision

- 672. Mr Bryce also recommended a new controlled activity rule to cater for "*unit title, strata title* or cross lease subdivision of a multi-unit commercial or residential development the subject of a land use consent". This recommendation was in conjunction with Mr Bryce's suggestion of a new policy to follow renumbered 27.2.7.2 providing for such subdivisions. We have already concluded that there is no jurisdiction for us to recommend a new policy to this effect²⁵³ and recommended a variation to address the issue. We do not, however, think that there are any jurisdictional impediments to inserting a rule to this effect given the numerous submissions seeking that all subdivision activities be controlled activities.
- 673. There are, however, some aspects of Mr Bryce's suggested rule that we consider require amendment. First, we do not consider that separate reference need be made to strata titles given that this has no clear meaning in terms of the PDP and, as a matter of property law, there is no meaningful distinction between a stratum title and a unit title²⁵⁴.
- 674. Secondly, although Mr Bryce focussed on cross-leased subdivisions, we consider that the precise nature of the leasehold interest in question should not influence the status which is appropriate for such subdivisions.
- 675. Thirdly, Mr Bryce suggested that the Council reserve control over the effects of infrastructure provision. For the reasons discussed above in relation to the Aurora line network, we consider that the reservation of control needs to include effects "on" infrastructure provision as well as "of" infrastructure provision.
- 676. As previously, the rule should refer to an approved *"land use consent"*. We have amended the description of the matters of control for consistency also.
- 677. Mr Bryce's recommended rule included a reference to fee simple subdivisions. We consider that the wording could be clarified as to what is meant by that, and to state more clearly what it is intended to apply to.
- 678. Lastly, Mr Bryce suggested a reference to lots containing an approved land use consent. A lot does not contain consents. Resource consents sit alongside property rights, which is why a land use consent is described as running with the land. We therefore recommend that the reference be to lots *"the subject of"* an approved land use consent.
- 679. In summary, therefore, we recommend inclusion of a new **Controlled Activity** rule numbered 27.5.5 reading as follows:

"Where a land use consent is approved for a multi-unit commercial or residential development, including visitor accommodation development, and a unit title or leasehold (including cross lease) subdivision is subsequently undertaken in accordance with the approved land use consent, provided:

- a. all buildings must be in accordance with an approved land use consent;
- b. all areas to be set aside for the exclusive use of each building or unit must be shown on the survey plan, in addition to any areas to be used for common access or parking or any other such purpose;

²⁵³ Refer paragraph 562 above

²⁵⁴ A stratum estate is an estate (in fee simple or leasehold) created under the Unit Titles Act 2010 – see Principles of Real Property Law, Hinde et at, 2nd edition 3.004C

c. all service connections and on-site infrastructure must be located within the boundary of the site they serve or have access provided by an appropriate legal mechanism.

Control is reserved to:

- a. the effect of the site design, size, shape, gradient and location, including existing buildings, manoeuvring areas and outdoor living spaces;
- b. the effects of and on infrastructure provision.

This rule does not apply to a subdivision of land creating a separate fee-simple title.

The intent is that it applies to subdivision of a lot the subject of an approved land use consent in order to create titles in accordance with that consent."

7.4 District Wide Subdivision Rules

- 680. Putting aside recommended Rule 25.5.6, that we will come to shortly, the next two rules in our recommended section 27.5 are Rules 27.5.7 and 27.5.8 discussed earlier²⁵⁵.
- 681. Mr Bryce drew our attention in his Section 42A Report to a submission by Transpower New Zealand Ltd²⁵⁶ seeking a new rule in the Utilities Chapter (Chapter 30) that would make subdivision of land within a defined distance either side of national grid lines a restricted discretionary activity, subject to a condition/standard requiring that all allotments identify a building platform for the principal building and any dwelling to be located outside the corridor. The submission further sought a default non-complying activity rule, to operate in conjunction with the restricted discretionary activity rule.
- 682. Mr Bryce recommended that this submission be considered in the context of Chapter 27 and we agree with that suggestion. We also note the relevance of the policy we have recommended above as 27.2.2.8, which in turn reflects the provisions of the Proposed RPS provisions related to regionally significant infrastructure and the NPSET 2008.
- 683. We agree with Mr Bryce that a rule framework is required to support these policy provisions and that the need to protect the operation of the national grid means that there must be provision for applications to be declined if required. That means in practice that the rules should at least be restricted discretionary in nature.
- 684. In relation to the framing of the rule, by Mr Bryce's reply, he had largely agreed with the suggestions made by Ms McLeod in relation to his initial draft attached to the Section 42A Report. For our part, we think that, aside from minor wording and formatting changes for consistency, two amendments are required to Mr Bryce's draft rule. The first is that Mr Bryce's draft refers to the *"National Grid Subdivision Corridor"*. We asked Ms McLeod about this and she saw no reason not to call the area in question just *"National Grid Corridor"*. This would have the practical advantage of enabling utilisation of the existing definition, which Transpower did not seek to substantively change.
- 685. The second amendment is to the specified condition/standard Transpower sought and Mr Bryce agreed that the condition/standard should have, with the result that the rule would apply "where all allotments identify a building platform for the principal building and any dwelling to be located outside of the National Grid Yard". This would mean that a subdivision in the vicinity of the National Grid lines not involving construction of any building or dwelling,

²⁵⁵ See the discussion at paragraphs 99-176 above

²⁵⁶ Submission 805: Opposed in FS1132

such as the creation of a reserve or a subdivision for utility purposes, would become a noncomplying activity. We therefore recommend that the provision be turned around so it expresses the position on an exceptions basis.

686. Accordingly, we recommend inclusion of a new **Restricted Discretionary** rule numbered 27.5.10²⁵⁷, worded as follows:

"Subdivision of land in any zone within the National Grid Corridor except where any allotment identifies a building platform to be located within the National Grid Yard.

Discretion is restricted to:

- a. impacts on the operation, maintenance, upgrade and development of the National Grid;
- b. the ability of future development to comply with NZECP34:2001;
- c. the location, design and use of any proposed building platform as it relates to the National Grid transmission line."
- 687. The corollary of this rule is a further non-complying activity rule for subdivisions that do not comply with the standard. We accept Mr Bryce's recommendation as to its wording save that the cross reference should be to the National Grid Corridor and a consequential renumbering.
- 688. As a result, we recommend inclusion of a new **Non-Complying** activity rule numbered 27.5.24 worded:

"Any subdivision of land within the National Grid Corridor, which does not comply with Rule 27.5.10."

- 689. Mr Bryce's recommended set of rules next had a new restricted discretionary activity rule for subdivision of land within a defined distance from electricity sub-transmission lines, responding to the submissions of Aurora Energy Limited²⁵⁸.
- 690. We have already addressed the point more generally, by recommending inclusion of a discretion over adverse effects on energy supply and telecommunication networks in the context of recommended Rules 27.5.7 and 27.5.8 and control over effects on infrastructure in Rule 27.5.5. Against this background, we do not regard a rule specifically applying to electricity sub-transmission lines as being required.
- 691. The next rule recommended by Mr Bryce is a discretionary activity rule governing subdivision activities in the Rural and Gibbston Character Zones. The need for this rule is a consequence of shifting from a discretionary default rule (as per notified rule 27.4.1). We have already addressed the need to treat subdivisions in the Rural and Gibbston Character Zones differently to subdivisions in other zones and so we do not need to go back over that ground (except in relation to the Ski Area Sub-Zones, which we will discuss shortly). Mr Bryce also recommended that an exception be made for subdivisions undertaken in accordance with Rule 27.5.
- 692. The evidence we heard from the representatives of some of the ski companies²⁵⁹ was that in the existing ski areas, there might well be leasehold subdivisions of accommodation facilities. While it is difficult to contemplate a situation where multi-unit commercial residential developments would occur in the Rural Zone outside the ski areas, we think that the same

Leaving 27.5.9 available for a new rule proposed in the Stage 2 Variations.

²⁵⁸ Submission 635: Opposed in part in FS1301

²⁵⁹ Submissions 610 and 613

logic would apply to such subdivisions: provided the subdivision occurs in conjunction with an approved land use consent, it might properly be considered as a controlled activity.

- 693. Subdivisions under Rule 27.5.5 are not, however, the only potential exception to full discretionary activity status in the Rural and Gibbston Character Zones. Rules 27.5.2-4 also might apply. We therefore consider the exception needs to be more generic *"unless otherwise provided for"*. That formulation would also enable non-complying boundary adjustments in these zones to be addressed under Rule 27.5.11, in the manner we discussed above²⁶⁰.
- 694. Turning to the broader submission made on behalf of submitters 610 and 613 that subdivision within the Ski Area Sub-Zones should be a controlled activity rather than discretionary, as for the balance of the Rural Zone, this was the subject of extensive legal submissions and planning evidence.
- 695. The argument for the Ski Company submitters, building on the case they advanced in the Stream 2 hearing related to the relevant provisions of Chapter 21, is that the PDP identifies the Ski Area Sub-Zones as an important area for growth and development by reason of their contribution to the District's economy and provides an enabling policy and rule framework. It was argued that the Ski Area Sub-Zones are quite different to the balance of Rural Zoned land and that their different purpose justifies a different subdivision status. Specific attention was given to the extent of modification which, in counsel's submission, justified the exclusion from the stringent policies applicable to ONLs and ONFs. The submitters also emphasised the importance of subdivision as a means to optimise ski area operations and to enable their continued prosperity. It appears from the evidence we heard that a major strategic initiative planned by the submitters is creation of ski villages with accommodation on the mountain. Subdivision is required, so we were told, to facilitate this although, as noted above, probably by way of lease rather than freehold subdivision.
- 696. While the Ski Area Sub-Zones are atypical in the context of the Rural Zone as a whole, we think it also needs to be recognised (as noted in the Hearing Panel's Report 3) that exclusion of the Ski Area Sub-Zones from the ONL classification process is something of an anomaly. They are clearly not sufficiently large to be landscapes in their own right and they have been developed (so far) in a manner which does not appear to have caused the broader landscapes within which they sit to cease to have the qualities justifying a classification as an ONL. We also think it needs to be borne in mind that minimum lot sizes are a key constraint in the Residential, Rural Residential and Rural Lifestyle Zones justifying a less restrictive rule regime for subdivision and development in those zones. The absence of a minimum lot size in the Rural Zone both enables flexibility in design and requires a greater level of discretion to be retained.
- 697. At the hearing, we explored with the representatives of the submitters whether subdivision on a more favourable basis might be limited to discrete parts of the Ski Area Sub-Zones (specifically, the ski bases). The thought that we had in mind was that in those parts of the Sub-Zone, there is an existing level of development and incremental subdivision and development within a defined area around the ski base facilities might be able to be provided for on a less restrictive basis.
- 698. However, when the submitters reappeared on 17 August accompanied by Mr McCrostie, he advised that while they were not looking to undertake subdivision and development across the entire ski area (that would of course defeat the whole purpose of a ski facility) there were

²⁶⁰ See paragraph 658 above

pods across the field where visitor accommodation, food and beverage operations and the like might be located, so it was not as simple as identifying a single discrete area within each Sub-Zone.

- 699. We discussed with the representatives of the submitters whether this conundrum might be addressed by a structure plan type approach and when they reappeared on 17 August, Mr Ferguson had clearly given considerable thought to this suggestion. He tabled suggested revised rules based on the subdivision being undertaken in accordance with a Landscape and Ecological Management Plan for the Sub-Zone, that additional feature justifying controlled activity status. It occurred to us that such an arrangement might raise issues of the kind that were addressed in the litigation on the Proposed Auckland Unitary Plan surrounding the use of framework plans²⁶¹. Counsel for the submitters, Ms Baker-Galloway responded that the concept is one where an activity is consented, and an application contains the Landscape and Ecological Management Plan. Unlike the proposal considered by the Environment Court, it was not proposed that they be sequential.
- 700. We have discussed the Auckland Framework Plan cases in more detail in our Report 1. For present purposes, it is sufficient to say that while the approach advanced by Ms Baker-Galloway and Mr Ferguson might solve the legal hurdles identified in the framework plan cases (we assume that might be the case for the moment), it presents a more fundamental problem that is discussed in Report 1. If the Landscape and Ecological Management Plan is only approved as a condition of consent, it is not possible to identify in advance that the end result will be sufficiently acceptable that consent should be granted that is to say, whether sufficient control is retained by controlled activity status. Mr Bryce came to the same view in his reply evidence. His opinion was that the approach advanced by Mr Ferguson *"falls short of a true structure plan response and therefore I question whether it offers the same level of certainty provided by the structure plan approach"*²⁶². Mr Bryce also drew our attention to the jurisdictional issues created by the way in which the submitters' original submissions had been framed, limiting the scope of parallel amendments proposed to Chapter 21 to visitor accommodation.
- 701. We have concluded that Mr Bryce is correct, and the proposal proffered by Mr Ferguson on behalf of the submitters does not provide us with sufficient comfort to recommend controlled activity status. We consider that the solution for the ski companies is to pursue the course adopted in a number of other developments and proffer a true structure plan for the Ski Area Sub-Zones that might be incorporated in the PDP through a variation to it, with subdivision thereafter considered as a controlled activity under Rule 27.7.1.
- 702. In the absence of a Structure Plan within the District Plan, we think that any subdivision and development in the Ski Area Sub-Zones not falling within Rule 27.5.5 should remain discretionary.
- 703. In our assessment of costs and benefits of the competing alternatives we have had regard to Mr Bryce's view, as set out in his reply evidence²⁶³, that Rule 27.5.5 is a more effective way of addressing the concern advanced on behalf of the submitters than the relief they suggest.
- 704. Lastly Mr Bryce's recommended rule had a typographical error in that it referred to the *"Rural General"* zone that needs to be corrected.

²⁶¹ *Re Application for Declarations by Auckland Council* [2016] NZEnvC 056 and [2016] NZEnvC 65

²⁶² N Bryce, Reply Statement at 2.11

²⁶³ N Bryce, Reply Statement at 2.14

705. In summary, we recommend inclusion of a new discretionary activity rule numbered 27.5.11 worded:

"All subdivision activities in the Rural and Gibbston Character Zones and Airport Zone - Wanaka, unless otherwise provided for."

- 706. Mr Bryce also recommended as separate discretionary activity rules, the subdivision of land containing heritage or other protected items, archaeological sites, heritage landscapes and significant natural areas. Previously these rules had been located, somewhat anomalously, within the section (27.5) that set out the standards for subdivision activities. Accordingly, we accept Mr Bryce's suggestion. The only recommended changes to his suggested rules are consequential on the recommendations of the Hearing Panel in relation to how heritage and archaeological items are treated, and a cross-referencing correction Mr Bryce suggested boundary adjustments under Rule 27.5.2 be exempted, but we consider that it should refer to Restricted Discretionary Rule 27.5.4. Otherwise Rules 27.5.4 and 27.5.12 would overlap.
- 707. Accordingly, we recommend inclusion of four discretionary activity rules numbered 27.5.12-15 respectively reading:

"The subdivision of land containing a heritage or other protected item scheduled in the District Plan. This rule does not apply to boundary adjustments under Rule 27.5.4.

The subdivision of land identified on the planning maps as a Heritage Overlay Area.

The subdivision of a site containing a known archaeological site.

Subdivision that would alter, or create a new boundary within a Significant Natural Area scheduled in the District Plan."

- 708. Notified Rule 27.4.2(e) provided as a non-complying activity, where a subdivision occurs under the Unit Titles Act and the building in question is not completed. This needs to be read together with notified Rule 27.4.2(f) which indicated (notwithstanding that it sits under a heading stating that the specified rules are non-complying activities) that where a unit title subdivision is lodged concurrently with an application for building consent or land use consent, it should be considered as a discretionary activity.
- 709. Submission 166 sought that both Rules 27.4.2(e) and (f) should be deleted. The submission argued that they operate as a barrier to staged developments and that other statutory provisions protect the Council in relation to the issue of unit titles.
- 710. Mr Bryce did not support that relief. While we agree in substance with Mr Bryce, we do think that greater clarity could be provided as to the inter-relationship between the two rules (and indeed Rule 27.5.5).
- 711. Logically, the second, less restrictive rule should be stated first. Mr Bryce suggested only minor wording amendments. Aside from amending Mr Bryce's reference to a "land use resource consent" to refer to the correct statutory term (*'land use consent'*), we agree with Mr Bryce's recommendations. The revised **Discretionary Activity** rule (numbered 27.5.16) would therefore read:

"A Unit Titles Act subdivision lodged concurrently with an application for building consent, or land use consent."

712. Turning to the second rule, we recommend that notified Rule 27.4.2(e) be renumbered 27.5.20 and revised to read:

"A subdivision under the Unit Titles Act not falling within Rules 27.5.5 or 27.5.16 where the building is not completed (meaning the applicable Code of Compliance Certificate has not been issued), or building consent or land use consent has not been granted for the buildings."

- 713. The next rule we need to discuss relates to subdivision within the Jacks Point Zone. As notified, Rule 27.4.2(a) provided that subdivision within the Jacks Point Zone that did not comply with the Chapter 27 standards should be a discretionary activity. Mr Wells gave evidence on this point²⁶⁴ seeking recognition of the particular situation created within the Hanley Downs part of the Jacks Point Zone, where more intensive development (more intensive that is than the standard of 380m² provided for in notified Section 27.5.1) is planned. He sought restricted discretionary activity status for that area. In Mr Bryce's reply evidence, he recommended acceptance of Mr Wells' suggestion. We concur. Mr Bryce recommended a site specific restricted discretionary activity rule related to subdivision within another part of the Jacks Point Zone (a Farm Preserve activity area). However, that activity area has been deleted from the revised Jacks Point Structure Plan and the accompanying recommended Chapter 41 provisions, and so the rule is no longer required. We also suggest consequential changes to reflect our recommendations as to the heading and content of subsequent sections and to standardise the numbering with the other rules.
- 714. In summary, therefore, we recommend the **Discretionary** activity rule providing for noncompliance with the Jacks Point standards should be numbered 27.5.17 and read:

"Within the Jacks Point Zone, subdivision that does not comply with the minimum lot areas specified in Part 27.6 and the zone and location specific rules in Part 27.7, excluding:

- a. In the R(HD) Activity Area, where the creation of lots less than 380m² shall be assessed under Rule 27.7.5.2 (as a restricted discretionary activity)."
- 715. Mr Bryce recommended that the balance of what was notified Rule 27.4.2(a) be the subject of a separate non-complying activity rule and be amended to cross reference the Jacks Point rule just discussed. We agree both with that reformatting and recommend the rule be as suggested by Mr Bryce, subject only to correcting the cross-reference numbering and consequential changes reflecting recommended changes to section headings.
- 716. The recommended **Non-Complying** rule (numbered 27.5.19 to accommodate an additional discretionary activity rule we will discuss shortly) therefore reads:

"Subdivision that does not comply with the minimum lot areas specified in Part 27.6 with the exception of the Jacks Point Zone which is assessed pursuant to Rule 27.5.17."

717. The final discretionary activity rule in this part of Chapter 27 is consequential on to a new zone recommended by the Stream 13 Hearing Panel for the Coneburn Industrial area. Amended to reflect the revised terminology we have recommended, it reads:

²⁶⁴ In relation to Submission 632: Supported in FS1097; Opposed in FS1217, FS1219, FS1252, FS1275, FS1277, FS1283 and FS1316

"Within the Coneburn Industrial Zone Activity Area 2a, subdivision which does not comply with the minimum lot areas specified in Part 27.6."

- 718. The next rule we need to consider is notified Rule 27.4.2(b) which identified as a noncomplying activity the further subdivision of an allotment previously used to calculate a minimum average density in the Rural Lifestyle Zone or Rural Residential Zone.
- 719. Submission 350 sought deletion of this particular rule. The submission provides reasonably detailed reasons for the relief sought. It is argued that the rule has been carried over from legacy plans and is not based on achieving the objectives of the PDP or on achieving good environmental outcomes. The rule is described as a technicality which should not apply because the parent lot has been subdivided before. The reference point should be whether the objectives of the Rural Lifestyle and Rural Residential Zones are met. It is also supported on efficiency grounds. These various points might have carried more weight had Mr Jeff Brown, who gave evidence for this submitter, addressed them in his evidence.
- 720. Having said that, we consider that there is a problem with the way the rule is worded. The concern the rule seeks to address (we infer) is one of *"environmental creep"* if subdividers are permitted to obtain consents on one basis and then make further application, leveraging off the initial consent to obtain a better outcome.
- 721. Accordingly, where a subdivision has been approved with the maximum number of lots meeting the average density requirements in the relevant zone, the applicant should be discouraged from "having another bite of the cherry". The test in the rule, however ("used to calculate the minimum average densities for subdivision") has wider application. In any subdivision in the Rural Lifestyle Zone, for instance, the average density will be calculated and compared to the average required (not less than 2 hectares). If the calculated average density is greater than 2 hectares, there may be room for a further subdivision in future with the average of the original subdivision remaining above 2 hectares. On the face of the matter, such a further subdivision would be a non-complying activity in terms of notified Rule 27.4.2(b). We do not consider that should be the case.
- 722. Another submission on this rule²⁶⁵ sought deletion of reference to the Rural Residential Zone. The submission argues that minimum average densities are not relevant to the Rural Residential Zone.
- 723. The submission is not quite correct. While minimum average densities are not provided for in the Rural Residential Zone generally, either under the ODP or under the PDP, they are provided for in the Bob's Cove Sub-Zone. On this rather slender basis (and because specification of this as a non-complying activity in the balance of the Rural Residential Zone will impose no costs on subdividers if they have not had to meet an average density requirement), we recommend retention of reference in the rule (now numbered 27.5.21) to the Rural Residential Zone.
- 724. Reverting to the substantive issue we have identified with the reformatted rule Mr Bryce recommended, we consider it would be addressed if the Rule were worded as follows: *"The further subdivision of one or more allotments that if undertaken as part of a previous subdivision would have caused that previous subdivision to exceed the minimum average density requirements for subdivision in the Rural Lifestyle Zone or the Rural Residential Zone."*

²⁶⁵ Submission 166

725. Notified Rule 27.4.2(c) provided that the subdivision of the building platform was a noncomplying activity. Mr Bryce recommended a slight change of wording to meet the concern expressed in Submission 166 that the notified rule wording lacked clarity. We agree with Mr Bryce's suggestion and recommend retention of notified **Non-Complying** Rule 27.4.2(c), renumbered 27.5.22 and amended to read:

"The subdivision of land resulting in the division of a building platform."

- 726. Notified Rule 27.4.2(d) provided that the subdivision of a residential flat from the residential unit it is ancillary to was a non-complying activity except where this is permitted in the Low Density Residential Zone. Submission 453 suggested that this rule was unclear and needed clarification.
- 727. Mr Bryce discussed the point in his Section 42A Report and suggested that it could be made clearer. We agree with his reasoning and accordingly we recommend that notified **Non-Complying** Rule 27.4.2(d) be renumbered 27.5.23 and amended to read:

"The subdivision of a residential flat from a residential unit."

728. Mr Bryce recommended inclusion of a new non-complying activity rule consequential on his reorganisation of the chapter. The specific issue is that standards related to servicing and infrastructure were formerly located in Section 27.5.4, but have been shifted to Part 27.7. Non-compliance with the standards in Section 27.5 was a non-complying activity under notified Rule 27.4.2. The effect of Mr Bryce's recommended new rule is to retain that position unchanged. We agree with that recommendation, subject only to amending the terminology to reflect our recommendations as to the heading of Section 27.7. Accordingly, we likewise recommend a new **Non-Complying** rule numbered 27.5.25 reading:

"Subdivision that does not comply with the requirements related to servicing and infrastructure in Rule 27.7.13."

- 729. Finally, under this general heading, and out of abundant caution, we recommend a new rule to catch any subdivision not otherwise addressed by any of the rules we have recommended. While we have not identified any subdivision activity that is not in fact covered by the rules, either in Section 27.5 or 27.7. we think it is prudent to have a default rule. Discretionary status for such a rule will maintain the status quo under notified Rule 27.4.1 and, to that extent, we recommend that that rule be retained. As with Rule 27.4.1, a catchall rule should come first in the group of rules.
- 730. Accordingly, we recommend that **Discretionary** Rule 27.4.1 be renumbered 27.5.6 and revised to read:

"Any subdivision that does not fall within any rule in Part 27.5 or Part 27.7."

731. Considering the rules we have recommended in our revised section 27.5, we believe that collectively they are the most appropriate way to achieve the Chapter 27 objectives and to implement the policies under those objectives.

8. SECTION 27.5 - RULES – STANDARDS FOR SUBDIVISION ACTIVITIES

8.1 Rule 27.5.1 – Minimum Lot Sizes

- 732. A large number of submissions were made on notified Section 27.5.1 (renumbered 27.6.1), which set out the minimum lot area in specified zones. Most of these submissions were transferred for consideration in the relevant zone hearings given the obvious linkages between minimum densities and the outcomes sought to be achieved in each zone. This was not possible in relation to the parts of Rule 27.5.1 (as notified) specifying minimum densities in the Rural, Rural Lifestyle, Rural Residential and Gibbston Character Zone because, by the time that decision was made, the hearings of submissions on those zone provisions had already occurred. Submissions related to densities in the Rural Lifestyle Zone were, however, deferred as a result of the Council's decision to undertake a structure planning process in the Wakatipu Basin²⁶⁶.
- 733. The Chair's direction provoked a degree of confusion on the part of submitters. Mr Ben Farrell gave evidence, and Mr Goldsmith made submissions for a group of submitter parties on the minimum average lot size in the Rural Lifestyle Zone in case that particular aspect had not been deferred along with the minimum lot size.
- 734. The minimum average density applied in the Rural Lifestyle Zone is inextricably connected to the minimum lot size. As we observed to Mr Goldsmith, it is necessary to know what the minimum lot size is before considering the minimum average, because the minimum average must necessarily be greater than the minimum if it is to serve any purpose. Accordingly, we think there is no value of entering into a discussion of the minimum average lot size separate from the minimum lot size and have proceeded on the basis that both should be deferred until the results of the Wakatipu Basin Structure Plan process are able to be considered.
- 735. The Stage 2 Variations now proposes rezoning of the Wakatipu Basin, with the result that there is no Rural Lifestyle Zoned land in that area. Accordingly, any consideration of minimum densities (and minimum average densities) within Rural Lifestyle Zoned land in the Wakatipu Basin will only need to be considered as a consequence of the decisions on the Stage 2 Variations altering that position.
- 736. As above²⁶⁷, no submitter sought to be heard in relation to Rural Lifestyle Zone Minimum lot density requirements outside the Wakatipu Basin, and we thus have no evidence to contradict the Council position that the notified minimum densities are appropriate in the balance of the District.
- 737. Notified Rule 27.5.1 stated minimum lot areas for a number of zones that we had understood (based on advice from counsel for the Council) would be the subject of a subsequent stage of the District Plan review process specifically the Township, Industrial A and B, Riverside and Hydro Generation Zone.
- 738. In his Section 42A Report, Mr Bryce recommended that those references be deleted. When we discussed the point with him, however, he could not identify for us any submission seeking that relief and in the legal submissions in reply for the Council, it was submitted that there was no jurisdiction to do so. The fact that some provisions of the PDP purport to apply to land not

²⁶⁶ Refer the Chair's procedural direction of 4 July 2016 discussed earlier

Refer Section 1.4 above

forming part of Stage 1 of the PDP review is problematic, to say the least. The key issues were canvassed in the Chair's Minute to the Council dated 12 June 2017²⁶⁸ albeit in the context of notations on the planning maps.

- 739. The point of particular concern to us is whether members of the public would have thought to go past advice that Stage 2 zones were not part of the PDP process, looking for standards for those zones buried in Chapter 27. The fact that it appears the sole submission on the minimum lot standards in section 27.5.1 for the Stage 2 zones is by the Council itself tends to reinforce that concern. It is also somewhat ironic that the staff recommendation is that the Council's own submission be rejected as being out of scope as not being within Stage 1 of the PDP.
- 740. In a subsequent hearing, relating to Chapters 30, 35 and 36 (Stream 5), the Council submitted that it would be appropriate to transfer provisions purporting to set noise limits for zones not within Stage 1 of the PDP to Stage 2. The Stream 5 Hearing Panel noted a number of reasons why it did not agree with that course of action. It concluded that reference to non-Stage 1 zones in the relevant rule was in error and that those references could and should be deleted under Clause 16(2)²⁶⁹. We have come to the same conclusion. In summary, if the zones are not part of Stage 1, they remain part of the ODP, and nothing in the PDP can change the provisions of the ODP. Their removal is not a substantive change to the PDP.
- 741. As a result, a relatively small number of submissions on notified Rule 27.5.1 require consideration at this point.
- 742. Following the order in which submissions are discussed in the Section 42A Report, the first zone Mr Bryce discussed was the Rural Residential Zone. He noted a submission²⁷⁰ seeking reinstatement of the ODP provisions governing any Rural Residential land at the north of Lake Hayes, which would require an 8000m² lot average. Mr Bryce recommended acceptance of that submission, but the land in question is proposed to be rezoned as part of the Stage 2 Variations. The submission will need to be reconsidered in that process.
- 743. The second zone discussed by Mr Bryce was the Rural Zone (mislabelled Rural General in the Section 42A Report). Mr Bryce noted two submissions²⁷¹ seeking a minimum lot size be specified for subdivisions within the Rural Zone and the Gibbston Character Zone and a minimum allotment size of 5 acres (2 hectares) in the Rural Zone respectively.
- 744. Mr Bryce recommended rejection of both submissions, referring to the reasoning of the section 32 evaluation to the effect that the absence of a minimum lot size prevents any *'development right'* arising in these zones and emphasising the desirability of maintaining the existing approach, based on landscape considerations.
- 745. We note that Mr MacColl did not seek to support NZTA's submission on this point and submitter 38 did not appear at the hearing to provide us with evidence that would cause us to reconsider the approach in the Section 32 Report supported by Mr Bryce.
- 746. Accordingly, we agree with Mr Bryce's recommendation that these submissions should be rejected.

²⁶⁸ Minute Concerning Annotations on Maps 12 June 2017

Report 8 at Section 18.1

²⁷⁰ Submission 26

²⁷¹ Submissions 719 and 38: Supported in FS1109; Opposed in FS1097 and FS1155

- 747. The next zone Mr Bryce discussed was the Jacks Point Zone. He noted Submission 762²⁷² seeking that the final specified *'minimum lot area'* should be referenced to *"all other activity areas"*.
- 748. Mr Bryce recommended this amendment be made in aid of efficient and effective plan administration.
- 749. The Stream 9 Hearing Panel has, however, identified broader issues with these provisions. Specifically, neither FP area will exist following revision of the Jacks Point Structure Plan, and the cross reference to Rule 41.5.8 should apply to subdivision in Residential Activity Areas, rather than 'other' areas. Our recommended table shows these amendments.
- 750. Mr Bryce also noted²⁷³ two submissions²⁷⁴ seeking amendment to the activity table in notified Rule 27.5.1 so that LDRZ land within the Queenstown Airport Outer Control Noise Boundary should have a minimum lot area of 600m². Mr Bryce recommended that these submissions be accepted in order to maintain the status quo established by ODP Plan Change 35 and thereby protect the operation of an item of regionally significant infrastructure. We note specifically the emphasis given by the Proposed RPS in that regard.
- 751. We agree with Mr Bryce's recommendation with the result that in that part of the table related to the renamed Lower Density Suburban Residential Zone, additional text is inserted as follows:

"Within the Queenstown Airport Air Noise Boundary and Outer Control Boundary: 600m²."

- 752. We note that the Hearing Panel hearing submissions on the residential zones (Stream 6) has recommended²⁷⁵ that the Large Lot Residential Zone be separated into two zones (Large Lot Residential Zone A and B respectively) and that the minimum densities in these zones be 2000m² and 4000m² respectively. We recommend consequential amendment of Rule 27.6.1 accordingly. Insertion of the Coneburn Industrial Zone and special provisions for the Rural Residential Zone at Camp Hill, as recommended by the Stream 13 Hearing Panel, has likewise created a need for consequential amendments to insert minimum lot sizes for those areas. The Stream 13 Panel has also recommended deletion of the Queenstown Heights Sub-Zone, and so minimum lot sizes are no longer required for that area.
- 753. Finally, a consequence of the Stream 8 Hearing Panel rezoning Wanaka Airport from Rural to Airport Zone and the recommendation of that Panel that the subdivision provisions applying to the Airport Zone at Wanaka mirror those applying to the Rural Zone²⁷⁶, is that the reference to "Airport Mixed Use" needs to be changed to "Airport Zone". We have not had any recommendations for other changes to the minimum lot areas in other zones from Hearing Panels considering those matters.

²⁷² Opposed in FS1217, FS1219, FS1252, FS1277, FS1283 and FS1316

²⁷³ Section 42A Report at 16.1

²⁷⁴ Submissions 271 and 433: Opposed in FS1097 and FS1117

²⁷⁵ Refer Report 9A at Section 16.1

Refer Report 11 at Section 61.1

- 754. Lastly, we record that the Stage 2 Variations have proposed deletion of some line items in renumbered section 27.6 (and addition of others). Our recommended Chapter 27 greys out the existing provisions proposed to be changed.
- 755. More generally, the format of (now) Rule 27.6.1 was the subject of criticism²⁷⁷. It was suggested that it be redrafted to be clearer. We agree with Mr Bryce's view that the table of minimum lot sizes is clear (or in reality, as clear as it is possible to be, given the need for district-wide provisions in this area). However, we recommend both a minor change to the description of average net site area in the opening words of the rule, and an Advice note referring the reader to the rules governing non-compliance with the minimum site areas to assist readability.
- 756. Notified Section 27.5.1 had 7 sub-rules followed by two further rules governing subdivision associated with infill development and subdivision associated with residential development on small sites in the (now) Lower Density Suburban Residential Zone. As part of the reorganisation of the chapter recommended by Mr Bryce, these provisions have been shifted either into our renumbered Section 27.5 or into the zone and location specific rules in renumbered Section 27.7. We agree that with one exception, they are more appropriately grouped with these other provisions and we will consider them in that context. The exception is notified Rule 27.5.1.3 which related to minimum size requirements (for access lots, utilities, roads and reserves) and which more properly should remain with renumbered 27.6.1.
- 757. This provision was the subject of a submission²⁷⁸ that sought that it also state that lots created for the specified purposes shall not be required to identify a building platform. Mr Bryce recommended rejection of this submission on the basis that the requirement for a building platform (refer renumbered Rule 27.7.8) stated that it relates to allotments created for the purposes of containing residential activity. As Mr Bryce observed, the suggested addition is therefore unnecessary and we likewise recommend rejection of the submission.
- 758. The end result is, however, that a renumbered Section 27.6 is limited to minimum lot area standards and we recommend that the heading of the section be amended to reflect that, and therefore to read:

"Rules – Standards for Minimum Lot Areas."

759. We record that having considered the alternatives open to us on the few matters the subject of submission in renumbered 27.6.1, we believe that the recommended provisions represent the most appropriate way to achieve the Chapter 27 objectives, and the most appropriate way to implement the policies relevant to those objectives.

8.2 Zone and Location Specific Rules

760. In his Section 42A Report, Mr Bryce noted three submissions²⁷⁹ that sought that subdivision undertaken in accordance with a Structure Plan or Spatial Layout Plan identified in the PDP be a controlled activity. Notified Rule 27.4.3 provided that it is was restricted discretionary activity. Mr Bryce supported controlled activity status on the basis that a Structure Plan/Spatial Layout Plan provides a level of certainty to both proponents and decision-makers

²⁷⁷ Submission 631

²⁷⁸ Submission 635

²⁷⁹ Submissions 456, 632 and 696: Supported in FS1097; Opposed in FS1217, FS1219, FS1252, FS1275, FS1277, FS1283 and FS1316

as to what is expected in terms of subdivision design, and the fact that the Structure Plan/Spatial Layout Plan has been identified through a Plan Change process means that opportunities, constraints and effects of the future subdivision and land use activities have already been identified.

- 761. We agree that where a Structure Plan or similar document has been incorporated in the PDP there are good grounds for taking a less restricted regulatory approach to subdivision that is consistent with the Structure Plan.
- 762. Mr Bryce suggested a number of matters of control to accompany a new controlled activity rule in his Section 42A Report, that were further refined in his reply evidence. We have no issue in principle with the matters of control other than that the language should largely, parallel that discussed in Section 2.1, but we consider that the initial description of the activity recommended by Mr Bryce needs amendment in three respects. First, Mr Bryce suggested that the cross reference to a Structure Plan should test whether subdivision is undertaken *"in accordance with"* the document. We consider that requiring consistency with the document would be a better test given that Mr Bryce proposes that in each of the following rules dealing with areas that are currently the subject of a Structure Plan or like document, consistency with the document is a suggested matter of control.
- 763. Secondly, the suggested rule refers to Structure Plans, Spatial Layout Plans and Concept Development Plans, reflecting the range of different documents that are already identified and included in the District Plan. We think it would be more efficient if the term "*Structure Plan*" were defined to include documents that fulfil a similar function. Ideally, a new definition would also outline the minimum requirements for a 'Structure Plan' to be included in the PDP, but as discussed earlier, the policy gap in this regard will need to be filled by a variation.
- 764. Thirdly, we consider that it is not sufficient that a Structure Plan is *"identified"* in the PDP. We believe it should be *"included"* within the PDP so the key aspects of subdivision design are apparent to the readers of the Plan, and there can be no doubt as to whether the requirements for controlled activity status are met. As discussed shortly, there is also a technical problem with the approach in the notified PDP because Structure Plans do not meet the tests for incorporation by reference in Clause 30 of the First Schedule.
- 765. In summary, therefore, we recommend inclusion of a new controlled activity rule numbered 27.7.1, to replace notified Rule 27.4.3 that reads as follows:

"Subdivision consistent with a Structure Plan that is included in the District Plan. Control is restricted to:

- a. subdivision design, and any consequential effects on the layout of lots and on lot sizes and dimensions
- b. internal roading design and provision, and any consequential effects on the layout of lots, and on lot sizes and dimensions;
- c. property access and roading;
- d. esplanade provision;
- e. the adequacy of on site measures to address the risk of natural and other hazards on land within the subdivision;
- f. fire fighting water supply;
- g. water supply;
- h. stormwater design and disposal;
- *i.* sewage treatment and disposal;

- *j.* energy supply and telecommunications, including adverse effects on energy supply and telecommunication networks;
- k. open space and recreation;
- *I. ecological and natural values;*
- m. historic heritage;
- n. easements;
- o. any additional matters relevant to achievement of the objectives and policies in part 27.3 of this Chapter.
- 766. Associated with this Rule we recommend to the Stream 10 Hearing Panel that a new definition be inserted in Section 2 of the PDP worded as follows:

"Structure Plan means a plan included in the District Plan, and includes Spatial Development Plans, Concept Development Plans and other similarly titled documents."

- 767. Notified Section 27.7.3 is headed "Kirimoko Structure Plan Matters of Discretion for Restricted Discretionary Activities".
- 768. Submission 656 sought enlargement of the discretion provided over earthworks and greater specification of aspects of subdivision design the subject of discretion.
- 769. Initially, Mr Bryce recommended acceptance of the submission²⁸⁰.
- 770. By his reply evidence, Mr Bryce had come to the view that the specific matters of control needing to be considered in relation to the Kirimoko could be substantially reduced. Mr Bryce did not discuss in his reply evidence his reasons for coming to this conclusion, but we infer that some of the matters were considered redundant in the light of other recommended PDP provisions (particularly the matters of assessment Mr Bryce recommended be introduced as part of his reply evidence).
- 771. We agree with that and we think that Mr Bryce's recommended rule might be further pruned to remove duplication. In particular, given our recommendation that consistency with a structure plan should be a precondition to Rule 27.7.1, it is not necessary to refer to such consistency as an additional matter of control in this rule. Similarly, given that subdivision design is a matter of control under Rule 27.7.1, further reference to it is not required in this rule.
- 772. We also consider that some amendment of the language is required to reflect the fact that the rule is specifying matters of control rather than (as was the case for notified Section 27.7.3) matters of discretion, to which particular regard had to be had.
- 773. In summary, therefore, we recommend that section 27.7.3 be renumbered 27.7.2 and revised to read:

"In addition to those matters of control under Rule 27.7.1, any subdivision of the land shown on the Kirimoko Structure Plan included in Part 27.13, the following shall be additional matters of control:

- a. roading layout;
- b. the provision and location of walkways in the green network;
- c. the protection of native species as identified on the Structure Plan as green network."

²⁸⁰ Section 42A Report at 22.12

- 774. Because this section of the PDP contains other provisions related to Kirimoko, we think it would be clearer if all of those provisions were collected under a single heading. We have therefore numbered the rule above 27.7.2.1 under the heading "27.7.2 Kirimoko". We will discuss the balance of provisions under that heading shortly.
- 775. Rule 27.7.3.1 in Mr Bryce's revision of Chapter 27 (relocated from notified Policy 27.7.6.1) related to the Ferry Hill area. The Stage 2 Variations propose deletion of these provisions and so we need say no more about them
- 776. Mr Bryce recommended that the next provision in his reformatted section 27.7 relate to the Jacks Point Zone. By his reply evidence, Mr Bryce had recommended that the sole additional matter of control that needed to be referenced, consequential on other provisions he had recommended, was consistency with the Jacks Point Zone Structure Plan. For the reasons discussed above in relation to the Kirimoko area, it is not necessary to provide another rule solely for that purpose we do not therefore recommend inclusion of the rule suggested by Mr Bryce.
- 777. The next two rules Mr Bryce suggested in this part of the revised Chapter 27 related to the Peninsula Bay area and were derived from notified Section 27.8.2.1. As notified, that provision read:

"No subdivision or development shall take place within the Low Density Residential Zone at Peninsula Bay unless it is consistent with an Outline Development Master Plan that has been lodged with and approved by the Council."

- 778. The sole primary submission on Section 27.8.2.1 supported its continued inclusion²⁸¹. While two further submissions²⁸² opposed that submission, given the permissible ambit of further submissions discussed in the Hearing Panel's Report 3, these further submissions do not take the matter further.
- 779. This rule needs to be read together with heading of Section 27.8 and Section 27.8.1 that preceded it.
- 780. The heading of Section 27.8 as notified was:

"Rules – Location Specific Standards."

- 781. Section 27.8.1 contained a general provision stating that activities not meeting the standards specified in Section 27.8 should be non-complying activities, unless otherwise specified.
- 782. Mr Bryce recommended that consequential on his recommended revision of the format of Chapter 27, Section 27.8.2.1 should be converted to two rules, one a controlled activity rule (for subdivision or development consistent with the Outline Development Master Plan) and the second, a non-complying rule (for development which is inconsistent with the Outline Development Master Plan).
- 783. Unlike the rules that we have been discussing however, the Outline Development Master Plan for Peninsula Bay is not contained in the PDP.

²⁸¹ Submission 378

²⁸² FS1049 and FS1095

- 784. Nor is it even clear whether this is an existing document or one that might be "approved" by the Council in future. The way that notified Section 27.8.2.1 is framed, however, suggests that even if an Outline Development Master Plan has already been approved, there might yet be a successor. Be that as it may, the reference in the notified PDP to this Outline Development Master Plan, and the suggestion that the activity status of future subdivision and development should be dependent on whether there is such a plan (and whether the subdivision or development in question is consistent with it), raises questions as to whether this is permissible in the light of the Environment Court decisions on declarations sought in relation to the use of framework plans in the context of the Proposed Auckland Unitary Plan²⁸³ discussed in our Report 1.
- 785. Given the conclusions reached by the Hearing Panel in Report 1, this then requires us to determine what we can and should do with Section 27.8.2.1 of the notified PDP given that the only submission on it specifically seeks its retention.
- 786. Section 27.8.2.1 is framed in directive terms rather than as a standard in the ordinary sense of that term. From that point of view, it does not sit easily within the notified section 27.8.
- 787. Nor is it altogether clear to us what the rule status is intended to be for subdivision or development that is consistent with an approved Outline Development Master Plan. Mr Bryce has treated the Peninsula Bay *"Outline Development Master Plan"* as a Structure Plan, which might suggest that under the notified PDP, it fell within Rule 27.4.3. If that were the case, it would be a restricted discretionary activity with discretion restricted to matters specified in Part 27.7. Rule 27.4.3 referred, however, to a structure plan or spatial layout plan, which does not suggest an intention that the rule apply to all plans that might be considered to fall within a generic reference to structure plans. In addition, the only matters specified in Part 27.7 related to Peninsula Bay refer to provision of public access and are not framed as matters of discretion, so it would not seem to have been intended that Rule 27.4.3 would apply to the Peninsula Bay area on that ground also.
- 788. The end result therefore, is that we consider that under the notified PDP, subdivisions would fall within the default discretionary activity rule if consistent with an approved Outline Development Master Plan, and if not, then as non-complying activities.
- 789. Given our conclusion that subdivisions in most zones might appropriately be dealt with as restricted discretionary activities, we consider that the best outcome in the light of the Environment Court's guidance in the Auckland framework plan cases is that Section 27.8.2.1 be deleted as a consequential amendment to our acceptance (in part) of submissions seeking that all subdivision activities be controlled activities, and Mr Bryce's recommendation of two rules to be inserted in substitution in revised section 27.7 not be accepted. That will leave subdivision in the Peninsula Bay area as a restricted discretionary activity under our recommended Rule 27.5.7. If, in the future, the Council and/or the Peninsula Bay JV wish that further subdivision be considered as a controlled activity, then the Outline Development Master Plan applying to that area will need to be incorporated in the PDP by way of variation or plan change. Because, however, the end result is beneficial to the submitter, compared to the relief sought, we have classified the submission as 'Accepted in Part'.
- 790. The next provision recommended by Mr Bryce related to the Kirimoko area. The provisions Mr Bryce recommended are derived from notified Section 27.8.3.

²⁸³ *Re Application for declarations by Auckland Council* [2016] NZ EnvC 056 and [2016] NZ EnvC 65

- 791. Those provisions were the subject of a specific submission²⁸⁴ that sought inclusion of an additional standard related to post development stormwater runoff (that would require that during a 1 in 100year event stormwater runoff is no greater than the pre-development situation).
- 792. Mr Bryce recommended rejection of that submission on the basis of the Council's engineering evidence (initially Mr Glasner, but adopted by Mr Wallace) that the Council's Code of Practice requires that post development stormwater runoff be no greater than pre-development runoff up to and including in a 1 in 20-year event. Mr Wallace's evidence was that designing stormwater runoff management systems for a 1 in 100 year event would create a significant level of over-design which would in turn add significantly to the Council's maintenance costs.
- 793. The submitter in question did not appear to support its submission with evidence that would contradict that provided by Council. On this basis, we agree with Mr Bryce's recommendation.
- 794. Mr Bryce therefore suggested only grammatical changes to frame the notified provisions more clearly as standards or conditions, failure to comply with which would properly cause the activity to default to non-complying status.
- 795. We agree with the suggested changes. The only additional change we recommend is to correct a typographical error (referring to the Rural General Zone), to amend the cross reference to the Structure Plan to be consistent with the language of 27.7.2.1 and (as discussed above) to relocate the rule to follow Rule 27.7.2.1. Accordingly, we recommend inclusion of new **Non-Complying** Rules 27.7.2.2-4 text, reading:

"Any subdivision that does not comply with the principal roading layout and reserve network depicted in the Kirimoko Structure Plan included in Part 27.13 including the creation of additional roads, and/or the creation of accessways for more than 2 properties.

Any subdivision of land zoned Rural proposed to create a block entirely within the Rural Zone to be held in a separate Certificate of Title;

Any subdivision of land described as Lots 3 to 7 and Lot 9 DP300734, and Lot 1 DP304817 (and any title derived therefrom) that creates more than one lot that has been included in its legal boundary land zoned Rural."

- 796. The next rule recommended by Mr Bryce related to the Bob's Cove Rural Residential Sub-Zone and was derived from notified Sections 27.8.5.1 and 27.8.5.2. Those provisions were not the subject of specific submission by any party and Mr Bryce recommended that they be reproduced unchanged save for the formatting necessary to express them more clearly as standards/conditions. We agree, and our recommended revised Chapter 27 includes Mr Bryce's provisions in a new Rule 27.7.3.
- 797. The next rule recommended by Mr Bryce related to the Ferry Hill Rural Residential Sub-Zone and was derived from notified Sections 27.8.6.1-8 inclusive. These provisions are proposed to be deleted in the Stage 2 Variations and so we need not consider them further.
- 798. The next rule recommended by Mr Bryce related to Ladies Mile and derived from notified Section 27.8.7.1. There were no specific submissions seeking change to these provisions and

²⁸⁴ Submission 656

Mr Bryce recommended that they be amended only to express them more clearly as standards or conditions, failure to comply with which might prompt a shift to non-complying status.

- 799. We agree, and our revised Chapter 27 shows these provisions as recommended Rule 27.7.4.
- 800. The next rule recommended by Mr Bryce related to Jacks Point and derived from notified Sections 27.8.9.1 and 27.8.9.2.
- 801. These provisions were the subject of two submissions. The first²⁸⁵ sought minor changes to 27.8.9.2 by way of clarification rather than substantive change. Mr Bryce recommended acceptance in part with the suggestions made by the submitter, that were in practice subsumed within the reformatting that Mr Bryce recommended.
- 802. The second submission²⁸⁶ sought that Rule 27.8.9.2 make provision, where discretion was restricted to traffic and access, to also include the ability to provide and support public transport services, infrastructure, and connections. Mr Bryce recommended rejection of this submission on the basis that as the rule in question relates to the Jacks Point Zone conservation lots, within the identified Farm Preservation Activity Area, the matters sought to be referenced by the submitter were not applicable.
- 803. Mr Bryce recommended retention of the existing provisions with consequential amendments reflecting the reformatting exercise he had undertaken in response to more general submissions discussed earlier.
- 804. Mr Bryce also recommended specific recognition of the Hanley Downs part of Jacks Point, accepting in this regard, Mr Wells evidence discussed earlier in the context of recommended Rule 27.5.17.
- 805. We largely agree with Mr Bryce's recommendations. Notified rule 27.8.9.2 is, however, no longer required following deletion of the FP1 Activity Area from the Jacks Point Structure Plan. It should be deleted as a consequential change. In addition, as well as consequential renumbering and reformatting, we recommend expanding the matters of discretion so that they are consistent with our recommendations in relation to Rule 27.7.1, and address the matters made relevant by recommended Policies 27.3.7.4 and 27.3.7.7. We also suggest amending the text to refer to the Jacks Point Structure Plan as being contained in Part 27.13 and insert a new Rule 27.7.5.3, reflecting a recommendation we have received from the Stream 13 Hearing Panel²⁸⁷.
- 806. Mr Bryce next recommended a rule to govern subdivision within the Millbrook Resort Zone that is inconsistent with the Millbrook Resort Zone Structure Plan, reflecting his observation that there does not appear to be any rule governing non-compliance with that Structure Plan. Mr Bryce recommended that subdivision in this case be a discretionary activity. Given that operation of notified Rule 27.4.1 would have had that effect in any event, this is not a substantive change. We agree with Mr Bryce that it is helpful, however, to be specific in this case. Accordingly, we recommend inclusion of a new Rule 27.7.6 along the lines suggested by Mr Bryce. The only amendments we would suggest would be that the rule cross reference the Millbrook Resort Zone Structure Plan as located in Chapter 27 and correction of a minor typographical error.

²⁸⁵ Submission 762: Opposed in FS1217, FS1219, FS1252, FS1277, FS1283 and FS1316

²⁸⁶ Submission 798

Refer Report 17-8Part I

- 807. We should note that we recommend inclusion of three additional site/zone specific rules under this heading, the first two related to the Coneburn Industrial Zone and the Frankton North area and numbered 27.7.7 and 27.7.9 respectively, consequential on the recommendations of the Stream 13 Hearing Panel, and the last related to the West Meadows Drive area and numbered 27.7.8, reflecting recommendations from the Stream 12 Hearing Panel.
- 808. Lastly, and more generally, we note that many of the site-specific standards in this part of Chapter 27 do not fit easily into the structure we recommend on Mr Bryce's advice. We suspect they may be legacy provisions rolled over from the ODP. Renumbered Rule 27.7.4.1 a. for instance, was notified as a standard governing subdivision on Ladies Mile. It does not read as a standard and it would be difficult to apply as such. There were no submissions on it, and hence Mr Bryce (understandably) did not focus on it. Even if there had been a submission giving us some scope to amend (or delete) it, we were unsure what role it was intended to have. We recommend that the Council review the provisions in this section to identify any that are past there 'use-by' date, or that need reframing to meet their intended purpose.

8.3 Building Platform and Lot Dimensions

- 809. Mr Bryce next recommended inclusion of rules relocated from notified Rule 27.5.1.1 (related to building platforms) and 27.5.1.2 (related to site dimensions).
- 810. Addressing first notified Rule 27.5.1.1, this was the subject of one submission²⁸⁸ seeking that the maximum dimensions of a building platform in the Rural Lifestyle Zone be specified to be 600m² (rather than 1000m²) as at present. Mr Bryce recommended rejection of that submission on the basis that flexibility as to building platform size is often required.
- 811. In our discussion of the restricted discretionary activity rule we have proposed for subdivision within the Rural Lifestyle Zone (27.5.8), we have recommended retention of a discretion over the size of building platforms. We regard that as a more appropriate solution than arbitrarily reducing the maximum building platform size in the Rural Lifestyle Zone, particularly given that the submitter did not appear to provide us with evidence that would have given us confidence that a reduced maximum building platform size would be appropriate in every instance.
- 812. Accordingly, we agree with Mr Bryce's recommendation that notified Rule 27.5.1.1 might be retained unamended, save only for relocating it in Section 27.7, and numbering it 27.7.10.
- 813. Turning to notified Rule 27.5.1.2, the only submissions on this provision²⁸⁹ supported retention of particular aspects of the rule.
- 814. Mr Bryce recommended, however, deletion of specific reference to the Township Zone on the basis that it was not part of Stage 1 of the PDP. For the reasons discussed earlier, in relation to revised section 27.6, we agree that this is the appropriate outcome. The only other amendment to notified provision 27.5.1.2 recommended Is to insert the word *"lots"* rather than *"sites"* for clarity and to renumber it 27.7.11.
- 815. Before going on the next rule Mr Bryce recommended, we need to address the position if either of renumbered rules 27.7.8 and 27.7.9 are not complied with. Under the notified plan, this fell within Rule 27.4.2 as a non-complying activity.

²⁸⁸ Submission 367: Opposed in FS1150 and FS1325

²⁸⁹ Submission 208, 596, 775, 803

816. We have not identified any submission seeking to change that position. We therefore recommend a new Rule 27.7.12 be inserted as follows:

"Subdivision applications not complying with either Rule 27.7.10 or Rule 27.7.11 shall be non-complying activities."

8.4 Infill subdivision

- 817. The next rule Mr Bryce discussed related to subdivision associated with infill development which he recommended be relocated from notified Rule 27.5.2.
- 818. This rule was the subject of a number of submissions. Several submissions²⁹⁰ sought that the definition of an established residential unit should turn on whether construction has reached the point of roof installation rather than whether a Building Code of Compliance certificate has been issued.
- 819. In addition, Submission 275 sought to amend 27.5.2 so that in the High Density Residential Zone the minimum lot size need not apply to any lots being created which contain a residential unit, provided that any vacant lots also being created do meet the minimum lot size. Lastly, Submissions 208 and 433²⁹¹ sought deletion of the rule.
- 820. In his Section 42A Report, Mr Bryce acknowledged that the submitters opposing recognition of a Building Code of Compliance Certificate as the sole determinant of whether a residential unit has been established had a point, given that the concept of Building Code of Compliance Certificates dates only from 1992, and therefore a large number of *"established"* residential units will not have such a certificate. He recommended that the rule be made more explicit that completion of construction to not less than the installation of the roof be an alternative to issue of a Building Code of Compliance Certificate as a means to define an established residential unit for the purposes of this rule. We agree with his recommendation in that regard.
- 821. Mr Bryce did not explicitly discuss Submission 275 in his Section 42A Report and the submitter did not appear to elaborate on the submission.
- 822. Reading the submission in context, it appears to us that the submission on this point is associated with a broader request for relief related to (and reducing) the minimum lot areas for the High Density Residential Zone²⁹². We think that that is the appropriate context for consideration of the merits of the submission rather than broadening the ambit of this particular rule, which essentially sought to recognise the reality of existing lawful residential developments and provide that title boundaries might be brought into line with those developments.
- 823. The breadth of Submission 169 is also difficult to address in this context particularly in the absence of any evidence from the submitter that might satisfy us that the effects of infill development can be addressed by conditions in all locations (and identifying appropriate areas of control).

²⁹⁰ Submissions 166, 169, 389 and 391

²⁹¹ Opposed in FS1097 and FS1117

²⁹² Submission 169 also appears to be linked to more wide-ranging relief, seeking controlled activity status for a single infill unit subdivision in any zone.

- 824. Deletion of the rule sought in Submission 433 was also part of broader relief; in this case, which sought to carry over the provisions of ODP Plan Change 35 into the PDP and thereby protect the ongoing operations of Queenstown Airport. As we will discuss shortly, Mr Bryce recommended an amendment to the following rule to address the submission. When the representatives of the QAC appeared before us, Ms O'Sullivan giving planning evidence for the submitter, supported that relief and did not provide evidence suggesting why it should be broadened to this particular rule. This accorded with our understanding of QAC's position which sought to avoid intensification of residential activities within the defined Airport noise boundaries. Given that this particular rule relies on dwellings already having been established, aligning the title position with the existing pattern of development would appear to have no effect on the airport's operations.
- 825. The reasons for Submission 208 indicated that the concern of that submitter was for maintenance of amenity in the High Density Residential Zone. Mr Bryce did not discuss the submission specifically and the submitter did not provide evidence to support its submission. In the absence of an evidential basis for the submission, we do not recommend deletion of this provision.
- 826. In summary, therefore, we accept Mr Bryce's recommended rule which is numbered 27.7.13 in our revised Chapter 27, save only for correction of internal cross reference numbering and amending the reference to the former Low Density Residential Zone.
- 827. The revised rule we recommended is therefore worded:

"The specified minimum allotment size in Rule 27.6.1, and minimum dimensions in Rule 27.7.9 shall not apply in the High Density Residential Zone, Medium Density Residential Zone and Lower Density Suburban Residential Zone where each allotment to be created, and the original allotment, all contain at least one established residential unit (established meaning a Building Code of Compliance Certificate has been issued or alternatively where a Building Code of Compliance Certificate has not been issued, construction shall be completed to not less than the installation of the roof)."

- 828. The next rule Mr Bryce discussed was derived from notified Rule 27.5.3.1 and related to circumstances where the minimum allotment size in the (now) Lower Density Suburban Residential Zone does not apply.
- 829. Submissions on it sought variously clarification of the interrelationship with Rule 27.5.2²⁹³ (now 27.7.11), deletion and a more enabling approach generally²⁹⁴, deletion²⁹⁵, and revision to make the rule "*more practical*"²⁹⁶.
- 830. Mr Bryce did not discuss the apparent overlap between Rules 27.5.2 and 27.5.3 (to the extent both applied to the Lower Density Suburban Residential Zone). We think there is a logic to the distinction between the rules given that Rule 27.5.2 applied in the three specified zones and addressed the situation where residential units actually exist, whereas Rule 27.5.3 was limited to the (now) Lower Density Suburban Residential Zone and addressed the situation where residential units actually exist, whereas the situation where residential units actually exist.

²⁹³ Submission 169

²⁹⁴ Submission 166

²⁹⁵ Submission 433: Opposed in FS1097 and FS1117

²⁹⁶ Submission 453

- 831. We do not recommend acceptance of Submission 166. The submitter did not appear to amplify their submission and we consider that we have addressed the more general issues it poses elsewhere in this report.
- 832. The request for deletion by Submission 433 was addressed by Mr Bryce's recommendation that the rule not apply within the Airport noise boundaries defined in the Plan.
- 833. We agree with that approach although we consider it needs to be clearer that any reference to the Air Noise Boundary and Outer Control Boundary should be as defined in the planning maps.
- 834. Lastly, Mr Duncan White gave evidence in support the submissions of Patterson Pitts Partners (Wanaka) Limited²⁹⁷. He explained that the reference to more practical provisions related to the changes to the land transfer system (including the establishment of electronic titles for land) and the interrelationship of section 221 registrations with certification under section 224(c). For our part, we were grateful for the assistance provided by Mr White and his colleague Mr Botting on these matters. Mr Bryce recommended acceptance of the suggestions in the submission and we concur. Mr White raised other issues of the practical application of this rule. In particular, he queried whether it was appropriate for District Plan requirements like the maximum building height and the limitation of one residential unit per lot to be locked in by consent notices. He also noted the potential issues posed by changes of design requiring a cancellation or variation of the consent notice with consequent costs on the landowner. Lastly, Mr White queried the position if a consent or certificate of compliance has lapsed. Mr Bryce did not recommend additional changes to address these issues. In his reply evidence²⁹⁸, he expressed his view that any additional costs associated with the need to vary a consent notice were outweighed by the benefits derived from investment certainty.
- 835. Many of the points about which Mr White expressed concern are in landowners' own hands to address. Certificates of compliance and land use consents might be granted for generic designs. How specifically or how widely an application for either is framed is a matter for a landowner. Similarly, if a landowner has a certificate of compliance or land use consent that is in danger of lapsing, they can apply to extend the lapse period under section 125 of the Act.
- 836. While Mr White had a point regarding the desirability of using consent notices only to bind the subdivider to planning requirements that require compliance on an ongoing basis, these particular requirements (building height and number of lots) are key to the effects of residential development on an ongoing basis. We therefore agree with Mr Bryce's recommendation in this regard.
- 837. The only additional amendments we recommend are a minor grammatical change (to refer to *'the'* residential unit(s), consistent with the first part of the rule) amendment of the zone name consequential on the Stream 6 Hearing Panel's Report, a clarification of the type of resource consent required, and some internal renumbering and reformatting for consistency.
- 838. In summary, therefore, we recommend that notified Rule 27.5.3 be renumbered 27.7.14 and amended to read:

"Subdivision associated with residential development on sites less than 450m² in the Lower Density Suburban Residential Zone.

²⁹⁷ Submission 453

²⁹⁸ N Bryce, Reply Statement at 10.4

- 27.7.14.1 In the Lower Density Suburban Residential Zone, the specified minimum allotment size in Rule 27.6.1 shall not apply in cases where the residential units are not established, providing:
 - a. a certificate of compliance is issued for the residential unit(s) or,
 - b. a land use consent has been granted for the residential unit(s).

In addition to any other relevant matters, pursuant to s221 of the Act, the consent holder shall register on the Computer Freehold Register of the applicable allotments:

- a. that the construction of any residential unit shall be undertaken in accordance with the applicable certificate of compliance or land use consent (applies to the additional undeveloped lot to be created);
- b. the maximum building height shall be 5.5m (applies to the additional undeveloped lot to be created);
- c. there shall be not more than one residential unit per lot (applies to all lots).
- 27.7.14.2 Rule 27.7.14.1 shall not apply to the Lower Density Suburban Residential Zone within the Queenstown Airport Air Noise Boundary and Outer Control Boundary as shown on the planning maps."

8.5 Servicing and Infrastructure Requirements

- 839. The next rule Mr Bryce discussed are a series of provisions contained in notified Section 27.5.4 which was entitled "*Standards relating to servicing and infrastructure*", but which are in fact limited to water supplies. These provisions were the subject of submissions from the telecommunication companies²⁹⁹ seeking insertion of a new standard regarding telecommunication reticulation and, in one case, electricity connections. Putting those matters aside for the moment, the only submissions on the existing provisions related to water supply supported them³⁰⁰, although Submission 166 did seek clarification as to the Council's intention regarding what capacity potable water supply should be available to lots where no communal owned and operated water supply exists. The submission observed that the rule appeared to be at variance from current Council standards.
- 840. Mr Wallace provided the answer to that question: the current Council Code of Practice requires provision for 2100 litres per day, which covers both potable and irrigation water supply, and is designed for a reticulated system. Mr Wallace advised that where a reticulated system is not available, the minimum requirement is 1000 litres per day (as per the notified rule) with the subdivider needing to identify what supply will be available for irrigation separately.
- 841. Mr Bryce however recommended that provisions in the notified Rule 27.5.4.1 referring to zones not covered by Stage 1 of the PDP process be deleted. For the reasons already discussed, we concur and recommend those references be deleted pursuant to Clause 16(2). In the case of the reference to the Corner Shopping Centre Zone, this should be corrected to the Local Shopping Centre Zone on the same basis, as should the reference to the Airport Mixed Use Zone be changed to Airport Zone Queenstown.

²⁹⁹ Submissions 179, 191, 421 and 781: Supported in FS1132; Opposed in FS1097, FS1117 and FS1164

³⁰⁰ Submissions 453, 586, 775 and 803

- 842. Apart from a minor grammatical change in the opening words of what was notified Rule 27.5.4.1, and some internal renumbering for consistency, the only substantive amendments we recommend are to make the first rule (providing that all lots must be connected to a reticulated water supply) subject to the third rule (which provides the position where no reticulated water supply exists) and to correct the references to the Millbrook Resort and Waterfall Park Zones.
- 843. In summary, therefore, we recommend that notified Rules 27.5.4.1-3 be renumbered 27.7.15.1-3 and amended to read:
 - "27.7.15.1 Subject to Rule 27.7.15.3, all lots, other than lots for access, roads, utilities and reserves except where irrigation is required, must be provided with a connection to a reticulated water supply laid to the boundary of the net area of the lot, as follows:
 - To a Council or community owned and operated reticulated water supply:
 - a. Residential, Business, Town Centre, Local Shopping Centre Zones and Airport Zone - Queenstown;
 - b. Rural-Residential Zones at Wanaka, Lake Hawea, Albert Town, Luggate and Lake Hayes;
 - c. Millbrook Resort Zone and Waterfall Park Zone.
 - 27.7.15.2 Where any reticulation for any of the above water supplies crosses private land, it should be accessible by way of easement to the nearest point of supply.
 - 27.7.15.3 Where no communal owned and operated water supply exists, all lots other than lots for access, roads, utilities and reserves, shall be provided with a potable water supply of at least 1000 litres per day per lot."
- 844. Turning to infrastructure services other than water supplies, Mr Bryce drew our attention in his Section 42A Report to the interrelationship with renumbered Policy 27.2.5 which indicates an intention to generally require connections to electricity supply and telecommunication systems at the boundary of lots. He recommended a new standard related to provision of telecommunication reticulation to allotments in new subdivisions.
- 845. We discussed with Mr Bryce whether the suggested standard was consistent with the policy emphasis in recommended Policy 27.2.5.16 on providing flexibility to cater for advances in telecommunication and computer media technology. Mr Bryce's view was that it was broadly consistent. Mr Bryce also agreed with our suggestion that it was desirable to include an equivalent rule/requirement related to electricity.
- 846. The submissions from telecommunications companies sought to introduce an emphasis on telecommunication reticulation meeting the requirements of the network provider. We also note further submissions on this point seeking to emphasise the commercial nature of the arrangements between landowners and telecommunication service providers and the potential, given changing technology, for self-sufficiency³⁰¹.
- 847. In some ways, electricity supply is rather easier to address than telecommunications. Unless a property is 'off-grid', there must be an electricity line to the boundary, and in our view, this should be a subdivision standard.

³⁰¹ Further submissions 1097, 1132, 1117 and 1164

- 848. With telecommunication technology increasingly offering connection options not involving hard wiring, this is somewhat more problematic. We are also wary of recommending rules that enable the telecommunication companies to leverage the position for their commercial advantage.
- 849. We have come to the view that while subdivision standards might legitimately provide for hard-wired telecommunication reticulation in urban environments and Rural Residential zoned land, in Rural Lifestyle, Gibbston Character and Rural zoned areas, greater flexibility is required.
- 850. In summary, we recommend amendments to the new rule suggested by Mr Bryce to split it into three under a new heading *"Telecommunications/Electricity"*, numbered 27.7.15.4-6, and worded as follows:

"Electricity reticulation must be provided to all allotments in new subdivisions (other than lots for access, roads, utilities and reserves).

Telecommunication services must be available to all allotments in new subdivisions in the Rural Zone, Gibbston Character Zone and Rural Lifestyle Zone (other than lots for access, roads, utilities and reserves).

Telecommunication reticulation must be provided to all allotments in new subdivisions in zones other than the Rural Zone, Gibbston Character Zone and Rural Lifestyle Zone (other than lots for access, roads, utilities and reserves)."

851. Before leaving revised Section 27.7, we should address the heading for the whole section. Mr Bryce recommended that it be headed "*Rules – Zone and Location Specific Standards*". Many of the provisions in this section are not 'standards' in the ordinary sense of the word. We recommend that the heading be amended to "Zone and Location Specific Rules".

8.6 Exemptions

852. In Mr Bryce's recommended revised Chapter 27, the next section (numbered 27.8) was entitled "Rules – *Exemptions*" which was then amplified with a statement (numbered 27.8.1):

"The following activities are permitted and shall not require resource consent."

- 853. This initial statement was derived from notified Section 27.6.1. Consequent on Mr Bryce's recommendation (that we support) that Rule 27.6.1.1 be transferred into the rule table in Section 27.5, the only remaining provision from what was Section 27.6 related to the provision of esplanade reserves or strips.
- 854. The only submissions on Rule 27.6.1.2 supported the rule in its current form³⁰², but Submission 453 queried whether the rule should have its own heading.
- 855. While Mr Bryce did not feel the need to amend what was 26.6.1, we consider that the submission made a valid point. Notified Rule 27.6.1.2 did not describe a permitted activity not requiring a resource consent. What it did was identify exemptions from the requirement to provide an esplanade reserve or strip, and the heading of the rule should say that. The more

³⁰² See Submissions 453, 635 and 719

general heading might also usefully be clarified given that the section now identifies only one exemption.

- 856. Secondly, the language of notified Rule 27.6.1.2 was quite convoluted. Paraphrasing section 230(3) of the Act, it stated that unless provided otherwise in a rule of a District Plan, where any allotment of less than 4 hectares is created by a subdivision, an esplanade reserve is normally required to be set aside. The purpose of Rule 27.6.1.2 was clearly to make such provision and we consider that that might be stated much more clearly than it is at present. In addition, the cross reference to activities under former Rule 27.6.1.1 needs to be changed to refer to activities provided for in renumbered Rule 27.5.2.
- 857. In summary, therefore, we recommend that revised section 27.8 of the PDP be worded as follows:
 - *"27.8 Rules Esplanade Reserve Exemption*
 - 27.8.1 Esplanade reserves or strips shall not be required where a proposed subdivision arises solely due to the land being acquired or a lot being created for a road designation, utility or reserve, or in the case of activities authorised by Rule 27.5.2."
- 858. In Mr Bryce's revised recommended Chapter 27, two other provisions were suggested to be inserted within section 27.8 worded as follows:
 - *"27.8.2 Industrial B Zone; a. Reserved for Stage 2 of the District Plan review.*
 - 27.8.3 Riverside Stage 6 Albert Town:a. Reserved for Stage 2 of the District Plan review."
- 859. We suspect that these provisions were left in Mr Bryce's recommended Chapter 27 in error. Clearly they do not fit the suggested heading to Section 27.8 (Rules – Exemptions).
- 860. Nor do they actually say anything. At most they are placeholders. As such, we do not recommend they be included.

8.7 Assessment Criteria

- 861. The following section (27.9 in Mr Bryce's suggested revised Chapter 27) is a new section entitled "Assessment Matters for Resource Consents".
- 862. The background to this particular part of the subdivision chapter was discussed in section 5 of Mr Bryce's reply evidence. As Mr Bryce noted, one of the legal submissions made by Mr Goldsmith³⁰³ was to query whether Chapter 27 as notified created legal issues as a result of the extensive use of objectives and policies as the basis for assessment of subdivision applications, as opposed to using assessment criteria (as is the case under the ODP). Mr Bryce's reply evidence also recorded that Mr Goldsmith highlighted concerns that a number of the "matters of discretion" were framed in fact as assessment criteria.
- 863. We discussed with Mr Goldsmith the potential to employ the structure used within the Proposed Auckland Unitary Plan, which included assessment matters for controlled activity

³⁰³ On behalf of GW Stalker Family Trust and Others (Submissions 430, 515, 523, 525, 530, 531, 535 and 537, FS1256)

and restricted discretionary activity rules within both urban and rural subdivision chapters as a means to supplement the objectives and policies. Mr Goldsmith thought that we might use the wording of that Plan, subject to confirming scope.

- 864. We asked Mr Bryce to consider these matters and to advise us whether, in his opinion, the understanding and implementation of Chapter 27 would be improved with insertion of appropriate assessment criteria. His conclusion was that this would be the case and he provided us with draft provisions which we might consider recommending. Given the time pressures Mr Bryce was under, this was a significant undertaking, and we express our thanks for his work on this aspect of his reply evidence, which we have found of particular assistance.
- 865. Mr Bryce noted that the suggested assessment criteria responded to requests in submissions both for clear guidance for Council planning officers processing applications³⁰⁴ and to the large number of submissions seeking inclusion of the provisions of the ODP Chapter 15 in whole or in part that we have already discussed³⁰⁵.
- 866. We also consider that inclusion of assessment criteria is consequential on our recommendation to accept Mr Bryce's recommendation and provide a more permissive rule regime for subdivisions than in the notified PDP (responding in that regard to the very large number of submissions seeking that outcome).
- 867. As Mr Bryce recorded, his recommended assessment criteria did not seek to reintroduce significant volumes of assessment matters reflective of those within the ODP, but rather sought to achieve an appropriate balance between effective guidance to plan users and administrators, while still seeking to ensure that the PDP is streamlined³⁰⁶.
- 868. Mr Bryce also recommended adoption of an approach advanced within the Proposed Auckland Unitary Plan whereby relevant policies are cross referenced within the assessment matters. We agree with Mr Bryce that this approach is advantageous, because it provides an effective link between the policies and supporting methods.
- 869. Lastly, we note that inclusion of assessment criteria properly so called has enabled Mr Bryce to remove an unsatisfactory feature of the notified Chapter 27 commented on by Mr Goldsmith: *"assessment criteria"* which are mislabelled as matters of discretion or like provisions.
- 870. We do not intend to review all of the assessment criteria recommended by Mr Bryce in detail, but rather to identify where, in our view, Mr Bryce's recommendations need to be amended and/or supplemented.
- 871. The first point that we would note is that we consider it necessary to revise the headings Mr Bryce had suggested in order that the new Section 27.9 might have its own numbering system, albeit cross referenced to the rules to which each set of assessment criteria relate.
- 872. The second general set of amendments that we recommend is to amend the assessment criteria where necessary, to express each point more clearly as a question or issue to which Council staff should direct themselves.

³⁰⁴ Submission 370

³⁰⁵ Mr Goldsmith also directed us to those submissions as providing a jurisdictional basis for adopting the same approach as the Proposed Auckland Unitary Plan.

³⁰⁶ N Bryce Reply Statement at 5.8

- 873. In our renumbered Sections 27.9.3.1 and 27.9.3.2 (related to revised Rules 27.5.7 and 27.5.8 respectively) we have added assessment criteria as a consequential change reflecting the additional changes we have recommended to those rules to insert a discretion related to reverse sensitivity effects on infrastructure.
- 874. Similarly, we recommend amendment to delete assessment criteria recommended by Mr Bryce related to activities affecting electricity sub-transmission lines, reflecting our recommendation as above, that this not be the subject of a separate rule. We have made other more minor amendments to Mr Bryce's recommended assessment criteria to cross reference our recommended revisions to the policies and rules.
- 875. We consider that Mr Bryce's recommended assessment criteria for the Jacks Point Zone need amendment to reflect deletion of the rule related to subdivisions in the FP-1 area. As discussed in section 5.10 above, we recommend that most of the 'assessment criteria' recommended by Mr Bryce be returned to what is now section 27.3.7.
- 876. We also recommend use of the defined term *"Structure Plan"* that we have suggested to the Stream 10 Hearing Panel rather than seeking to describe all of the various plans of similar ilk.
- 877. Where we have recommended deletion of location-specific rules as above (or where they have been deleted by the Stage 2 Variations), we have not included assessment criteria Mr Bryce has suggested related to those rules.
- 878. Lastly, we have inserted a new set of assessment criteria recommended by the Stream 12 Hearing Panel in relation to the new Controlled Activity rule discussed above, applying to the West Meadows Drive area.
- 879. The end result, however, is that recommended Section 27.9 contains a set of assessment criteria that in our view will assist implementation of the objectives and policies and is the best way to implement those policies.

8.8 Notification

- 880. Turning to notification issues, this was dealt with in notified Section 27.9. As a result of the reorganisation of the Chapter, the parallel provisions are in Section 27.10 of our recommended version of the Chapter.
- 881. Relevant submissions included:
 - a. A request that all subdivisions in the Lake Hawea area be notified³⁰⁷;
 - b. Deletion of provision creating potential for notification where an application site adjoins a state highway³⁰⁸;
 - c. Insertion of a requirement for restricted discretionary and discretionary subdivisions in the (now) Lower Density Suburban Residential Zone to be supported with affected party approval before they are considered on a non-notified basis³⁰⁹;
 - d. Addition of the Ski Area Sub-Zone as an additional category of non-notified applications³¹⁰;

³⁰⁷ Submission 272

³⁰⁸ Submission 275

³⁰⁹ Submission 427 and 406: Opposed in FS1261

³¹⁰ Submissions 613 and 610

- e. Addition of subdivision of sites within the Queenstown or Wanaka Airport air noise boundaries within the category of applications that are potentially notified³¹¹;
- f. Provision for notification where there is a need to assess natural hazard risk³¹².
- 882. Mr Bryce recommended that consequent on his recommended amendments to the rules, the scope of applications that are directed not to be notified or limited–notified should be revised and limited to controlled activity boundary adjustments and to controlled and restricted discretionary activities, but that otherwise, the submissions on this part of the Chapter should be rejected.
- 883. Addressing the specific points of submission, Mr Bryce recommended rejection of Submission 272 on the basis that in cases to which renumbered Section 27.10.1 did not apply, notification would be addressed on a case by case basis³¹³. We agree with Mr Bryce's recommendation. While, as the submission notes, public notification provides a public consultation process, the presumption in favour of notification has been removed from the Act and we have seen no evidence that would suggest that the costs of notification in every case, irrespective of the nature and scale of any environmental effects, is matched by the benefits of doing so.
- 884. As regards Submission 275, Mr Bryce recommended rejection of the submission, noting that it perpetuated an existing provision under the ODP and had the effect only of ensuring notification would be assessed on a case by case basis where sites adjoin or have access to a state highway. We agree with Mr Bryce's reasoning. Given the policy provisions related to reverse sensitivity effects on regionally significant infrastructure, we consider it is appropriate that notification decisions be assessed on their merits in this instance. However, the way in which these provisions have been reframed means that we categorise the submission as 'Accepted in Part'.
- 885. Mr Bryce recommended rejection of submissions 427 and 406 regarding subdivisions in the Low Density Residential Zone. In his view, a case by case assessment for subdivision applications not falling within the general provisions of renumbered Rule 27.10.1 was appropriate. We note also that Mr Bryce's recommended revisions to this section would have the result of accepting the submissions in part because discretionary applications within the (now) Lower Density Suburban Residential Zone would not fall within the general no notification rule. The submitters in this case did not appear to provide evidence as to why the renamed Lower Density Suburban Residential Zone should be treated differently to the balance of zones in the Plan, or to provide us with evidence as to the balance of costs and benefits were their relief to be accepted. In these circumstances, we agree with Mr Bryce's recommendation and recommend that the submissions be rejected.
- 886. Mr Bryce discussed the submissions seeking an exemption for subdivisions within the Ski Area Sub-Zones in somewhat greater detail in his Section 42A Report³¹⁴. In his view, there is the potential for subdivision within the Ski Area Sub-Zones to create arbitrary lines within sensitive landscape settings and accordingly, a need for the effects of subdivision in the Sub-Zone to be considered on a case by case basis.

³¹¹ Submission 433: Opposed in FS1097 and FS1117

³¹² Submission 798

³¹³ While this has changed since the hearing (with effect from 18 October 2017) with enactment of the Resource Legislation Amendment Act 2017, the transition provisions (refer section 12 of Schedule 12 of the Act) direct that the PDP First Schedule process must be completed as if the 2017 Amendment Act had not been enacted.

³¹⁴ Section 42A Report at 23.4

- 887. Mr Ferguson gave planning evidence on behalf of the submitters. He noted that Mr Bryce's position appeared to be related to the issues surrounding the status of a subdivision within the Ski Area Sub-Zones. As already noted, Mr Ferguson gave evidence supporting controlled activity status for such subdivisions which, if accepted, would have had the effect of bringing such subdivisions within the ambit of the non-notification rule.
- 888. Mr Ferguson did not explore the position should we recommend (as we have done) that discretionary status for subdivisions within the Sub-Zone be retained.
- 889. We agree that there is a linkage between these matters. The same considerations that have prompted us to recommend rejection of the broader submissions on the status of subdivisions within Ski Area Sub-Zones suggest to us that notification decisions should be assessed on a case by case basis rather than being predetermined through operation of a non-notification rule.
- 890. In summary, we agree with Mr Bryce's recommendation and we recommend rejection of these submissions.
- 891. Mr Bryce also recommended rejection of the submission by Queenstown Airport Corporation seeking an exception for activities within the defined noise boundaries around Queenstown and Wanaka Airports.
- 892. In his opinion, the amendments to the PDP recommended to address potential reverse sensitivity effects on the Airport meant that those issues were already appropriately addressed. Mr Bryce noted in this regard that subdivisions in the vicinity of Wanaka Airport would in most circumstances be a discretionary activity anyway and accordingly could be notified on that basis. He invited QAC to respond to this matter at the hearing³¹⁵. When QAC appeared before us, its Counsel advised that Ms O'Sullivan (the submitter's planning adviser) agreed that the relief sought was unnecessary and that the submitter no longer pursued the submission. Accordingly, we need take that particular point no further.
- 893. As regards the submission of Otago Regional Council³¹⁶, this poses a practical difficulty given that (as discussed in greater detail in Report 14) virtually every property in the District is subject to some level of natural hazard. We therefore have difficulty understanding how the submission could be granted other than by requiring notification of every application the Council receives. This would have obvious cost implications. ORC did not appear to suggest how its submission could practically be addressed and provided no section 32AA analysis upon which we could rely. Accordingly, we recommend the Regional Council's submission be rejected.
- 894. Considering the detail of Mr Bryce's recommendations, we consider that his recommended Rule 27.10.1 requires further amendment to be clear that boundary adjustments falling within Rule 27.5.4 fall outside the non-notification rule (presumably the reason why he suggested that specific reference be made to controlled activity boundary adjustments).
- 895. In addition, we do not think it is necessary to make specific reference in 27.10.2 to archaeological sites or listed heritage items, or to discretionary activities within the Jacks Point Zone. Consequent on Mr Bryce's recommended focus of the non-notification rule on

³¹⁵ Refer Section 42A Report at 23.5.

³¹⁶ Submission 798

controlled and restricted discretionary activities, those activities automatically fall outside the rule in any event.

- 896. We also think that the reference to the National Grid Line might be simplified, just to cross reference Rule 27.5.10.
- 897. Lastly, the existing reference to the Makarora Rural Lifestyle Zone can be deleted, consequent on the Stream 12 Hearing Panel's recommendation to rezone that land Rural.
- 898. More generally, while improved by Mr Bryce, we found the drafting of these provisions to be quite convoluted, with an initial rule, followed by two separate sets of exceptions. We think it can be simplified further.
- 899. In summary, we recommend that notified Section 27.9 be renumbered 27.10 and amended to read:

<u>"</u>Applications for all controlled and restricted discretionary activities shall not require the written approval of other persons and shall not be notified or limited notified except:

- a. where the site adjoins or has access onto a State Highway;
- b. where the Council is required to undertake statutory consultation with iwi;
- c. where the application falls within the ambit of Rule 27.5.4;
- d. where the application falls within the ambit of Rule 27.5.10 and the written approval of Transpower New Zealand Limited has not been obtained to the application.

8.9 Section 27.10 – Rules – General Provisions

- 900. Notified Section 27.10 was entitled "*Rules General Provisions*". The first such provision related to subdivisions with access onto State Highways. NZTA³¹⁷ made some technical suggestions as to how this rule should be framed that Mr Bryce recommended be accepted. We concur. The only additional amendment that we would recommend relates to the cross reference to the Designations Chapter. We consider that this should, for clarity, record that the designations chapter notes sections of State Highways that are limited access roads as at the date of notification of the PDP (August 2015).
- 901. The second general provision relates to "*esplanades*". The only submission on it³¹⁸ suggested correction of an internal cross reference. Mr Bryce recommended that that submission be accepted.
- 902. For our part, in addition to that correction, we think that both the heading and text of this rule would more correctly refer to esplanade reserves and strips rather than *"esplanades"*. We regard this as a minor matter falling within Clause 16(2).
- 903. Thirdly, consequent on the concern expressed to us by representatives of Aurora Energy Limited that the general public are not familiar with the legal obligations arising under the New Zealand Electrical Code of Practice for electrical safe distances, we consider it would be helpful if the existence of this Code of Practice were noted at this location.
- 904. Lastly, we consider that the heading of this section is incorrect. Mr Bryce agreed that they are not rules and suggested that the title might better be "General Provisions". For our part, we consider that "Advice Notes" better captures the character of the provisions in question given

³¹⁷ Submission 719

³¹⁸ Submission 809

that they are in the nature of advice and are not intended to have independent regulatory effect.

905. In summary, therefore, we recommend that notified Section 27.10 be renumbered 27.11 and amended to read:

"Advice Notes

27.11.1 State Highways

Attention is drawn to the need to obtain a Section 93 notice from New Zealand Transport Agency for subdivisions with access onto State Highways that are declared Limited Access Roads (LAR). Refer to the Designations Chapter of the District Plan for sections of State Highways that are LAR as at August 2015. Where a designation will change the use, intensity or location of the access on the State Highway, subdividers should consult with the New Zealand Transport Agency.

- 27.11.2 Esplanade Reserves and Strips The opportunities for the creation of esplanade reserves or strips are outlined in the objective and policies in Section 27.2.6. Unless otherwise stated, section 230 of the Act applies to the standards and process for creation of esplanade reserves and strips.
- 27.11.3 New Zealand Electrical Code of Practice for Electrical Safe Distances Compliance with the New Zealand Electrical Code of Practice for Electrical Safe Distances (NZECP34:2001) is mandatory under the Electricity Act 1992. All activities regulated by NZECP34:2001 including any activities that are otherwise permitted by the District Plan must comply with this legislation."

8.10 Section 27.12 – Financial Contributions

906. Notified Section 27.12 related to financial contributions. The only submissions on it supported the existing provisions, although Submission 166 queried the title. Mr Bryce did not recommend any change to it other than to alter the heading to read:

"Development and Financial Contributions"

907. We agree with that suggestion.

8.11 Section 27.13 – Structure Plans

- 908. Notified Section 27.13 contained the Ferry Hill Rural Residential Subzone Concept Development Plan and the Kirimoko Block Structure Plan. The only submissions on it supported the existing provisions. The Stage 2 Variations propose deletion of the Ferry Hill document. For our part, for the reasons discussed earlier, we consider that a copy of the other *"Structure Plans"* contained in the PDP and referenced in the objectives, policies and rules of Chapter 27 should be contained here. Accordingly, we recommend that the Structure Plans for the Jacks Point, Waterfall Park, Millbrook Resort, Coneburn Industrial Zones and West Meadows Drive (the latter two consequential on recommendations from the Stream 13 and Stream 12 Hearing Panels respectively) be inserted in this section of the Chapter.
- 909. We also recommend the section be labelled "Structure Plans".

8.12 Conclusions on Rules

910. Having considered all of the rules and other provisions of the PDP discussed above, we are of the belief that individually and collectively, the rules and other provisions recommended are the most appropriate provisions to implement the policies of Chapter 27 and thereby achieve the objectives both of Chapter 27 and, to the extent they are relevant, the objectives of the strategic chapters of the PDP.

9. SUMMARY OF RECOMMENDATIONS TO OTHER HEARING STREAMS

- 911. We also record that during the course of our deliberations, we determined that it would assist implementation of Chapter 27 if the definitions in Chapter 2 were amended in two respects:
 - a. Deletion of the existing definition of "*community facilities*" (refer Section 4.3 above)
 - b. Inclusion of a new definition of the term "Structure Plan" as follows:

"Structure Plan means a plan included in the District Plan, and includes Spatial Development Plans, Concept Development Plans and other similarly titled documents." (refer the discussion at Section 8.7 above).

912. These are matters for the Hearing Panel considering submissions on the definitions (Stream 10) to consider.

10. SUMMARY OF RECOMMENDATIONS

- 913. As already noted, we have attached our recommended version of Chapter 27 as a clean document in Appendix 1.
- 914. Appendix 2 contains our recommendations in respect of submissions in tabular form.
- 915. In addition, in the course of this Report, we have made a number of other recommendations for consideration of the Council. These are detailed in Appendix 3.

For the Hearing Panel

ren

Denis Nugent, Chair Dated: 4 April 2018

JACKS POINT



41.1 Zone Purpose

The purpose of the Jacks Point Zone is to provide for residential, rural living, commercial, community and visitor accommodation in a high quality sustainable environment comprising residential areas, two mixed use villages and a variety of recreation opportunities and community benefits including access to public open space and amenities.

The village areas and associated residential activities at Jacks Point will be sustainable in their nature, constituting mixed density development, best practice methods of waste disposal and longevity in their quality and built form. The preparation of development controls and non-regulatory design guidelines, in conjunction with provisions of the District Plan and other methods, will ensure provision for the social, economic and cultural wellbeing of the wider community, while also assisting in ecological enhancement and the seamless integration of the built and natural environment.

In addition, the zoning anticipates an 18-hole championship golf course, a luxury lodge, small-scale commercial activities, provision for community facilities, craft and winery activities, outdoor recreation and enhanced access to and enjoyment of Lake Wakatipu.

41.2 Objectives and Policies

41.2.1 Objective - The establishment of an integrated community, incorporating residential living, visitor accommodation, community, and small-scale commercial activities with appropriate regard for landscape and visual amenity values, and within a framework of open space and recreation amenities.

Policies General - Zone Wide

- 41.2.1.1 Require activities to be located in accordance with the a Structure Plan (41.7) to establish the spatial layout of development within the zone and diversity of living and complementary activities, taking into account:
 - a. integration of activities;
 - b. landscape and amenity values;
 - c. road, open space and trail networks;
 - d. visibility from State Highway 6 and from Lake Wakatipu.
- 41.2.1.2 Provide public access from the State Highway to the lake foreshore and to facilitate increased use and enjoyment of the margin and waters of Lake Wakatipu.
- 41.2.1.3 Provide safe and efficient road access from State Highway 6.

41.2.1.4	a. Ensure subdivision and development incorporates the design elements shown on the namely roads, road connections, open space, access connections and trails.			
	Ensure the efficient provision of servicing infrastructure, r	oading and vehicle access.		
	Ensure efficient provision of sewage disposal, water supp adversely affect water quality or other environmental values			
41.2.1.5	Control the take-off and landing of aircraft within the zone.			
41.2.1.6	Avoid industrial activities.			
41.2.1.7	Maintain and protect views into the Jacks Point Zone of a predominantly rural and open character when viewed from the lake, and to maintain and protect views across the site to the mountain peaks beyond the lake when viewed from the State Highway.			
Residential				
41.2.1.8	Provide for a diversity of living accommodation, including densities.	opportunities for farm and rural living at low		
	Provide for medium density and small lot housing subject development provides an appropriate standard of reside			
41.2.1.9	Require that any conventional low density residential development in the Residential Hanley Downs (R(HD)) and Jacks Point (R(JP)) Activity Areas be offset by higher density residential development and common open spaces in order to achieve efficient use of land and infrastructure.			
41.2.1.10	Maintain or enhance the character and amenity values that exist in the established Jacks Point Residential Activity Areas (R(JP)) as at 31 August 2016, including the high standard of design and landscape elements incorporated into communal open space areas, transport corridors and private lots, and lower average densities compared to the Hanley Downs Residential Activity Areas.			
41.2.1.11	nable medium density housing development within the esta (JP)) subject to the scale and form of built development beir rea.	•		
41.2.1.12	ecognise the (Hanley Downs) Residential Activity Areas (R(HE sidential development at a greater scale and intensity than e	5 11 1		
41.2.1.13	oply residential development controls to protect privacy and esign cohesion, and to provide appropriate opportunities ou ensity anticipated in that Activity Area.			
41.2.1.14	able commercial activities on primary roads within the Hanl ale limited to servicing the needs of the local community.	ey Downs Residential Activity Areas (R(HD)) of a		
41.2.1.15	ovide for predominantly low density residential developmer R(HD-SH) and (R(JP-SH)), and appropriately mitigated throug			

41.2.1.16 Ensure that residential development in the Jacks Point Zone does not dominate views from the State Highway and that any adverse visual impacts are mitigated through landscaping, building design and provision of open space.

Villages and Education

- 41.2.1.17 a. Enable the Jacks Point Village Activity Area (V(JP)) to develop as the vibrant mixed use hub of the Jacks Point Zone, comprising a range of activities including:
 - i. high and medium density residential housing;
 - ii. a small local shopping centre that services the needs of Jacks Point residents and provides for small scale destination shopping and office space;
 - iii. visitor accommodation;
 - iv. education facilities, community activities, healthcare, and commercial recreation activities;
 - v. technology and innovation-based business.
 - b. Enable the Homestead Bay Village Activity Area (V(HB) to develop as a secondary commercial and mixed use centre supporting aquatic activities and the needs of residential activity around Homestead Bay.
- 41.2.1.18 Enable commercial and community activities and visitor accommodation in the Jacks Point Village (V(JP) and Homestead Bay Village (V(HB)) Activity Areas, provided residential amenity, health, and safety are protected or enhanced through:
 - a. compatible hours of operation and noise;
 - b. a high standard of building design;
 - c. the location and provision of open space, buffers and setbacks;
 - d. appropriate landscape mitigation;
 - e. efficient design of vehicle access and car parking; and
 - f. an appropriate scale of activity, and form of building development.
- 41.2.1.19 Encourage high quality urban design throughout the Jacks Point Village (V(JP) and Homestead Bay Village (V(HB)) Activity Areas by:
 - a. requiring all subdivision and development to be in accordance with a Comprehensive Development Plan incorporated in the District Plan, which shall establish an integrated and coordinated layout of open space; built form; roading patterns; pedestrian, cycle access, and carparking; the landuses enabled within the buildings; streetscape design; design controls in relation to buildings and open space; and an appropriate legal mechanism to ensure their implementation;
 - b. requiring the street and block layouts and the bulk, location, and design of buildings to minimise the shading of public spaces and to avoid the creation of wind tunnels;
 - c. encouraging generous ground floor ceiling heights for commercial buildings that are relatively consistent with others in the village; and
 - d. encouraging the incorporation of parapets, corner features for landmark sites, and other design elements

in order to achieve a positive design outcome and providing for a 3 storey building height in the Jacks Point Village Activity Area and 2 storey commercial building height in the Homestead Bay Village Activity Area.

41.2.1.20 Enable the development of education and associated activities and day care facilities within the Education Activity (E) Area, subject to achieving a high standard of urban design.

Open Space

- 41.2.1.21 Recognise the important contribution that the open space areas that adjoin the residential and village areas make to the identity, character, amenity, and outlook of the Jacks Point Zone for residents and visitors.
- 41.2.1.22 Avoid all buildings in the Open Space Golf (OSG) and Open Space Residential Amenity (OSA) Activity Areas other than ancillary small scale recreational buildings on the same site as the activity it is ancillary to, and that are of a design that is sympathetic to the landscape.
- 41.2.1.23 Provide for farming and associated activities, while ensuring that the scale of building and other development associated with those activities does not result in over-domestication of the landscape.
- 41.2.1.24 Enable mining activities within the Open Space Golf (OSG) Activity Area for the development of the Jacks Point Zone provided the adverse environmental effects of the activity are managed.
- 41.2.1.25 Provide for local biodiversity through:
 - a. the protection and enhancement of existing ecological values, in a holistic manner;
 - b. reduction in grazing around wetland areas; and
 - c. the provision of links between grey shrublands, wetlands and the lakeshore escarpment, including indigenous vegetation links between Activity Areas where appropriate.
- 41.2.1.26 Ensure that development within the ecologically sensitive areas of the zone results in a net environmental gain.
- 41.2.1.27 Ensure that subdivision, development and ancillary activities within the Tablelands Landscape Protection Area maintain the character of the landscape.
- 41.2.1.28 Ensure substantial native revegetation of the gully within the lake foreshore and Homesite (HS) Activity Areas which lie within the Tablelands Landscape Protection Area and encourage native planting of the Open Space Activity Areas (OSF, OSL and OSG) within Homestead Bay.
- 41.2.1.29 Provide for the development of lakeside activities and low density residential development in the Homestead Bay area, in a manner which complements and enhances amenity values.

Lodge

41.2.1.30 To provide for travellers accommodation and ancillary facilities within the Lodge (L) Activity Area in a manner consistent with protecting the open character and amenity of the surrounding Open Space Golf (OSG) Activity Area.

Other Provisions and Rules

41.3.1 District Wide

Attention is drawn to the following District Wide chapters.

1	Introduction	2	Definitions	3	Strategic Direction
4	Urban Development	5	Tangata Whenua	6	Landscapes and Rural Character
25	Earthworks	26	Historic Heritage	27	Subdivision
28	Natural Hazards	29	Transport	30	Energy and Utilities
31	Signs	32	Protected Trees	33	Indigenous Vegetation
34	Wilding Exotic Trees	35	Temporary Activities and Relocated Buildings	36	Noise
37	Designations		Planning Maps		

41.3.2 Interpreting and Applying the Rules

- 41.3.2.1 Any activity which is not provided for within the list of activities below or which is not provided a specific activity status through any other rule within Rule 41.4 Tables 1 5 'Activities located in Jacks Point Zone' shall be a discretionary activity.
- 41.3.2.2 The existence of a farm building either permitted or approved by resource consent under Rule 41.5.4.9 shall not be considered the permitted baseline for residential or other non- farming activity development within the Open Space Activity Areas of the Jacks Point Zone.
- 41.3.2.3 Where provisions refer to the Structure Plan, this shall be taken to mean the Structure Plan contained in Rule 41.7 and Rule 41.4 (Rules – Activities) and Rule 41.5 (Standards for Activities). References to the Structure Plan and to Activity Areas are references to the Jacks Point Zone Structure Plan and the Activity Areas identified on that Structure Plan.
- 41.3.2.4 A permitted activity must comply with all the rules listed in the Activity and Standards tables, and any relevant district wide rules.
- 41.3.2.5 Where an activity does not comply with a Standard in Rule 41.5 the Activity Status identified by the Non-Compliance Status column shall apply. Where an activity breaches more than one Standard, the most restrictive status shall apply to the Activity.

41.3

41.3.2.5 The following abbreviations are used within this Chapter.

Ρ

D

- Permitted С Controlled RD Discretionary PR
- Restricted Discretionary
 - NC Non-Complying

Prohibited

Rules - Activities 41.4

Table 1	Activities L	ocated in the Jacks Point Zone	Activity Status
41.4.1	Residentia	I Activity (R)Areas and the Rural Living Activity Area	
	Residentia	I Activities Areas (R)	Р
	41.4.1.1	Residential activities – all Residential Activities Areas unless specified otherwise.	
	Residentia	I State Highway Activity Areas R(SH)	Р
	41.4.1.2	Residential activities and works for the visual mitigation of the effects of development as viewed from the State Highway	
	Rural Livin	g (RL) Activity Area	С
	41.4.1.3	Residential activities.	
		Control is reserved to:	
		a. the external appearance of buildings with respect to the effect on visual and landscape values of the area;	
		b. the adequacy of infrastructure and servicing;	
		c. the effects of associated earthworks and landscaping;	
		d. access and parking provision;	
		e. the bulk and location of buildings;	
		f. the effects of exterior lighting.	

Table 1	Activities L	ocated in the Jacks Point Zone	Activity Status
	Residentia	I R(HD) Activity Areas	С
	41.4.1.4	Educational and Day Care Facilities.	
		Control is reserved to:	
		a. the location and external appearance of buildings;	
		b. setback from roads;	
		c. setback from internal boundaries;	
		d. traffic generation, access and parking;	
		e. provision of outdoor space;	
		f. street scene including landscaping;	
		g. provision for walkways, cycle ways and pedestrian linkages;	
		h. potential noise impacts;	
		i. infrastructure and servicing, including traffic effects.	
	Residentia	I Activity Areas R(HD) A – E, R(HD-SH) 1, and R(HD-SH)-3	RD
	41.4.1.5	Any residential activity which results in either:	
		a. three or more attached residential units; or	
		b. a density of more than one residential unit per 380 m ² of net site area.	
		Discretion is restricted to:	
		a. external appearance;	
		b. access and car parking;	
		c. traffic generation effects;	
		d. associated earthworks;	
		e. landscaping;	
		f. effects on adjacent sites that are not part of the medium density residential development being applied for;	
		g. bulk and location;	
		h. legal mechanisms proposed in relation to building bulk and location.	

Table 1	Activities Located in the Jacks Point Zone	Activity Status
	Residential R(JP) 1 - 3 and R(JP-SH) 4 Activity Areas	RD
	41.4.1.6 Any residential activity which results in either:	
	a. three or more attached residential units; or:	
	b. a density of more than one residential unit per 380 m ² of net site area.	
	Discretion is restricted to:	
	a. external appearance;	
	b. residential amenity values;	
	c. access and car parking;	
	d. associated earthworks.;	
	e. landscaping;	
	f. effects on adjacent sites that are not part of a medium density residential development subject to the application;	
	g. bulk and location;	
	h. legal mechanisms proposed in relation to building bulk and location.	
	Residential R(HD)A - D and R(SH-HD)1 - 3 Activity Areas	RD
	41.4.1.7 Commercial activities and Community activities including the addition, alteration or construction of associated buildings.	
	Discretion is restricted to:	
	a. location, scale and external appearance of buildings;	
	b. setback from roads;	
	c. setback from internal boundaries;	
	d. vehicle access, street layout and car parking;	
	e. street scene including landscaping;	
	f. enhancement of ecological and natural values;	
	g. provision for walkways, cycle ways and pedestrian linkages;	
	h. scale of the activity;	
	i. noise;	
	j. hours of operation.	
	Except that this rule shall not apply to:	
	a. a single residential unit on any site contained within a separate computer freehold register;	
	b. residential units located on sites smaller than 380 m ² created pursuant to subdivision rules 27.5.5 or 27.7.5.2.	

Table 1	Activities L	ocated in the Jacks Point Zone	Activity Status
	Residentia	I R(HD)- E Activity Area	RD
	41.4.1.8	Commercial activities, community activities, and visitor accommodation including the addition, alteration or construction of associated buildings.	
		Discretion is restricted to:	
		a. location, scale and external appearance of buildings;	
		b. setback from roads;	
		c. setback from internal boundaries;	
		d. traffic generation;	
		e. vehicle access, street layout and car parking;	
		f. street scene including landscaping;	
		g. enhancement of ecological and natural values;	
		h. provision for walkways, cycle ways and pedestrian linkages;	
		i. scale of the activity;	
		j. noise;	
		k. hours of operation.	

41 JACKS POINT
QLDC PROPOSED DISTRICT PLAN [PART SIX] DECISIONS VERSION

Table 2	Activities L	ocated in the Jacks Point Zone – Village and Education Activity Areas	Activity Status
41.4.2	Village and	Education (V), V(HB) and (E) Activity Areas	
	Village Act	ivity (V) and V(HB) Areas	C
	41.4.2.1	Any commercial, community, residential or visitor accommodation activity within the Jacks Point (V) or Homestead Bay (HB) Village Activity Areas, including the addition, alteration or construction of associated buildings, provided the application is in accordance with a Comprehensive Development Plan incorporated in the District Plan, which applies to the whole of the relevant Village Activity Area and is sufficiently detailed to enable the matters of control listed below to be fully considered.	
		Control is reserved to:	
		a. the layout and orientation of built form, open spaces, roading pattern, car parking, and pedestrian and cycle access;	
		b. the bulk, location and external appearance of buildings and associated including the creation of active frontages adjacent to roads and public spaces;	
		c. the density and location of any proposed residential activity;	
		d. the location of any proposed commercial and community activity;	
		e. landscaping;	
		f. streetscape design;	
		g. the formulation of design controls in relation to buildings, open space, and streetscapes and an appropriate legal mechanism to ensure their implementation;	
		h. the adequate provision of storage and loading/ servicing areas;	
		i. traffic effects.	
	Education	(E) Activity Area	C
	41.4.2.2	Educational and Day Care Facilities.	
		Control is reserved to:	
		a. location and external appearance of buildings;	
		b. setback from roads;	
		c. setback from internal boundaries;	
		d. outdoor living space;	
		e. street scene including landscaping;	
		f. provision for walkways, cycle ways and pedestrian linkages;	
		g. noise;	
		h. infrastructure and servicing, including traffic effects.	

Table 3	Activities Lo	ocated in the Jacks Point Zone – Lodge Activity Area	Activity Status
41.4.3	Lodge (L) A	ctivity Area	
	Lodge Activ	vity Area (L)	
	41.4.3.1	Visitor accommodation activities, restaurants, and conference facilities.	D
	Buildings		
	41.4.3.2	Buildings (including the addition, alteration or construction of buildings).	RD
		Discretion is restricted to:	
		a. the external appearance of buildings with respect to the effect on visual and landscape values of the area;	
		b. infrastructure and servicing;	
		c. associated earthworks and landscaping;	
		d. access and parking;	
		e. bulk and location;	
		f. exterior lighting.	
	41.4.3.3	Any tennis court (including fencing) located within Lodge Area 2, and any outdoor swimming pool (including fencing) located within any Lodge Area (except spa pools less than 9m ² and located within any Lodge Activity Area) provided:	С
		i. the tennis court surfaces are either dark green or grey in colour; and	
		ii. any tennis court fencing is chain mesh or similar, and grey in colour.	
		Control is reserved to:	
		a. associated earthworks and landscaping;	
		b. colour;	
		c. fencing, including any glare resulting from the location and orientation of glass pool fencing.	
	41.4.3.4	Any tennis court (including fencing) located within Lodge Area 2 and any outdoor swimming pool (including fencing) located within any Lodge Area that does not comply with Rule 41.4.3.3(i) and (ii), with discretion restricted to those matters listed in Rule 41.4.3.3 (a) - (c).	RD
	41.4.3.5	Except as provided for in Rules 41.4.3.3 and 41.4.3.4, any outdoor tennis court located within the Lodge Activity Areas.	NC

SIONS VERSION 41 JACKS POINT
SIONS VERSION
SIONS VERSION
QLDC PROPOSED DISTRICT PLAN [PART SIX] DECISIO

Table 4	Activities Located in the Jacks Point Zone – Open Space and Homesite Activity Areas	Activity Status
41.4.4	Open Space (OS) and Homesite (HS) Activity Areas	
	Open Space Golf (OSG) Activity Area	
	41.4.4.1 Indigenous revegetation and outdoor recreation activities, including the devel associated earthworks, green keeping, driving range, administrative offices ass	
	Open Space Golf (OSG) Activity Area, except within the Lake Shore Landscape Protection Ar	ea
	41.4.4.2 Any administrative offices and buildings ancillary to outdoor recreation activit	ies. C
	Control is reserved to:	
	a. the external appearance of buildings with respect to the effect on visual	and landscape values of the area;
	b. the adequacy of Infrastructure and servicing;	
	c. the effects of associated earthworks and landscaping;	
	d. access and parking provision;	
	e. the bulk and location of buildings;	
	f. the effects of exterior lighting.	
	Open Space Golf (OSG) Activity Area	
	41.4.4.3 Any buildings within a Landscape Protection Area, or any buildings other than recreation activity; and any activities other than those specified under Rules 41	
	Open Space Golf (OSG) Activity Area	
	41.4.4.4 The mining of rock and aggregate and/or gravel for use anywhere within the J	acks Point Zone. D
	Open Space Landscape (OSL) Activity Area	
	41.4.4.5 Pastoral and arable farming, endemic revegetation, and pedestrian and cycle t	trails.
	Open Space Landscape (OSL) Activity Area	
	41.4.4.6 Any building within a Landscape Protection Area, or any building other than a	ncillary to farming activity.
	41.4.4.7 Any farm building other than within a Landscape Protection Area.	C
	Control is reserved to:	
	a. the external appearance of buildings with respect to the effect on visual	and landscape values of the area;
	b. the adequacy of Infrastructure and servicing;	
	c. the effects of associated earthworks and landscaping;	
	d. access and parking provision;	
	e. the bulk and location of buildings;	
	f. the effects of exterior lighting.	

Table 4	Activities Loca	ited in the Jacks Point Zone – Open Space and Homesite Activity Areas	Activity Status
	Open Space Re	esidential Amenity (OSA) Activity Area	
	41.4.4.8 A	Any buildings within the Highway Landscape Protection Area.	Р
	41.4.4.9 R	Recreation amenities, playgrounds, landscaping, pedestrian and cycle trails, lighting, stormwater retention, and underground services.	Р
	Open Space Re	esidential Amenity (OSA) Activity Area	
	41.4.4.10 A	Any buildings ancillary to outdoor recreation activity.	С
	0	Control is reserved to:	
	a	a. the external appearance of buildings with respect to the effect on visual and landscape values of the area;	
	k	b. the adequacy of Infrastructure and servicing;	
	c	c. the effects of associated earthworks and landscaping;	
	c	d. access and parking provision;	
	e	e. the bulk and location of buildings;	
	f.	f. the effects of exterior lighting.	
	Open Space Re	esidential Amenity (OSA) Activity Area	
	41.4.4.11 A	Any building other than those ancillary to outdoor recreation activity.	D
	Open Space –	Horticultural (OSH) Activity Area	
	41.4.4.12 H	Horticultural activities and accessory buildings and activities, and residential activities.	D
	Open Space –	Residential (OSR) Activity Areas	
	41.4.4.13 C	DSR South	D
	1	No more than 39 residential units.	
	41.4.4.14 OSR	RNorth	
	N	No more than 10 residential units.	

ACKS POINT
AO
-
4
QLDC PROPOSED DISTRICT PLAN [PART SIX] DECISIONS VERSION

Table 4	Activities L	ocated in the Jacks Point Zone – Open Space and Homesite Activity Areas	Activity Status
	Open Space	e Boating Facilities Activity Area OS (BFA)	
	41.4.4.15	A double boat ramp, jetty, a weather protection feature or breakwater, a boat shed and associated boat/trailer/car parking and public facilities, provided that all facilities are available for public use.	RD
		Discretion is restricted to:	
		a. effects on natural character;	
		b. effects on landscape and amenity values;	
		c. effects on public access to and along the lake margin;	
		d. external appearance, colours and materials;	
		e. location.	
	Open Space	e Wetland (OSW) Activity Area	
	41.4.4.16	Structures restricted to those necessary to develop pedestrian access (e.g. boardwalks), fences, or other structures relating to the protection and enhancement of biodiversity and ecological values.	D
	Homesite (HS) Activity Area	
	41.4.4.17	No more than one residential building located within a Homesite (HS) Activity Area.	С
		Control is reserved to:	
		a. the external appearance of buildings with respect to the effect on visual and landscape values of the area;	
		b. infrastructure and servicing;	
		c. associated earthworks and landscape;	
		d. access and parking;	
		e. bulk and location;	
		f. exterior lighting;	
		g. the protection and enhancement of the wetland areas adjacent to the Homesite (HS) Activity Area;	
		h. the implementation and maintenance of the comprehensive vegetation plan.	
	41.4.4.18	Any tennis court (including fencing) and any outdoor swimming pool (including fencing) located within a Homesite Area (except spa pools less than 9m²) provided:	С
		i. the tennis court surfaces are either dark green or grey in colour; and	
		ii. any tennis court fencing is chain mesh or similar, and grey in colour.	
		Control is reserved to:	
		a. associated earthworks and landscaping;	
		b. colour;	
		c. fencing, including any glare resulting from the location and orientation of glass pool fencing.	

Table 4	Activities Located in the Jacks Point Zone – Open Space and Homesite Activity Areas			
	41.4.4.19 Any tennis court (including fencing) and any outdoor swimming pool (including fencing) located in a Homesite Area that does not comply with Rule 41.4.4.18(i) and (ii), with discretion restricted to those matters listed in Rule 41.4.4.18 (a) - (c).	RD		
	41.4.4.20 Except as provided for in Rules 44.4.4.18 and 44.4.4.19, any outdoor tennis court located within a Homesite Area or the Tablelands Landscape Protection Area.	NC		
	Open Space Foreshore (OSF) Activity Area			
	41.4.4.20 The regeneration of native endemic species and retention of open space	Р		

Table 5	Activities Located in the Jacks Point Zone – Zone Wide Activities				
41.4.5	Jacks Point Zone – Zone Wide Rules				
	41.4.5.1 Sale of Liquor				
		Premises licensed for the sale of liquor (including both off-licenses and on-licenses).			
		Discretion is restricted to:			
		a. location;			
		b. scale of the activity;			
		c. residential amenity values;			
		d. noise;			
		e. hours of operation;			
		f. car parking and vehicle generation.			
	41.4.5.2	State Highway Mitigation	С		
		Mitigation works undertaken within the location shown on the Structure Plan.			
		Control is reserved to:			
		 a. the creation of a comprehensively designed landscape edge to the northern part of the zone within the OSA and R (HD – SH) 1 Activity Areas; 			
	b. mitigation of the visual impacts of potential buildings when viewed from State Highway 6 through earth contouring and vegetation (at maturity), within Activity Areas R(HD-SH) – 1 and R(HD-SH)- 2 and RHD-SH) 3;				
		c. maintaining views across the zone to the mountains located against the western shores of Lake Wakatipu;			
		d. appropriate plant species, height at planting and at maturity; and			
		e. provision for on-going maintenance and ownership.			

4 I JACKS POINT	
~	
QLDC PROPOSED DISTRICT PLAN [PART SIX] DECISIONS VERSION	

Table 5	Activities L	Activities Located in the Jacks Point Zone – Zone Wide Activities			
	41.4.5.3	Informal Airports			
		a. emergency landings, rescues, firefighting and activities ancillary to farming activities;	Р		
		b. informal Airports limited to the use of helicopters.	D		
	41.4.5.4	The establishment and operation of Airport Activity or Aerodrome other than those allowed by Rules 41.4.5.3(a) and 41.4.5.3(b), including Informal Airports used by fixed wing aircraft.	NC		
	41.4.5.5	Factory Farming	NC		
	41.4.5.6	Forestry Activities	NC		
		All forestry activities, excluding harvesting of forestry which existed as at 31 August 2016.			
	41.4.5.7	Mining Activities	NC		
		With the exception of the mining of rock and/or aggregate and/or gravel provided for by Rule 41.4.4.4.			
	41.4.5.8	Industrial Activities	NC		
	41.4.5.9	Landfill	NC		
	41.4.5.10	Panelbeating, spraypainting, motor vehicle, repair or dismantling fibreglassing, sheet metal work, bottle or scrap storage, motorbody building, fish or meat processing.	PR		
	41.4.5.11	Any activity requiring an Offensive Trade Licence under the Health Act 1956.	PR		

41.5 Rules - Activity Standards

Table 6	Standards	for activities locate	d in the Jacks Point Zone - Residential Activity Areas	Non-compliance Status
41.5.1	Residentia	l Activity Area		
41.5.1	Density			RD
	41.5.1.1	The average der follows:	nsity of residential units within each of the Residential Activity Areas shall be as	Discretion is restricted to:
		R(JP) – 1	13 – 19 per Ha	a. residential amenity values;
		R(JP) – 2A	14 – 33 per Ha	b. traffic, access, parking;
		R(JP) – 2B	14 – 15 per Ha	c. adequacy of infrastructure.
		R(JP) – 3	14 per Ha	
		R(JP-SH) – 1	10 per Ha	
		R(JP-SH) – 2	9 per Ha	
		R(JP-SH) – 3	5 – 27 per Ha	
		R(JP-SH) – 4	5 – 12 per Ha	
		R(HD-SH) – 1	12 – 22 per Ha	
		R(HD-SH) – 2	2 – 10 per Ha	
		R(HD) – A	17 – 26 per Ha	
		R(HD) – B	17 – 26 per Ha	
		R(HD) – C	15 -22 per Ha	
		R(HD) – D	17 – 26 per Ha	
		R(HD) – E	25 – 45 per Ha	
		R(HD) – F	17 – 24 per Ha	
		RL	2 per Ha	
		vested or held a non-residential is to be develop cumulatively wi Activity Area. W	e calculated on the net area of land available for development and excludes land as reserve, open space, public access routes or roading and excludes sites used for activities. Within the Residential Areas of Hanley Downs, if part of an Activity Area and or subdivided, compliance must be achieved within that part and measured th any preceding subdivision or development which has occurred with that <i>i</i> thin the Jacks Point Residential Activity Areas, density shall be calculated and net area of land across the whole Activity Area, as defined in 41.5.1.1 above.	

Table 6	Standards fo	r activities located in the Jacks Point Zone - Residential Activity Areas	Non-compliance Status
	Building Hei	ght	NC
	41.5.1.2	The maximum height of buildings shall be:	
		a. Residential (R) Activity Areas 8m	
		b. Rural Living Activity Areas 5m	
		c. All other buildings and structures 4m	
	41.5.1.3	Notwithstanding Rule 41.5.1.2, where	RD
		a. any medium density residential housing development has been consented under Rules 41.4.1.5 or 41.4.1.6; or	Discretion is restricted to: a. visual dominance;
		b. on sites smaller than 380m ² created by subdivision;	b. external appearance;
		The maximum height of buildings may exceed the maximum height stated in Rule 41.5.1.2, up to a	c. the scale and extent of building portions that
		maximum of 3 storeys or 10m (whichever is lesser).	exceed three stories or 10m.
	41.5.1.4	Recession Planes	RD
		Within the R(HD) and R(HD-SH) Activity Areas:	Discretion is restricted to:
		In addition to the maximum height of buildings specified under Rule 41.5.1.2, buildings shall	a. privacy effects;
		comply with the following recession plane requirements:	b. access to sunlight and the impacts of shading;
		a. No part of any building shall protrude through the following recession lines inclined towards the site at an angle of 45° and commencing at 2.5m above ground level at any given point	c. effects upon access to views of significance;
		along any internal site boundary.	d. visual dominance and external appearance.
		i. Northern Boundary: 2.5m and 55 degrees;	
		ii. Western and Eastern Boundaries: 2.5m and 45 degrees;	
		iii. Southern Boundaries: 2.5m and 35 degrees;	
		Except that within the Residential Hanley Downs (R (HD)) Activity areas, this rule shall not apply:	
		I. Sites smaller than 380m ² created by subdivision;	
		II. A medium density residential development consented under Rule 41.4.1.5;	
		b. Application of recession line rules – clarification:	
		 Gable end roofs may penetrate the building recession plane by no more than one third of the gable height; 	
		c. A recession line restriction shall not apply to accessory buildings nor common walls shared at a boundary and parts of buildings that do not extend beyond the length of that wall.	
		Advice Note: Refer to Definitions for detail of the interpretation of recession planes.	

Table 6	Standards fo	or activ	ities lo	ocated in the Jacks Point Zone - Residential Activity Areas		Non-compliance Status
	41.5.1.5 Bu	uilding (Covera	age	RD	
				ny site within the R(JP), R(JP-SH) Activity Areas, buildings shall not exceed a maximum	Disc	retion is restricted to:
				overage of 45%; and	a.	urban design;
				ny site within the R(HD) and R(HD-SH) Activity Areas, buildings shall not exceed a mum site coverage of 50%.	b.	effects on amenity values for neighbours;
		Exce	pt tha	t:	с.	the character of the Activity Area;
		41.4.6	6 (me	l activity in the R(JP), R(JP-SH), R(HD), and R(HD-SH) Activity Areas consented under Rule dium density residential development) or under Rule 27.7.5.2 or 27.5.5, shall not exceed n site coverage of 60%.	d.	stormwater management.
	Building Set	tbacks			RD	
	41.5.1.6	Build	ings fo	or all activities, except for buildings located on sites smaller than 380m ² and created	Disc	retion is restricted to:
			uant to	o subdivision Rules 27.5.5 and 27.7.5.2, shall be subject to the following minimum	a.	bulk, height and proximity of the building façade to the boundary;
		a.	two s	setbacks of 4.5m, with all remaining setbacks of 2m; or	b.	the impact on neighbours' amenity values;
		b.	ones	setback of 6m, one setback of 3.5m and all other setbacks of 2m;	c.	loss of daylight;
		Exce	pt tha	t:	d.	access to sunlight.
			i.	any residential unit may encroach into a setback by up to 1m for an area no greater than 6m ² provided the component of the building infringing the setback has no windows or openings;		
			ii.	accessory buildings for residential activities, including garages, may encroach into the setback where they are no more than 3.5m in height and where no windows or openings are orientated toward an internal boundary;		
			iii.	no setbacks are required when buildings share a common wall at the boundary.		
	41.5.1.7				RD	
				e Residential (Hanley Downs) Activity Areas, there shall be one internal setback of 4.5m	Disc	retion is restricted to:
				all remaining internal setbacks of 2m and a road set back of at least 3m, provided that garage is set back at least 4.5m from the road boundary.	a.	bulk, height and proximity of the building façade to the boundary;
		b.	No se	etbacks are required when buildings share a common wall at the boundary.	b.	the impact on neighbours' amenity values;
					с.	shading and access to sunlight.
	Retail Activi	ities			NC	
	41.5.1.8			ities within the R(HD) Activity Areas shall be located within 120 metres of the Primary n on the Structure Plan or within 120 metres of its final formed location.		
	41.5.1.9			ross floor area of all commercial activities, excluding associated car parking, in the R(HD) Area shall not exceed 550m² across all of that Activity area.	NC	

	IACKS POINT
	41

Table 6	Standards for activities located in the Jacks Point Zone - Residential Activity Areas	Non-compliance Status
	State Highway Noise	RD
	41.5.1.10 Any residential activities located within 80 m of the seal edge of State Highway 6, shall be designed and constructed to meet noise perfor-mance standards for noise from traffic on the State Highway that will not exceed 35dBA Leq(24 hour) in bedrooms and 40 dBA (Leq (24 hour) for other habitable rooms in accordance with the satisfactory sound levels recommended by Australian and New Zealand Standard AS/NZ2107:2000 Acoustics Recommended design sound levels and reverberation times for building interiors.	Discretion is restricted to: a. residents' health and residential amenity.
	 Planting – Jacks Point Residential Activity Areas 41.5.1.11 On any site within a Residential Jacks Point R (JP) Activity Area at least 75% of all trees and shrubs planted shall be from the species identified on the Jacks Point plant list contained within Part 41.8. Percentages are in terms of overall plant numbers. 	 RD Discretion is restricted to: a. any effects on nature conservation values; b. effects on landscape character and visual amenity.

Table 7	Standards for activities located in the Jacks Point Zone – Village and Education Activity Areas	Non-compliance Status
41.5.2	Village and Education Activity Areas	
	Scale of Commercial Activity	D
	41.5.2.1 The maximum net floor area for any single commercial activity (as defined in chapter 2) shall be 200m ² . For the purpose of Rule 41.5.2.1, commercial activities are as defined in Chapter 2, but excludes markets, showrooms, professional, commercial and administrative offices, service stations, and motor vehicle sales.	
	Building Coverage	RD
	41.5.2.2 On any site within the (E) Activity Area, buildings shall not exceed a maximum site coverage of 45%.	Discretion is restricted to:
		a. urban design;
		 effects on amenity values for neighbours (particularly in adjoining residential activity areas) and the character of the (E) Activity Area;
		b. stormwater management.

Table 7	Standards Areas	or activities located in the Jacks Point Zone – Village and Education Activity	Non-compliance Status
	41.5.2.3	Within the Jacks Point Village JP(V) and the Homestead Bay V(HB) Activity Areas maximum building coverage, calculated across the total Activity Area, shall not exceed 60%.	 RD Discretion is restricted to: a. urban design; b. effects on amenity values for neighbours and the character of the Activity Area; c. stormwater management.
	Building He	eight	NC
	41.5.2.4	The maximum height of buildings shall be:a.Homestead Bay Village (V-HB) Activity Area10mb.Jacks Point Village (V-JP) Activity Area12m and comprising no more than 3 storeysc.Education Precinct (E) Activity Area10md.all other buildings and structures4m	
	Residential 41.5.2.5	Units In the V(HB) Activity Area, no residential units may be constructed until 80% of the freehold land within the Open Space Foreshore Activity Area has been planted with native endemic species	NC

Table 8	Standards for activities located in the Jacks Point Zone – Lodge Activity Area	Non-compliance Status
41.5.3	Lodge Activity Area	
	Building Setback	RD
	45.5.3.1 In Lodge Activity Area denoted as L(3) on the Structure Plan, buildings and structures shall be set	Discretion is restricted to:
	back a minimum of 10m from the activity area boundary.	 a. the outdoor car parking areas with respect to the effects on visual and landscape values;
		b. the effectiveness of mounding and planting at screening buildings and car parking and the shape and design of earthworks, including their relationship to existing landforms.
	Building Height	RD
	45.5.3.2 In the Lodge (L) Activity Area, the maximum height of any building shall be 7.5m.	Discretion is restricted to:
	······································	a. visual dominance;
		b. external appearance;
		c. the scale and extent of the portions that exceed 5m.

for activities located in the Jacks Point Zone – Open Space and Homesite Activity	Non-compliance Status
e (OS) and Homesite (HS) Activity Areas	
s of Open Space Activity Areas	D
The boundaries of Open Space Activity Areas are shown indicatively and may be varied by up to 20m and the exact location and parameters are to be established through the subdivision process. Development prior to such subdivision occurring, which would preclude the creation of these open spaces, shall be contrary to this rule.	
te - Subdivision	D
Within any open space area created by subdivision, in accordance with (Rules 41.5.4.1 and 27.7.5.1), there shall be no building.	
overage – Homesite (HS) Activity Area	RD
Within any Homesite (HS) Activity Area, buildings shall not exceed a total building footprint of 1,000m ² within each homesite.	Discretion is restricted to: a. the external appearance of buildings with respect to the effect on visual and landscape values of the area.;
	b. associated earthworks and landscaping;
	c. bulk and location;
	d. visibility of the building from State Highway 6 and Lake Wakatipu.

Standards for activities located in the Jacks Point Zone – Open S

Building Coverage – Homesite (HS) Activity Area

Open Space (OS) and Homesite (HS) Activity Areas

Boundaries of Open Space Activity Areas

Open Space - Subdivision

Table 9

41.5.4

Areas

45.5.4.1

41.5.4.2

41.5.4.3

Table 9	Areas					Non-compliance Status
	Building h	eight relative to grou	ind level – Homesite (HS)	Activity Area		NC
	45.5.4.4	The maximum he Homesite, as follo		l be 5m above the datu	um level specified for each	
		Homesite	Datum (mas)	Homesite	Datum (mas)	
		HS1	372.0	HS19	372.0	
		HS2	381.0	HS20	377.2	
		HS3	381.0	HS21	372.5	
		HS4	377.0	HS22	374.0	
		HS5	388.0	HS23	371.5	
		HS6	382.0	HS24	372.4	
		HS7	379.0	HS25	373.0	
		HS8	386.5	HS26	378.1	
		HS9	389.0	HS27	388.0	
		HS10	395.0	HS28	392.6	
		HS11	396.0	HS29	385.5	
		HS12	393.0	HS30	395.9	
		HS13	399.0	HS31	393.7	
		HS14	403.0	HS32	384.8	
		HS15	404.0	HS33	385.8	
		HS16	399.5	HS34	399.0	
		HS17	394.5	HS35	405.0	
		HS18	392.5			
	Revegetat	ion – Homesite (HS) A	Activity Area			D
	41.5.4.5	specified within the re-vegetated for t of the lot or title v the purposes of the	his rule has been re-veget he purposes of this rule sl vithin which the Homesito nis rule no account shall b	ated with native veget hall be the greater of 3 e (HS) Activity Area is s the taken of any native v	a unless and until an area as tation. The area required to be 5,000m ² or 20 per cent of the area ituated, whichever is greater. For vegetation existing at the date of a which the Homesite (HS) Activity	

_	
	41 JACKS POINT
	QLDC PROPOSED DISTRICT PLAN [PART SIX] DECISIONS VERSION

Table 9	Standards Areas	for activities located in the Jacks Point Zone – Open Space and Homesite Activity	Non-compliance Status
	Building He	eight	NC
	41.5.4.6	The maximum height of buildings shall be:	
		a. Homesite Activity Area 5 m	
		b. all other buildings and structures 4 m	
	Residential	Units	NC
	41.5.4.7	In the OSH, OSR, and OS Activity Areas, no residential units may be constructed until 80% of the freehold land within the Open Space Foreshore Activity Area has been planted with native endemic species.	
	Standards	for Building	RD
	41.5.4.8	Within the Open Space - Horticultural (OSH) Activity Area:	Discretion is restricted to:
		a. there shall be no more than 15 building platforms;	a. the external appearance of buildings with
		b. those 15 building platforms referred to in (a) above are confined to 3 or 4 clusters; and	respect to the effect on visual and landscape values of the area;
		c. no building is to be erected prior to the horticultural activity being planted.	b. associated earthworks and landscaping;
			c. bulk and location;
			d. visibility of the building from State Highway 6 and Lake Wakatipu.
	Farm build	ings within the Open Space Landscape (OSL) Protection Activity Area	RD
	41.5.4.9	The construction, replacement or extension of a farm building within the Open Space Landscape	Discretion is restricted to:
		Activity Area shall meet the following standards:	a. the extent to which the scale and location of the farm building is appropriate in terms of:
		a. the landholding the farm building shall be located within is greater than 100 ha; and	i. rural amenity values;
		b. the density of all buildings on the landholding site, inclusive of the proposed building(s) does not exceed one farm building per 50 hectares on the site; and	ii. landscape character;
		c. if located within the Peninsula Hill Landscape Protection Area or the Lakeshore Landscape Protection Area, the farm building shall be less than 4m in height and the ground floor area shall be no greater than 100m ² ; and	iii. privacy, outlook, and rural amenity from adjoining properties;
		d. if located elsewhere, the farm building shall be less than 5m in height and the ground floor area shall be no greater than 300m ² ; and	iv. visibility, including lighting;
		e. farm buildings shall not protrude onto a skyline or above a terrace edge when viewed from adjoining sites, or formed roads within 2km of the location of the proposed building.	v. scale; vi. location.

Table 9	Standards f Areas	or activities located in the Jacks Point Zone – Open Space and Homesite Activity	Non-compliance Status
	Planting an	d Cultivation – Landscape Protection and Tablelands Areas	D
	41.5.4.10 Within the Highway Landscape Protection Area (refer Structure Plan 41.7) the planting and/or growing of any tree shall not obscure views from the State Highway to the mountain peaks beyond the zone.		
	41.5.4.11	Within the Peninsula Hill Landscape Protection Area (refer Structure Plan 41 7) the planting and/ or cultivation of any tree or shrub shall be indigenous and characteristic of the Peninsula Hill escarpment (i.e. grey shrubland and tussock grassland on exposed sites and beech forest on sheltered sites).	D
	41.5.4.12	Within the Lakeshore Landscape Protection Area (refer Structure Plan 41.7) the planting and/ or cultivation of any tree or shrub shall be indigenous and characteristic of the Lake Wakatipu foreshore (i.e. broadleaf forest, grey shrubland and tussock grassland plant communities).	D
	41.5.4.13	Within the Tablelands Area (refer Structure Plan 41.7), there shall be no exotic vegetation planted and/or cultivated, with the exception of:	D
		a. grass species if local and characteristic of the area; and	
		b. other vegetation if it is:	
		i. less than 0.5 metres in height; and	
		ii. less than 20 square metres in area; and within10 metres of a building; and	
		iii. intended for domestic consumption.	
	41.5.4.14	Within the OSR Activity Area, at least 50% of any site shall be planted in native vegetation, prior to	RD
		building.	Discretion is restricted to any effects on nature conservation values.
	Open Space	e Wetlands (OSW) Activity Area	NC
	41.5.4.15	There shall be no development, landscaping, and/or earthworks within 7 metres of the Wetland Activity area identified on the Structure Plan, except to enable development of pedestrian access (including boardwalks), the erection of fences to control stock or other structures related to the protection of these areas, or to undertake ecological enhancement, including the removal of plant pests.	
	Fencing		D
	41.5.4.16	There shall be no fences or walls within the boundary of any lot or title within the Tablelands Landscape Protection Area (refer Structure Plan) outside of any Homesite (HS) Activity Area or approved building platform, except for fencing between stock managed areas and areas retired from stock and for the purpose of demarcating private land from land accessible to the public as a result of the creation of public walkways additional to those walkways identified as "Public Access Route" on the Structure Plan. Any such fencing shall be post and wire only.	

Table 9	Standards fo Areas	r activities located in the Jacks Point Zone – Open Space and Homesite Activity	Non-compliance Status
	Temporary a	nd Permanent Storage of Vehicles	NC
	41.5.4.17	Within the Tablelands Landscape Protection Area (refer Structure Plan), but excluding the Homesite (HS) Activity Areas, there shall be no temporary or permanent siting of:	
		a. motor vehicles, trailers, caravans, boats or similar objects;	
		b. storage containers, workshops, offices, sheds, huts or similar structures (other than public toilets and shelter); and	
		c. scaffolding or similar construction materials.	
		Except for temporary filming towers erected during an event and for no more than 7 days either side of an event.	

Table 10	Standards for activities located in the Jacks Point Zone – Zone Wide Standards	Non-compliance Status
41.5.5	General Zone Wide Standards	
	Structure Plan	D
	41.5.5.1 Development shall be undertaken in general accordance with the Structure Plan in Part 41.7. For the purposes of interpreting this rule, the following shall apply:	
	a. a variance of up to 120m from the location and alignment shown on the Structure Plan of the Primary Roads, and their intersections with State Highway 6, shall be acceptable;	
	b. Public Access Routes and Secondary Roads may be otherwise located and follow different alignments provided that any such alignment enables a similar journey;	
	c. development shall facilitate a road connection at each Key Road Connection shown on the Structure Plan to enable vehicular access to roads which connect with the Primary Roads, provided that a variance of up to 50m from the location of the connection shown on the Structure Plan shall be acceptable.	
	Setbacks from the zone boundary	RD
	41.5.5.2 Buildings or structures shall be set back a minimum of 20m from the zone boundary, except this	Discretion is restricted to:
	rule shall not apply to the Boating Facilities (BFA) Activity Area.	a. bulk, height and proximity of the building facade to the boundary;
		b. the impact on neighbours amenity values;
		c. shading and access to sunlight.

Table 10	Standards fo	or activities located in the Jacks Point Zone – Zone Wide Standards	Non-compliance Status
	Access to th	ne State Highway	RD
	41.5.5.3	Access from State Highway 6 shall be only at the intersections at Maori Jack Road, and Woolshed	Discretion is restricted to:
		Road and in a third location as approved by RM160562, as shown on the Structure Plan.	a. the safe and efficient functioning of the road network.
	41.5.5.4	The scale of use of the Woolshed Road access shall not increase until an amended design for that road's intersection with State Highway 6 has been upgraded, completed and available for use,	RD
		except as provided for through the approval of a Traffic Management Plan by the NZ Transport	Discretion is restricted to:
		Agency (refer Advisory Note below).	a. the safe and efficient functioning of the road network.
		Advice Notes:	
		a. a 'Traffic Management Plan' is required to be submitted to the NZ Transport Agency from any person/s using Woolshed Road in relation to construction within the Jacks Point Resort Zone;	
		b. the upgrade of the intersection of Woolshed Road and State Highway 6 will require approval from the NZ Transport Agency.	
	Building Co	lours	D
	41.5.5.5	Any building shall result in:	
		a. at least 70% of the total painted or galvanised external surface of buildings (excluding roofs and windows) with a reflectance value of between 0 and 35% ;	
		b. roof colours with a light reflectance value of 20% or less, and in the range of browns, greys and black.	
	Glare		NC
	41.5.5.6	All fixed lighting shall be directed away from adjacent roads and properties.	
	41.5.5.7	No activity shall result in a greater than 3.0 lux spill, horizontal and vertical, of light onto any property located outside of the Zone, measured at any point inside the boundary of the adjoining property.	NC
	Outside stor	rage and non-residential activities	NC
	41.5.5.8	In relation to non-residential activities, no goods, materials or equipment shall be stored outside a building, except for vehicles associated with the activity parked on the site overnight.	
	41.5.5.9	All manufacturing, altering, repairing, dismantling or processing of any materials, goods or articles shall be carried out within a building except in relation to farming.	NC
		Except within the Village Activity Areas, where outside storage and activities are permitted.	

-	Table 10	Standards fo	r activities located in the Jacks Point Zone – Zone Wide Standards	Non-compliance Status			
		Servicing		NC			
		41.5.5.10	All dwellings shall connect to reticulated infrastructure for the provision of a water supply, wastewater disposal, power and telecommunications.				
		41.5.5.11	All services, with the exception of stormwater systems, shall be reticulated underground.				

41.6 Rules - Non-Notification of Applications

- 41.6.1 Any application for resource consent for a controlled activity shall not require the written approval of other persons and shall not be notified or limited notified.
- 41.6.2 Any application for resource consent for the following restricted discretionary activities shall be considered without public notification but notice shall be served on those persons considered to be adversely affected if written approval has not been obtained.
 - a. Rule 41.4.1.8 Commercial activities, community and visitor accommodation.
 - b. Rule 41.4.5.1 Sale of Liquor.
 - c. Rule 41.5.1.6 Setbacks from Roads and Internal Boundaries.
 - d. Rules 41.5.5.3 and 41.5.5.4 Access to the State Highway.
 - 41.6.2.1 Rules 41.4.3.2 and 41.4.3.3 Buildings and tennis courts (including the addition to or construction of buildings) within the Lodge (L) Activity Areas.

41.7

Jacks Point Resort Zone Structure Plan

LEGEND

..... Outstanding Natural Landscape Line

Activity Area

---- Public Access Route (location indicative)

- - - Secondary Road Access (location indicative)

---- Primary Road Access (location indicative)

Key Road Connections (location indicative)

State Highway Mitigation

OVERLAYS



Peninsula Hill Landscape Protection Area

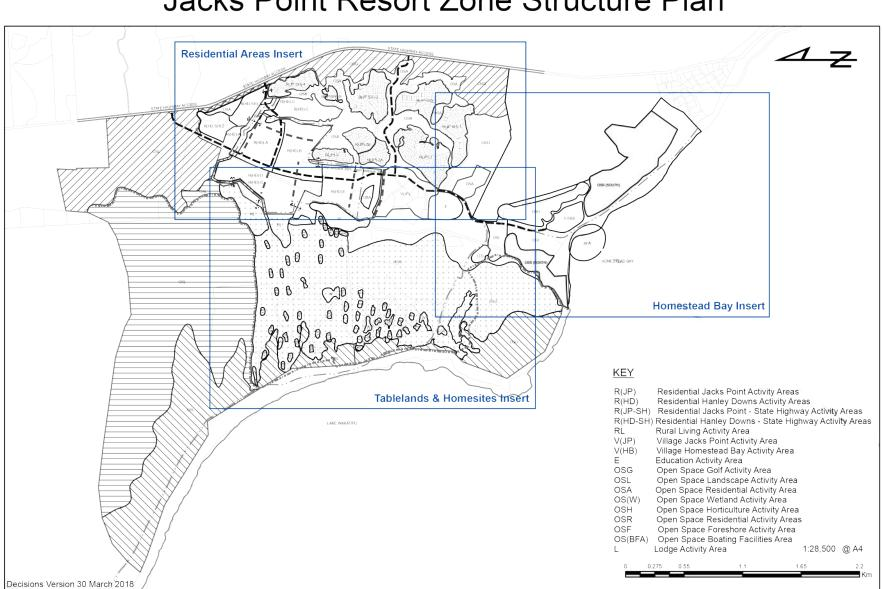
Lake Shore Landscape Protection Area

Tablelands Landscape Protection Area

KEY

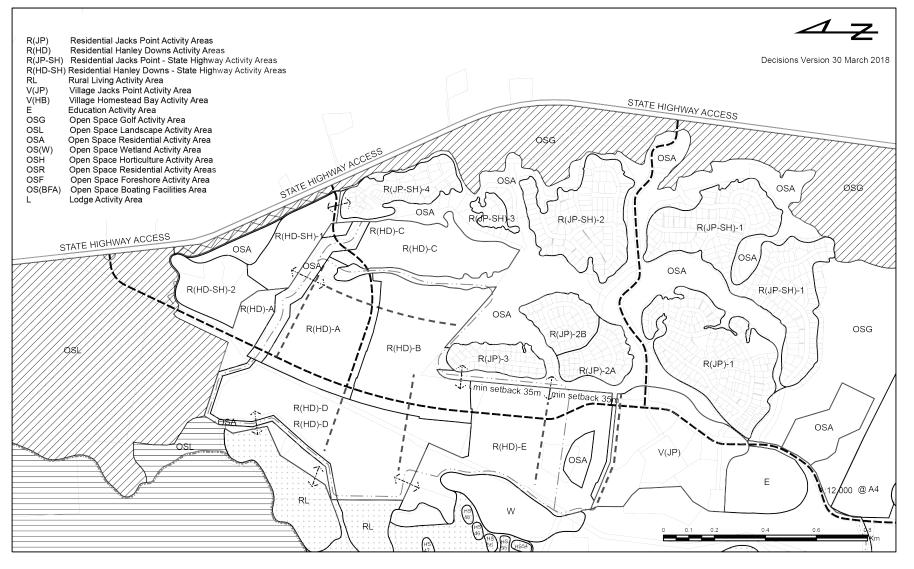
R(JP)	Residential Jacks Point Activity Areas
R(HD)	Residential Hanley Downs Activity Areas
	Residential Jacks Point - State Highway Activity Areas
) Residential Hanley Downs - State Highway Activity Areas
RL	Rural Living Activity Area
V(JP)	Village Jacks Point Activity Area
V(HB)	Village Homestead Bay Activity Area
E	Education Activity Area
OSG	Open Space Golf Activity Area
OSL	Open Space Landscape Activity Area
OSA	Open Space Residential Activity Area
OS(W)	Open Space Wetland Activity Area
OSH	Open Space Horticulture Activity Area
OSR	Open Space Residential Activity Areas
OSF	Open Space Foreshore Activity Area
OS(BFA)	Open Space Boating Facilities Area
L	Lodge Activity Area

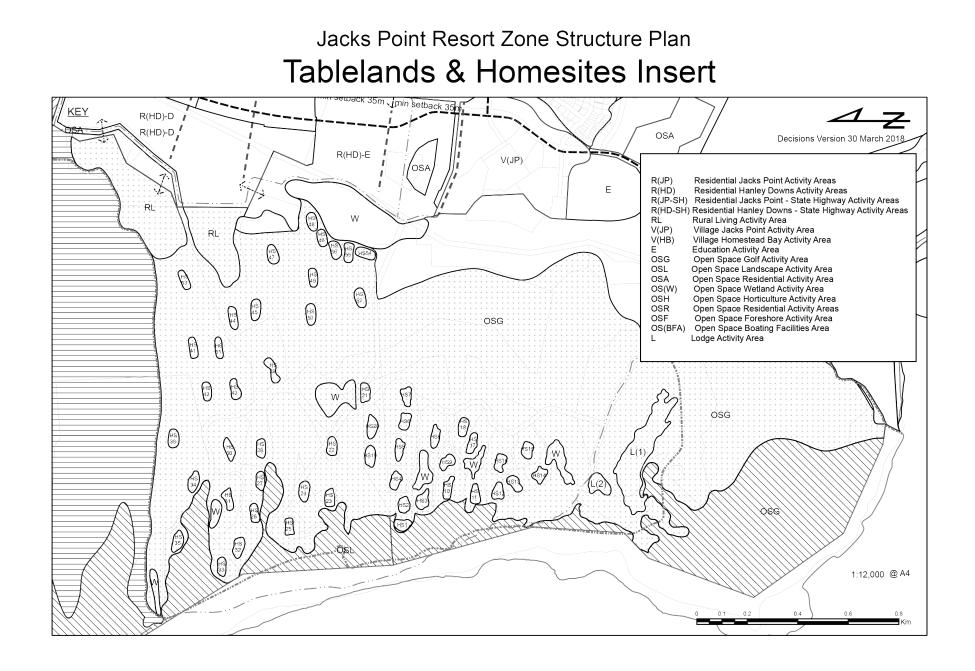
Decisions Version 30 March 2018



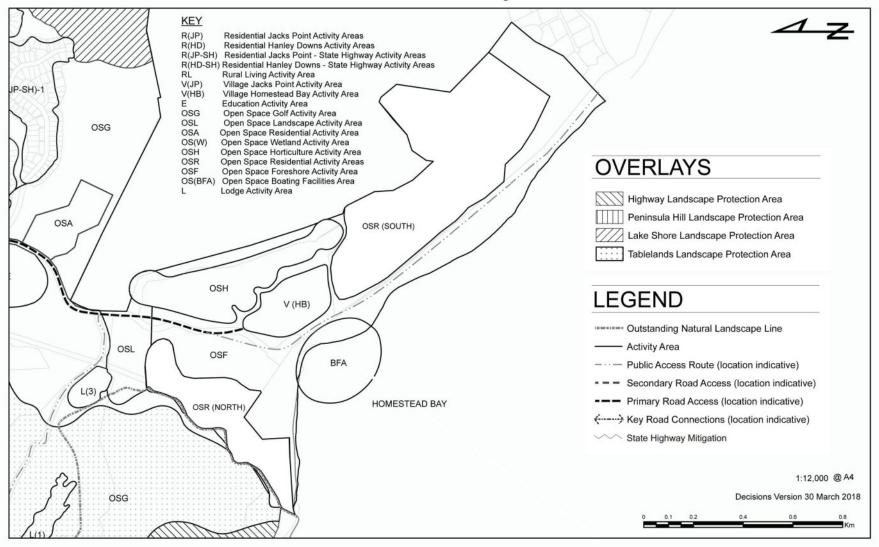
Jacks Point Resort Zone Structure Plan

Jacks Point Resort Zone Structure Plan Residential Areas Insert





Jacks Point Resort Zone Structure Plan Homestead Bay Insert





Jacks Point Plant List

Trees

Botanical Name	Common Name	Sun	Mid Sun	Shade	Moist	Dry	Sheltered	Exposed
Aristotelia serrata	Wineberry	х	х		x	х		х
Carpodetus serratus	Putaputaweta / marbleleaf	х	х		x		х	
Coprosma linariifolia	Mikimiki	х	х		x	х		х
Cordyline australis	Ti kouka / cabbage tree	х	х		x	х		х
Fuchsia excorticata	Kotukutuku / tree fuchsia		х		x		х	
Elaeocarpus hookerianus	Pokaka		х		x		х	
Griselinia littoralis	Kapuka / broadleaf	Х	х		x	х		х
Hoheria lyallii	Mountain ribbonwood	х			x			х
Melicytus lanceolatus	Mahoe wao	х	х		x		х	
elicytus ramiflorus	Mahoe / whiteywood	х	х		x	х		х
Metrosideros umbellata	Southern rata	Х	х		x	х		х
Myrsine australis	Марои	х	х	x	x	х		х
Nothofagus fusca	Red beech	х	х		x	х	х	
Nothofagus solandri var. cliffortioides	Mountain beech	х	х		x	х	х	
Pennantia corymbosa	Kaikomako	х	х		x	х		х
Pittosporum eugenioides	Tarata / lemonwood	х	х		x	х		х
Pittosporum tenuifolium	Kohuhu	х	х		x	х		х
Podocarpus hallii	Hall's Totara	х	х		x	х		х
Prumnopitys taxifolia	Matai		х	х	x	х	х	
Pseudopanax crassifolius	Lancewood	х	х		x	х		х
Sophora microphylla	Kowhai	х	х		x	х	х	

Shrubs

Botanical Name	Common Name	Sun	Mid Sun	Shade	Moist	Dry	Sheltered	Exposed
Aristotelia fruticosa	Mountain wineberry	х			x			х
Carmichaelia petriei	NZ broom	х	х	x	x			х
Coprosma crassifolia	NZ Coprosma	х	x		x	х		х
Coprosma lucida	Shining Karamu		x	x	x	х		х
Coprosma propinqua	Mingimingi	х			x	х		х
Coprosma rugosa	Needle-leaved Mt Coprosma	х	x		x	х		х
Corokia cotoneaster	Korokia	х	х		x	х		х
Cyathodes juniperina	Mingimingi	х	x			х		х
Discaria toumatou	Matagouri	х			x	х		х
Dracophyllum longifolium	Inaka	х	x			x		х
Dracophyllum uniflorum	Turpentine shrub	х	x		x			х
Gaultheria antipoda	Tall snowberry	х		x	х	x	x	
Hebe cupressoides	Cypress Hebe	х				x		х
Hebe odora		х			x			х
Hebe rakaiensis		х			x	х		х
Hebe salicifolia	South Island Koromiko	х			x			х
Hebe subalpina		х			х	х		х
Leptospermum scoparium	Manuka	х	x		x	х		х
Melicytus alpinus	Porcupine shrub	х	x		x	х		х
Myrsine divaricata	Weeping mapou	х	x		x	х		х
Olearia arborescens	Southern Tree Daisy	х	х		х	х		х
Olearia avicenniifolia	Tree Daisy	х				х		х
Olearia bullata		х			х	х		х
Olearia cymbifolia		х	x		x	х		х
Olearia fragrantissima		х				х	х	
Olearia hectori		х			х	х		х
Olearia lineata	Tree Daisy	x	x		x	х		х
Olearia nummulariafolia	Tree Daisy	x				х		х
Olearia odorata	Tree Daisy	х			х		х	
Ozothamnus sp.	Cottonwood	х			x	х		х
Pimelea aridula	NZ daphne	х			х	х		х
Pseudopanax colensoi var. ternatus	Mountain three finger		x	x	x	x		х

Grasses

Botanical Name	Common Name	Sun	Mid Sun	Shade	Moist	Dry	Sheltered	Exposed
Aciphylla aurea	Golden speargrass	х				х		х
Aciphylla glaucescens	Blue speargrass	x				х		х
Astelia fragrans	Bush lily		х	х	х		х	
Astelia nervosa	Mountain Astelia		х	х	х	х		х
Carex coriacea	NZ swamp sedge	х			х			х
Carex maorica	Carex	х	х		x			х
Carex secta	Purei	х	x		х			х
Chionochloa conspicua	Bush tussock	x	х		x	х		х
Chionochloa rigida	Narrow-leaved snow tussock	х			х	х		х
Chionochloa rubra	Red Tussock	x			x	х		х
Cortaderia richardii	South Island Toeotoe	x			x	х		х
Festuca novae zelandiae	Hard tussock	x				х		х
Juncus distegus	Wiwi		x		x			х
Juncus gregiflorus	NZ soft rush		x		x			х
Juncus sarophorus	Wiwi	x	x		x			х
Phormium cookianum	Mountain flax	x			x	х		х
Phormium tenax	Harakeke/swamp flax	х			х	х		х
Poa cita	Silver tussock	x			x	х		х
Schefflera digitata	Seven finger	x	x		x	х	x	
Schoenus pauciflorus	Bog rush	x			x		х	
Typha orientalis	Raupo / bullrush	х			x			х

QUEENSTOWN LAKES DISTRICT COUNCIL

Hearing of Submissions on the Proposed District Plan

Report 12

Report and Recommendations of Independent Commissioners Regarding Chapter 41 – Jacks Point

> Commissioners Denis Nugent (Chair) Robert Nixon Calum MacLeod

CONTENTS

1.1 Terminology in this Report 3 1.2 Hearing Arrangements 7 2. THE STRUCTURE (FORMAT) OF CHAPTER 41 8 2.1 The format of these recommendations 5 2.2 Earthworks provisions in Chapter 41 5 2.3 Map Scale (Structure Plan) 5 2.4 Jacks Point Extension 10 3. SUMMARY OF MAIN CONCLUSIONS. 10 3.1 Structure Plan 10 3.2 Jacks Point Zone - Objective, Policies and Rules 11 4. STATUTORY CONSIDERATIONS – SECTION 32AA 12 5. BACKGROUND 14 5.1 The Jacks Point Zone and the Structure Plan 14 5.2 The Lacks Point Zone 15 6. THE HEARING PANELS APPROACH TO THE ASSESSMENT OF SUBMISSIONS 16 6.1 Scope Issues 17 7. ISSUE 1 – SEPARATION OF THE RESORT ZONES 18 8. ISSUE 2 – SEPARATION OF THE RESORT ZONES 12 2.1 Zone Objective and Policies 22 2.2 Zone Objective and Policies 23			
2.1 The format of these recommendations 5 2.2 Earthworks provisions in Chapter 41 5 2.4 Jacks Point Extension 10 3. SUMMARY OF MAIN CONCLUSIONS. 10 3.1 Structure Plan 10 3.2 Jacks Point Zone - Objective, Policies and Rules 11 4. STATUTORY CONSIDERATIONS – SECTION 32AA 12 5. BACKGROUND 14 5.1 Chapter 41 and Plan Change 44 (PC44) 14 5.2 The Jacks Point Zone and the Structure Plan 14 5.3 The origin of the Jacks Point Zone 15 6.1 Scope Issues 17 7. ISSUE 1 – SEPARATION OF THE RESORT ZONES 16 8. ISSUE 2 – SEPARATION OF JACKS POINT, HOMESTEAD BAY AND HANLEY DOWNS 15 9.1 Zone purpose 23 9.2 Zone Objective and Policies 23 9.3 The Objective and Policies 23 9.4 Policies 24 9.5 TSUE 4 – PROVISION FOR NON-RESIDENTIAL (EDUCATION, COMMERCIAL AND HEALTH) ACTIVITIES 36 9	1.1	Terminology in this Report	3 3 7
3.1 Structure Plan 10 3.2 Jacks Point Zone - Objective, Policies and Rules 11 4. STATUTORY CONSIDERATIONS - SECTION 32AA 12 5. BACKGROUND 14 5.1 Chapter 41 and Plan Change 44 (PC44) 14 5.2 The Jacks Point Zone and the Structure Plan 14 5.3 The origin of the Jacks Point Zone 15 6. THE HEARING PANELS APPROACH TO THE ASSESSMENT OF SUBMISSIONS 16 6.1 Scope Issues 17 6.2 Response to Memorandum of Counsel filed by Jacks Point entities dated 15 December 2016 17 7. ISSUE 1 – SEPARATION OF THE RESORT ZONES 18 8. ISSUE 2 – SEPARATION OF JACKS POINT, HOMESTEAD BAY AND HANLEY DOWNS 19 9.1 Zone purpose 23 9.2 Zone Objective and Policies 23 9.3 The Vilage Activity Area 25 9.4 Policies 24 9.5 The Vilage Activity Area 37 10.1 The Jacks Point Village Activity Area 37 10.2 ISSUE 4 – PROVISION FOR NON-RESIDENTIAL (EDUCATION, COMMERCIAL AND HEALTH) ACT	2. 2.1 2.2 2.3 2.4	The format of these recommendations Earthworks provisions in Chapter 41 Map Scale (Structure Plan)	8 9 9 9 10
5. BACKGROUND 14 5.1 Chapter 41 and Plan Change 44 (PC44) 14 5.2 The Jacks Point Zone and the Structure Plan 14 5.3 The origin of the Jacks Point Zone 14 6. THE HEARING PANELS APPROACH TO THE ASSESSMENT OF SUBMISSIONS 16 6.1 Scope Issues 17 6.2 Response to Memorandum of Counsel filed by Jacks Point entities dated 15 December 2016 17 7. ISSUE 1 – SEPARATION OF THE RESORT ZONES 18 8. ISSUE 2 – SEPARATION OF JACKS POINT, HOMESTEAD BAY AND HANLEY DOWNS 19 9. ISSUE 3 – THE JACKS POINT ZONE PURPOSE, OBJECTIVE, AND POLICIES 23 9.1 Zone purpose 23 9.2 Zone Objective and Policies 23 9.3 The Objective 24 9.4 Policies 24 9.5 The Village Activity Area 25 9.6 Other amendments to policies 34 10.1 The Jacks Point Village Activity Area 37 10.2 The notified Education (E) Activity Area 37 10.3 The Hemestead Bay Village Activity Area (V(HB)) <t< td=""><td>3.1</td><td>Structure Plan</td><td>10 10 11</td></t<>	3.1	Structure Plan	10 10 11
5.1 Chapter 41 and Plan Change 44 (PC44) 14 5.2 The Jacks Point Zone and the Structure Plan 14 5.3 The origin of the Jacks Point Zone 15 6. THE HEARING PANELS APPROACH TO THE ASSESSMENT OF SUBMISSIONS 16 6.1 Scope Issues 17 6.2 Response to Memorandum of Counsel filed by Jacks Point entities dated 15 December 2016 17 7. ISSUE 1 – SEPARATION OF THE RESORT ZONES 18 8. ISSUE 2 – SEPARATION OF JACKS POINT, HOMESTEAD BAY AND HANLEY DOWNS 19 9.1 ZOne purpose 23 9.2 Zone Objective and Policies 23 9.3 The Objective 23 9.4 Policies 24 9.5 The Village Activity Area 25 9.6 Other amendments to policies 34 10.1 ISSUE 4 – PROVISION FOR NON-RESIDENTIAL (EDUCATION, COMMERCIAL AND HEALTH) 44 ACTIVITIES 36 37 37 10.2 The notified Education (E) Activity Area 37 10.3 The Heasening Village Activity Area (V(HB)) 44 10.4 Submission seeking Villa	4.	STATUTORY CONSIDERATIONS – SECTION 32AA	12
6.1 Scope Issues 17 6.2 Response to Memorandum of Counsel filed by Jacks Point entities dated 15 December 2016 17 7. ISSUE 1 – SEPARATION OF THE RESORT ZONES 18 8. ISSUE 2 – SEPARATION OF JACKS POINT, HOMESTEAD BAY AND HANLEY DOWNS 19 9. ISSUE 3 – THE JACKS POINT ZONE PURPOSE, OBJECTIVE, AND POLICIES 23 9.1 Zone purpose 23 9.2 Zone Objective and Policies 23 9.3 The Objective 23 9.4 Policies 24 9.5 The Vilage Activity Area 25 9.6 Other amendments to policies 34 10. ISSUE 4 – PROVISION FOR NON-RESIDENTIAL (EDUCATION, COMMERCIAL AND HEALTH) ACTIVITIES 36 10.1 The Jacks Point Village Activity Area 37 10.2 The notified Education (E) Activity area 40 10.3 The Homestead Bay Village Activity Area (V(HB)) 44 10.4 Submission seeking Open Space Community and Recreation (OSCR) activity area 46 10.5 Submission seeking Open Space Community and Recreation (OSCR) activity area 46 11.1 ISSUE 5 – INFRASTRUCTURE, SERV	5.1 5.2	Chapter 41 and Plan Change 44 (PC44) The Jacks Point Zone and the Structure Plan	14 14 14 15
8. ISSUE 2 - SEPARATION OF JACKS POINT, HOMESTEAD BAY AND HANLEY DOWNS 19 9. ISSUE 3 - THE JACKS POINT ZONE PURPOSE, OBJECTIVE, AND POLICIES 23 9.1 Zone purpose 23 9.2 Zone Objective and Policies 23 9.3 The Objective 23 9.4 Policies 24 9.5 The Village Activity Area 25 9.6 Other amendments to policies 34 10. ISSUE 4 - PROVISION FOR NON-RESIDENTIAL (EDUCATION, COMMERCIAL AND HEALTH) ACTIVITIES 36 10.1 The Jacks Point Village Activity Area 37 10.2 The notified Education (E) Activity area 40 10.3 The Homestead Bay Village Activity Area (V(HB)) 44 10.4 Submission seeking Open Space Community and Recreation (OSCR) activity area 46 10.5 Submission seeking Open Space Community and Recreation (OSCR) activity area 46 11.1 The management of traffic effects resulting from the expanded village areas, the education area, and the EIC area. 55 12.1 ISSUE 5 - INFRASTRUCTURE, SERVICING AND ROADING 51 12.1 The OSA Activity Area through Hanley Downs 57	6.1	Scope Issues	16 17 17
9. ISSUE 3 - THE JACKS POINT ZONE PURPOSE, OBJECTIVE, AND POLICIES 23 9.1 Zone purpose 23 9.2 Zone Objective and Policies 23 9.3 The Objective 23 9.4 Policies 24 9.5 The Village Activity Area 25 9.6 Other amendments to policies 34 10. ISSUE 4 - PROVISION FOR NON-RESIDENTIAL (EDUCATION, COMMERCIAL AND HEALTH) ACTIVITIES 36 10.1 The Jacks Point Village Activity Area 37 10.2 The notified Education (E) Activity area 40 10.3 The Homestead Bay Village Activity Area (V(HB)) 44 10.4 Submission seeking Open Space Community and Recreation (OSCR) activity area 46 10.5 Submission seeking Open Space Community and Recreation (OSCR) activity area 46 10.6 The notified Education Innovation Campus (EIC) Activity Area 55 11.1 ISSUE 5 - INFRASTRUCTURE, SERVICING AND ROADING 51 11.1 The management of traffic effects resulting from the expanded village areas, the education area, and the EIC area. 55 12.1 ISSUE 6 - EFFECTS ON LANDSCAPE, VISUAL AMENITY, AND OPEN SPACE VALUES	7.	ISSUE 1 – SEPARATION OF THE RESORT ZONES	18
9.1Zone purpose239.2Zone Objective and Policies239.3The Objective239.4Policies249.5The Village Activity Area259.6Other amendments to policies3410.ISSUE 4 – PROVISION FOR NON-RESIDENTIAL (EDUCATION, COMMERCIAL AND HEALTH) ACTIVITIES3610.1The Jacks Point Village Activity Area3710.2The notified Education (E) Activity area4010.3The Homestead Bay Village Activity Area (V(HB))4410.4Submission seeking Open Space Community and Recreation (OSCR) activity area4610.6The notified Education Innovation Campus (EIC) Activity Area5011.ISSUE 5 – INFRASTRUCTURE, SERVICING AND ROADING5111.1The management of traffic effects resulting from the expanded village areas, the education area, and the EIC area.5512.ISSUE 6 – EFFECTS ON LANDSCAPE, VISUAL AMENITY, AND OPEN SPACE VALUES5512.1The Open Space Activity Areas and Homesites5212.3The Open Space Activity Areas and Homesites5612.3The Proposed Hanley Downs Residential R(HD)–F and R(HD)–F Activity Areas64	8.	ISSUE 2 – SEPARATION OF JACKS POINT, HOMESTEAD BAY AND HANLEY DOWNS	19
ACTIVITIES3610.1The Jacks Point Village Activity Area3710.2The notified Education (E) Activity area4010.3The Homestead Bay Village Activity Area (V(HB))4410.4Submission seeking 'Village Woolshed Road' (residential and village centre)4510.5Submission seeking Open Space Community and Recreation (OSCR) activity area4610.6The notified Education Innovation Campus (EIC) Activity Area5011.ISSUE 5 – INFRASTRUCTURE, SERVICING AND ROADING5111.1The management of traffic effects resulting from the expanded village areas, the education area, and the EIC area.5512.ISSUE 6 – EFFECTS ON LANDSCAPE, VISUAL AMENITY, AND OPEN SPACE VALUES5512.1The OSA Activity Area through Hanley Downs5712.2The Open Space Activity Areas and Homesites5812.3The Proposed Hanley Downs Residential R(HD)–F and R(HD)–F Activity Areas64	9.1 9.2 9.3 9.4 9.5	Zone purpose Zone Objective and Policies The Objective Policies The Village Activity Area	23 23 23 23 24 25 34
11.1The management of traffic effects resulting from the expanded village areas, the education area, and the EIC area.5512.ISSUE 6 - EFFECTS ON LANDSCAPE, VISUAL AMENITY, AND OPEN SPACE VALUES5512.1The OSA Activity Area through Hanley Downs5712.2The Open Space Activity Areas and Homesites5812.3The Proposed Hanley Downs Residential R(HD)-F and R(HD)-F Activity Areas64	10.1 10.2 10.3 10.4 10.5	ACTIVITIES The Jacks Point Village Activity Area The notified Education (E) Activity area The Homestead Bay Village Activity Area (V(HB)) Submission seeking 'Village Woolshed Road' (residential and village centre) Submission seeking Open Space Community and Recreation (OSCR) activity area	36 37 40 44 45 46 50
12.1The OSA Activity Area through Hanley Downs5712.2The Open Space Activity Areas and Homesites5812.3The Proposed Hanley Downs Residential R(HD)–F and R(HD)–F Activity Areas64		The management of traffic effects resulting from the expanded village areas, the education	51 55
17.4 The open space areas (UNG and UNI) and the landscape protection areas (IPAs)	12.1 12.2	The OSA Activity Area through Hanley Downs The Open Space Activity Areas and Homesites	55 57 58 64 65

12.5	The Wetland Activity Area	68
12.6	The Lodge Activity Area (LAA)	69
12.7	The Homestead Bay Activity Areas	71
12.8	Public access	73
12.9	Planting/ vegetation provisions	74
12.10	Glare and the night sky	75
12.11	Mining	76
13.	ISSUE 7 – RULES RELATING TO THE RESIDENTIAL ACTIVITY AREAS	77
13.1	The application of the PDP provisions to the Jacks Point component of the Jacks Point Zone	77
13.2	Permitted status of residential dwellings in the PDP - design control	79
13.3	The boundaries of the Hanley Downs and Jacks Point Residential Activity Areas in the PDP	
	Structure Plan	80
13.4	Provision for medium density development (MDR)	82
13.5	Density	84
13.6	Building setbacks	85
13.7	Building height (recession planes)	85
13.8	Building coverage	86
13.9	Fencing	87
13.10	Overall assessment density of and related bulk and location requirements	88
13.11	Calculation of Residential density and overall residential and visitor accommodation yield	91
14.	ISSUE 8 – MISCELLANEOUS MATTERS	93
14.1	General support	93
14.2	Providing for a range of housing	93
14.3	Non-notification rules	93
14.4	Design guidelines	94
14.5	Drafting Issues	94
14.6	Effects on Residents and Neighbouring Properties	94
14.7	Minor amendments to the Structure Plan	95
15.	OVERALL RECOMMENDATIONS	95

- Appendix 1:Recommended Chapter 41Appendix 2:Recommendations on Submissions and Further Submissions
- **Appendix 3:** List of notified and renumbered rules

1. PRELIMINARY MATTERS

1.1 Terminology in this Report

1. Throughout this report, we use the following abbreviations:

Act	Resource Management Act 1991 as it was prior to the enactment of the Resource Legislation Amendment Act 2017 unless otherwise stated	
Clause 16(2)	Clause 16(2) of the First Schedule to the Act	
Council	Queenstown Lakes District Council	
EIC	Education Innovation Campus	
EiC	Evidence in Chief	
LPA	Landscape Protection Area	
MDR	Medium Density Residential	
NZTA	New Zealand Transport Agency	
ODP	the Operative District Plan for the Queenstown Lakes District as at the date of these recommendations	
ONL	Outstanding Natural Landscape(s)	
PDP	Stage 1 of the Proposed District Plan for Queenstown Lakes District as publicly notified on 26 August 2015	
RMA	Resource Management Act 1991 as it was prior to the enactment of the Resource Legislation Amendment Act 2017, unless otherwise stated	
Stage 2 Variations	the variations, including changes to the existing text of the PDP, notified by the Council on 23 November 2017	
UGB	Urban Growth Boundary	
Variation 2	the variations, including Stage 2 of the District Plan review, notified by the Council on 23 November 2017	

2. We were aware of the potentially large number of acronyms that could be used as part of these recommendations. A number of these have been adopted for the sake of brevity as listed above, and also for the names of some groups of submitters. However in other cases we have retained the full name to avoid confusion (e.g. 'activity area', 'Jacks Point Entities', etc).

- 3. The following submissions arise reasonably frequently and primarily concern parties associated with the further development of the Jacks Point Zone:
 - a. "RCL" RCL Queenstown Proprietary Ltd, RCL Henley Downs Limited, RCL Jacks Point Limited¹;
 - b. Jardine Family Trust and Remarkables Station Limited²;
 - c. Jacks Point Entities Jacks Point Residential No.2 Ltd, Jacks Point Village Holdings Ltd, Jacks Point Developments Limited, Jacks Point Land Limited, Jacks Point Land No. 2 Limited, Jacks Point Management Limited, Henley Downs Land Holdings Ltd, Henley Downs Farm Holdings Ltd, Coneburn Preserve Holdings Limited, Willow Pond Farm Limited (Jacks Point Residential No.2 et al)³; and
 - d. JPROA Jacks Point Residents & Owners Association Inc.⁴
 - e. JPL 'Jacks Point Landowners' comprise a group of original submitters who lodged the same or similar submissions and sought identical relief. (we do not include the specific submission names or numbers again in these recommendations). That group comprises the following:
 - i. Joanna & Simon Taverner⁵;
 - ii. Amy Bayliss⁶;
 - iii. Duncan Ashford & Sheena Ashford-Tait⁷;
 - iv. Maria & Matthew Thomson⁸;
 - v. Karen Page⁹;
 - vi. J M Smith, Bravo Trustee Company Limited & S A Freeman¹⁰;
 - vii. Neville Andrews¹¹;
 - viii. Tony & Bev Moran¹², Christine Cunningham¹³;
 - ix. Scott Sanders¹⁴;
 - x. Russel Tilsley & Joanne Ruthven¹⁵;
 - xi. Harris-Wingrove Trust¹⁶; and
 - xii. Westenberg Family Trust¹⁷.
 - f. JPR 'Jacks Point Residents' are listed in the footnote¹⁸ below. JPR further submitted in general support of the original submissions lodged by the following:
- ¹ Submissions 632, 855 and FS1303
- ² Submission 715 and FS1090
- ³ Submissions 762, 856 and FS1275
- ⁴ Submission 765 and FS1277
- ⁵ Submission 131
- ⁶ Submission 246
- ⁷ Submission 259
- ⁸ Submission 284
- ⁹ Submission 316
- ¹⁰ Submission 547
- ¹¹ Submission 576
- ¹² Submission 582
- ¹³ Submission 645
- ¹⁴ Submission 647
- ¹⁵ Submission 735
- ¹⁶ Submission 802
- ¹⁷ Submission 787
- Greig Garthwaite (FS1073), Ben and Catherine Hudson (FS1103), Lingasen and Janet Moodley (FS1114), Stephen and Karen Pearson (FS1116), BSTGT Limited (FS1122), Murray and Jennifer Butler (FS1192), Grant and Cathy Boyd (FS1218), David Martin and Margaret Poppleton (FS1225), James and Elisabeth Ford (FS1227), Kristi and Jonathan Howley (FS1237), Mark and Katherine Davies (FS1247), Sonia Voldseth & Grant McDonald (FS1250), Joanna and Simon Taverner (FS1293), Thomas Ibbotson (FS1299),

- xiii. Joanna & Simon Taverner¹⁹;
- xiv. Alexander Schrantz²⁰;
- xv. Clive and Sally Geddes²¹;
- xvi. Tim & Paula Williams²²;
- xvii. Margaret Joan Williams²³; and
- xviii. Christine Cunningham²⁴.
- 4. For brevity, we do not include the specific submitter names or numbers again in these recommendations:
- 5. JPR also further submitted in general opposition to the following submissions:
 - a. RCL Queenstown Pty Ltd, RCL Henley Downs Ltd, RCL Jacks Point Ltd (RCL)²⁵;
 - b. Jardines Family Trust and Remarkables Station Limited²⁶;
 - c. Jacks Point Residential No.2 Ltd, Jacks Point Village Holdings Ltd, Jacks Point Developments Limited, Jacks Point Land Limited, Jacks Point Land No. 2 Limited, Jacks Point Management Limited, Henley Downs Land Holdings Ltd, Henley Downs Farm Holdings Ltd, Coneburn Preserve Holdings Limited, Willow Pond Farm Limited (Jacks Point Residential No.2 et al)²⁷; and
 - d. Jacks Point Residents & Owners Association Inc. (JPROA)28.
- 6. JPRG "Jacks Point Residents Group"²⁹ include a number of pro forma submitters who further submitted in general opposition to the following submissions:
 - a. RCL30;
 - b. Jardines Family Trust and Remarkables Station Limited³¹;
 - c. Jacks Point Entities³²; and
 - d. JPROA³³.
- 7. Jacks Point Entities³⁴ further submitted in general opposition to the following original submissions:
 - a. Joanna & Simon Taverner³⁵;
 - b. James & Elisabeth Ford³⁶;
 - John and Mary Catherine Holland (FS1321).
- ¹⁹ Submission 131
- ²⁰ Submission 195
- ²¹ Submission 540
- ²² Submission 601
- ²³ Submission 605
- ²⁴ Submission 645
- ²⁵ Submission 632
- ²⁶ Submission 715
- ²⁷ Submission 762
- ²⁸ Submission 765
- ²⁹ Bravo Trustee Company (FS1219), Tim & Paula Williams (FS1252), Harris-Wingrove Trust (FS1316).
- ³⁰ Submissions 632 and 855
- ³¹ Submission 715
- ³² Submissions 762 and 856
- ³³ Submission 765
- ³⁴ FS1275
- ³⁵ Submission 131
- ³⁶ Submission 185

- c. Alexander Schrantz³⁷;
- d. Julie & William Jamieson³⁸;
- e. Amy Bayliss³⁹;
- f. Duncan Ashford & Sheena Ashford-Tait⁴⁰ (259);
- g. Maria & Matthew Thomson⁴¹ (284);
- h. Karen Page⁴² (316);
- i. Scope Resources and Southern Beaver Ltd⁴³ (342);
- j. Clive and Sally Geddes⁴⁴ (540);
- k. J M Smith, Bravo Trustee Company Limited & S A Freeman⁴⁵ (547);
- I. Neville Andrews⁴⁶ (576);
- m. Tony & Bev Moran⁴⁷ (582);
- n. Tim & Paula Williams⁴⁸ (601);
- o. Alpine Trust⁴⁹ (603);
- p. Margaret Joan Williams⁵⁰ (605);
- q. RCL Queenstown Pty Ltd, RCL Henley Downs Ltd, RCL Jacks Point Ltd (RCL)⁵¹;
- r. Christine Cunningham⁵²;
- s. Scott Sanders⁵³;
- t. Russell Tilsley & Joanne Ruthven⁵⁴;
- u. Fiordland Tablelands⁵⁵;
- v. Westenberg Family Trust⁵⁶;
- w. Vivo Capital Limited⁵⁷; and
- x. Harris-Wingrove Trust⁵⁸.
- 8. Jacks Point Entities⁵⁹ further submitted generally in support of Wild Grass Partnership, Wild Grass Investments No 1 Limited & Horizons Investment Trust⁶⁰.
- ³⁷ Submission 195
- ³⁸ Submission 207
- ³⁹ Submission 246
- ⁴⁰ Submission 259
- ⁴¹ Submission 284
- ⁴² Submission 316
- ⁴³ Submission 342
- ⁴⁴ Submission 540
- ⁴⁵ Submission 547
- ⁴⁶ Submission 576
- ⁴⁷ Submission 582
- ⁴⁸ Submission 601
- ⁴⁹ Submission 603
- ⁵⁰ Submission 605
- ⁵¹ Submissions 632 and 855
- ⁵² Submission 645
- ⁵³ Submission 647
- ⁵⁴ Submission 735
- ⁵⁵ Submission 770
- ⁵⁶ Submission 787
- ⁵⁷ Submission 789
- ⁵⁸ Submission 802
- ⁵⁹ FS1275
- ⁶⁰ Submission 567

9. Reference should be made to Appendix 2 which sets out the Hearings Panel's recommendations on individual submission points.

1.2 Hearing Arrangements

10. The hearings on Chapter 41 were held on 14 – 17 February 2017 inclusive in Queenstown.

Council

- Sarah Scott (Counsel)
- Victoria (Vicki) Jones
- Dr Marion Read
- David Compton Moen
- Timothy Heath
- Samuel Corbett

Jacks Point Entities and JPROA

- Marie Baker Galloway (Counsel)
- Christopher (Chris) Ferguson
- John Darby
- Yvonne Pflüger
- Duane Te Paa
- Michael Copeland
- Mike Coburn
- Richard Thomson
- Ken Gousmett
- David Rider

RCL

- T. Hovell (Counsel)
- David Wightman
- Daniel (Dan) Wells
- Benjamin (Ben) Espie
- Jeremy Trevathan
- Gary Dent
- Peter White

Scope Resources Ltd and Southern Beaver Limited⁶¹/Jardine Family Trust and Remarkables Station Ltd

• Nicholas Geddes

Jardine Family Trust and Remarkables Station Ltd

- Phil Page (Counsel)
- Nicholas Geddes

New Zealand Transport Agency⁶²

• Anthony MacColl

⁶¹ Submissions 342,715

⁶² Submission 719

Other submitters (residents of Jacks Point)

- Richard Brabant⁶³
- Timothy Williams⁶⁴
- Neville Andrews⁶⁵
- Alexander Schrantz⁶⁶
- Joanna Taverner⁶⁷
- Clive Geddes⁶⁸

2. THE STRUCTURE (FORMAT) OF CHAPTER 41

- 11. During the course of hearings on this chapter, it became increasingly apparent that the structure of the policies and rules was difficult to navigate. Jacks Point is a single zone, but includes 19 *activity areas*, three overlays in the form of Landscape Protection Areas (LPA's), plus a 'Tablelands' overlay. As notified, there were in excess of 100 rules (excluding exceptions) and 27 policies.
- 12. It is apparent that the activity areas fall into broad categories, which we have identified as residential, village/education, lodge, and open space. In addition there are policies and rules which have general application across the Jacks Point Zone as a whole.
- 13. Under the current rules format in Chapter 41, it is often necessary to trawl through a large number of unrelated rules to locate a rule which is particular to the relevant location/activity area within this very large zone. We have accordingly recommended that the rules format be amended to follow that elsewhere in the PDP, with the *activity areas* retaining that description, but being treated as zones. We have concluded that the BFA (Boating Facilities Area) should logically be grouped under the Open Space group of activity areas, but without consequent changes to the policy or rule framework as a consequence. Our conclusions are based on the predominantly open space and rural character anticipated through the implementation of this activity area which is located at Homestead Bay.
- 14. Policies will be grouped under:
 - a. General Zone Wide
 - b. Residential
 - c. Village/Education
 - d. Lodge
 - e. Open space
- ⁶³ Further Submission 1283
- ⁶⁴ Submission 601
- ⁶⁵ Submission 576
- ⁶⁶ Submission 195
- ⁶⁷ Submission 131
- ⁶⁸ Submission 540

- 15. Activity status, and the activity standards, are recommended to be grouped under the same categories.
- 16. The attention of readers of these recommendations is drawn to the fact that the text changes accompanying these recommendations will follow this amended format. In the text, reference to the provisions in Chapter 41 as notified in the PDP will be described as (e.g. "notified Rule X").

2.1 The format of these recommendations

- 17. We have adopted broadly the same structure in the text of these recommendations as that contained in the Officer's Section 42A Report prepared by Ms Vicki Jones. This has the advantage of enabling readers of these recommendations to be able to follow a format consistent with that in the earlier officer's report, with which submitters will be familiar. It also has the advantage of grouping 'like submissions' together. As a consequence of this, we have also adopted the approach contained in the Section 42A Report of making reference to whole submissions in the text of the recommendations, rather than individual submission points. The recommendations on individual submission points are set out in Appendix 2 to these recommendations.
- 18. There are a large number of submissions and further submissions which seek identical or very similar relief. To avoid unnecessary duplication, and lengthening the text of the recommendations even further, we have adopted the approach in the officer's report of grouping like submissions, and referring to them under an abbreviated title (for example, "JPR" for like submitters grouped under Jacks Point Residents).

2.2 Earthworks provisions in Chapter 41

19. Chapter 41 as notified contained rules under Table 2, Clause 41.5.4, regulating earthworks within the Jacks Point Zone. These provisions have now been superseded by the notification of Variation 2, which incorporates a new Chapter 25 that addresses earthworks on a district wide basis. Any submissions made on earthworks under Chapter 41 are deemed to be submissions on Chapter 25, and will be heard with all other submissions on that chapter. We make no further comment on them.

2.3 Map Scale (Structure Plan)

20. Later in paragraph 11.42 of these recommendations, we express some frustration with the scale of the Structure Plan, and the ability to show in sufficient detail features such as activity area boundaries across an area as large as Jacks Point on one plan. This was particularly apparent with the identification of small activity areas such as Homesites. As part of our recommendations we have concluded that to enable boundaries and other features to be identified at a readable scale, a series of insert structure plans be added to the Chapter. As part of doing that, it has, however, come to our attention that there are significant discrepancies between the original boundaries of some activity areas (pods) which have subsequently been subdivided and new cadastral boundaries established. For example, the activity area boundary shown for a number of the Jacks Point Residential Activity Areas bisect many properties, and in one case a single residential allotment is split into three zoned components. In other words, there is very poor alignment between the boundary of these activity areas and what now physically exists on the ground in terms of existing properties. This has the potential to create significant difficulties in administering rules in circumstances where there is a split zoning.

21. Accordingly, we strongly recommend that the Council review the situation and take the necessary steps to regularise the boundaries between the 'conceptual' activity pods which predated subdivision, and the current cadastral boundaries. No scope has been provided by the submissions to enable us to make such changes. In any event, we suspect that the task may not be as simple as just realigning the relevant Activity Area boundaries to match cadastral boundaries.

2.4 Jacks Point Extension

- 22. As part of the hearings under Stream 13, Group 1D, Queenstown Urban (Jacks Point Extension) recommendations have been made by the Hearings Panel on that matter which have resulted in some changes to a policy and rules as they affect the Jacks Point Zone, specifically the Activity Areas at Homestead Bay. For reasons of clarity and efficiency, these amendments have been included in the text changes accompanying these recommendations on Chapter 41. However reference should be made to the separate recommendations on the Jacks Point Extension as to the basis for these amendments⁶⁹.
- 23. The provisions in Chapter 41 which are affected by the recommendations on the Jacks Point Extension are as follows:
 - a. the deletion of the Open Space Farm Buildings and Craft Activity Area, and its incorporation primarily into an extended Open Space Residential Activity area having two separate northern and southern components;
 - b. amendments to renumbered Policy 41.2.1.28;
 - c. specifying the maximum number of residential units under renumbered rule 41.4.4.13 allowed as a discretionary activity in the Open Space Residential (North and South) Activity Areas in Homestead Bay;
 - d. amendment to renumbered rule 41.4.4.21 relating to vegetation within the Open Space Foreshore Activity Area.
 - e. minor amendments to the boundaries of activity areas in Homestead Bay and to the Urban Growth Boundary.

3. SUMMARY OF MAIN CONCLUSIONS.

3.1 Structure Plan

- 24. Having considered the various issues raised in submissions, it is recommended that the <u>Structure Plan</u> be amended to show the following key changes to the PDP as notified:
 - a. remove the Farm Preserve 1 (FP-1) Activity Area and replace it with the Open Space Golf (OSG) Activity Area, identify 'the Tablelands Landscape Protection Area', and enable 16 additional 'homesites' under the Homesite (HS) Activity Area and remove one that has been relocated;
 - b. remove the Farm Preserve 2 (FP-2) Activity Area and replace with the Open Space Landscape (OSL) and Open Space Foreshore (OSF) Activity Areas;
 - c. the removal of FP-1 and FP-2 have required changes to Chapter 27 to remove reference to those areas which has the effect of making subdivision in the OSL and OSG Activity Areas a discretionary activity;
 - d. the OSL classification over part of Jacks Point Hill revert back to OSG;
 - e. remove the Education and Innovation Campus (EIC) Activity Area at the northern end of the Jacks Point Zone, and replace it with the OSL Activity Area and the Highway LPA overlay;

⁶⁹ See Recommendation Report 17-8, Part I

- f. extend the Lodge Activity Area by adding a small additional area;
- g. make a minor amendment to the western boundary of the Jacks Point Residential Activity Area (R (JP-2A)) to that which is shown in the Operative District Plan (ODP), such that it does not extend as far west to the frontage of Homestead Road;
- h. add another primary access road and connection to the State Highway from the Hanley Downs portion of the Zone in the location approved through RM160562;
- i. replace the indicative 'open space' area shown on the Structure Plan which runs through some of the Hanley Downs Residential Activity Area (R(HD)) adjacent to a waterway, with the Open Space Area (OSA) Activity Area; and
- j. replace the Hanley Downs Residential Activity Area (R(HD-G)) with a low density Rural Living Activity Area(R(L)), and a small number of additional homesites (Homesite (HS) Activity Area) and replace that part of the R(HD-F) Activity Area that is within the ONL with the OSL Activity Area.

3.2 Jacks Point Zone - Objective, Policies and Rules

- 25. Having considered the various issues raised in submissions, it is recommended that the following key changes be made to the notified Jacks Point provisions:
 - a. rationalise and strengthen the objective and policies;
 - b. remove all references to the FP-1, FP-2, and EIC Activity Areas;
 - c. in relation to the Jacks Point residential (R(JP)) and Hanley Downs residential (R(HD)) Activity Areas, amend the notified medium density residential (MDR) development Rule 41.4.6 (renumbered 41.4.1.5- 41.4.1.6) to apply to densities greater than one unit per 380m², and add additional matters of discretion; provide a maximum allowable coverage in MDR to 60% in all residential areas (renumbered rule 41.5.1.5); make MDR a restricted discretionary activity in the R(HD) area (rather than controlled); apply a maximum coverage rule to all sites, including smaller sites; and relax the recession plane, road setback, and front yard fencing rules relating to the R(HD) area;
 - d. in relation to the Jacks Point Village (V(JP)) and Homestead Bay Village ((V(HB)) Activity Areas, provide a policy basis for the comprehensive development of these villages; increase the permitted building height in the Jacks Point Village to 12m (but no more than 3 storeys – renumbered Rule 41.5.2.4); restrict commercial buildings in the Village Homestead Bay (V(HB)) Activity Area to no more than 10m (renumbered Rule 41.5.2.4); make all buildings a controlled activity; include a requirement for a Comprehensive Development Plan; and add a limit on the total retail and commercial gross floor area (GFA) allowable within the two village areas (renumbered Rule 41.5.2.1);
 - e. in relation to the Homesite (HS) Activity Area, classify all residential buildings (one per homesite) as a controlled activity (renumbered Rule 41.4.4.17), and make provision for tennis courts and swimming pools (Rules 41.4.4.18 and 41.4.19);
 - f. in relation to buildings in the Open Space Landscape Activity Area (OSL), retain discretionary activity status (renumbered Rule 41.4.4.6), except farm buildings (restricted discretionary activity renumbered Rule 41.4.4.7);
 - g. In relation to the OSA Activity Area (OSA), change the status of buildings ancillary to outdoor recreation from permitted to controlled (renumbered rule 41.4.4.10);
 - h. in relation to the Open Space Golf (OSG) Activity Area (except within LPA's) change the status of buildings ancillary to recreation from permitted to controlled (renumbered Rule 41.4.4.2); and retain the discretionary activity status for all other buildings (renumbered Rule 41.4.4.3);
 - i. in relation to mining, strengthen the rules such that it is only anticipated in the OSG Activity Area as a discretionary activity (renumbered Rule 41.4.4.4) and a noncomplying activity elsewhere (renumbered Rule 41.4.5.7); and

j. in relation to infrastructure, amend notified Rule 41.5.6 (renumbered 41.5.5.3 and 41.5.5.4) to acknowledge that there will be three points into the zone from the State Highway and that any more than this will require a restricted discretionary activity consent; and remove the trigger rule requiring the Woolshed Road intersection to be upgraded.

4. STATUTORY CONSIDERATIONS – SECTION 32AA

- 26. We have considered the submissions in relation to this chapter consistent with the approach outlined in the Hearing Panel's Introduction Report⁷⁰. In this instance, there are no objectives or policies in the RPS or Proposed RPS directly relevant to our consideration. The objectives⁷¹ and policies⁷² in Chapter 3, to the extent they give effect to Part 2 of the Act, the RPS and the Proposed RPS, set the higher order which this chapter gives effect to.
- 27. Consistent with the approach outlined in Report 1 and the approach taken by the Hearings Panel (differently constituted) who heard submissions on Chapters 3, 4 and 6 of the PDP⁷³, our assessment in terms of section 32 and 32AA of the Act is incorporated into our discussion of the various provisions.
- 28. Section 32AA RMA requires that a further evaluation is required under the Act, but under subsection (1) (a) this further evaluation:

"is required only for any changes that have been made to, or are proposed for, the proposal since the evaluation report for the proposal was completed...."

- 29. Under subsection (3) "the proposal" is Chapter 41 as notified. Evaluation of Chapter 41 is required to be undertaken in accordance with sections 32(1) to (4) and at a level of detail that corresponds to the scale and significance of the changes, and either published in an evaluation report, or referred to in the decision-making record in sufficient detail to demonstrate that the further evaluation has been undertaken. It is notable that the basic framework for the development of the Jacks Point Zone as a whole, and the future scale of development within it, was not fundamentally challenged through the submissions and hearings process. Rather, the changes were in the nature of refinements (albeit many) to the regulatory framework.
- 30. The primary changes sought through submissions, and addressed originally in the Council section 32A assessment, were as follows. They are noted because they have the actual or potential effect of restricting or constraining the extent of development permitted and hence the environmental, economic, social, and cultural effects that could be anticipated from the implementation of Chapter 41 as amended by these recommendations. Our evaluation is made in accordance with S32AA (1) (d) (ii).
 - a. Differentiation between the Jacks Point and Hanley Downs components of the Jacks Point Zone at a policy and rules level, and the removal of requirements with respect to design guidelines and their replacement with bulk and location standards. We have substantially adopted the provisions of Chapter 41 as notified, without substantial changes.
 - b. whether reference to landscape and amenity should be an integral part of the Objective for the Jacks Point Zone. We have reinserted the provisions of the ODP into the objective

⁷⁰ Recommendation Report 1

⁷¹ Strategic Objective 32.2.2.1

⁷² Strategic Policy 3.3.16

⁷³ Refer Hearings Panel Recommendation Report 3 on Chapters 3,4 and 6, paragraphs 29 - 39

of Chapter 41 as noted above. This recognises the outstanding environmental qualities of the areas within and adjoining the Jacks Point Zone, and is not considered to have any adverse effects on economic development or employment.

- c. *the* lack *of a policy framework for the Village and Lodge Activity Areas*. Policies for these have now been added in recognition of the omission of any policy basis for these activity areas which existed when the PDP was notified. Their addition is necessary to provide a coherent framework for implementing the objective and rules relevant to these activity areas.
- d. *the* extent *to which there should be restrictions on the extent of commercial development.* We have supported the provisions as notified, and provided more liberal provision with respect to building height, and residential activity.
- e. the replacement of the Farm Preserve (FP) Activity Areas, their replacement with additional homesites, and the number and activity status of development within those homesites. It should be noted at this point that each homesite forms part of the Homesite (HS) Activity Area. Each of these small activity areas is surrounded by the Open Space Golf (OSG) Activity Area, with the exception of a small number on the boundary of, or within, the Open Space Landscape (OSL) Activity area which are discussed later in these recommendations.

The situation here is very unusual, in that the proponent of the FP activity areas no longer wishes to pursue them. It is difficult to directly compare the level of development that would have been permitted under the FP activity areas and the home sites that were proposed to replace them. We have concluded that some of the home sites are not appropriate on the grounds that insufficient information was available to determine their effects on landscape values.

- *f.* the proposed development of the OSCA area in Jacks Point to permit the establishment of an education facility. This was proposal put forward by RCL which was not part of the plan as notified. *We consider there was inadequate evidence to show that such a proposal was practicable, and its potential visual impacts on the adjoining Jacks Point Residential Activity Areas.*
- g. the status of buildings and planting within the Open Space Activity Areas, particularly within the 'overlays' of Landscape Protection Areas. Our conclusions with respect to these areas were that there was a need to simplify some of the provisions relating to planting but to retain the currently restrictive regime on the establishment of farm and other buildings within Landscape Protection Areas.
- h. the extent to which rules should be liberalised for residential development within the Hanley Downs component of the Jacks Point Zone, with respect to matters such as activity status, building setbacks, recession planes and fencing; and the alternative use of covenants on subdivision. Our conclusions were generally that the regime proposed under the PDP as notified should be retained, but with some liberalisation of rules relating to the comprehensive development medium density residential housing on small sites.
- *i.* the appropriate use of the EIC (Education Innovation Campus) Activity Area. As with the FP Activity Areas, the situation here was unusual as the proponent of this activity area sought that it be amended to allow residential development. We consider that such an amendment would be entirely appropriate but was unfortunately out of scope.
- 31. With one exception, we have not changed the objective for the Jacks Point Zone, except to replace the word'development' of an integrated community...... with the word 'establishment'. This is to ensure that it reads as an outcome (objective) rather than a means of achieving an outcome (policy). This is important in terms of section 32(1)(a) and (b) in that

the objective has remained otherwise unchanged, and the focus of the evaluation is confined to whether the policies and rules achieve the objective.

32. In terms of section 32(1), we have concluded that the provisions of Chapter 41 as proposed to be amended by our recommendations are the most appropriate way to achieve the purpose of the act and the objective for the Jacks Point Zone. We feel it is necessary to qualify this by saying that it is the most appropriate way within the limited scope of submissions that have been made on the chapter. The amendments made will have little impact on the nature and scale of what will be a very substantial urban area within the Queenstown Lakes District, and confined to the details of how this is implemented. With respect to section 32(2), to the extent that it is possible to determine, we do not consider that the amendments made will have any effect on economic growth or employment.

5. BACKGROUND

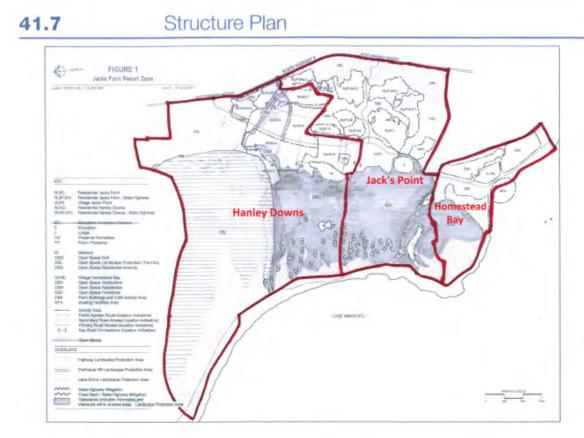
5.1 Chapter 41 and Plan Change 44 (PC44)

33. On 27 March 2013, Plan Change 44 to the ODP was publicly notified. This plan change sought to rezone approximately 520 ha of land at the northern end of the Jacks Point Zone, now described as 'Hanley Downs'. Submissions on this plan change were heard, and subsequent appeals resolved, and Plan Change 44 became operative on 7 November 2017. In their decision on PC44, the Panel of Hearings Commissioners appointed to determine the plan change, recommended that certain key elements of it – including an 'Education Activity Area (EIC)' at the northern end of the zone, and two Farm Preserve Activity Areas – be declined. As notified through the PPC, these features were *included* in Chapter 41, apparently because the notification of the PPC took place prior to the release of decisions on PC44.

5.2 The Jacks Point Zone and the Structure Plan

- 34. The Structure Plan is an integral part of the policy and rules framework for Chapter 41, and identifies the location of all of the various Activity Areas within the Zone. In order to understand our recommendations, reference should be made to the Structure Plan as this is critical to understanding and interpretation.
- 35. It is recommended that a significant number of changes be made to the provisions in Chapter 41 of the PDP in order to meet the purpose of the Act and to support Council's Strategic Directions as included in Chapter 3 of the PDP. The provisions as recommended to be amended in this evidence are considered to be effective and efficient and an appropriate means of achieving the purpose of the RMA.
- 36. The recommended revised Structure Plan set out below shows the various parts of the Jacks Point Zone at a very broad scale; these are referred to throughout this evidence as the Jacks Point, Hanley Downs, and Homestead Bay 'components' of the Jacks Point Zone. These are referred to frequently in submissions and in these recommendations.
- 37. Matters relating to extensions sought to the southern part of the Jacks Point Zone and beyond were addressed by a separate hearings panel through Stream 13 to the District Plan hearings (Group 1D Queenstown Urban Jacks Point Zone Extension). This hearing primarily dealt with mapping changes to the Homestead Bay component of the Jacks Point Zone, but recommendations made by that Hearings Panel have also resulted in text changes to notified Policy 41.2.1.26 (now recommended to be renumbered 41.2.1.4(b). These hearings have also recommended the deletion of the former FBA (Farm Buildings and Craft) Activity Area and its replacement with the OSR (Open Space Residential) Activity Area and an extension to that

zone. In addition the northernmost part of the OSF (Open Space Foreshore) Activity Area has been partially replaced by OSL (Open Space Landscape) Activity Area zoning. A number of changes to the rules affecting these Homestead Bay activity areas are recommended through those separate recommendations, and readers of these recommendations should make reference to them.



5.3 The origin of the Jacks Point Zone The Jacks Point Stakeholders Deed (2003)

- 38. We have incorporated a brief summary of the description as set out in the Section 42A Report explaining the origin of the Jacks Point Zone, as this has (and continues) to strongly influence its evolution from the ODP to the PDP, and our recommendations. The origin of the Jacks Point Resort Zone was Variation 16 to the ODP, undertaken by the Council in partnership with two of the landowners in 2003. The Hanley Downs component of the Zone was included by way of a submission, and as discussed in paragraph 4.1 above, was subject to further change through PC 44. Hence the Jacks Point Zone has been very much an evolving concept, which we consider has in large part resulted in its extreme complexity.
- 39. Given the spectacular surrounding environment, and the sensitivity of the environment within the Zone, landscape assessments have formed a significant part of the development of Jacks Point. The 'Coneburn Study' was a landscape-based assessment of the wider Coneburn landscape unit, undertaken by the landowner through Variation 16. This Study was most recently updated in 2015 and presented as evidence in the Plan Change 44 hearing. The Coneburn Study included detailed visibility analysis which assisted in identifying the location of areas suitable for residential development, and areas to be retained as open space. These have now been given effect to through identified Activity Areas under both the ODP and PDP Structure Plans. Along with the Jacks Point Stakeholders Deed (2003), the Coneburn Study, in conjunction with the Jacks Point Stakeholders Deed (2003), has been a primary influence in

developing a regulatory framework for the various activity areas and protected areas within the 'Coneburn Land'– the Jacks Point Zone.

- 40. The Stakeholders Deed was developed to address issues that arose during the Variation 16 hearing, the parties to which are Jacks Point Limited, Henley Downs Holdings Limited, the Jardine Group and the Council.
- 41. The Deed binds the successors in title to the parties, who cannot dispose of the land without advising the purchaser of the Deed. Any agreement for sale and purchase must include a clause requiring the purchaser to deliver a signed Deed of Covenant to the vendor, binding the purchaser to meet the vendor's obligations under the Deed. This includes a requirement for compliance with development controls which must be subject to covenants on the title of land acquired within the Zone.
- 42. The Development Controls are required to address the following matters:
 - a. urban design settlement principles;
 - b. infrastructure controls, including roading (soft engineering design principles) and wastewater (on site decentralized wastewater management);
 - c. site development and landscape controls, including maintaining natural drainage patterns, and with specific controls including over plant species; and
 - d. building controls, with all buildings to be subject to a Design Review Board approval process.
- 43. Amending the development controls can only occur with the unanimous agreement of the parties, and provide the basis for Design Guidelines for within the zone. Public access routes as shown on the Structure Plan attached to the Deed must be implemented in respect of each party's land, prior to any residential or commercial activities being carried out and Jacks Point, Henley Downs and Jardine are also obliged to make a contribution to Community Housing.
- 44. The following statement is included in the ODP under the "Explanation and Principal Reasons for Adoption" for the Jacks Point Zone:

The Stakeholders Deed embodies the agreement reached between the primary landowners of the Coneburn Land and the Council, ensuring that the land within the Zone will be developed in a coordinated and harmonious manner and that the environmental and community outcomes envisaged by the Deed will be achieved.

45. The Deed effectively provides separate non-statutory regulation over development parallel to the regulatory framework under the District Plan. The content and implications of this Deed, and its relationship to the outcomes expected under the policies and rules, form a significant basis for a number of the submissions assessed with these recommendations.

6. THE HEARING PANELS APPROACH TO THE ASSESSMENT OF SUBMISSIONS

- 46. The Section 42A Report noted that a total of 331 original submission points from 37 submitters were received on the Chapter 41, and 2030 further submissions points were received from 36 further submitters.
- 47. The summary of the submissions received on the notified Chapter 41 and our recommendations as to whether these submissions should be rejected, accepted, or accepted in part is attached at Appendix 2.

- 48. As noted above, we have assessed the submissions under topic headings contained in the officer's report as part of our recommendations in this evidence:
 - a. Issue 1 Separation of the resort zones;
 - b. Issue 2 Separation of Jacks Point, Homestead Bay and Hanley Downs;
 - c. Issue 3 The appropriateness of the proposed Jacks Point zone purpose, objective, and policies;
 - d. Issue 4 Provision for non-residential (education, commercial and health) activities;
 - e. Issue 5 Infrastructure, servicing and roading;
 - f. Issue 6 Effects on landscape, visual amenity, and open space values;
 - g. Issue 7 Rules relating to the Residential Activity Areas; and
 - h. Issue 8 Miscellaneous.
- 49. For brevity, we do not include the specific submitter names or numbers again in these recommendations.

6.1 Scope Issues

- 50. A number of points from the submission by Jardine Family Trust and Remarkables Station Limited⁷⁴ were intrinsically linked to the extension of the Jacks Point Zone sought by the submitter and these were allocated to the hearing stream for mapping.⁷⁵.
- 51. We have therefore made no recommendations in respect to those submissions. However, the submission points that have implications for the wider chapter have been addressed under Part 9 and Part 11 of these recommendations. Amendments made to the policies and rules through the recommendations of that hearing panel have been incorporated into the text changes under these recommendations for convenience and completeness.
- 52. Karen Hansen⁷⁶ opposed notified Standard 41.5.6, stating that Maori Jack Road is a private road and requested that it vest into Council ownership in its current state and form prior to residential development and subdivision occurring within Hanley Downs or Woolshed Bay. In response, we are obliged to note that the issue of vesting of assets sits outside the District Plan and being beyond the scope of the District Plan, no recommendation has been made on it.
- 53. JPL, Sally and Clive Geddes⁷⁷, Margaret Joan Williams⁷⁸, and Tim and Paula Williams⁷⁹ sought that the ODP objective and policies be reinstated, either for the whole zone or the Jacks Point portion of the zone. We note that the very broad ambit of these submissions provides significant scope for amendments to Chapter 41 of the PDP, at least in terms of amendments that fall within what is provided for under the ODP. This will become apparent in a number of our subsequent recommendations.

6.2 Response to Memorandum of Counsel filed by Jacks Point entities dated 15 December 2016

54. A memorandum was filed on behalf of Jacks Point Entities⁸⁰ dated 15 December 2016. This outlined various changes that the submitter proposed to the notified Structure Plan and

- ⁷⁵ See the Memorandum of Counsel on behalf of the Queenstown Lakes District Council regarding Transfer of Submission Points to Rezoning Hearing, dated 22 December 2016.
- ⁷⁶ Submission 203
- ⁷⁷ Submission 540
- ⁷⁸ Submission 605
- ⁷⁹ Submission 601
- ⁸⁰ Submissions762, 856 and FS1275

⁷⁴ Submission 715

provisions in what we understood was an effort to narrow the issues and address the concerns of other submitters. It raised significant difficulties however, in determining whether the proposals now put forward by JPE were within scope. While undoubtedly an attempt to be helpful, at times we considered that the approach taken by this submitter could be described as something of a 'moving feast'.

- 55. The "draft changes" proposed by the Jacks Point Entities (JPE) were described in the evidence of Mr Ferguson⁸¹. These changes were significant, and although not sought by the submitter through submissions or further submissions, were mainly (but not entirely) within the scope of those submissions seeking reversion to the provisions of the ODP. The amendments sought by JPE applied to the following activity areas in Chapter 41 and the Jacks Point Zone Structure Plan:
 - a. Change the EIC Activity Area (located at the northern end of the Hanley Downs component of the Zone) to a new Education/ Residential (Hanley Downs) Activity Area. This was intended to narrow the range of original uses proposed, but continue to enable education and residential activity up to a density of 22 dwellings per hectare in accordance with a spatial layout plan and with an overall building coverage of 30%. At the hearing, JPE sought to further confine activities within this activity area to residential development.
 - b. To absorb the Education (E) Activity Area into the Jacks Point Village (V(JP)) Activity Area;
 - c. To replace the FP1 and FP2 Activity Areas with the OSG and OSL Activity Area and 22 homesites, collectively forming part of an extended Homesite (HS) Activity Area which already contains a number of existing homesites further to the west under the ODP within the Tablelands.

7. ISSUE 1 – SEPARATION OF THE RESORT ZONES

- 56. JPL⁸² supported the creation of separate zones for the resorts (Jacks Point Zone, Millbrook and Waterfall Park) on the basis that they were different in character and did not share sufficient common attributes.
- 57. We agree with the submissions of JPL and JPR. Not only is Jacks Point very much larger than the other two developments, it is also evolving as a substantial urban settlement in its own right, containing a range of quite different 'Activity Areas' that otherwise could reasonably be considered as zones in their own right. The scale of development within Jacks Point and the greater diversity of urban and rural activities distinguishes this area and justifies its reclassification as a separate Zone in Part 6 of the PDP. Mr Ferguson's evidence for Jacks Point Entities addressed in some detail reasons for supporting a single zone Jacks Point, and that it is in a stand-alone chapter under the PDP, but did not appear to go on to address whether it should be removed from the broad heading of a 'Resort Zone'. Notwithstanding, for the reasons set out above, we recommend that Jacks Point Zone be classified as a Special Zone within Part 6 of the PDP, and that the submissions of JPL and JPR be accepted and those of Jacks Point Entities be rejected.

⁸¹ C Ferguson, EiC, paragraphs 4.20 – 4.21

⁸² Supported by JPR, opposed by FS1275

8. ISSUE 2 – SEPARATION OF JACKS POINT, HOMESTEAD BAY AND HANLEY DOWNS

- 58. Clive& Sally Geddes83, Margaret Joan Williams84, and Tim & Paula Williams85 sought the reinstatement of the ODP Jacks Point provisions, or for the zone to be amended to separate Jacks Point and Hanley Downs into different zones. These submissions were supported by JPR, Christine and Neville Cunningham⁸⁶, JPROA⁸⁷, MJ and RB Williams and Richard Brabant⁸⁸, and opposed by Jardine Family Trust and Remarkables Station Limited⁸⁹ and Jacks Point Entities⁹⁰.
- 59. The Section 42A Report noted that together, Jacks Point Entities, the Jardine Family Trust and Remarkables Station Limited own or control much of the Jacks Point and Homestead Bay land, and both are in support of retaining the area as a single zone. Giving evidence on behalf of RCL, Mr Wells was largely neutral on the issue of the need for a separate zone, but did not see it is necessary to separate Hanley Downs from Jacks Point⁹¹.
- 60. JPL, James & Elisabeth Ford⁹², Julie & William Jamieson⁹³, Tim & Paula Williams⁹⁴, Alpine Trust⁹⁵, and Westenberg Family Trust⁹⁶ sought to retain the ODP plan provisions for the Jacks Point portion of the Zone, but to individually distinguish Jacks Point, Hanley Downs and Homestead Bay with separate policy and rules frameworks. The submitters also sought to retain open space for landscape, visual amenity, urban design and character reasons. The submitters considered the proposed rules were not prescriptive enough to ensure the high quality landscape, visual amenity and urban design outcomes that are currently consistent with the JPZ. This relief was supported by the JPR, Christine and Neville Cunningham⁹⁷, JPROA⁹⁸, MJ and RB Williams and Richard Brabant⁹⁹, and Peter & Carol Haythornthwaite¹⁰⁰ and was opposed by Jacks Point Entities¹⁰¹ and opposed in part by Jardine Family Trust and Remarkables Station Limited¹⁰².
- 61. In the following Part 8 of these recommendations, we discuss amendments to various policies, some of which have application to the three broad components of the Jacks Point Zone, being Jacks Point, Hanley Downs, and Homestead Bay. We agree with the above submitters that it would be appropriate to add a policy which recognises the particular characteristics associated with the future development of Homestead Bay.
- 83 Submission 540 84 Submission 605 85 Submission 601 86 FS1108 87 FS1277 88 FS1283 89 FS1090 90 FS1275 91 D Wells, EiC, paragraph 57 92 Submission 185 93 Submission 207 94 Submission 601 95 Submission 603 96 Submission 787 97 FS1108 98 FS1277 99 FS1283 100 FS1096 101 FS1275 102 FS1090

- 62. The Jacks Point area (i.e. Hanley Downs, Jacks Point, and Homestead Bay) has been included in a single Jacks Point Resort Zone with a single common objective and policies since 2003. Plan Change 44 with respect to Hanley Downs also ultimately retained a single zone and Structure Plan. Within the zone itself, the Structure Plan as notified with the PDP contained Activity Areas which reflected specific differences between the Homestead Bay, Jacks Point, and Hanley Downs components of the Zone. Ms Jones noted that no appeals arising from decisions on PC 44 requested that Hanley Downs be split out from the rest of the Jacks Point Resort Zone.
- 63. We consider that an analogy could be drawn with urban Queenstown as a whole, within which there are constituent separate zones under both the ODP and the PDP. The Jacks Point Zone can be compared to urban Queenstown as if it were a single zone, and its constituent zones were classified as 'Activity Areas'. These activity areas in Jacks Point are the equivalent of zones in urban Queenstown, and will probably be reclassified as zones when development approaches an advanced stage and the boundaries of the activity areas are finally fixed upon subdivision.
- 64. It became apparent from the content of the submissions and the evidence before us that expectations about the nature of development within the Jacks Point Zone had clearly diverged over time, which was the basis of submissions particularly, but not solely, from existing Jacks Point residents.
- 65. Although the Jacks Point Entities control 563 ha within the Zone, much of this land falls within areas identified for 'preservation' as open space, such as land occupied by the Jacks Point Golf Course, but with some opportunity for individual house sites of a broadly rural residential nature, and some land around the margins of the Hanley Downs landholding of RCL.
- 66. By far the greatest remaining area within the Jacks Point Zone remaining for residential development is that held by RCL, being the Hanley Downs component towards the northern end of the zone. As will be apparent from the discussion in these recommendations, the design philosophy of RCL is significantly different to that that has evolved within the existing Jacks Point development. Mr David Wightman, the CEO of the RCL Group, offered this rather stinging rebuke of the design philosophy around the existing Jacks Point Residential Activity areas:

A key part of the future success of Hanley's Farm will be to offer well priced land with a minimum of encumbrances such as covenants, Body Corporate fees and overly complicated and opaque design review panels that can leave aspiring homeowners defeated and considerably out-of-pocket¹⁰³.

67. By contrast, a number of Jacks Point residents were clearly dismayed at what they saw as development within the balance of the Jacks Point Zone which would be different (i.e. to a 'lower standard') to that which they had anticipated, and were also critical of Jacks Point Entities, and JPROA, for what was seen as a dilution of the original design philosophy. With respect to the development of Hanley Downs, Mr Brabant stated that¹⁰⁴:

By reference to the Hanley Downs consent granted in June 2016, the approved outline plan showing the form of the residential subdivision, the roading and reserve layout and the Building

¹⁰³ R Brabant, EiC, paragraph 34, D Wightman, EiC, page 2

¹⁰⁴ R Brabant, EiC, paragraph 34

Design Guidelines indicates that the first stage approved design and residential housing outcomes do not recognise the detail of the Jacks Point Development Controls and Design Guidelines. The design and layout of the residential subdivision follows a conventional urban residential form and is in contrastis (sic) the form of residential settlement approved and implemented on the Jacks Point land.

- 68. Concerns about how the proposed further development of the Jacks Point land would occur also arose in the context of the Open Space Activity Areas. This was exemplified by the submission of Alexander and Jane Schrantz. We consider that the expanding complexity of the statutory and non-statutory provisions which apply to the Jacks Point Zone are a matter of concern. We wonder how many of the existing residents could reasonably have been aware of the implications of Chapter 41 as notified with the PDP, particularly given that as a result of unfortunate timing, it included some provisions that been rejected by the experienced Hearings Commissioners appointed to consider Plan Change 44.
- 69. That the existing Jacks Point Activity Areas and the development of the residential Activity Areas within Hanley Downs have a different basis to them and their associated regulatory framework did not appear to be in dispute insofar as RCL¹⁰⁵ and a group of Jacks Point residents were concerned. We observe that this group of residents viewed the 'quality' of the evolving Hanley Downs development with some distaste, which strongly influenced their view that their community should be differentiated, in a completely separate zone, from Hanley Downs. However, even this is further complicated by RCL's ownership of land adjacent to Jacks Point Rise which they wish to develop for educational, commercial and recreational purposes. The Jacks Point and Hanley Downs components do not lend themselves readily to simple physical separation.
- 70. JPROA and Jacks Point Entities appear to hold a position on future development which falls somewhat uncomfortably between these two groups.
- 71. Quite extensive "evidence" ¹⁰⁶ was presented by Mr Richard Brabant on this matter. He was concerned that the now well-established Jacks Point settlement should be clearly distinguished from the subsequent development now getting underway at Hanley Downs, which he saw as conventional residential development. He contended that Jacks Point had a much stronger affinity in character to the Millbrook Resort and emphasised the importance of the open space areas (OSA and OSG Activity Areas as notified) which effectively separated the 'pods' of residential development within Jacks Point. He emphasised the original intention of Jacks Point developers that no more than 5% of the Zone was intended to be developed for urban purposes.
- 72. Mr Brabant sought to persuade us that the existing Jacks Point development should be treated as 'rural' in character and in zoning terms, differentiated from Hanley Downs on that basis. While we were satisfied that the policy and rules framework should recognise a degree of differentiation between Jacks Point and Hanley Downs, we did not agree that it should be split off into a separate zone, and certainly not on the basis that it be treated as a rural area. While the Jacks Point Residential Activity Areas take the form of separate 'pods' surrounded by zoned open space, the pods themselves did not seem to us to be rural in character at all. It appeared to us that the primary difference appeared to be real or perceived differences in the 'quality'

¹⁰⁵ D Wells, EiC, paragraph 56

¹⁰⁶ R Brabant, EiC, paragraph 4

of development between more 'upmarket' Jacks Point, and the more traditional residential development (including higher density development) anticipated in the Hanley Downs Residential Activity Areas.

- 73. With respect to the concerns expressed by Mr Brabant in terms of site coverage over the zone as a whole, Ms Jones undertook a detailed analysis¹⁰⁷ in which she calculated that full development under the PDP would ultimately result in building coverage of 5.23% over the whole zone. Obviously, there are a number of assumptions related to matters such as building coverage, but we are satisfied that this would make only a marginal difference to her results. We consider that the ultimate development within the zone as a whole will be very close to the 5% coverage figure, which although not specified as a 'rule', would be very close to that originally anticipated.
- 74. In terms of the Urban Growth Boundary, we can see merit in excluding areas within the ONL and for that matter, the Open Space Golf (OSG) Activity Area. We go on to discuss this matter separately in paragraph 11.39 of these recommendations. However, it seems to us that Jacks Point and Hanley Downs are both residential areas, but of different character, with the residential character of the former appearing quite obvious from our site visit. We consider that to split the two into separate zones would be inimical to the objective and policy provision within the zone of having integrated development. While we readily accept differences in character between different activity areas within the zone as a whole, we consider that it is appropriate for the zone to remain as one, at least in the medium term. Mr Brabant's submissions also covered other points which we address later in these recommendations.
- 75. We were conscious, however, that the Jacks Point 'Zone' is developing quite rapidly and will become very large compared to a typical zone under the District Plan potentially with over 5000 residential units. Indeed, some of the Residential Activity Areas will ultimately contain hundreds of dwellings in their own right and could even be regarded as potential future zones. In the meantime, the development of this large area is still in its very early stages. We consider that to avoid disjointed and disconnected development, an unfortunate characteristic of land elsewhere which has been developed in different ownership, the current approach within the District Plan of a single zone and structure plan would best achieve integrated and quality development, and for that matter the purpose of the Act.
- 76. Accordingly, we recommend that the submissions of Clive & Sally Geddes¹⁰⁸, Margaret Joan Williams¹⁰⁹, and Tim & Paula Williams¹¹⁰ seeking separate zoning for Jacks Point and Hanley Downs, and the supporting submissions by JPR, Christine and Neville Cunningham¹¹¹, JPROA¹¹², MJ and RB Williams and Richard Brabant¹¹³ be rejected; and submissions in opposition by the Jardine Family Trust, Remarkables Station Limited¹¹⁴, and Jacks Point Entities¹¹⁵ be accepted. Matters relating to differentiating between the policies and rules between Hanley Downs and
- ¹⁰⁷ V Jones, Reply Statement, paragraph 2.13
- ¹⁰⁸ Submission 540
- ¹⁰⁹ Submission 605
- ¹¹⁰ Submission 601
- ¹¹¹ FS1108
- ¹¹² FS1277
- ¹¹³ FS1283
- ¹¹⁴ FS1090
- ¹¹⁵ FS1275

Jacks Point, through the retention of the ODP rules for Jacks Point, are addressed in Part 12 of these recommendations.

9. ISSUE 3 – THE JACKS POINT ZONE PURPOSE, OBJECTIVE, AND POLICIES

9.1 Zone purpose

- 77. Twenty-six submissions were summarised by the Council as pertaining to the 'zone purpose', although 24 of these question whether the range of housing proposed was sympathetic with the environment, and that other users would be able to take advantage of services owned by Jacks Point residents. The first of these issues is linked to whether the existing Jacks Point residential development should be separated in planning terms from the balance of the area yet to be developed. The second raises issues of responsibility for maintaining roading and services, which is outside the scope of the District Plan, and certainly through regulatory means.
- 78. RCL¹¹⁶ requested that the 'Zone Purpose' (41.1) be deleted on the basis that it had little statutory weight. Ms Jones contended that the introductory zone purpose was a consistent provision across plan chapters and was "*particularly helpful for a lay person or new person to the District, to get an overall understanding of what is anticipated for the zone*"¹¹⁷. While we agree that this introductory provision does not carry the same statutory weight as a rule, objective or policy, we consider that Ms Jones is correct in pointing out that it 'sets the scene' for each plan chapter and benefits plan users. We consider some weight has to be attached to the fact that a Zone Purpose is consistent with the introduction to other plan chapters.
- 79. Accordingly we recommend that this submission requesting the removal of the zone purpose be rejected.

9.2 Zone Objective and Policies

9.3 The Objective

80. Ms Jones pointed out that the objectives for the JPZ in the ODP and PDP are respectively as follows:

ODP - Objective 3 - Jacks Point Resort Zone

To enable development of an integrated community, incorporating residential activities, visitor accommodation, small-scale commercial activities and outdoor recreation - with appropriate regard for landscape and visual amenity values, servicing and public access issues.

PDP - 41.2.1 Objective

Development of an integrated community, incorporating residential living, visitor accommodation, community, and small-scale commercial activities within a framework of open space and recreation amenities.

81. Dr Read observed that the most significant alteration to the objective notified in the PDP was the removal of the words *'with appropriate regard for landscape and visual amenity values'*. Given the landscape context in which the Jacks Point Zone is located, we agree with Dr Read that the removal of reference to landscape values in the objective was inappropriate. Ms Jones was of the opinion that the notified objective was not the most appropriate way of

¹¹⁶ Submission 632

¹¹⁷ Section 42A Report, paragraph 12.1

achieving the district-wide Objectives 3.2.5.1, 6.3.1, 6.3.2, or 6.3.3 regarding the management and protection of landscapes and Outstanding Natural Landscapes, or the purpose of the RMA.

- 82. The Structure Plan and many of its associated rules sit within district wide objectives relating to enabling urban development while protecting landscape values. We note that the physical context for development within the Jacks Point Zone is significantly influenced by surrounding areas of outstanding natural landscapes (ONL), and even within the zone, areas of open space recognised as having high standards of visual amenity. For these reasons, we agree with Dr Read that landscape values should remain a component of the wording of the overarching objective for the Zone as is currently the case under Objective 3 of the ODP. This also accords with the relief sought by a number of submitters seeking retention of the provisions of the ODP within the Jacks Point Zone¹¹⁸. Accordingly, it is recommended that the objective reinstate wording requiring recognition of these landscape and visual amenity values.
- 83. During the course of proceedings, a number of suggestions and proposals were made about the wording of this overarching objective relating to Jacks Point. Many of these were anxious to ensure that there was differentiation at a *policy* level between the existing Jacks Point development and future development at Hanley Downs. One of the difficulties which became apparent was that amending the already rather long objective easily led to it becoming overlong and cumbersome. We concluded that it would be preferable to split the objective into two components, but there was insufficient scope to enable this to occur. We concluded that the objective as notified with the PDP should be retained, as sought through many of the submissions. The only exception was to replace the word "development" at the beginning of the objective with the word "establishment" so that Objective 41.2.1 reads as an objective and not a policy. Our recommended wording is as follows:
 - 41.2.1 The establishment of an integrated community, incorporating residential living, visitor accommodation, community and small-scale commercial activities with appropriate regard for landscape and visual amenity values, and within a framework of open space and recreation amenities.
- 84. The Ministry of Education¹¹⁹ supported the notified objective. To the extent that it has been modified as described above, but contains the same primary content as when it was notified, the Ministry's submission is accepted in part.

9.4 Policies

- 85. In considering the submissions and evidence, it became apparent that the policy framework (41.2.1.1 41.2.1.27) has evolved to the point where the numerous policies are laid out in a rather random manner, and that a significant degree of duplication was evident. By the time we had received the Council's reply, the number of proposed policies had increased from 27 as notified, to 37, further strengthening the case for rationalising them, and removing duplication.
- 86. Consistent with the reformatting of Chapter 41 discussed earlier in paragraphs 1.2 1.3 of these recommendations, we concluded that there would be significant benefit in restructuring and simplifying the policy framework by topic area, in the order of General Zone Wide, Residential, Village and Education, and Open Space respectively. We return to this matter in

¹¹⁸ Submissions 540, 601, 605

¹¹⁹ Submission 524

our discussion below with respect to individual submissions. The notified policy number, and its replacement policy number is set out below:

Notified policy	v number	New policy number
41.2.1.1	,	42.2.1.1
41.2.1.2		41.2.1.4(a)
41.2.1.3		41.2.1.7
41.2.1.4		41.2.1.16
41.2.1.5		41.2.1.2
41.2.1.6		41.2.1.25
41.2.1.7		41.2.1.26
41.2.1.8		41.2.1.5
41.2.1.9		41.2.1.27
41.2.1.10		41.2.1.23
41.2.1.11		41.2.1.24
41.2.1.12		41.2.1.8 (a)
41.2.1.13		41.2.1.12
41.2.1.14		41.2.1.11
41.2.1.15		41.2.1.20
41.2.1.16		41.2.1.15
41.2.1.17		deleted, replaced with new policy for Jacks Point
		Village
41.2.1.18		41.2.1.14
41.2.1.19		41.2.1.18
41.2.1.20		41.2.1.13
41.2.1.21		41.2.1.8 (b)
41.2.1.22		41.2.1.6
41.2.1.23		41.2.1.29
41.2.1.24		41.2.1.28
41.2.1.25		41.2.1.3
41.2.1.26		incorporated in Policy 41.2.1.4(b)
41.2.1.27		incorporated in Policy 41.2.1.4(c)
41.2.1.9	new policy – reside	ential densities
41.2.1.10	new policy – reside	ential character, Jacks Point Residential Activity Areas
41.2.1.17e)	new additional component of Policy 41.2.1.17 relating to technology and	
	innovation-based b	pusiness
41.2.1.19	new policy – urban	design, Village Activity Areas
41.2.1.21		ribution of open space activity areas to the identity,
		enity of the Jacks Point Zone
41.2.1.22		ng development in the OSD and OSA Activity Areas
41.2.1.30	new policy – Lodge	e Activity Area

9.5 The Village Activity Area

87. It became apparent that there was no specific policy basis for the Village Activity Areas, notwithstanding the fact that there was a group of rules (41.4.2) and standards (41.5.2) which were specific to that activity area. Notified Policy 41.2.1.19 only indirectly addressed the matter through its provisions enabling "commercial and community activities and visitor accommodation" without being specific as to location; while notified Policy 41.2.1.18 addressed commercial activity within the Residential (Hanley Downs) Activity Area.

- 88. We consider it is appropriate to make provision for a policy specific to the Village Activity Areas at Jacks Point and Homestead Bay, because failure to do so would leave the rules unsupported. For this reason we recommend that a new policy be added, as part of a group of policies relating to commercial development within the Jacks Point Zone as a whole. Notified Policy 41.2.1.17 has been rendered redundant as a result of submissions, the memorandum from Jacks Point Entities, and our recommendations that the Farm Preserve Areas be deleted from the Structure Plan. This provides an opportunity to incorporate a new Policy 41.2.1.17(1) addressing the Jacks Point Village Activity Area, and a new Policy 41.2.1.17(2) addressing the Homestead Bay Village. We have endeavoured to recommend policy wording that falls within the ambit of the applicable rules for this activity area. Our recommended wording for this policy is as follows:
 - (1) Enable the Jacks Point Village Activity Area (V(JP)) to develop as the vibrant mixed use hub of the Jacks Point Zone comprising a range of activities including:
 - a. high and medium density residential housing
 - b. a small local shopping centre that services the needs of Jacks Point residents and provides for small-scale destination shopping and office space;
 - c. visitor accommodation;
 - *d. education facilities, community activities, healthcare, and commercial recreation activity;*
 - e. technology and innovation based business.
 - (2) Enable the Homestead Bay Village Activity Area (V(HB)) to develop as a secondary commercial and mixed use centre supporting aquatic activities and the needs of residential activity around Homestead Bay.
- 89. Subclause (e) is a new component of this proposed policy to address provision for such activities within the Education Activity Area adjacent to the village.
- 90. Notified Policy 41.2.1.1 required activities to be located in accordance with the Structure Plan. It is proposed to amend the wording under the notified policy from *"Use a Structure Plan to establish the spatial layout of development ………"* to read *"Require activities to be located in accordance with the Structure Plan (41.7) to establish the spatial layout of development………"*
- 91. This amendment is recommended as it is considered to provide greater clarity and certainty, without changing its content or direction. The numbering of the policy is recommended to remain unchanged.
- 92. In Part 9 of these recommendations, we discuss some of the issues related to rules to govern development within the Village Activity Area. In addition to addressing the nature of activities which are appropriate within the Village Activity Areas, it is clear through some of the submissions¹²⁰ and entirely reasonably so that an important issue is the quality of how these village centres develop, given their pivotal positions in the Jacks Point Community as a whole, and their visibility from surrounding areas, an issue that was also raised through the evidence of Ms Jones and Mr Ferguson. For this reason, we recommend that the following new policy (to be numbered 41.2.1.19) be added reading as follows:

- 41.2.1.19 Encourage high quality urban design throughout the Jacks Point Village (V(JP)) and Homestead Bay Village (V(HB)) Activity Areas by:
 - a. Requiring all subdivision and development to be in accordance with a Comprehensive Development Plan incorporated in the District Plan, which shall establish an integrated a coordinated layout of open space; built form; roading patterns; pedestrian, cycle access and car parking; the land uses enabled within buildings; streetscape design; design controls in relation to buildings and open space; and an appropriate legal mechanism to ensure their implementation;
 - b. Requiring the street and block layouts and the bulk, location, and design of buildings to minimise the shading of public spaces and to avoid the creation of wind tunnels;
 - c. Encouraging generous ground floor ceiling heights for commercial buildings that are relatively consistent with others in the village; and
 - d. Encouraging the incorporation of parapets, corner features for landmark sites, and other design elements in order to achieve a positive design outcome and providing for a 3 storey building height in the Jacks Point Village Activity Area and 2 story commercial building height in the Homestead Bay Village Activity Area.
- 93. The Jardine Family Trust and Remarkables Station Limited¹²¹ sought that notified Policy 41.2.1.4 (which seeks to ensure residential development is not readily visible from the State Highway) be deleted. Ms Jones assumed that the basis of the submission was to ensure the policy was consistent with their request to rezone land closer to the State Highway for residential purposes, which was subsequently heard by a separate Hearings Panel.
- 94. Dr Read expressed concerns¹²² about the visibility of parts of Jacks Point Village from the State Highway, and suggested the following *additional* policy to address the issue:

Ensure the visual impacts of subdivision and development within the village and other nonresidential activity areas are appropriately mitigated through landscaping, building design and the provision of open space.

- 95. From viewing the Jacks Point Zone from State Highway 6, it was apparent to us that development within the Jacks Point Zone while not obtrusively visible was visible from a number of points along the extensive common frontage between the zone and the highway. In the case of the currently developed Jacks Point Residential Activity Areas, notably in the vicinity of the intersection with Maori Jack Road, the hummocky landscape provides a degree of screening. This ceases to be the case further north adjacent to Hanley Downs, even with landscaping and setbacks. Consequently, the current wording of the policy, if not misleading, was at least arguably inaccurate.
- 96. As part of the restructuring of the objective and policies, notified Policy 41.2.1.4 has now been renumbered as 41.2.1.16 along with other 'residential' policies. Also having regard to the content of the submission, and to achieve better alignment with the rules, it was necessary to acknowledge that some development was visible from the State Highway. We considered that in light of this reality, it would be appropriate to ensure that development within the zone

¹²¹ Submission 715

¹²² Evidence of Dr Marion Read, paragraph 19.18

does not *dominate* views from the State Highway – or another words, that the distant landscape of high mountains on the western side of the lake remains the primary focus of views from the road. On this basis, we recommend that the wording of renumbered Policy 41.2.1.16 be changed so that it reads:

- 4.2.1.16 Ensure that residential development in the Jacks Point Zone does not dominate views from the State Highway and any adverse visual impacts are mitigated through landscaping, building design, and provision of open space.
- 97. Accordingly, we recommend that the submissions by Jardine Family Trust and Remarkables Station Limited be accepted in part.
- 98. Policy 41.2.1.10 as notified (which related to providing for farming and associated activities in appropriate areas) was qualified by wording that these activities be provided for *"while ensuring that development associated with those activities does not result in over-domestication of the landscape"*. Jardine Family Trust and Remarkables Station Limited¹²³ sought that this proviso be deleted.
- 99. Mr Page, Counsel for the submitters, tabled an amendment at the hearing seeking that their submission be confined to the highway frontage of land being sought for a southwards extension of the Jacks Point Zone¹²⁴. This matter has been dealt with separately by the Stream 13 Hearing Panel.
- 100. Meanwhile, Ms Jones and Dr Read recommended retention of this policy on the basis that farming activities can have an adverse effect on landscape character. We agree with this observation to the extent that a complete deletion of the policy as sought by the submitters is not an appropriate response. However, during the course of the hearings it became apparent that the policy wording was somewhat misdirected, with concerns raised through submissions at the potential scale of buildings associated with farming activity, and possibly issues of application of the 'permitted baseline' if a liberal rules framework for such buildings would enable other forms of inappropriate building developments unrelated to farming. Perhaps more importantly, the submitters have raised a valid concern in that the policy is somewhat too sweeping in that it seeks to capture the effects of "development" associated with farming generally, when it is building activity that can have adverse effects. Consequently, we consider that the policy requires appropriate qualification, rather than full deletion or full retention.
- 101. We consider this policy to be associated with the Open Space Activity Areas, and it has accordingly been grouped with open space policies and renumbered 41.2.1.23. We recommend that the policy be reworded to read as follows:
 - 41.2.1.23 Provide for farming and associated activities while ensuring that the scale of building and other development associated with those activities does not result in over domestication of the landscape.
- 102. On this basis we recommend that the submissions of Jardine Family Trust and Remarkables Station Limited be accepted in part, as the amended wording has a more precise focus rather

¹²³ Submission 715

¹²⁴ Tabled submissions of P. Page, paragraph 6

than applying indiscriminately to farming in general. Issues concerning the frontage of the submitters land to the State Highway are outside the ambit of these recommendations.

- 103. JPROA¹²⁵ and Margaret Joan Williams¹²⁶ sought amendments to prevent commercial/ intensive farming and factory farming within the Jacks Point Zone –with the exception of low intensity grazing, haymaking, and other non-intensive farming. JPROA's submission was limited to the Jacks Point open spaces managed by the JPROA, whereas Ms Williams' submission was wider. As notified, farming was only provided for in the OSL, OSH, and FBA Activity Areas. Ms Jones advised that commercial farming and intensive farming are not defined in the PDP. Neither of these submissions make specific reference to policies, but appear to be general with respect to farming.
- 104. Factory Farming was a non-complying activity anywhere in the zone under notified Rule 41.4.6.10 (now recommended to be renumbered 41.4.5.5). Notified Rule 41.4.9 identified that any activity not specifically identified or provided for in the zone or in the rules defaulted to being discretionary in status, hence requiring resource consent (although this was inconsistent with notified Rule 41.4.1). Pastoral and arable farming were permitted only in the OSL Activity Area and not in the OSA or OSG Activity Areas.
- 105. Policy 4.2.1.10 was the only one which related to farming, and was discussed in paragraphs 8.23 to 8.26 above. We are satisfied that the concerns of the submitters have already been largely addressed through the current policy and rule framework, and that this part of their submission should be accepted in part.
- 106. JPL, Sally and Clive Geddes¹²⁷, Margaret Joan Williams¹²⁸, and Tim and Paula Williams¹²⁹ sought that the ODP objective and policies be reinstated, either for the whole zone or the Jacks Point portion of the zone. They also sought that the village area be developed in a 'commercially viable' manner. Given amendments made elsewhere in these recommendations as a whole, which reinstate some provisions of the ODP and not others, it is appropriate that the relief sought through this part of the submissions be accepted in part.
- 107. As raised through submissions and addressed in the evidence of Ms Jones, there was scope under submissions to provide greater policy focus with respect to two issues. The first of these was a need to recognise the contribution that the open space activity areas make to the identity, character, and amenity of the Jacks Point Zone for both residents and visitors. This is reflected in the fact that the majority of the zone is in fact contained within open space activity areas, rather than set aside for urban development.
- 108. The second issue concerns the stringent controls through the rules over built development in the open space activity areas, particularly within the Open Space Golf (OSG) and Open Space Residential Amenity (OSA) Activity Areas. The importance of both issues was clearly reflected in submissions¹³⁰, and again we considered that this was an example where the policy framework did not provide explicit support for the rules.

¹²⁹ Submission 601

¹²⁵ Submission 765

¹²⁶ Submission 605

¹²⁷ Submission 540

¹²⁸ Submission 605

¹³⁰ Submissions 195, 342, 540, 601, and 605

- 109. Accordingly we recommend that two policies to be numbered 41.2.1.21 and 41.2.1.22 respectively be added, reading as follows:
 - 41.2.1.21 Recognise the important contribution that open space areas that adjoin the residential and village activity areas make to the identity, character, amenity, and outlook of the Jacks Point Zone for residents and visitors.
 - 41.2.1.22 Avoid all buildings in the Open Space Golf (OSG) and Open Space Residential Amenity (OSA) Activity Areas other than ancillary small scale recreational buildings on the same site as the activity it is ancillary to, and that are of a design that is sympathetic to the landscape.
- 110. Wild Grass Partnership¹³¹ supported replacing the existing policies in the Jacks Point Zone with the proposed JPZ policies that are relevant to the Lodge Activity Area (L). We noted that as part of providing a better structure to the rather random suite of policies as notified, there was no policy actually specific to the Lodge Activity Area, although others had indirect application. This would be an unsatisfactory situation in the event of a resource consent application affecting land in the Lodge Activity Area, as only limited guidance to decision-makers would be provided. To overcome this omission, we recommend that a policy be added to this chapter, to be numbered 41.2.1.30, reading as follows:
 - 41.2.1.30 To provide for travellers accommodation and ancillary facilities within the Lodge (L) Activity Area in a manner consistent with protecting the open character and amenity of the surrounding Open Space Golf (OSG) Activity Area.
- 111. We are of the view that it is both possible and necessary to add such policy provision, provided it closely aligns with the rules in the plan relating to the Lodge Activity Area¹³². Given this amendment, and the various amendments made to the policies generally, we recommend that this submission be accepted.
- 112. RCL¹³³ sought to add reference to Jacks Point Village into Objective 41.2.1. This was generally opposed by JPR, JPROA¹³⁴, Jacks Point Entities¹³⁵, and MJ and RB Williams and Richard Brabant¹³⁶.
- 113. The content of the Objective 41.2.1 has been addressed above in paragraphs 8.4 to 8.7. We concluded that in order to avoid the objective becoming overly cumbersome and lengthy a risk which already existed with a number of suggested amendments it was desirable to retain its current wording, and provide detail through the policy framework.
- 114. Medium density and small lot housing is provided for *generally* in the Jacks Point zone as a whole under notified Policy 41.2.1.21. However higher density residential development is also provided for under the rules framework in the Village Activity Areas, and is subject to more liberal rules, particularly with regard to height. For these reasons, we consider that the relief sought is appropriate with respect to the Jacks Point Village Activity Area. We have grouped

¹³¹ Submission 567

¹³² Rule 41.4.3

¹³³ Submission 632

¹³⁴ FS1277

¹³⁵ FS1275

¹³⁶ FS1283

policies relating to the Village Activity Areas together as part of the restructuring of the policies. To provide specific recognition for high density *residential* development within the Village Activity Areas, we have sought to achieve this through incorporating this within new Policy 41.2.1.17, which now provides among other things for *"high and medium density residential housing"* in the Village Activity Area. On this basis, we recommend that this part of the RCL submission be accepted.

- 115. Notified Policies 41.2.12 and 41.2.21 both dealt with residential development densities across the zone as a whole, and we consider these should be logically grouped together at the beginning of the residential objectives and policies. No wording changes are considered necessary to these two policies, which we have now renumbered 41.2.1.8 (a) and 41.2.1.8 (b) respectively.
- 116. RCL also sought that notified Policy 41.2.1.13 be amended to recognise higher density development being appropriate within the Hanley Downs (R(HD)) Activity Areas. This seems to be adequately recognised under that policy as notified, as it stated:

Recognise the Residential (Hanley Downs) Activity Area as being appropriate to accommodate residential development at a greater scale and intensity than elsewhere in the zone.

- 117. As discussed later in Part 12 of these recommendations, the related issue of the rules framework for the Jacks Point and Hanley Downs Residential Activity Areas respectively, also arose as a significant issue during the hearings, more particularly with respect to the residential development of Hanley Downs. As part of the restructuring of the policy format, we recommend that Policy 4.2.1.13 be renumbered as Policy 41.2.1.12 and that it retain its current wording.
- 118. As part of the discussion on rules, there was general agreement that despite the higher residential density proposed in Hanley Downs Activity areas, a high standard of amenity should still be achieved, but recognising the reality that higher density development would not produce outcomes comparable to the low density suburban development. As an example, high density development would result in lower levels of outdoor space and sunlight admission, compared to low density suburban development. This is recognised in the wording of renumbered policy 41.2.1.13.
- 119. On the basis of these amendments, we recommend that this part of the submission of RCL be accepted.
- 120. However this still left one issue of concern, or at least uncertainty in our minds, with respect to density issues in the residential activity areas. The various 'pods' within the activity areas contain rules which provide for a range of densities indeed a very wide range which did not seem to be adequately explained at a policy level. Density controls frequently take the form of minimum (and occasionally maximum) lot sizes. It was apparent through submissions that the issue of density was often perceived to be directly linked with amenity. Higher densities were perceived to be inimical to the quality of residential development that has so far involved in parts of the Jacks Point Residential Activity Areas. In particular, there was a perception that these activity areas should be differentiated from those forming part of the Hanley Downs Residential Activity Areas. The range of densities to evolve, thus providing a mix of traditional and medium density housing options. We are conscious that one of the costs of restricting medium density housing development in favour of traditional suburban development is that

it makes less efficient use of a limited land resource. Hence we consider that a 'balance' is required. We acknowledge that Hanley Downs will evolve in a somewhat different (more liberal) manner than the existing Jacks Point community, and that a degree of differentiation should be appropriately reflected at a policy level. We make the observation in passing that one penalty of the density rules is yet further complication within Chapter 41 in the form of a proliferation of residential activity areas – although any simplification or alternative means of controlling density was beyond the scope of matters we could consider.

- 121. Notwithstanding this, it was apparent to us that there was insufficient policy support for the residential density rules which were a central component of the rules structure for residential activity areas. This matter was addressed in her right of reply by Ms Jones. Given the lack of explicit policy support, we recommend that two new policies be added, one relating to residential densities generally, and the other to those residential activity areas within the existing Jacks Point community.
- 122. The first of these would be new policy numbered 41.2.1.9, reading as follows:

Require that any conventional low density residential development in the Residential Hanley Downs (R(HD)) and Jacks Point (R(JP)) Activity Areas be offset by higher density residential development and common open spaces in order to achieve efficient use of land and infrastructure.

123. The second policy numbered 41.2.1.10 is specific to the established Jacks Point Residential Activity Areas. The rules for the Jacks Point and Hanley Downs residential activity areas are generally similar, with the exception that there is greater flexibility with respect to setbacks and coverage requirements in the latter. However we also note that the density outcomes for the two groups of activity areas are quite different. The average of the density ranges between the Jacks Point and Hanley Downs residential activity areas (excluding those adjacent to the State Highway) are 13.6 units/hectare for Jacks Point and 23 units/hectare for Hanley Downs. When this significant difference in density is taken into account, combined with the separation of the Jacks Point residential activities into 'pods 'surrounded by the Open Space Residential Amenity Activity Area, this contrast in amenity outcomes becomes readily apparent. It is recommended that new Policy 41.2.1.10 read as follows:

Maintain or enhance the character and amenity values that exist in the established Jacks Point Residential Activity Areas (R (JP)) as at 31 August 2016, including the high standard of design and landscape elements incorporated into communal open space areas, transport corridors and private lots and lower average densities compared to the Hanley Downs Residential Activity Areas.

- 124. The NZ Transport Agency¹³⁷ sought that Policy 41.2.1.25 (relating to providing safe and efficient access from the State Highway) be retained as proposed. Again, as part of rationalising the policy framework by grouping related policies together, Policy 41.2.1.25 has been renumbered 41.2.1.3, being part of the general zone wide policies. The submission of NZTA is recommended to be accepted.
- 125. Notified Policy 41.2.1.2 related to road, open space, access and trail connections. We recommend this be retained among the group of zone wide policies with its current wording

¹³⁷ Submission 719

and renumbered 42.2.1.4. However we also consider this policy has a logical relationship with notified Policies 41.2.1.26 and 41.2.1.27 as discussed below.

- 126. Clive and Sally Geddes¹³⁸, Margaret Joan Williams¹³⁹, and Jardine Family Trust¹⁴⁰ sought the deletion of Policy 41.2.1.26, or the amendment of the provisions so integrated infrastructure could be developed, if appropriate. These submissions were supported by MJ and RB Williams and Richard Brabant¹⁴¹, Christine and Neville Cunningham¹⁴² and the Residents of Jacks Point, and opposed by Jardine Family Trust and Remarkables Station Limited¹⁴³ and Jacks Point Entities¹⁴⁴. The submitters were concerned that the policy required integrated provision by service providers, and specifically that the Hanley Downs developers would use the existing privately-owned Jacks Point systems, which, they contended, would be inappropriate.
- 127. There was no evidence of concern about integrated development as a worthy concept, but rather its potential implications for service providers. Ms Jones observed that Policy 41.2.1.26, as notified, could be readily interpreted to mean that the establishment of new standalone schemes by a particular developer would not be 'integrated', and therefore contrary to this policy. We also noted that services within the existing Jacks Point development were privately owned. She added it would

....not be necessary or appropriate for the servicing infrastructure (which I take to refer to the 'three waters') to be integrated across the zone given that the Jacks Point portion is serviced by privately owned providers (and owners within that area are obliged to connect to that scheme through covenants on their titles¹⁴⁵) while at least the first stage of the Hanley Downs portion of the zone (RM160562) is proposed to connect to the Council's water and wastewater systems¹⁴⁶.

- 128. Given the way that development in the area has evolved, we concur with Ms Jones' observations. We consider the issue of key importance is that development in the broader sense within the Jacks Point Zone be integrated not necessarily that integration extend to particular service providers. She also added and we agree that in terms of 'integration', it is particularly important that roading is well integrated and well-connected across the zone and with the State Highway, as discussed above with respect to renumbered Policy 41.2.1.3. The issue of 'connections' within the Jacks Point Zone is currently covered under notified Policy 41.2.1.4(a).
- 129. Notified policies 41.2.1.26 and 41.2.1.27 also have zone wide application and should logically be grouped with notified Policy 41.2.1.2, as all three relate closely to the integrated development of the zone as a whole.
- ¹³⁸ Submission 540
- ¹³⁹ Submission 605
- ¹⁴⁰ Submission 715
- ¹⁴¹ FS1283
- ¹⁴² FS1108
- ¹⁴³ FS1090
- ¹⁴⁴ FS1275
- Clause 10.4(b) of the Constitution of Jacks Point Residents & Owners Association Incorporated obliges
 JPROA members to use whichever utilities supplier has been nominated for their precinct
- ¹⁴⁶ Section 42A Report, paragraph 12.21

- 130. In terms of providing servicing for roading, water supply, stormwater disposal and effluent disposal, we consider that it is important that the provision of infrastructure and services be *efficient*, and be established and operate in a manner that do not have an adverse effect on the environment, particularly water quality. This also recognises the submitters' concerns about the economic viability of providing services. We recommend that the two notified Policies 41.2.1.26 and 41.2.1.27 be renumbered, and grouped with renumbered Policy 41.2.1.4 (a) and read as follows:
 - 41.2.1.4 (a) Ensure subdivision and development incorporates the design elements shown on the Structure Plan, namely roads, road connections, open space, access connections and trails.
 - (b) Ensure efficient provision of servicing infrastructure, roading and vehicle access.
 - (c) ensure efficient provision of sewage disposal, water supply and refuse disposal services which do not adversely affect water quality or other environmental values.

9.6 Other amendments to policies

131. Notified Policy 41.2.1.3 had two components, these being views "into the site" when seen from Lake Wakatipu, and secondly views across the site towards the mountains on the western side of the lake. The current wording of the policy has elements of ambiguity. The lakeside ridge between Jacks Point Hill and Peninsula Hill does not physically allow views "into" the site in terms of where virtually all urban development is intended to take place. The intention (and certainly the reality) is that as seen from the lake, *urban* development should not be visible. The term "site" is ambiguous in the context of this large area, and we recommend that it be changed to "zone" in order to reflect the intent of the policy. We also recommend that this policy be grouped with the general zone wide policies and renumbered as Policy 41.2.1.7. The amended wording of this policy is as follows:

Maintain and protect views into the Jacks Point Zone of a predominantly rural and open character when viewed from the lake, and to maintain and protect views across the zone to the mountain peaks beyond the lake when viewed from the State Highway.

- 132. Notified Policies 41.2.1.4 and 41.2.1.3 are related, but the latter is specific to residential development rather than the zone as a whole, and seeks that *"residential development is not readily visible from the State Highway"*. Accordingly, we have grouped notified Policy 41.2.1.4 with the residential policies, and renumbered it Policy 41.2.1.16.
- 133. Notified Policy 41.2.1.15 concerned the development of education, business innovation and associated activities in the Education Innovation Campus Activity Area (EIC) notified with Chapter 41. An EIC activity area is no longer being pursued by the landowner, and the activities have instead been provided for in the Education (E) Activity Area adjacent to Jacks Point Village. Additional provision has been made for day care facilities in this Activity Area.
- 134. We have grouped and renumbered Policy 41.2.1.15 with the related policies on villages and education within the Jacks Point Zone, and renumbered it as Policy 41.2.1.20. This policy now simply replaces the words"...... within the Education Innovation Campus....." with the words "...... within the Education Activity (E) Area" and the removal of the words "business innovation", as this is to be provided for in the adjoining Village Activity Area.

- 135. We consider that scope is available to delete the EIC activity area in terms of submissions seeking reversion to the provisions of the ODP, including the structure plan therein, while Scope Resources and Southern Beaver Ltd opposed land intensification within Hanley Downs¹⁴⁷. There is no scope however, to substitute residential zoning for the EIC activity area.
- 136. Notified Policy 41.2.1.16 made reference to the visual impacts of subdivision and development within the EIC and the Residential State Highway (R(SH)) Activity Areas. With the demise of the EIC, this policy has now been confined to the(R(SH)) Activity Areas. The relevant renumbered policy is 41.2.1.15.
- 137. Notified Policy 41.2.1.17 referred to the two Farm Preserve (FP) Activity Areas which like the EIC, are no longer being pursued by the landowner and have been replaced by OSL and OSG Activity Areas as discussed in detail later in these recommendations. We concur with the views in Ms Jones Section 42A Report which expresses concerns about the intensity of development that would be possible under the FP activity areas and their effects on landscape values¹⁴⁸. However, we accept that some residential development is appropriate, notwithstanding submissions that seek reversion to the provisions of the ODP. This policy would be rendered redundant as a consequence of our recommendations to remove the FP activity areas. This redundant policy is now recommended to be replaced by a new Policy 41.2.1.17 on a separate matter, this being the Jacks Point Village Activity Area.
- 138. Notified Policy 41.2.1.18 related to the limited provision made for commercial activities within the Residential Hanley Downs (R (HD)) activity areas. Following the hearing of evidence on commercial activities within the Jacks Point Zone and addressed in Part 9 of these recommendations, we recommend the wording of this policy (now numbered 41.2.1.14) be amended by replacing the words "..... *Designed to primarily service needs of the local community*......" with the words ".....of a scale limited to servicing the needs of the local community......". This is considered to more accurately reflect the intent of the PDP as reflected through the rules, notably renumbered Rules 41.5.1.8 and 41.5.1.9.
- 139. Notified Policy 41.2.1.20 referred to residential development and amenity controls and we have grouped this policy with other residential policies and renumbered it as Policy 41.2.1.13. We recommend this be amended to make it clear that the degree of amenity associated with privacy and outdoor living is qualified by the anticipated density, and accordingly aligns with the rules framework. An example of this is the rules relating to recession planes and the level of sunlight admission that can be expected, on lots of less than 380m², or approved as medium density housing developments¹⁴⁹.
- 140. There is no policy *specific* to homesites in the PDP as notified, except to the extent that notified Policy 41.2.1.12 refers to "..... *opportunities for farm and rural living at low densities*". Homesites are provided for under both the ODP and the PDP, and the number of these is to be increased under the PDP as a result of recommendations in Part 11 of this Report. These recommendations include the development of a low density Rural Living (R(L)) Activity Area adjacent to the western edge of Hanley Downs, and further homesites, all of which are located in the Homesite (HS) Activity Area. Provision for these low density housing alternatives is proposed to be made under renumbered (but otherwise unchanged) Policy 41.2.1.8, with the

¹⁴⁷ Submission 601, clause 5.2 and Submission 342

¹⁴⁸ S42A Report, paragraphs 15.21 and 15.28.

¹⁴⁹ Rule 41.5.1.4

latter referring to "low-density rural living", a term which we consider is arguably sufficiently broad as to include homesites.

- 141. Notified Policy 41.2.1.24 (recommended to be renumbered 41.2.1.28) is now grouped as part of the suite of policies under 'Open Space' and includes reference to the 'Tablelands'. We recommend that the words 'Landscape Protection Area' be added after 'Tablelands' to accurately reflect the application of the rules.
- 142. In paragraph 7.4 above, we noted that a number of submissions had sought differentiation between parts of the broader Jacks Point Zone, including Homestead Bay, and we agreed that this component of the zone had distinguishing characteristics from 'original' residential development in the neighbouring Jacks Point subdivision. We recommend that this be dealt with by a new policy, recommended to be numbered 41.2.1.29, which reads as follows:

"Provide for the development of lakeside activities and low-density residential development in the Homestead Bay Area in a manner which complements and enhances amenity values."

- 143. Other amendments to the policies which include activity area descriptions and abbreviations are (apart from grouping under like topics and renumbering), of a minor grammatical nature, and some remain completely unchanged. These amendments are recommended to be made pursuant to Clause 16(2).
- 144. Apart from the policies discussed above, although renumbered, the wording of notified Policies 41.2.1.5 41.2.1.9, 41.2.1.14, 42.2.1.19, 41.2.1.22, and 41.2.1.23 remain unchanged, except for changes to policy numbering as set out above in paragraph 8.10.

10. ISSUE 4 – PROVISION FOR NON-RESIDENTIAL (EDUCATION, COMMERCIAL AND HEALTH) ACTIVITIES

- 145. This part of our recommendations addresses submissions relating to non-residential activities within the Jacks Point Zone, with particular reference to the Activity Areas introduced in the PDP as notified, or carried over from the ODP. These include the 'EIC' and 'E' Activity Areas, and the Village (Jacks Point and Homestead Bay) Activity Areas. Also assessed are non-residential Activity Areas requested via submission (i.e. the Woolshed Road Village and Open Space Commercial Recreation Activity Areas), and finally provision for non-residential activity to occur in the Hanley Downs residential areas.
- 146. Both the Jacks Point Village (V(JP)) and adjoining Education (E) Activity Areas are located within the Jacks Point portion of the Zone, whereas the Village Homestead Bay (V(HB)) Activity Area is located within the Homestead Bay component of the zone, under separate ownership. None of these areas have yet been developed.
- 147. A number of submissions raised issues relevant to non-residential activities generally without being specific to any particular activity area.
- 148. Otago Polytechnic¹⁵⁰ sought provision for education facilities at Jacks Point. This was opposed on the basis that an education precinct should be located only in the Hanley Downs area. JPL opposed the Structure Plan as it related to the Jacks Point portion of the zone, except that they

¹⁵⁰ Submission 757, opposed by FS1283

sought that the village area be developed in a manner that was 'commercially viable'. This was supported by the JPR, Christine and Neville Cunningham¹⁵¹, and Peter & Carol Haythornthwaite¹⁵², and opposed by Jacks Point Entities¹⁵³. Similarly, Sally and Clive Geddes¹⁵⁴, Margaret Joan Williams¹⁵⁵, and Tim and Paula Williams¹⁵⁶ opposed the PDP Structure Plan in its entirety.

10.1 The Jacks Point Village Activity Area

- 149. Ms Jones explained that the Jacks Point Village would be approximately 3.6 hectares larger than the equivalent activity area identified in the ODP, increasing from 15.07 ha to 18.7 hectares. Those submissions that sought reinstatement of the open spaces identified on the structure plan in the ODP provide limited scope to consider the appropriateness of this expansion compared to what is now proposed in terms of boundaries in the PDP.
- 150. From a landscape and visual amenity perspective, Dr Read¹⁵⁷ considered that the extension to the Jacks Point Village Activity Area would be inconsequential from a landscape and visual amenity perspective and reflected what was anticipated for this area.
- 151. On the other hand, Mr Heath¹⁵⁸ expressed concern about the size of the Jacks Point Village Activity area even in the ODP, and certainly in terms of the expanded area in the PDP. He illustrated this by placing an overlay of the Jacks Point Village (JP(V)) Activity Area over the Queenstown Town Centre, showing that the Jacks Point Village was in fact *larger*. He indicated that even allowing for car parking and circulation, he expected the extent of land required for retail activities in Jacks Point Village would not exceed 2.1 ha. One relevant factor in this respect is the proximity of large-scale retailing already developed or in the process of being developed in the nearby Remarkables Park and 5 Mile locations. That said however, we noted that the JP(V) also provided for a range of other non-retail activities including MDR housing and visitor accommodation, as well as community and health care facilities. Nevertheless, and also taking into account the implications of the large Education (E) Activity Area adjoining the JP(V), there was good cause to believe that the zoned size of that activity area was far in excess of foreseeable commercial needs. However, there was no scope to reduce the size of the JP(V) Activity Area below 15.07 ha.
- 152. We recommend that the submission of JPL and the further submissions in support be accepted in part, and that the submissions of Sally and Clive Geddes, Margaret Joan Williams and Tim and Paula Williams be rejected in so far as they may have application to the JP(V).
- 153. Jacks Point Entities¹⁵⁹ sought to add reference to the Jacks Point Village Activity Area in notified Standard 41.5.12 and that height in the Jacks Point village be increased from 10m to 12m.
- 154. We agree that it would be appropriate to increase the maximum height limit from 10m to 12m in the Jacks Point Village Activity Area on the basis that this would provide greater design

- ¹⁵² FS1096
- ¹⁵³ FS1275
- ¹⁵⁴ Submission 540
- ¹⁵⁵ Submission 605
- ¹⁵⁶ Submission 601
- ¹⁵⁷ Dr M Read, EiC, paragraph 5.2
- ¹⁵⁸ T Heath, EiC, paragraphs 5.13-5.23
- ¹⁵⁹ Submission 762, supported by FS1277, opposed by FS1316

¹⁵¹ FS1108

flexibility, and, given the ultimate scale of development in the Jacks Point Zone, it would also provide for the village to have a greater physical 'presence' as a focal point. On balance, we agree with Ms Jones' recommendation that buildings be limited to no more than three storeys within that increased height limit on the basis that this would encourage a more suitable roofline than would otherwise be the case, and that four-storey development is unlikely in a location such as this.

- 155. Accordingly, the submission and further submissions in support are recommended to be accepted in part, and the further submission in opposition rejected. Re-drafted Rule 41.5.2.4b identifies Jacks Point Village and provides for a 12m building height.
- 156. In the Homestead Bay Village Activity Area building height was limited to 10m under notified Rule 41.5.12.2a. Ms Jones proposed that as a consequential amendment, relying on submissions from the Jacks Point Landowners seeking to ensure the 'commercial viability' of the Jacks Point Village, that buildings in Homestead Bay Village Activity Area (with a commercial ground floor) be restricted to 2 storeys. However, we are not satisfied that the JPL submissions extend to the Homestead Bay Village Activity Area, and even if they did, we do not think this is sufficiently associated with 'viability'. Accordingly, we conclude that there is no scope to amend Rule 41.5.12.2a.
- 157. Under Rule 41.5.15.3 as notified in the PDP, building coverage was limited to 60% of *each site* within the Jacks Point Village Activity Area. Under the ODP, 60% building coverage was calculated over the whole activity area. We agree with Ms Jones that more efficient use of land would be achieved by reverting to the rule as applied in the ODP, as applying the coverage limit to each site provides a perverse incentive for dispersed commercial development and wasteful use of land. A zone-wide coverage threshold of 60% would not guarantee, but would at least encourage, provision of shared parking areas, laneways, streets, and open spaces with up to 100% of individual sites being covered by buildings.
- 158. Even taking into account the very generous extent of land available for the projected level of commercial development in the Activity Area, the coverage rule as notified would encourage isolated site development unrelated to neighbouring sites, result in inferior urban design outcomes, and a density of dispersed development which would not be amenable to pedestrian movement. The need for an amendment was also supported by Mr Ferguson on behalf of the Jacks Point Entities¹⁶⁰. Accordingly, we recommend that the site coverage threshold of 60% (under renumbered Rule 41.5.2.3) be applied across the whole of the Jacks Point Village JP(V) Activity Area. This amendment is within the scope of submissions seeking reversion to the provisions of the ODP¹⁶¹.
- 159. With respect to the extent of commercial floor-space within the JP(V) Activity Area, we heard from two economists, Mr Heath for the Council, and Mr Copeland for Jacks Point Entities. Rule 41.5.9 in the PDP provided a retail 'cap' for any individual retail activity of only 200m². There was no 'cap' on the total retail floor space within the JP(V) Activity Area as a whole.
- 160. In his evidence, Mr Heath was uncomfortable with the extent of commercial development that could occur in the JP(V) Activity Area. In terms of scope to impose an overall cap, Ms Jones informed us that there was only limited scope provided under the submissions, but she cited

¹⁶⁰ C Ferguson, EiC, paragraph 11.10.

¹⁶¹ Submission 601, clause 5.2

"those submissions that seek greater height in the Jacks Point Village; those submissions and further submissions which oppose increasing the size of the Jacks Point Village (over open space areas) and those by the Jacks Point Landowners, which seek that the provisions of the ODP be reinstated; and those by the Jacks Point Landowners that changes be made to support the village area to develop in a commercially viable manner that supports the community it services at an appropriate scale and design"¹⁶².

- 161. Within the limited scope available, Ms Jones, relying on the advice of Mr Heath, recommended that the amount of land that can include *commercial* activity within the Jacks Point Village be capped at 9.9 ha (being 2/3 of the building coverage allowed in the ODP Village area) and that the amount of *commercial* activity allowed within the Homestead Bay Village area be capped at 28,300m² (being 2/3 of the building coverage allowed in the ODP village area)¹⁶³.
- 162. There was considerable debate among the two economists which was, to some extent, complicated by the inclusion in the PDP of the Education and Innovation (EIC) Activity Area at the northern end of Hanley Downs, which Jacks Point Entities had advised they were no longer pursuing¹⁶⁴. A further complicating factor was the proposal by Jacks Point Entities to merge the adjoining JP(V) and (E) Activity Areas¹⁶⁵. There was however agreement among all of the witnesses that it was now desirable for a single Village Centre to be established, the only disagreement being over whether the JP(V) and (E) Activity Areas should be combined.
- 163. Mr Heath was of the opinion that the JP(V) Activity Area should be reduced to the 15.09 ha provided for under the ODP. Even then, he was of the opinion that that an 'at capacity' demand for retail floor space would amount to only 2.12 ha including car parking. Mr Ferguson stated in evidence that under the PDP as notified, there was a potential for 370,400m² gross floor space, whereas in a consolidated JP(V) Activity Area this had reduced to 268,000m² gross floor space. In response to the Council's concerns about combining the JP(V) and (E) Activity Areas, Mr Copeland stated:

The ODP had 28.95 ha of commercial land in Henley Downs and Jacks Point Villages. The proposal now advanced is a reduction of that from 26.80ha consolidated into one village with a large component of that to be used for education.¹⁶⁶

- 164. Mr Copeland's figure of 26.80 ha represents the land area for the village that would result from combining the JP(V) and (E) Activity Areas. Mr Copeland was of the view that the 200m² cap for individual commercial activities, the relative remoteness and eventual population capacity of Jacks Point, and the well-established nature of other centres such as Remarkables Park, meant that there would be little effect on other centres, or the retail hierarchy in the wider Queenstown area. Mr Ferguson also noted that there had been no submissions in opposition from other commercial centres in the Queenstown area to the extent of retail possible under the PDP as notified. On that point, we observe that whether this was the result of conscious consideration, or simply unawareness of the floor-space potential, cannot be determined.
- 165. It was apparent to us that *both* the extent of the JP(V) Activity Area, and the commercial floorspace that could be provided within it, were excessive by a very large margin, and if combined

- ¹⁶³ Section 42A Report, paragraph 13.20
- ¹⁶⁴ C. Ferguson, paragraph 4.21(c)
- ¹⁶⁵ C. Ferguson Paragraph 4.21(c)
- ¹⁶⁶ M. Copeland, paragraph 76

¹⁶² Section 42A Report, paragraph 13.21

with the Education Activity Area almost embarrassingly so. Such a large area would *in theory* enable development similar to that at Frankton Flats including big box retailing. We did not find the suggestion that a minor reduction in the land area available for retail activities from 28.95ha to 26.80ha was in any way persuasive as a 'moderating' factor. We also note that the PDP includes a somewhat paradoxical combination of a very large land area enabling commercial development on one hand, with a very small individual retail floor space limit on the other. Exceeding the 200m² floor-space limit would require consent as a discretionary activity, an outcome we consider will be likely in the future, not for a 'big box' retail activity but for a larger supermarket and other possible retail activities serving the Jacks Point catchment. There was some discussion about allowing a more realistic floor-space limit of 300m², but there appeared to be no scope to enable this.

- 166. However, we accept Mr Copeland's assertion that in the foreseeable future at least, large-scale commercial development at Jacks Point is unlikely for the reasons cited in his evidence. We also acknowledge that the JP(V) Activity Area provides for tourist accommodation and residential activity which could 'soak up' some of the land resource and the activity area.
- 167. Despite the element of disagreement between the experts, it was revealing that Jacks Point Entities' witnesses were of the view that while the retail caps proposed by the Council were arguably unnecessary, they were "*unlikely to pose a problem*"¹⁶⁷.
- 168. Along with the need to review the operation of rules relating to the design of development within the JP(V) Activity Area, a review by Council of retail floor-space limits would also be appropriate when a better understanding of the requirements of development in this currently completely undeveloped activity area become clearer. The plan provisions contained in the PDP are woefully inadequate and lack any form of supporting analysis with respect to the extent of land which would realistically be required either in terms of land area or floorspace for commercial activities. As a stopgap measure, Ms Jones suggested a 9.9 ha limit, based on two thirds of the permitted floorspace in the activity area under the ODP, however there was no apparent scope for making such a change, which in any event was likely to be ineffective as it was still (wildly) in excess of the land area which would be required.

10.2 The notified Education (E) Activity area

- 169. Under the ODP, the area proposed to be developed as a new Education (E) Activity Area in the PDP was previously identified as an Open Space Activity Area (Golf Course, Open Space and Recreational Facilities (G/F) Activity Area). It is immediately south of the Village Jacks Point (V(JP)) shown in both the ODP and the PDP, although we note that the Structure Plans in the ODP are very nebulous and make it difficult to identify activity areas.
- 170. The establishment of the proposed Education (E) Activity Area was supported by the Jacks Point Entities¹⁶⁸ who also sought that provision be made within the Education (E) Activity Area to allow healthcare activities. This Activity Area adjoins the Jacks Point Village (V JP) Activity Area to the south. The Education (E) Activity Area was generally opposed by JPL, Sally and Clive Geddes¹⁶⁹, Margaret Joan Williams¹⁷⁰, Tim and Paula Williams¹⁷¹, and JPROA¹⁷², on the

¹⁶⁷ C Ferguson, EiC, paragraph 11.13

¹⁶⁸ Submission 762

¹⁶⁹ Submission 540

¹⁷⁰ Submission 605

¹⁷¹ Submission 601

¹⁷² Submission 765

basis that it would represent a change in classification from an Open Space Activity Area to an 'urban' activity area. These submitters sought to retain the site as open space, as is the case under the Structure Plan in the ODP.

171. The PDP's notified definition of 'education activity' and 'day care facility' (both of which are 'enabled' as controlled uses in Education Activity Area are as follows:

Education activity - Means the use of land and buildings for the primary purpose of regular instruction or training including early childhood education, primary, intermediate and secondary schools, tertiary education. It also includes ancillary administrative, cultural, recreational, health, social and medical services (including dental clinics and sick bays) and commercial facilities.

Day Care Facility - Means land and/or buildings used for the care during the day of elderly persons with disabilities and/or children, other than those residing on the site.

Notified Rule 41.5.15.1, imposed a maximum building coverage in the Activity Area of 45%.

172. We agree with the observations of Ms Jones when she stated that:

I support the inclusion of an Education Activity Area in the location as notified as an appropriate method of implementing the (reply) Strategic Directions objectives 3.2.1.5, 3.2.2.1, 3.2.3.1, and 3.2.5.3 and Jacks Point Objective 41.2.1 (as recommended to be amended by this report). It will contribute toward the objectives and policies through complementing the village; provide for education facilities for the projected Jacks Point population (of around 3,250 usually resident households),¹⁷³ thereby minimising vehicle movements beyond the zone.....

and;

While the 5 ha area proposed is reasonably large and more than would be required for a primary school, for instance (noting that Queenstown Primary school is approximately 3.7 ha in area), it will enable a range of education activities to co-locate on the site in due course.¹⁷⁴

- 173. With regard to the latter, we were made aware that there is some interest in the medium term in providing for another private school serving the rapidly growing permanent population of the Queenstown area. While it is recognised that the Ministry of Education can designate sites of their choice for state schools, the identification of the Education Activity Area in close proximity to the village would reinforce the village and its environs as the central and convenient focal point for the Jacks Point Zone as a whole.
- 174. Mr Brabant, one of the submitters in opposition, stated that:

In the absence of the Minister having identified the need for land to be set aside for educational purposes, and because the Minister will normally use the designation process, the request for additional provision for educational facilities is opportunistic and speculative¹⁷⁵.

¹⁷³ Refer to Mr Timothy Heath's evidence dated 17 January 2017 at paragraph 5.13

¹⁷⁴ Refer Section 42A Report, paragraph 13.62

¹⁷⁵ Evidence of R Brabant, paragraph 63

- 175. We disagree. Mr Brabant is quite correct that the Minister of Education can designate a site which may or may not be within the area identified for such a purpose in the Structure Plan. However, we are not aware of any physical or infrastructural limitations applying to the proposed Education (E) Activity Area such as those applying to the proposed OSCR Activity Area sought by RCL, and discussed elsewhere in these recommendations. We consider it is not only prudent, but appropriate for an area to be identified for future education purposes given that the Jacks Point Zone will ultimately include over 5200 dwelling units, which will certainly be sufficient to justify a primary school indeed well before this threshold is reached. The Education Activity (E) Area is recognised at a policy level through renumbered Policy 41.2.1.20.
- 176. Related to this issue was whether the JP(V) and (E) Activity Areas should be combined as sought by Jacks Point Entities. Mr Ferguson contended that a 'consolidation' of the village would still provide the opportunity for the development of education activities, and that concerns about the combined size of the two activity areas (26.8 ha) could be resolved through the imposition of an overall retail cap. Jacks Point Entities also sought provision for healthcare facilities within the Education (E) Activity Area.
- 177. While we support the intention to consolidate provision for education activities adjacent to the village in a central location, rather than the notified proposal for the EIC Activity Area, we are not convinced that amalgamation of the JP(V) and (E) Activity Areas would be an appropriate outcome. Quite apart from the quantum of land available for various activities, including commercial, within the village, having a very large area set aside for village activities could result in inefficient and dispersed development, even allowing for land required for a potential primary school or campus style health facility.
- 178. The issue of the combination of the two activity areas and the provision for healthcare facilities within the Education Activity Area were considered by us to be related, and went to the heart of how this very large combined area would eventually evolve. Mr Ferguson said:

By consolidating the areas of commercial, community and visitor activity into the area of the Village (including E), there are the benefits of enhancing this area as a vibrant mixed use hub for the community, and in doing so, it will diminish the extent of overall land available for this purpose from the notified provisions, which are not opposed by landowners in other commercial centres.¹⁷⁶

179. However, Mr Heath commented that this vibrancy and success:

"...... could come at the expense of Jacks Point Village. The Zone Purpose (41.1) envisages sustainable village areas having longevity in their quality and built form. Any loss of the sustainability and longevity due to development elsewhere in Jacks Point represents an undermining of the Village, its development potential, and the potential economic and social well-being the village could afford the community".

180. We prefer the evidence of Mr Heath. However, in addition to this, we are concerned that such a large area, and the potential scale of the development within it that would be possible, could have a considerably wider affect than on the two activity areas themselves. At the time of the hearing there was no plan in place indicating how this area is expected to develop in terms of

¹⁷⁶ C Ferguson, EiC, paragraph 11.15

the configuration of activities therein, access arrangements, landscaping and other matters. It was very much a blank sheet of paper *insofar as the PDP* was concerned.

- 181. However, Mr Ferguson drew our attention to a structure plan for the development of the village which had been approved by resource consent and subsequently updated¹⁷⁷. Both Ms Jones and Mr Ferguson supported the inclusion of a Comprehensive Development Plan (CDP) for the Village¹⁷⁸, with a requirement that this be incorporated by way of a controlled activity application, followed by discretionary activity applications for any subsequent modifications to this plan.
- 182. We entertain considerable doubts about the *vires* of such a process, particularly as it purports to determine the status of a land-use activity based on the outcome of a resource consent process. We consider the preferable outcome by far would be the incorporation of a comprehensive development plan for the Jacks Point Village Activity Area into the PDP as an appendix to this chapter. However there is no plan agreed at this point for incorporation into the PDP.
- 183. We observe that under notified Rule 41.4.9.3 of the PDP, the activities within the 'Village Area' are ".....restricted to residential and visitor accommodation activities including bars, restaurants, theatres, conference, cultural and community facilities and office and administration activities ancillary to the above activities, small scale commercial activities, health activities, educational activities, office and administration activities, and indoor and outdoor recreation facilities". The potentially confusing activity column suggests that development within the activity area is discretionary (unrestricted) but in fact is permitted by virtue of the application of Rule 41.4.9. As noted previously in these recommendations, there is scope within submissions to revert to the provisions of the ODP, including with respect to this activity area¹⁷⁹.
- 184. Under the ODP, the above activities are a *controlled activity* in the Village Activity Areas, subject to the approval of an Outline Development Plan¹⁸⁰. On this basis we consider there is scope to provide for development within the Jacks Point Village Activity Areas as a controlled activity, subject to it being in accordance with a Comprehensive Development Plan which has been incorporated into the District Plan. That is the only way we consider such a plan may be approved¹⁸¹.
- 185. Our recommendations and proposed matters of control are set out under renumbered Rule 41.4.2.1.
- 186. Jacks Point Entities¹⁸² sought that Rule 41.4.9.4 (Education Activity Area) also provide for healthcare facilities.
- 187. We agree with Ms Jones' conclusions regarding provision for healthcare activities, and that it would be preferable that they be located within the Jacks Point Village Activity Area as this would at least potentially contribute to the diversity and vitality of activities within the village,

¹⁷⁷ RM090127

¹⁷⁸ C Ferguson, EiC, paragraph 11.21, and V Jones, Reply Statement, paragraph 6.2 (c)

¹⁷⁹ Submissions 540,601

¹⁸⁰ ODP Rule 12.2.3.2xii and Rule 12.2.5.1viii.

¹⁸¹ See the Hearing Panel's discussion on this topic in Report 1 – Section 1.9

¹⁸² Submission 762

and that outcome would be better achieved through having healthcare facilities located in the village than separately with education activities which require large areas of open space.

188. We recommend that the submission of the Jacks Point Entities supporting the Education Activity (E) Area be accepted, but that the submission requesting provision for healthcare facilities in that area be rejected. We also recommend that the JP(V) and (E) Activity Areas remain as separately identified activity areas. This is an issue that may be further revisited when the nature of development in these two adjoining activity areas is better understood. We also recommend that the submissions in opposition to the Education Activity (E) Area be rejected.

10.3 The Homestead Bay Village Activity Area (V(HB))

- 189. Jardine Family Trust and Remarkables Station Limited¹⁸³ sought the deletion of notified Rule 41.5.15.4, which limited building coverage within the Village (Homestead Bay) Activity Area to 21,500m².
- 190. With respect to the Village Homestead Bay (V(HB)) Activity Area, we received little evidence apart from that in Ms Jones' report. Counsel for Jardine Family Trust and Remarkables Station Ltd both supported Ms Jones' proposal for a 60% site coverage allowance across the activity area. Mr Geddes' planning evidence did not touch on the issue of floor space limitations, but Mr Page's legal submissions on behalf of these submitters commented that they still sought the deletion of Rule (incorrectly identified as Policy) 41.5.15.4 in the PDP, which allowed building coverage of 21,500m² in the (V(HB)) Activity Area. He submitted that the numerical limit on commercial activity was "..... a topic traditionally best left to developers prepared to put their capital at risk".¹⁸⁴
- 191. We consider this statement ignores the provisions in Chapter 3 of the PDP. No expert evidence was presented on the subject of the extent of retail development appropriate in Homestead Bay by Jardine Family Trust and Remarkables Station Ltd. This is another undeveloped area about which there is little known in terms of actual demand for commercial activities. The Homestead Bay Village Activity Area occupies 6.24ha, and building coverage is limited to 21,500m², which equates to building coverage of approximately 35%. Ms Jones commented that this appeared low for a (commercial) village development, based on Mr Compton-Moen's expectation of 60-70% building coverage across such an Activity Area being typical in terms of urban design parameters.
- 192. Having regard to the evidence of Mr Heath, we accept that it would be appropriate to provide for a 60% coverage rule across the Village Activity Areas. This also has the benefit of applying consistent rules over both the Jacks Point and Homestead Bay Villages, albeit that both are very generous and would be more than sufficient to facilitate a realistic level of development either of these villages. We also recommend that a breach of the site coverage rule in V(HB) should have restricted discretionary activity status, consistent with the status of the equivalent rule that applies to the Jacks Point Village V(JP) Activity Area (renumbered Rule 41.5.2.3).
- 193. The Homestead Bay component of the Jacks Point Zone will remain a contiguous area and within the catchment of the JP(V) Activity Area. Ms Jones' recommended that commercial activity within the (V(HB)) Activity Area be capped at 2.1ha (being 2/3 of the building coverage

¹⁸³ Submission 715

¹⁸⁴ Submissions of P Page, page 3

allowed in the ODP village area) consistent with her recommendation on the JP(V) Activity Area. While we agree that the quantum of land available for commercial development at Homestead Bay is greatly in excess of what would realistically be required, there is no scope to make this change recommended by Ms Jones. Another possible alternative would be to limit building coverage to 21,500 m² as provided for under the ODP.¹⁸⁵ However this would be inconsistent with the 60% site coverage limitation.

Provision for non-residential activity within the Residential (Hanley Downs) Activity Areas.

- 194. RCL¹⁸⁶ sought the deletion of the text restricting activities in the R(HD) Activity Areas to residential activities on the basis that Rule 41.4.9. could confuse the administration of the PDP. As notified, this rule stated that "any activity which is not provided for within the list of activities below or which is not provided a specific activity status through any other rule within Rule 41.5 Table 2 Standards for Activities" is a discretionary activity
- 195. The submission did not appear to specifically seek a wider range of non-residential activities within the R(HD) Activity Areas, which under Rules 41.4.7.2, includes commercial activities, community activities and visitor accommodation as restricted discretionary activities. Rather it would appear that this submission is intended to be helpful in removing a potential anomaly in the drafting of the rules.
- 196. Ms Jones recommended that the rule be re-drafted as follows to provide greater clarity:
 - 41.4.9: Any activity which is not provided for within the list of activities below or which is not provided a specific activity status through any other rule within <u>Rule 41.4 Table 1- Activities located within the Jacks Point Zone.</u>
- 197. As part of considering this submission, it came to our attention that another notified rule, Rule 41.4.1, duplicates and to some extent contradicts Rule 41.4.9 and thereby creates the potential for confusion. Rule 41.4.1 provides that activities not listed in the table and which comply with all standards are permitted. We have accordingly concluded that it is preferable to incorporate an overarching rule under as a General Rule under 41.3.2 'Clarification' reading as follows:

"Any activity which is not provided for within the list of activities below or which is not provided a specific activity status through any other rule within Rule 41.4 Tables 1-5 'Activities located in Jacks Point Zone' or Table 6-10- 'Standards for Activities' shall be a discretionary activity".

- 10.4 Submission seeking 'Village Woolshed Road' (residential and village centre)
- 198. Vivo Capital Ltd¹⁸⁷ sought a change to the Structure Plan (and consequential amendments) to create a village centre area at the northern end of the zone to enable the more efficient use of land and better distribution of centres within the zone.
- 199. Based on the map provided with Vivo Capital's submission, the total area of land that the submitter requested be reclassified was approximately 65ha. On behalf of Jacks Point Entities, Ms Baker–Galloway sought that the submission be struck out under Section 41C(7) of the Act on the basis that the submitter had not lodged any evidence, had not appeared in support of

¹⁸⁵ ODP Rule12.2.5.2(iii).

¹⁸⁶ Submission 632

¹⁸⁷ Submission 789, opposed by FS1275, FS1277, FS1283, FS1303

their submission, and that it was potentially frivolous. A formal memorandum requesting that the submission be struck out was served on the Hearings Panel 6 March 2017. We were not prepared to go so far as to entertain this course of action, nor was it considered justified, as was set out in the decision of the Chair on 27 March 2017.

- 200. While the submission was clear as to the location and broad parameters of the relief sought, no evidence was presented to the hearing as to a policy, activity or rules framework that would determine such matters as amenity and landscaping, floor-space, layout, and urban design, nor any assessment of factors such as transport parking and servicing. No section 32 analysis accompanied the request either. The area sought for commercial zoning was not entirely clear, but the land area subject to the request was very substantial, and the rezoning sought could hardly be regarded as a refinement or minor amendment to the structure plan and the overall zone.
- 201. From a landscape perspective, the opinion of Dr Read¹⁸⁸ was that the development of this land would not have a significant adverse effect notwithstanding its current classification within the. OSL Activity Area, which in this particular location appears to be an interim classification of convenience. She added that it would not necessarily detract significantly from views to Bayonet Peaks or Peninsula Hill. It is an area that would appear to have considerable potential for accommodating future residential growth.
- 202. The evidence of Mr Heath was that given the extent of provision for commercial development in the Jacks Point Village Activity Area, and for that matter the Remarkables Park area to the north, there was no justification for commercial development on the site. Ms Jones added that access arrangements addressed through these hearings would appear to place any commercial area sought by the submitter 'out on a limb' and bereft of any passing traffic.
- 203. Taking these factors into account, and the complete lack of any evidential support for the proposals in the submission at the hearing, we conclude that there is no support for the rezoning sought and recommend that the submission be rejected.

10.5 Submission seeking Open Space Community and Recreation (OSCR) activity area

- 204. RCL¹⁸⁹ sought an amendment to the Structure Plan to show a new 'Open Space Community and Recreation Activity Area (OSCR)'. RCL were the owner of the land subject to this request, being Lot 12 DP 364700 (41.6 ha) currently used for grazing purposes. The site concerned was categorised as OSL Activity Area under the PDP as notified, and is located on Maori Jacks Road between Jacks Point Rise, and the adjoining Council reserve to the south. The submission also sought consequential amendments and additions to the rules to enable a narrowed range of community and recreation activities, including buildings as a restricted discretionary activity, limited to 10% of the site, up to 10m in height, and with no setback required from the boundary.
- 205. The land contains disposal beds for effluent from the Jacks Point Residential Activity Areas, approved by the Otago Regional Council. At the hearing, it was explained on behalf of the submitter that their purpose in seeking the change in activity area status was to make

¹⁸⁸ Dr M Read, EiC, paragraph 12.11

¹⁸⁹ Submission 632, opposed by FS1096, FS1108, FS1219, FS1252, FS1283, FS1275, FS1277, FS1316

provision for a possible school site. Relevantly, 'community activity' and 'recreational activity' are defined in Chapter 2 of the PDP¹⁹⁰ as follows:

Community activity - Means the use of land and buildings for the primary purpose of health, welfare, care, safety, education, culture and/or spiritual wellbeing. Excludes recreational activities. A community activity includes day care facilities, education activities, hospitals, doctors' surgeries and other health professionals, churches, halls, libraries, community centres, police purposes, fire stations, courthouses, probation and detention centres, government and local government offices.

Recreational Activity - Means the use of land and/or buildings for the primary purpose of recreation and/or entertainment. Excludes any recreational activity within the meaning of residential activity.

- 206. On behalf of RCL, Mr Wells indicated that there could be some interest in the development of the site for a private school, and claimed that the alternative of a site in the village would be impractical on the grounds of land costs. He explained that the submitter had now modified their submission to narrow the activities being sought to educational purposes. He also argued that under the current zoning there were no restrictions on site coverage, and buildings up to 4m in height could be erected as a controlled activity¹⁹¹. He acknowledged that there were some limitations on the site in the form of easements in favour of JPROA for wastewater disposal, although he again qualified this by asserting that RCL had agreements in place to enable these to be relocated.
- 207. With respect to this point, in his summary of evidence, Mr Coburn stated:

In response to the evidence of Mr Wells for RCL, I note that at para 104 he states that RCL has agreements in place which allow easements and infrastructure over the RCL proposed OSCR zoning. I confirm that there are no such agreements, and if there were, that JPROA would expect to be heavily involved in such negotiation and would not be supportive of this.¹⁹²

- 208. As the proposed site is in relatively close proximity to the Skydive Queenstown operation to the south, RCL called evidence from Mr Jeremy Trevathan, an acoustic consultant, in terms of the potential effects of aircraft noise on a noise sensitive school activity. Mr Trevathan concluded that provided school buildings were designed to be insulated against aircraft noise in a manner that would achieved under *WHO/AS/NZS2107/Ministry of Education* guidelines, the site would be suitable for use as a school. He also considered that noise levels in outdoor play areas would be acceptable.
- 209. Evidence was also called from Mr Gary Dent with respect to engineering issues associated with potential flood management. His evidence explained that the site was potentially affected by a flood event in two outwash streams from the western face of the Remarkables. He outlined two possible flood mitigation options that would divert any potential flood flow to avoid any part of the site used for building, or the construction of a new flood channel.

¹⁹⁰ As recommended by the Stream 10 Hearing Panel

¹⁹¹ D Wells, EiC, paragraph 103

¹⁹² M Coburn, Summary of Evidence, paragraph 5

- 210. Mr Peter White presented brief engineering evidence and confirmed that it would be possible to provide water supply and wastewater reticulation. He stated he had not taken account of the existing wastewater disposal fields in his assessment, and was relying on the evidence of Mr Wells that development can either be built outside of these disposal fields, or that they can be relocated¹⁹³.
- 211. Evidence from Mr Coburn on behalf of JPROA expressed opposition to the proposal and stated that residents had purchased their land on the understanding it would remain as open space. He added that the subsurface drip lines for irrigation were very shallow and occupied a large part of the site.
- 212. Significantly, Mr Gousmett's evidence for JPROA noted that under ORC consent 2009.312, Condition 8 restricted the use of the land, and precluded its use for:
 - a. roading, whether sealed or unsealed;
 - b. as a hardstanding area
 - c. for *erecting* buildings or any non-effluent system structures;
 - d. for activities that require intensively managed grass surfaces (e.g. grass tennis court or bowling greens or golf tees and greens); and
 - e. for the grazing of stock, excluding sheep.
- 213. Furthermore, it was apparent from Appendix A to Mr Gousmett's evidence that these disposal fields covered a very large part of Lot 12 DP 364700.
- 214. For RCL, Mr Ben Espie conceded that residents on the southern side of Jacks Point Rise and in Soudley Court would overlook any potential school buildings in their southern view¹⁹⁴, although in the case of the latter he considered this could be eventually screened by vegetation, and in neither case would views be 'blocked'. He said that schools typically had large areas of open space and tree plantings which he contended would be consistent with the establishment of recreational activities and buildings on the site. He noted that RCL was now proposing that a maximum building height of 7m be provided for, a maximum building coverage of 5000 m², and building design which integrated with the character of Jacks Point. He maintained that the visual outcomes would be similar to that anticipated with the development of recreational facilities under the existing OSL activity area classification.
- 215. Ms Joanna Taverner¹⁹⁵ submitted in opposition to the proposed activity area classification sought by RCL. She is resident at 79 Jacks Point Rise, overlooking the site. She advised that although based in Queenstown with a firm of landscape architects, she was appearing as an affected party, not as an expert witness.
- 216. Ms Taverner noted that although the scope of the RCL submission had narrowed, it still sought provision for both educational and commercial recreation activities, and pointed out that "commercial" recreation had a quite different meaning to "outdoor" recreation as provided for under the ODP. She was concerned that the development scenarios described by RCL may upon construction be quite different in terms of the siting of buildings. In her view what was being proposed was well beyond the nature and scale of development that was ever anticipated under any masterplan for the area.

¹⁹³ P White, EiC, paragraph 13.

¹⁹⁴ B Espie, EiC at paragraph 5.9

¹⁹⁵ FS1293

- 217. For the Council, Dr Read compared what would be permitted under the submitter's proposed OSCR Activity Area with that enabled under the ODP. She considered that from State Highway 6, while part of the development might be visible, if properly mitigated it would not have significant adverse effect on views from the highway. However, she considered that it would adversely affect the quality of views both anticipated and experienced by local residents within the R(JP)-1 and R(JP-SH)1) Activity Areas.
- 218. We could see some merit in Mr Espie's contention that a school site by its nature would contain a significant proportion of open space, and that a landscaping scheme in conjunction with control over building design could result in a reasonably high standard of amenity. We also accept that it may be possible to provide services to the site and that flood management measures could be effective.
- 219. Nevertheless, we still entertain concerns about the proposed concept of the OSCR Activity Area proposed by RCL. Firstly, while RCL had amended their original proposal by suggesting that height be restricted to 7m, there would be a significant difference between the impact of a permitted building of 4m in height and one of 7m in height. We also have doubts that from a permitted baseline perspective any recreational building, whether or not subject to coverage limits, would be of up to 5000m² in size. As pointed out by Ms Taverner, it would be difficult for nearby residents to comprehend the potential scale and appearance of the development in the absence of any visual simulations or poles marking the location of buildings, as would typically occur as part of a resource consent application.
- 220. Secondly, as this is a review of the District Plan, in these recommendations we need to be reasonably confident that the land can be used for the purpose for which it is zoned or in this case, the activity area within which it is located. It *might* be that development may be able to avoid the wastewater disposal fields, or even that they could be relocated, although there was no indication of where or how this might be achieved. There are also potential issues with the need for an amended or new consent from the Otago Regional Council, and the likelihood that the site would require assessment as a *HAIL* site. But at this time, we have no certainty on those matters, or whether the issues with JPROA can be resolved. Even if we were satisfied on the merits, on the information currently available to us the classification of the site under an activity area providing for a school is, at the very least, premature.
- 221. Our third concern is that notwithstanding that well-designed school buildings and a landscaped site could result in a reasonably high standard of amenity, we consider that a development on the scale proposed would not have been contemplated by affected residents in the vicinity. In coming to this conclusion, we have taken into account our earlier observation that it is unlikely that a recreational activity on the site would result in building scale of comparable to that proposed for a school. With respect to the possibility of commercial recreation activities, these would be outside the scope of what was anticipated under the PDP for this activity area compared to outdoor recreation. We note that buildings of more than 4m in height would be a non-complying activity under the PDP, and believe it is stretching credulity to believe that a very large building such as a gymnasium would be constructed within the 4m height limit applicable for recreational buildings.
- 222. Finally, Mr Wells contended that cost factors would inhibit the establishment of a school within the Jacks Point Village ((V(JP)) Activity Area. However, in addition to the Village Activity Area, there is also the adjoining Education (E) Activity Area, and these two adjoining activity areas amount to nearly 27 ha. Given that a typical primary school is in the range of 3 5 ha,

there is ample opportunity between these two areas for the 'market to work'. Quite apart from this, in the case of any state school or state integrated school, the Minister of Education can and will exercise powers of designation based on a range of factors concerning site suitability.

223. In in our assessment, these uncertainties, and the potential adverse visual effects arising from development which was clearly not anticipated by adjoining landowners, have led us to conclude that the proposed rezoning and its associated suite of rule changes should not proceed. Accordingly, we recommend that this submission by RCL seeking the establishment of an OSCR Activity Area be rejected, and the submissions in opposition be accepted.

10.6 The notified Education Innovation Campus (EIC) Activity Area

- 224. The proposed EIC was a 13 ha area of land at the northern end of the Jacks Point Zone which was notified with the PDP. It originally formed part of Plan Change 44 when it was notified, but in the Commissioners' decision on submissions to that plan change, it was rejected. However, before that decision was issued, the PDP was notified and included the EIC.
- 225. Scope Resources Ltd & Southern Beaver Ltd¹⁹⁶ sought that the Structure Plan be amended to delete the EIC Activity Area. In a general sense, the submissions by Tim and Paula Williams¹⁹⁷, Margaret Joan Williams¹⁹⁸, and Sally and Clive Geddes¹⁹⁹ also sought that the area occupied by the EIC be returned to an Open Space Activity Area classification.
- 226. A very wide mix of commercial and accommodation uses would be permitted within the EIC Activity Area including an unlimited amount of small to medium format retail, with buildings up to 15m in height and site coverage up to 70%, albeit with controlled activity status with respect to design elements.
- 227. In its memorandum filed on 15 December 2016, Jacks Point Entities advised that they no longer wished to pursue the EIC, and sought its replacement by a Residential/Education Activity Area, to be classified Residential Henley Downs State Highway (R (HD SH) 3). At the hearings, the 'education' component was also withdrawn. The replacement activity area sought is broadly similar to the other Hanley Downs residential activity areas (owned by RCL), providing for a mix of low and MDR housing. We consider it would be entirely logical for the area occupied by the EIC to form part of the Residential Hanley Downs State Highway (R(HD SH)3) Activity Area. The fundamental difficulty with this, is that such an amendment appears to be clearly out of scope in terms of the submissions before us. Certainly, the EIC activity area makes only very limited provision for residential development.
- 228. Accordingly, we recommend that the EIC activity area be deleted from the Structure Plan as notified, along with the removal of the associated rules, and that the area be classified as Open Space Landscape (OSL) Activity Area, and the submission in opposition allowed. We make no further recommendation at this stage, except the observation that this land, and potentially land further to the north, appear to be suitable for eventual residential development.

¹⁹⁶ Submission 342 opposed by FS1275

¹⁹⁷ Submission 601

¹⁹⁸ Submission 605

¹⁹⁹ Submission 540

11. ISSUE 5 – INFRASTRUCTURE, SERVICING AND ROADING

- 229. Ten submissions²⁰⁰ sought that Council address the financial burden of Jacks Point residents providing funding for infrastructure for the Hanley Downs and Homestead Bay access and the trail networks. This was supported by JPR, and four other further submitters²⁰¹ and opposed by Jacks Point Entities²⁰².
- 230. Financing arrangements for the provision of infrastructure and recreation facilities in terms of Council funding is a matter outside the scope of the District Plan, and is instead a matter to be resolved through the Council's Annual Plan process. For this reason, we recommend that the submissions be rejected.
- 231. RCL²⁰³, opposed by various submitters including NZTA²⁰⁴, sought that notified Rules 41.5.3, 41.5.6, 41.7 (the Structure Plan), and Rule 27.8.9 (subdivision) be amended to enable access to State Highway access via Lot 3 DP 475609 (as shown on the plan below). Access through this new entrance point has been sought in addition to, or instead of, the Woolshed Road intersection that was agreed to under Plan Change 44 and as shown in the Structure Plan notified with the PDP. RCL also sought that the rules provide sufficient flexibility to enable the final location of the access point to be moved 120m in either direction; and that resource consents that utilise an access in this location be processed with the same activity status as development that is accessed via Woolshed Road.
- 232. The PDP as notified contained two rules in Chapter 41 relating to access to the State Highway, Rules 41.5.6.1 and 41.5.6.2. The first rule restricted access to the Jacks Point Zone to Maori Jack Road and Woolshed Road. The second required that no more than 500 residential units be built within the Residential Hanley Downs Activity Areas without an upgraded Woolshed Road intersection being completed and available for use.
- 233. With respect to access from State Highway 6, the PDP as notified, and these rules specifically, have been overtaken by events.

²⁰⁰ Submissions 131, 246, 259, 284, 316, 547, 576, 582, 645 and 647

²⁰¹ FS1277, FS1283, FS1108, FS1096

²⁰² FS1275

²⁰³ Submission 855

^{204 719.}



Source: Submission 855

- 234. This new access onto the State Highway and the design of the intersection and collector road serving the subdivision being developed by RCL has now been approved via RM160562 and NZTA has provided its 'affected party approval' for the proposed access onto the State Highway with a new intersection designed to its satisfaction. This consent was granted in the context of the 109 new residential lots consented by RM160562 forming the first stage of the Hanley Downs residential component of the Jacks Point Zone. At the time of the hearing, the development of this new access point was imminent, and development of the subdivision was well underway.
- 235. The position now is that the Jacks Point Zone is served through the existing access point through Maori Jacks Road; and will be soon by the new access point approved under RM160562, leaving only the northernmost Woolshed Road connection to the State Highway to be eventually developed to an upgraded design.
- 236. Woolshed Road is a historic unsealed 'farm' road which connects with the State Highway at an oblique angle and would be completely unsuitable and unsafe in its current form as a third access point to the Jacks Point Zone. However, in response to a question from the Panel, Mr MacColl, on behalf of NZTA, confirmed that works required to upgrade the intersection would require consent from NZTA (and would partly take place on NZTA land) so there was no prospect of permitted development taking place with the current unsatisfactory intersection.
- 237. We recommend that the access point consented through RM160562 be incorporated into the Structure Plan. It is further recommended that Rules 41.5.6.1 and 41.5.6.2 be re-drafted

basically as proposed by Ms Jones, but with some amendments to provide greater certainty. These rules will regulate and confirm those points from which access into the Jacks Point Zone is available from State Highway 6; and the circumstances under which access to the Zone is available from Woolshed Road.

- 238. It is recommended that these two rules (renumbered 41.5.5.3 and 41.5.5.4) read as follows:
 - 41.5.5.3 Access from State Highway 6 shall only be at the intersections at Maori Jack Road and Woolshed Road and in a third location as approved by RM160562 as shown on the Structure Plan for Jacks Point.
 - 41.5.5.4 No additional allotments in the Jacks Point Zone created after 30 June 2017 shall have access to the Jacks Point Zone through the intersection with Woolshed Road until an amended design for that road intersection with State Highway 6 has been designed, upgraded, completed and available for use to the satisfaction of the NZTA, except as provided for through the approval of a Traffic Management Plan by the New Zealand Transport Agency (refer Advisory Note below).
- 239. It is proposed that non-compliance with the rules be a restricted discretionary activity, and that discretion be restricted to the safe and efficient functioning of State Highway 6 and the road network. The advice notes following these rules would read as follows:

Advice Notes:

- a. A Traffic Management Plan is required to be submitted to the New Zealand Transport Agency from any person/s using Woolshed Road in relation to construction within the Jacks Point Resort Zone
- b. the upgrade of the intersection of Woolshed Road and State Highway 6 will require approval from the New Zealand Transport Agency.
- 240. NZTA originally sought that a threshold of 300 residential units, or no more than 2400 vehicle movements per day, be used as a 'trigger point' for upgrading the Woolshed Road/State Highway 6 intersection. Ms Jones had recommended that the words ".....the scale of use of the Woolshed Road access shall not increase...." as a trigger point. There is no ideal trigger point that provides complete certainty for the operation of this rule, but we have chosen wording for Rule 41.5.5.4 which is linked to any additional allotments being created which are reliant on access to Woolshed Road beyond a specific date of 30 June 2016. This is considered to be entirely realistic given the availability of the new access point to the RCL subdivision approved under RM 160562. Our proposed wording is very similar to that proposed by Ms Jones, which Mr MacColl considered was appropriate to meet NZTA's concerns²⁰⁵.
- 241. Ms Jones report made reference to a request by NZTA that existing crossing points CP60, CP62 and CP63 be permanently and physically closed when the Woolshed Road intersection upgrade is completed. The closure of licenced crossing points falls entirely within the powers of the NZTA, and we do not consider it is necessary to make reference to it in the rules under Chapter 41.

²⁰⁵ A MacColl, EiC, paragraph 28 (last paragraph, p7)

- 242. We recommend that the submission of RCL be accepted. Conversely, we recommend that the submissions of NZTA and the further submitters in opposition be rejected, albeit that this is unlikely to be of any concern to these submitters given the changed circumstances since the PDP was notified and submissions lodged.
- 243. In the meantime, Woolshed Road and its connection with State Highway 6 should continue to be shown on the Structure Plan, as a third access point to the Jacks Point Zone.
- 244. Scope Resources Ltd & Southern Beaver Ltd²⁰⁶ sought that Rule 41.5.6.2 be amended to read:

In advance of 224 (c) being issued for any residential development in the R(HD) Residential Activity Areas a roundabout intersection constructed to New Zealand Transport Agency standards and available for public use should be constructed at Woolshed Road. This roundabout should enable access for land to the east.

- 245. Scope Resources Ltd and Southern Beaver Ltd own land on the opposite side of State Highway 6 to the Jacks Point Zone, with an access 230m to the north of the Woolshed Road intersection. The site is used for industrial activities, and the submitters are concerned about traffic effects on these activities potentially arising from the use of Woolshed Road. We note that the owners of that land have sought, through the PDP submission process, and industrial zoning for their land. While the original proposal involved an entry to that land directly opposite Woolshed Road, the modified proposal which the Stream 13 Hearing Panel is recommending be accepted, has deleted that access point to SH6.
- 246. Mr Nicholas Geddes presented planning evidence on behalf of the submitters, and stated that the submitter would be satisfied with a condition such as that originally suggested by Ms Jones, which is very similar to that outlined in our recommendations for Rule 41.5.5.4 above²⁰⁷.
- 247. The Jardine Family Trust and Remarkables Station Limited²⁰⁸ sought deletion of notified Rule 41.5.6.1 or that it specifically provide for new accesses to be created within Lot 8 DP 443832. This submission was in relation to a request that the Jacks Point Zone be extended to the south. As the Stream 13 Hearing Panel, which heard that request, is recommending rejection of the zoning request, we recommend rejection of this submission.
- 248. NZTA²⁰⁹ sought that notified Rule 41.6.2, exempting the NZTA from the non-notification rule, be retained. As notified Rule 41.6.2 read as follows:
 - 41.6.2 Any application for resource consent for the following restricted discretionary activities shall be considered without public notification but notice shall be served on those persons considered to be adversely affected if the written approval has not been obtained:
 - 41.6.2.5 Access to the State Highway, only in respect of the New Zealand Transport Agency"

²⁰⁶ Submission 342

. . .

²⁰⁸ Submission 715

²⁰⁷ N Geddes, EiC, paragraph 22

²⁰⁹ Submission 719

249. We were informed²¹⁰ that a rule of this nature was *ultra vires* and it was recommended it be amended in the same manner proposed for the hearing on the Queenstown Town Centre chapter. This would have the effect of enabling NZTA to be considered affected where appropriate, but would avoid problems with *vires*. Mr MacColl on behalf of NZTA accepted Ms Jones recommendation. We recommend that Rule 41.6.2.5, now renumbered as 41.6.2.4, be amended by the deletion of the words "*only in respect of the New Zealand Transport Agency*" and that this part of the NZTA submission be rejected.

11.1 The management of traffic effects resulting from the expanded village areas, the education area, and the EIC area.

250. In her report, Ms Jones raised the issue of the potential effects of development on intersections with State Highway 6 that would result from the scale of potential activities that could arise within the Village (V(JP)) and Education (E) activity areas. She went on to suggest that:

The uncertainty of what and how much activity will realistically occur in these areas makes it difficult to accurately predict traffic generation. Therefore, I favour policy and rules in the PDP which, together, acknowledge that traffic generation and the consequent effects of that may constrain the extent and/ or type of development that is able to occur within these activity areas and that Council may impose conditions on consent in order to ensure such effects are able to be managed (or decline building development where necessary).²¹¹

- 251. Ms Jones subsequently recommended that assessment matters for traffic impacts be added to rules relating to education and day care facilities, the Village Activity Area, and the Residential (Hanley Downs) Activity Areas.
- 252. In considering this matter, we entertain considerable doubts as to whether such assessment would actually be necessary. It would be difficult to determine what conditions if any should be imposed on development which is anticipated by the zoning. The location of and design of access points to State Highway 6 has now been well established as discussed above (with Maori Jack Road and a new access point under RM160562). The conditions under which a future third access point through Woolshed Road have also been addressed. Given limitations on the scale of commercial development, and that the extent of future residential units is also well understood, we consider that such conditions are not necessary and therefore do not recommend the changes proposed by Ms Jones.

12. ISSUE 6 – EFFECTS ON LANDSCAPE, VISUAL AMENITY, AND OPEN SPACE VALUES

- 253. JPROA²¹² sought to retain the open space activity areas in accordance with the Structure Plan.
- 254. Clive & Sally Geddes²¹³ and Margaret Joan Williams²¹⁴ sought to amend the Jacks Point Residential neighbourhood and Open Space annotations on the proposed Structure Plan so that the landscape and amenity values and the planned outcomes in the ODP version could continue to be achieved. That was supported by JPR, Christine and Neville Cunningham²¹⁵,

 ²¹⁰ Council legal submissions, right of reply for Hearing Stream 8, 13 December 2016, paragraphs 3.9 – 3.12
 ²¹¹ Section 424 Perpett paragraph 14.15

²¹¹ Section 42A Report, paragraph 14.15

²¹² Submission 765, supported by JPR, opposed by JPRG, FS1346, FS1108, FS1283

²¹³ Submission 540

²¹⁴ Submission 605

²¹⁵ FS1108

JPROA²¹⁶ and MJ and RB Williams and Richard Brabant²¹⁷, and opposed by Jacks Point Entities²¹⁸.

- 255. In the ODP, there are three structure plans affecting the Jacks Point Zone, one relating to the 'original' Jacks Point development, one to Hanley Downs, and one to Homestead Bay (refer plan in paragraph 4.4 of these recommendations). Within the Jacks Point component, there was a Golf Course and Open Space (G) Activity Area which included and surrounded a number of Tablelands Homesites, Wetlands, and two Lodge Activity areas. This Open Space(G) Activity Area also extended along the State Highway 6 frontage and much of the western part of the Jacks Point component of the overall Jacks Point Zone. Adjacent to, and between the 'pods' of the Jacks Point Residential Activity Areas, provision was made for a Golf Course, Open Space and Recreational Facilities (G/F) Activity Area.
- 256. In the case of the Hanley Downs component of the Jacks Point Zone as notified, there was a northwards extension of the Golf Course and Open Space (G) Activity Area, while a very large area was taken up by an Open Space (O/S) Activity Area which includes the southern face of Peninsula Hill. Large parts of these activity areas were overlain by 'landscape protection areas' (LPA's) identified on the Structure Plan. Both of these activity areas also contain small pods classified as homesites or wetland. The residential 'pods' in Hanley Downs were separated by an Open Space and Passive Recreation (O/P) Activity Area. We are not surprised that under the PDP, some rationalisation of three separate components of the Jacks Point Zone Structure Plan has taken place whereby they have been combined, and the areas set aside for golf, open space, and recreation have also been simplified.
- 257. As a first overarching point, we consider the current provisions in the ODP (notably the activity areas in the Structure Plan) are uncoordinated and incoherent. Furthermore, the differentiation between some activity areas appears to be based on boundaries which are largely unrelated to topography or other features.
- 258. Earlier in these recommendations we made reference to Plan Change 44, upon which decisions were issued following the notification of the PDP. As notified, the PDP included two new activity areas, classified as Farm/Preserve ((FP)1) and ((FP)2), carried over from Plan Change 44, whereas in the Commissioners' decisions on Plan Change 44, those proposed activity areas were rejected.
- 259. As was the case with the EIC Activity Area discussed earlier in these recommendations, the Memorandum of Counsel on behalf of the Jacks Point Entities stated that they no longer wished to pursue the two Farm Preserve Activity Areas ²¹⁹. The Farm Preserve Activity Areas provided for a range of activities including "...... residential and visitor accommodation activities".²²⁰ Farm buildings and residential buildings were listed as controlled and restricted discretionary activities respectively²²¹. There were, however, no restrictions on the density of such development.

- ²¹⁷ FS1283
- ²¹⁸ FS1275
- ²¹⁹ C Ferguson, EiC, paragraph 11.7.
- ²²⁰ PDP, Rule 41.4.9.8
- ²²¹ Ibid Rules 41.4.3.2 and 41.4.3.3

²¹⁶ FS1277

- 260. Accordingly, and recognising that their removal to a large extent satisfies submissions in opposition, it is not necessary for us to discuss these activity areas any further, except to note that it was agreed that they would be replaced by the Open Space Landscape Protection/Farming (OSL) and Open Space Golf (OSG) Activity Areas. Given the absence of any specified limits on the density of development in the Farm Preserve Activity Areas, we considered that the replacement of these activity areas with open space activity areas, and a specified number of homesites (Homesite (HS) Activity Area) was within scope as falling between submissions seeking reversion to the provisions of the ODP and the plan provisions as notified. We note that Ms Jones' section 32AA report made reference to up to 60 dwellings being possible under the FP1, FP2 and R(HD)G Activity Areas originally proposed²²². The Golf Course, Open Space and Recreational Facilities (G/F) Activity Area and the Open Space and Passive Recreation (O/P) Activity Area in the ODP have been replaced by the Open Space Residential Amenity (OSA) Activity Area under the PDP.
- 261. Accordingly, it is recommended that those parts of the submissions by JPROA and JPR be rejected (albeit that they are now overtaken by events), and the further submissions in opposition be accepted. The submissions by Clive & Sally Geddes and Margaret Joan Williams and the further submissions in support are recommended to be accepted, and that of JPROA and the further submissions in opposition rejected.
- 262. Dr Read's evidence discussed the change from O/P and part of the G/F Activity Areas in the ODP, to the OSA Activity Area in the PDP. She concluded that the provisions would have a similar level of effect on the environment and the supported the change in activity area classification. We agree with her conclusions and support her contention that it is appropriate and positive that the rules provide for facilities such as playgrounds, toilets, etc. as permitted activities.
- 263. RCL²²³ sought changes to the Structure Plan and notified Rule 41.5.3.3, and its relationship to an 'indicative' open space following the line of a watercourse through Hanley Downs as shown on the Structure Plan.
- 264. The submission from RCL requested that Rule 41.5.3.3 be deleted, as the open space 'areas' had been more accurately determined as shown in their submission, thus making the rule unnecessary. Unlike the Jacks Point Residential Activity Areas, those in Hanley Downs are not in the form of pods separated by open space, but rather directly adjoin each other in order to achieve greater efficiency in land use. The difficulty in identifying an open space area following a small watercourse, well ahead of the subdivision stage, is how to identify it on the structure plan with sufficient certainty as to location and width.

12.1 The OSA Activity Area through Hanley Downs

265. The indicative OSA activity area was shown as extending along the watercourse which bisects the R(HD)–A, R(HD)–C, and R(HD)–D Activity Areas towards the northern end of the Jacks Point Zone. Rather than rely on a somewhat ambiguous 'indicative' plan provision, we agree with Ms Jones that the wording of the rule and the Structure Plan be amended to make it clear that the boundaries of the Open Space activity areas can be moved by +/- 20 m). This is recommended to be incorporated into renumbered Rule 41.5.4.1, and the corridor is recommended to retain an OSA activity area classification. While less than ideal, given the

²²² Ms Jones s32AA, p2.

²²³ Submission 632, opposed by JPR, FS1277, FS1283

scale of the Structure Plan, and to allow sufficient flexibility for future subdivision (which fixes boundaries precisely) this amended rule is considered a pragmatic approach which offers greater certainty than the current provisions in the PDP. We recommend that this part of the submission of RCL be accepted in part by making the amendments outlined above.

12.2 The Open Space Activity Areas and Homesites

- 266. There were a group of submissions concerning activities and building scale in the Open Space Activity Areas, including the proposed additional Homesites 37 – 58, and the appropriate scale of farm buildings. Given the contiguous nature of this area, and the internal 'pods' containing the homesites, it is logical that these matters be assessed together.
- 267. JPL and the Westenberg Family Trust²²⁴ sought that Rule 41.4.9 (Structure Plan) retain the protection of the golf course and open space area from residential or commercial subdivision and development by reinstating the descriptions of the Golf Course and Open Space (G) and Golf Course, Open Space and Recreational Facilities (G/F) Activity Areas of the ODP in the PDP.
- 268. JPROA²²⁵ supported the identification of landscape protection areas with high levels of control in relation to views from the State Highway and Lake Wakatipu, and the intended uses and management of open space areas.
- 269. Four submissions²²⁶ sought the reinstatement of the ODP provisions/ Structure Plan in relation to the Open Space provisions to ensure the outcomes as sought by the ODP were realised. These were supported by the JPR and opposed by the Jacks Point Entities²²⁷.
- 270. Alexander Schrantz²²⁸ sought that the LPA's in the ODP Open Space and Landscape Protection Activity Areas not be changed and sought removal of the Farm Preserve (FP) Activity Areas.
- 271. The JPROA and Westenberg Family Trust²²⁹ sought that Rule 41.4.9 retain the protection of the farm preserve area from residential or commercial subdivision and development. This was supported by the JPR, Christine and Neville Cunningham²³⁰, and Peter & Carol Haythornthwaite²³¹ and opposed by the Jacks Point Entities²³².
- 272. Fiordland Tablelands Limited²³³ ("FTL") sought that no decision be made in regards to FP-1 until the boundaries had been clarified. This submission related to an area owned by FTL adjacent to Homesite 29, and the submitter's concern that its lot had been partially reclassified as Farm Preserve (FP)1. However, at the hearing Jacks Point Entities no longer supported the FP areas, as advised in the Memorandum from their Counsel on 15 December 2016. At the hearing, our attention was drawn to an email from Clive Geddes (Director of FTL) dated 20 January 2017, advising that they were withdrawing the FTL submission.
- ²²⁴ Submission 787, supported by JPR, FS1108, FS1096, opposed by FS1275
- ²²⁵ Submission 765, supported by JPR, opposed by JPRG, FS1108, FS1346, FS1283
- ²²⁶ Submissions 540,601, 605 and 765

- ²²⁸ Submission 195, supported by JPR, FS1108, FS1116, FS1128. FS1283, opposed by FS1275, FS1277
- ²²⁹ Submission 787
- ²³⁰ FS1108
- ²³¹ FS1096
- ²³² FS1275
- ²³³ Submission 770, opposed by FS1275

²²⁷ FS1275

- 273. Although the Farm Preserve (FP1) and (FP2) Activity Areas are no longer being supported by the Jacks Point Entities, some explanation is necessary as they have influenced subsequent proposals affecting the area covered by these activity areas. Activity Area FP1 was a smaller area of land located on the northern slopes of the ridge between Jacks Point Hill and Peninsula Hill and overlooking Hanley Downs. Activity Area FP2 was a much larger area at the northern end of the Jacks Point Zone mainly occupying the southern slopes of Peninsula Hill between the proposed Hanley Downs subdivision and the edge of Lake Wakatipu. The majority of this is classified as outstanding natural landscape (ONL), except for a largely flat area at the western end adjacent to State Highway 6.
- 274. In response to submissions, Jacks Point Entities stated they would support replacing Farm Preserve Activity Area (FP1) with an Open Space Golf (OSG) Activity Area, and FP2 with an Open Space Landscape (OSL) Activity Area. At the hearing they also put forward an alternative proposal for the establishment of a further 20 "homesites" (classified Homesite (HS) Activity Area) within the wider OSG activity area similar in concept to the 36 homesites already provided for under the ODP on the upper and western slopes of the ridge between Jacks Point Hill and Peninsula Hill. A number of dwellings had already been established on these existing homesites at the time of our site visit. Effectively, the proposal put forward at the hearing amounted to the physical identification of a specified number of identified homesites instead of the Farm Preserve Activity Areas which provided for the establishment of farm buildings and residential dwellings (with no specified upper limit on numbers).
- 275. These existing and proposed homesites would collectively form part of an extended group of homesites within the Homesite (HS) Activity 'Area'. However part of the ONL also extends into the OSG Activity Area, which included (fully or in part) Homesites 36, 37, 39 and 40. Dwellings on these homesites were a controlled activity under the ODP but proposed to be a permitted activity under the PDP.
- 276. We observe at this stage our understanding that the preparation of Chapter 41 was in large part undertaken by Jacks Point Entities at the request of the Council. Whatever the merits of this, given JPE's role in the establishment of the community at Jacks Point, the planning framework has been constantly evolving in a manner that makes it quite difficult to comprehend, particularly for lay submitters. It is challenging to determine and compare the environmental effects of successive scenarios for managing land within the zone under the operative plan, under Plan Change 44, as notified in the PDP, as promoted through submissions, and then through evidence at the hearing.
- 277. The basis for selecting these 20 additional homesites $(HS_{37} HS_{56})$ was the Jacks Point Entities' identification of sites within the wider landscape where they contended that any future dwellings would be at least partially screened, or able to be absorbed, into the wider landscape.
- 278. Discussions subsequently took place during the hearing between Dr Read and the landscape architect engaged by Jacks Point Entities (Ms Pflüger) whereby with some further changes and amendments to the siting of some of these homesites, it was agreed between them that the additional homesites, concentrated near the lower slopes of the ridge, particularly adjacent to and north of the 'Wetland Activity Area' would be acceptable in landscape terms.
- 279. Within the homesites, Jacks Point Entities proposed one residential unit per homesite, but also sought to enable visitor accommodation, an activity not provided for under the ODP. Other

proposed controls included a height limit of 5m above existing ground level (based on site-specific data and limits on earthworks and fencing); a building footprint of no more than 1000 m²; and for native revegetation of 3000 m² or 20% of the area of each home site²³⁴. Dwellings and visitor accommodation would be a permitted activity, but subject to covenants and the application of the design panel requirements applicable in the Jacks Point Residential Activity Areas.

- 280. In response to this, Ms Jones was of the view, "that these areas are too sensitive and the risks too great to rely wholly on the land covenants to ensure appropriate design and landscape treatment"²³⁵. Returning to the matter of activity status, she recommended that in response to the submissions of the Jacks Point Landowners, Sally and Clive Geddes²³⁶, Margaret Joan Williams²³⁷, and Tim and Paula Williams²³⁸, that controlled activity status for building within the homesites should be maintained as in the ODP.
- 281. In addition to these 20 new homesites, Jacks Point Entities also proposed two additional and rather isolated homesites within the former FP2 Activity Area, now proposed to be classified as OSL. These two homesites (HS₅₇ and HS₅₈) were situated within an area identified as part of an Outstanding Natural Landscape (ONL). This is the most undeveloped part of the Jacks Point Zone, located in its far north-western corner. The basis for the selection of these two homesites was explained by Ms Pflüger, who stated that they were located within two 'folds' in the southern slopes of Peninsula Hill, such that they would not be visible from the urban area of Jacks Point, or from Lake Wakatipu, except from distant perspectives.
- 282. Ms Pflüger emphasised that the basis of site identification was the Coneburn Study 2015, a refined version of the earlier Coneburn study undertaken in 2002 which had identified the capacity of land within the Jacks Point Zone to absorb change.
- 283. We heard from Mr Alexander Schrantz, who purchased HS35 in 2012. He claimed that the current extension to provide for additional homesites was contrary to earlier undertakings and criticised the Jacks Point Entities approach that further homesites could be justified on the basis of a subsequent 'refinement' of the Coneburn study. He also noted that the Commissioner Panel which had heard submissions on PC44 had also rejected further housing on the 'Tablelands'.
- 284. Specifically, he stated that HS37, 38, 39 and 57 were located on the existing Preserve and lots 34 and 36 were subject to a Council covenant disallowing further subdivision²³⁹. He was particularly aggrieved by Jacks Point Entities' proposal to provide for visitor accommodation as a permitted activity on the homesites.
- 285. We are of the view that there was some force in Mr Schrantz's concerns. We consider that the proposal to establish proposed homesites 57 and 58 within an area classified as ONL to be inappropriate and inconsistent with the Strategic Objectives and Policies in Chapters 3 and 6. Furthermore, we are concerned with a number of other homesites within or straddling the border of the ONL between the OSD and OSL activity areas, particularly Homesites 36, 37, 39

²³⁸ Submission 601

²³⁴ C Ferguson, EiC, paragraph 4.36

²³⁵ Section 42A Report, paragraph 15.39

²³⁶ Submission 540

²³⁷ Submission 605

A Schrantz, EiC, paragraph 4.4

and 40. Homesite 36 existed under the ODP, but appears to have been moved further north to a position on or near the boundary of the ONL. Given the landscape classification of the land surrounding HS57 and HS58, and the potential visual sensitivity of other homesites adjacent to the boundary of the ONL, we are conscious of the fact that we did not have photographic simulations or detailed assessments of each of the sites concerned, which would certainly be required in the case of a resource consent application in such a sensitive landscape.

- 286. We are satisfied that the reclassification of FP1 and FP2 as a mixture of OSD and OSL Activity Areas is appropriate. We are aware that discussions between Dr Read and Ms Pflüger at the time of the hearings had apparently concluded that the selected house sites (except HS57 and HS58) were acceptable in landscape terms. While we agree that a number of the other homesites located in 'hollows' in the Tablelands Landscape Protection Area west of Hanley Downs would be acceptable, we are not satisfied that there was sufficient evidence to justify the proposed (re) location of HS36, or the location of Homesites 37, 39, and 40, and particularly Homesites 57 and 58. We also note that Dr Read and Ms Pflüger did not have the benefit of assessing the location of the additional homesites within the context of the recommended objectives and policies in Chapters 3 and 6. In our view, the location of Homesites 37, 39, 40, 57 and 58 would be inconsistent with those objectives and policies. We observe that considerably more evidence in the form of a landscape assessment would be required if these 'frontier ONL' sites were to be established.
- 287. For the purpose of providing for further assessment of dwellings or visitor accommodation on proposed HS57 and H58, Jacks Point Entities proposed that the erection of a dwelling on these sites be a discretionary activity which could if necessary be declined. Given the practical difficulties with such an approach in an activity area providing specifically for a dwelling, Mr Ferguson ultimately proposed that visitor accommodation be a restricted discretionary activity on HS37 56, and residential dwellings a restricted discretionary activity on HS57.
- 288. We experienced considerable difficulty during our site visit in locating HS57 and particularly HS58. Given these are located within the ONL (outstanding natural landscape), we consider there is a greater burden of evidence required of Jacks Point Entities to support a case that these are appropriate locations. Under the scenario of a resource consent application, this would include a detailed site assessment, visual perspectives, and information on the extent to which alternative sitings had been considered. There was no information to establish where access to the sites would be provided from, except that in the case of Homesite 58 that this would be a lengthy vehicle track from the northern end of Hanley Downs following the 'fold' in the landscape on the southern side of Peninsula Hill.
- 289. We also concur with the submission of Mr Schrantz with respect to providing for visitor accommodation within homesites. There was no provision for visitor accommodation under the ODP within homesites²⁴⁰, and Ms Jones pointed out that the definition of visitor accommodation in the PDP includes motels and hotels. We consider this significantly increases the potential to maximise building scale, would provide a pretext for expanded or similar developments, and also has the potential to generate significantly more intensive activity than a single homesite. It also renders the term 'homesites' rather misleading. Accordingly, we recommend that provision for visitor accommodation within homesites be rejected.

- 290. We are aware that it is undesirable to simply defer matters arising through a plan review to a subsequent resource consent process, but given the sensitivity of this landscape, and the lack of any detailed analysis, we have concluded that homesites 36, 37, 39, 40, 57, and 58 should not be included and should not be classified as being part of the Homesite (HS) Activity Area in the PDP. We acknowledge that in this case we are dealing with a plan review, such that 'precedent' is not strictly an issue. We are, however, concerned that if homesites are identified on this basis as being satisfactory within ONL's, this could potentially compromise the future administration of the PDP.
- 291. We briefly digress to note that the incorporation of this area within the proposed Urban Growth boundary for the Queenstown urban area is also inappropriate, but following further enquiries we find there is no scope to address this matter. We recommend the Council institute a variation to adjust the UGBs so they only enclose the urban portions of the Jacks Point Zone. In our view the area of outstanding natural landscape should be outside the UGB.
- 292. With respect to the other proposed homesites, while these are also in a sensitive environment, their siting is such that they are within the capacity of the Tablelands Landscape Protection Area to absorb this additional development. They are also located in such a position as to complement the approved homesites on the top of the ridge line.
- 293. Turning to the status of dwellings within homesites, Mr Ferguson proposed that a residential unit on a homesite be a permitted activity, provided the building platform did not exceed 1000 m² in area, whereas the Council favoured controlled activity status. Given the generous size of the building footprint, and the sensitivity of the surrounding Open Space Golf (OSG) Activity Area, we favour controlled activity status as is currently the case under the ODP241. We consider this to be quite distinguishable from the proposal to remove controlled activity status for dwellings in the Jacks Point Residential Activity Areas, which are essentially urban residential areas in character.
- 294. This brings us to the issue of plan quality. We found that the plans identifying the homesites, owing to their scale, to be woefully inadequate. We have concluded that it is necessary to produce an additional insert plan to accompany the structure plan, showing the homesites (collectively the Homesites (HS) Activity Area) at a larger scale.
- 295. Based on the above recommendations, we recommend that the submissions of JPL and the Westenberg Family Trust²⁴² and the submissions in support by JPR, Christine and Neville Cunningham²⁴³, and Peter & Carol Haythornthwaite²⁴⁴ seeking the protection of the golf course and open space area from residential or commercial subdivision and development be accepted in part to the extent of the recommended removal of the Farm Preserve (FP) Activity Areas, and that of the Jacks Point Entities²⁴⁵ also accepted in part to the extent that the homesites (with the exception of six) be recommended for approval.

Rule 12.2.3.2,vii (d) Buildings

²⁴² Submission 787

²⁴³ FS1108

²⁴⁴ FS1096

²⁴⁵ FS1275

- 296. It is recommended that the submission of JPROA²⁴⁶ supporting the identification of landscape protection areas with high levels of control in relation to views from the State Highway and Lake Wakatipu, and supported by JPR be accepted, and those in opposition by Christine and Neville Cunningham, Vivo Capital Limited, Jacks Point Residents Group and MJ and RB Williams and Richard Brabant be rejected.
- 297. It is recommended that the submission by JPROA supporting the intended uses and management of the open space areas, supported by the JPR and opposed by Christine and Neville Cunningham²⁴⁷, Vivo Capital Limited²⁴⁸, JPRG and MJ and RB Williams and Richard Brabant²⁴⁹ be accepted in part. These recommendations are on the basis of the recommended removal of the Farm Preserve (FP) Activity Areas, and that of the Jacks Point Entities²⁵⁰ also be accepted in part to the extent that the homesites (with the exception of six) be recommended for approval.
- 298. It is recommended that the submissions by Clive and Sally Geddes²⁵¹, Margaret Joan Williams²⁵², JPROA²⁵³ and Tim & Paula Williams²⁵⁴ which sought the reinstatement of the ODP provisions/ Structure Plan be accepted in part, along with the further submission in support by supported by the JPR. It is recommended that the further submission in opposition by the Jacks Point Entities²⁵⁵ be rejected. These recommendations are on the basis that the Open Space Golf (OSG) and the Open Space Landscape (OSL) Activity Areas are recommended for adoption in substitution of the FP1 and FP2 Activity Areas notified with the PDP.
- 299. It is recommended that the submission by Alexander Schrantz²⁵⁶ which sought that the ODP Open Space and Landscape Protection Areas not be changed, and the removal of the Farm Preserve Activity Areas, supported by Christine and Neville Cunningham²⁵⁷, Stephen and Karen Pearson²⁵⁸, Wei Heng Fong²⁵⁹, JPROA²⁶⁰, MJ and RB Williams and Richard Brabant²⁶¹, JPR be accepted in part and the further submission in opposition by the Jacks Point Entities²⁶² be rejected.
- 300. We recommend that the submissions of A and J Schrantz be accepted and the Jacks Point Entities be accepted in part to the extent that Homesites 38 and 41 56 are recommended to be approved, and relocated Homesite 36 and proposed Homesites 37, 39, 40, 57 and 58 are rejected.

246	Submission 765
247	FS1108
248	FS1346
249	FS1283
250	FS1275
251	Submission 540
252	Submission 605
253	Submission 765
254	Submission 601
255	FS1275
256	Submission 195
257	FS1108
258	FS1116
259	FS1128
260	FS1277
261	FS1283
262	FS1275

12.3 The Proposed Hanley Downs Residential R(HD)–F and R(HD)–F Activity Areas

- 301. The Residential Hanley Downs (R(HD)–F) and (R(HD)–G) Activity Areas, adjacent to the eastern edge of the Farm Preserve (FP) Activity Areas FP1 and FP2, were notified in the PDP as low-density residential areas forming a 'transition' between the Hanley Downs Residential Activity Areas to the east, and FP1 to the west. We are recommending FP1 and FP2 be predominantly replaced by an Open Space Golf (OSG) Activity Area with respect to the former, and Open Space Landscape (OSL) Activity Area with respect to the latter, containing internal 'pods' containing homesites 38 and 41-56, and classified as components of the Homesite (HS) Activity Area, as discussed above in our recommendations.
- 302. Submissions on these activity areas fell under the general ambit of those submissions seeking reversion to the provisions under the ODP. The submissions of Clive & Sally Geddes²⁶³ and Margaret Joan Williams²⁶⁴ sought to amend *'the Jacks Point Residential neighbourhood and Open Space annotations on the proposed Structure Plan so that the landscape and amenity values and the planned outcomes in the ODP version can continue to be achieved' and were supported in further submissions by JPR, Christine and Neville Cunningham²⁶⁵, JPROA²⁶⁶ and MJ and RB Williams and Richard Brabant²⁶⁷.*
- 303. Initially, the officer's report recommended that the proposed residential 'capacity' of these transitional areas be reduced in the case of R(HD)–G from 20 to dwellings to 8²⁶⁸. Ms Pflüger (Jacks Point Entities) drew attention to the presence of hummocks and rock outcrops in the area which provided for the visual absorption of house sites, and also proposed that R(HD)–F be split into two parts²⁶⁹. During the course of the hearings, and following further discussions on site, a significant measure of agreement was reached between Dr Read for the Council and Ms Pflüger as to an acceptable framework for development in this area.
- 304. At the northern end, it was suggested that a small portion of the R(HD)–F Activity Area comprising approximately 2.26 ha, be reclassified as R(HD)–FA, allowing a similar density of development to the adjacent Hanley Downs residential activity area which was part of Activity Area R(HD)–D. This would allow for residential densities in the range of 17 to 26 dwellings per hectare. This was considered by the landscape architects to be appropriate given that this area was very similar in nature to the proposed Hanley Downs residential area, rather than the more sensitive landscapes on the lower slopes of the Tablelands Landscape Protection Area. While we agree this would be an entirely sensible outcome, we can find no scope within submissions that would provide for such an amendment to the Structure Plan. Instead, we consider that our scope is limited to including it in the Rural Living (RL) Activity Area, noting that a subsequent variation to the PDP would be appropriate to enable more intensive development.
- 305. We questioned why there was any point maintaining a separate activity area classification for the balance land and the R(HD)-G Activity Area, and Ms Jones recommended they be combined as a "Rural Living (RL)" Activity Area. Accordingly, the larger 6.77 ha residual portion of the

²⁶⁵ FS1108

²⁶⁷ FS1283

²⁶³ Submission 540

²⁶⁴ Submission 605

²⁶⁶ FS1277

²⁶⁸ S42A, paragraph 15.16

²⁶⁹ Y Pflüger paragraph 48

R(HD) - F Activity Area was recommended to be combined with the R(HD)-G Activity Area (4.65 ha), and developed with average lot sizes of approximately 4000 – 5000 m². This would provide about 20 house sites. Both Mr Ferguson and Ms Jones agreed that the appropriate density standard should be two dwellings per hectare, as recommended under renumbered Rule 41.5.1.1. We were persuaded of the merits of this following our site visit, as the area concerned is located on a hillside overlooking the valley below, and is accordingly distinctly different in character. However it appeared to us to be more suitable for low density 'rural residential' than was the case with the visually more sensitive Open Space Golf (OSG) Activity Area above and higher to the west, containing homesites. The configuration of these new Activity Areas are shown on the Structure Plan as amended by our recommendations.

- 306. Mr Ferguson sought that dwellings within this new activity area be permitted subject to compliance with the design panel regime applying in the Jacks Point Residential Activity Areas. Ms Pflüger argued that development on these gentle slopes would be unlikely to have an adverse visual effect given that the foreground will comprise the low to medium density Hanley Downs Residential Activity Areas. She recommended that a building site should be identified at the time of subdivision as a controlled activity to ensure that account is taken of the location of dwellings.
- 307. Ms Jones recommended controlled activity status. We prefer the opinion of Ms Jones, particularly given that this is a more sensitive location²⁷⁰ which is physically quite separated from the existing Jacks Point residential area, and is partly elevated above the residential area to the east, and adjoins the Open Space Golf (OSG) activity area above.

12.4 The open space areas (OSG and OSL) and the landscape protection areas (LPAs)

- 308. Within these activity areas there are three LPA's and under the PDP (notified Rule 41.4.3.4) buildings within these areas are listed as a discretionary activity. The LPA's are as follows:
 - a. *The Lake Shore LPA* comprises an area of the Jacks Point Zone which is to remain rural in character, and which is visible from the surface of Lake Wakatipu;
 - b. *The Peninsula Hill LPA* comprises the area at the northern end of the zone protecting the southern slopes of Peninsula Hill, which is to remain rural in character and;
 - c. *The* Highway *LPA* which comprises a non-continuous strip of land of varying width adjacent to the western side of State Highway 6.
 - d. There is also an additional 'overlay' in the form of the Tablelands Landscape Protection area which occupies the crest of the broad ridge between Jack's Point Hill and Peninsula Hill. This LPA is however, linked to only two rules, one being renumbered Rule 41.5.4.13 (planting) and the other Rule 41.5.4.17 (fencing). It is also linked to Policy 41.2.1.27 as renumbered.
- 309. Under Rule 41.4.3.4 of the PDP as notified, any building within the three LPA's has the status of a discretionary activity. Outside of these landscape protection areas, farm buildings are controlled in the Open Space Landscape (OSL) Activity Area, while buildings for outdoor recreation are a controlled activity in the Open Space Amenity (OSA) Activity Area. Other buildings in the OSA, OSL, and OSG Activity Areas are a Discretionary Activity. Given the different configuration of the activity areas in the ODP, compared to those notified with the PDP and as now proposed through recommendations to remove the Farm Preserve Activity

²⁷⁰ Also refer to evidence of John Te Paa, paragraph 10

Areas, it is challenging to determine the evolving status of activities under the disparate and multi-layered rules framework.

- 310. As noted earlier, a number of Jacks Point residents and submitters sought that the provisions in the PDP revert to those previously contained within the ODP. Given these submissions, we have concluded that there is only limited scope to make any changes to the activity status of buildings in the three open space activity areas (i.e., other than those in Homestead Bay).
- 311. Returning to the rules, JPL and Westenberg Family Trust²⁷¹ also sought that Standard 41.5.12 retains the operative maximum building height of 4m in the G and G/F Activity Areas including land owned by JPROA. In the ODP 'buildings' are a controlled activity²⁷² with non-residential farm buildings being permitted up to a height of 10m²⁷³.
- 312. We are satisfied that the reformatting of the rules to follow the pattern elsewhere in the PDP, in this case by each group of activity areas, will assist in significantly improving understanding of the rules.
- 313. The most challenging issue facing us was the management of buildings within the Open Space Landscape and the Open Space Golf Activity Areas, particularly within the Peninsula Hill and Lake Shore LPA's. These have very sensitive environments within which the erection of structures could result in significant adverse visual effects, both on the wider environment and potentially on residents in parts of the Jacks Point Zone.
- 314. We were somewhat sceptical of the need for any significant building infrastructure for future farming activities, given certain kinds of farming are precluded under the rules. In addition, with the urbanisation of large parts of the zone, there would be limited scope in future for undertaking large-scale or intensive pastoral farming activity which would justify the need for substantial buildings.
- 315. For these reasons, we consider that the height of farm buildings (outside the LPA's), being set at a level of 10m²⁷⁴ in the PDP to be excessive. A building of this height could equate to a three-storey residential building, and would be potentially visible from a wide area. We are also conscious of the need to implement the strategic objectives in Chapter 3 of the PDP relating to landscape (3.2.1.8, 3.2.5.1, 3.2.5.2) and the accompanying strategic policies (3.3.2.3). A reduced height of 4m has been sought in submissions²⁷⁵, which we consider would be appropriate for the likely scale of any new farm buildings that might be needed in the future in the Jacks Point Zone. Accordingly, we recommend that the height of 4m as specified in renumbered Rule 41.5.4.6. This is already the height limitation applicable within the OSA and OSG Activity Areas for other buildings, and for non– farm buildings in the OSL Activity Area. If it transpires that buildings of greater height are required, a resource consent process would be appropriate to the context of the site concerned, and any necessary mitigation measures.

²⁷⁴ Rule 41.5.12.2b

²⁷¹ Submission 787, supported by JPR, FS1108, FS1096, opposed by FS1275

²⁷² Rule 12.2.3.2vii

²⁷³ Rule 12.2.5.2ii (c) (ii)

²⁷⁵ Submission 787 Clause 4.9 (c)

- 316. In response to the submissions from other persons²⁷⁶, we consider it appropriate to strengthen the rules relating to farm buildings in certain parts of the Open Space Activity Areas. There is little scope in the submissions we have reviewed to alter the activity status of farm buildings. Having regard to these factors, and to the amendments to the maximum height allowed for under the rules, we recommend that the submission points be accepted in part.
- 317. Some background is necessary with respect to the framework under the PDP as notified. The plan provisions are made extremely complex by the interlocking relationship between Open Space Activity Areas, and the Landscape Protection Areas which provide an additional overlay.
- 318. In the Peninsula Hill, Lakeshore, and Highway Landscape Protection Areas, all buildings are a discretionary activity²⁷⁷, and these cover a very large part of the Open Space Landscape Activity Area. Farm buildings are a controlled activity under the FP1 and FP2 Activity Areas²⁷⁸, now recommended to be reclassified as the Open Space Landscape Activity Area.
- 319. In the Open Space Residential Activity Area (which generally surrounds the 'pods' of residential activity in the Jacks Point residential activity areas), there is provision for 'recreational amenities', but not explicitly for buildings, which are otherwise a discretionary activity²⁷⁹. We have however accepted that buildings ancillary to recreation can be reasonably interpreted to be anticipated as a permitted activity in this activity area.
- 320. Within the Open Space Landscape Activity Area, farm buildings are permitted except within the Landscape Protection Area overlays, which cover almost the entirety of this Activity Area, and where they revert to discretionary activity status. All other buildings are a discretionary activity²⁸⁰.
- 321. Within the Open Space Golf Activity Area, no building is a permitted except (rather strangely) 'administrative offices'. All other buildings are a discretionary activity²⁸¹. As notified, the PDP has classified land adjacent to the frontage of State Highway 6 as part of the Open Space Golf Activity Area, which seems somewhat incongruous, given that its primary purpose is to act as a visual buffer between the highway and residential development. However there are no submissions which appear to seek that this be changed.
- 322. As noted previously, a number of submitters have sought the substitution of the provisions of the ODP in place of those in the PDP. Under the ODP, farm buildings are a controlled activity in the Jacks Point Zone²⁸².
- 323. In summary we recommend the following with respect to buildings in Open Space Activity Areas:

²⁷⁶ Submissions 195, 540, 605, 342, 601 and those lodged by JPL

²⁷⁷ PDP, Rule 41.4.3.4

²⁷⁸ PDP, Rule 41.4.3.2

²⁷⁹ PDP, Rule 41.4.9.12

²⁸⁰ PDP, Rule 41.4.9.11

²⁸¹ PDP, Rule 41.4.9.10

²⁸² ODP Rule 12.2.3.2vii c.

- a. Provide more explicit policy support recognising the value the open space activity areas provide for the identity, character and amenity of the Jacks Point Zone, and the stringent rules framework within the OSG and OSA Activity Areas (as discussed under Part 8 of these recommendations);
- b. Within the LPA's in Open Space Activity Areas, all buildings should remain fully discretionary as provided for under renumbered Rules 41.4.4.3, 41.4.4.6 and 41.4.4.8;
- c. Outside the LPA's, the status of farm buildings within the Open Space Landscape (OSL) Activity Area is to remain a controlled activity, and all other buildings a discretionary activity (renumbered Rules 41.4.4.6 and 41.4.4.7);
- d. In the Open Space Amenity (OSA) Activity Area, all buildings other than those ancillary to outdoor recreation activity, or within a landscape protection area, shall be a discretionary activity (renumbered Rules 41.4.4.10 and 41.4.4.11);
- e. The Tablelands Landscape Protection Area should be reinstated on the Structure Plan, albeit subject only to two rules. These rules apply to tennis courts and swimming pools within the Lodge Activity Area and are set out under renumbered Rules 41.4.3.3 and 41.4.3.4.
- f. That buildings in the OSG and OSL Activity Areas be limited to 4m in height as sought through the Jacks Point Landowners' submissions, as set out in renumbered Rule 41.5.4.6.
- 324. Under the ODP, Jacks Point Hill was included within the OSG Activity Area and the Open Space (OS) Activity area. Under the PDP as notified, it has been incorporated into the Open Space Landscape (OSL) Activity Area. Jacks Point Hill separates the Tablelands Landscape Protection Area from Homestead Bay, and surrounds a small site identified as the Lodge Activity Area. At first glance, classification as OSL would appear to be a logical outcome given the hill is a prominent feature and an ONL. However, as pointed out in Ms Jones' report, the OSG Activity Area rules limit farming and farm buildings to discretionary activity status, These restrictions sit more comfortably with the landscape character of the hill, upon which development would potentially have a significant visual and environmental impact. Despite its obvious 'recreational title', its incorporation into the OSG activity area is consistent with the protection of its natural and landscape values.
- 325. We are satisfied that changing Jacks Hill back to an OSG Activity Area classification is within the scope of submissions²⁸³. This requires an amendment to the Structure Plan.

12.5 The Wetland Activity Area

- 326. Jacks Point Entities²⁸⁴ sought to amend notified Rule 41.5.19 which stipulates that there shall be no development, landscaping and/or earthworks within 7m of any wetland area identified on the structure plan. The submitter sought exceptions for landscaping, development for pedestrian access, fencing for the control of stock movement, or structures to ensure protection of the Wetland Activity Area.
- 327. We agree with the proposed exceptions, as such activities would be consistent with a discrete and highly restricted activity area such as this one. We also accept, however, Ms Jones' view (supported by Dr Read) that landscaping be restricted to the purpose of ecological restoration or the removal of plant pests, and otherwise remain non-complying. These amendments are contained under renumbered Rule 41.5.4.16 accompanying these recommendations. We

²⁸³ Submissions 765, 540, 605 and 601

²⁸⁴ Submission 762, supported by FS1277, opposed by FS1316

recommend the submission and further submission in support be accepted in part, and the further submission in opposition be rejected.

328. As part of simplifying the structure of the activity areas, the policies and rules, we recommend that the activity area be renamed 'Open Space – Wetland' and its provisions grouped with the other open space activity areas. This reclassification itself has no effect on the rules applicable in this activity area and can be treated as a minor amendment under Clause 16(2) of the First Schedule.

12.6 The Lodge Activity Area (LAA)

- 329. The LAA comprises two irregularly shaped 'pods' on the eastern side of Jacks Point Hill, one larger pod surrounded by land currently within the OSL Activity Area under the PDP, and a smaller pod on the boundary of the OSG Activity Area. Wild Grass Partnership, Wild Grass Investments No 1 Limited & Horizons Investment Trust²⁸⁵ were generally supportive of the provisions as notified in the PDP, but sought further amendments (including to activity status) as follows:
 - a. The addition of two further LAA 'pods' to the west of the existing LAA, of 1.09 and 0.49 ha respectively;
 - b. An additional 'pod' to the east of the existing LAA of 1.80 ha to accommodate a car parking area;
 - c. That the activity status for sale of liquor in the Lodge Activity Area be changed from restricted discretionary to controlled activity status;
 - d. That notified Rule 41.4.9.6 be amended to include residential activities and 'meeting facilities';
 - e. General support for the height of buildings in the Lodge Activity Area, supported by Jacks Point Entities²⁸⁶ and, in relation to the Lodge Activity Area under notified Rule 41.4.9 (Structure Plan), by MJ Williams and Richard Brabant²⁸⁷.
 - f. The deletion of notified earthworks rules 41.5.4.1 and 41.5.4.2 as they relate to the Lodge Activity Area and seek the reinstatement of operative Rule 12.2.3.3 in the ODP, supported by Jacks Point Entities²⁸⁸.
- 330. Mr Scott Freeman presented evidence on behalf of the submitters. We note that at this stage, no development has yet been undertaken within the LAA.
- 331. Turning firstly to the proposed extension of the Lodge Activity Area in terms of further LAA 'pods', Dr Read's evidence for the Council supported the expansion of the LAA with respect to the proposed eastern 1.8 ha pod for the stated purpose of car parking. This was subject to all buildings being restricted discretionary in status with a building setback of 10m from the boundaries of the LAA to provide for suitable mitigation. Mr Freeman considered this would be acceptable, and that the setback area could be productively used for landscaping.
- 332. Dr Read did not support the other two proposed pods on the western side of the Lodge Activity Area on the basis that these were within the ONL, and the development on them would result in adverse effects associated with excavation, built form, and a loss of indigenous vegetation. Added to this would be potential for cumulative adverse effects. Mr Freeman accepted this

69

²⁸⁵ Submission 567
 ²⁸⁶ FS1275

²⁸⁷ FS1283

²⁸⁸ FS1275

conclusion²⁸⁹ and indicated that any further proposals to establish the proposed pods, if any, would be pursued by way of resource consent. Mr Freeman briefly gave evidence relating to earthworks within the activity area, which was also addressed in Ms Jones report. As noted in the introduction to these recommendations, matters relating to earthworks will now be addressed under Stage 2 of the review of the PDP, and submissions relating to earthworks in the Jacks Point Zone will be dealt with under hearings on new Chapter 25 notified as part of Variation 2.

- 333. Turning next to the activity status for buildings within the LAA, as noted above, Rule 41.4.3.1 in the PDP changed the activity status of buildings in the LAA from restricted discretionary to controlled. Ms Jones' report, based on the recommendation of Dr Read²⁹⁰, recommended that restricted discretionary activity status be reinstated. Mr Freeman stated that this would be acceptable²⁹¹, subject to any approval of resource consents for buildings in the LAA being undertaken on a non-notified basis and without affected party's approvals being required, as under the ODP. We recommend that the activity status of tennis courts and outdoor swimming pools within the LAA remain controlled, but default to restricted discretionary activity status depending on whether the colour of the tennis court surface complies with Rule 41.4.3.3, and the type of fencing used. As set out under renumbered Rules 41.4.3.3 – 41.4.3.4, we recommend that applications be processed on a non-notified basis without the need for written approvals from other parties (Rule 41.6.2.5). Our conclusions are based on the need to avoid surfaces or structures which could have an adverse visual impact, and at the same time recognising that landscape assessments for localised development of this nature can be adequately controlled through internal council processes and professional advisors.
- 334. However there is an additional complication with respect to tennis courts and swimming pools. Rule 41.4.4.1 refers to a 'tennis court' within the smaller of the two Lodge Areas and "any outdoor swimming pool located within the Tablelands (except spa pools less than 9 m^2 and located within any Homesite or Lodge activity Area)". It is apparent that notified Rules 41.4.4.1 and 41.4.2 seek that tennis courts and swimming pools require consent within the Tablelands Landscape Protection Area. Such facilities would logically be associated with dwellings, which in turn means they may be contemplated within the homesites, all of which are within the Tablelands Landscape Protection Area. Again, this illustrates the convoluted nature of the rules particularly related to landscape. However, in the absence of submissions seeking otherwise, as a consequential amendment to restructuring the rules into topic areas, we recommend that these rules be incorporated under the Open Space Activity Area rules, as renumbered Rules 44.4.4.18 – 41.4.4.19.
- 335. QLDC²⁹² (383) sought the removal of references to development controls and design guidelines in the PDP. In the case of the Lodge Activity Area, Rule 41.4.3.1 set out matters of control (now discretion) which included consideration of any "design guidelines". We were advised by Ms Jones that the design guidelines within the LAA were non-statutory. Consistent with her recommendations on design guidelines generally, Ms Jones recommended removing the reference to the design guidelines in Rule 41.4.3.1, noting the retention of restricted discretionary activity status for all buildings (with the exception of tennis courts in the smaller LAA) as recommended in the officer's report and accepted by Mr Freeman. This provides

²⁸⁹ S Freeman, EiC, paragraph 13

²⁹⁰ Dr M Read, EiC, paragraph 14.5

²⁹¹ S Freeman, EiC, paragraph 15

²⁹² Submission 383

opportunity for design matters to be assessed, and we recommend that Ms Jones' proposals and the submission on this particular point be accepted.

- 336. Ms Jones added that as pools and tennis courts were a restricted discretionary activity in the ODP, several submissions²⁹³ provided scope to amend the controlled activity rule.
- 337. With regard to the submission that the sale of liquor in the LAA should be made a controlled activity, this was opposed by Ms Jones on the basis that there were no rules governing hours of operation, and controlled activity status would undermine the Council's ability to impose hours beyond those stipulated in the Sale and Supply of Alcohol Act 2012. She also stated that the sale of liquor was a restricted discretionary activity in other areas (including the Village Activity Area), and it would be inappropriate to give the sale of liquor a more liberal activity status then in areas where licensed premises would be expected to locate. This was accepted by Mr Freeman, and this part of the submission is recommended to be rejected.
- 338. Turning to that part of the submission relating to meeting facilities and residential development, Ms Jones opined that these fell within the definition of visitor accommodation so would not require consent. She opposed provision for residential activities on the basis that this would undermine the primary purpose of the Lodge Activity Area in providing specifically for visitor accommodation and was concerned at uncertainties with respect to landscape impacts, expected density outcomes, and land required for curtilage and access. Mr Freeman accepted her conclusions, and commented that any residential development could be pursued through a resource consent process. As no changes are being made to the LAA provisions with respect to meeting facilities in residential accommodation, we recommend that the submission with respect to these matters be rejected.
- 339. There are two final points. Firstly, we note that there was no policy in the PDP as notified directly relating to the LAA. We have addressed this matter earlier in paragraphs 8.35 and 8.36 where the basis for adding such a policy as discussed. This policy is numbered 41.2.1.30 under our recommendations. Secondly, as a result of these recommendations the Lodge Activity Area now contains three components which we consider requiring labelling on the structure plan as L1 to L3, with the latter referring to the small area set aside for car parking as discussed in paragraph 11.81 above.

12.7 The Homestead Bay Activity Areas

- 340. Homestead Bay is the third and southernmost of the three major components of the Jacks Point Zone, as distinct from the activity areas associated with the Jacks Point and Hanley Downs activity areas. At the time of the hearing it was undeveloped. It comprises a roughly crescent shaped area of land south of Jacks Point Hill and adjacent to the bay of the same name on Lake Wakatipu. Proposals to extend this component of the wider Jacks Point development have been addressed separately in the Hearing Stream 13.
- 341. As notified, there were six activity areas, these being:
 - Open Space Horticultural (OSH) restricted to horticultural activities, accessory buildings and 'residential activities';
 - Open Space Foreshore (OSF) restricted to open space and regeneration of indigenous vegetation;
 - Open Space Residential (OSR) restricted to 12 'low-level low-impact' residential units

within a regenerating foreshore environment;

- Farm Buildings and Craft Activity Area (FBA) limited to an existing residence, farm buildings, activities associated with craft and farming activities, farm stay and bed and breakfast operation, and retail sales of goods produced on site;
- Boating Facilities Activity Area (BFA) limited to a double boat ramp, jetty, a weather protection feature/breakwater, a boat shed and associated boat/trailer/car parking area and public facilities.
- Village Homestead Bay V(HB) Activity Area.
- 342. We have recommended that with the exception of the Village Homestead Bay (V(HB) Activity Area, all of the other activity areas in Homestead Bay be reclassified as part of the Open Space Activity Areas, and incorporated with the policies and rules applicable to same. This is for the purpose of simplifying the plan format, not the content or impact of the provisions themselves. As noted previously in Part 4 of these recommendations, the Farm Buildings and Craft Activity Area (FBA) has been recommended for reclassification to the Open Space Residential (OSR) Activity Area under recommendations from separate hearings on mapping changes, and the boundary of other activity areas and Homestead Bay have also been amended as part of those hearings.
- 343. The Jardine Family Trust and Remarkables Station Limited²⁹⁴ sought that the Farm Buildings and Craft Activity Area (FBA) be replaced with the Open Space Foreshore (OSF) Activity Area, and the Open Space Residential (OSR) Activity Area. The submitters also sought the deletion of notified PDP Rule 41.5.2.7, which required that within the OSR Activity Area, at least 50% of any site shall be planted in native vegetation, prior to building. Both these matters have been dealt with through the Hearing Stream on mapping issues.
- 344. Mr Nicholas Geddes presented evidence on behalf of the submitters and began by explaining that Homestead Bay Trustees Limited have purchased part of the land (containing the OSH, OSR, and V(HB) Activity Areas), and therefore have an interest in Submission 715. He added that a significant part of the submissions were now being dealt with through the Hearing Stream on mapping issues.
- 345. In his legal submissions on behalf of the submitters, Mr Phil Page stated that while not opposed to Homestead Bay having a separate zoning, the Jardine's recorded position was that they favoured a single zone (we noted their submissions seeking to extend Homestead Bay adopted a structure plan 'model' similar to that for the Jacks Point Zone). Mr Page went so far as to invite us to issue a separate recommendation, as his clients were anxious not to be involved in any subsequent appeals that might arise involving Jacks Point or Hanley Downs.
- 346. Accordingly, Mr Geddes' evidence was confined to only two matters, the first concerning the wording of Policy 41.2.1.26 concerning the provision of infrastructure. He expressed the view that the developer of the Homestead Bay activity areas may well prefer to provide their own serviced infrastructure independently of the system used to serve Jacks Point, and sought that the policy provide for ensuring *adequate* provision of servicing infrastructure, rather than *integrated* servicing infrastructure.
- 347. We agree that this amendment would be acceptable, on the basis that it is the efficiency of service provision and its effect on the environment which is the critical factors, rather than a

²⁹⁴ Submission 715

necessity to rely on an adjoining system (most likely that of JPROA). Accordingly, in Part 8 of these recommendations, we recommended that renumbered Policies 41.2.1.4 (b) and (c) be amended to ensure efficient provision of infrastructure for sewage disposal, water supply and refuse disposal. We note, however, that integration remains a key consideration with respect to the internal roading network.

- 348. The second matter concerned the coverage restrictions under notified Rule 41.5.15.4²⁹⁵ for the V(HB) Activity Area. This has been dealt with separately under paragraphs 9.43 9.47 above.
- 349. Given the very strong overlap between submissions on the development of activity areas within the Homestead Bay Area of the Jacks Point Zone, and those relating to submissions by the same submitters seeking to extend the zoning, and dealt with in separate hearings, we are limited in the options available to us with respect to matters subject to Chapter 41.
- 350. As part of our recommended restructuring and simplification of the policy and rules format, the various activity areas have for the purposes of these recommendations been grouped under the Open Space group of policies and rules respectively, with the exception of the Homestead Bay Village Activity Area, which remains grouped with the Jacks Point Village and Education Activity areas.

12.8 Public access

- 351. Alexander Schrantz²⁹⁶ opposed the 'public access' shown in the location on the notified PDP Structure Plan, which ran along the northerly boundary of his property, and sought that public access through 'The Preserve' via 'Stragglers Loop' be retained.
- 352. Ms Jones responded by saying that without detailed graphical information as to the location of the access shown on the PDP Structure Plan relative to Mr Schrantz's property, she was unable to assess the effects of public access on the submitters amenity and privacy. At the hearing, Mr Schrantz stated that the current proposal (the Structure Plan) sought to relocate the proposed 'Stragglers Loop Trail' across Peninsula Hill from the existing Lakeside Trail to a location close to the boundary of his property (Homesite 35) rather than in its original position.
- 353. In support of this, he provided a copy of the "Jacks Point Trails Map" which showed in yellow the proposed 'Stragglers Loop Trail' which was planned to pass eastwards from the existing shoreline trail between two glacial ridges on the southern side of Peninsula Hill, before turning south towards Lake Tewa. This was a considerable distance north, and out of sight, of his property. This trail was also shown on the Jacks Point Structure Plan, but an additional trail parallel to Stragglers Loop was shown running north of Homesites 35, and 37 40, although this is difficult to discern given the scale of the Structure Plan and the closely parallel activity area boundary line, and the boundary of the ONL.
- 354. Although the Schrantz submission was opposed by Jacks Point Entities, their notice of further submission sheds little light on the matter, and this issue was not addressed in their subsequent evidence at the hearing. The difficulty this creates for us is that the trail itself is not connected to any rules on the plan, and is indicative or even aspirational. Enquiries to the Council also failed to reveal any clear indication of the status that this 'trail' might have.

²⁹⁵ Submission points 715.8 and 715.19

²⁹⁶ Submission 195, supported by JPR, FS1283, FS1128, opposed by FS1275, FS1277

Given this, our recommendation is that any indication of a trail in this location be removed from the Structure Plan, and the submission be accepted.

12.9 Planting/ vegetation provisions

- 355. Within the general scope of submissions²⁹⁷ relating to planting requirements, Ms Jones and Dr Read raised issues with the wording of notified Rules 41.5.2.6 and 41.5.2.9 as notified in the PDP.
- 356. Rule 41.5.2 'Vegetation' and its nine constituent sub-clauses contained a range of quite complex rules relating to the planting of vegetation, the protection of views, species, planting height and the planting regime required in particular parts of the Jacks Point Zone. Rules 41.5.2.6 and 41.5.2.9 were related to each other, although the former only concerned Residential Jacks Point Activity Areas, while the latter applied to the Jacks Point Zone as a whole. Rule 41.5.2.6 as notified read as follows:

<u>41.5.2.6 Rule</u>

On any site within a Residential Jacks Point Activity Area there shall be no shrub and tree planting with less than 75% of the species identified on the Jacks Point plant list contained within Part 41.8. Percentages are in terms of overall plant numbers. Discretion is restricted to any effects on nature conservation values.

- 357. In her evidence, Dr Read recommended that Rule 41.5.2.6 be amended on the basis that it had lost some meaning compared to comparable provisions in the ODP, and was confusing²⁹⁸. She also recommended the addition of a further assessment matter reading *"effects on landscape character and visual amenity"*. In terms of scope to make such a change, Ms Jones explained that the basis of Dr Read's proposed amendments derived from the design guidelines included as a result of removing the controlled building rule in the ODP, which enabled consideration of the guidelines. We note that the somewhat cumbersome wording of the rule should be amended to improve clarity. Accordingly, we recommend that renumbered Rule 41.5.1.11 be amended to read:
 - 41.5.1.11 On any site within a Residential Jacks Point Activity Area, at least 75% of all trees and shrubs planted shall be of the species identified on the Jacks Point plant list contained within Part 41.8. Percentages are in terms of overall plant numbers.

Non-compliance requires consent as a restricted discretionary activity.

Discretion is restricted to:

- a. any effects on nature conservation values; and
- b. effects on landscape character and visual amenity.
- 358. RCL²⁹⁹ sought that notified Rule 41.5.2.9 be deleted on the basis that it was impractical to administer. This rule referred to native vegetation required to be planted 'within this Zone' and as such appeared to apply to the entire Jacks Point Zone. Dr Read stated that:

I am unclear as to the purpose of the standard, except that it appears to be proposed to

²⁹⁷ Submissions 632,715

²⁹⁸ At paragraphs 19.25-19.32

²⁹⁹ Submission 632

manage revegetation within the zone as, for example, as required as part of the development of the home sites.³⁰⁰

359. However, she saw some continued utility in the rule, but instead sought that it be amended to apply to *revegetation* instead of all vegetation, along with a range of amendments as follows:

41.5.2.9 Except as provided for in (41.5.2.6) above, any native <u>re</u>vegetation required to be planted <u>undertaken</u> within this Zone shall:

- a. Include species appropriate to the ecosystems of the area being planted.
- b. <u>Aim to Be capable of</u> reaching 80% canopy closure for the ecosystem type being planted within five years of implementation.
- c. Have eradicated any invasive plant pests the time of planting. Ensure the ongoing eradication of all plant pests which might compete with the planting
- d. Ensure the planting is appropriately protected from animal pests
- e. Be maintained, with any plants that die or are diseased replaced. Maintain the planting on an ongoing basis replacing dead or diseased plants as necessary to reach compliance with (b) above.

Discretion is restricted to any effects on nature conservation values.

- 360. We also had some difficulties with this rule, even as redrafted in the form suggested by Dr Read. Firstly, because as a rule, parts of it at least are likely *ultra vires* on the grounds of being too imprecise for example a rule purporting to 'require' an applicant to '*aim*' for 80% canopy cover. Other aspects of the rule, while laudable in intent, appear to intrude into matters of very detailed management and practice for example the eradication of plant pests and the protection of plants from animal 'pests'. In practical terms, could the Council realistically take enforcement action if a plant appeared to have been subject to damage from an animal pest? We also saw some significance in Dr Read's concession that the purpose of the rule was unclear.
- 361. Mr Wells, on behalf of RCL, was concerned about the practicality and potential costs of the rule, and in particular the requirement for 80% canopy cover. We conclude that the rule would be difficult to administer, and recommend that this part of the submission by RCL should be accepted and the rule deleted.

12.10 Glare and the night sky

- 362. Rule 41.5.13 'Glare' notified in the PDP required fixed lighting to be directed away from roads and properties and not exceed 3.0 lux spill (horizontal or vertical) within any adjoining property in another activity area. QLDC³⁰¹ (383) sought to amend notified Rule 41.5.13.1 by adding the words 'and the night sky' to limit in an effort to restrict light spill into the night sky.
- 363. Ms Jones noted that paragraph 3.6 of the Council's legal submissions for the Council as part of its Right of Reply for Hearing Stream 8 Business (13 December 2016), had concluded that such a rule was *ultra vires*. We agree that by adding the wording sought, it would not be possible to measure compliance, and light spill can only be addressed in a legally certain manner by measuring lux spill within an adjoining property, and controlling the direction of

³⁰⁰ Evidence of M Read, paragraph 19.30

³⁰¹ Submission 383, supported by FS1275, FS1277

lighting. We recommend that the submissions and the further submissions in support be rejected.

12.11 Mining

- 364. Five submissions³⁰² generally sought the reinstatement of the ODP open space provisions and/ or Structure Plan with respect to mining activities.
- 365. The ODP enabled mining only within the OSG Activity Area, within which the existing quarry is located, as a restricted discretionary activity. The PDP provided for mining in *any* Open Space Activity Area and Farm Preserve Activity Area under notified Rule 41.4.5 as a restricted discretionary activity, provided the material was used within the Jacks Point Zone. However, there was an anomaly in the rules, as mining was provided for as a fully discretionary activity and rule 41.4.9.11 within the Open Space Landscape (OSL) Activity Area.
- 366. We accept that it is both necessary and efficient to provide for quarrying within the Jacks Point Zone given the scale of development required. We also agree that the extraction of this material should be limited to use within the Jacks Point Zone itself, thus limiting the potential scale of mining activities and associated adverse effects to those strictly necessary for the purpose of internal development. Quarrying activities can have significant adverse effects on amenity and landscape values which requires it to be both restricted in terms of location and managed in terms of its effects.
- 367. We agree with the submitters that it would be inappropriate to signify that mining is broadly appropriate (as a restricted discretionary activity) throughout the entire Open Space Activity areas. Having regard to these factors, we recommend that mining be classified as a restricted discretionary activity and confined to the OSG Activity Area only (renumbered Rule 41.4.4.4), and as non-complying elsewhere in the Jacks Point Zone under renumbered Rule 41.4.5.7. This is based on our understanding that the source of quarry materials is located within the OSG Activity Area Consequentially, we recommend that notified Policy 41.2.1.11 (renumbered 41.2.1.24) be amended to make it clear that mining is to be enabled (subject to management of adverse effects) within the Open Space Golf Activity Area, but not elsewhere in the Jacks Point Zone.
- 368. As a final matter, notified Rule 41.4.19.4 states that:

Open space – *Foreshore (OSF)* – *the use of this area is restricted to the regeneration of native endemic species over 80% of the land area, and retention of open space.*

369. The difficulty with this rule, which applies within the Homestead Bay component of the Jacks Point Zone, is that as drafted it is essentially meaningless, and it is not necessary to provide for regeneration of native endemic species or for the retention of open space as a permitted activity. These are 'activities' which are permitted in the absence of a rule specifying to the contrary. Although there are no submissions on the rule, we have concluded that on the basis that it has no effect, it can be deleted.

13. ISSUE 7 – RULES RELATING TO THE RESIDENTIAL ACTIVITY AREAS

13.1 The application of the PDP provisions to the Jacks Point component of the Jacks Point Zone

- 370. JPL submitted that the amended rules in the PDP would undermine the established character and quality of the Jacks Point component within the wider Jacks Point Zone, and maintained that development should instead continue to be subject to the same rules as in the ODP. However, as distinct from the submission as a whole, the submitters supported permitted activity status for buildings in the R(JP) Activity Areas, and as a separate matter, enabling the viable development of the Jacks Point village. The Jacks Point 'component' refers to that area shown in Chapter 12 of the ODP, Figure 1 "Jacks Point Zone – Jacks Point" on page 12 – 26 of the ODP.
- 371. Three submissions³⁰³ requested, in the alternative, that the ODP provisions for the whole Jacks Point Zone be reinstated. It was readily apparent to us that the intention of the submitters was to clearly differentiate between 'Jacks Point' and the Hanley Downs components of the Zone within the PDP, through formally acknowledging at a policy and rules level, the more stringent requirements within the former.
- 372. Before addressing the submissions, it is necessary to identify the main differences between the rules in the ODP and PDP, as they apply to the Jacks Point portion of the zone, which as noted above, is clearly the main focus of the submissions from JPL and others.
- 373. In summary, in regard to activity areas (other than the Open Space Activity Areas), the notified PDP:
 - a. no longer included a requirement to obtain resource consent for an outline development plan and no longer required the design guidelines to be approved by Council (as occurred under the operative outline development plan Rule (12.2.3.2(xi)) in the ODP;
 - b. no longer required development to comply with design guidelines as in the ODP, but the guidelines were still applicable outside the PDP via private covenants and a requirement for house designs to be approved by the Design Review Board (DRB) within the Jacks Point Residential Activity Areas;
 - c. introduced new notified Rules 41.4.1.5, 41.4.1.6, 41.5.1.3, 41.5.1.4 and 41.5.1.15 enabling the development of three or more units on sites of less than 550m², or of a density greater than one residential unit per 380m² subject to more lenient height and coverage rules. In the case of lots less than 550m², buildings would also be exempt from internal setback rules on the basis that issues of layout and built form would instead be comprehensively determined through a controlled or restricted discretionary activity resource consent, and through legal mechanisms recorded on titles;
 - d. dwellings in the R(JP) area would be permitted (rather than controlled) other than in the R(JP1 3) and R(JP SH-4) Activity Areas, where the construction of 3 or more dwellings or multiple dwellings with a density of less than 380m² was a restricted discretionary activity. Alternatively, land use consent would not be required for these developments if they had already been approved on sites less than 550m² through a controlled or restricted discretionary activity subdivision consent;
 - e. in lieu of a controlled activity consent no longer being required for most individual dwellings in the R(JP) Activity Areas, dwellings were subject to specified rules relating to building setbacks, building height, planting, building coverage, and colour/ glare except

³⁰³ Submissions 540, 601 and 605

that:

- i. dwellings to be erected on lots smaller than 550m² would not be subject to these standards or would be subject to more lenient standards in relation to height and coverage. The basis of these provisions was that small lot developments would have already been required to go through a restricted discretionary activity subdivision process that was intended (although not *required*) to result in restrictive covenants being imposed to control built form to ensure a good urban design outcome, even though the development may not comply with traditional bulk and location standards; and;
- ii. MDR development (i.e. three or more units or a density more than one unit/380m²) or the dwelling would be on a site approved via subdivision consent, the maximum height permitted under the PDP was 10m instead of 8m, and the maximum building coverage was permitted to be 55%, instead of 45% for more low-density type housing.
- 374. In his evidence for Jacks Point Entities and JPROA, Mr Ferguson noted that the use of the 'Outline Development Plan' technique had been the subject of concern by the Environment Court³⁰⁴. This was the approach used in the ODP with respect to the regulation of development in the Jacks Point Zone.
- 375. Ms Jones noted that the standards included in the PDP regarding setbacks, height, planting, coverage, and colours were similar to those in the Jacks Point Residential Design Guidelines 2009, although the residential guidelines also included more detailed standards regarding roof pitch, upper floors, built form, materials, continuous building length, garage doors, and boundary treatments (hedges and fences).
- 376. Mr Compton-Moen concluded that, as the standards were broadly similar to those in the Guidelines, it was not necessary to duplicate the extra level of detailed design control. The Council was satisfied with the DRB's 'track record' in administering the guidelines consistently, and that to achieve quality urban design outcomes it was not necessary to make any additions to the PDP standards beyond matters relating to setbacks, height, planting, coverage, and colours.
- 377. We note that the Structure Plan in the PDP replaces the G and G/F Activity Areas in the ODP with proposed OSL, OSA, OSG, E, and FP-1 areas. The Highway and Lakeshore LPA's were recommended to be retained, but with minor amendments to the rules and changes to the boundary around Maori Jack Road. We were advised that the boundary of R(JP-2)(2A/2B) had changed slightly; the boundary of R(JP-1) had changed to include Lot 400 DP 378578 (being a lot approved for 7 dwellings);³⁰⁵ the boundary of JP(SH-4) had increased slightly, and the boundary of JP(V) had changed to align with the northern cadastral boundary and the lakeshore edge.
- 378. Most fundamentally, the key differences between the ODP and PDP provisions, as they affected the Jacks Point portion of the JPZ (open space areas aside), were a change from discretionary controls with respect to design and density (which did not set quantifiable limits), with *specified standards*, typical of 'traditional' bulk and location standards found in district

³⁰⁴ C Ferguson, EiC, paragraph 4.28

³⁰⁵ Coneburn Planning Ltd v Queenstown Lakes District Council [2014] NZEnvC 267

plans generally for residential development. In terms of residential densities, two points can be noted.

- 379. Firstly, there is a significant difference between the densities permitted in the Residential Jacks Point Activity Areas, and the Residential Hanley Downs Activity Areas, as will be apparent by reference to renumbered Rule 41.5.1.1.
- 380. Secondly, and perhaps more importantly, Ms Jones undertook a detailed analysis of the potential density achievable under the ODP rules compared to the PDP for the Residential Jacks Point Activity Areas³⁰⁶. This revealed that there could be a potential increase from 850 to 882 dwellings, noting that seven of these resulted from the approval by the Environment Court of a seven-lot residential development in the R (JP) 1 Activity Area³⁰⁷. These estimates were very similar to those arrived at by Mr Ferguson³⁰⁸. Given this, we are satisfied that such a modest increase would have little impact on the existing character of the Residential Jacks Point Activity Areas, and that they would remain distinct in character from those in Hanley Downs where permitted density levels are proposed to be significantly higher, and where there is significantly less open space, especially when account is taken of the Open Space Residential Amenity Activity Area surrounding each of the 'pods' in the Residential Jacks Point Activity Area.

13.2 Permitted status of residential dwellings in the PDP - design control

- 381. Several submissions³⁰⁹ supported the provisions in the PDP such that dwellings in the existing neighbourhoods would not require consent for design review purposes.
- 382. We are satisfied that it is not necessary to require controlled activity consents for dwellings in the Hanley Downs and Jacks Point residential areas for normal 'suburban' density development.
- 383. In 2012 a Monitoring Report for the Resort Special Zones was prepared by the Council. It undertook a desktop analysis of resource consent applications processed between 2006 and 2011. We acknowledge Ms Jones' comment that while the report has become somewhat dated, it did reveal that of the 131 consents processed during that time, only one was notified. 44% of these consents were for new dwellings, 34% for subdivisions, and 21% were for other activities.³¹⁰ The monitoring report was unable to definitively conclude what the role the Jacks Point Design Review Board process had played in terms of the efficiency and effectiveness of achieving good built outcomes.
- 384. It was apparent from the Council's experience cited above, that very few applications were declined, which is a reasonable indicator that a parallel rule may not be necessary. In addition, in terms of our duties under section 32AA of the Act, it is difficult to justify provisions which duplicate other rules and processes, as these increase costs without any compensating benefits in terms of efficiency and effectiveness. Thirdly, the PDP introduces bulk and location standards which have been well tested in suburban environments throughout New Zealand, and provide an adequate 'safety net' having regard to scale and siting arrangements. Finally,

³⁰⁶ Section 42A Report, paragraph 16.18

³⁰⁷ Ibid

³⁰⁸ C Ferguson, EiC, paragraph 4.43

³⁰⁹ Submissions by JPL, submissions 601 and 765

³¹⁰ Section 42A Report, paragraph 5.19(b)

the independent assessment processes under the Residential Guidelines appear to be achieving high quality outcomes without the need for additional design controls.

- 385. We do accept, however, that in the case of MDR housing, while it is desirable to allow a greater degree of latitude to provide design flexibility, there is a need to ensure a multi–unit development is considered comprehensively. We accept that it is appropriate for developments of this nature to be subject to restricted discretionary activity consent pursuant to renumbered Rules 41.4.1.5 and 41.4.1.6, or through the subdivision consent process.
- 386. Separately, we also consider that it is appropriate for buildings in sensitive environments, such as within the Homesite (HS) Activity Areas surrounded by the Open Space Golf (OSG) Activity Area, the proposed Jacks Point Village, and for buildings in the OSL and OSG Activity Areas to be subject to at least controlled activity status to ensure a satisfactory design outcome. This is reflected in our recommendations for the status of buildings in these zones, in response to submissions.

13.3 The boundaries of the Hanley Downs and Jacks Point Residential Activity Areas in the PDP Structure Plan

- 387. Several submissions³¹¹ sought that the Structure Plan in the ODP be retained in the PDP, or retained in regard to the Jacks Point component of the Jacks Point Zone³¹². Ms Jones' Section 42A Report explained that the main differences between the ODP and PDP structure plans were in relation to Areas R(JP-2) and R(JP-1).
- 388. Ms Jones said that changes from the Open Space Activity Area to a Residential Activity Area in the PDP Structure Plan reflected the results of approved resource consents. As noted earlier in paragraph 12.10, this would only result in an estimated increase in residential yield within the R(JP) areas from a maximum of 850 dwellings (as enabled by Rule 12.2.5.1(vii) of the ODP, which allowed a maximum gross density of 12 dwellings/ ha), to a maximum of 882 dwellings within the R(JP) areas. Ms Jones also stated that this additional density is significantly influenced by the inclusion of a 7 lot residential development approved in R(JP)-1 by the Environment Court³¹³ and the expectation that a large un-subdivided lot in R(JP)-1 would be developed.
- 389. We consider that except at a very localised level (as discussed in the following paragraphs) the limited extent of the additional land released for residential use, and the number of additional dwellings against the quantum provided for in the R(JP) Activity Areas as a whole, is such that any increase in density would have a minimal overall effect on the character of the R(JP) Activity Areas.
- 390. Dr Read opposed the easterly extension of the R(JP-2A) Activity Area up to the frontage to Woolshed Road, contending that this would compromise the amenity of residents currently on the edge of that residential area, opposite which is the eastern edge of the R(HD)-E Activity Area which will contain a greater proportion of MDR housing.
- 391. We note that while the extension of the R(JP-2A) Activity Area to the Woolshed Road frontage would enable an additional 0.8 ha of land to be developed for housing, given that a setback from Woolshed Road is provided for all of the other Residential Jacks Point (R(JP)) Activity

³¹¹ Submissions by JPL, Submissions 601 and 765

³¹² Operative District Plan, Figure 1, page 12.26

³¹³ Coneburn Planning Ltd v Queenstown Lakes District Council [2014] NZEnvC 267

Areas, and recognising the higher density of the R(HD)-E Activity Area opposite this Activity Area, on balance we consider the building setback in the ODP should be carried over and retained in the PDP. Clarity is not at all assisted by the completely inadequate map scale on the Structure Plan notified with Chapter 41, but we understand from the evidence of Dr Read³¹⁴ that this amenity strip between the R(JP)-2 and R(HD)-E Activity Areas is a minimum of 35 m wide. To provide adequate clarity, we recommend that as part of a larger scale plan of this area being provided (which is necessary for other reasons as well), that this enlarged part of the Structure Plan be labelled as showing a 35 m separation between the two activity areas..[Map change]

- 392. We recommend that the boundaries for the R(JP) Activity Areas in the PDP shown on the Structure Plan be retained except for the proposed extension of the R(JP)2 area to the Woolshed Road frontage. We also recommend that the submissions be accepted in part, but only to the extent that the extension of the R(JP-2A) Activity Area (discussed above) be rejected.
- 393. RCL³¹⁵ also sought an extension to the R (HD)–B Activity Area where it adjoined the northern extremity of the R (JP)–3 Activity Area. This comprised a small triangular area of 4772m² north of Cunningham Drive fronting the alignment of Woolshed Road, which was part of the OSA Activity Area.
- 394. Mr Espie provided a landscape assessment of the effects of residential development on this small triangle, which could accommodate a maximum of approximately eight residential units, although he considered that 3 to 4 units was probably more likely. He noted that a 25 to 40 m wide strip of the OSA Activity Area would be maintained between the 'triangle' and the Cunningham Drive properties within the R(HD)B Activity Area.
- 395. We are satisfied that the incorporation of this triangle within the R(HD)B Activity Area would be appropriate as a logical adjustment to the boundaries of the activity areas, and would have only a minor effect on the outlook of nearby residents in Cunningham Drive. We note that this request has to be seen in the context of significant future residential development both to the west and north, but a buffer of open space would remain to provide relief. We recommend that the relief sought by RCL be accepted.
- 396. Three submissions³¹⁶ requested the ODP Structure Plan be reinstated over the whole zone (as one alternative relief). We note that this relief (in order to make sense) would also need to involve the reinstatement of the ODP rules relevant to the activity areas identified on the Structure Plan under the ODP.
- 397. A distinct difference between the ODP and the PDP is that the Hanley Downs (R(HD)) Residential Activity Areas in the notified PDP were no longer configured in residential 'pods' separated by open space corridors, as had been retained for the Residential Jacks Point (R(JP)) Activity Areas. The concept was not entirely discarded in the Hanley Downs (R(HD)) residential areas, for example between the R(HD)C and the R(HD)A and B Activity areas, and along the line of the waterway towards the northern end of the zone. Nevertheless, in simple terms, Hanley Downs was proposed to be a (more) conventional suburban subdivision, but also with

³¹⁴ M Read EiC paragraph 7.2

³¹⁵ Submission 632

³¹⁶ Submissions 240, 601 and 605

provision for more higher density development – compared to what was anticipated in the (R(JP)) Activity Areas.

- 398. Ms Jones advised that the size of the Hanley Downs residential area had increased significantly in the PDP by approximately 74ha (from 60.70 ha to 134.80 ha), but qualified this by saying that this included land that would be taken up by reserves and roads. She added that the picture was also complicated by a range of densities from high density residential in the Hanley Downs Village in the ODP (which allowed 'unlimited' density) to conventional low density residential.
- 399. She added that the boundaries of the Hanley Downs residential areas (i.e. including all R(HD) and R(HD-SH) Activity Areas) and the densities enabled therein, were generally consistent with the Council's decision on Plan Change 44 (dated 10 March 2016).
- 400. We are satisfied that the range of residential densities provided for in the Hanley Downs component of the Jacks Point Zone are an appropriate reflection of the need to provide both housing choice and sufficient housing for growth in the wider Queenstown area in an efficient manner. The Hanley Downs area is one of a limited number of opportunities in the wider Queenstown area where there is a substantial extent of undeveloped land to provide such housing, albeit in a way which achieves a distinctly different character from the existing Jacks Point component of the Zone.
- 401. We recommend that the submissions of Tim and Paula Williams, Margaret Joan Williams, and Sally and Clive Geddes with respect to the reinstatement of the ODP Structure Plan over the whole zone (as one alternative relief) be accepted in part. This recommendation is made on the basis that any amendments to the Structure Plan and its associated policies and rules to fully or partly reinstate the provisions in the ODP through these recommendations partly give effect to the relief sought.

13.4 Provision for medium density development (MDR)

- 402. We agree with Ms Jones that these rules are highly complex, providing for exemptions and/ or different rules on the basis that matters of external appearance, access, carparking, and landscaping through notified Rule 41.4.6 which made MDR development either a controlled (Residential Hanley Downs) or restricted discretionary activity (Residential Jacks Point). These rules are also interwoven with the subdivision provisions in Chapter 27. Mr Compton-Moen supported in principle the contention that for residential development at higher densities, bulk and location issues can be better determined on a case by case basis. Ms Jones recommended that:
 - a. the objective be amended to specify well designed MDR opportunities as a key outcome;
 - b. the rules be simplified such that any exemptions from the 'standard' rules apply to sites of less than 380m², instead of less than 550m² as notified in the PDP. This was justified on the basis of being consistent with the threshold in the reply version of Chapter 7 (for the PDP low density residential zone), as supported by Mr Compton-Moen's evidence, and was considered far less complicated;
 - c. 'small lot' and MDR development as outlined above be exempted from the internal setback rules and the recession plane rules. This would mean that buildings on lots less than 380m² (or at a density greater than 1 unit per 380m²) would not need to comply with the internal setback requirements (renumbered Rule 41.5.1.6). Development on lots greater than this size would still need to comply with these standards, which Ms Jones argued would satisfy in part the relief sought by RCL, while

ensuring that design matters were instead addressed comprehensively through the subdivision or MDR consent stage;

- d. notified Rule 41.4.6 (renumbered Rule 41.4.1.5) be amended to make MDR a restricted discretionary (rather than a controlled) activity in Hanley Downs, consistent with the renumbered rule for the R(JP) Activity Area (41.4.1.6);
- e. notified Rule 41.4.6 (renumbered Rule 41.4.1.5) be amended by adding discretion over bulk and location, and effects on adjacent sites that were not part of the MDR development subject to the application, and to include the requirement to ensure legal mechanisms. It was argued that without this qualification, the Council would have no control over such matters and there could be some quite serious adverse effects on neighbours (such as a 10m high building on the boundary of a low-density property);
- f. a lesser (55% rather than 70%) building coverage be applied to 'small lot' and MDR development; and
- g. the reply version subdivision Rules 27.5.15, 27.6.1, and 27.7.11.3 be amended by adding a further matter of discretion and policies in order to acknowledge that sites under 380m² in size were anticipated in Hanley Downs and that the establishment of legal mechanisms which establish the bulk, location and design of built form would be fundamental to obtaining approval for smaller sites in both the Hanley Downs and Jacks Point residential areas.
- 403. With respect to the matter of scope, Ms Jones stated that:

I have relied on the submissions of RCL (632), which seeks that notified rule 27.7.15 applies to sites 380m² or smaller rather than those between 380m² and 550m² to remove the 550m² threshold and on the submissions by the Jacks Point Landowners, Sally and Clive Geddes (540), Margaret Joan Williams (605), and Tim and Paula Williams (601) to apply it consistently throughout both chapters 41 and 27. The scope to do so stems from those submitters' concerns about the different built outcomes enabled under the PDP vs. under the ODP and their (and others') support for enabling dwellings as a permitted (as opposed to controlled) activity. Requiring all sites over 380m²/ densities under 380m² to comply with a set of relatively consistent performance standards and dealing with more dense housing through a more rigorous (but more costly and arguably less certain) restricted discretionary consenting process is considered to better meet the submitters' concerns than the notified version³¹⁷.

- 404. Issues relating to density in the Hanley Downs Residential Activity Areas, and related bulk and location standards were the subject of considerable evidence, and brought into stark relief the contrasting design philosophy being pursued by RCL in Hanley Downs, compared to the much more 'regulated' approach hitherto applied to the Jacks Point Residential Activity Areas, albeit that the latter has in the past been achieved through a requirement for design assessments rather than specified activity standards.
- 405. Because the various standards are interlinked with each other in terms of their practical application, our assessment follows the summary set out below of the competing positions taken by RCL and the Council (paragraphs 12.37 12.65 below).

³¹⁷ V. Jones, EiC, paragraph 16.32

13.5 Density

- 406. RCL³¹⁸ lodged detailed submissions on the rules applicable to the Residential Hanley Downs ((R(HD)) Activity Areas. We were conscious of the importance of the RCL Holdings in this area, which have the potential to contribute up to 1750 dwelling units to the residential needs of the wider Queenstown area. This was provided for under notified Rule 41.5.8.1 'Density' which specified a range of average densities for each of the Residential Activity Areas within the Jacks Point Zone.
- 407. Mr Wells presented comprehensive and detailed evidence on the rules applicable to Hanley Downs. He expressed the view that *"for the most part the rules seem effective and efficient"*³¹⁹, albeit that we were somewhat surprised at this, given the extensive amendments that were requested to these rules in the RCL submission.
- 408. Notified Rule 41.4.6 'Medium Density Residential Development' provided that development involving three or more units, or development at a density of more than one residential unit per 380m² of net site area be treated as MDR development and subject to restricted discretionary activity status. RCL sought that the rule be applied to developments of *two* or more residential units on the basis that it was unlikely that any such development would not have a density greater than one residential unit per 380m². Mr Compton–Moen, an urban design consultant appearing for the Council, supported the 380m² minimum area but added that:

I consider that having a single threshold point for all types of development is a much clearer and logical determination than whether the development is two, three or more units. ³²⁰

- 409. This suggests to us that the rule should merely refer to a 380 m² lot area threshold. In response to a question from the Panel, and from the contents of his evidence, we understood Mr Wells to be generally satisfied with the 'area wide' densities permitted under notified Rule 41.5.8.1. Indeed, it appeared to us that his primary concern was how the densities allowed for in the Hanley Downs Residential Activity Areas could be achieved through the rules framework.
- 410. We also note that Mr Ferguson's evidence on behalf of the Jacks Point Entities, but specifically JPROA, expressed concerns ".....with the impact of visitor accommodation and community activities and of the very high levels of residential density proposed within the Hanley Downs residential activity areas"³²¹.
- 411. This was the subject of strong criticism from Mr David Wightman, the CEO of the RCL Group. He understood that there was a binding and reciprocal agreement between the parties not to object to or contest the outcome of PC44³²². Mr Ferguson did not specifically comment on the bulk and location standards discussed below, but sought the imposition of a limit on densities to 24 dwellings per hectare in the Hanley Downs Residential Activity Areas.

³²¹ C Ferguson, EiC, paragraph 14.9

³¹⁸ Submission 632

³¹⁹ D Wells, EiC, paragraph 71

³²⁰ D Compton-Moen, EiC, paragraph 6.7

³²² D Wightman, EiC, page 1, third paragraph

13.6 Building setbacks

- 412. RCL³²³ sought to amend the notified street setback rule (41.5.5.4.b), which was confined to the Hanley Downs Residential Activity Area, from 4.5m to 3m. RCL also sought that the internal setbacks (notified Rule 41.5.5.2) in the Hanley Downs Residential Activity Areas and in both Village Activity Area(s) be reduced to 1m.
- 413. There was no setback requirement in the Jacks Point Residential Activity Area, although residential design guidelines that apply there required a 2m road setback.
- 414. Mr Compton-Moen's opinion was that notified Rule 41.5.5.4.b) be amended to reduce the road setback for buildings from 4.5m to 3m, but that garages be setback at least 4.5m. This was seen as justified as it would discourage garage doors from dominating the streetscape; facilitate more efficient use of land; encourage a more active interface between the dwelling and the street; and be consistent with 'Crime Prevention Through Environmental Design' (CPTED) principles.
- 415. Building setbacks (notified Rules 41.5.5.1 41.5.5.4) provided that in the Hanley Downs Residential Activity Areas, for sites of more than 550m², there should be two setbacks of 4.5m, with all remaining setbacks being 2m; or alternatively one setback of 6m, one of 3.5m and others of 2m. Exceptions were provided for, which included a reduced setback if there were no windows in a wall where there would otherwise be an infringement; excluding accessory buildings of less than 3.5m in height on an internal boundary; or where buildings shared a common wall and a boundary.
- 416. Mr Wells stated that:

With relatively higher densities I believe substantial road setbacks are important – in Hanley's Farm RCL have applied setbacks of at least 4.5 m for buildings and 5.5 m for garages.³²⁴

- 417. He was, however, concerned with the application of the road setback rules as they applied to corner sites, and was of the view that they should only be required on the frontage containing the vehicle access. Mr Compton–Moen was concerned that a reduction in the street setback could result in insufficient space for on-site parking, and recommended that if the setback were to be reduced, any garage door facing the street must be required to be a minimum of 4.5m back from the front boundary.
- 418. With respect to internal boundary setbacks, Mr Wells considered it was increasingly difficult to justify side yard setbacks as the spaces between the building and the boundary were not useful and would be better allocated elsewhere, particularly in the rear yard. In his view, the side yard requirements could be deleted and dealt with as a matter of discretion at the time of subdivision. Mr Compton Moen appeared to be silent on the matter of internal setbacks.

13.7 Building height (recession planes)

419. In the PDP, rules on recession planes were grouped with those on building height. There was no issue between the RCL and the Council with respect to building height. However, there was a difference between the parties with respect to recession planes.

³²³ Submission 632, opposed by FS1219, FS1252, FS1316, FS1277, FS1275, FS1283

³²⁴ D Wells, EiC, paragraph 87

- 420. RCL³²⁵ sought the deletion or amendment of notified Rule 41.5.12 (recession planes).
- 421. The recession plane rule only applied to the Hanley Downs Residential Activity Area. There was no recession plane rule in the Jacks Point Residential Activity Area rules or the Jacks Point Residential Guidelines 2009.
- 422. Rule 41.5.12.4 as notified provided that in the Hanley Downs Residential Activity Areas, no building should protrude through a recession plane inclined toward the site of an angle of 45° commencing 2.5m above ground level. There were some specific minor exceptions, but a significant factor was that as notified, the rule did *not* apply on sites smaller than 550m² created by subdivision or to a MDR development consented under Rule 41.4.6.
- 423. Mr Wells was of the opinion that while the rule admittedly only applied on sites of 550 m² or larger, he maintained it resulted in it being near impossible to build a two-storey building on a small site. He was also critical of the drafting of the rule and what would be meant by the terms "northern, western, boundaries". He considered that the rules should be deleted and conditions imposed through consent notices on subdivision, which he contended had been an effective approach recently in Hanley Downs resource consents.
- 424. Mr Compton-Moen accepted that recession planes could be an impediment for building form and design, particularly for MDR two and three storey developments. However, he had concerns with liberalising or removing the rules, as this could adversely affect sunlight admission to a neighbouring site that was not part of a MDR development. He contended that recession planes remain important on sites of between 380m² and 550m². Ms Jones was of the view that the rule was in fact somewhat too restrictive, and suggested that it would be preferable to adopt the more refined recession plane recommended by the Council in its reply to submissions on Chapter 8 of the PDP.

13.8 Building coverage

- 425. In the PDP as notified, Rule 41.5.15.1 provided that in the Jacks Point Residential Activity Areas buildings should not exceed a site coverage of 45%, while Rule 41.5.15.2 provided that in the Hanley Downs Residential Activity Areas, building coverage should not exceed a site coverage of 50%. However, in the R(JP) Activity Areas this increased to 55% where 3 or more dwellings were proposed, or density was greater than 380m²; and in the R(HD) Activity Areas, the maximum coverage could be increased to 70% where the density was greater than one unit per 380m². Non-compliance with the standards would result in an activity defaulting to restricted discretionary in status. In its evidence, the Council proposed to reduce the permissible coverage to 55% where the density was less than 380 m².
- 426. Three submissions³²⁶ sought the reinstatement of the ODP provisions and raised concerns that the proposed provisions, and the lack of design guidelines for the Hanley Downs Residential areas, would result in poor design outcomes within Hanley Downs residential areas.
- 427. Mr Compton-Moen's evidence was that building coverage was a key determinant of residential character and amenity, and needed to apply to residential development whatever its density. He considered that covenants failed to provide certainty, and noted that 45% site coverage was consistent with staff recommendations on Chapter 8 relating to MDR development and in

³²⁵ Submission 632, opposed by FS1219, FS1252, FS1316, FS1277, FS1275, FS1283

³²⁶ Submissions 540, 601 and 605

the approved Jacks Point Residential Guidelines 2009. He maintained that 55% site coverage at a density of greater than one unit per 380 m² would be appropriate.

428. Mr Wells was critical of Mr Compton–Moen's argument that increasing the allowable site coverage would decrease the amount of private open space. He stated that;

Rather I believe the size and treatment of private open space should be a choice for individual homeowners – many of whom may be unconcerned about such matters given their personal circumstances and the proximity to public open space in Hanley Downs (a point I believe that was supported by Council in removing the minimum outdoor space requirements from other zones of the notified plan).³²⁷

- 429. Mr Wells added that reducing site coverage would make it more likely that two-storey development would be required on small lots, which he said, added (approximately) 15% to the cost of building. He said that small lots with high site coverage would facilitate the provision of affordable housing and efficient land use³²⁸.
- 430. Mr Compton–Moen stated that most MDR developments typically have a maximum site coverage of 60%, typically resulting in developments with 45 55% site coverage.³²⁹ He also raised the issue of managing additional stormwater discharges as a consequence of higher site coverage from buildings, but we heard no evidence on this matter. We doubt whether the quantum of additional hard surfacing (including roof surfaces) between the Council scenario and that of RCL, would be of sufficient magnitude to be a determinative issue in itself.

13.9 Fencing

- 431. RCL³³⁰ sought to delete notified Rule 41.5.7. Rule 41.5.7.2 provided that in the Hanley Downs Residential Activity Areas, (with the exception of sites smaller than 550m² created by subdivision), fences located within a setback from a road should be no higher than 1.2m, except that a fence of up to 1.8m in height could be erected within the road setback for a maximum of one half the length of the road frontage.
- 432. Ms Jones noted that the purpose of this rule was to prevent the erection of high blank solid fences which justified the rule, as addressed in Mr Compton-Moen's evidence.³³¹ She also considered that reliance on covenants did not provide the necessary certainty in ensuring a high standard of amenity. She recommended that notified Rule 41.5.7.2 be amended to ensure an appropriate fence height while enabling privacy for outdoor living space.
- 433. Mr Wells argued that it would be preferable for this matter to be a matter of control or discretion at the time of subdivision. The basis for his opinion was that there was need for a balance between privacy and an attractive street presence on corner sites. He added that the issue was fairly minor from the perspective of RCL, as it employed non-statutory measures with respect to fencing. The officer's report recommended that the rule be amended to a height of no more than 1.5m, and not exceed more than 50% of the site road frontage.

³²⁷ D Wells, EiC, paragraph 77

³²⁸ D Wells, EiC, paragraph 80

³²⁹ D Compton Moen, EiC, paragraph 6.19

³³⁰ Submission 632, opposed by FS1219, FS1252, FS1316, FS1277, FS1275, FS1283

³³¹ D Compton-Moen, EiC, Paragraphs 6.14,6.15

434. Mr Compton–Moen said that the notified rule could result in a poor design outcomes because there were no restrictions on the material used to construct a fence, unlike the Jacks Point Residential Activity Areas. He preferred that there be *no* provision for front yard fencing, except perhaps on north facing private living areas where a rule would provide for the living space to be 50% visually transparent with a maximum height of 1.5m. Ms Jones proposed a rule that was something of a compromise between these two positions.

13.10 Overall assessment density of and related bulk and location requirements

435. Clearly there was a distinctly contrasting approach to the philosophy of how residential land development should be managed in Hanley Downs between Mr Wells for RCL and Mr Compton-Moen for the Council. Mr Compton-Moen said that:

The 550 m^2 threshold is still a relatively low density (large site) and I do not consider this to be medium density or where bulk and location rules should be removed. Sites between 380 – 550 m^2 can and should still have typical residential controls (side yards and recession planes) applied without adversely affecting the design of a dwelling. In my opinion it is not until sites are below 300 m^2 that terrace housing, duplexes and other higher density type typologies become feasible, and where side yard requirements and shade planes may become an issue.³³²

- 436. Mr Wells consistently emphasised the word 'efficiency' in his evidence, along with the need to provide for housing choice and affordable housing. We agree that these are relevant and important matters.
- 437. The concern we have with the RCL case is that it implies that the amenity issues at stake are solely a matter between developers and the Council. This is reinforced by the strong emphasis placed on removing most of the land use rules concerned, and instead addressing design issues through the subdivision consent process under Chapter 27. However, given that development of the very large Hanley Downs Residential Activity Areas will proceed through a staged subdivision process, there is at least the potential issue of effects on third parties. For example, a property owner already established and living on a site within Hanley Downs could well be confronted with a proposed development immediately adjoining them, which in the case put before us by RCL, may not have any setback, recession plane or coverage controls.
- 438. Mr Wells also invited us to endorse an approach whereby many of the land use rules would be replaced, at least in part, by a process of imposing conditions on subdivision and the use of covenants. We are concerned about that approach on a number of levels: firstly, the extent to which conditions would be consistent and provide certainty; the fact that covenants can be relatively easily removed; and that developers and users of the PDP would have no real guidance as to the nature of development and ultimately, the outcomes that could be expected. We also reiterate our earlier concerns about third-party rights.
- 439. The debate before us could be distilled down to three levels. First of these is the appropriate regulatory framework on sites of more than 550 m²; sites of less than 380 m²; and more contentiously, sites of between 380 m² and 550 m².
- 440. With respect to sites of more than 550 m², we agree with Mr Compton-Moen that this is characteristic of typical or standard suburban development, where there would be a reasonable expectation that there would be restricted coverage, building setbacks and access

to sunlight. In his complaint that recession plane rules apply on sites of 550m² or larger, Mr Wells asserted that:

*Even if some shadowing or overlooking issues still arise, I think this needs to be accepted as a consequence of higher density housing.*³³³

- 441. To the extent that the Hanley Downs Residential Activity areas will contain a *component* of MDR housing, mixed with standard suburban housing, this statement has some validity, but in the context of properties of more than 550m² we think this is a somewhat cavalier approach. While it may make two-storey houses on narrow sites subject to potential consent requirements, we consider this may well be justified in circumstances where an established neighbour may be adversely affected.
- 442. Turning then to developments on sites of less than 380 m², or even developments on sites of less than 550 m² approved under a subdivision consent, there seems to be general acceptance that a consent process is appropriate in those circumstances rather than compliance with specified bulk and location standards. The only issue arising is whether site coverage on MDR developments should be restricted to 55%, instead of the 70% provided for in the PDP as notified, which is discussed below.
- 443. One point made in Mr Wells evidence³³⁴ is that the 550 m² site standard, at least in the context of setback requirements, is 'arbitrary'. However, we note it is inevitable that there will be particular developments which might be 'just over' or 'just under' a specified threshold which might be argued to be illogical, and as he put it, 'arbitrary'. That is an inevitable consequence of providing legal certainty within a rules framework, and arguments about arbitrary standards can apply at whatever threshold level might be set. The alternative is to make all development subject to the kind of rules framework applicable to developments under 380m² that is, a resource consent in all cases.
- 444. Turning first to the issue of setbacks, we conclude that these are a fundamental determinant of amenity. In circumstances where a multi-unit development was being undertaken, or the developer owned the adjoining land, if consent was required for a recession plane intrusion, 'neighbours approvals' do not really loom as a significant problem. Ultimately, it would be over to a purchaser to make a decision over whether sunlight admission in such a development was adequate. This would not necessarily be the case however if an existing neighbour was adversely affected through a land use application for a building or buildings. Consequently, we recommend that the recession plane requirement continue to apply on lots of between 380m² and 550m² in size. The rule would not apply on lots of less than 380m² where the matter can be considered through the subdivision consent process.
- 445. Also with respect to setbacks, we conclude and Mr Wells conceded that street setback is an important contributor to amenity, particularly as viewed from the street. For that reason, we recommend that a front yard street setback be required on all sites over 380m². It also accepts Mr Compton-Moen's contention that to avoid parking issues and to improve visual amenity from the street, a garage needs to be set back 4.5m from the street frontage. On a corner site, the other front yard setback could be reduced to 2m, as to require a full set back on both street frontages would be onerous, and potentially compromise design options.

³³³ Evidence of Dan Wells, paragraph 82 ³³⁴ Ibid, paragraph 90

³³⁴ Ibid, paragraph 90

- 446. With regard to internal setbacks, the justification for setbacks on sites of between 380m² and 550 m² is a more finely balanced issue, given there is a recession plane control. However, in the final analysis, we are persuaded by the evidence of Mr Compton–Moen that internal setbacks provide an opportunity for the establishment of more satisfactory outdoor living spaces, even if these are modest and where their use may be subject to seasonal considerations. Setbacks are now addressed under renumbered Rule 41.5.1.6, where we recommend that on sites of more than 380m², a flexible regime be provided allowing two setbacks of 4.5m with all remaining setbacks of 2m; or one setback of 6m, one setback of 3.5 m, and for other setbacks of 2m. In addition to this there are a range of exceptions relating to whether there are windows within the setbacks, for accessory buildings, and for buildings sharing a common wall.
- 447. We share some of Mr Well's concerns about the drafting of the recession plane rule, which is less precise than similar rules accompanied by diagrams, found in other district plans. The matter of recession planes has also been separately addressed by the Stream 10 Hearings Panel on district wide basis, where it has been recommended that a variation be considered to overcome the deficiencies of the current definition
- 448. of recession planes and its accompanying diagrams. Returning to the issue of Jacks Point Zone however, we do not agree with Mr Well's view that recession planes, particularly on larger sites, can be dispensed with, as on these properties there is a reasonable expectation that there will be greater sunlight admission (particularly for outdoor living spaces) than there would be in MDR developments.
- 449. We recommend that the submission of RCL be rejected and the further submissions in opposition accepted. The amended wording of the recession plane rule we recommend is contained in renumbered Rule 41.5.1.4.
- 450. With respect to site coverage, we consider that while design flexibility would be better facilitated if there were no specified coverage threshold required on lots of between 380m² and 550m², this needs to be balanced with related rules on setbacks and recession planes. In addition, lot sizes of this nature are, in contemporary terms, not particularly large having regard to density. Having regard to potential effects on third parties, requiring resource consent for comprehensively designed developments of this density as a restricted discretionary activity is not considered to be an unduly onerous burden for developers.
- 451. Within MDR developments, notified Rule 41.5.15.2 specified a site coverage standard of 70% for such developments. Given that MDR developments are subject to assessment as a restricted discretionary activity, on balance we conclude that a large reduction to 55% as recommended by Ms Jones is not necessary, and recommend the adoption of a 60% site coverage threshold level under renumbered Rule 41.5.1.5. We note that this equates to the maximum coverage level allowed in the Village Jacks Point ((V(JP)) Activity Area.
- 452. Finally, in terms of the rule relating to fencing (notified Rule 41.5.7), we note Mr Wells' comment that RCL (as indeed do many developers) impose separate non– statutory obligations on purchasers relating to fences with new subdivisions. Given this reality, we entertain doubts about the value of a *rule*, all the more so given that the rule would only apply in the Hanley Downs Residential Activity Areas. In the Jacks Point Residential Activity Areas this is left to the developer to control. We also consider that it unduly restricts the choice available to residents in terms of the management of their external space and privacy.

- 453. Having considered this particular matter, we recommend that the submission of RCL be accepted, and that of the submitters in opposition rejected.
- 454. We recommend that the submissions of RCL be accepted in part, to the extent of the limited amendments we have recommended above.
- 13.11 Calculation of Residential density and overall residential and visitor accommodation yield
- 455. Mr Ferguson's evidence provided a useful background to how density has been, and should be, calculated in the Jacks Point Zone. He explained that the ODP requires that the average density of residential development fall within a range of 10 12 dwellings per hectare to be achieved across the whole of the Jacks Point Residential Activity area (i.e. in gross terms). The density provisions were based on the application of Outline Development Plan provisions in concert with a Density Master Plan. He went on to explain that the density table within the PDP was designed to use the more widely accepted *net* density standard calculated for each neighbourhood or 'pod'. An average density for each residential activity area has now been incorporated into the PDP under Rule 41.5.8.1. Any breach of these density standards would result in development within that Residential Activity Area reverting to restricted discretionary in status.
- 456. QLDC³³⁵ sought that the intent of notified Rule 41.5.8.2 be clarified. This rule stipulated that the density requirements under Rule 41.5.8.1 did not apply to any single residential unit on a site contained in a separate certificate of title.
- 457. Several submissions³³⁶ expressed concern about the apparent significant increase in density enabled in the Jacks Point residential activity areas of the PDP, compared to the ODP. These concerns have been addressed in part earlier in these recommendations under paragraphs 12.1 to 12.10.
- 458. Jacks Point Entities³³⁷ also sought to amend the average density of residential units in Residential Activity Areas in order to correct errors in the notified version of Density Rule 41.5.8.1.
- 459. Ms Jones' evidence provided a table comparing the respective maximum residential unit yield enabled in the various residential activity areas in the ODP and PDP, along with an estimate of the number of residential and visitor accommodation units that might be developed in the mixed-use villages and EIC and in the FP-1 and FP2 areas as originally notified. She estimated that a maximum of 5,277 residential unit equivalents were enabled by the PDP in the Jacks Point Zone as a whole, comprising 3,426 units in the residential areas, 36 residential units in the Homesites, 27 residential units in Homestead Bay residential areas, 17 residential units and 17 visitor accommodation units in the Farm Preserve areas, and 1,788 residential or visitor accommodation units in the villages and EIC areas. She qualified this by noting that the mix of development, such as visitor accommodation or residential, could vary significantly within Jacks Point Village.

³³⁵ Submission 383, supported by FS1275

³³⁶ Submissions by JPL and Submissions 601 and 765

³³⁷ Submission 856

- 460. From Ms Jones' analysis, she concluded that the apparently large differences in densities permitted in the Jacks Point Residential Activity Areas under the PDP compared with the ODP, were largely explained by the change from gross density to net density. Minor increases in the size of three of the residential activity areas also slightly contributed. As noted earlier, this was illustrated by the very small increase in total yield under the PDP as set out earlier in paragraph 12.10. She advised, the densities in the notified PDP were consistent with those approved under the Density Master Plan (RM160426).
- 461. Even for the Hanley Downs area, she explained that the densities expected are consistent with those contained in Plan Change 44, and no appeals on that plan change pertained to the issue of density.
- 462. By changing from an Activity Area-wide density provision of 10 12 dwellings per gross hectare in the ODP, greater certainty would be provided that a component of higher density would be achieved under the PDP, where a developer would be required to deliver a specified minimum yield (e.g. of at least 25/ha in R(HD-E)), thereby facilitating an element of higher density development and potentially greater affordability.
- 463. We broadly support the view that restricted discretionary activity subdivision and resource consent requirements for higher density and multi-unit development, in combination with minimum yield requirements for specified residential activity areas, provide an acceptable balance between the protection of amenity, and the provision of an adequate supply of housing units, and potentially housing affordability. We are also satisfied that the matters raised in submissions by various residents of the Jacks Point Residential Activity Areas have been addressed, and that upon closer analysis the rules will not allow a significant increase in density in these activity areas. Furthermore, a distinct difference between the intensity and nature of residential development between these areas and those residential activity areas in Hanley Downs will be maintained.
- 464. It is recommended that the submissions of Jacks Point Entities be accepted, and those of JPL, JPROA, and Tim & Paula Williams be rejected.
- 465. Rule 41.5.8.2 as notified provided an exception from the Activity Area density standards for single residential units on sites in a separate certificate of title. In response to QLDC's submission, Ms Jones explained that notified Rule 41.5.8.1 (renumbered 41.5.1.1) related to average density within each Residential Activity Area, and not to site density. On that basis notified Rule 41.5.8.2 was no longer relevant. We accept her recommendation that it be deleted. On this basis, the submission of QLDC and the submission in support by Jacks Point Entities are accepted in part.
- 466. A few minor matters came to our notice, which require correction. We have made these amendments as being in accordance with the requirements of Clause 16(2) of the First Schedule to the Act. These are as follows:
 - a. Renumbered introductory Rule 41.4.1.1 relates to the permitted activity status of residential activities in the Residential Activity Areas. We have made a wording correction to make it clear that these rules provide that residential activities are permitted activities in all residential activity areas, unless specified otherwise.
 - b. Renumbered Rule 41.4.1.4e is a matter of discretion with respect to Education and Day Care facilities in the Residential Hanley Downs Activity Areas. The matter of discretion referred to consideration of 'outdoor living space' and has now been amended to say 'outdoor space'. This reflects the fact that these facilities do not have 'living' spaces in

the same context as residential units.

- c. Renumbered Rule 41.5.1.6 concerns building setbacks, and contains subclauses (i) and (ii). The first subclause states that *any* building may encroach into a setback, while the second provides that accessory buildings can encroach into the setback. We believe it is apparent that the first exception was only intended to apply to residential units, otherwise subclause (ii) is rendered redundant. It is commonplace for district plans to provide setback exceptions for residential units, but more generous setbacks for accessory buildings.
- d. Rule 41.5.2.1 specifies a maximum net floor area for a single commercial activity of 200 m² and includes an advice note that this excludes car parking. As there is a definition of net floor area in Part 2 of the PDP which specifically excludes car parking, the advice note is unnecessary.

14. ISSUE 8 – MISCELLANEOUS MATTERS

14.1 General support

467. Kain Fround³³⁸ generally supported the Jacks Point Zone provisions. Given that various amendments have been made to the objective, policies and rules applicable within the Jacks Point Zone in response to other submissions, we recommend that this submission be accepted in part.

14.2 Providing for a range of housing

- 468. JPL and Westenberg Family Trust³³⁹ (787) consider that the proposed provisions did not achieve the goal of providing a range of housing.
- 469. In the course of the hearing, we noted that a range of housing types, including medium to high density, traditional low density suburban housing, and a more limited number of low density rural residential and rural lifestyle housing sites, would be provided for under the policies and rules resulting from these recommendations. On that basis, we are satisfied that housing choice is provided for in the Jacks Point Zone, and recommend that these submissions be rejected.
- 470. Karen Page³⁴⁰ submitted that residential flats were not anticipated in Jacks Point and proposed that these should be excluded under the rules. Ms Jones contended that she found no evidence to support the submitter's claim that flats have been excluded by covenants on titles. As to excluding flats, we consider that such a restriction would be inappropriate and amount to a form of 'social engineering' which would unreasonably constrain housing choice. While such a restriction may be perceived to serve a purpose of promoting greater exclusivity and status, it would not serve a legitimate resource management purpose. It is recommended that the submission point be rejected.

14.3 Non-notification rules

471. Jacks Point Entities³⁴¹ sought changes to the notification rule contained in the PDP (notified Rule 41.6.1) so that it stated '*notice may be served*' instead of '*shall*'. Rule 41.6 as notified in the PDP was titled "Non—Notification of Applications", and Rule 41.6.1 stated:

- ³³⁹ Submission 787, supported by FS1096, FS1108 and JPR, opposed by FS1219, FS1275, FS1277
- ³⁴⁰ Submission 316, opposed by FS1219

³³⁸ Submission 19

³⁴¹ Submission 762, supported by FS1277, opposed by FS1316

Any application for resource consent for controlled activities shall not require the written consent of other persons and shall not be notified or limited notified.

472. We were informed by Ms Jones that the various chapters in the PDP as notified variously use the words "shall" and "will", and that the use of the word "may" was inconsistent with the wording used in other chapters of the PDP³⁴². She recommended retaining Rule 41.6 as notified for consistency purposes, and because she stated that the rule simply reflects the requirements of the Act. We agree with her and recommend the submission be rejected.

14.4 Design guidelines

- 473. QLDC³⁴³ sought to delete reference to design guidelines in the chapter. Karen Page³⁴⁴ sought to ensure Council approval for any changes to the design guidelines.
- 474. Design guidelines (non statutory) were referenced in the PDP under the introductory 'Zone Purpose' (41.1), and in relation to the Lodge Activity Area. As the reference in the Zone Purpose was to non-statutory guidelines and served a useful function, we agree with Ms Jones that reference to them should be retained.
- 475. In relation to the Lodge Activity Area, we have addressed this matter earlier under paragraphs 11.79–11.88. There we recommended that the reference to the design guidelines be removed on the basis that they are non-statutory in nature, and do not contribute to the effectiveness of the particular rule.

14.5 Drafting Issues

- 476. Three submissions³⁴⁵ sought to change the wording in the text relating to restricted discretionary activities from '*to all of the following*' to '*discretion is restricted to*'. This was supported by FS1277 and opposed by FS1316.
- 477. We noted with other chapters, including the Business chapters (Hearing Stream 8) that the wording suggested by the submitter is in fact more appropriate and should be adopted consistently throughout the PDP. Accordingly we recommend that the submissions be accepted and the further submission in opposition rejected.

14.6 Effects on Residents and Neighbouring Properties

- 478. Several submissions³⁴⁶ sought a new rule that specifically referred to an assessment of effects on neighbouring properties of resource consent applications (an Assessment of Environmental Effects AEE) being required, so that their views could be considered. This was supported by Jacks Point Residents, FS1108 and FS1096, and opposed by FS1275 and FS1219.xxx
- 479. While we can understand the sentiments behind this submission, the requirements for notification, and the content to be addressed in applications, are specifically spelt out in the Resource Management Act (those for an AEE are contained in Clause 2, Schedule 4 of the RMA). For this reason, we do not consider it appropriate to 'qualify' the provisions of the Act which already provide for effects on neighbours to be considered as part of the wider

³⁴² E.g. Rule 13.6.3 of the Wanaka Town Centre reply chapter

³⁴³ Submission 383, opposed by FS1275, FS1277

³⁴⁴ Submission 361

³⁴⁵ Submissions 567, 632 and 762

³⁴⁶ Submissions 185, 207, 603, 787 and JPL

environment, under both the notification and decision-making processes. Consequently, we consider that the amendments sought are not necessary and that the submissions be rejected, and the further submissions in opposition accepted.

14.7 Minor amendments to the Structure Plan

- 480. Jacks Point Entities³⁴⁷ sought minor amendments to the Structure Plan boundaries of the Jacks Point Village (JP) and R(JP-2A) Activity Areas.
- 481. We assume that the changes to the R(JP-2A) Activity Area relates to a 0.84 ha extension to that activity area referred to in Mr Ferguson's evidence³⁴⁸. Given the scale of the Structure Plan map, it is difficult to determine how this can best be illustrated.
- 482. We were uncertain what the 'minor change' to the Jacks Point Village (JP) Activity Area entailed, as the evidence before us related to the extension of this activity area to include the Education (E) Activity area, which is a much more substantial extension.
- 483. We recommend that the submission and further submission in support be accepted in part to the extent of the amendments made throughout this decision with respect to residential activity areas.

15. OVERALL RECOMMENDATIONS

- 484. For the reasons set out above, we recommend that:
 - a. the Council adopt Chapter 41 in the form attached in Appendix 1, including the revised Structure Plan; and
 - b. the Council accept, accept in part or reject the submissions and further submissions as set out in Appendix 2.

For the Hearing Panel

typei

Denis Nugent, Chair Date: 4 April 2018

Appendix 1: Recommended Chapter 41

JACKS POINT



41.1Zone Purpose

The purpose of the Jacks Point Zone is to provide for residential, rural living, commercial, community and visitor accommodation in a high quality sustainable environment comprising residential areas, two mixed use villages and a variety of recreation opportunities and community benefits including access to public open space and amenities.

The village areas and associated residential activities at Jacks Point will be sustainable in their nature, constituting mixed density development, best practice methods of waste disposal and longevity in their quality and built form. The preparation of development controls and non-regulatory design guidelines, in conjunction with provisions of the District Plan and other methods, will ensure provision for the social, economic and cultural wellbeing of the wider community, while also assisting in ecological enhancement and the seamless integration of the built and natural environment.

In addition, the zoning anticipates an 18-hole championship golf course, a luxury lodge, small-scale commercial activities, provision for community facilities, craft and winery activities, outdoor recreation and enhanced access to and enjoyment of Lake Wakatipu.

41.2

Objectives and Policies

41.2.1 Objective - The establishment of an integrated community, incorporating residential living, visitor accommodation, community, and small-scale commercial activities with appropriate regard for landscape and visual amenity values, and within a framework of open space and recreation amenities.

Policies General - Zone Wide

- **41.2.1.1** Require activities to be located in accordance with the a Structure Plan (41.7) to establish the spatial layout of development within the zone and diversity of living and complementary activities, taking into account:
 - a. integration of activities;
 - b. landscape and amenity values;
 - c. road, open space and trail networks;
 - d. visibility from State Highway 6 and from Lake Wakatipu.
- **41.2.1.2** Provide public access from the State Highway to the lake foreshore and to facilitate increased use and enjoyment of the margin and waters of Lake Wakatipu.
- **41.2.1.3** Provide safe and efficient road access from State Highway 6.

- **41.2.1.4** a. Ensure subdivision and development incorporates the design elements shown on the Structure Plan, namely roads, road connections, open space, access connections and trails.
 - b. Ensure the efficient provision of servicing infrastructure, roading and vehicle access.
 - c. Ensure efficient provision of sewage disposal, water supply and refuge disposal services which do not adversely affect water quality or other environmental values.
- **41.2.1.5** Control the take-off and landing of aircraft within the zone.
- **41.2.1.6** Avoid industrial activities.
- **41.2.1.7** Maintain and protect views into the Jacks Point Zone of a predominantly rural and open character when viewed from the lake, and to maintain and protect views across the site to the mountain peaks beyond the lake when viewed from the State Highway.

Residential

- **41.2.1.8** a. Provide for a diversity of living accommodation, including opportunities for farm and rural living at low densities.
 - b. Provide for medium density and small lot housing subject to ensuring the scale and form of built development provides an appropriate standard of residential amenity and design.
- **41.2.1.9** Require that any conventional low density residential development in the Residential Hanley Downs (R(HD)) and Jacks Point (R(JP)) Activity Areas be offset by higher density residential development and common open spaces in order to achieve efficient use of land and infrastructure.
- **41.2.1.10** Maintain or enhance the character and amenity values that exist in the established Jacks Point Residential Activity Areas (R(JP)) as at 31 August 2016, including the high standard of design and landscape elements incorporated into communal open space areas, transport corridors and private lots, and lower average densities compared to the Hanley Downs Residential Activity Areas.
- **41.2.1.11** Enable medium density housing development within the established Jacks Point Residential Activity Areas (R(JP)) subject to the scale and form of built development being appropriate to the character of the Activity Area.
- **41.2.1.12** Recognise the (Hanley Downs) Residential Activity Areas (R(HD)) as being appropriate to accommodate residential development at a greater scale and intensity than elsewhere in the zone.
- **41.2.1.13** Apply residential development controls to protect privacy and amenity, provide access to sunlight, to achieve design cohesion, and to provide appropriate opportunities outdoor living, consistent with the residential density anticipated in that Activity Area.
- **41.2.1.14** Enable commercial activities on primary roads within the Hanley Downs Residential Activity Areas (R(HD)) of a scale limited to servicing the needs of the local community.
- **41.2.1.15** Provide for predominantly low density residential development in the Residential State Highway Activity Areas ((R(HD-SH) and (R(JP-SH)), and appropriately mitigated through landscaping and the provision of open space.

41.2.1.16 Ensure that residential development in the Jacks Point Zone does not dominate views from the State Highway and that any adverse visual impacts are mitigated through landscaping, building design and provision of open space.

Villages and Education

- **41.2.1.17** a. Enable the Jacks Point Village Activity Area (V(JP)) to develop as the vibrant mixed use hub of the Jacks Point Zone, comprising a range of activities including:
 - i. high and medium density residential housing;
 - ii. a small local shopping centre that services the needs of Jacks Point residents and provides for small scale destination shopping and office space;
 - iii. visitor accommodation;
 - iv. education facilities, community activities, healthcare, and commercial recreation activities;
 - v. technology and innovation-based business.
 - b. Enable the Homestead Bay Village Activity Area (V(HB) to develop as a secondary commercial and mixed use centre supporting aquatic activities and the needs of residential activity around Homestead Bay.
- **41.2.1.18** Enable commercial and community activities and visitor accommodation in the Jacks Point Village (V(JP) and Homestead Bay Village (V(HB)) Activity Areas, provided residential amenity, health, and safety are protected or enhanced through:
 - a. compatible hours of operation and noise;
 - b. a high standard of building design;
 - c. the location and provision of open space, buffers and setbacks;
 - d. appropriate landscape mitigation;
 - e. efficient design of vehicle access and car parking; and
 - f. an appropriate scale of activity, and form of building development.
- **41.2.1.19** Encourage high quality urban design throughout the Jacks Point Village (V(JP) and Homestead Bay Village (V(HB)) Activity Areas by:
 - a. requiring all subdivision and development to be in accordance with a Comprehensive Development Plan incorporated in the District Plan, which shall establish an integrated and coordinated layout of open space; built form; roading patterns; pedestrian, cycle access, and carparking; the landuses enabled within the buildings; streetscape design; design controls in relation to buildings and open space; and an appropriate legal mechanism to ensure their implementation;
 - b. requiring the street and block layouts and the bulk, location, and design of buildings to minimise the shading of public spaces and to avoid the creation of wind tunnels;
 - c. encouraging generous ground floor ceiling heights for commercial buildings that are relatively consistent with others in the village; and
 - d. encouraging the incorporation of parapets, corner features for landmark sites, and other design elements

in order to achieve a positive design outcome and providing for a 3 storey building height in the Jacks Point Village Activity Area and 2 storey commercial building height in the Homestead Bay Village Activity Area.

41.2.1.20 Enable the development of education and associated activities and day care facilities within the Education Activity (E) Area, subject to achieving a high standard of urban design.

Open Space

- **41.2.1.21** Recognise the important contribution that the open space areas that adjoin the residential and village areas make to the identity, character, amenity, and outlook of the Jacks Point Zone for residents and visitors.
- **41.2.1.22** Avoid all buildings in the Open Space Golf (OSG) and Open Space Residential Amenity (OSA) Activity Areas other than ancillary small scale recreational buildings on the same site as the activity it is ancillary to, and that are of a design that is sympathetic to the landscape.
- **41.2.1.23** Provide for farming and associated activities, while ensuring that the scale of building and other development associated with those activities does not result in over-domestication of the landscape.
- **41.2.1.24** Enable mining activities within the Open Space Golf (OSG) Activity Area for the development of the Jacks Point Zone provided the adverse environmental effects of the activity are managed.
- **41.2.1.25** Provide for local biodiversity through:
 - a. the protection and enhancement of existing ecological values, in a holistic manner;
 - b. reduction in grazing around wetland areas; and
 - c. the provision of links between grey shrublands, wetlands and the lakeshore escarpment, including indigenous vegetation links between Activity Areas where appropriate.
- **41.2.1.26** Ensure that development within the ecologically sensitive areas of the zone results in a net environmental gain.
- **41.2.1.27** Ensure that subdivision, development and ancillary activities within the Tablelands Landscape Protection Area maintain the character of the landscape.
- **41.2.1.28** Ensure substantial native revegetation of the gully within the lake foreshore and Homesite (HS) Activity Areas which lie within the Tablelands Landscape Protection Area and encourage native planting of the Open Space Activity Areas (OSF, OSL and OSG) within Homestead Bay.
- **41.2.1.29** Provide for the development of lakeside activities and low density residential development in the Homestead Bay area, in a manner which complements and enhances amenity values.

Lodge

41.2.1.30 To provide for travellers accommodation and ancillary facilities within the Lodge (L) Activity Area in a manner consistent with protecting the open character and amenity of the surrounding Open Space Golf (OSG) Activity Area.

41.3.1 District Wide

Attention is drawn to the following District Wide chapters.

1	Introduction	2	Definitions	3	Strategic Direction
4	Urban Development	5	Tangata Whenua	6	Landscapes and Rural Character
25	Earthworks	26	Historic Heritage	27	Subdivision
28	Natural Hazards	29	Transport	30	Energy and Utilities
31	Signs	32	Protected Trees	33	Indigenous Vegetation
34	Wilding Exotic Trees	35	Temporary Activities and Relocated Buildings	36	Noise
37	Designations		Planning Maps		

41.3.2 Interpreting and Applying the Rules

- **41.3.2.1** Any activity which is not provided for within the list of activities below or which is not provided a specific activity status through any other rule within Rule 41.4 Tables 1 5 'Activities located in Jacks Point Zone' shall be a discretionary activity.
- **41.3.2.2** The existence of a farm building either permitted or approved by resource consent under Rule 41.5.4.9 shall not be considered the permitted baseline for residential or other non- farming activity development within the Open Space Activity Areas of the Jacks Point Zone.
- **41.3.2.3** Where provisions refer to the Structure Plan, this shall be taken to mean the Structure Plan contained in Rule 41.7 and Rule 41.4 (Rules Activities) and Rule 41.5 (Standards for Activities). References to the Structure Plan and to Activity Areas are references to the Jacks Point Zone Structure Plan and the Activity Areas identified on that Structure Plan.
- **41.3.2.4** A permitted activity must comply with all the rules listed in the Activity and Standards tables, and any relevant district wide rules.
- **41.3.2.5** Where an activity does not comply with a Standard in Rule 41.5 the Activity Status identified by the Non-Compliance Status column shall apply. Where an activity breaches more than one Standard, the most restrictive status shall apply to the Activity.

41.3

41.3.2.5 The following abbreviations are used within this Chapter.

P Permitted

- C Controlled
 - Non-Complying
- RD Restricted Discretionary

- D Discretionary
- NC Non-Com

PR Prohibited

41.4 Rules - Activities

Table 1	Activities	Located in the Jacks Point Zone	Activity Status
41.4.1	Residenti	al Activity (R)Areas and the Rural Living Activity Area	
	Residenti	al Activities Areas (R)	Р
	41.4.1.1	Residential activities – all Residential Activities Areas unless specified otherwise.	
	Residenti	al State Highway Activity Areas R(SH)	Р
	41.4.1.2	Residential activities and works for the visual mitigation of the effects of development as viewed from the State Highway	
	Rural Livi	ing (RL) Activity Area	C
	41.4.1.3	Residential activities.	
		Control is reserved to:	
		a. the external appearance of buildings with respect to the effect on visual and landscape values of the area;	
		b. the adequacy of infrastructure and servicing;	
		c. the effects of associated earthworks and landscaping;	
		d. access and parking provision;	
		e. the bulk and location of buildings;	
		f. the effects of exterior lighting.	

Table 1	Activities	Located in the Jacks Point Zone	Activity Status
	Residenti	ial R(HD) Activity Areas	С
	41.4.1.4	Educational and Day Care Facilities.	
		Control is reserved to:	
		a. the location and external appearance of buildings;	
		b. setback from roads;	
		c. setback from internal boundaries;	
		d. traffic generation, access and parking;	
		e. provision of outdoor space;	
		f. street scene including landscaping;	
		g. provision for walkways, cycle ways and pedestrian linkages;	
		h. potential noise impacts;	
		i. infrastructure and servicing, including traffic effects.	
	Residenti	ial Activity Areas R(HD) A – E, R(HD-SH) 1, and R(HD-SH)-3	RD
	41.4.1.5	Any residential activity which results in either:	
		a. three or more attached residential units; or	
		b. a density of more than one residential unit per 380 m ² of net site area.	
		Discretion is restricted to:	
		a. external appearance;	
		b. access and car parking;	
		c. traffic generation effects;	
		d. associated earthworks;	
		e. landscaping;	
		f. effects on adjacent sites that are not part of the medium density residential development being applied for;	
		g. bulk and location;	
		h. legal mechanisms proposed in relation to building bulk and location.	

Table 1	Activities	Located in the Jacks Point Zone	Activity Status
	Residenti	ial R(JP) 1 - 3 and R(JP-SH) 4 Activity Areas	RD
	41.4.1.6	Any residential activity which results in either:	
		a. three or more attached residential units; or:	
		b. a density of more than one residential unit per 380 m ² of net site area.	
		Discretion is restricted to:	
		a. external appearance;	
		b. residential amenity values;	
		c. access and car parking;	
		d. associated earthworks.;	
		e. landscaping;	
		f. effects on adjacent sites that are not part of a medium density residential development subject to the application;	
		g. bulk and location;	
		h. legal mechanisms proposed in relation to building bulk and location.	
	Residenti	ial R(HD)A - D and R(SH-HD)1 - 3 Activity Areas	RD
	41.4.1.7	Commercial activities and Community activities including the addition, alteration or construction of associated buildings.	
		Discretion is restricted to:	
		a. location, scale and external appearance of buildings;	
		b. setback from roads;	
		c. setback from internal boundaries;	
		d. vehicle access, street layout and car parking;	
		e. street scene including landscaping;	
		f. enhancement of ecological and natural values;	
		g. provision for walkways, cycle ways and pedestrian linkages;	
		h. scale of the activity;	
		i. noise;	
		j. hours of operation.	
		Except that this rule shall not apply to:	
		a. a single residential unit on any site contained within a separate computer freehold register;	
		b. residential units located on sites smaller than 380 m ² created pursuant to subdivision rules 27.5.5 or 27.7.5.2.	

Table 1	Activities	Located in the Jacks Point Zone	Activity Status
	Residenti	al R(HD)- E Activity Area	RD
	41.4.1.8	Commercial activities, community activities, and visitor accommodation including the addition, alteration or construction of associated buildings.	
		Discretion is restricted to:	
		a. location, scale and external appearance of buildings;	
		b. setback from roads;	
		c. setback from internal boundaries;	
		d. traffic generation;	
		e. vehicle access, street layout and car parking;	
		f. street scene including landscaping;	
		g. enhancement of ecological and natural values;	
		h. provision for walkways, cycle ways and pedestrian linkages;	
		i. scale of the activity;	
		j. noise;	
		k. hours of operation.	

41 JACKS POINT
_
LDC PROPOSED DISTRICT PLAN [PART SIX] DECISIONS VERSION

Table 2	Activities	Located in the Jacks Point Zone – Village and Education Activity Areas	Activity Status		
41.4.2	Village and Education (V), V(HB) and (E) Activity Areas				
	Village Ac	stivity (V) and V(HB) Areas	С		
	41.4.2.1	Any commercial, community, residential or visitor accommodation activity within the Jacks Point (V) or Homestead Bay (HB) Village Activity Areas, including the addition, alteration or construction of associated buildings, provided the application is in accordance with a Comprehensive Development Plan incorporated in the District Plan, which applies to the whole of the relevant Village Activity Area and is sufficiently detailed to enable the matters of control listed below to be fully considered.			
		Control is reserved to:			
		a. the layout and orientation of built form, open spaces, roading pattern, car parking, and pedestrian and cycle access;			
		b. the bulk, location and external appearance of buildings and associated including the creation of active frontages adjacent to roads and public spaces;			
		c. the density and location of any proposed residential activity;			
		d. the location of any proposed commercial and community activity;			
		e. landscaping;			
		f. streetscape design;			
		g. the formulation of design controls in relation to buildings, open space, and streetscapes and an appropriate legal mechanism to ensure their implementation;			
		h. the adequate provision of storage and loading/ servicing areas;			
		i. traffic effects.			
	Education	n (E) Activity Area	С		
	41.4.2.2	Educational and Day Care Facilities.			
		Control is reserved to:			
		a. location and external appearance of buildings;			
		b. setback from roads;			
		c. setback from internal boundaries;			
		d. outdoor living space;			
		e. street scene including landscaping;			
		f. provision for walkways, cycle ways and pedestrian linkages;			
		g. noise;			
		h. infrastructure and servicing, including traffic effects.			

Table 3	Activities	Located in the Jacks Point Zone – Lodge Activity Area	Activity Status
41.4.3	Lodge (L)	Activity Area	
	Lodge Ac	tivity Area (L)	
	41.4.3.1	Visitor accommodation activities, restaurants, and conference facilities.	D
	Buildings		
	41.4.3.2	Buildings (including the addition, alteration or construction of buildings).	RD
		Discretion is restricted to:	
		a. the external appearance of buildings with respect to the effect on visual and landscape values of the area;	
		b. infrastructure and servicing;	
		c. associated earthworks and landscaping;	
		d. access and parking;	
		e. bulk and location;	
		f. exterior lighting.	
	41.4.3.3	Any tennis court (including fencing) located within Lodge Area 2, and any outdoor swimming pool (including fencing) located within any Lodge Area (except spa pools less than 9m ² and located within any Lodge Activity Area) provided:	С
		i. the tennis court surfaces are either dark green or grey in colour; and	
		ii. any tennis court fencing is chain mesh or similar, and grey in colour.	
		Control is reserved to:	
		a. associated earthworks and landscaping;	
		b. colour;	
		c. fencing, including any glare resulting from the location and orientation of glass pool fencing.	
	41.4.3.4	Any tennis court (including fencing) located within Lodge Area 2 and any outdoor swimming pool (including fencing) located within any Lodge Area that does not comply with Rule 41.4.3.3(i) and (ii), with discretion restricted to those matters listed in Rule 41.4.3.3 (a) - (c).	RD
	41.4.3.5	Except as provided for in Rules 41.4.3.3 and 41.4.3.4, any outdoor tennis court located within the Lodge Activity Areas.	NC

Activities	Located in the Jacks Point Zone – Open Space and Homesite Activity Areas	Activity Status
Open Spa	ce (OS) and Homesite (HS) Activity Areas	
Open Spa	ce Golf (OSG) Activity Area	
41.4.4.1	Indigenous revegetation and outdoor recreation activities, including the development and operation of golf courses, associated earthworks, green keeping, driving range, administrative offices associated with golf, sales, and commercial instruction.	Р
Open Spa	ce Golf (OSG) Activity Area, except within the Lake Shore Landscape Protection Area	
41.4.4.2	Any administrative offices and buildings ancillary to outdoor recreation activities.	С
	Control is reserved to:	
	a. the external appearance of buildings with respect to the effect on visual and landscape values of the area;	
	b. the adequacy of Infrastructure and servicing;	
	c. the effects of associated earthworks and landscaping;	
	d. access and parking provision;	
	e. the bulk and location of buildings;	
	f. the effects of exterior lighting.	
Open Spa	ce Golf (OSG) Activity Area	
41.4.4.3	Any buildings within a Landscape Protection Area, or any buildings other than administrative offices and buildings ancillary to outdoor recreation activity; and any activities other than those specified under Rules 41.4.4.2 and 41.4.4.4.	D
Open Spa	ce Golf (OSG) Activity Area	
41.4.4.4	The mining of rock and aggregate and/or gravel for use anywhere within the Jacks Point Zone.	D
Open Spa	ce Landscape (OSL) Activity Area	
41.4.4.5	Pastoral and arable farming, endemic revegetation, and pedestrian and cycle trails	Р
-		
41 4 4 6	Any building within a Landscape Protection Area, or any building other than ancillary to farming activity	D
		C
	Control is reserved to:	_
	a. the external appearance of buildings with respect to the effect on visual and landscape values of the area;	
	e. the bulk and location of buildings;	
	f. the effects of exterior lighting.	
	Open Spa Open Spa 41.4.4.1 Open Spa 41.4.4.2 Open Spa 41.4.4.2 Open Spa 41.4.4.3 Open Spa 41.4.4.3 Open Spa 41.4.4.3 Open Spa 41.4.4.3 Open Spa 41.4.4.3	associated earthworks, green keeping, driving range, administrative offices associated with golf, sales, and commercial instruction. Open Space Golf (OSG) Activity Area, except within the Lake Shore Landscape Protection Area 41.4.4.2 Any administrative offices and buildings ancillary to outdoor recreation activities. Control is reserved to: a. the external appearance of buildings with respect to the effect on visual and landscape values of the area; b. the adequacy of Infrastructure and servicing; c. the effects of associated earthworks and landscaping; d. access and parking provision; e. the bulk and location of buildings; f. the effects of exterior lighting. Open Space Golf (OSG) Activity Area 41.4.4.3 Any buildings within a Landscape Protection Area, or any buildings other than administrative offices and buildings ancillary to outdoor recreation activity; and any activities other than those specified under Rules 41.4.4.2 and 41.4.4.4 Open Space Golf (OSG) Activity Area 41.4.4.5 Pastoral and arable farming, endemic revegetation, and pedestrian and cycle trails. Open Space Landscape (OSL) Activity Area 41.4.4.6 Any building within a Landscape Protection Area, or any building other than ancillary to farming activity. 41.4.4.7 Any farm building within a Landscape Protection Area, or any building other than ancillary to farming activity. 41.4.4.7 Any farm building within a Landscape Protection Area, or any building other than ancillary to farming activity. 41.4.4.7 Any farm building within a Landscape Protection Area. Control is reserved to: a. the external appearance of buildings with respect to the effect on visual and landscape values of the area; b. the adequacy of Infrastructure and servicing; c. the effects of associated earthworks and landscape in; d. access and parking provision; e. the built and location of buildings with respect to the effect on visual and landscape values of the area; b. the adequacy of Infrastructure and servicing; c. the effects of associated earthworks and landscaping;

Table 4	Activities Located in the Jacks Point Zone – Open Space and Homesite Activity Areas	Activity Status
	Open Space Residential Amenity (OSA) Activity Area	
	41.4.4.8 Any buildings within the Highway Landscape Protection Area.	Р
	41.4.4.9 Recreation amenities, playgrounds, landscaping, pedestrian and cycle trails, lighting, stormwater retention, and underground services.	Р
	Open Space Residential Amenity (OSA) Activity Area	
	41.4.10 Any buildings ancillary to outdoor recreation activity.	С
	Control is reserved to:	
	a. the external appearance of buildings with respect to the effect on visual and landscape values of the area;	
	b. the adequacy of Infrastructure and servicing;	
	c. the effects of associated earthworks and landscaping;	
	d. access and parking provision;	
	e. the bulk and location of buildings;	
	f. the effects of exterior lighting.	
	Open Space Residential Amenity (OSA) Activity Area	
	41.4.11 Any building other than those ancillary to outdoor recreation activity.	D
	Open Space - Horticultural (OSH) Activity Area	
	41.4.4.12 Horticultural activities and accessory buildings and activities, and residential activities.	D
	Open Space - Residential (OSR) Activity Areas	
	41.4.4.13 OSR South	D
	No more than 39 residential units.	
	41.4.14 OSR North	
	No more than 10 residential units.	

41 JACKS POINT
SION
S VER
SION
DECI
[XIS]
AN [PART SIX] DEC
RICT F
DISTI
C PROPOSED DI STRICT P
LDCF
0

Table 4	Activities Located in the Jacks Point Zone – Open Space and Homesite Activity Areas	Activity Status
	Open Space Boating Facilities Activity Area OS (BFA)	
	41.4.4.15 A double boat ramp, jetty, a weather protection feature or breakwater, a boat shed and associated boat/trailer/car parking and public facilities, provided that all facilities are available for public use.	RD
	Discretion is restricted to:	
	a. effects on natural character;	
	b. effects on landscape and amenity values;	
	c. effects on public access to and along the lake margin;	
	d. external appearance, colours and materials;	
	e. location.	
	Open Space Wetland (OSW) Activity Area	
	41.4.16 Structures restricted to those necessary to develop pedestrian access (e.g. boardwalks), fences, or other structures relating to the protection and enhancement of biodiversity and ecological values.	D
	Homesite (HS) Activity Area	
	41.4.17 No more than one residential building located within a Homesite (HS) Activity Area.	С
	Control is reserved to:	
	a. the external appearance of buildings with respect to the effect on visual and landscape values of the area;	
	b. infrastructure and servicing;	
	c. associated earthworks and landscape;	
	d. access and parking;	
	e. bulk and location;	
	f. exterior lighting;	
	g. the protection and enhancement of the wetland areas adjacent to the Homesite (HS) Activity Area;	
	h. the implementation and maintenance of the comprehensive vegetation plan.	
	41.4.4.18 Any tennis court (including fencing) and any outdoor swimming pool (including fencing) located within a Homesite Area (except spa pools less than 9m ²) provided:	С
	i. the tennis court surfaces are either dark green or grey in colour; and	
	ii. any tennis court fencing is chain mesh or similar, and grey in colour.	
	Control is reserved to:	
	a. associated earthworks and landscaping;	
	b. colour;	
	c. fencing, including any glare resulting from the location and orientation of glass pool fencing.	

Table 4	Activities Located in the Jacks Point Zone – Open Space and Homesite Activity Areas	Activity Status
	41.4.4.19 Any tennis court (including fencing) and any outdoor swimming pool (including fencing) located in a Homesite Area that does not comply with Rule 41.4.4.18(i) and (ii), with discretion restricted to those matters listed in Rule 41.4.4.18 (a) - (c).	RD
	41.4.4.20 Except as provided for in Rules 44.4.4.18 and 44.4.4.19, any outdoor tennis court located within a Homesite Area or the Tablelands Landscape Protection Area.	NC
	Open Space Foreshore (OSF) Activity Area	
	41.4.4.20 The regeneration of native endemic species and retention of open space	Р

Table 5	Activities	Located in the Jacks Point Zone – Zone Wide Activities	Activity Status		
1.4.5	Jacks Poi	int Zone – Zone Wide Rules			
	41.4.5.1	Sale of Liquor	RD		
		Premises licensed for the sale of liquor (including both off-licenses and on- licenses).			
		Discretion is restricted to:			
		a. location;			
		b. scale of the activity;			
		c. residential amenity values;			
		d. noise;			
		e. hours of operation;			
		f. car parking and vehicle generation.			
	41.4.5.2	State Highway Mitigation	С		
		Mitigation works undertaken within the location shown on the Structure Plan.			
		Control is reserved to:			
		 a. the creation of a comprehensively designed landscape edge to the northern part of the zone within the OSA and R (HD – SH) 1 Activity Areas; 			
		 mitigation of the visual impacts of potential buildings when viewed from State Highway 6 through earth contouring and vegetation (at maturity), within Activity Areas R(HD-SH) – 1 and R(HD-SH)- 2 and RHD-SH) 3; 			
		c. maintaining views across the zone to the mountains located against the western shores of Lake Wakatipu;			
		d. appropriate plant species, height at planting and at maturity; and			
		e. provision for on-going maintenance and ownership.			
	41.4.5.3	Informal Airports			
		a. emergency landings, rescues, firefighting and activities ancillary to farming activities;	Р		
		b. informal Airports limited to the use of helicopters.	D		
	41.4.5.4	The establishment and operation of Airport Activity or Aerodrome other than those allowed by Rules 41.4.5.3(a) and 41.4.5.3(b), including Informal Airports used by fixed wing aircraft.	D		
	41.4.5.5	Factory Farming	NC		
	41.4.5.6	41.4.5.6 Forestry Activities All forestry activities, excluding harvesting of forestry which existed as at 31 August 2016.			
	41.4.5.7	Mining Activities	NC		
		With the exception of the mining of rock and/or aggregate and/or gravel provided for by Rule 41.4.4.			
	41.4.5.8	Industrial Activities	NC		

Table 5	Activities Located in the Jacks Point Zone – Zone Wide Activities	Activity Status
	41.4.5.9 Landfill	NC
	41.4.5.10 Panelbeating, spraypainting, motor vehicle, repair or dismantling fibreglassing, sheet metal work, bottle or scrap storage, motorbody building, fish or meat processing.	PR
	41.4.5.11 Any activity requiring an Offensive Trade Licence under the Health Act 1956.	PR

41.5

Rules - Activity Standards

Table 6	Standards	o for activities	located in the Jacks Point Zone - Residential Activity Areas	Non-compliance Status
41.5.1	Residenti	al Activity Are	a	
41.5.1	Density		RD	
	41.5.1.1	The average der follows:	nsity of residential units within each of the Residential Activity Areas shall be as	Discretion is restricted to: a. residential amenity values;
		R(JP) – 1	13 – 19 per Ha	b. traffic, access, parking;
		R(JP) – 2A	14 – 33 per Ha	c. adequacy of infrastructure.
		R(JP) – 2B	14 – 15 per Ha	
		R(JP) – 3	14 per Ha	
		R(JP-SH) – 1	10 per Ha	
		R(JP-SH) – 2	9 per Ha	
		R(JP-SH) – 3	5 – 27 per Ha	
		R(JP-SH) – 4	5 – 12 per Ha	
		R(HD-SH) – 1	12 – 22 per Ha	
		R(HD-SH) – 2	2 – 10 per Ha	
		R(HD) – A	17 – 26 per Ha	
		R(HD) – B	17 – 26 per Ha	
		R(HD) – C	15 -22 per Ha	
		R(HD) – D	17 – 26 per Ha	
		R(HD) – E	25 – 45 per Ha	
		R(HD) – F	17 – 24 per Ha	
		RL	2 per Ha	
		vested or held a non-residential is to be develop cumulatively wi Activity Area. W	e calculated on the net area of land available for development and excludes land as reserve, open space, public access routes or roading and excludes sites used for activities. Within the Residential Areas of Hanley Downs, if part of an Activity Area bed or subdivided, compliance must be achieved within that part and measured ith any preceding subdivision or development which has occurred with that Vithin the Jacks Point Residential Activity Areas, density shall be calculated and net area of land across the whole Activity Area, as defined in 41.5.1.1 above.	

Table 6	Standards	for activities located in the Jacks Point Zone - Residential Activity Areas	Non-compliance Status
	Building H	leight	NC
	41.5.1.2	The maximum height of buildings shall be:	
		a. Residential (R) Activity Areas 8m	
		b. Rural Living Activity Areas 5m	
		c. All other buildings and structures 4m	
	41.5.1.3	Notwithstanding Rule 41.5.1.2, where	RD
		a. any medium density residential housing development has been consented under Rules 41.4.1.5 or 41.4.1.6; or	Discretion is restricted to: a. visual dominance;
		b. on sites smaller than 380m ² created by subdivision;	 b. external appearance;
		The maximum height of buildings may exceed the maximum height stated in Rule 41.5.1.2, up to a	c. the scale and extent of building portions that
		maximum of 3 storeys or 10m (whichever is lesser).	exceed three stories or 10m.
	41.5.1.4	Recession Planes	RD
		Within the R(HD) and R(HD-SH) Activity Areas:	Discretion is restricted to:
		In addition to the maximum height of buildings specified under Rule 41.5.1.2, buildings shall	a. privacy effects;
		comply with the following recession plane requirements:	b. access to sunlight and the impacts of shading;
		a. No part of any building shall protrude through the following recession lines inclined towards the site at an angle of 45° and commencing at 2.5m above ground level at any given point	c. effects upon access to views of significance;
		along any internal site boundary.	d. visual dominance and external appearance.
		i. Northern Boundary: 2.5m and 55 degrees;	
		ii. Western and Eastern Boundaries: 2.5m and 45 degrees;	
		iii. Southern Boundaries: 2.5m and 35 degrees;	
		Except that within the Residential Hanley Downs (R (HD)) Activity areas, this rule shall not apply:	
		I. Sites smaller than 380m ² created by subdivision;	
		II. A medium density residential development consented under Rule 41.4.1.5;	
		b. Application of recession line rules – clarification:	
		i. Gable end roofs may penetrate the building recession plane by no more than one third of the gable height;	
		c. A recession line restriction shall not apply to accessory buildings nor common walls shared at a boundary and parts of buildings that do not extend beyond the length of that wall.	
		Advice Note: Refer to Definitions for detail of the interpretation of recession planes.	

Table 6	Standards	for activities located in the Jacks Point Zone - Residential Activity Areas	Non-compliance Status
	41.5.1.5	Building Coverage	RD
		a. on any site within the R(JP), R(JP-SH) Activity Areas, buildings shall not exceed a maximum site coverage of 45%; and	Discretion is restricted to:
		b. (on any site within the R(HD) and R(HD-SH) Activity Areas, buildings shall not exceed a	a. urban design;
		maximum site coverage of 50%.	b. effects on amenity values for neighbours;
		Except that:	c. the character of the Activity Area;
		Residential activity in the R(JP), R(JP-SH), R(HD), and R(HD-SH) Activity Areas consented under Rule 41.4.6 (medium density residential development) or under Rule 27.7.5.2 or 27.5.5, shall not exceed a maximum site coverage of 60%.	d. stormwater management.
	Building S	etbacks	RD
	41.5.1.6	Buildings for all activities, except for buildings located on sites smaller than 380m ² and created	Discretion is restricted to:
		pursuant to subdivision Rules 27.5.5 and 27.7.5.2, shall be subject to the following minimum setback rules:	a. bulk, height and proximity of the building façade to the boundary;
		a. two setbacks of 4.5m, with all remaining setbacks of 2m; or	b. the impact on neighbours' amenity values;
		b. one setback of 6m, one setback of 3.5m and all other setbacks of 2m;	c. loss of daylight;
		Except that:	d. access to sunlight.
		 any residential unit may encroach into a setback by up to 1m for an area no greater than 6m² provided the component of the building infringing the setback has no windows or openings; 	
		accessory buildings for residential activities, including garages, may encroach into the setback where they are no more than 3.5m in height and where no windows or open- ings are orientated toward an internal boundary;	
		iii. no setbacks are required when buildings share a common wall at the boundary.	
	41.5.1.7		RD
		a. In the Residential (Hanley Downs) Activity Areas, there shall be one internal setback of 4.5m with all remaining internal setbacks of 2m and a road set back of at least 3m, provided that	Discretion is restricted to:
		any garage is set back at least 4.5m from the road boundary.	a. bulk, height and proximity of the building façade to the boundary;
		b. No setbacks are required when buildings share a common wall at the boundary.	b. the impact on neighbours' amenity values;
			c. shading and access to sunlight.
	Retail Act	ivities	NC
	41.5.1.8	Retail activities within the R(HD) Activity Areas shall be located within 120 metres of the Primary Road shown on the Structure Plan or within 120 metres of its final formed location.	
	41.5.1.9	The total gross floor area of all commercial activities, excluding associated car parking, in the R(HD) A Activity Area shall not exceed 550m ² across all of that Activity area.	NC

Table 6	Standards for activities located in the Jacks Point Zone - Residential Activity Areas	Non-compliance Status		
	State Highway Noise	RD		
	41.5.1.10 Any residential activities located within 80 m of the seal edge of State Highway 6, shall be designed and constructed to meet noise perfor-mance standards for noise from traffic on the State Highway that will not exceed 35dBA Leq(24 hour) in bedrooms and 40 dBA (Leq (24 hour) for other habitable rooms in accordance with the satisfactory sound levels recommended by Australian and New Zealand Standard AS/NZ2107:2000 Acoustics Recommended design sound levels and	Discretion is restricted to: a. residents' health and residential amenity.		
	reverberation times for building interiors.			
	Planting – Jacks Point Residential Activity Areas	RD		
	41.5.1.11 On any site within a Residential Jacks Point R (JP) Activity Area at least 75% of all trees and shrubs	Discretion is restricted to:		
	planted shall be from the species identified on the Jacks Point plant list contained within Part 41.8.	a. any effects on nature conservation values;		
	Percentages are in terms of overall plant numbers.	 effects on landscape character and visual amenity. 		

Table 7	Standards Areas	s for activities located in the Jacks Point Zone – Village and Education Activity		Non-compliance Status
41.5.2	Village an	nd Education Activity Areas		
	Scale of 0	Commercial Activity	D	
	41.5.2.1 The maximum net floor area for any single commercial activity (as defined in chapter 2) shall be 200m ² .			
	For the purpose of Rule 41.5.2.1, commercial activities are as defined in Chapter 2, but excludes markets, showrooms, professional, commercial and administrative offices, service stations, and motor vehicle sales.			
	Building	Coverage	RD	
	41.5.2.2	On any site within the (E) Activity Area, buildings shall not exceed a maximum site coverage of 45%.	Disc	retion is restricted to:
			a.	urban design;
			b.	effects on amenity values for neighbours (particularly in adjoining residential activity areas) and the character of the (E) Activity Area;
			b.	stormwater management.

Table 7	Standards Areas	for activities located in the Jacks Point Zone – Village and B	ducation Activity	Non-compliance Status
	41.5.2.3	Within the Jacks Point Village JP(V) and the Homestead Bay V(HB) Activi		RD
		coverage, calculated across the total Activity Area, shall not exceed 60%		Discretion is restricted to:
				a. urban design;
				b. effects on amenity values for neighbours and the character of the Activity Area;
				c. stormwater management.
	Building I	leight		NC
	41.5.2.4	The maximum height of buildings shall be:		
		a. Homestead Bay Village (V-HB) Activity Area 10m		
		b. Jacks Point Village (V-JP) Activity Area 12m and compris	ng no more than 3 storeys	
		c. Education Precinct (E) Activity Area 10m		
		d. all other buildings and structures 4m		
	Residenti	al Units	NC	
	41.5.2.5	In the V(HB) Activity Area, no residential units may be constructed until within the Open Space Foreshore Activity Area has been planted with n		

Table 8	Standards	o for activities located in the Jacks Point Zone – Lodge Activity Area	Non-compliance Status
41.5.3	Lodge Ac	tivity Area	
	Building S	Setback	RD
	45.5.3.1	In Lodge Activity Area denoted as L(3) on the Structure Plan, buildings and structures shall be set	Discretion is restricted to:
		back a minimum of 10m from the activity area boundary.	a. the outdoor car parking areas with respect to the effects on visual and landscape values;
			b. the effectiveness of mounding and planting at screening buildings and car parking and the shape and design of earthworks, including their relationship to existing landforms.
	Building I	Height	RD
	45.5.3.2	In the Lodge (L) Activity Area, the maximum height of any building shall be 7.5m.	Discretion is restricted to:
			a. visual dominance;
			b. external appearance;
			c. the scale and extent of the portions that exceed 5m.

Table 9	Standards Areas	for activities located in the Jacks Point Zone – Open Space and Homesite Activity		Non-compliance Status
41.5.4	Open Spa	ce (OS) and Homesite (HS) Activity Areas		
	Boundarie	es of Open Space Activity Areas	D	
	45.5.4.1	The boundaries of Open Space Activity Areas are shown indicatively and may be varied by up to 20m and the exact location and parameters are to be established through the subdivision process. Development prior to such subdivision occurring, which would preclude the creation of these open spaces, shall be contrary to this rule.		
	Open Space - Subdivision		D	
	41.5.4.2	Within any open space area created by subdivision, in accordance with (Rules 41.5.4.1 and 27.7.5.1), there shall be no building.		
	Building C	Coverage – Homesite (HS) Activity Area	RD	
	41.5.4.3	Within any Homesite (HS) Activity Area, buildings shall not exceed a total building footprint of	Disc	retion is restricted to:
		1,000m ² within each homesite.	a.	the external appearance of buildings with respect to the effect on visual and landscape values of the area.;
			b.	associated earthworks and landscaping;
			c.	bulk and location;
			d.	visibility of the building from State Highway 6 and Lake Wakatipu.

Table 9	Standards Areas	s for activities loo	cated in the Jacks Po	int Zone – Open S _l	pace and Homesite Activity	Non-compliance Status
	Building I	neight relative to	o ground level – Hom	esite (HS) Activity	Area	NC
	45.5.4.4	The maximum heig Homesite, as follow	ght for any building shall b vs:	pe 5m above the datu	m level specified for each	
		Homesite	Datum (mas)	Homesite	Datum (mas)	
		HS1	372.0	HS19	372.0	
		HS2	381.0	HS20	377.2	
		HS3	381.0	HS21	372.5	
		HS4	377.0	HS22	374.0	
		HS5	388.0	HS23	371.5	
		HS6	382.0	HS24	372.4	
		HS7	379.0	HS25	373.0	
		HS8	386.5	HS26	378.1	
		HS9	389.0	HS27	388.0	
		HS10	395.0	HS28	392.6	
		HS11	396.0	HS29	385.5	
		HS12	393.0	HS30	395.9	
		HS13	399.0	HS31	393.7	
		HS14	403.0	HS32	384.8	
		HS15	404.0	HS33	385.8	
		HS16	399.5	HS34	399.0	
		HS17	394.5	HS35	405.0	
		HS18	392.5			
	Revegeta	tion – Homesite	(HS) Activity Area			D
	41.5.4.5	specified within th re-vegetated for th of the lot or title w the purposes of th	is rule has been re-vegeta ne purposes of this rule sh ithin which the Homesite is rule no account shall be	ted with native vegeta all be the greater of 3, (HS) Activity Area is sin taken of any native ve	unless and until an area as ation. The area required to be 000m ² or 20 per cent of the area tuated, whichever is greater. For egetation existing at the date of which the Homesite (HS) Activity	

Table 9	Standards Areas	o for activities located in the Jacks Point Zone – Open Space and Homesite Activity	Non-compliance Status
	Building I	Height	NC
	41.5.4.6	The maximum height of buildings shall be:	
		a. Homesite Activity Area 5 m	
		b. all other buildings and structures 4 m	
	Residenti	al Units	NC
	41.5.4.7	In the OSH, OSR, and OS Activity Areas, no residential units may be constructed until 80% of the freehold land within the Open Space Foreshore Activity Area has been planted with native endemic species.	
	Standard	s for Building	RD
	41.5.4.8	Within the Open Space - Horticultural (OSH) Activity Area:	Discretion is restricted to:
		a. there shall be no more than 15 building platforms;	a. the external appearance of buildings with respect to the effect on visual and landscape
		b. those 15 building platforms referred to in (a) above are confined to 3 or 4 clusters; and	values of the area;
		c. no building is to be erected prior to the horticultural activity being planted.	b. associated earthworks and landscaping;c. bulk and location;
			d. visibility of the building from State Highway 6 and Lake Wakatipu.
	Farm buil	dings within the Open Space Landscape (OSL) Protection Activity Area	RD
	41.5.4.9	The construction, replacement or extension of a farm building within the Open Space Landscape	Discretion is restricted to:
		Activity Area shall meet the following standards:	a. the extent to which the scale and location of
		a. the landholding the farm building shall be located within is greater than 100 ha; and	the farm building is appropriate in terms of:
		b. the density of all buildings on the landholding site, inclusive of the proposed building(s) does not exceed one farm building per 50 hectares on the site; and	i. rural amenity values;
		c. if located within the Peninsula Hill Landscape Protection Area or the Lakeshore Landscape	ii. landscape character; iii. privacy, outlook, and rural
		Protection Area, the farm building shall be less than 4m in height and the ground floor area shall be no greater than 100m ² ; and	amenity from adjoining properties;
		d. if located elsewhere, the farm building shall be less than 5m in height and the ground floor area shall be no greater than 300m ² ; and	iv. visibility, including lighting;
		e. farm buildings shall not protrude onto a skyline or above a terrace edge when viewed from adjoining sites, or formed roads within 2km of the location of the proposed building.	v. scale; vi. location.

Table 9	Standards for activities located in the Jacks Point Zone – Open Space and Homesite Activity Areas	Non-compliance Status	
	Planting and Cultivation - Landscape Protection and Tablelands Areas	D	
	41.5.4.10 Within the Highway Landscape Protection Area (refer Structure Plan 41.7) the planting and/or growing of any tree shall not obscure views from the State Highway to the mountain peaks beyond the zone.	1	
	41.5.4.11 Within the Peninsula Hill Landscape Protection Area (refer Structure Plan 41 7) the planting and/ or cultivation of any tree or shrub shall be indigenous and characteristic of the Peninsula Hill escarpment (i.e. grey shrubland and tussock grassland on exposed sites and beech forest on sheltered sites).	D	
	41.5.4.12 Within the Lakeshore Landscape Protection Area (refer Structure Plan 41.7) the planting and/ or cultivation of any tree or shrub shall be indigenous and characteristic of the Lake Wakatipu foreshore (i.e. broadleaf forest, grey shrubland and tussock grassland plant communities).	D	
	41.5.4.13 Within the Tablelands Area (refer Structure Plan 41.7), there shall be no exotic vegetation planted and/or cultivated, with the exception of:	D	
	a. grass species if local and characteristic of the area; and		
	b. other vegetation if it is:		
	i. less than 0.5 metres in height; and		
	ii. less than 20 square metres in area; and within10 metres of a building; and		
	iii. intended for domestic consumption.		
	41.5.4.14 Within the OSR Activity Area, at least 50% of any site shall be planted in native vegetation, prior to building.	RD Discretion is restricted to any effects on nature conservation values.	
	Open Space Wetlands (OSW) Activity Area	NC	
	41.5.4.15 There shall be no development, landscaping, and/or earthworks within 7 metres of the Wetland Activity area identified on the Structure Plan, except to enable development of pedestrian access (including boardwalks), the erection of fences to control stock or other structures related to the protection of these areas, or to undertake ecological enhancement, including the removal of plant pests.		
	Fencing	D	
	41.5.4.16 There shall be no fences or walls within the boundary of any lot or title within the Tablelands Landscape Protection Area (refer Structure Plan) outside of any Homesite (HS) Activity Area or approved building platform, except for fencing between stock managed areas and areas retired from stock and for the purpose of demarcating private land from land accessible to the public as a result of the creation of public walkways additional to those walkways identified as "Public Access Route" on the Structure Plan. Any such fencing shall be post and wire only.		

Table 9	Standards for activities located in the Jacks Point Zone – Open Space and Homesite Activity Areas		Non-compliance Status
	Temporary and Permanent Storage of Vehicles		NC
		andscape Protection Area (refer Structure Plan), but excluding the Areas, there shall be no temporary or permanent siting of:	
	a. motor vehicles, tra	ilers, caravans, boats or similar objects;	
	b. storage container toilets and shelter	s, workshops, offices, sheds, huts or similar structures (other than public); and	
	c. scaffolding or sim	ilar construction materials.	
	Except for temporary fi side of an event.	ming towers erected during an event and for no more than 7 days either	

Table 10	Standards	o for activities located in the Jacks Point Zone – Zone Wide Standards	Non-compliance Status
41.5.5	General Z	Cone Wide Standards	
	Structure	Plan	D
	41.5.5.1	Development shall be undertaken in general accordance with the Structure Plan in Part 41.7. For the purposes of interpreting this rule, the following shall apply:	
		a. a variance of up to 120m from the location and alignment shown on the Structure Plan of the Primary Roads, and their intersections with State Highway 6, shall be acceptable;	
		 Public Access Routes and Secondary Roads may be otherwise located and follow different alignments provided that any such alignment enables a similar journey; 	
		c. development shall facilitate a road connection at each Key Road Connection shown on the Structure Plan to enable vehicular access to roads which connect with the Primary Roads, provided that a variance of up to 50m from the location of the connection shown on the Structure Plan shall be acceptable.	
	Setbacks	from the zone boundary	RD
	41.5.5.2	Buildings or structures shall be set back a minimum of 20m from the zone boundary, except this rule shall not apply to the Boating Facilities (BFA) Activity Area.	Discretion is restricted to:
	41101012		a. bulk, height and proximity of the building facade to the boundary;
			b. the impact on neighbours amenity values;
			c. shading and access to sunlight.

