
Appendix C - A copy of the relevant parts of the decision; and



Zone Purpose

The High Density Residential Zone provides for efficient use of land within close proximity to town centres that is easily accessible by public transport, cycle and walk ways. In conjunction with the Medium Density Residential Zone, the zone plays a key planning role in minimising urban sprawl and consolidating growth in existing urban areas.

In Queenstown, the High Density Residential zone enables taller buildings than in the other residential zones, subject to high design quality. In Wanaka, lower building heights are anticipated, accounting for its distinctive urban character, however relatively high densities are still achievable. Such development will result in a greater diversity of housing supply, help support the function and vibrancy of town centres, and reduce reliance on private transport. Over time, low-rise apartments and terraced housing are envisaged to become commonplace within the zone.

Development in the zone will facilitate effective non-vehicular connections and access to high quality public open space.

Development controls provide minimum protections for existing amenity values, and are otherwise prioritised towards enabling the community's wellbeing by promoting growth and development. Given the focus on intensification, moderate to substantial change is anticipated including to both public and private views as the character of land within the zone develops into one that is characteristically urban.

Small scale commercial activities are enabled, either to support larger residential developments, or to provide low impact local services.

Small scale community facilities are anticipated, given the need for community activities within residential areas. However, large scale community facilities are not anticipated as this will reduce the effectiveness of the zone at its primary purpose of accommodating housing.

Objectives and Policies

9.2.1 Objective – High density housing development occurs in urban areas close to town centres, to provide greater housing diversity and respond to expected population growth.

Policies 9.2.1.1 Provide sufficient high density zoned land that enables diverse housing supply and visitor accommodation close to town centres.

> 9.2.1.2 Promote high density development close to town centres to reduce private vehicle movements, maximise walking, cycling and public transport patronage and reduce the need for capital expenditure on infrastructure.

9.2.2	9.2.2 Objective - High density residential development provides a positive contribution to the environment through quality urban design.				
Policies	9.2.2.1	Require that development within the zone responds to its context, with a particular emphasis on the following essential built form outcomes:			
		a. achieving high levels of visual interest and avoiding blank or unarticulated walls or facades;			
		 achieving well-overlooked, activated streets and public open spaces, including by not visually or spatially dominating street edges with garaging, parking or access ways; 			
		c. achieving a variation and modulation in building mass, including roof forms;			
		 use landscaped areas to add to the visual amenity values of the development for on-site residents or visitors, neighbours, and the wider public. 			
	9.2.2.2	Support greater building height where development is designed to achieve an exemplary standard of quality, including its environmental sustainability.			
9.2.3	of exist	ve – High density residential development maintains a minimum ing amenity values for neighbouring sites as part of positively uting to the urban amenity values sought within the zone.			
Policies	9.2.3.1	Apply recession plane, building height, yard setback and site coverage controls as the primary means of ensuring a minimum level of neighbours' outlook, sunshine and light access, and privacy will be maintained, while acknowledging that through an application for land use consent an outcome superior to that likely to result from strict compliance with the controls may well be identified.			
	9.2.3.2	Ensure the amenity values of neighbours are adequately maintained.			
	9.2.3.3	Ensure built form achieves privacy for occupants of the subject site and neighbouring residential sites and units, including through the use of building setbacks, offsetting habitable windows from one another, screening, or other means.			
9.2.4		ve – Small-scale community activities are provided for where e best located in a residential environment close to residents.			
Policies	Policies 9.2.4.1 Enable the establishment of small-scale community activities where adverse effects on residential amenity values such as noise, traffic and visual impact can be avoided or mitigated.				

9.2.5	•	ve – Commercial development is small-scale and generates all amenity value impacts.				
Policies	9.2.5.1	Ensure that any commercial development is of low scale and intensity, and does not undermine the local transport network or availability of on-street vehicle parking for non-commercial use.				
	9.2.5.2	Ensure that any commercial development is of a design, scale and appearance compatible with its surrounding context.				
9.2.6	existing	ve - High density residential development will efficiently utilise g infrastructure and minimise impacts on infrastructure and ort networks.				
Policies	9.2.6.1	Require development to provide or enhance connections to public places and active transport networks (walkways, trails and cycleways) where appropriate.				
	9.2.6.2	Require development to provide facilities to encourage walking and cycling where appropriate.				
	9.2.6.3	Ensure access and parking is located and designed to optimise the connectivity, efficiency and safety of the district's transport networks, including the consideration of a reduction in required car parking where it can be demonstrated that this is appropriate.				
	9.2.6.4	Require the site layout and design of development provides low impact approaches to stormwater management through providing permeable surface areas on site and the use of a variety of stormwater management measures.				
	9.2.6.5	A reduction in parking requirements may be considered in Queenstown and Wanaka where a site is located within 800m of a bus stop or the edge of a Town Centre Zone.				
9.2.7		ve – Manage the development of land within noise affected nments to ensure mitigation of noise and reverse sensitivity				
Policies	9.2.7.1	.7.1 Require as necessary all new and altered buildings for Activities Sensitive to Road Noise located close to any State Highway to be designed to provide protection from sleep disturbance and to otherwise maintain reasonable amenity values for occupants.				

Other Provisions and Rules

9.3.1 **District Wide**

Attention is drawn to the following District Wide chapters.

1	Introduction	2	Definitions	3	Strategic Direction
4	Urban Development	5	Tangata Whenua	6	Landscapes and Rural Character
25	Earthworks	26	Historic Heritage	27	Subdivision
28	Natural Hazards	29	Transport	30	Energy and Utilities
31	Signs	32	Protected Trees	33	Indigenous Vegetation
34	Wilding Exotic Trees	35	Temporary Activities and Relocated Buildings	36	Noise
37	Designations		Planning Maps		

9.3.2 Interpreting and Applying the Rules

- 9.3.2.1 A permitted activity must comply with all the rules listed in the Activity and Standards tables, and any relevant district wide rules, otherwise a resource consent will be required.
- 9.3.2.2 Where an activity does not comply with a Standard listed in the Standards table, the activity status identified by the 'Non-Compliance Status' column shall apply.
- Where an activity breaches more than one Standard, the most restrictive status shall apply to the Activity. 9.3.2.3
- 9.3.2.4 Each residential unit may include a single residential flat and any other accessory buildings.
- 9.3.2.5 The following abbreviations are used within this Chapter.
 - Permitted Controlled Restricted Discretionary
 - D Discretionary NC Non-Complying Prohibited

9.4

Rules - Activities

	Activities located in the High Density Residential Zone	Activity Status
9.4.1	Commercial activities comprising no more than 100m ² of gross floor area	Р
9.4.2	Home occupation	Р
9.4.3	Residential Unit comprising three (3) or less per site	Р
9.4.4		
9.4.5	Residential Unit comprising four (4) or more per site	RD
	Discretion is restricted to:	
	a. location, external appearance, site layout and design of buildings and fences and how the development addresses its context to contribute positively to the character of the area;	
	b. building dominance and sunlight access relative to neighbouring properties and public spaces including roads;	
	c. how the design advances housing diversity and promotes sustainability either through construction methods, design or function;	
	d. privacy for occupants of the subject site and neighbouring sites;	
	e. street activation;	
	f. parking and access layout: safety, efficiency and impacts on on-street parking and neighbours;	
	g. design and integration of landscaping;	
	h. where a site is subject to any natural hazard and the proposal results in an increase in gross floor area:	
	i. the nature and degree of risk the hazard(s) pose to people and property;	
	ii. whether the proposal will alter the risk to any site; and	
	iii. the extent to which such risk can be avoided or sufficiently mitigated.	
9.4.6		
9.4.7	Commercial recreation	D
9.4.8	Community activities	D
9.4.9	Retirement village	D
9.4.10	Activities which are not listed in this table	NC
9.4.11	Commercial Activities not otherwise identified	NC
9.4.12	Panel beating, spray painting, motor vehicle repair or dismantling, fibre glassing, sheet metal work, bottle or scrap storage, motor body building.	PR
9.4.13	Manufacturing and/or product assembling activities	PR

	Activities located in the High Density Residential Zone	Activity Status
9.4.14	Mining	PR
9.4.15	Factory Farming	PR
9.4.16	Fish or meat processing	PR
9.4.17	Forestry	PR
9.4.18	Any activity requiring an Offensive Trade Licence under the Health Act 1956	PR
9.4.19	Airports other than the use of land and water for emergency landings, rescues and fire fighting	PR
9.4.20	Bulk material storage	PR

9.5

Rules - Standards

	Standards f	or activities located in the High Density Residential Zone	Non- compliance Status		
9.5.1	Building He	eight – Flat Sites in Queenstown	RD		
	9.5.1.1	A height of 12 metres except where specified in Rules 9.5.1.2, 9.5.1.3 or 9.5.1.4.	Disc	retion is restricted to:	
			a.	building design and appearance, including roof form articulation and the avoidance of large, monolithic building forms;	
			b.	building dominance and sunlight access relative to neighbouring properties and public spaces including roads;	
			c.	how the design advances housing diversity and promotes sustainability either through construction methods, design or function;	
			d.	privacy for occupants of the subject site and neighbouring sites;	
			e.	effects on significant public views (based on an assessment of public views undertaken at the time of the proposal, in addition to any specified significant public views identified within the District Plan);	
			f.	the positive effects of enabling additional development intensity within close proximity to town centres.	
	9.5.1.2	In the High Density Residential Zone immediately west of the Kawarau Falls Bridge the maximum building height shall be 10m provided that in addition no building shall protrude above a horizontal line orientated due north commencing 7m above any given point along the required boundary setbacks at the southern zone boundary.	D		
	9.5.1.3	Within the area specified on the planning maps on the south side of Frankton Road (SH6A), the highest point of any building shall not exceed the height above sea level of the nearest point of the road carriageway centreline.	D		
	9.5.1.4	Maximum building height of 15m.	D		

	Standards for activities located in the High Density Residential Zone	Non- compliance Status		
9.5.2	Building Height – Flat Sites in Wanaka	RD		
	9.5.2.1 A height of 8m except where specified in Rule 9.5.2.2.	Discretion is restricted to:		
		a. building design and appearance, including roof form articulation and the avoidance of large, monolithic building forms;		
		b. building dominance and sunlight access relative to neighbouring properties and public spaces including roads;		
		 how the design advances housing diversity and promotes sustainability either through construction methods, design function; 		
		d. privacy for occupants of the subject site and neighbouring sites;		
		e. effects on significant public views, in particular from Lismore Park (based on an assessment of public views undertaken at the time of the proposal, in addition to any specified significant public views identified within the District Plan);		
		f. the positive effects of enabling additional development intensity within close proximity to town centres.		
	9.5.2.2 Maximum building height of 10m.	D		

	Standards for activities located in the High Density Residential Zone	Non- compliance Status		
9.5.3	Building Height – Sloping sites in Queenstown and Wanaka	RD		
	9.5.3.1 A height of 7m, except as specified in Rules 9.5.3.2, 9.5.3.3 and 9.5.3.4	Discretion is restricted to:		
		a. building design and appearance, including roof form articulation and the avoidance of large, monolithic building forms;		
		b. building dominance and sunlight access relative to neighbouring properties and public spaces including roads;		
		c. how the design advances housing diversity and promotes sustainability either through construction methods, design or function;		
		d. how the design responds to the sloping landform so as to integrate with it;		
		e. privacy for occupants of the subject site and neighbouring sites;		
		f. effects on significant public views, in particular from Lismore Park (based on an assessment of public views undertaken at the time of the proposal, in addition to any specified significant public views identified within the District Plan);		
		g. the positive effects of enabling additional development intensity within close proximity to town centres.		
	9.5.3.2 Immediately west of the Kawarau Falls Bridge the maximum building height shall be 10m provided that in addition no building shall protrude above a horizontal line orientated due north commencing 7m above any given point along the required boundary setbacks at the southern zone boundary.	D		
	9.5.3.3 Within the area specified on the planning maps on the south side of Frankton Road (SH6A), the highest point of any building shall not exceed the height above sea level of the nearest point of the road carriageway centreline.	D		
	9.5.3.4 Maximum building height of 10m.	D		
9.5.4	Building Coverage	NC		
	A maximum of 70% site coverage.			
	Exclusions:			
	a. building coverage does not include any veranda over public space and does not apply to underground structures, which are not visible from ground level and which are landscaped to appear as recreational or planted (including grassed) areas.			

	Standards for activities located in the High Density Residential Zone	Non- compliance Status		
9.5.5	Recession plane (applicable to all buildings, including accessory buildings)	RD – for boundaries where the High Density Residential zone applies on each side of the boundary.		
	9.5.5.1 For Flat Sites from 2.5 metres above ground level a 45 degree recession plane applies to all boundaries, other than the northern boundary of the site where a 55	Discretion is restricted to:		
	degree recession plane applies.	a. any sunlight, shading or privacy effects created by the proposal on adjacent sites and/or their occupants;		
	9.5.5.2 No recession plane for sloping sites Exclusions:	b. effects on any significant public views (based on an assessment of public views undertaken at the time of the proposal, in addition to any specified significant public views		
	 gable end roofs may penetrate the building recession plane by no more that one third of the gable height; 	identified within the District Plan);		
	b. recession planes do not apply to site boundaries adjoining a Town Centre Zone fronting a road, or adjoining a park or reserve.	c. external appearance, location and visual dominance of the building(s) as viewed from the street(s) and adjacent properties.		
		NC – for boundaries where there is a change of zone other than as specified in the exclusions.		
9.5.6	Landscaped permeable surface coverage	NC		
	At least 20% of site area shall comprise landscaped (permeable) surface.			
9.5.7	Building Length	RD		
	The length of any building facade above the ground floor level shall not exceed 30m.	Discretion is restricted to the following:		
		a. external appearance, location and visual dominance of the building(s) as viewed from the street(s) and adjacent properties.		
9.5.8	Minimum Boundary Setbacks	RD		
	9.5.8.1 All boundaries 2 metres except for State Highway road boundaries where the	Discretion is restricted to:		
	minimum setback shall be 4.5m.	a. external appearance, location and visual dominance of the building(s) as viewed from the street(s) and adjacent		
	9.5.8.2 Garages shall be at least 4.5m back from a road boundary.	properties;		
	Exceptions to setback requirements other than any road boundary setbacks:	b. streetscape character and amenity;		
	Accessory buildings for residential activities may be located within the setback distances, where they do not exceed 7.5m in length, there are no windows or openings (other than for carports)	c. any sunlight, shading or privacy effects created by the proposal on adjacent sites and/or their occupants;		
	along any walls within 1.5m of an internal boundary, and comply with rules for Building Height and Recession Plane.	d. effects on any significant public views (based on an assessment of public views undertaken at the time of the proposal, in addition to any specified significant public views identified within the District Plan).		

	Standards for activities located in the High Density Residential Zone	Non- compliance Status
9.5.9	Waste and Recycling Storage Space	NC
	9.5.9.1 Residential activities of three units or less shall provide, as a minimum, space for a 120 litre residential wheelie bin and 240 litres recycling wheelie bin per unit.	
	9.5.9.2 All developments shall screen waste and recycling storage space from neighbours, a road or public place, in keeping with the building development or, provide space within the development that can be easily accessed by waste and recycling collections.	
9.5.10	Glare	NC
	9.5.10.1 All exterior lighting shall be directed downward and away from the adjacent sites and roads.	
	9.5.10.2 No activity on any site shall result in greater than a 3.0 lux spill (horizontal or vertical) of lights onto any other site measured at any point inside the boundary of the other site.	
9.5.11	Sound Insulation and Mechanical Ventilation	NC
	For buildings located within 80m of a State Highway.	
	Any residential buildings, or buildings containing an Activity Sensitive to Road Noise, and located within 80m of a State Highway shall be designed to achieve an Indoor Design Sound Level of 40dB LAeq24h.	
	Compliance with this rule can be demonstrated by submitting a certificate to Council from a person suitably qualified in acoustics stating that the proposed construction will achieve the internal design sound level.	
9.5.12	Building Restriction Area	NC
	No building shall be located within a building restriction area as identified on the District Plan Maps.	
9.5.13	Flood Risk	PR
	The construction or relocation of buildings with a gross floor area greater than 20m² and having a ground floor level less than:	
	9.5.13.1 RL 312.0 masl at Queenstown and Frankton.	
	9.5.13.2 RL 281.9 masl at Wanaka.	
9.5.12		
9.5.13		

Rules - Non-Notification of Applications

9.6

- 9.6.1 The following Restricted Discretionary activities shall not require the written approval of affected persons and shall not be notified or limited notified except where vehicle crossing or right of way access on or off a State Highway is sought:
 - 9.6.2.1 Residential development involving the development of 4 or more residential units where the standards in Rule 9.5 are complied with.
- 9.6.2 The following Restricted Discretionary activities will not be publicly notified but notice will be served on those persons considered to be adversely affected if those persons have not given their written approval:
 - 9.6.2.1 Restricted Discretionary building height and recession plane contraventions.
 - 9.6.2.2 Boundary setback contraventions of up to 0.6m into the required setback depth of the yard (for unlimited length of the boundary).



Purpose **27.1**

Subdivision and the resultant development enables the creation of new housing and land use opportunities, and is a key driver of the District's economy. The council will support subdivision that is well designed, is located in the appropriate locations anticipated by the District Plan with the appropriate capacity for servicing and integrated transportation.

All subdivision requires resource consent unless specified as a permitted activity. It is recognised that subdivisions will have a variable nature and scale with different issues to address. Good subdivision design, servicing and the appropriate management of natural hazards are underpinned by a shared objective to create healthy, attractive and safe places.

Good subdivision can help to create neighbourhoods and places that people want to live or work within, and should also result in more environmentally responsive development that reduces car use, encourages walking and cycling, and maximises access to sunlight.

Good subdivision design will be encouraged by the use of the QLDC Subdivision Design Guidelines 2015. The QLDC Subdivision Design Guidelines includes subdivision and urban design principles and outcomes that give effect to the objectives and policies of the Subdivision and Strategic Directions Chapters, in both designing and assessing subdivision proposals in urban areas. Proposals at odds with this document are not likely to be consistent with the policies of the Subdivision and Strategic Directions chapters, and therefore, may not achieve the purpose of the Act. Some aspects of the Subdivision Design Guidelines may be relevant to rural subdivisions.

The QLDC Land Development and Subdivision Code of Practice provides assistance in the design of subdivision and development infrastructure in the District and should also be considered by subdivision applicants.

The Council uses its Development Contributions Policy set out in its 10 Year Plan to fix the contributions payable by subdividers for infrastructure upgrades. That policy operates in parallel with the provisions of this chapter and should also be referred to by subdivision consent applicants.

The subdivision chapter is the primary method to ensure that the District's neighbourhoods are quality environments that take into account the character of local places and communities.

Objectives and Policies - District Wide

Objective - Subdivision that will enable quality environments to ensure 27.2.1 the District is a desirable place to live, visit, work and play.

Policies

- Require subdivision infrastructure to be constructed and designed so that it is fit for purpose, while recognising opportunities for innovative design.
- Enable urban subdivision that is consistent with the QLDC Subdivision Design Guidelines 2015, recognising that good subdivision design responds to the neighbourhood context and the opportunities and constraints of the application site.
- Require that allotments are a suitable size and shape, and are able to be serviced and developed for the anticipated land use under the applicable zone provisions.

- Discourage non-compliance with minimum allotment sizes. However, where minimum allotment sizes are not achieved in urban areas, consideration will be given to whether any adverse effects are mitigated or compensated by providing:
 - desirable urban design outcomes;
 - greater efficiency in the development and use of the land resource;
 - affordable or community housing.
- Recognise that there is an expectation by future landowners that the key effects of and resources required by anticipated land uses will have been resolved through the subdivision approval process.
- **27.2.1.6** Ensure the requirements of other relevant agencies are fully integrated into the subdivision development process.
- Recognise there will be certain subdivision activities, such as boundary adjustments, that will not require the provision of services.

Objective - Subdivision design achieves benefits for the subdivider, 27.2.2 future residents and the community.

- Policies
- **27.2.2.1** Ensure subdivision design provides a high level of amenity for future residents by aligning roads and allotments to maximise sunlight access.
- Ensure subdivision design maximises the opportunity for buildings in urban areas to front the road.
- Locate open spaces and reserves in appropriate locations having regard to topography, accessibility, use and ease of maintenance, while ensuring these areas are a practicable size for their intended use.
- 27.2.2.4 Urban subdivision shall seek to provide for good and integrated connections and accessibility to:
 - existing and planned areas of employment;
 - community facilities;
 - services:
 - trails;
 - public transport; and
 - existing and planned adjoining neighbourhoods, both within and adjoining the subdivision area.

- Urban subdivision design will integrate neighbourhoods by creating and utilising connections that are easy and safe to use for pedestrians and cyclists and that reduce vehicle dependence within the subdivision.
- 27.2.2.6 Encourage innovative subdivision design that responds to the local context, climate, landforms and opportunities for views or shelter.
- 27.2.2.7 Promote informal surveillance for safety in urban areas through overlooking of open spaces and transport corridors from adjacent sites and dwellings and by effective lighting.
- Manage subdivision within the National Grid Corridor or near to electricity distribution lines to facilitate good amenity and urban design outcomes, while minimising potential adverse effects (including reverse sensitivity effects) on the National Grid and avoiding, remedying or mitigating potential adverse effects (including reverse sensitivity effects) on electricity distribution lines.

27.2.3 Objective - The potential of small scale and infill subdivision in urban areas is recognised and provided for while acknowledging their design limitations.

Policies

- 27.2.3.1 Accept that small scale subdivision in urban areas, (for example subdivision involving the creation of fewer than four allotments), and infill subdivision where the subdivision involves established buildings, might have limited opportunities to give effect to policies 27.2.2.4, 27.2.2.5 and 27.2.2.7.
- 27.2.3.2 While acknowledging potential limitations, encourage small scale and infill subdivision in urban areas to:
 - ensure lots are shaped and sized to allow adequate sunlight to living and outdoor spaces, and provide adequate on-site amenity and privacy;
 - where possible, locate lots so that they over-look and front road and open spaces;
 - avoid the creation of multiple rear sites, except where avoidance is not practicable;
 - where buildings are constructed with the intent of a future subdivision, encourage site and development design to maintain, create and enhance positive visual coherence of the development with the surrounding neighbourhood;
 - identify and create opportunities for connections to services and facilities in the neighbourhood.

27.2.4 Objective - Natural features, indigenous biodiversity and heritage values are identified, incorporated and enhanced within subdivision design.

Policies

- **27.2.4.1** Incorporate existing and planned waterways and vegetation into the design of subdivision, transport corridors and open spaces where that will maintain or enhance biodiversity, riparian and amenity values.
- **27.2.4.2** Ensure that subdivision and changes to the use of land that result from subdivision do not reduce the values of heritage features and other protected items scheduled or identified in the District Plan.
- **27.2.4.3** Encourage subdivision design to protect and incorporate archaeological sites or cultural features, recognising these features can contribute to and create a sense of place. Where applicable, have regard to Maori culture and traditions in relation to ancestral lands, water, sites, wahi tapu and other taonga.
- Encourage initiatives to protect and enhance landscape, vegetation and indigenous biodiversity by having regard to:
 - whether any landscape features or vegetation are of a sufficient value that they should be retained and the proposed means of protection;
 - where a reserve is to be set aside to provide protection to vegetation and landscape features, whether the value of the land so reserved should be off-set against the development contribution to be paid for open space and recreation purposes.

27.2.5 Objective - Infrastructure and services are provided to new subdivisions and developments.

Transport, Access and Roads

Policies

27.2.5.1 Integrate subdivision roading with the existing road networks in a safe and efficient manner that reflects expected traffic levels and the provision for safe and convenient walking and cycling.

> For the purposes of this policy, reference to 'expected traffic levels' refers to those traffic levels anticipated as a result of the zoning of the area in the District Plan.

- 27.2.5.2 Ensure safe and efficient pedestrian, cycle and vehicular access is provided to all lots created by subdivision and to all developments.
- 27.2.5.3 Provide linkages to public transport networks, and to trail, walking and cycling networks, where useful linkages can be developed.
- Ensure the physical and visual effects of subdivision and roading are minimised by utilising existing topographical features.

- Ensure appropriate design and amenity associated with roading, vehicle access ways, trails and trail connections, walkways and cycle ways are provided for within subdivisions by having regard to:
 - the location, alignment, gradients and pattern of roading, vehicle parking, service lanes, access to lots, trails, walkways and cycle ways, and their safety and efficiency;
 - b. the number, location, provision and gradients of access ways and crossings from roads to lots for vehicles, cycles and pedestrians, and their safety and efficiency;
 - c. the standard of construction and formation of roads, private access ways, vehicle crossings, service lanes, walkways, cycle ways and trails;
 - the provision and vesting of corner splays or rounding at road intersections;
 - the provision for and standard of street lighting, having particular regard to siting and location, the provision for public safety and the avoidance of upward light spill adversely affecting views of the night
 - the provision of appropriate tree planting within roads;
 - any requirements for widening, formation or upgrading of existing roads;
 - any provisions relating to access for future subdivision on adjoining land;
 - the provision and location of public transport routes and bus shelters.

Water supply, stormwater, wastewater

27.2.5.6 All new lots shall be provided with connections to a reticulated water supply, stormwater disposal and/or sewage treatment and disposal system, where such systems are available or should be provided for.

Water

- Ensure water supplies are of a sufficient capacity, including fire fighting requirements, and of a potable 27.2.5.7 standard, for the anticipated land uses on each lot or development.
- Encourage the efficient and sustainable use of potable water by acknowledging that the Council's 27.2.5.8 reticulated potable water supply may be restricted to provide primarily for households' living and sanitation needs and that water supply for activities such as irrigation and gardening may be expected to be obtained from other sources.
- 27.2.5.9 Encourage initiatives to reduce water demand and water use, such as roof rain water capture and use and greywater recycling.
- **27.2.5.10** Ensure appropriate water supply, design and installation by having regard to:
 - the availability, quantity, quality and security of the supply of water to the lots being created;
 - water supplies for fire fighting purposes;
 - the standard of water supply systems installed in subdivisions, and the adequacy of existing supply systems outside the subdivision;
 - any initiatives proposed to reduce water demand and water use.

Stormwater

- **27.2.5.11** Ensure appropriate stormwater design and management by having regard to:
 - a. any viable alternative designs for stormwater management that minimise run-off and recognises stormwater as a resource through re-use in open space and landscape areas;
 - b. the capacity of existing and proposed stormwater systems;
 - c. the method, design and construction of the stormwater collection, reticulation and disposal systems, including connections to public reticulated stormwater systems;
 - the location, scale and construction of stormwater infrastructure;
 - the effectiveness of any methods proposed for the collection, reticulation and disposal of stormwater runoff, including opportunities to maintain and enhance water quality through the control of water-borne contaminants, litter and sediments, and the control of peak flow.
- **27.2.5.12** Encourage subdivision design that includes the joint use of stormwater and flood management networks with open spaces and pedestrian/cycling transport corridors and recreational opportunities where these opportunities arise and will maintain the natural character and ecological values of wetlands and waterways.

Wastewater

- **27.2.5.13** Treat and dispose of sewage in a manner that:
 - a. maintain public health;
 - avoids adverse effects on the environment in the first instance; and
 - where adverse effects on the environment cannot be reasonably avoided, mitigates those effects to the extent practicable.
- **27.2.5.14** Ensure appropriate sewage treatment and disposal by having regard to:
 - a. the method of sewage treatment and disposal;
 - the capacity of, and impacts on, the existing reticulated sewage treatment and disposal system;
 - the location, capacity, construction and environmental effects of the proposed sewage treatment and disposal system.
- **27.2.5.15** Ensure that the design and provision of any necessary infrastructure at the time of subdivision takes into account the requirements of future development on land in the vicinity.

Energy Supply and Telecommunications

- 27.2.5.16 Ensure adequate provision is made for the supply and installation of reticulated energy, including street lighting, and communication facilities for the anticipated land uses while:
 - a. providing flexibility to cater for advances in telecommunication and computer media technology, particularly in remote locations;

- ensure the method of reticulation is appropriate for the visual amenity and landscape values of the area by generally requiring services are underground, and in the context of rural environments where this may not be practicable, infrastructure is sited in a manner that minimises visual effects on the receiving environment:
- generally require connections to electricity supply and telecommunications systems to the boundary of the net area of the lot, other than lots for access, roads, utilities and reserves.

Easements

- 27.2.5.17 Ensure that services, shared access and public access is identified and managed by the appropriate easement provisions.
- 27.2.5.18 Ensure that easements are of an appropriate size, location and length for the intended use of both the land and easement.

Objective - Esplanades created where opportunities arise. 27.2.6

Policies

- Create esplanade reserves or strips where they would provide nature conservation, natural character, natural hazard mitigation, infrastructural or recreational benefits. In particular, Council will encourage esplanades where they:
 - are important for public access or recreation, would link with existing or planned trails, walkways or cycleways, or would create an opportunity for public access;
 - have high actual or potential value with regard to the maintenance of indigenous biodiversity;
 - comprise significant indigenous vegetation or significant habitats of indigenous fauna;
 - are considered to comprise an integral part of an outstanding natural feature or outstanding natural
 - would benefit from protection, in order to safeguard the life supporting capacity of the adjacent lake and river:
 - would not put an inappropriate burden on Council, in terms of future maintenance costs or issues relating to natural hazards affecting the land.
- **27.2.6.2** Use opportunities through the subdivision process to improve the level of protection for the natural character and nature conservation values of lakes and rivers, as provided for in Section 230 of the Act.

Objective - Boundary adjustments, cross-lease and unit title 27.2.7 subdivision are provided for.

Policies

27.2.7.1 Enable cross-lease and unit title subdivision of existing units in urban areas without the need to obtain resource consent where there is no potential for adverse effects associated with the change in boundary location.

- **27.2.7.2** Ensure boundary adjustment, cross-lease and unit title subdivisions are appropriate with regard to:
 - the location of the proposed boundaries;
 - in rural areas, the location of boundaries with regard to approved residential building platforms, existing buildings, and vegetation patterns and existing or proposed accesses;
 - boundary treatment;
 - the location and terms of existing or proposed easements or other arrangements for access and services.

Location-specific objectives and policies

In addition to the district wide objectives and policies in Part 27.2, the following objectives and policies relate to subdivision in specific locations.

Peninsula Bay

Objective - Ensure effective public access is provided throughout the 27.3.1 Peninsula Bay land.

- **Policies** 27.3.1.1
- Ensure that before any subdivision or development occurs within the Peninsula Bay Lower Density Suburban Residential Zone, a subdivision consent has been approved confirming easements for the purposes of public access through the Open Space Zone.
 - **27.3.1.2** Within the Peninsula Bay site, to ensure that public access is established through the vesting of reserves and establishment of easements prior to any further subdivision.
 - Ensure that easements for the purposes of public access are of an appropriate size, location and length to provide a high quality, recreational resource, with excellent linkages, and opportunities for different community groups.

Kirimoko

27.3.2 Objective - A liveable urban environment that achieves best practice in urban design; the protection and incorporation of landscape and environmental features into the design of the area; and high quality built form.

Policies	27.3.2.1	Protect the landscape quality and visual amenity of the Kirimoko Block and preserve sightlines to local natural
		landforms.

- Protect the natural topography of the Kirimoko Block and incorporate existing environmental features into the design of the site.
- Ensure that urban development of the site is restricted to lower areas and areas of concealed topography, such as gullies and that visually sensitive areas such as the spurs are left undeveloped.
- **27.3.2.4** Ensure the provision of open space and community facilities that are suitable for the whole community and that are located in safe and accessible areas.
- Develop an interconnected network of streets, footpaths, walkways and open space linkages that facilitate a safe, attractive and pleasant walking, cycling and driving environment.
- Provide for road and walkway linkages to neighbouring developments. 27.3.2.6
- 27.3.2.7 Ensure that all roads are designed and located to minimise the need for extensive cut and fill and to protect the natural topographical layout and features of the site.
- 27.3.2.8 Minimise disturbance of existing native plant remnants and enhance areas of native vegetation by providing linkages to other open space areas and to areas of ecological value.
- Design for stormwater management that minimises run-off and recognises stormwater as a resource through re-use in open space and landscape areas.
- 27.3.2.10 Require the roading network within the Kirimoko Block to be planted with appropriate trees to create a green living environment appropriate to the areas.

Large Lot Residential A Zone between Studholme Road and Meadowstone Drive.

27.3.3 Objective - Landscape and amenity values of the zone's low density character and transition with rural areas be recognised and protected.

Policies

- **27.3.3.1** Have regard to the impact of development on landscape values of the neighbouring rural areas and features of these areas, with regard to minimising the prominence of housing on ridgelines overlooking the Wanaka township.
- **27.3.3.2** Subdivision and development within land located on the northern side of Studholme Road shall have regard to the adverse effects of development and associated earthworks on slopes, ridges and skylines.

Bob's Cove Rural Residential Zone (excluding sub-zone)

27.3.4 Objective - The special character of the Bob's Cove Rural Residential Zone is recognised and provided for.

Policies

In order to maintain the rural character of the zone, any required street lighting shall be low in height from the ground, of reduced lux spill and directed downwards to avoid adverse effects on views of the night sky.

Ferry Hill Rural Residential Sub-Zone

27.3.4.1

27.7.6 Objective - Maintain and enhance visual amenity values and landscape character within and around the Ferry Hill Rural Residential Sub-Zone.

Policies

- 27.7.6.1 At the time of considering a subdivision application, the following matters shall be had particular regard to:
 - The subdivision design has had regard to minimising the number of accesses to roads;
 - the location and design of on-site vehicular access avoids or mitigates adverse effects on the landscape and visual amenity values by following the natural form of the land to minimise earthworks, providing common driveways and by ensuring that appropriate landscape treatment is an integral component when constructing such access;

- c. the extent to which plantings with a predominance of indigenous species enhances the naturalness of the escarpment within Lots 18 and 19 as shown on the Concept Development Plan for the Ferry Hill Rural Residential sub-zone:
- d. The extent to which the species, location, density, and maturity of the planting is such that residential development in the Ferry Hill Rural Residential sub-zone will be successfully screened from views obtained when travelling along Tucker Beach Road¹.

Wyuna Station Rural Lifestyle Zone

27.3.5 Objective - Provision for a deferred rural lifestyle zone on the terrace to the east of, and immediately adjoining, the Glenorchy Township.

Policies **27.3.5.1** Prohibit or defer development of the zone until such a time that:

- a. the zone can be serviced by a reticulated wastewater disposal scheme within the property that services both the township and proposed zone. This may include the provision of land within the zone for such purpose; or
- b. the zone can be serviced by a reticulated wastewater disposal scheme located outside of the zone that has capacity to service both the township and proposed zone; or
- c. the zone can be serviced by an on-site (individual or communal) wastewater disposal scheme no sooner than two years from the zone becoming operative on the condition that should a reticulated scheme referred to above become available and have capacity within the next three years then all lots within the zone shall be required to connect to that reticulated scheme.

27.3.6 Objective - Subject to Objective 27.3.5, rural living development is enabled in a way that maintains the visual amenity values that are experienced from the Glenorchy Township, Oban Street and the Glenorchy-Paradise Road.

- Policies

 27.3.6.1 The subdivision design, identification of building platforms and associated mitigation measures shall ensure that built form and associated activities within the zone are reasonably inconspicuous when viewed from Glenorchy Township, Oban Street or the Glenorchy-Paradise Road. Measures to achieve this include:
 - a. prohibiting development over the sensitive areas of the zone via building restriction areas;
 - appropriately locating buildings within the zone, including restrictions on future building bulk;
 - c. using excavation of the eastern part of the terrace to form appropriate building platforms;
 - d. using naturalistic mounding of the western part of the terrace to assist visual screening of development;

^{1.} Greyed out text indicates the provision is subject to variation and is therefore not part of the Hearing Panel's recommendations.

- using native vegetation to assist visual screening of development;
- the maximum height of buildings shall be 4.5m above ground level prior to any subdivision development.
- Maintain and enhance the indigenous vegetation and ecosystems within the building restriction areas of the zone and to suitably and comprehensively maintain these areas into the future. As a minimum, this shall include:
 - methods to remove or kill existing wilding exotic trees and weed species from the lower banks of the zone area and to conduct this eradication annually;
 - methods to exclude and/or suitably manage pests within the zone in order to foster growth of indigenous vegetation within the zone, on an ongoing basis;
 - a programme or list of maintenance work to be carried out on a year to year basis on order to bring about the goals set out above.

Jacks Point Zone

27.3.7 **Objective - Subdivision occurs consistent with the Jacks Point** Structure Plan.

- **Policies 27.3.7.1** Ensure that subdivision and development achieves the objectives and policies located within Chapter 41.
 - Within the R(HD) Activity Areas, subdivision design shall provide for the following matters:
 - the development and suitability of public transport routes, pedestrian and cycle trail connections within and beyond the Activity Area;
 - mitigation measures to ensure that no building will be highly visible from State Highway 6 or Lake Wakatipu;
 - road and street designs;
 - the location and suitability of proposed open spaces;
 - commitments to remove wilding trees.
 - 27.3.7.3 Within the R(HD-SH) Activity Areas, minimise the visual effects of subdivision and future development on landscape and amenity values as viewed from State Highway 6.
 - Within the R(HD) Activity Area, in the consideration of the creation of sites sized less than 550m², particular 27.3.7.4 regard shall be given to the following matters and whether they should be given effect to by imposing appropriate legal mechanism of controls over:
 - building setbacks from boundaries;
 - location and heights of garages and other accessory buildings;

- height limitations for parts of buildings, including recession plane requirements;
- window locations;
- building coverage;
- roadside fence heights.
- 27.3.7.5 Within the OS Activity Areas shown on the Jacks Point Zone Structure Plan, implement measures to provide for the establishment and management of open space, including native vegetation.
- Within the R(HD) A E Activity Areas, ensure cul-de-sacs are straight (+/- 15 degrees).
- In the Hanley Downs areas where subdivision of land within any Residential Activity Area results in allotments less than 550m2 in area:
 - a. such sites are to be configured:
 - i. with good street frontage;
 - ii. to enable sunlight to existing and future residential units;
 - iii. to achieve an appropriate level of privacy between homes;
 - b. parking, access and landscaping are to be configured in a manner which:
 - i. minimises the dominance of driveways at the street edge;
 - ii. provides for efficient use of the land;
 - iii. maximises pedestrian and vehicular safety; and.
 - iv. addresses nuisance effects such as from vehicle lights.
 - subdivision design should ensure:
 - i. public and private spaces are clearly demarcated, and ownership and management arrangements are proposed to appropriately manage spaces in common ownership.
 - consideration is to be given as to whether design parameters are required to be secured through an appropriate legal mechanism. These are height, building mass, window sizes and locations, building setbacks, fence heights, locations and transparency, building materials and landscaping.

Waterfall Park

Objective - Subdivision that provides for a range of visitor, residential 27.3.8 and recreational facilities, sympathetic to the natural setting and has regard to location specific opportunities and constraints identified within the Waterfall Park Structure Plan.

Policies 27.3.8.1 Enable subdivision which provides for appropriate, integrated and orderly development in accordance with the Waterfall Park Structure Plan located within Section 27.13.

Millbrook

27.3.9 Objective - Subdivision that provides for resort development while having particular regard to landscape, heritage, ecological, water and air quality values.

Policies 27.3.9.1 Enable subdivision which provides for appropriate, integrated and orderly development in accordance with the Millbrook Structure Plan located within Section 27.13.

Coneburn Industrial

27.3.10 Objective - Subdivision that creates opportunities for industrial activities and Service activities to occur.

- Policies **27.3.10.1** Enable subdivision which provides for a combination of lot sizes and low building coverage to ensure that this area is retained for yard based industrial and service activities as well as smaller scale industrial and service activities.
 - **27.1.10.2** Require the establishment, restoration and ongoing maintenance of the open space areas (shown on the Coneburn Structure Plan located in Section 27.13) to:
 - visually screen development using the planting of native species;
 - retain existing native garden species unless they are wilding;
 - c. give effect to the Ecological Management Plan required by Rule 44.4.12 so its implementation occurs at the rate of development within the Zone.
 - **27.10.4.3** Ensure subdivision works and earthworks results in future industrial and service development (buildings) being difficult to see from State Highway 6.
 - **27.10.4.4** At the time of subdivision ensure that there is adequate provision for road access, onsite parking (staff and visitors) and loading and manoeuvring for all types of vehicle so as to cater for the intended use of the site.

- **27.10.4.5** Ensure subdivision creates lots and sites that are capable of accommodating development that meets the relevant zone standards for the Coneburn Industrial Zone.
- **27.10.4.6** Ensure that shared infrastructure (water, wastewater and stormwater) is provided, managed, and maintained if development cannot connect to Council services.
- **27.10.4.7** Require safe accesses to be provided from the State Highway into the Zone at the rate the Zone is developed.

West Meadows Drive

27.3.11 Objective - The integration of road connections between West Meadows Drive and Meadowstone Drive.

- Policies **27.3.11.1** Enable subdivision at the western end of West Meadows Drive which has a roading layout that is consistent with the West Meadows Drive Structure Plan.
 - **27.3.11.2** Enable variances to the West Meadows Drive Structure Plan on the basis that the roading layout results in the western end of West Meadows Drive being extended to connect with the roading network and results in West Meadows Drive becoming a through-road.

Frankton North

- 27.3.12 Objective Subdivision of the Medium Density Residential and Business Mixed Use Zones on the north side of State Highway 6 between Hansen Road and Quail Rise enables development integrated into the adjacent urban areas while minimising traffic impacts on the State Highway.
- Policies **27.3.12.1** Limit the roading access to Frankton North to Hansen Road, Ferry Hill Drive or the Hawthorne Drive/SH6 roundabout.
 - **27.3.12.2** Ensure subdivision and development enables access to the roading network from all sites in the Frankton North Medium Density Residential and Business Mixed Use Zones and is of a form that accounts for long-term traffic demands without the need for subsequent retrofitting or upgrade.
 - **27.3.12.3** Ensure subdivision and development in the Frankton North Medium Density Residential and Business Mixed Use Zones provides, or has access to, a safe and legible walking and cycling environment adjacent to and across the State Highway linking to other pedestrian and cycling networks.

Other Provisions and Rules

27.4.1 District Wide

27.4

The rules of the zone the proposed subdivision is located within are applicable. Attention is drawn to the following District Wide chapters.

1	Introduction		Definitions	3	Strategic Direction
4	Urban Development	5	Tangata Whenua	6	Landscapes and Rural Character
25	Earthworks	26	Historic Heritage	28	Natural Hazards
29	Transport	30	Energy and Utilities	31	Signs
32	Protected Trees	33	Indigenous Vegetation	34	Wilding Exotic Trees
35	Temporary Activities and Relocated Buildings	36	Noise	37	Designations
	Planning Maps				

27.4.2 Earthworks associated with subdivision

Earthworks undertaken for the development of land associated with any subdivision shall not require a separate resource consent under the rules of the District Wide Earthworks Chapter, but shall be considered against the matters of control or discretion of the District Wide Earthworks Chapter as part of any subdivision activity².

Natural Hazards 27.4.3

The Natural Hazards Chapter of the District Plan sets a policy framework to address land uses and natural hazards throughout the District. All subdivision is able to be assessed against a natural hazard through the provisions of section 106 of the RMA. In addition, in some locations natural hazards have been identified and specific provisions apply.

². Greyed out text indicates the provision is subject to variation and is therefore not part of the Hearing Panel's recommendations.

Rules - Subdivision 27.5

27.5.1 All subdivision requires resource consent unless specified as a permitted activity. The abbreviations set out below are used in the following tables. Any activity which is not permitted (P) or prohibited. (PR) requires resource consent.

> C Permitted Controlled RD **Restricted Discretionary**

D Discretionary NC Non-Complying PR Prohibited

Where an activity falls within more than one rule, unless stated otherwise, its status shall be determined by the most restrictive rule.

	Boundary Adjustments	Activity Status
27.5.2	An adjustment to existing cross-lease or unit title due to:	Р
	a. an alteration to the size of the lot by alterations to the building outline;	
	b. the conversion from cross-lease to unit title; or	
	c. the addition or relocation of an accessory building;	
	providing the activity complies with all other provisions of the District Plan or has obtained a land use consent.	
	Advice Note:	
	In order to undertake such a subdivision a certificate of compliance (s139 of the Act) will need to be obtained (see s223(1)(b)).	

	Boundary Adjustments	Activity Status
27.5.3	For boundary adjustment subdivision activities where there are two or more existing lots which each have separate Certificates of Title, new lots may be created by subdivision for the purpose of an adjustment of the boundaries between the existing lots, provided:	С
	a. in the case of the Rural, Gibbston Character and Rural Lifestyle Zones the building platform is retained in its approved location;	
	b. no additional or relocated residential building platform is identified and approved as part of a boundary adjustment within Rural, Gibbston Character and Rural Lifestyle Zones;	
	c. no additional separately saleable lots are created;	
	d. the areas of the resultant lots either comply with the minimum lot size requirement for the zone (where applicable) or where any lot does not comply with an applicable minimum lot size requirement for the zone, the extent of such non-compliance is not increased; and	
	e. lots must be immediately adjoining each other.	
	Control is reserved to:	
	a. the location of the proposed boundaries;	
	b. boundary treatment;	
	c. easements for existing and proposed access and services.	
27.5.4	For boundary adjustments that either:	RD
	a. involve any site that contains a heritage or any other protected item identified on the District Plan maps; or	
	b. are within the urban growth boundary of Arrowtown;	
	where there are two or more existing lots which each have separate Certificates of Title, new lots may be created by subdivision for the purpose of an adjustment of the boundaries between the existing lots, provided:	
	a. no additional separately saleable lots are created;	
	b. the areas of the resultant lots comply with the minimum lot size requirement for the zone;	
	c. lots must be immediately adjoining each other;	
	Discretion is restricted to:	
	a. the impact on the heritage values of the protected item;	
	b. the maintenance of the historic character of the Arrowtown Residential Historic Management Zone;	
	c. the location of the proposed boundaries;	
	d. boundary treatment;	
	e. easements for access and services.	

	Unit Title or Leasehold Subdivision	Activity Status
27.5.5	Where land use consent is approved for a multi unit commercial or residential development, including visitor accommodation development, and a unit title or leasehold (including cross lease) subdivision is subsequently undertaken in accordance with the approved land use consent, provided:	С
	a. all buildings must be in accordance with an approved land use resource consent;	
	b. all areas to be set aside for the exclusive use of each building or unit must be shown on the survey plan, in addition to any areas to be used for common access or parking or other such purpose;	
	c. all service connections and on-site infrastructure must be located within the boundary of the site they serve or have access provided by an appropriate legal mechanism.	
	Control is reserved to:	
	a. the effect of the site design, size, shape, gradient and location, including existing buildings, manoeuvring areas and outdoor living spaces;	
	b. the effects of and on infrastructure provision.	
	This rule does not apply a subdivision of land creating a separate fee simple title.	
	The intent is that it applies to subdivision of a lot containing an approved land use consent, in order to create titles in accordance with that consent.	

	Subdivision Activities - District Wide	Activity Status
27.5.6	Any subdivision that does not fall within any rule in this section 27.5.	D

	Subdivision Activities - District Wide	Activity Status
27.5.7	All urban subdivision activities, unless otherwise provided for, within the following zones:	RD
	1. Lower Density Suburban Residential Zone;	
	2. Medium Density Residential Zone;	
	3. High Density Residential Zone;	
	4. Town Centre Zones;	
	5. Arrowtown Residential Historic Management Zone;	
	6. Large Lot Residential Zone;	
	7. Local Shopping Centre;	
	8. Business Mixed Use Zone;	
	9. Airport Zone - Queenstown.	
	Discretion is restricted to:	
	a. subdivision design and any consequential effects on the layout of lots and on lot sizes and dimensions;	
	b. Internal roading design and provision, relating to access to and service easements for future subdivision on adjoining land, and any consequential effects on the layout of lots, and on lot sizes and dimensions;	
	c. property access and roading;	
	d. esplanade provision;	
	e. the adequacy of on site measures to address the risk of natural and other hazards on land within the subdivision;	
	f. fire fighting water supply;	
	g. water supply;	
	h. stormwater design and disposal;	
	i. sewage treatment and disposal;	
	j. energy supply and telecommunications, including adverse effects on energy supply and telecommunication networks;	
	k. open space and recreation;	
	I. ecological and natural values;	
	m. historic heritage;	
	n. easements.	
	For the avoidance of doubt, where a site is governed by a Structure Plan, that is included in the District Plan, subdivision activities shall be assessed in accordance with Rule 27.7.1.	

	Subdivision Activities - District Wide	Activity Status
27.5.8	All subdivision activities, unless otherwise provided for, in the District's Rural Residential and Rural Lifestyle Zones	RD
	Discretion is restricted to:	
	a. in the Rural Lifestyle Zone, the location and size of building platforms and in respect of any buildings within those building platforms:	
	i. external appearance;	
	ii. visibility from public places;	
	iii. landscape character; and	
	iv. visual amenity.	
	b. subdivision design and any consequential effects on the layout of lots and on lot sizes and dimensions;	
	c. internal roading design and provision, relating to access and service easements for future subdivision on adjoining land, and any consequential effects on the layout of lots and on lot sizes and dimensions;	
	d. property access and roading;	
	e. esplanade provision;	
	f. the adequacy of on site measures to address the risk of natural and other hazards on land within the subdivision;	
	g. fire fighting water supply;	
	h. water supply;	
	i. stormwater disposal;	
	j. sewage treatment and disposal;	
	k. energy supply and telecommunications including adverse effects on energy supply and telecommunication networks;	
	I. open space and recreation;	
	m. ecological and natural values;	
	n. historic heritage;	
	o. easements.	
27.5.9		
27.5.10	Subdivision of land in any zone within the National Grid Corridor except where any allotment identifies a building platform to be located within the National Grid Yard.	RD
	Discretion is restricted to:	
	a. impacts on the operation, maintenance, upgrade and development of the National Grid;	
	b. the ability of future development to comply with NZECP34:2001;	
	c. the location, design and use of any proposed building platform as it relates to the National Grid transmission line.	
27.5.11	All subdivision activities in the Rural and Gibbston Character Zones and Airport Zone - Wanaka, unless otherwise provided for.	D

	Subdivision Activities - District Wide	Activity Status
27.5.12	The subdivision of land containing a heritage or any other protected item scheduled in the District Plan.	D
	This rule does not apply to boundary adjustments under Rule 27.5.4.	
27.5.13	The subdivision of land identified on the planning maps as a Heritage Area.	D
27.5.14	The subdivision of a site containing a known archaeological site.	D
27.5.15	Subdivision that would alter, or create a new boundary within a Significant Natural Area scheduled in the District Plan.	D
27.5.16	A Unit Titles Act subdivision lodged concurrently with an application for building consent, or land use consent.	D
27.5.17	Within the Jacks Point Zone, subdivision that does not comply with the minimum lot areas specified in Part 27.6 and the zone and location specific rules in Part 27.7, excluding:	D
	a. in the R(HD) activity area, where the creation of lots less than 380m ² shall be assessed under Rule 27.7.5.2 (as a restricted discretionary activity).	
27.5.18	Within the Coneburn Industrial Zone Activity Area 2a, subdivision which does not comply with the minimum lot areas specified in Part 27.6.	
27.5.19	Subdivision that does not comply with the minimum lot areas specified in Part 27.6 with the exception of the Jacks Point Zone which is assessed pursuant to Rule 27.5.17 and Coneburn Industrial Zone Activity Area 2a which is assessed pursuant to Rule 27.5.18.	
27.5.20	A subdivision under the Unit Titles Act not falling within Rules 27.5.5 or 27.5.16 where the building is not completed (meaning the applicable code of compliance certificate has not been issued), or building consent or land use consent has not been granted for the buildings.	
27.5.21	The further subdivision of an allotment that if undertaken as part of a previous subdivision would have caused that previous subdivision to exceed the minimum average density requirements for subdivision in the Rural Lifestyle Zone or the Rural Residential Zone.	NC
27.5.22	The subdivision of land resulting in the division of a building platform.	NC
27.5.23	The subdivision of a residential flat from a residential unit.	
27.5.24	Any subdivision of land in any zone within the National Grid Corridor, which does not comply with Rule 27.5.10.	
27.5.25	Subdivision that does not comply with the standards related to servicing and infrastructure under Rule 27.7.15.	NC

27.6

Rules - Standards for Minimum Lot Areas

27.6.1 No lots to be created by subdivision, including balance lots, shall have a net site area or where specified, an average net site area less than the minimum specified.

Zone		Minimum Lot Area	
Town Centres		No minimum	
Local Shopping Centre		No minimum	
Business Mixed Use		200m ²	
Airport		No minimum	
Coneburn Industrial	Activity Area 1a	3000m ²	
	Activity Area 2a	1000m ²	
Residential	High Density	450m ²	
	Medium Density	250m ²	
	Lower Density Suburban	450m ²	
		Within the Queenstown Airport Air Noise Boundary and Outer Control Boundary: 600m ²	
	Arrowtown Residential Historic Management	800m ²	
	Large Lot Residential A	2000m ²	
	Large Lot Residential B	4000m ²	
Rural	Rural	No minimum	
	Gibbston Character		
Rural Lifestyle	Rural Lifestyle	One hectare providing the average lot size is not less than 2 hectares.	
		For the purpose of calculating any average, any allotment greater than 4 hectares, including the balance, is deemed to be 4 hectares.	
	Rural Lifestyle Deferred A and B ³	No minimum, but each of the two parts of the zone identified on the planning map shall contain no more than two allotments.	
	Rural Lifestyle Buffer⁴	The land in this zone shall be held in a single allotment.	
Rural Residential	Rural Residential	4000m²	
	Rural Residential Bob's Cove sub-zone	No minimum, providing the total lots to be created, inclusive of the entire area within the zone shall have an average of 4000m ² .	
	Rural Residential Ferry Hill Subzone⁵	4000m ² with no more than 17 lots created for residential activity.	

^{3,4,5} Greyed out text indicates the provision is subject to variation and is therefore not part of the Hearing Panel's recommendations.

Zone	Minimum Lot Area		
	Rural Residential Camp Hill	4000m ² with no more than 36 lots created for residential activity	
Jacks Point	Residential Activity Areas	380m ²	
		In addition, subdivision shall comply with the average density requirements set out in Rule 41.5.8.	
Millbrook		No minimum	
Waterfall Park		No minimum	

Advice Note:

Non-compliance with the minimum lot areas specified above means that a subdivision will fall under one of Rules 27.5.17-19, depending on its location.

Lots created for access, utilities, roads and reserves shall have no minimum size.

Zone - Location Specific Rules 27.7

	Zone and Location Specific Rules	Activity Status		
27.7.1	Subdivision consistent with a Structure Plan that is included in the District Plan.	С		
	Control is reserved to:			
	a. subdivision design and any consequential effects on the layout of lots and on lot sizes and dimensions;			
	b. internal roading design and provision, and any consequential effects on the layout of lots, and on lot sizes and dimensions;			
	c. property access and roading;			
	d. esplanade provision;			
	e. the adequacy of on site measures to address the risk of natural and other hazards on land within the subdivision;			
	f. fire fighting water supply;			
	g. water supply;			
	h. stormwater design and disposal;			
	i. sewage treatment and disposal;			
	j. energy supply and telecommunications, including adverse effects on energy supply and telecommunication networks;			
	k. open space and recreation; and			
	I. ecological and natural values;			
	m. historic heritage;			
	n. easements;			
	o. any additional matters relevant to achievement of the objectives and policies in part 27.3 of this Chapter.			
27.7.2	Kirimoko			
	27.7.2.1 In addition to those matters of control listed under Rule 27.7.1 when assessing any subdivision consistent with the principal roading layout depicted in the Kirimoko Structure Plan shown in part 27.13, the following shall be additional matters of control:	C		
	a. roading layout;			
	b. the provision and location of walkways and the green network;			
	c. the protection of native species as identified on the structure plan as green network.			

	Zone and	Location Specific Rules	Activity Status
	27.7.2.2	Any subdivision that does not comply with the principal roading layout and reserve net-work depicted in the Kirimoko Structure Plan included in Part 27.13 (including the creation of additional roads, and/or the creation of access ways for more than 2 properties).	NC
	27.7.2.3	Any subdivision of land zoned Rural proposed to create a lot entirely within the Rural Zone, to be held in a separate certificate of title.	NC
	27.7.2.4	Any subdivision of land described as Lots 3 to 7 and Lot 9 DP300734, and Lot 1 DP 304817 (and any title derived therefrom) that creates more than one lot that has included in its legal boundary land zoned Rural.	NC
27.7.3	Bob's Cov	e Rural Residential Sub-Zone	
	27.7.3.1	Activities that do not meet the following standards:	NC
		a. boundary planting – Rural Residential sub-zone at Bobs Cove:	
		 within the Rural Residential sub-zone at Bobs Cove, where the 15 metre building Restriction Area adjoins a development area, it shall be planted in indigenous tree and shrub species common to the area, at a density of one plant per square metre; and 	
		ii. where a building is proposed within 50 metres of the Glenorchy-Queenstown Road, such indigenous planting shall be established to a height of 2 metres and shall have survived for at least 18 months prior to any residential buildings being erected.	
		b. development areas and undomesticated areas within the Rural Residential sub-zone at Bob's Cove:	
		 i. within the Rural Residential sub-zone at Bob's Cove, at least 75% of the zone shall be set aside as undomesticated area, and shown on the Subdivision Plan as such, and given effect to by consent notice registered against the title of the lots created, to the benefit of all lot holders and the Council; 	
		 at least 50% of the 'undomesticated area' shall be retained, established, and maintained in indigenous vegetation with a closed canopy such that this area has total indigenous litter cover. This rule shall be given effect to by consent notice registered against the title of the lot created, to the benefit of the lot holder and the Council; 	
		iii. the remainder of the area shall be deemed to be the 'development area' and shall be shown on the Subdivision Plan as such, and given effect to by consent notice registered against the title of the lots created, to the benefit of all holders and the Council;	
		iv. the landscaping and maintenance of the undomesticated area shall be detailed in a landscaping plan that is provided as part of any subdivision application. This Landscaping Plan shall identify the proposed species and shall provide details of the proposed maintenance programme to ensure a survival rate of at least 90% within the first 5 years; and	
		v. this area shall be established and maintained in indigenous vegetation by the subdividing owner and subsequent owners of any individual allotment on a continuing basis. Such areas shall be shown on the Subdivision Plan and given effect to by consent notice registered against the title of the lots;	
		vi. any lot created that adjoins the boundary with the Queenstown-Glenorchy Road shall include a 15 metre wide building restriction area, and such building restriction area shall be given effect to by consent notice registered against the title of the lot created, to the benefit of the lot holder and the Council.	

	Zone and	Location Specific Rules	Activity Status
27.7.4	Ladies Mi	le	
	27.7.4.1	Subdivision of land situated south of State Highway 6 ("Ladies Mile") and southwest of Lake Hayes that is zoned Lower Density Suburban Residential or Rural Residential as shown on the Planning Maps and that does not meet the following standards:	NC
		 the landscaping of roads and public places is an important aspect of property access and subdivision design. No subdivision consent shall be granted without consideration of appropriate landscaping of roads and public places shown on the plan of subdivision. 	
		b. no separate residential lot shall be created unless provision is made for pedestrian access from that lot to public open spaces and recreation areas within the land subject to the application for subdivision consent and to public open spaces and rural areas ad-joining the land subject to the application for subdivision consent.	
27.7.5	Jacks Poi	nt	
	27.7.5.1	Subdivision Activity failing to comply with the Jacks Point Structure Plan located within Section 27.13. For the purposes of interpreting this rule, the following shall apply:	D
		a. a variance of up to 120m from the location and alignment shown on the Structure Plan of the Primary Road, and their intersection with State Highway 6, shall be acceptable;	
		b. Public Access Routes and Secondary Roads may be otherwise located and follow different alignments provided that any such alignment enables a similar journey;	
		c. subdivision shall facilitate a road connection at each Key Road Connection shown on the Structure Plan to enable vehicular access to roads which connect with the Primary Roads, provided that a variance of up to 50m from the location of the connection shown on the Structure Plan shall be acceptable;	
		d. Open Spaces are shown indicatively, with their exact location and parameters to be established through the subdivision process.	

	Zone and	Location Specific Rules	Activity Status
	27.7.5.2	Subdivision failing to comply with the 380m2 minimum lot size for subdivision within the Hanley Downs part of the Jacks Point Zone.	RD
		Discretion is restricted to:	
		a. subdivision design and any consequential effects on the layout of lots and on lot sizes and dimensions;	
		b. internal roading design and provision, and any consequential effects on the layout of lots, and on lot sizes and dimensions;	
		c. property access and roading;	
		d. esplanade provision;	
		e. the adequacy of on site measures to address the risk of natural and other hazards on land within the subdivision;	
		f. fire fighting water supply;	
		g. water supply;	
		h. stormwater design and disposal;	
		i. sewage treatment and disposal;	
		j. energy supply and telecommunications, including adverse effects on energy supply and telecommunication networks;	
		k. open space and recreation; and	
		l. ecological and natural values;	
		m. historic heritage;	
		n. easements;	
		o. location and height of buildings, or parts of buildings, including windows;	
		p. configuration of parking, access and landscaping.	
	27.7.5.3	Subdivision within the OSR-North Activity Area of the Jacks Point Zone that does not, prior to application for subdivision consent being made:	NC
		 a. provide to the Council noise modelling data that identifies the 55dB Ldn noise contour measured, predicted and assessed in accordance with NZS 6805:1992 Airport Noise Management and Land Use Planning and NZS 6801:2008 Acoustics – Measurement of Environmental Sound, by a person suitably qualified in acoustics, based on any consented operations from the airstrip on Lot 8 DP443832; and 	
		b. register a consent notice on any title the subject of subdivision that includes land that is located between the 55 dB Ldn contour and the airstrip preventing any ASAN from locating on that land.	
27.7.6	Millbrook	Resort Zone	
	27.7.6.1	Any subdivision of the Millbrook Resort Zone that is inconsistent with the Millbrook Resort Zone Structure Plan contained in Section 27.13.	D

	Zone and	Location Specific Rules	Activity Status
27.7.7	Coneburn	Industrial	
	27.7.7.1	Subdivision not in general accordance with the Coneburn Industrial Structure Plan located in Section 27.13.	NC
		For the purposes of this rule:	
		a. any fixed connections (road intersections) shown on the Structure Plan may be moved no more than 20 metres;	
		b. any fixed roads shown on the Structure Plan may be moved no more than 50 metres in any direction;	
		c. the boundaries of any fixed open spaces shown on the Structure Plan may be moved up to 5 metres.	
	27.7.7.2	Subdivision failing to comply with any of the following:	NC
		 consent must have been granted under Rule 44.4.10 for landscaping of the Open Space Area shown on the Structure Plan in accordance with an Ecological Management Plan prior to lodgement of the subdivision application; 	
		b. subdivision of more than 10%, in area, of the Activity Areas shown on the Structure Plan shall not occur unless the work required under the Ecological Management Plan consented under Rule 44.4.10 has been completed on not less than 25% of the Open Space Area shown on the Structure Plan;	
		c. subdivision of more than 25%, in area, of the Activity Areas shown on the Structure Plan shall not occur unless the work required under the Ecological Management Plan consented under Rule 44.4.10 has been completed on not less than 50% of the Open Space Area shown on the Structure Plan;	
		d. subdivision of more than 50%, in area, of the Activity Areas shown on the Structure Plan shall not occur unless the work required under the Ecological Management Plan consented under Rule 44.4.10 has been completed on not less than 100% of the Open Space Area shown on the Structure Plan.	
	27.7.7.3	Subdivision whereby prior to the issue of a s224(c) certification under the Act for any subdivision of any land within the zone:	NC
		a. prior to the Northern Access Point being constructed as a Priority T Intersection (Austroads Guide to Road Design (Part 4A)) and being available for public use every subdivision of any land within the zone must contain a condition requiring that the Northern Access Point be constructed as a Priority T Intersection (Austroads Guide to Road Design (Part 4A)) and be available for public use prior to issue of a s.224(c) certificate;	
		b. any subdivision of land within the Activity Areas 1a and 2a which, by itself or in combination with prior subdivisions of land within the zone, involves subdivision of more than 25% of the land area of Activity Areas 1a and 2a must include a condition requiring the construction of the Southern Access Point as a Priority T intersection (Austroads Guide to Road Design (Part 4A)) and that it be available for public use prior to issue of a s.224(c) certificate, unless the Southern Access Point has been constructed and is available for public use at the time the consent is granted.	

	Zone and	Location Specific Rules	Activity Status	
27.7.8	West Mea	adows Drive		
	27.7.8.1	Subdivision of lots zoned Lower Density Suburban Residential at the western end of West Meadows Drive identified in Section 27.13.6 which is consistent with the West Meadows Drive Structure Plan in Section 27.13.	С	
		Control is reserved to:		
		a. the matters of control listed under Rule 27.7.1; and		
		b. roading layout.		
	27.7.8.2	Subdivision of lots zoned Lower Density Suburban Residential at the western end of West Meadows Drive identified in Section 27.13.6 that is inconsistent with the West Meadows Drive Structure Plan in Section 27.13.	D	
27.7.9	Frankton	North	RD	
	27.7.9.1	All subdivision activity in the Business Mixed Use Zone and Medium Density Residential Zone located north of State Highway 6 between Hansen Road and Ferry Hill Drive that complies with the following standards in addition to the requirements of Rule 27.5.7:		
		a. access to the wider roading network shall only be via one or more of:		
		i. Hansen Road;		
		ii. Ferry Hill Drive; and/or		
		iii. Hawthorne Drive/State Highway 6 roundabout.		
		b. no subdivision shall be designed so as to preclude an adjacent site complying with clause a.		
		Discretion is restricted to:		
		a. safe and effective functioning of the State Highway network;		
		b. integration with other access points through the zones to link up to Hansen Road, Ferry Hill Drive or the Hawthorne Drive/State Highway 6 roundabout;		
		c. integration with pedestrian and cycling networks, including those across the State Highway.		
	27.7.9.2	Any subdivision activity in the Business Mixed Use Zone and Medium Density Residential Zone located north of State Highway 6 between Hansen Road and Ferry Hill Drive that does not comply with Rule 27.7.9.1.	NC	

Ferry Hill Rural Residential sub-zone

- Notwithstanding any other rules, any subdivision of the Ferry Hill Rural Residential sub-zone shall be in accordance with the subdivision design as identified in the Concept Development Plan for the Ferry Hill Rural Residential sub-zone.
- 27.8.6.2 Lots 18 and 19 as shown on the Concept Development Plan for the Ferry Hill Rural Residential sub-zone shall be retained for Landscape Amenity Purposes and shall be held in undivided shares by the owners of Lots 1-8 and Lots 11-15 as shown on the Concept Development Plan.
- Any application for subdivision consent shall: 27.8.6.3
 - a. provide for the creation of the landscape allotments(s) referred to in rule 27.8.6.2 above;
 - b. be accompanied by details of the legal entity responsible for the future maintenance and administration of the allotments referred to in rule 27.8.6.2 above;
 - be accompanied by a Landscape Plan that shows the species, number, and location of all plantings to be established, and shall include details of the proposed timeframes for all such plantings and a maintenance programme. The landscape Plan shall ensure:
 - i. that the escarpment within Lots 18 and 19 as shown on the Concept Development Plan for the Ferry Hill Rural Residential sub-zone is planted with a predominance of indigenous species in a manner that enhances naturalness; and
 - ii. that residential development is subject to screening along Tucker Beach Road.
- Plantings at the foot of, on, and above the escarpment within Lots 18 and 19 as shown on the Concept Development Plan for the Ferry Hill Rural Residential sub-zone shall include indigenous trees, shrubs, and tussock grasses.
- 27.8.6.5 Plantings elsewhere may include maple as well as indigenous species.
- The on-going maintenance of plantings established in terms of rule 27.8.6.3 above shall be subject to a 27.8.6.6 condition of resource consent, and given effect to by way of consent notice that is to be registered on the title and deemed to be a covenant pursuant to section 221(4) of the Act.
- Any subdivision shall be subject to a condition of resource consent that no buildings shall be located outside the building platforms shown on the Concept Development Plan for the Ferry Hill Rural Residential sub-zone. The condition shall be subject to a consent notice that is registered on the title and deemed to be a covenant pursuant to section 221(4) of the Act.
- 27.8.6.8 Any subdivision of Lots 1 and 2DP 26910 shall be subject to a condition of resource consent that no residential units shall be located and no subdivision shall occur on those parts of Lots 1 and 2 DP 26910 zoned Rural General and identified on the planning maps as a building restriction area. The condition shall be subject to a consent notice that is to be registered and deemed to be a covenant pursuant to section 221(4) of the Act⁶.

⁶ Greyed out text indicates the provision is subject to variation and is therefore not part of the Hearing Panel's recommendations.

- 27.7.10 In the following zones, every allotment created for the purposes of containing residential activity shall identify one building platform of not less than 70m² in area and not greater than 1000m² in area.
 - Rural Zone;
 - Gibbston Character Zone:
 - Rural Lifestyle Zone;
- 27.7.11 The dimensions of lots in the following zones, other than for access, utilities, reserves or roads, shall be able to accommodate a square of the following dimensions:

Zone		Minimum Dimensions (m = Metres)
Residential	Medium Density	12m x 12m
	Large Lot	30m x 30m
	All others	15m x 15m
Rural Residential	Rural Residential (inclusive of sub-zones)	30m x 30m

- 27.7.12 Subdivision applications not complying with either Rule 27.7.10 or Rule 27.7.11 shall be non-complying activities.
- 27.7.13 **Subdivision associated with infill development**

The specified minimum allotment size in Rule 27.6.1, and minimum dimensions in Rule 27.11 shall not apply in the High Density Residential Zone, Medium Density Residential Zone and Lower Density Suburban Residential Zone where each allotment to be created, and the original allotment, all contain at least one established residential unit (established meaning a Building Code of Compliance Certificate has been issued or alternatively where a Building Code of Compliance Certificate has not been issued, construction shall be completed to not less than the installation of the roof).

- 27.7.14 Subdivision associated with residential development on sites less than 450m² in the **Lower Density Suburban Residential Zone**
 - 27.7.14.1 In the Lower Density Suburban Residential Zone, the specified minimum allotment size in Rule 27.6.1 shall not apply in cases where the residential units are not established, providing;
 - a. a certificate of compliance is issued for a residential unit(s); or
 - b. a resource consent has been granted for a residential unit(s).

In addition to any other relevant matters pursuant to s221 of the Act, the consent holder shall register on the Computer Freehold Register of the applicable allotments:

- a. that the construction of any residential unit shall be undertaken in accordance with the applicable certificate of compliance or resource consent (applies to the additional undeveloped lot to be created);
- b. the maximum building height shall be 5.5m (applies to the additional undeveloped lot to be created).
- c. there shall be not more than one residential unit per lot (applies to all lots).
- 27.7.14.2 Rule 27.7.14.1 shall not apply to the Lower Density Suburban Residential Zone within the Queenstown Airport Air Noise Boundary and Outer Control Boundary as shown on the planning maps.

27.7.15 Standards related to servicing and infrastructure

Water

27.7.15.1 Subject to Rule 27.15.3, all lots, other than lots for access, roads, utilities and reserves except where irrigation is required, shall be provided with a connection to a reticulated water supply laid to the boundary of the net area of the lot, as follows:

To a Council or community owned and operated reticulated water supply:

- a. all Residential, Business, Town Centre, Local Shopping Centre Zones, and Airport Zone -Queenstown;
- b. Rural Residential Zones at Wanaka, Lake Hawea, Albert Town, Luggate and Lake Hayes;
- c. Millbrook Resort Zone and Waterfall Park Zone.
- 27.7.15.2 Where any reticulation for any of the above water supplies crosses private land, it shall be accessible by way of easement to the nearest point of supply.
- 27.7.15.3 Where no communal owned and operated water supply exists, all lots other than lots for access, roads, utilities and reserves, shall be provided with a potable water supply of at least 1000 litres per day per lot.

Telecommunications/Electricity

- 27.7.15.4 Electricity reticulation must be provided to all allotments in new subdivisions (other than lots for access, roads, utilities and reserves).
- 27.7.15.5 Telecommunication services must be available to all allotments in new subdivisions in the Rural Zone, Gibbston Character Zone and Rural Lifestyle Zone (other than lots for access, roads, utilities and reserves).
- Telecommunication reticulation must be provided to all allotments in new subdivisions in 27.7.15.6 zones other than the Rural Zone, Gibbston Character Zone and Rural Lifestyle Zone (other than lots for access, roads, utilities and reserves).

Rules - Esplanade Reserve Exemptions **27.8**

27.8.1 Esplanade reserves or strips shall not be required where a proposed subdivision arises solely due to land being acquired or a lot being created for a road designation, utility or reserve or in the case of activities authorised by Rule 27.5.2.

Assessment Matters for Resource Consents

Boundary Adjustments 27.9.1

In considering whether or not to impose conditions in respect to boundary adjustments under Rule 27.5.3 and in considering whether or not to grant consent or impose conditions in respect to boundary adjustments under 27.5.4, the Council shall have regard to, but not be limited by, the following assessment criteria:

27.9.1.1 Assessment Matters in relation to Rule 27.5.3 (Boundary Adjustments)

- a. whether the location of the proposed boundaries is appropriate, including in relation to their relationship to approved residential building platforms, existing buildings and vegetation patterns and existing or proposed accesses;
- whether the site design, size, shape, gradient and location, including existing buildings, manoeuvring areas and outdoor living spaces:
 - i. is able to accommodate development in accordance with the relevant district-wide and zone rules: and
 - ii. the potential effects on the safety of pedestrians and cyclists and other users of the space or access:
- whether any landscape features or vegetation, including mature forest, on the site are of a sufficient amenity value that they should be retained and if so, the proposed means for their protection;
- the extent to which Policies 27.2.1.7, 27.2.3.2, 27.2.5.10, 27.2.5.11, 27.2.5.14 and 27.2.7.2 are achieved.

27.9.1.2 Assessment Matters in relation to Rule 27.5.4 (Boundary Adjustments involving Heritage Items and within Arrowtown's urban growth boundary)

- a. whether the location of the proposed boundaries is appropriate, including in relation to their relationship to existing buildings and vegetation patterns and existing or proposed accesses:
- b. whether the site design, size, shape, gradient and location, including existing buildings, manoeuvring areas and outdoor living spaces:
 - i. is able to accommodate development in accordance with the relevant district-wide and zone rules: and
 - ii. the potential effects on the safety of pedestrians and cyclists and other users of the space or access;
- whether any landscape features or vegetation, including mature trees, on the site are of a sufficient amenity value that they should be retained and, if so, the proposed means for their protection;
- the effect of subdivision on any places of heritage value including existing buildings, archaeological sites and any areas of cultural significance.
- where lots are being amalgamated within the Medium Density Residential Zone and Lower Density Suburban Residential Zone, the extent to which future development will affect the historic character of the Arrowtown Residential Historic Management Zone;
- the extent to which Policies 27.2.1.7, 27.2.3.2, 27.2.4.2, 27.2.4.4, 27.2.5.10, 27.2.5.11, 27.2.5.14 and 27.2.7.2 are achieved.

27.9.2 Controlled Unit Title and Leasehold Subdivision Activities

In considering whether or not to impose conditions in respect to unit title or leasehold subdivision under Rule 27.5.5, the Council shall have regard to, but not be limited by, the following assessment criteria:

27.9.2.1 Assessment Matters in relation to Rule 27.5.5 (Unit Title or Leasehold Subdivision)

- whether all buildings comply with an approved resource consent;
- whether the location of the proposed boundaries is appropriate, including in relation to their relationship to existing buildings and existing or proposed accesses;
- c. whether the site design, size, shape, gradient and location, including existing buildings, manoeuvring areas and outdoor living spaces:
 - i. is able to accommodate development in accordance with the relevant district-wide and
 - ii. the potential effects the safety of pedestrians and cyclists and other users of the space or access:
- the effects of and on infrastructure provision;
- The extent to which Policies 27.2.1.7, 27.2.3.1, 27.2.3.2, 27.2.5.10, 27.2.5.11 and 27.2.5.14 are achieved.

Restricted Discretionary Activity Subdivision Activities 27.9.3

In considering whether or not to grant consent or impose conditions under Rules 27.5.7 and 27.5.8, the Council shall have regard to, but not be limited by, the following assessment criteria:

Assessment Matters in relation to Rule 27.5.7 (Urban Subdivision Activities)

- whether lot sizes and dimensions are appropriate in respect of widening, formation or upgrading of existing and proposed roads and any provisions required for access for future subdivision on adjoining land:
- consistency with the principles and outcomes of the QLDC Subdivision Design Guidelines;
- whether any landscape features or vegetation, including mature forest, on the site are of a sufficient amenity value that they should be retained and the proposed means for their protection;
- the effect of subdivision on any places of heritage value including existing buildings, archaeological sites and any areas of cultural significance;
- whether the location, alignment, gradients and pattern of roading, service lanes, pedestrian accessways and cycle ways is appropriate, including as regards their safety and efficiency;
- the extent to which the provision for open space and recreation is consistent with the objectives and policies of the District Plan relating to the provision, diversity and environmental effects of open spaces and recreational facilities;
- whether the purposes for the creation of esplanade reserves or strips set out in section 229 of the Act are achieved;
- whether services are to be provided in accordance with Council's Code of Practice for Subdivision
- whether effects on electricity and telecommunication networks are appropriately managed;
- whether appropriate easements are provided for existing and proposed access and services.
- the extent to which Policies 27.2.1.1, 27.2.1.2, 27.2.1.3, 27.2.3.2, 27.2.4.4, 27.2.5.5, 27.2.5.6, 27.2.5.10, 27.2.5.11, 27.2.5.14, 27.2.5.16 and 27.2.6.1 are achieved.

Assessment Matters in relation to Rule 27.5.8 (Rural Residential and Rural Lifestyle **Subdivision Activities)**

- the extent to which the design maintains and enhances rural living character, landscape values and visual
- the extent to which the location and size of building platforms could adversely affect adjoining non residential land uses:
- whether and what controls are required on buildings within building platforms to manage their external appearance or visibility from public places, or their effects on landscape character and visual amenity;
- the extent to which lots have been orientated to optimise solar gain for buildings and developments;
- whether lot sizes and dimensions are appropriate in respect of widening, formation or upgrading of existing and proposed roads and any provision required for access for future subdivision on adjoining land.

- whether any landscape features or vegetation, including mature forest, on the site are of a sufficient amenity value that they should be retained and the proposed means for their protection;
- the effect of subdivision on any places of heritage value including existing buildings, archaeological sites and any areas of cultural significance;
- h. whether the location, alignment, gradients and pattern of roading, service lanes, pedestrian accessways and cycle ways is appropriate, including as regards their safety and efficiency;
- the extent to which the provision for open space and recreation is consistent with the objectives and policies of the District Plan relating to the provision, diversity and environmental effects of open spaces and recreational facilities;
- whether the purposes for the creation of esplanade reserves or strips set out in section 229 of the Act are achieved:
- whether services are to be provided in accordance with Council's Code of Practice for Subdivision;
- whether effects on electricity and telecommunication networks are appropriately managed;
- whether appropriate easements are provided for existing and proposed access and services;
- where no reticulated water supply is available, whether sufficient water supply and access to water supplies for firefighting purposes in accordance with the New Zealand Fire Service Fire Fighting Water Supplies Code of Practice SNZ PAS 4509:2008 is provided.
- the extent to which Policies 27.2.1.2, 27.2.4.4, 27.2.5.4, 27.2.5.5, 27.2.5.10, 27.2.5.11, 27.2.5.14, 27.2.5.16 and 27.2.6.1 are achieved.

27.9.5 Restricted Discretionary Activity - Subdivision Activities within National **Grid Corridor**

In considering whether or not to grant consent or impose conditions in respect to subdivision activities under Rules 27.5.10, the Council shall have regard to, but not be limited by, the following assessment criteria:

Assessment Matters in relation to Rule 27.5.10. (National Grid Corridor)

- whether the allotments are intended to be used for residential or commercial activity;
- the need to identify a building platform to ensure future buildings are located outside the National Grid
- the ability of future development to comply with NZECP34:2001;
- potential effects of the location and planting of vegetation on the National Grid;
- whether the operation, maintenance and upgrade of the National Grid is restricted;
- the extent to which Policy 27.2.2.8 is achieved.

27.9.6 Controlled Subdivision Activities - Structure Plan

In considering whether or not to impose conditions in respect to subdivision activities undertaken in accordance with a structure plan under Rules 27.7.1 and 27.7.2.1, the Council shall have regard to, but not be limited by, the following assessment criteria:

27.9.6.1 Assessment Matters in relation to Rule 27.7.1

- consistency with the relevant location specific objectives and policies in part 27.3;
- the extent and effect of any minor inconsistency or variation from the relevant structure plan.

29.9.6.2 Assessment Matters in relation to Rule 27.7.2.1 (Kirimoko)

- the assessment criteria identified under Rule 27.7.1;
- the appropriateness of any earthworks required to create any road, vehicle accesses, of building platforms or modify the natural landform;
- the appropriateness of the design of the subdivision including lot configuration and roading patterns and design (including footpaths and walkways);
- whether provision is made for creation and planting of road reserves
- whether walkways and the green network are provided and located as illustrated on the Structure Plan for the Kirimoko Block in part 27.13;
- whether native species are protected as identified on the Structure Plan as green network;
- The extent to which Policies 27.3.2.1 to 27.3.2.10 are achieved.

27.9.7 Restricted Discretionary Activity-Subdivision Activities within the **Jacks Point Zone**

In considering whether or not to grant consent or impose conditions in respect to subdivision activities under Rule 27.7.5.2, the Council shall have regard to, but not be limited by, the following assessment criteria:

Assessment Matters in relation to Rule 27.7.5.2 (Jacks Point)

- the assessment criteria identified under Rule 27.7.1 as it applies to the Jacks Point Zone;
- the visibility of future development from State Highway 6 and Lake Wakatipu;
- the appropriateness of the number, location and design of access points;
- the extent to which nature conservation values are maintained or enhanced;
- the adequacy of provision for creation of open space and infrastructure;
- the extent to which Policy 27.3.7.1 is achieved;
- the extent to which sites are configured:

- with good street frontage;
- ii. to enable sunlight to existing and future residential units;
- iii. to achieve an appropriate level of privacy between homes.
- the extent to which parking, access and landscaping are configured in a manner which:
 - i. minimises the dominance of driveways at the street edge;
 - ii. provides for efficient use of the land;
 - iii. maximises pedestrian and vehicular safety;
 - iv. addresses nuisance effects such as from vehicle lights.
- the extent to which subdivision design satisfies:
 - i. public and private spaces are clearly demarcated, and ownership and management arrangements are proposed to appropriately manage spaces in common ownership.
- whether design parameters are required to be secured through an appropriate legal mechanism. These are height, building mass, window sizes and locations, building setbacks, fence heights, locations and transparency, building materials and landscaping.

Controlled Activity-Subdivision Activities on West Meadows Drive 27.9.8

In considering whether or not to impose conditions in respect to subdivision activities under Rule 27.7.8.1, the Council shall have regard to, but not be limited by, the following assessment criteria:

Assessment Matters in relation to Rule 27.7.8.1

- the assessment criteria identified under Rule 27.7.1 as they apply to the West Meadows Drive area.
- the extent to which the roading layout integrates with the operation of West Meadows Drive as a throughroad.

Rules - Non-Notification of Applications **27.10**

Applications for all controlled and restricted discretionary activities shall not require the written approval of other persons and shall not be notified or limited notified except:

- where the site adjoins or has access onto a State Highway;
- where the Council is required to undertake statutory consultation with iwi;
- where the application falls within the ambit of Rule 27.5.4;
- where the application falls within the ambit of Rule 27.5.10 and the written approval of Transpower New Zealand Limited has not been obtained to the application.

Advice Notes

27.11.1 State Highways

27.11.1.1 Attention is drawn to the need to obtain a Section 93 notice from the New Zealand Transport Agency for all subdivisions with access onto state highways that are declared Limited Access Roads (LAR). Refer to the Designations Chapter of the District Plan for sections of state highways that are LAR as at August 2015. Where a subdivision will change the use, intensity or location of the access onto the state highway, subdividers should consult with the New Zealand Transport Agency.

27.11.2 Esplanades

27.11.2.1 The opportunities for the creation of esplanades are outlined in objective and policies 27.2.7. Unless otherwise stated, section 230 of the Act applies to the standards and process for creation of esplanade reserves and strips.

27.11.3 New Zealand Electrical Code of Practice for Electrical Safe Distances

27.11.3.1 Compliance with the New Zealand Electrical Code of Practice for Electrical Safe Distances ("NZECP34:2001") is mandatory under the Electricity Act 1992. All activities regulated by NZECP34, including any activities that are otherwise permitted by the District Plan must comply with this legislation.

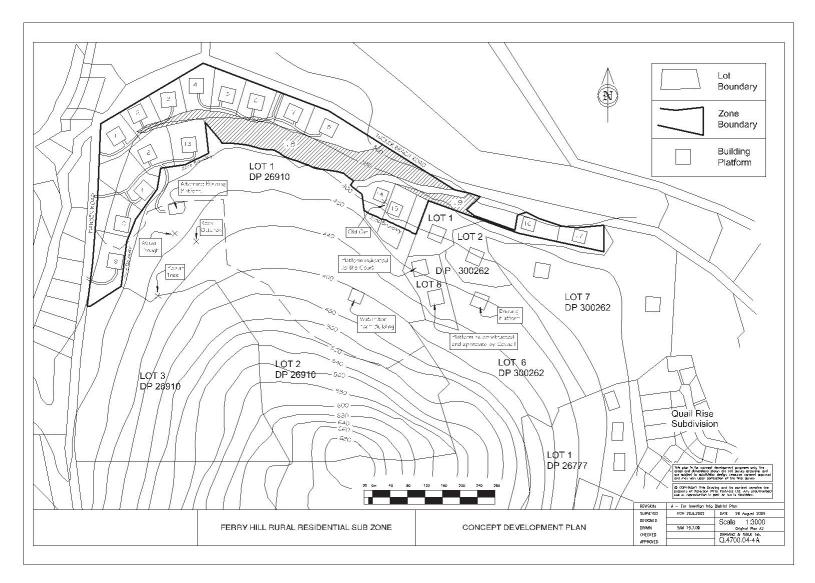
Financial Contributions 27.12

The Local Government Act 2002 provides the Council with an avenue to recover growth related capital expenditure from subdivision and development through development contributions. The Council forms a development contribution policy as part of its 10 Year Plan and actively imposes development contributions via this process.

The Council acknowledges that Millbrook Country Club has already paid financial contributions for water and sewerage for demand up to a peak of 5000 people. The 5000 people is made up of hotel quests, day staff, visitors and residents. Should demand exceed this then further development contributions will be levied under the Local Government Act 2002.

Structure Plans 27.13

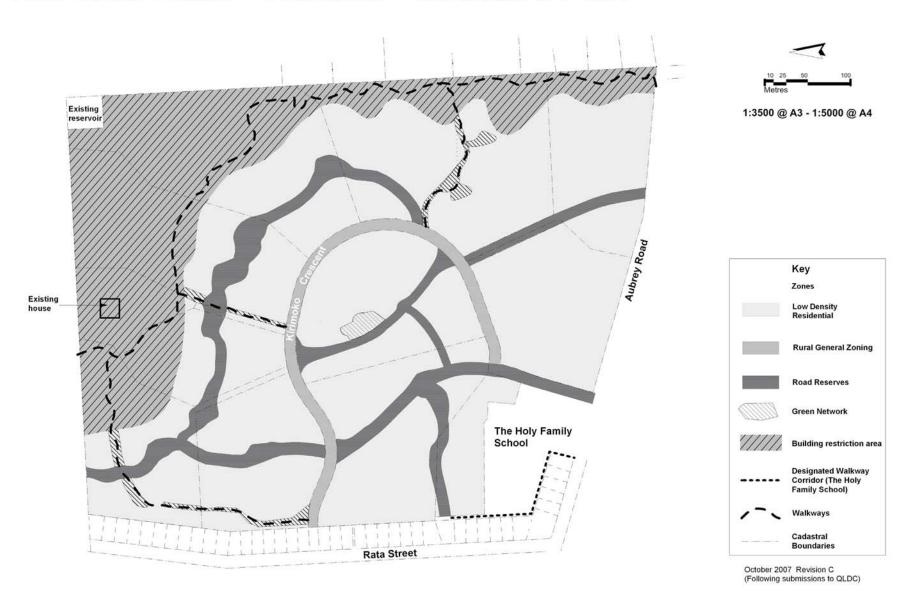
Ferry Hill Rural Residential Subzone⁶



[°]Greyed out text indicates the provision is subject to variation and is therefore is not part of the Hearing Panel's recommendations.

27.13.1 Kirimoko Structure Plan

Kirimoko Block - Wanaka - Structure Plan



LEGEND

******* Outstanding Natural Landscape Line

Activity Area

- · · - Public Access Route (location indicative)

- - Secondary Road Access (location indicative)

--- Primary Road Access (location indicative)

Key Road Connections (location indicative)

State Highway Mitigation

OVERLAYS

Highway Landscape Protection Area

Peninsula Hill Landscape Protection Area

Lake Shore Landscape Protection Area

Tablelands Landscape Protection Area

KEY

R(JP) Residential Jacks Point Activity Areas

Residential Hanley Downs Activity Areas R(HD)

R(JP-SH) Residential Jacks Point - State Highway Activity Areas R(HD-SH) Residential Hanley Downs - State Highway Activity Areas

RL Rural Living Activity Area

V(JP) Village Jacks Point Activity Area

V(HB) Village Homestead Bay Activity Area

Education Activity Area

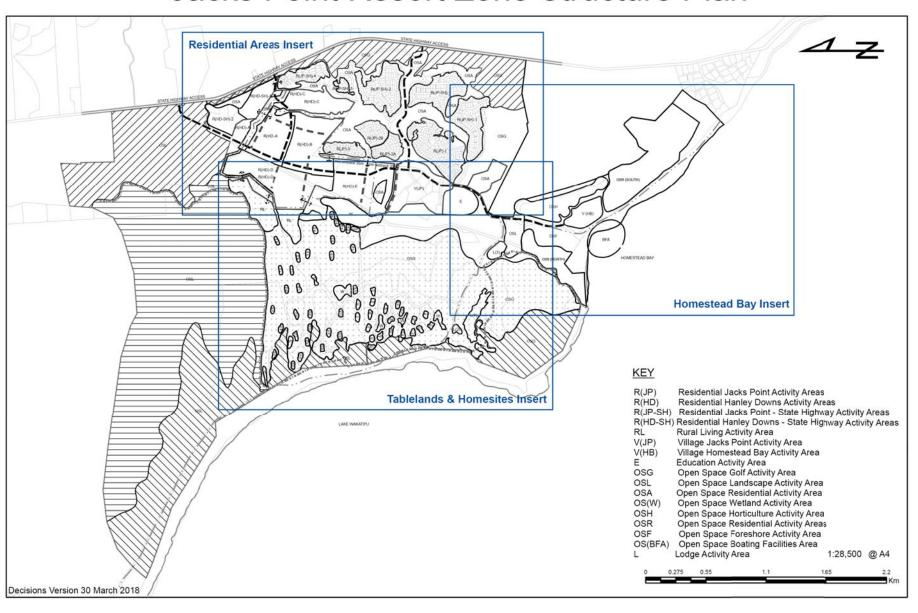
OSG Open Space Golf Activity Area

OSL Open Space Landscape Activity Area OSA Open Space Residential Activity Area OS(W) Open Space Wetland Activity Area OSH Open Space Horticulture Activity Area OSR Open Space Residential Activity Areas

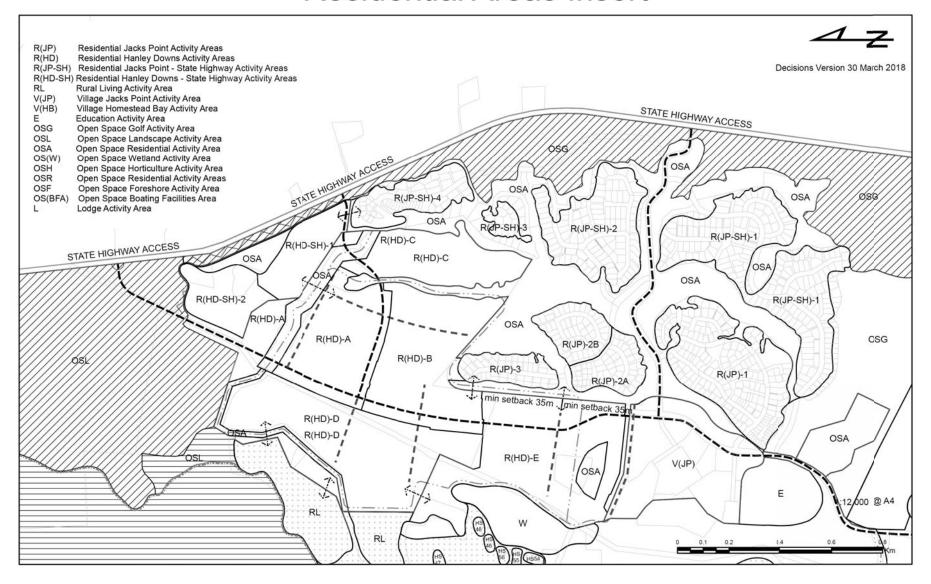
OSF Open Space Foreshore Activity Area OS(BFA) Open Space Boating Facilities Area

Lodge Activity Area

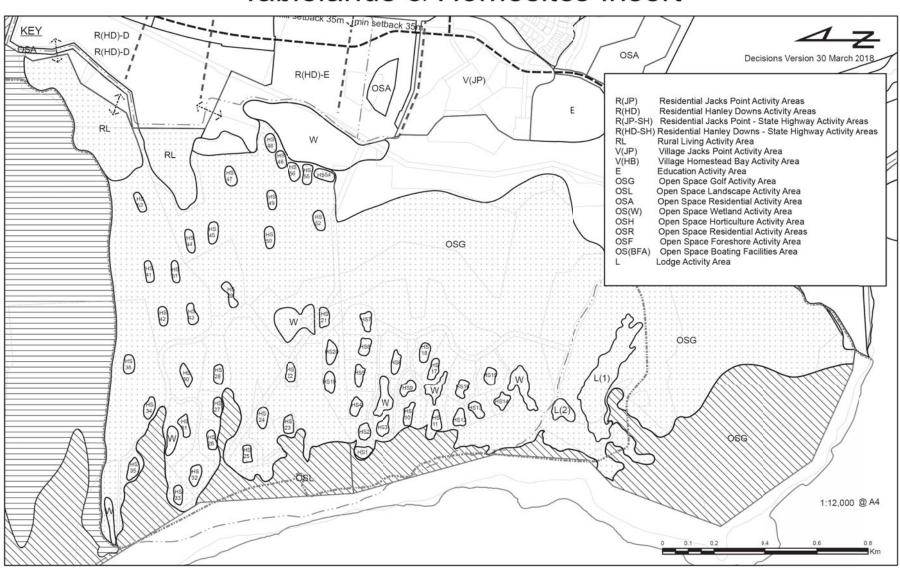
Decisions Version 30 March 2018



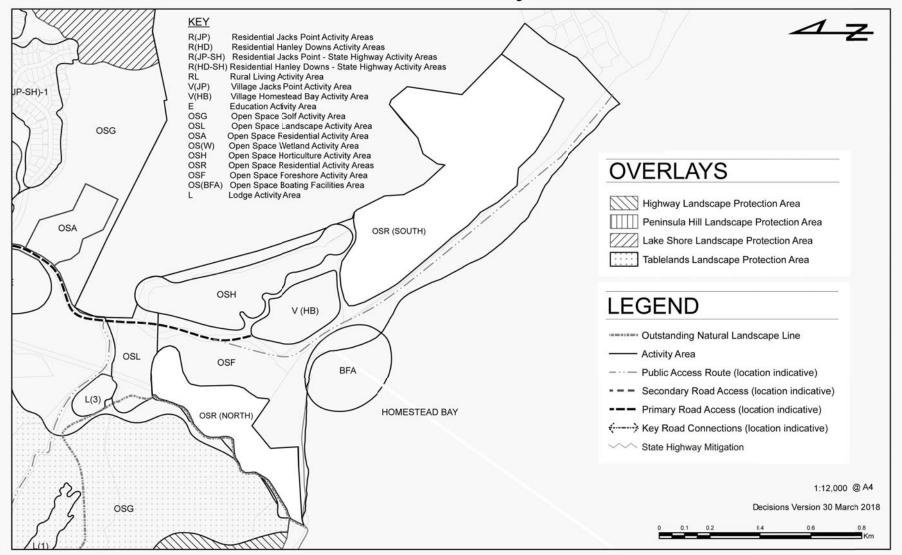
Residential Areas Insert



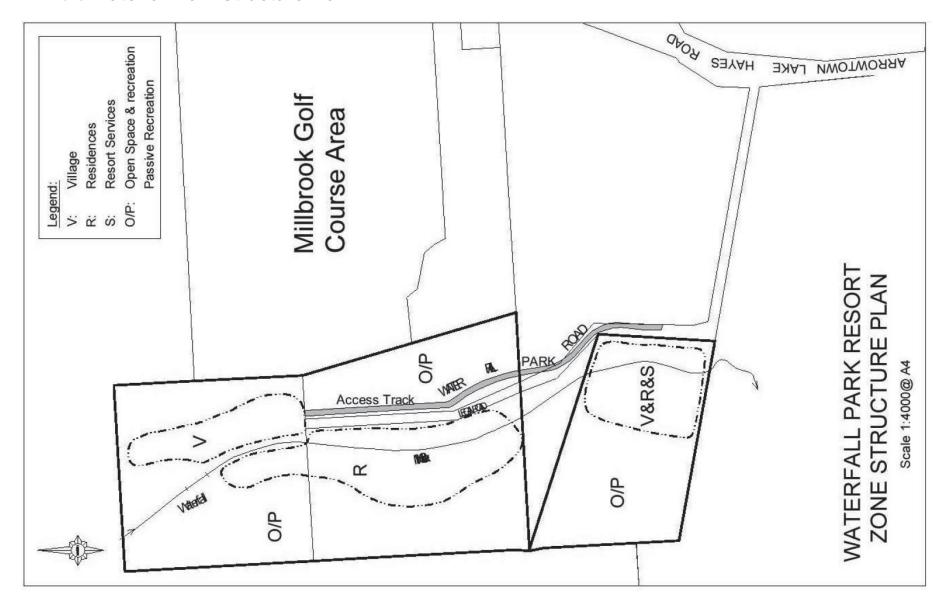
Tablelands & Homesites Insert



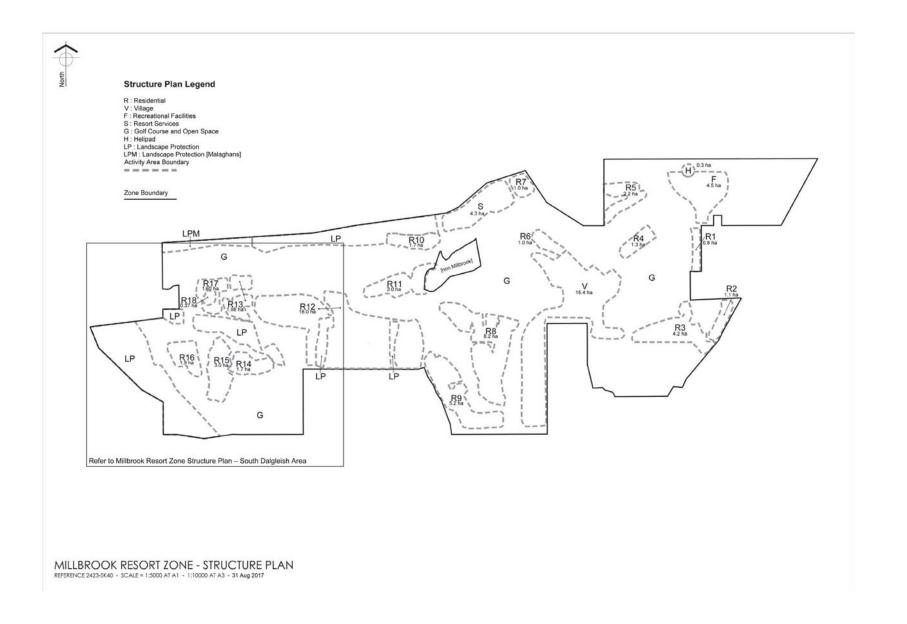
Homestead Bay Insert

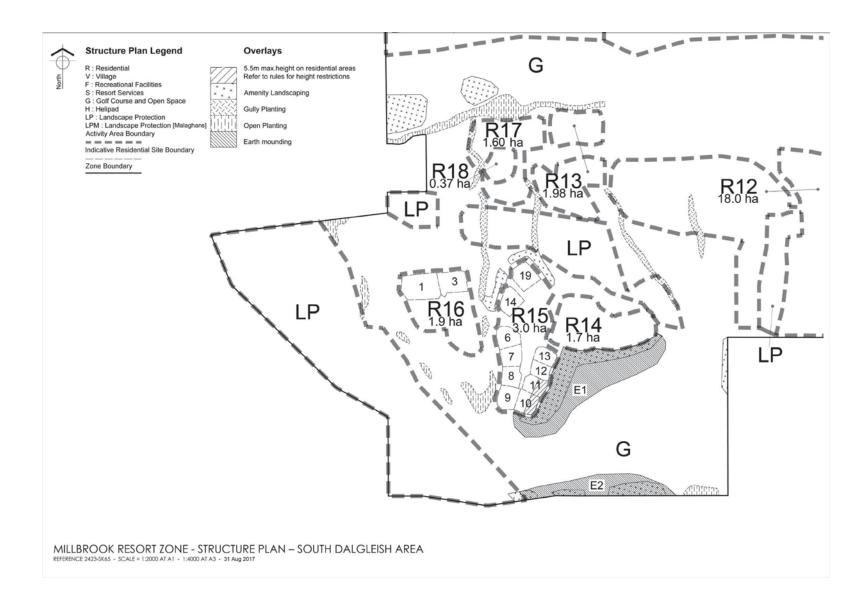


27.13.3 Waterfall Park Structure Plan



27.13.4 Millbrook Structure Plan

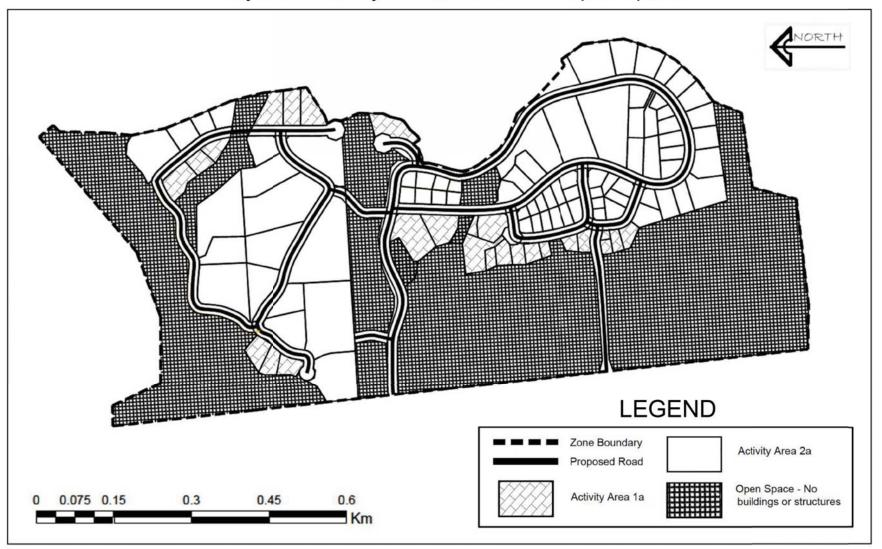




27.13.5 Coneburn Industrial Structure Plan

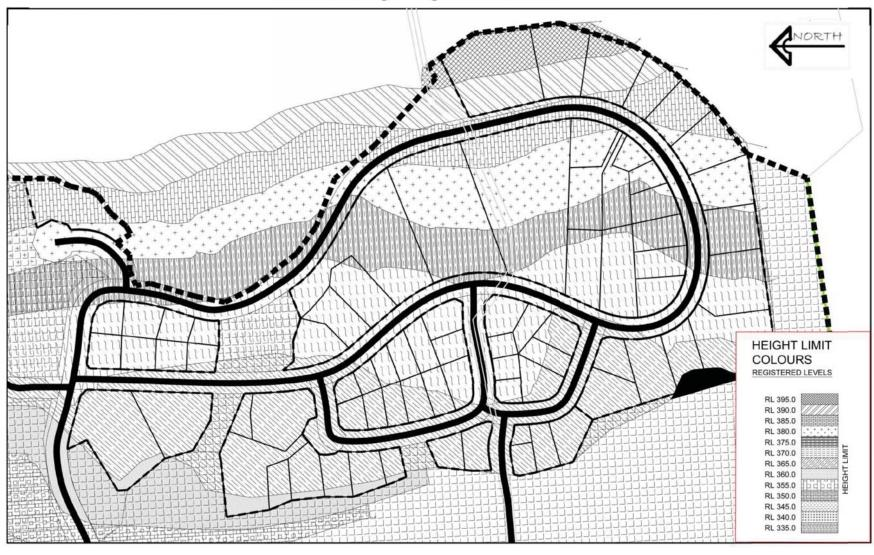
Coneburn Structure Plan

Layout of Activity Areas, Roads and Open Space



Coneburn Structure Plan

Building Height Limits: Part 1



Coneburn Structure Plan

Building Height Limits: Part 2



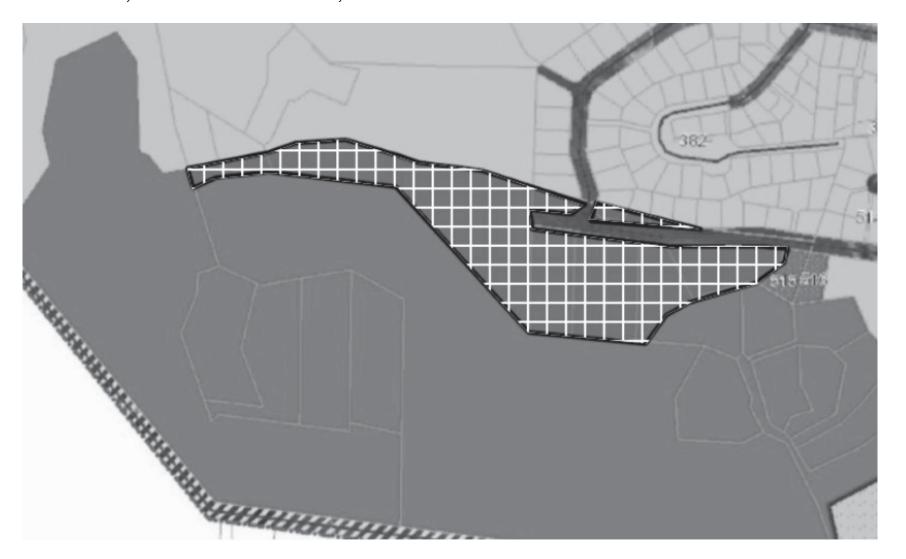
Coneburn Structure Plan

Building Height Limits: Part 3



27.13.6 West Meadows Drive Structure Plan

Area of Lower Density Suburban Residential zoned land the subject of the West Meadows Structure Plan



West Meadows Drive Structure Plan

