

Filename: C:\12dS\data\QTSVR01\Q4115 - Skyline Queenstown Redevelopment_208\5 - Drawings\1 - DWG\04 - Rehab Areas\Q4115-7-6-2 Debris RC Layouts.dwg



LEGEND

5m EXISTING CONTOURS 1m EXISTING CONTOURS EXISTING TRACKS PROPOSED TRACKS BOUNDARY EASEMENTS

CATCH FENCE FILL AREA



QUEENSTOWN 1092 Frankton Road Frankton Queenstown 9300

T +64 (3) 441 4715 E queens

© COPYRIGHT. This drawing, conte design remains the property of Pa Pitts Limited Partnership and may reproduced in part or full or altered v Pitts Limited Partnership and may not be reproduced in part or full or altered without the written permission of Paterson Pitts Limited Partnership. This drawing and its content shall only be used for the purpose for which it is intended. No liability shall be accepted by Paterson Pitts Limited Partnership for its insufficient use

Client & Location:

SKYLINE ENTERPRISES LIMITED QLDC BEN LOMOND **RECREATION RESERVE**

Purpose & Drawing Title:

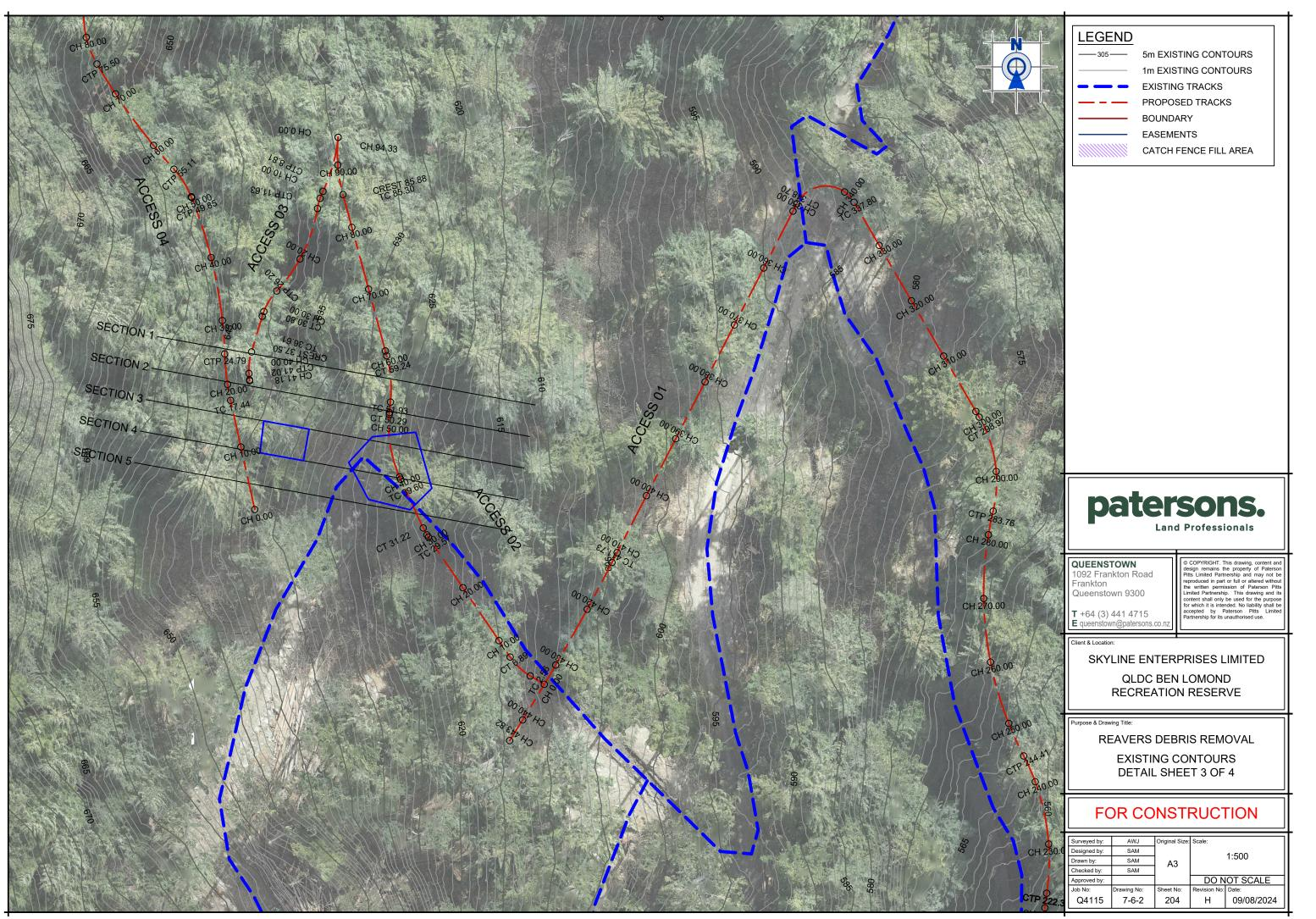
REAVERS DEBRIS REMOVAL

EXISTING CONTOURS DETAIL SHEET 2 OF 4

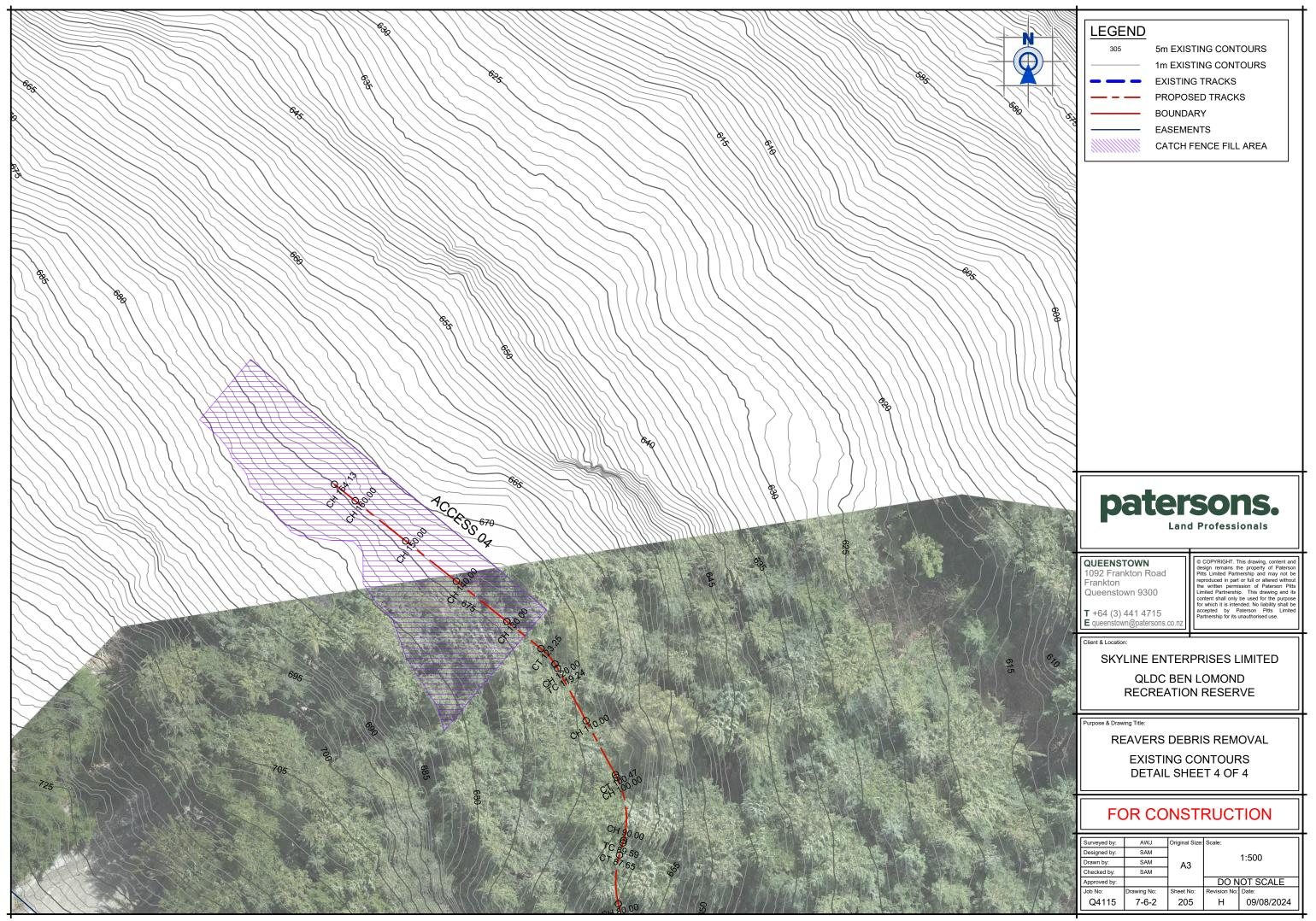
FOR CONSTRUCTION

Surveyed by:	AWJ	Original Size:	Scale:	
Designed by:	SAM		1:500	
Drawn by:	SAM	A3		
Checked by:	SAM			
Approved by:			DO NOT SCALE	
Job No:	Drawing No:	Sheet No:	Revision No:	Date:
Q4115	7-6-2	203	Н	09/08/2024

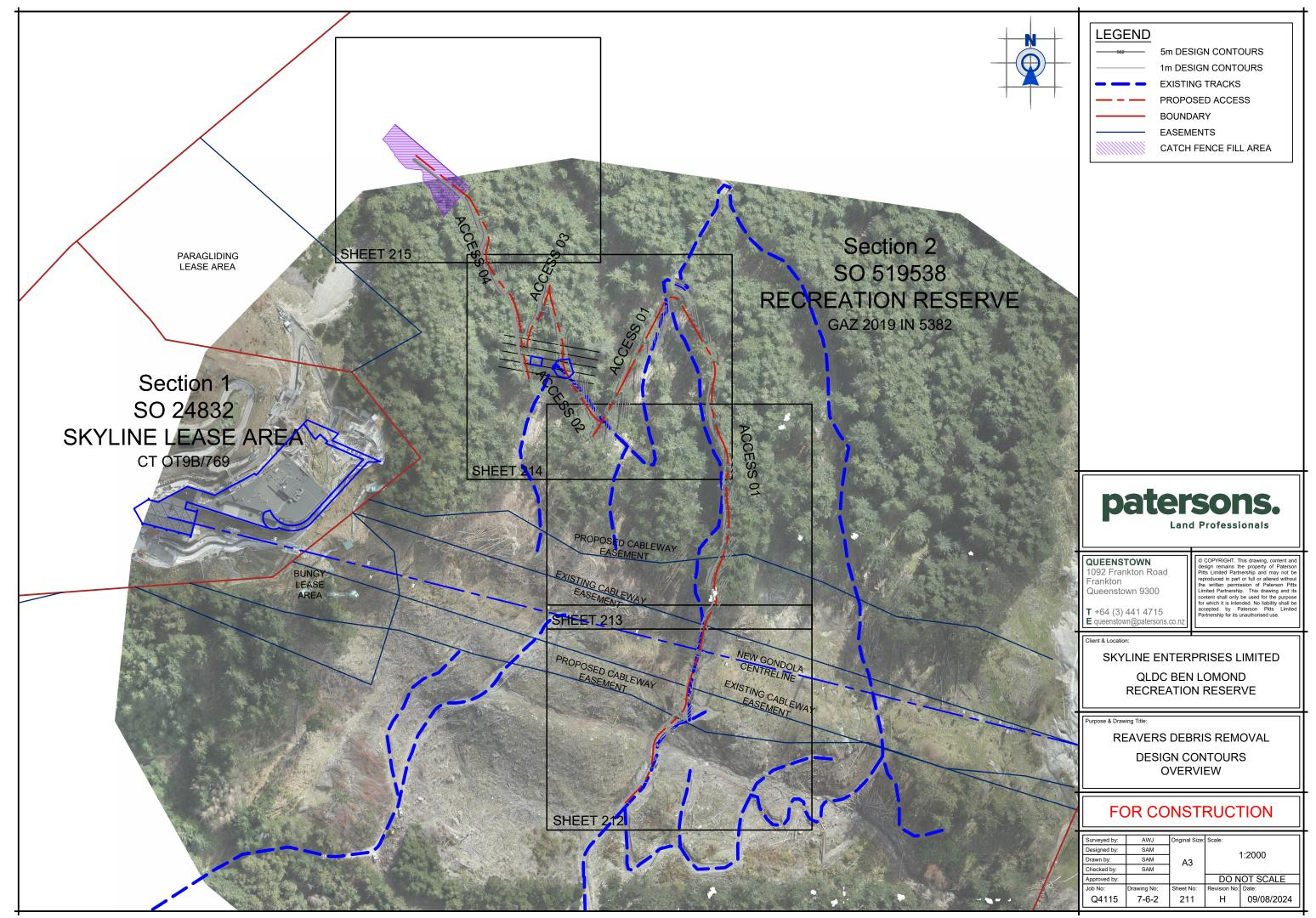
Filename: C:112dS\data\QTSVR01\Q4115 - Skyline Queenstown Redevelopment_208\5 - Drawings\1 - DWG\04 - Rehab Areas\Q4115-7-6-2 Debris RC Layouts.dwg



Filename: C:\12dS\data\QTSVR01\Q4115 - Skyline Queenstown Redevelopment_208\5 - Drawings\1 - DWG\04 - Rehab Areas\Q4115-7-6-2 Debris RC Layouts.dwg



Filename: C:\12dS\data\QTSVR01\Q4115 - Skyline Queenstown Redevelopment_208\5 - Drawings\1 - DWG\04 - Rehab Areas\Q4115-7-6-2 Debris RC Layouts.dwg



Filename: C:\12dS\data\QTS\R01\Q4115 - Skyline Queenstown Redevelopment_208\5 - Drawings\1 - DWG\04 - Rehab Areas\Q4115-7-6-2 Debris RC Layouts.d