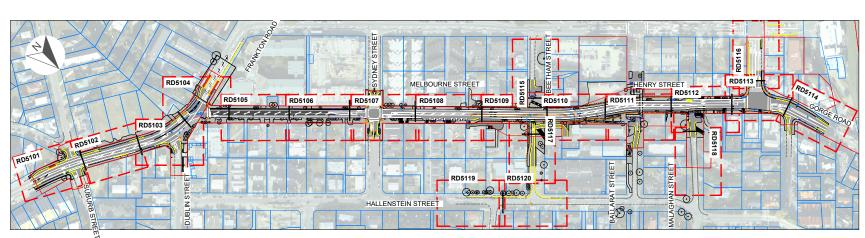
Attachment C Arterial Stage 1



PLAN

GENERAL SIGNAGE NOTES:

- 1. SIGNS TO BE REMOVED HAVE NOT BEEN SHOWN ON THESE PLANS.
- 2. STREET NAME SIGNS TO BE DETAILED AS PER MOTSAM STANDARDS
- 3. PEDESTRIAN WAY FINDING SIGNAGE IS SHOWN ON THESE DRAWINGS. FOR FURTHER DETAIL REFER TO LANDSCAPE DRAWING XXXXXX
- ${\it 4.} \quad {\it ALL SIGN DIMENSIONS ARE IN MILLIMETRES (mm) UNLESS OTHERWISE STATED.}\\$
- 5. ALL SIGN LOCATIONS ARE TO BE CONFIRMED ON SITE PRIOR TO INSTALLATION TO AVOID CONFLICT AND OBSTRUCTION TO SIGNS BY OTHER ROADSIDE FURNITURE AND VEGETATION.
- 6. SIGNAGE MANUFACTURE TO BE RESPONSIBLE FOR THE DESIGN AND THE INSTALLATION OF ALL SIGNS MOUNTINGS, POLES, FOUNDATIONS AND THE LIKE.
- ALL SIGNAGE AND SUPPORTING STRUCTURES SHALL BE INSTALLED TO THE SPECIFICATIONS IN LINE WITH THE FOLLOWING DOCUMENTS:

 1.1. MOTSAM PART 1: SIGNAGE

 1.2. NZTA TCD MANUAL PART 13: PARKING CONTROL

 1.3. NZTA P/24 PERFORMANCE BASED SPECIFICATIONS FOR TRAFFIC SIGNS

 1.4. RSMA COMPLIANCE STANDARD FOR TRAFFIC SIGNS

 1.5. NTZA SIGNS AND MARKINGS TO DESIGNATE PATHS FOR PEDESTRIANS AND CYCLISTS: BEST PRACTICE GUIDANCE NOTE, 1 APRIL 2019

- 8. ALL SIGNS TO BE INSTALLED TO QUEENSTOWN LAKE DISTRICT COUNCIL SPECIFICATIONS.
- 9. ALL RETRO REFLECTIVE SHEETING USED FOR TRAFFIC SIGNS SHALL BE CLASS 1 AND MUST CONFORM TO THE COLOUR REQUIREMENTS OF AS/NZS 1906.1 AND 1906.2 2009
- 10. PARKING SIGN RESTRICTIONS AND TIME TO BE CONSISTENT WITH THE DRAFT QUEENSTOWN AND FRANKTON PARKING STRATEGY

1:200@ A3 _	ò	1	2	3	4	5	6	7	8	9	10	m	

REVISION	AMENDMENT	APPROVED	DATE
A	FOR OIM AND SME REVIEW	IB	04/01/2021

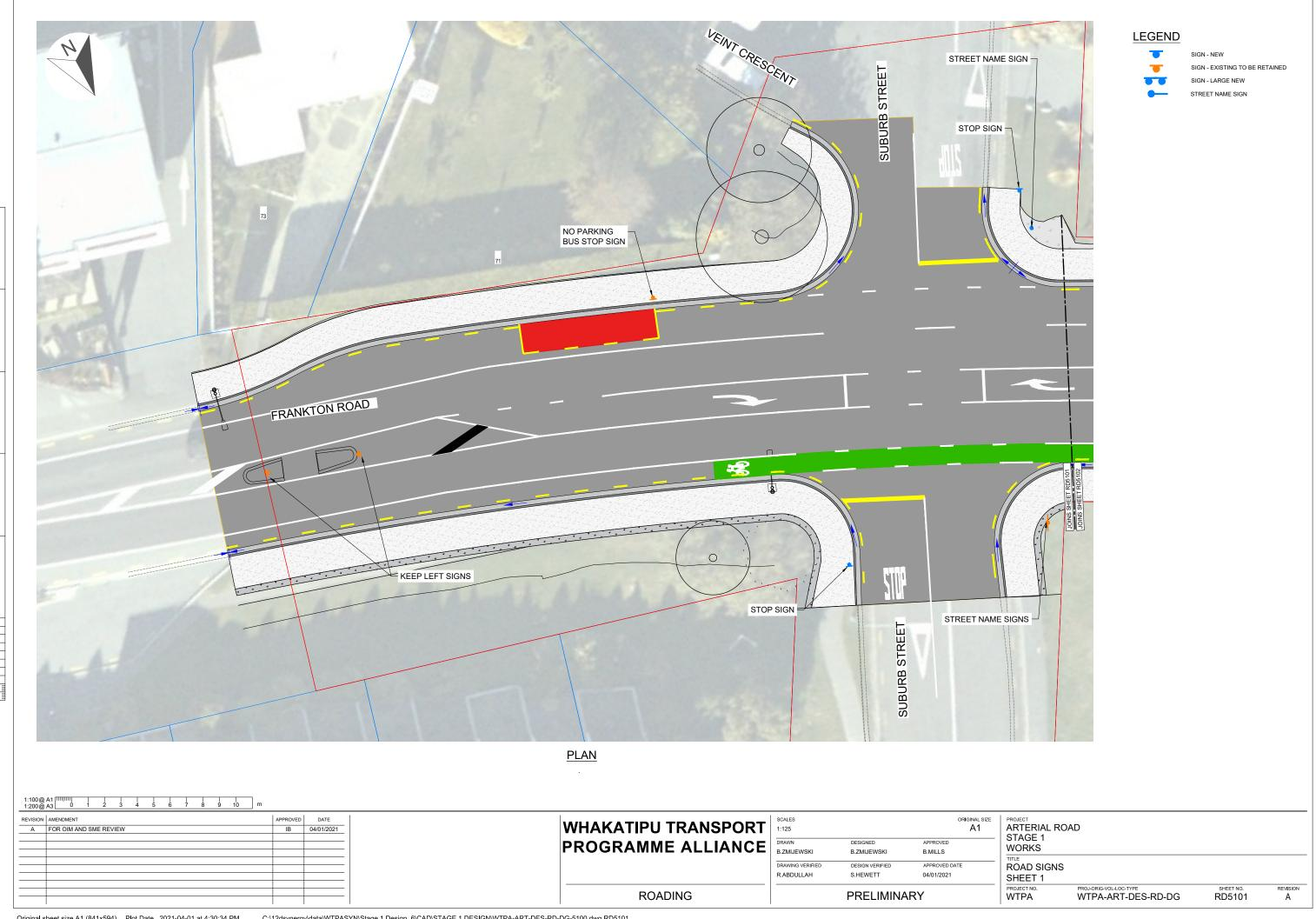
WHAKATIPU TRANSPO	RT	N
WHAKATIPU TRANSPO PROGRAMME ALLIAN	CE	D
		_ D

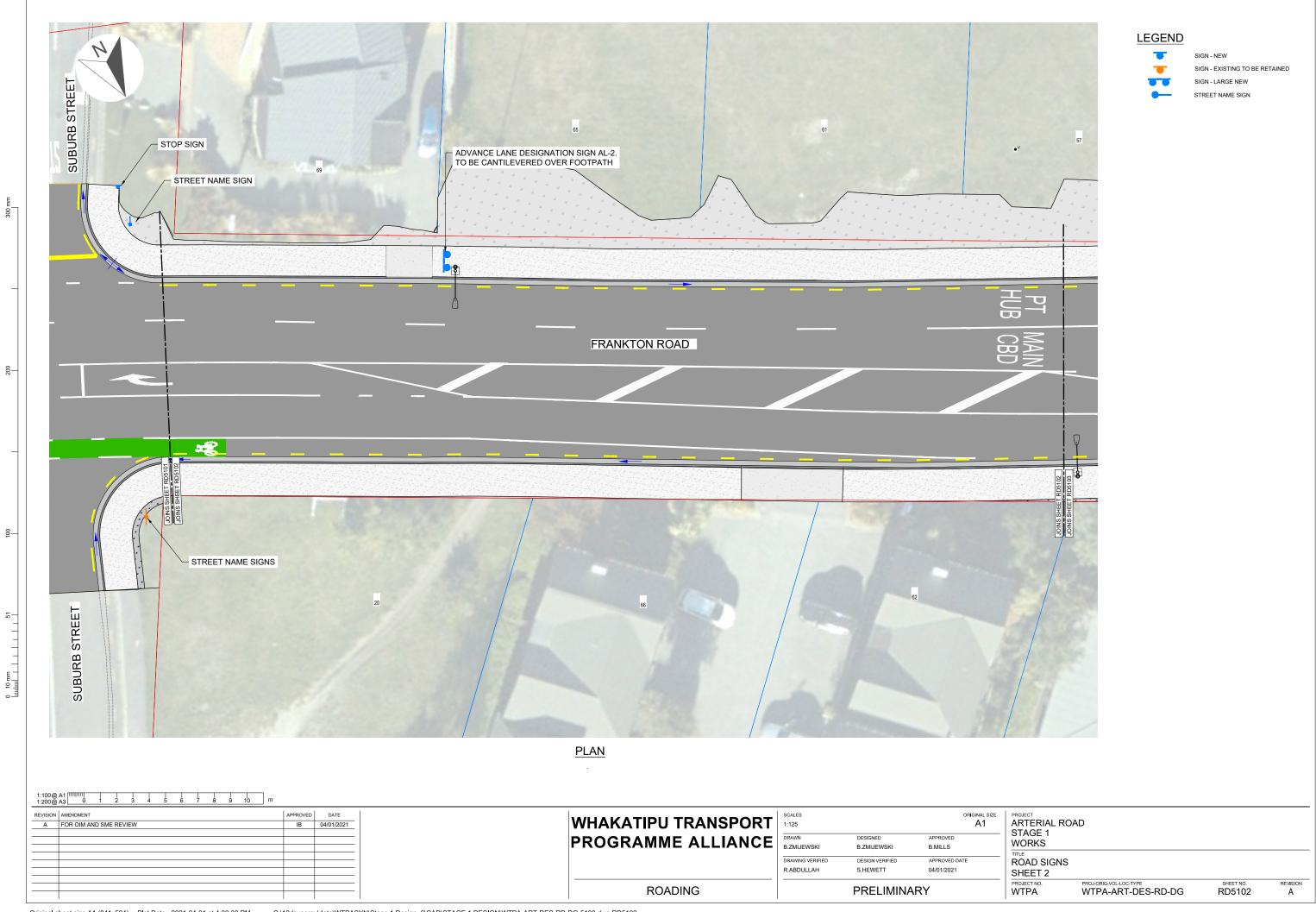
ROADING

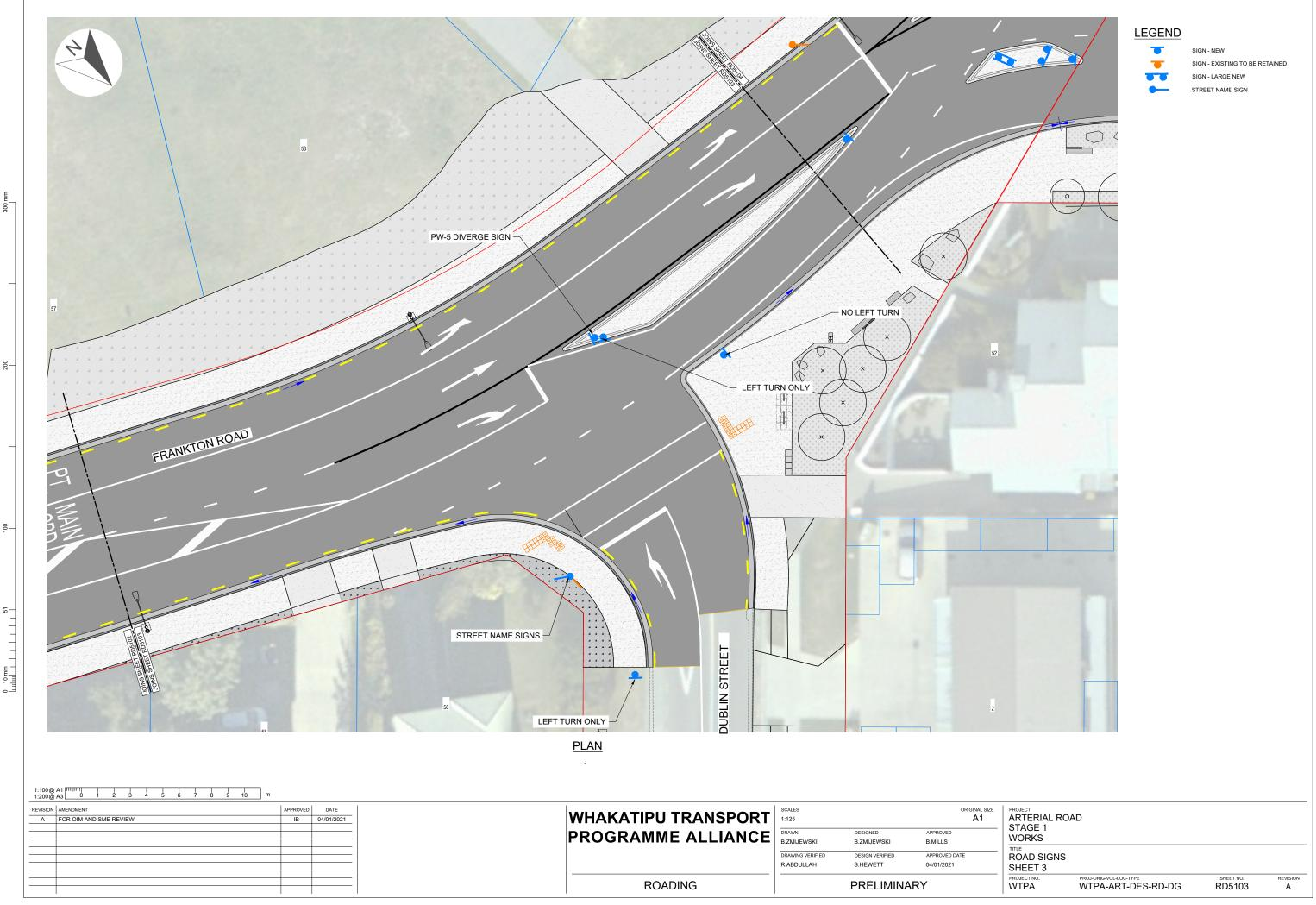
SCALES		ORIGINAL SIZE					
N.T.S.		A1					
DRAWN	DESIGNED	APPROVED					
B.ZMIJEWSKI	B.ZMIJEWSKI	B.MILLS					
DRAWING VERIFIED	DESIGN VERIFIED	APPROVED DATE					
R.ABDULLAH	S.HEWETT	04/01/2021					
PRELIMINARY							
FILLIMINALL							

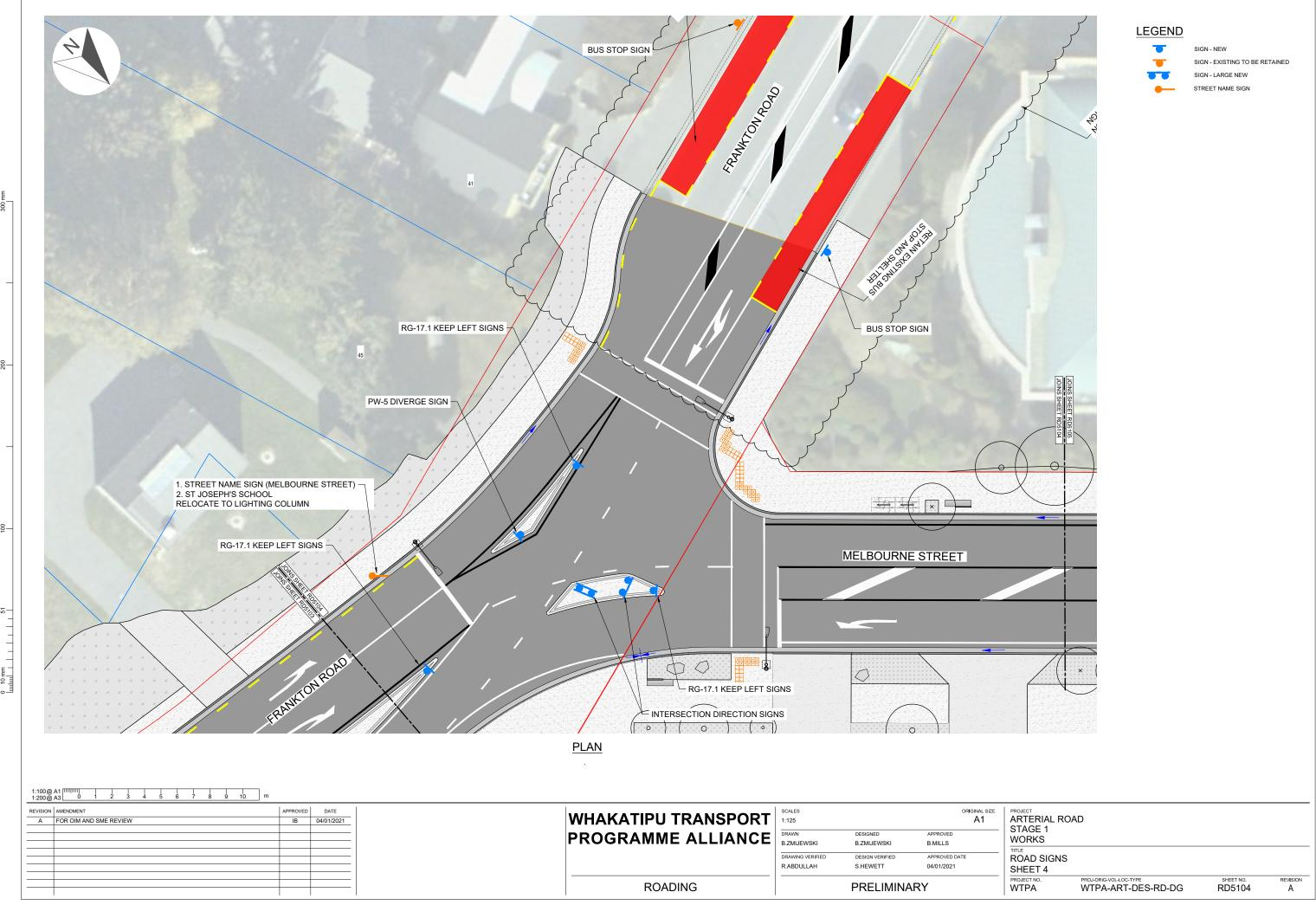
ARTE STAC WOR	ERIAL ROA SE 1	ND.		
	D SIGNS PLAN			
PROJECT		PROJ-ORIG-VOL-LOC-TYPE WTPA-ART-DES-RD-DG	SHEET NO. RD5100	REVISION A

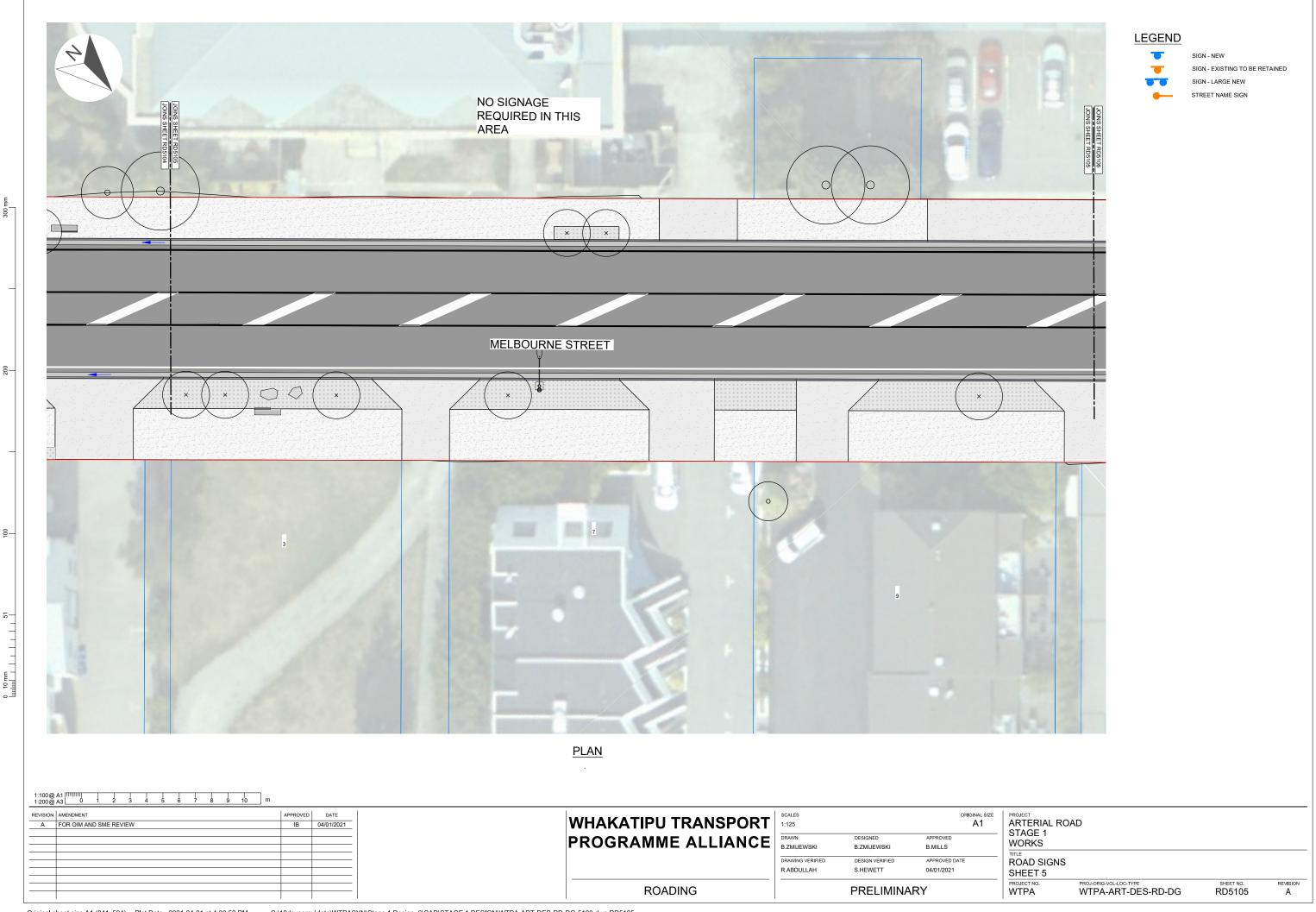
Original sheet size A1 (841x594) Plot Date 2021-04-01 at 4:30:29 PM C:\12dsynergy\data\WTPASYN\Stage 1 Design_6\CAD\STAGE 1 DESIGN\WTPA-ART-DES-RD-DG-5100.dwg RD5100

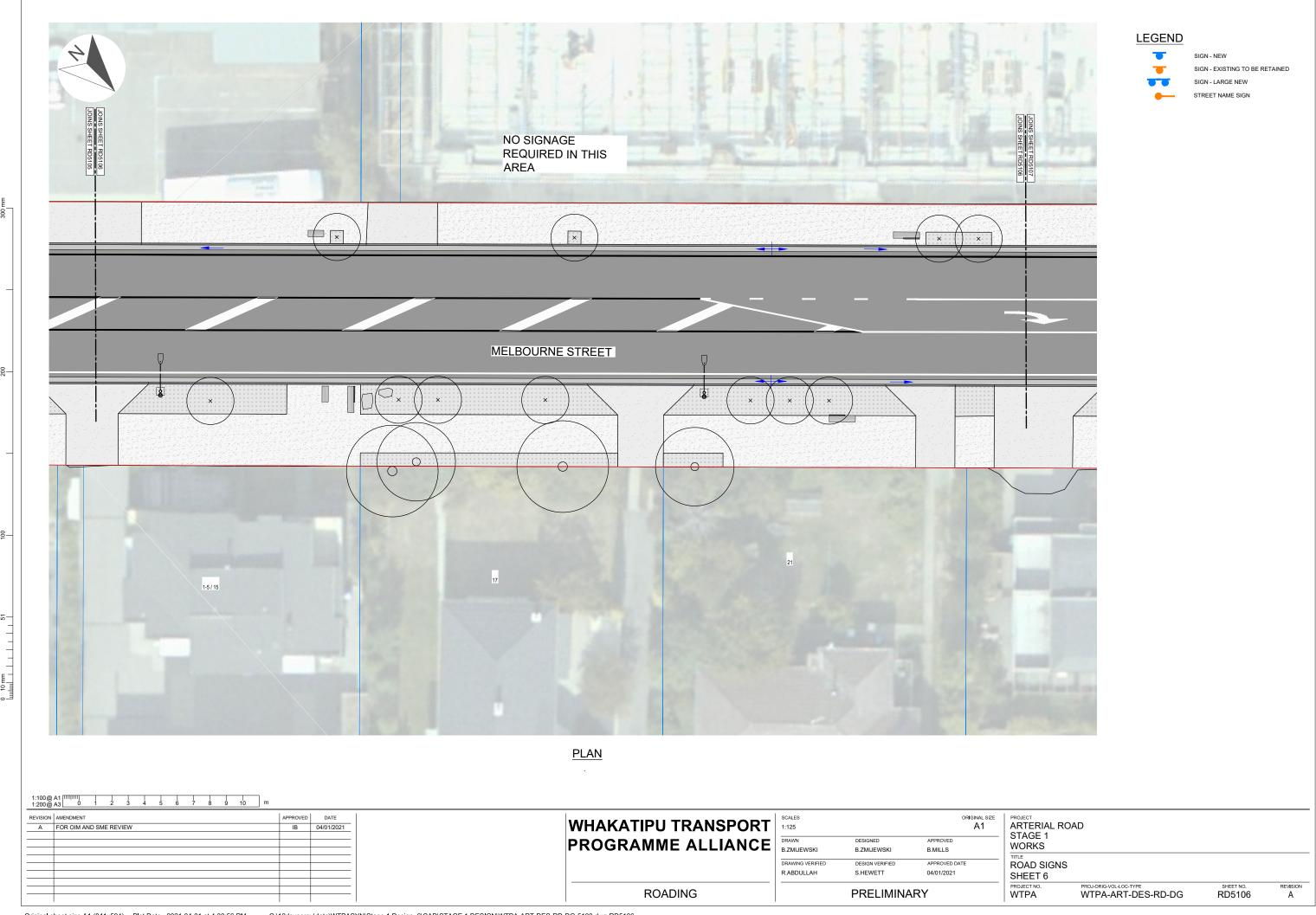


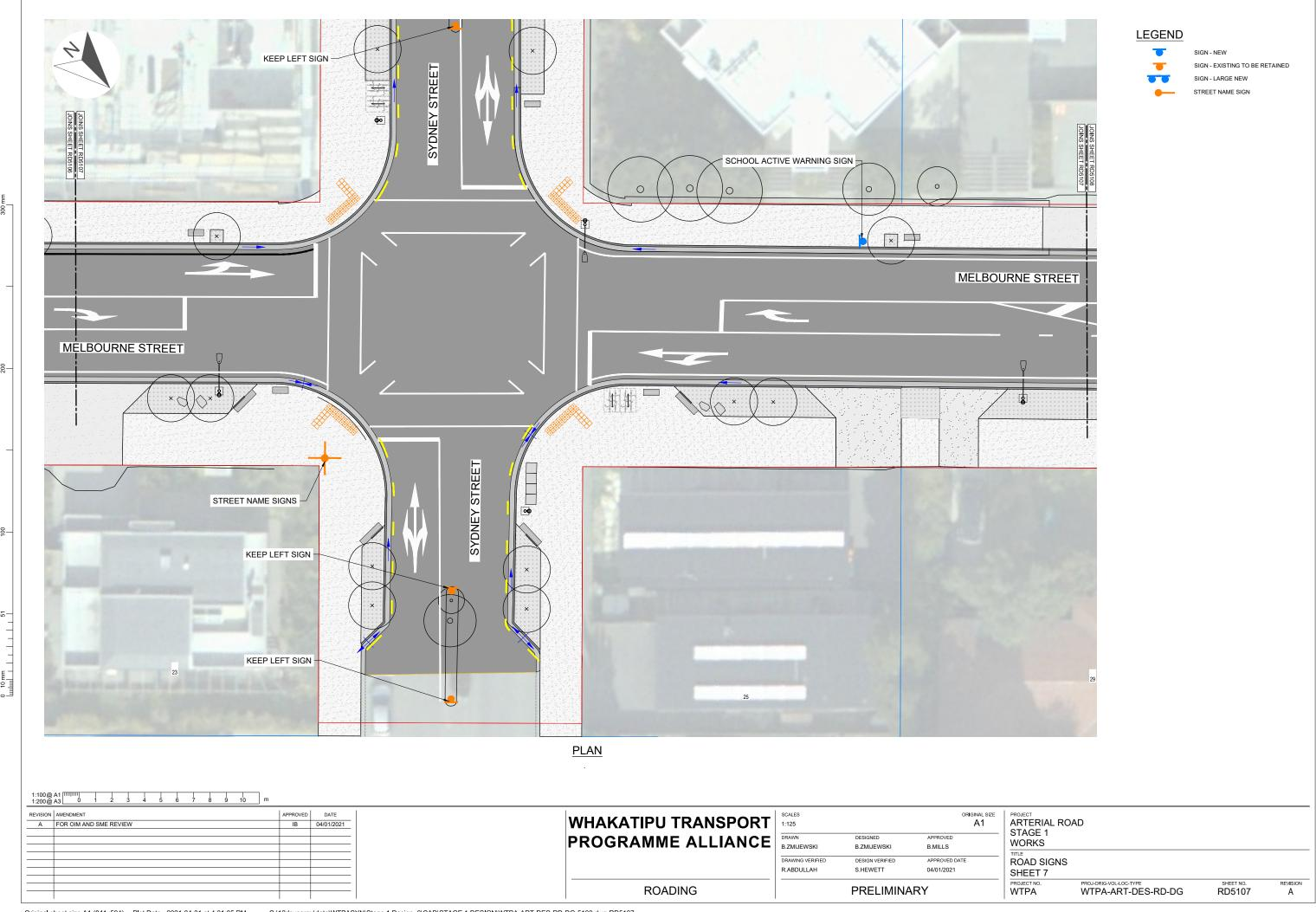


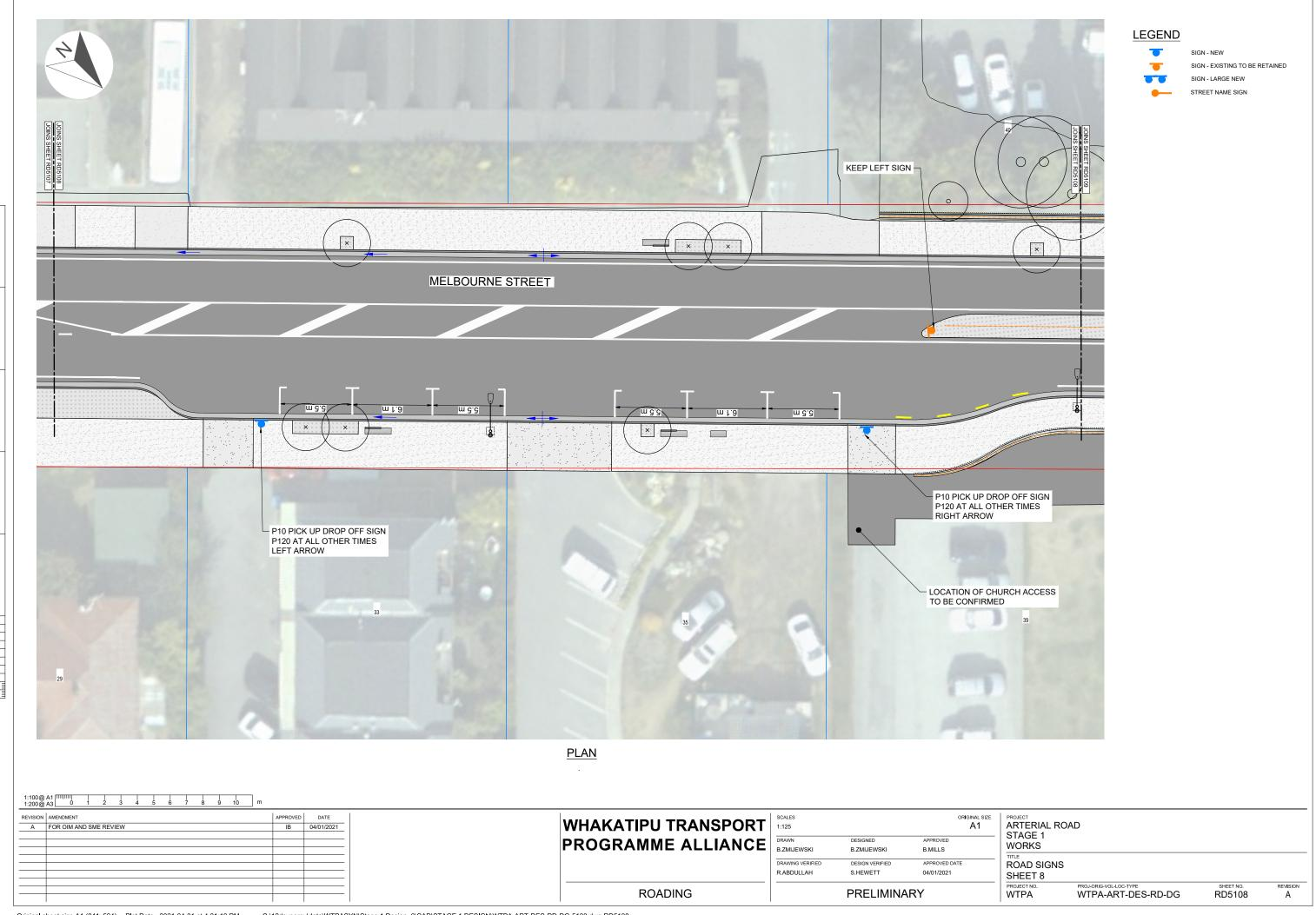


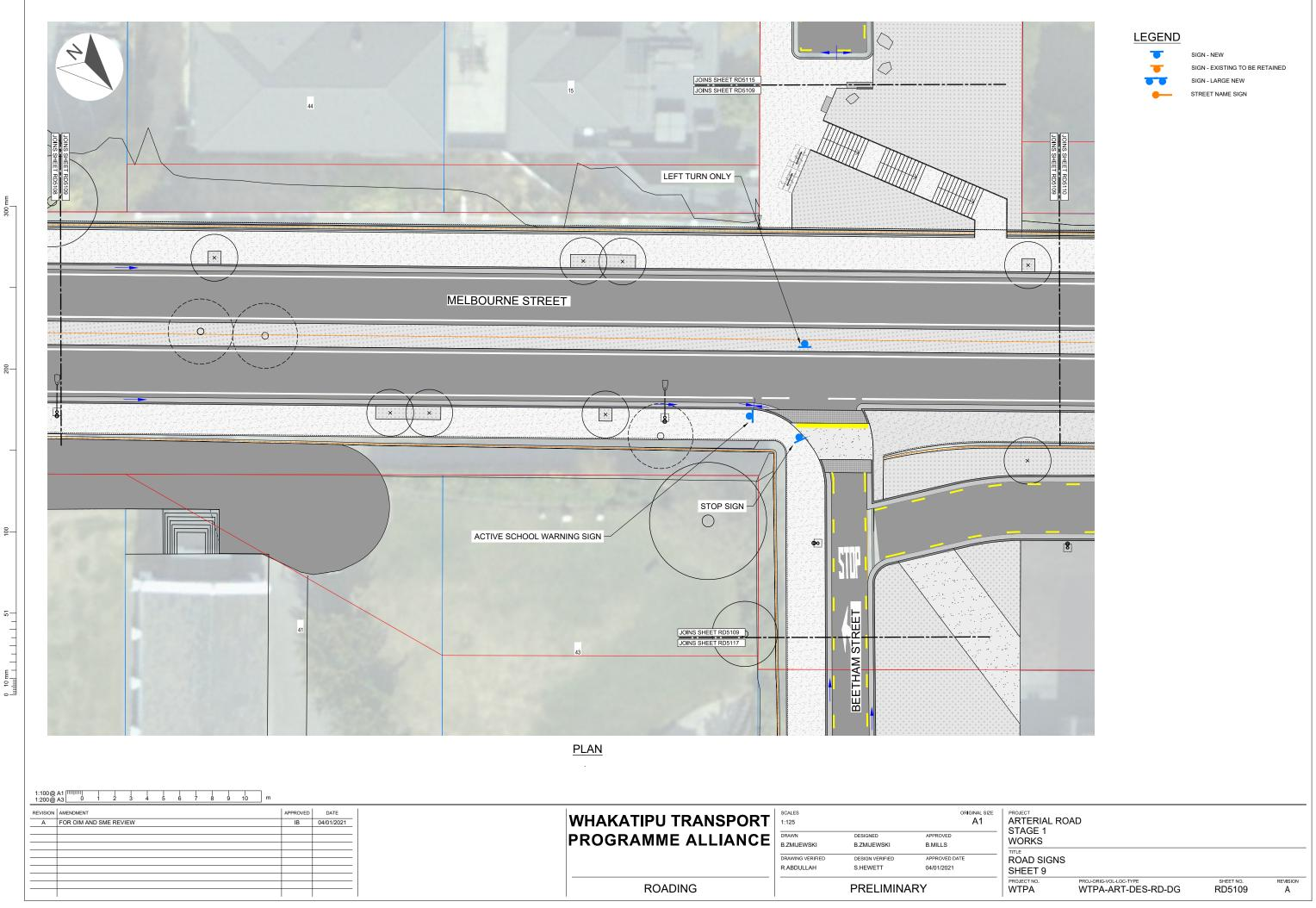


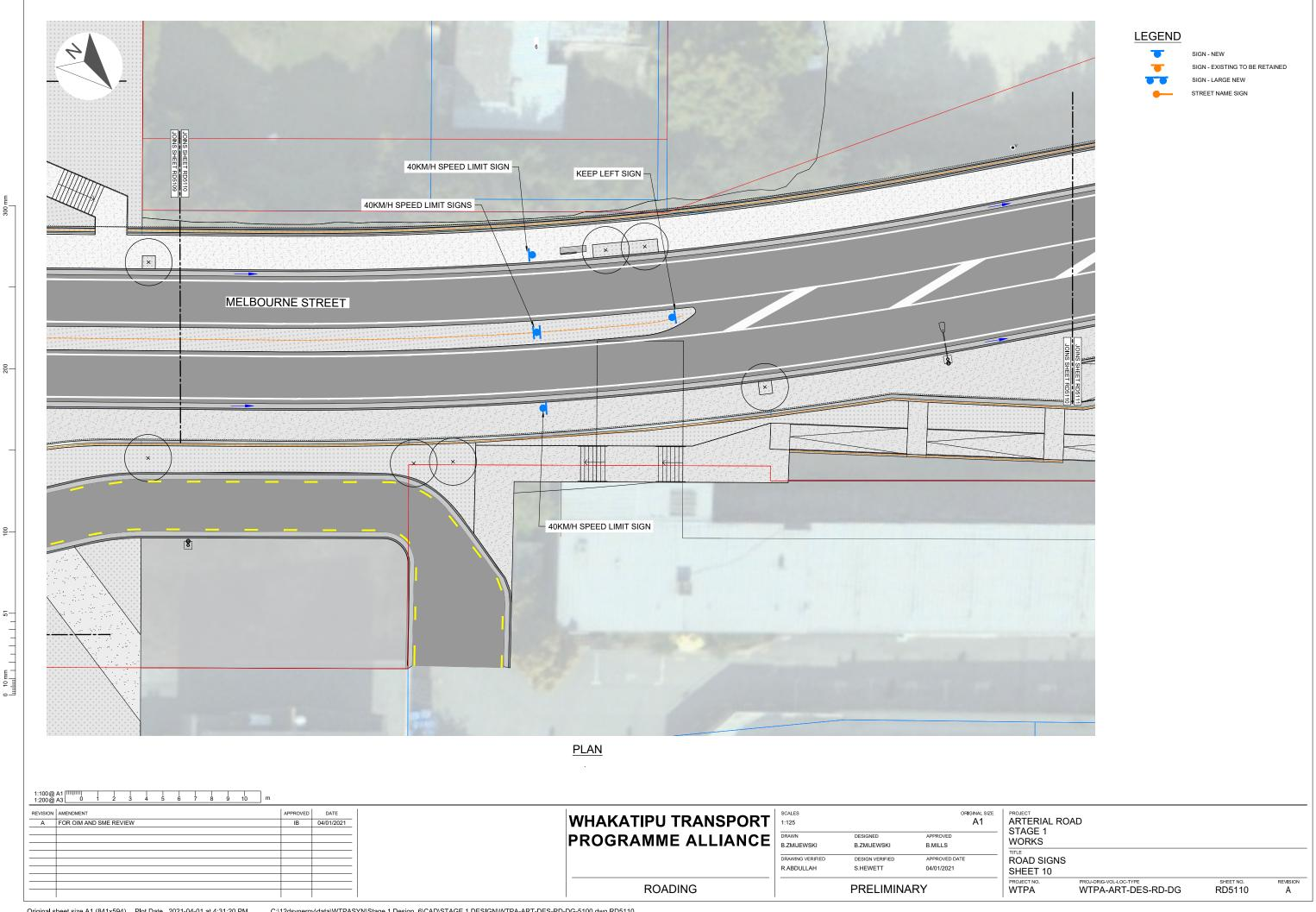


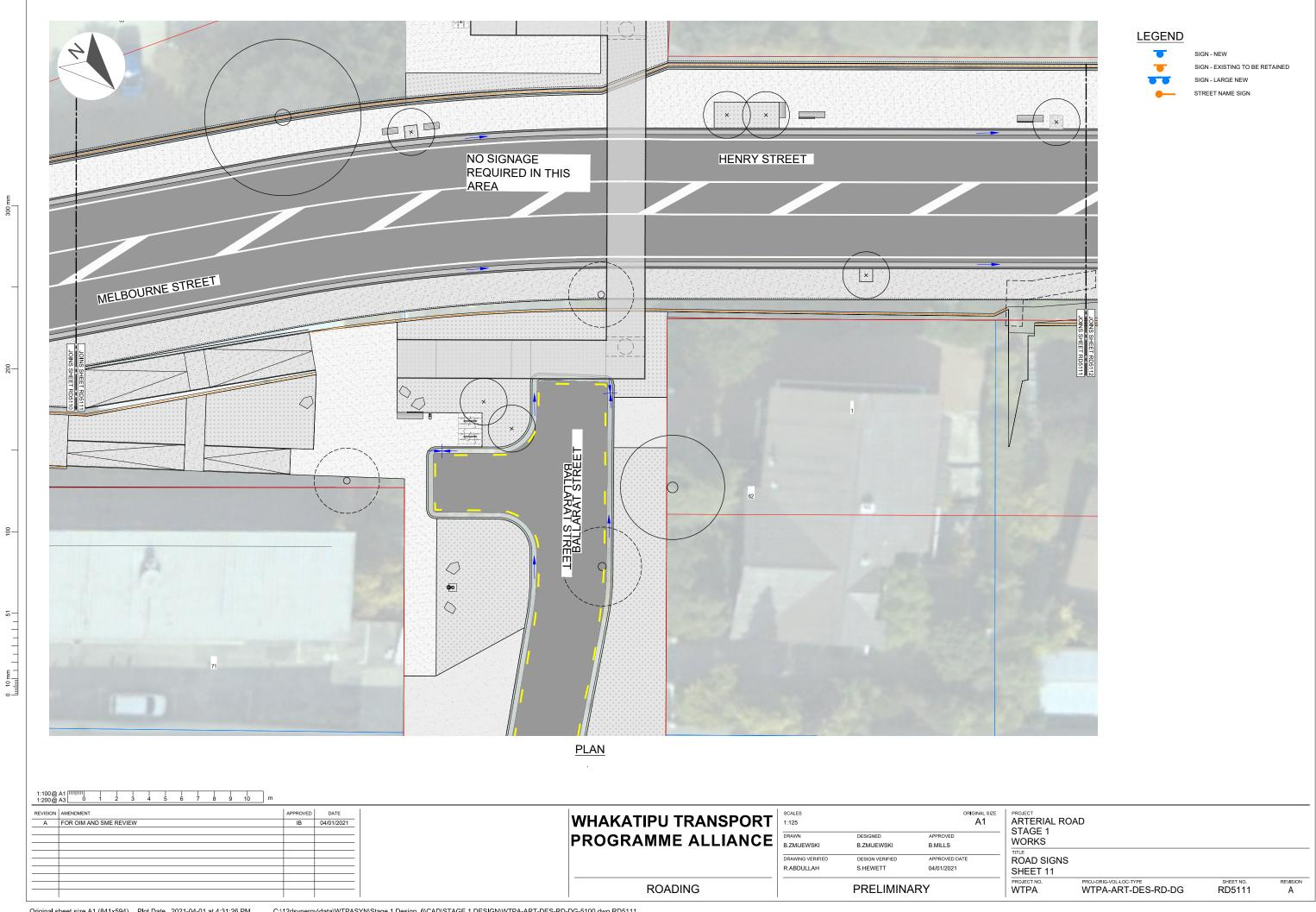












Attachment C Arterial Stage 1

