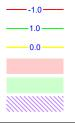


#### LEGEND



CUT DEPTH CONTOUR FILL DEPTH CONTOUR ZERO CUT/FILL CONTOUR PROPOSED CUT AREA PROPOSED FILL AREA CATCH FENCE FILL AREA



QUEENSTOWN 1092 Frankton Road Frankton Queenstown 9300

**T** +64 (3) 441 4715 E queenst

© COPYRIGHT. This drawing, con design remains the property of I Pitts Limited Partnership and may reproduced in part or full or altered Pitts Limited Partnership and may not be reproduced in part or full or altered without the written permission of Paterson Pitts Limited Partnership. This drawing and its content shall only be used for the purpose for which it is intended. No liability shall be accepted by Paterson Pitts Limited Partnership for its insufficient use

Client & Location:

SKYLINE ENTERPRISES LIMITED QLDC BEN LOMOND **RECREATION RESERVE** 

Purpose & Drawing Title:

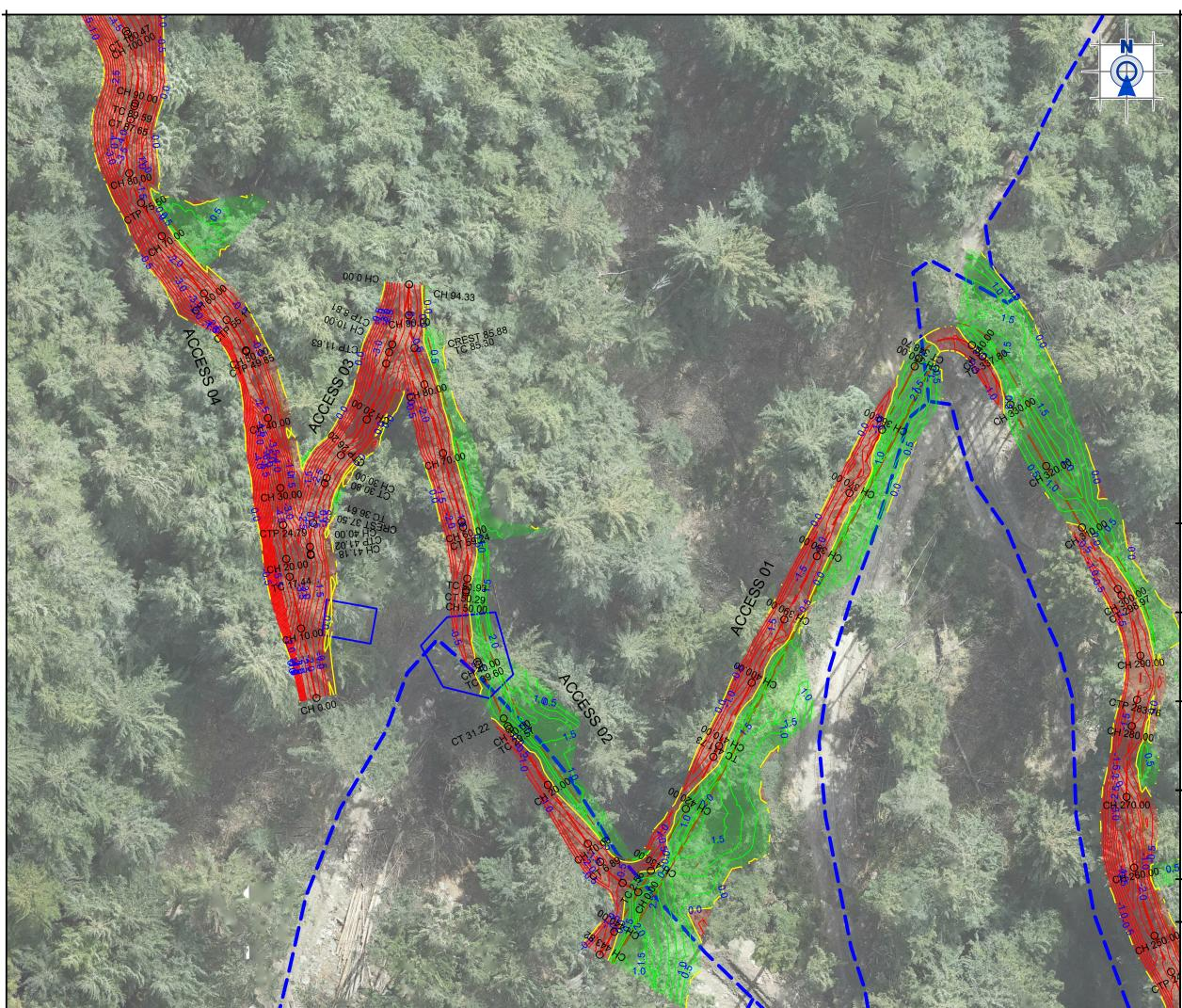
REAVERS DEBRIS REMOVAL

DEPTH CONTOURS DETAIL SHEET 2 OF 4

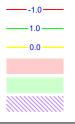
## FOR CONSTRUCTION

| Surveyed by: | AWJ         | Original Size: | Scale:       |            |
|--------------|-------------|----------------|--------------|------------|
| Designed by: | SAM         |                |              | 1:500      |
| Drawn by:    | SAM         | A3             |              | 1:500      |
| Checked by:  | SAM         |                |              |            |
| Approved by: |             |                | DO N         | IOT SCALE  |
| Job No:      | Drawing No: | Sheet No:      | Revision No: | Date:      |
| Q4115        | 7-6-2       | 223            | Н            | 09/08/2024 |

Filename: C:112dS\data\QTSVR01\Q4115 - Skyline Queenstown Redevelopment\_208\5 - Drawings\1 - DWG\04 - Rehab Areas\Q4115-7-6-2 Debris RC Layouts.dwg



#### LEGEND



CUT DEPTH CONTOUR FILL DEPTH CONTOUR ZERO CUT/FILL CONTOUR PROPOSED CUT AREA PROPOSED FILL AREA CATCH FENCE FILL AREA



QUEENSTOWN 1092 Frankton Road Frankton Queenstown 9300

**T** +64 (3) 441 4715 E queens

© COPYRIGHT. This drawing, content and design remains the property of Paterson Pitts Limited Partnership and may not be reproduced in part or full or altered without the written permission of Paterson Pitts Limited Partnership. This drawing and its content shall only be used for the purpose for which it is intended. No liability shall be accepted by Paterson Pitts Limited Partnership for its unauthorised use.

Client & Location:

SKYLINE ENTERPRISES LIMITED QLDC BEN LOMOND **RECREATION RESERVE** 

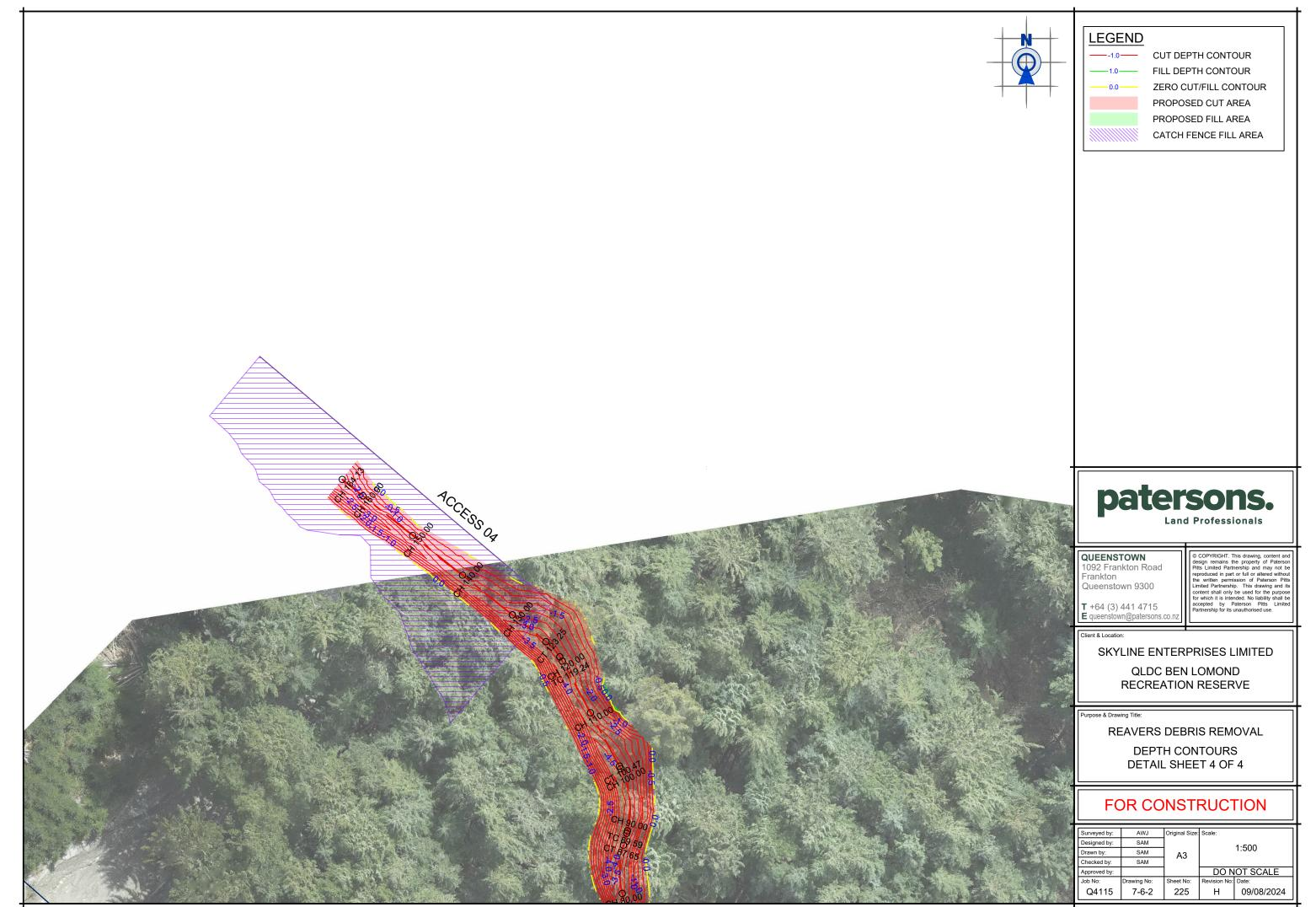
Purpose & Drawing Title:

REAVERS DEBRIS REMOVAL DEPTH CONTOURS DETAIL SHEET 3 OF 4

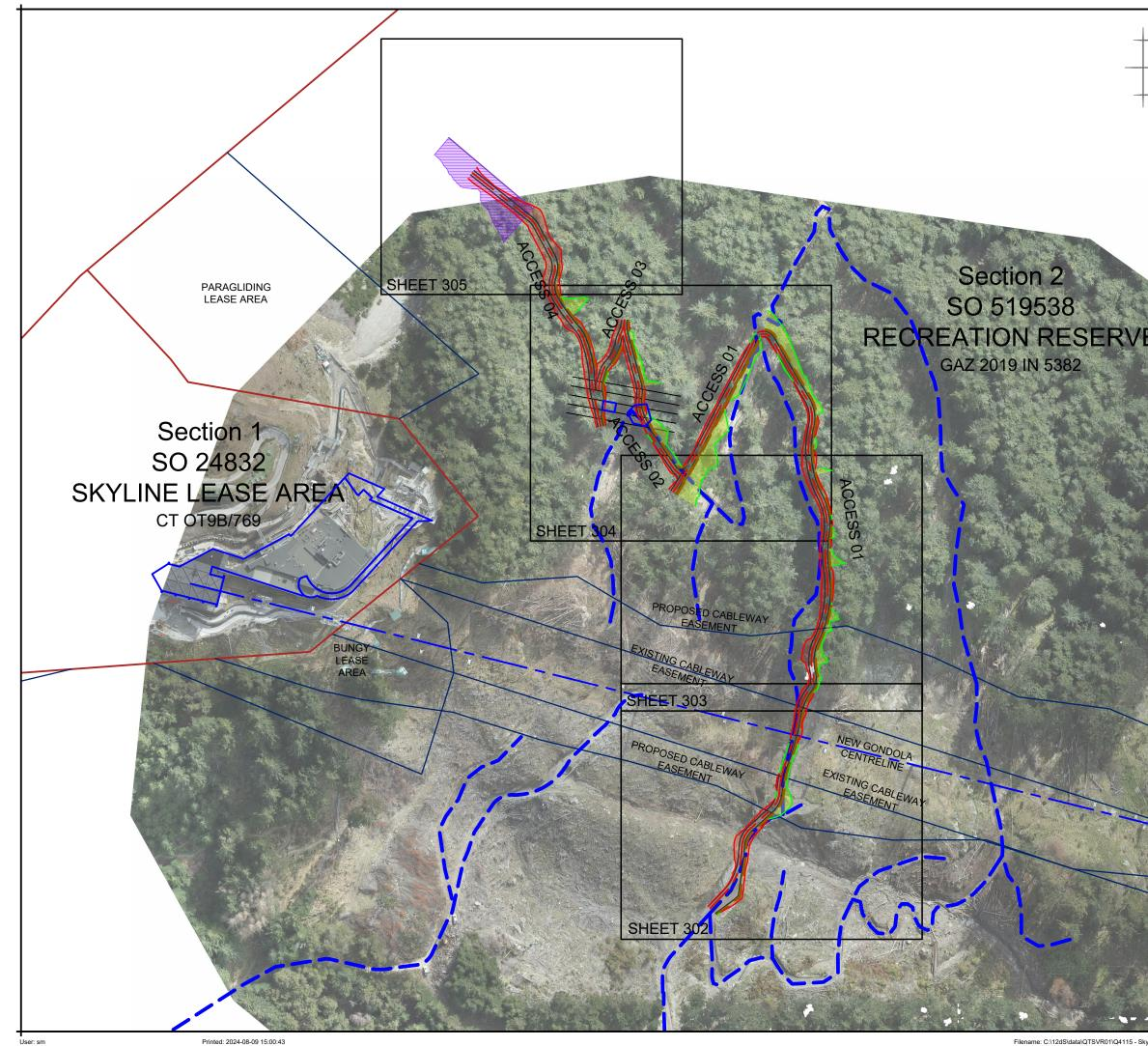
## FOR CONSTRUCTION

| Surveyed by: | AWJ         | Original Size: | Scale:       |            |
|--------------|-------------|----------------|--------------|------------|
| Designed by: | SAM         |                |              | 1:500      |
| Drawn by:    | SAM         | A3             |              | 1.500      |
| Checked by:  | SAM         |                |              |            |
| Approved by: |             |                | DO N         | IOT SCALE  |
| Job No:      | Drawing No: | Sheet No:      | Revision No: | Date:      |
| Q4115        | 7-6-2       | 224            | Н            | 09/08/2024 |

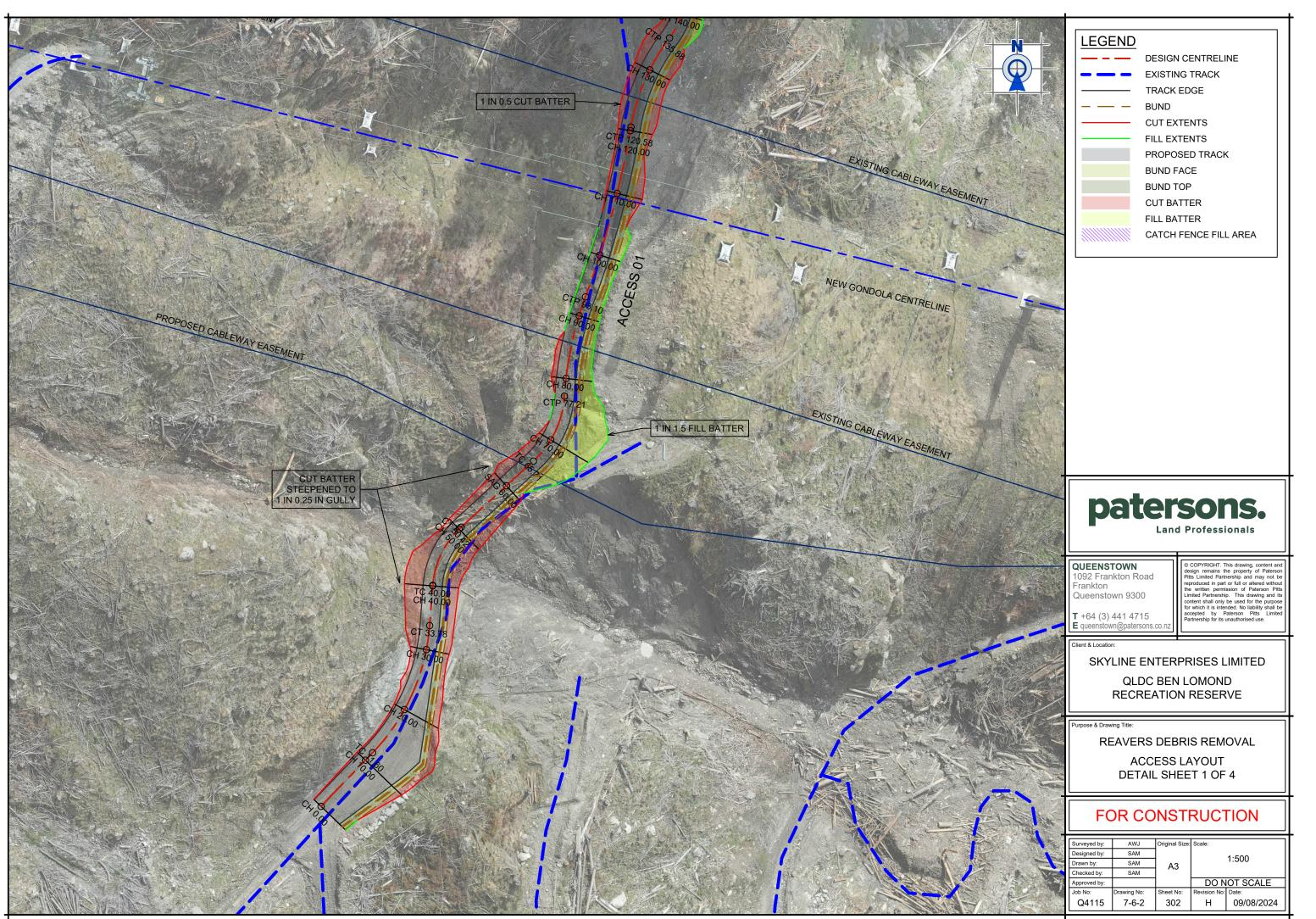
Filename: C:\12dS\data\QTSVR01\Q4115 - Skyline Queenstown Redevelopment\_208\5 - Drawings\1 - DWG\04 - Rehab Areas\Q4115-7-6-2 Debris RC Layouts.dwg



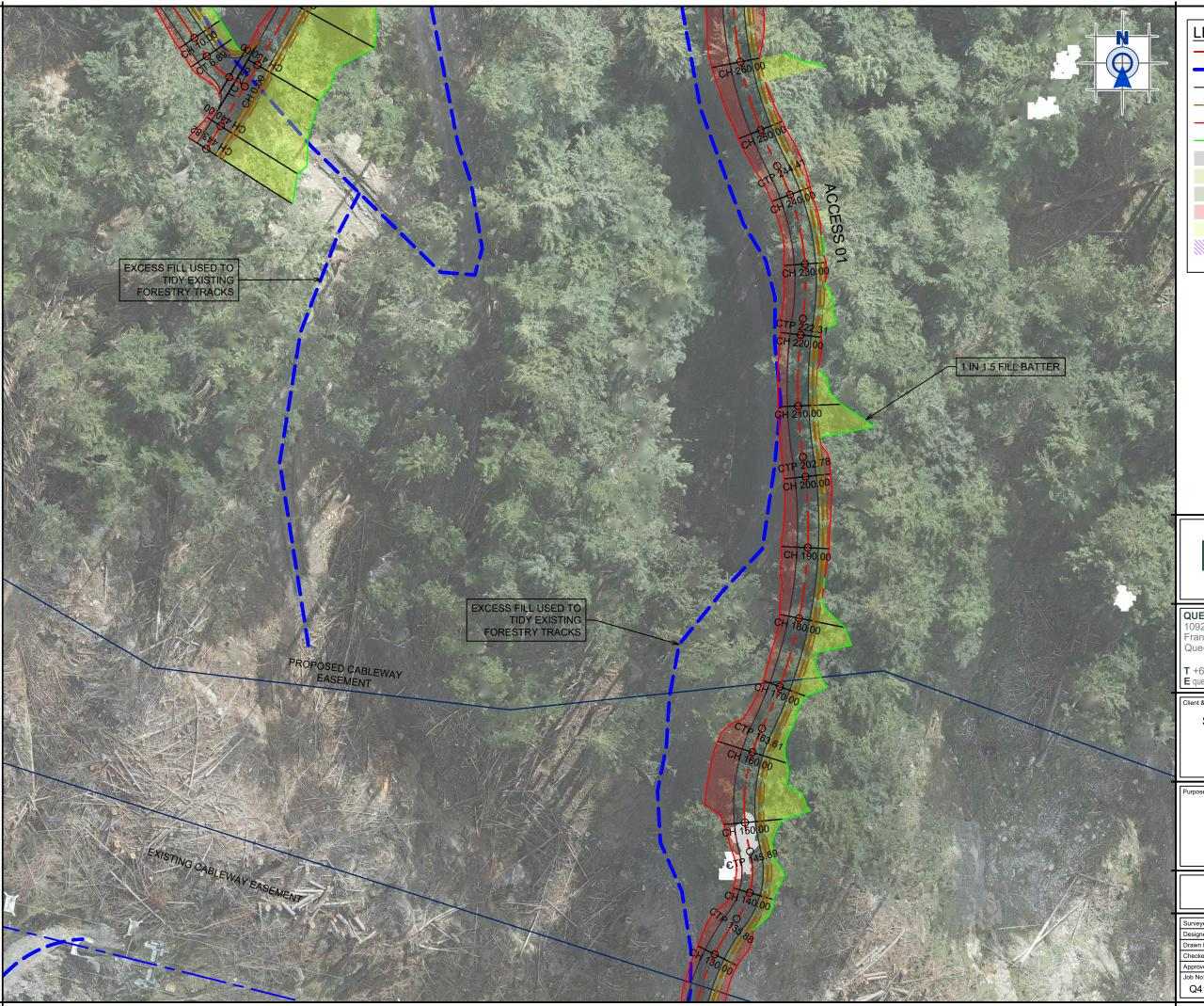
Filename: C:\12dS\data\QTSVR01\Q4115 - Skyline Queenstown Redevelopment\_208\5 - Drawings\1 - DWG\04 - Rehab Areas\Q4115-7-6-2 Debris RC Layouts.dwg



|   |   | EXISTING<br>TRACK E<br>BUND<br>CUT EXT<br>FILL EXT<br>PROPOS<br>BUND FA<br>BUND TO<br>CUT BAT | TENTS<br>SED TRACK<br>ACE<br>DP<br>TER  |   |
|---|---|---|---|---|
|   |   |   |   |   |
|   | patersons.<br>Land Professionals  |   |   |   |
|   | QUEENSTOWN<br>1092 Frankton Ro<br>Frankton<br>Queenstown 9300<br>T +64 (3) 441 471<br>E queenstown@paterso  | 5   | © COPVRIGHT. This drawing, content at<br>design remains the property of Paters<br>Pitts Limited Partnership and may not<br>reproduced in part or full or altered witho<br>the written permission of Paterson PT<br>Limited Partnership. This drawing and<br>content shall only be used for the purpo<br>for which it is intended. No liability shall I<br>accepted by Paterson Pitts Limit<br>Partnership for its unauthorised use. | on<br>be<br>uut<br>tts<br>its<br>se<br>be |
|   | Client & Location:<br>SKYLINE ENTERPRISES LIMITED<br>QLDC BEN LOMOND<br>RECREATION RESERVE<br>Purpose & Drawing Title:<br>REAVERS DEBRIS REMOVAL<br>ACCESS LAYOUT<br>OVERVIEW |   |   |   |
|   |   |   |   |   |
|   | Surveyed by: AWJ Original Size: Scale:   Designed by: SAM 0 1/2000 1/2000   |   |   |   |
| K | Drawn by: SAM   Checked by: SAM   Approved by: Job No:   Q4115 7-6-2  |   | 1:2000<br><u>DO NOT SCALE</u><br>: Revision No: Date:<br>H 09/08/2024   |   |



Filename: C:\12dS\data\QTSVR01\Q4115 - Skyline Queenstown Redevelopment\_208\5 - Drawings\1 - DWG\04 - Rehab Areas\Q4115-7-6-2 Debris RC Layouts.dw



#### LEGEND

DESIGN CENTRELINE EXISTING TRACK TRACK EDGE BUND CUT EXTENTS FILL EXTENTS PROPOSED TRACK BUND FACE BUND TOP CUT BATTER FILL BATTER

CATCH FENCE FILL AREA

# patersons. Land Professionals

QUEENSTOWN 1092 Frankton Road Frankton Queenstown 9300

**T** +64 (3) 441 4715 E queens

© COPYRIGHT. This drawing, content and design remains the property of Paterson Pitts Limited Partnership and may not be reproduced in part or full or altered without the written permission of Paterson Pitts Limited Partnership. This drawing and its content shall only be used for the purpose for which it is intended. No liability shall be accepted by Paterson Pitts Limited Partnership for its unauthorised use.

Client & Location:

SKYLINE ENTERPRISES LIMITED QLDC BEN LOMOND **RECREATION RESERVE** 

Purpose & Drawing Title:

REAVERS DEBRIS REMOVAL

ACCESS LAYOUT DETAIL SHEET 2 OF 4

### FOR CONSTRUCTION

| Surveyed by: | AWJ         | Original Size: | Scale:                |            |
|--------------|-------------|----------------|-----------------------|------------|
| Designed by: | SAM         |                |                       | 1.500      |
| Drawn by:    | SAM         | A3             | 1:500<br>DO NOT SCALE |            |
| Checked by:  | SAM         | 1 / 10         |                       |            |
| Approved by: |             |                |                       |            |
| Job No:      | Drawing No: | Sheet No:      | Revision No:          | Date:      |
| Q4115        | 7-6-2       | 303            | Н                     | 09/08/2024 |

Filename: C:112dS\data\QTSVR01\Q4115 - Skyline Queenstown Redevelopment\_208\5 - Drawings\1 - DWG\04 - Rehab Areas\Q4115-7-6-2 Debris RC Layouts.dwg