Council Report Te Rīpoata Kaunihera ā-rohe

A unique place. An inspiring future. He Wāhi Tūhāhā. He Āmua Whakaohooho.



#### **Community & Services Committee**

3 April 2025

#### Report for Agenda Item | Rīpoata moto e Rāraki take [1]

**Department: Community Services** 

Title | Taitara: Jardine Park Development Plan

Purpose of the Report | Te Take mo te Puroko

The purpose of this report is to consider the Jardine Park Development Plan for adoption.

Recommendation | Kā Tūtohuka

That the Community & Services Committee:

- 1. Note the contents of this report, and;
- 2. Adopt the Jardine Park Development Plan.

**Prepared by:** 

3 March 2025



Name: Christine Skipworth Title: Acting Parks and Open Spaces Manager

**Reviewed and Authorised by:** 

Name: Kenneth Bailey Title: General Manager Community Services 13 March 2025





#### Context | Horopaki

- 1. The Jardine Park Development Plan, **ATTACHMENT A** is a high-level design concept that will guide the development of the reserve. The plan captures the vision and objectives of the community to create a space that is well designed, multi-purpose, accessible, meets the needs of multiple users, and enhances natural, ecological and cultural values.
- 2. Jardine Park is a Community Park approximately 29 hectares in size, located in Kelvin Heights, Queenstown on the shores of Lake Whakatipu. It is a popular reserve with many opportunities for recreational users. The park currently offers a range of facilities including croquet greens, a clubhouse, toilets, tennis courts, a playground and flying fox, an informal sports field with rugby posts, a disc golf course, biking and walking trails, a community orchard, and the Jean Malpas Community Nursery.
- 3. Beca Group Limited were appointed to provide landscape and urban design services and prepare the Jardine Park Development Plan on behalf of Queenstown Lakes District Council (QLDC).
- 4. Aukaha and Te Ao Marama provided input on behalf of local Iwi.
- 5. Stakeholder consultation included meetings with the Kelvin Heights Community Association (KPCA), and other key community groups, such as the Jean Malpas Nursery and the Kelvin Heights Croquet Club between January and March 2024. The results were used to inform a design scope. This, combined with a site analysis and opportunities and constraints analysis, informed the draft plan.
- 6. Two drafts were created, demonstrating a more developed and a less developed scenario. These were shared at a drop-in session at the Kelvin Heights Croquet Club on 11 May 2024. Local residents and stakeholder groups were invited to provide feedback on both plans. The feedback was consolidated into a single draft plan for wider public engagement.
- 7. The draft plan was shared for public feedback for four weeks closing 30 September 2024. It was shared through an online survey on QLDC's Let's Talk project page, social media posts, a media release, posters and screens at QLDC venues, a Lakes Weekly Bulletin snippet, direct emails to stakeholders and on-site signage. Two on-site drop-in sessions were held at the Kelvin Heights Croquet Club. The public feedback was analysed and incorporated into the final plan.

#### Analysis and Advice | Tatāritaka me kā Tohutohu

- 8. The purpose of the development plan is to provide a clear and cohesive vision for the entire park. It incorporates work carried out over the past decade, including previous community engagement and designs.
- 9. The key aspirations of the development plan are to:
  - Retain and enhance the open and rural character of the park;



- Ensure there is a range of passive and active community recreation facilities for people of all ages and abilities;
- Increase biodiversity within the park through native restoration and regeneration plantings;
- Provide educational and learning opportunities within the park, including connections with the Jean Malpas Nursery, community orchard, and Welcome Forest;
- Provide family focused areas that promote play and opportunities for community gathering and connection.
- 10. Overall, a range of public feedback was received, 28 in support, 20 opposed and 16 neutral. The supporting submissions liked that the proposed design takes a light-handed approach and focuses on enhancing amenities to support the park's existing uses. A summary of the public feedback received for Jardine Park is included as **ATTACHMENT B**.
- 11. The main themes and ideas that emerged from the public feedback were:
  - Café/ Hub Responses were mixed. Opposition was primarily due to concern about commercialisation and adding built form into an open space.
  - Disc golf Strong support for the existing disc golf course in the park and expansion.
  - Toilets Strong support for upgrading the toilets.
  - Planting Responses were generally supportive. Specific requests included a fire break, low flammability species and more large specimen species and variety, particularly natives.
  - Car park Responses were mixed, both in support of adding more parks and opposed due to concerns it would overly formalise the open space character of the park and drive higher visitation by cars.
  - Swing concept Responses were predominantly opposed to any built form, such as a swing, at the top of a high point obstructing the skyline.
  - Pathways/Trails Responses showed a strong preference to retain the mown grass trails, especially in the open space and for new perimeter trails to not displace walkers.
- 12. The feedback was used to refine the final plan, which included changing the swing concept to a viewpoint, adding tree species to the plant palette, identifying a 10m firebreak from adjoining properties and clarifying that the majority of the park will be left as undeveloped open space.
- 13. The car park has remained in the plan due to the need to connect to the Jean Malpas Nursery, manage drainage and manage potential future parking demand from local residential growth.
- 14. The 'hub' has also remained within the plan. A facility might not be needed for many years, but the plan has considered the most appropriate place for it when it is. Doing this means other additional infrastructure can't be established in an informal manner in this location.
- 15. This report identifies and assesses the following reasonably practicable options for assessing the matter as required by section 77 of the Local Government Act 2002.



16. **Option 1** Adopt the Jardine Park Development Plan.

#### Advantages:

- The Development Plan will set out an agreed vision for the development, enhancement, preservation and use of Jardine Park.
- The Development Plan will provide a clear direction for future decisions on development and upgrades to Jardine Park.
- The Development Plan will allow for funding to be sought through the Long Term Plan (LTP) and by the community.
- The community's expectation that a finalised Development Plan for Jardine Park will be met.

#### Disadvantages:

- Some of the proposed changes may not be supported by all members of the community.
- Some of the recreation amenities proposed in the plan may not be able to be funded in the short or medium term, which may disappoint or frustrate the community.
- 17. **Option 2** Do not adopt the Jardine Park Development Plan (do nothing).

#### Advantages:

- Future development will be limited which will be supported by some people.
- Funding for implementation of the development plan will not be required.

#### Disadvantages:

- The lack of a cohesive plan for the site will mean reserve facilities and amenities, or community-led recreation initiatives for facilities and services, may progress in an ad hoc unplanned nature that does not optimise the values and use of the reserve.
- The opportunity to improve and define activities within Jardine Park will not be realised, while demand for quality open space and recreation opportunities will continue to increase with future growth and development in the district.
- 18. This report recommends Option 1 for addressing the matter because the Jardine Park Development Plan provides Council and the community with a clear and cohesive spatial plan that upholds the community's vision and values for the reserve. This will provide the best



opportunity to use the recreation space optimally to meet the community's needs and will contribute to the overall quality of life in the district.

#### Consultation Process | Hātepe Matapaki

#### Significance and Engagement | Te Whakamahi I kā Whakaaro Hiraka

- 19. This matter is of medium significance, as determined by reference to the Council's Significance and Engagement Policy 2024 because it involves a high level of demonstrated community interest.
- 20. The persons who are affected by or interested in this matter are the residents/ratepayers of the Queenstown Lakes District community, Iwi, KPCA members, community and sports groups, adjoining property owners and visitors to and users of Jardine Park.
- 21. Council consulted with the public over a one-month period. 64 responses were received through the online survey on Let's Talk, as well as several additional written submissions. This feedback informed the final Development Plan.

#### Māori Consultation | Iwi Rūnaka

22. The Council has undertaken consultation with Kāi Tahu representatives, Aukaha and Te Ao Marama, prior to drafting the Development Plan and received feedback on the final plan.

#### Risk and Mitigations | Kā Raru Tūpono me kā Whakamaurutaka

- 23. This matter relates to the Community & Wellbeing risk category. It is associated with RISK10005 Ineffective planning for community services or facilities within the QLDC Risk Register. This risk has been assessed as having a high residual risk rating.
- 24. The approval of the recommended option will allow Council to avoid the risk. This will be achieved by adopting the Jardine Park Development Plan which will allow for quality informed decisionmaking when upgrading the reserve to better plan for and manage this community asset.

#### Financial Implications | Kā Riteka ā-Pūtea

- 25. There are no financial implications for approving the Jardine Park Development Plan.
- 26. There is no specific funding in the Annual Plan or Long Term Plan to implement the Jardine Park Development Plan. However, some elements of the plan may be funded from within existing Long Term Plan budgets such as signage or playground renewals. Other elements may be carried out by community groups such as planting or wilding removal.
- 27. Elements of the development plan could be funded in the future by community groups, associations or trusts, or through future QLDC Annual and Long Term Plans.



Council Effects and Views | Kā Whakaaweawe me kā Tirohaka a te Kaunihera

28. The following Council policies, strategies and bylaws were considered:

- Reference alignment with and consideration of the principles of the Vision Beyond 2050: Our Vision and Mission QLDC
- The Reserves Act 1977
- Local Government Act 2002
- Parks and Open Spaces Strategy 2021
- Kelvin Heights Reserve Management Plan 1990
- Kelvin Heights Network Plan 2006
- QLDC Future Parks and Reserves Provision Plan
- The QLDC Disability Policy 2018
- QLDC Tree Policy 2024.

29. The recommended option is consistent with the principles set out in the named policies.

30. This matter is not included in the Long Term Plan/Annual Plan and will not have any impact on it.

Local Government Act 2002 Purpose Provisions | Te Whakatureture 2002 o te Kāwanataka ā-Kīaka

31. Section 10 of the Local Government Act 2002 states the purpose of local government is (a) to enable democratic local decision-making and action by, and on behalf of, communities; and (b) to promote the social, economic, environmental, and cultural well-being of communities in the present and for the future. The Development Plan will create a long-term vision for the upgrade of Jardine Park and help meet the current and future needs of the community for good-quality infrastructure and public services.

32. The recommended option:

- Can be implemented through current funding under the Long Term Plan and Annual Plan;
- Is consistent with the Council's plans and policies; and
- Would not significantly alter the intended level of service provision for any significant activity undertaken by or on behalf of the Council or transfer the ownership or control of a strategic asset to or from the Council.

#### Attachments | Kā Tāpirihaka

А	Jardine Park Development Plan 2025
В	Jardine Park Development Plan Community Feedback

### **Attachment A: Jardine Park Development Plan 2025**

# JARDINE PARK CONCEPT DEVELOPMENT PLAN

March 2025







#### **Revision History**

#### Project Number: 4672020

Revision	Prepared By	Description	Date
А	Jesse Byrne	DRAFT	2.02.2024
В	Jesse Byrne	DRAFT	14.03.2024
С	Jesse Byrne	DRAFT	30.05.2024
D	Jesse Byrne	FOR PUBLIC CONSULTATION	23.08.2024
E	Jesse Byrne	FINAL	4.03.2025

#### Document Acceptance

Action	Name	Signed	Date
Prepared by	Jesse Byrne / Rory Kirkwood	H.	4.03.2025
Reviewed by	Jesse Byrne	the.	4.03.2025
Approved by	Jeremy Cooke	Allel	4.03.2025

on behalf of Beca Ltd.

#### This document should be printed double sided at A3.

Images in this document: Unless otherwise noted, drawings, illustrations, photos and other images have been provided directly by Beca. In all other instances, best efforts have been made to reference the image to its original source.

© Beca 2024 (unless Beca has expressly agreed otherwise with the Client in writing). This report has been prepared by Beca on the specific instructions of our Client. It is solely for our Client's use for the purpose for which it is intended in accordance with the agreed scope of work. Any use or reliance by any person contrary to the above, to which Beca has not given its prior written consent, is at that person's own risk.

## CONTENTS

1.0	INTRODUCTION Site Context Site Analysis Site Photos
2.0	<b>DEVELOPMENT PLANS</b> Overview Concept Plan Circulation Key Landscape Elements Cultural Integration

4

7

12



Softscape



### 1.1 SITE CONTEXT

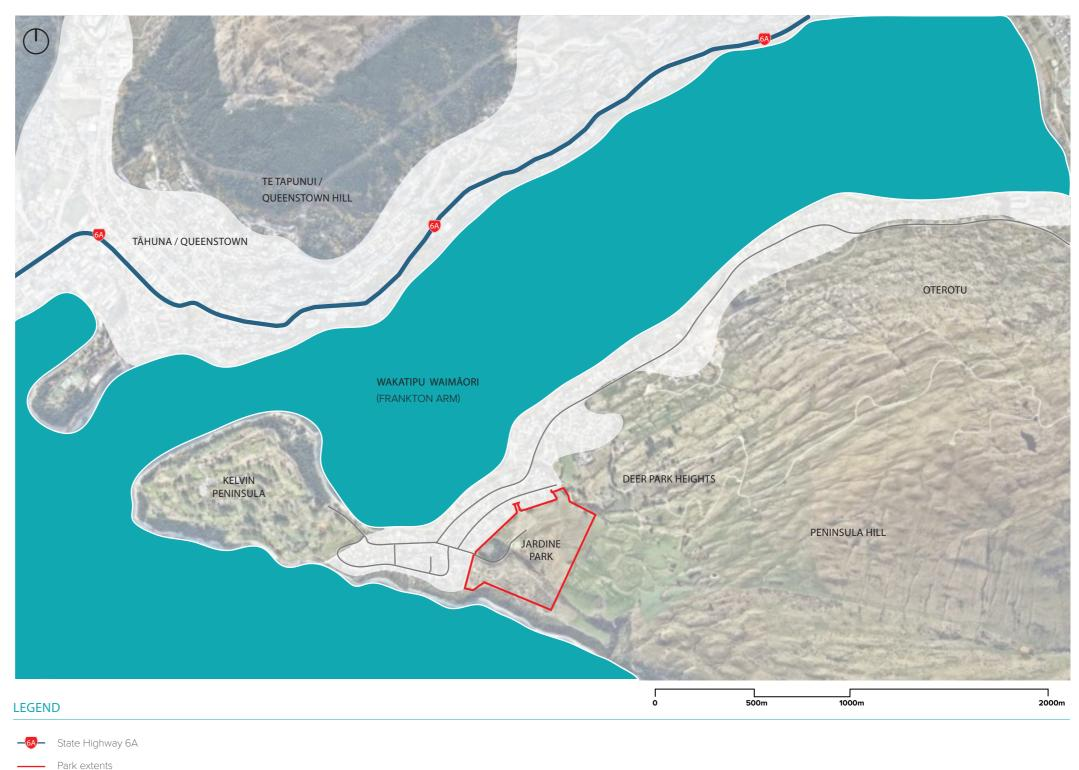
Jardine Park is located in the Queenstown suburb of Kelvin Heights on the shores of Lake Wakatipu, in the heart of the Central Otago Lakes district.

The Wakatipu basin was formed from a series of glacial advances over the last two million years which carved deep valleys into the surrounding mountains and created the lakes and rivers seen today. Cecil Peak, Walter Peak, Ben Lomond, Coronet Peak and the Remarkables Range make up some of the mountain ranges that surround the basin.

The park itself sits at the base of Peninsula Hill and is elevated above the lake and the neighbouring residential properties. Its topography is varied and is characterised by low rolling hills and generally climbs from the southwest to the northeast corner, with some steeper changes in grade in the centre of the park. Existing vegetation on site is predominantly highly modified open grass areas or scrub land with a mixture of wilding pine and exotic specimen tree plantings. Species include Pine, Birch, Eucalyptus and Douglas Fir. More recently a 'Welcome Forest' has been planted to the southern end of the park, consisting of mainly Rata and Beech species. The weed species of note on site is Broom.

The park area is 29ha. in size and contains active and passive recreation facilities for local and wider community users. Data suggests it's frequently used for active recreation, running, and cycling in particular.

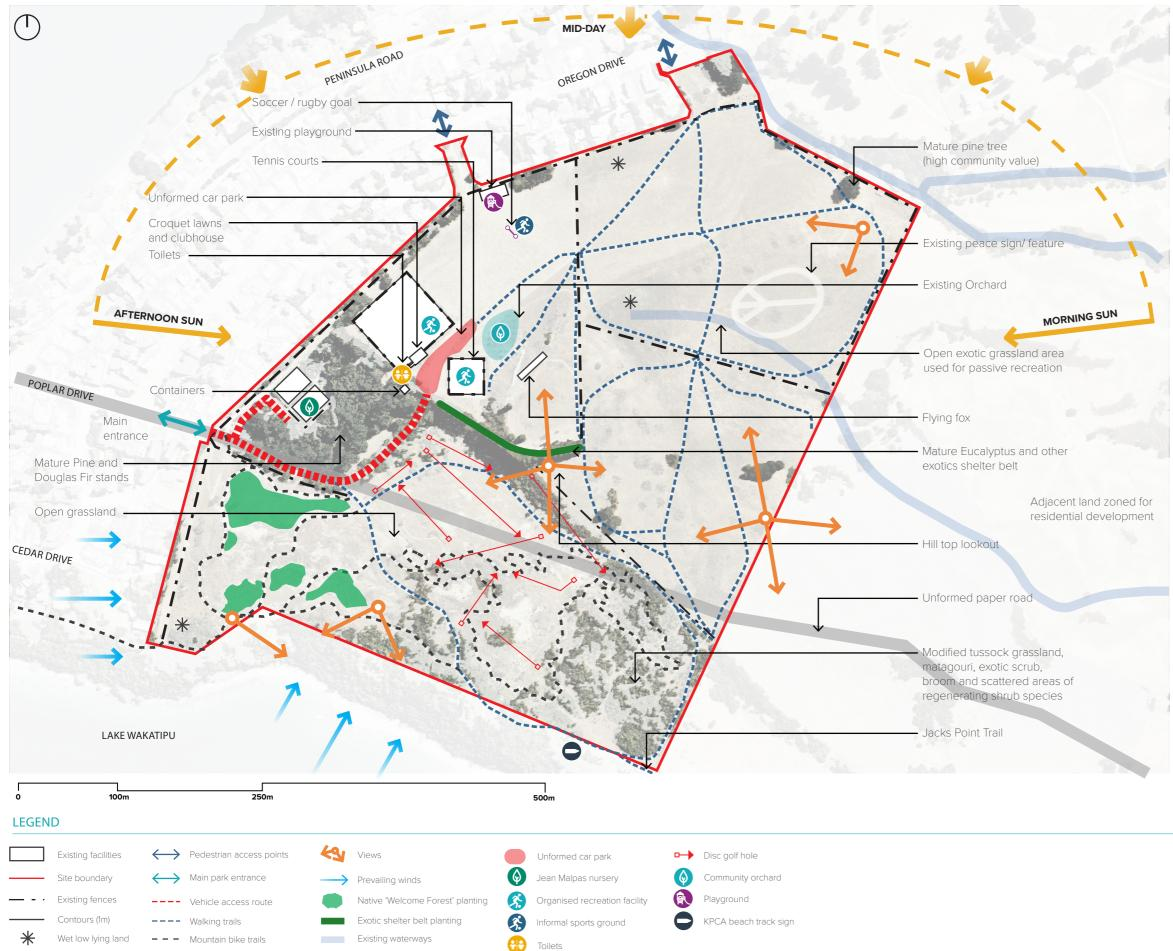
The park is accessed by Poplar Drive with secondary pedestrian entrances on Oregon Drive. Facilities within the park include; Croquet greens, a clubhouse and toilets, an informal gravel car park, tennis courts, a playground and flying fox, informal rugby/soccer pitch, disc golf course, mountain bike and walking trails, a community orchard and the Jean Malpas Community Nursery. Majority of the park's walking trails are informal and are made up of grass or gravel.





Lake

### 1.2 SITE ANALYSIS



#### ISSUES / CONSTRAINTS:

- Exposed site open to strong winds
- Dry site with poor soil condition
- Existing stands of exotic wilding species at the nursery
- Low value exotic trees scattered throughout the park
- Unsealed vehicle access route and informal parking areas
- Proximity of tennis courts to croquet building limits parking possibilities
- Dated toilet and playground facilities

#### **OPPORTUNITIES:**

- Unmatched views to surrounding landscapes including Lake Wakatipu, Queenstown Hill, Cecil Peak and the Remarkables mountain ranges
- Undulating topography with intermittent flat areas provide opportunity to create areas of interest and a range of different recreation typologies
- Expansive open grassland areas provide an opportunity to establish restoration plantings to the northern end of the site without limiting open space recreation possibilities
- Wet low lying areas provide opportunity to introduce riparian planting margins adding to the diversity of planting within the park
- Neighbouring land use changes to the east provide an opportunity for future connections and new park facilities along this boundary
- Opportunity for walks and facilitating a connection to nature through play or observation. Take users on a "hikoi" or journey through the area, an opportunity to work with mana whenua to tell pūrakau/ stories of the area
- Consider the original habitat throughout the design process, utilising the peaceful, natural energy of the area to encourage development that enhances this experience
- A place for people to come and whakawātea/unwind and release

### 1.3 SITE PHOTOS



Figure 1 - Welcome Forest signage at park entrance gate



Figure 2 - Recently constructed walking trail and native forest planting



Figure 4 - View of the Remarkables from a sheltered area along the western boundary



Figure 3 - Gravel access road and exotic avenue planting



Figure 5 - Existing playground on the western boundary



Figure 6 - View of Cecil Peak from the walking tack on the eastern boundary



Figure 10 - View looking towards Queenstown with the park's tennis courts, informal parking area and the croquet club in the foreground










Figure 11 - Flying fox looking towards Frankton



Figure 9 - View of Lake Wakatipu looking towards Walter Peak with the recently constructed mountain bike trails and disc golf course in the foreground

Figure 8 - View of the park's open space, Deer Park Heights and the Remarkables mountain range. (Park boundary illustrated with dashed line)



 $\it Figure~12~$  - View looking towards Jack's Point over Lake Wakatipu and the steep vegetated escarpments

### 2.1 OVERVIEW

The purpose of a development plan is to provide a strategic framework for the management, enhancement, and utilisation of parks and reserves within the Queenstown Lakes District Council (QLDC) area.

#### **OVERARCHING STRATEGIES**

Jardine Park has two overarching strategies that create a foundation for the development of QLDC reserves. The QLDC 'Parks and Open Spaces Strategy' (2021) document provides guidelines which will ensure the protections and enhancement of the existing QLDC reserve network and future expansion of the network to continue to meet the districts population growth and increased visitor numbers. Jardine Park is classified as a 'Community Park' within this document, which remains an accurate classification.

"A community park is an area of open space on flat or undulating land that provides a variety of informal recreation experiences for residents across a neighbourhood / suburb. They are often well known by the wider community, are primarily used for the community for informal recreation, social, cultural and leisure activities and can have other complementary values, such as landscape amenity and playgrounds. These parks have a high standard of provision and often have the most multi-use potential. Community parks should be located in a central, prominent position within a suburb / neighbourhood and have good transport and cycling/walking access."

The QLDC 'Kelvin Heights Reserve Management Plan' (1990) document, prepared under the Reserves Management Act of 1977 details policies and objectives specific to Jardine Park along with concept proposals, which have been considered in the development of this document. The objectives are as follows:

- To provide Kelvin Heights Reserve as an area for passive and active recreation pursuits and in a manner which will optimise the community and public benefit from the area
- To protect and enhance the lakeside and rural character of the Kelvin Heights Reserve
- To promote retention of open space at the Kelvin Heights Reserve
- ٠ To promote suitable access in a manner which does not detract from the reserve and character of the surrounding areas

#### **DESIGN VISION**

Jardine Park is a well used community park that sits within one of the most picturesque settings in New Zealand, surrounded by expansive water and mountainous terrain.

The purpose of this document is to provide a clear vision for the park that builds upon the work carried out over the past decade, which includes community engagement and previous designs which were in response to the felling of existing exotic wilding tree stands. The vision will be rolled out in a staged approach as demand requires.

#### The concept design aims to;

- Retain and enhance the open and rural character of the park
- Create a community park that has a range of passive and active recreation facilities for people of all ages and abilities
- Provide educational and resilience learning opportunities within the park, including connections with the Jean Malpas nursery, the community orchard and the park's improved biodiversity network
- Provide family focused areas that promote natural play, provide opportunities for learning and gatherings
- Provide legible access routes and trails within the park that promote universal access and a shared space environment, connecting into the wider network
- Promote a sense of arrival with gateway planting, parking and gathering facilities and clear wayfinding
- Increase biodiversity within the park with native restoration and regeneration plantings
- Connect the park to the wider landscape by celebrating existing view shafts
- Provide opportunities for cultural integration of Kāi Tahu values into the spatial layout and materials of the park


#### **KĀI TAHU VALUES**

The following values have been identified as relevant to Jardine Park

- Whanaukataka Community & whanau connections or relationships
- Manaakitaka Hospitality
- Tikaka Appropriate action
- Rakatirataka Leadership
- Kaitiakitaka Stewardship
- Mauri Life force or principle
- Haere whakamua Future focused

#### Related values include

- Whakapapa Genealogy or lineage
- Ara Tawhito Traditional rails & networks
- Ōraka Traditional place of rest
- Mātauraka Knowledge
- Maumaharataka The act of remembering
- Taiao - The natural world
- Ka hua o te tau - Seasonality
- Mahika Kai Gathering or harvesting resources or food
- Wai Māori + Wai Ora Fresh water or 'living water'



### 2.2 CONCEPT PLAN

#### LEGEND

- Access route with amenity planting to park entrance and successional avenue tree planting
   Existing Welcome Forest retained
- 3 Expansion of existing orchard
- (4) Nursery improvements area with feature reference garden, timber shelter structure and rock gardens
- 5 Hub e.g. community, education, clubs, café, toilets
- 6 Retain open space for field sports (opportunity to upgrade surface in future s
- (opportunity to upgrade surface in future stages)
   Replace existing playground before equipment reaches end of life Include additional shelter and shade trees
- 8 Natural playground with shelter (Primary)
- 9 Natural playground (Secondary)

(10) Feature viewing point

- (11) Wetland area with native riparian planting (wet and dry species)
- (12) Beginner bike area with rollers (target age 5-8)
- (13) Expansion of mountain bike trails
- Dirt jump trail (target age 14+)
- Vehicle access
- Main trail width 2m -2.5m
- ===' Existing gravel trails
- Secondary grass trails
- Car park permeable surface
- Congregation point may include bench seating / dog litter bin
- C Look out point with bench seating
- Restoration planting to match existing 'Welcome Forest' planting
- New native grassland and low growing shrub species
- Open rural landscape retained with space for passive recreation
- Deciduous specimen trees to provide seasonal interest within the park
   Existing vegetation to be retained
- Picnic area (tables, hard surfacing, BBQ and shelter)
- Cycle stands (with charging, tool and pump station)
- Existing disk golf tee (subject to reconfiguration)
- Existing toilets upgraded when asset reaches end of life
- Existing built infrastructure
- K Existing view shafts to be retained



Figure 13 - SCALE: 1:3000 AT A3

### 2.3 CIRCULATION

#### LEGEND

_	Vehicle access
-	Car park
	Main trail
$\leftrightarrow$	Existing gravel trails
	Secondary grass trails
	Expanded mountain bike trails
	Arrival space - Central location, sheltered with views out to lake
	Nursery & educational garden
	Family Play - Open space, picnic area, natural playground
	Youth play - Jump trails, flying fox, viewing point
	Active recreation - Organised sports, croquet, tennis, rugby / soccer
	Active recreation - Mountain biking and walking trails, Disk golf course
	Open space - Passive recreation and meadow grasses
	Welcome forest
	Wetland and ecological restoration planting

The proposal aims to formalise the walking and cycling network by providing a clear hierarchy with the introduction of a primary and secondary pathway system. The existing trails constructed to the southern half of the park will remain.

The park is split up into a number of different amenity spaces that contain specific facilities or recreation typologies. Large areas of open grassland will be retained with small pockets of planted woodland and specimen shade trees being introduced to the northern parts of the park, this will create interest and more intimate use of the open space network. This area to the north of the park is largely for passive recreation for all ages, where the area to the south is focused on families and younger children. Pockets of play have been introduced along the boundaries where existing or proposed housing is planned, which will allow more direct access to play for locals and create areas of interest for families walking on the primary pathway.

A new car park is proposed within the centre of the park which will contain a loop access route for ease of turning and contain shade tree and amenity planting to create an arrival experience. The car park will connect to the nursery, the existing toilet block, the organised active recreation space and the open space with the main family picnic area and playground, which will have an accessible path connection.

The organised active recreation area will retain the current layout with a small car park and congregation area introduced. This will include seating, shelter, BBQ and a picnic area.

There is an opportunity to expand the welcome forest to the eastern edge of the park and create a small ecological island that provides a predator free environment with a focus on regenerating natural ecological patterns and systems.

The existing perimeter fence will remain to the park boundary and new QLDC standard bollards will be installed within the park to guide pedestrian and vehicular movements. Where required existing boundary fencing will be replaced.

Existing memorial elements within the park will be retained in their current location.



Figure 14 - SCALE: 1:3000 AT A3

### 2.4 KEY LANDSCAPE ELEMENTS



#### ARRIVAL SPACE & COMMUNITY HUB

- Proposed 40 space car park located centrally within the park
- Access route and permeable surfacing to the parking bays
- Street trees will provide shade for vehicles in the summer months
- Car park designed to accommodate future growth, including connection to adjacent and wider park facilities
- Opportunity identified for a hub adjacent to the arrival car park, which could house community, education, clubs, café, toilets at a future stages
- Provide opportunities for cultural integration of Kāi Tahu values into the arrivals space





#### **PICNIC AREA**

- A picnic area located next to main play area
- Access to car park
- Shelter structures opportunity to have cultural narrative incorporated
- Picnic tables and seating
- Opportunity for mana whenua interpretation panels to tell pūrakau/stories of the area and integrate Kāi Tahu values into the space

#### NATURAL PLAYGROUND

- The 'Main' play area is planned for the south half of the park which will have connections to the main car park and arrival area
- Playground equipment for mixed ages and abilities
- Natural materials proposed
- Congregation areas and accessible routes to connect play areas
- Street furniture will include seating, drinking fountain, and shelter structures
- Specimen tree planting will create shade spots in key areas as well as add some verticality to the space
- Pockets of native grasses and shrubs will add to the sense of play and break up the various play areas proposed
- Provide opportunities cultural integration into the spatial layout of the playground and its elements



#### SIGNAGE & WAYFINDING

- Signage at transition points throughout the site
- Legible wayfinding elements guiding visitors around the site
- Constructed using natural materials
- Opportunity for cultural integration onto signage & wayfinding elements. Such as post or information panel inlay

### 2.5 CULTURAL INTEGRATION







#### WHANAUKATAKA COMMUNITY AND WHĀNAU CONNECTIONS AND RELATIONSHIPS

- Outdoor amenity and gathering space for the community, accessible to all ages and abilities
- Open space for passive recreation and area for field sports ۲
- Natural playgrounds for children and families
- Picnic area with BBQ and shelter
- ٠ Space for a future community hub, including café, toilets, and street furniture
- Creation of a sense of place and connectedness for the community
- Consideration for all users to the park including nearby residents, passive recreation users, wider community, etc.

#### TAIAO + MĀTAURAKA **NATIVE REVEGETATION + EDUCATION**

- Enhance the interface and biodiversity around the wetland area with native riparian planting
- Replacement of exotic wilding and scrub species over time with restoration plantings
- Plant deciduous specimen trees to provide seasonal interest within the park
- Retain the existing 'Welcome Forest' and replicate in other areas

#### WHAKAPAPA **GENEALOGY OR LINEAGE**

- Acknowledgment and respectful celebration of surrounding wāhi tupuna and their importance as part of whakapapa and oral history
- Create a strong cultural and community identity, reflecting the four core values of mana whenua, including Mana, Whakapapa, Mauri and Tapu
- Reflect Kāi Tahu values in the natural environment and educating other community members about Kāi Tahu values and associations with the landscape
- Spatial design connecting people to the surrounding landmarks, design of new elements and/or interpretation installations
- Provide a sense of place and identity
- Explore te reo Māori naming
- Star gazing sites



Image: Aukaha

#### ARA ENTRIES, PATHWAYS, INTERFACE TO **NEIGHBOURING PROPERTIES**

- Provide a 'gateway' entrance and enhance existing entry points into the park
- Connectivity in, out, and throughout the site and consideration of all pathways and access
- Connection to the existing and future neighbouring residential areas
- Connections to traditional routes should be made through structural/spatial design. This may be through visual links or physical connections
  - Designated parking areas for easy access to facilities

### 3.1 SOFTSCAPE

#### PLANTING PHILOSOPHY

The overall landscape planting strategy aims to reinstate and enhance the underlying landscape patterns and process of the site, by restoring displaced and lost native plant populations in strategically placed clusters throughout the site. Open areas of grassland will remain and provide sheltered areas for passive and organised recreation.

The design aims to provide;

- An arrival experience that provides seasonal interest using a mix of deciduous trees and amenity planting
- Forest habitat creation that enhances sense of place and improves recreational user experience by creating areas of interest and changing landscape patterns within the park
- ۲ Species that support indigenous biodiversity and ecology and complement existing naturalness of the site
- Consideration of safety by promoting passive surveillance through low planting around car park, access roads and family area. Crime prevention Through Environmental Design (CPTED)
- Shade trees that break up the open space network without limiting views to surrounding landscapes or opportunities for passive recreation uses
- Open grassland areas that contain a mix of mown and meadow grasses
- Enhancement of the wet low lying area to the centre of ۲ the park with native riparian planting that thrive in wet/dry conditions
- An environmentally passive park
- ۲ A low flammability plant palette that reduces fire risk
- ٠ Avoid deciduous trees next to sports fields, tennis and croquet lawns to reduce ongoing maintenance

#### **VEGETATION REMOVAL & MANAGEMENT**

There are a number of areas of existing vegetation highlighted for removal as part of this concept development plan, these include;

- Stands of wilding Pines and Douglas Fir at the nursery
- Scrub-land area to the southwest of the site

Approval for which have been previously granted by QLDC and will include native restoration replacement plantings.

TREES ( — Exotic species)



Aristotelia serrata Wineberry



Cordyline australis Ti Kouka, Cabbage Tree





Coprosma sp. mix



Griselinia littoralis Kapuka, NZ Broadleaf



Hoheria sp. Lancebark





Hebe salicifolia Koromiko





Pittosporum tenuifolium Black matipo



**Plagianthus** regius Manatu, Ribbonwood



Podocarpus laetus Totara



Prumnopitys taxifolia Matai

Dacrycarpus dacrydioides Kahikatea




Fucospora sp. Mountain & Red Beech



Oleria sp. varies



Pseudopanax sp. Lancewood





### Attachment B: Jardine Park Development Plan Community Feedback

Jardine Park		30 September 2024	Survey Respo	onse	
Your name	Do you support the overall concept of the draft development plan for Jardine Park?	What do you think we got right?	What do you think we got wrong or is missing?	Share your ideas for how we can improve the current plan for your community	Do you have any further comments?
Alexa Connor Clifford	Yes	The frisbee course To integrate natives in this area and to support the extension of the disc golf course	Needs to be 18 holes NA	To have a multi purpose park for frisbee golfers, cyclists/walkers and nature enthusiasts. I am bias in that I would like to see the frisbee golf course extended more than anything but we must not ignore the importance of regenerating a safe space for native plants.	No
		Welcoming Forest Retention of Existing disc golf course	Based on growth numbers in Queenstown we believe the opportunity to enhance or grow Disc Golfs footprint will help achieve the	We suggest rather than simply retention of the disc golf course, work can be done to enhance the integration of the disc golf course within the	No
Arne	Yes	Extending Natives planting Intergration of Te Ao Maori	desired outcomes of the development and help disc golf find a home in the district	park redevelopment better	
Melissa	Yes	Maintaining the existing park in all areas.	As Jardine is called the unofficial dog park of Queenstown, would be great to have accessible water for the dogs through all seasons including winter. Possibly one at the top of the hill too by the bench. Dog bins for poop bags.		
Naoko Lamon Chris Leonard		The further enhancement of the natural / nature elements of the parkthe sense of space with amazing views amongst majestic mountains and vast lake	Fenced dog parks (separate area for large & small dogs if possible) please Anything that detracts from the above commentspreserving the natural landscape without the inclusion of man-made structuresby all means plant traives but don't build any further facilitiesless is more	Planting of more native trees through out the park whilst preserving the grasslands	Our dogs love to chase rabbitswhilst I know they are a pest any eradication programme should be limited to traps no
Hemi Te Awhi	Yes	The inclusion of alternate recreation activities, such as the disc golf course. A fantastic facility for all ages and abilities. I can't wait until the final 9 holes is developed to finish this awesome activity.	means plant neuros put con tipuno any lutrice lacineosloss la mole		
michael yu	Neutral	adding more trees is great the area needs it and keeping the disc golf course is a must as it provides fun for all ages and ability levels !	the red/orange swing set in the picture does not suit the area and should be done in a style more like the natural playground if it is to be added to the area.	the disc golf course should be completed to a full 18 holes as it will help to make unused and over grown areas get more foot traffic and tidy up the area :)	
Henrietta Ford	r Yes		We really like to see an enhancement of the current disc golf course.		
Kyle barringer	Yes	Retaining the disc golf course, natural playgrounds, bike tracks community hub Jardine Park is a community park designed for the local community. The upgraded playgrounds sound like a great	Community hub building location on current disc golf holes	Allow for the DiscGolf course to enhance. Family friendly small DiscGolf area. Clare shrubs and replant trees down the back side . Allow Queenstown DiscGolf club to have club rooms in the community hub	I think the development is great for the Kelvin heights community and general public that visit the area
Deb Knudson	No	Jadone Park is a community park designed for the local community. The upgraded playgrounds sound like a great idea as loads of kids and grandchildren visiting in our neighbourhood.	engaged Baca to produce this plan when this upgrade is frivolous and not required? Stop wasting ratepayers money! There are so many other higher needs and roading infrastructure needs that QLDC need to address before any nice to have projects like this. We do not	Don't encourage cars or parking or sealed roads. This is a community park and the community walk or bike in. We like our simple, natural and rural park and do not want to change it. We do not want campers coming in to stay and added crime that bringing in a lot of people will attract. Stop wasting our ratepayers money and leave the park as it is . Fine to upgrade the playgrounds as they need it .	
Gillian Sim	Yes	To be fair the concept plan is not a lot different to what we have now. A few potential additions have been suggested but in general the plan is status quo.	I believe the croquet club and green should be modified to incorporate a bowling club and green as it is currently underutilized. With potential membership from Hanley's, Jacks Point, Kevin peninsula and Frankton having easy access it would be a popular community asset and not hand to modify from existing structures. Unfortunately for walkers there is no area where it is free from unleashed dogs in this park. I frequently see see dogs rushing at children and adults who are free to roam but not controlled by owners. It is a huge safety concern and an accident walting to happen as the park becomes more popular. Please plan for areas where dogs can be leash free but also areas where they cannot be for walking and playing safety.	I believe the croquet club and green should be modified to incorporate a bowling club and green as it is currently underutilized. With potential membership from Hanley's, Jacks Point, Kelvin peninsula and Frankton having easy access it would be a popular community asset and not hard to modify from existing structures. Unfortunately for walkers there is no area where it is free from unleashed dogs in this park. If requently see see dogs rushing at children and adults who are free to roam but not controlled by owners. It is a huge safety concern and an accident waiting to happen as the park becomes more popular. Please plan for areas where dogs can be leash free but also areas where they cannot be for walking and playing safely.	
Stephen Counsell	No	nothing at all	The need to "develop" the park is wrong from the start. There is very little, if any, almost flat, passive open space in the Wakatipu region that is informal. " the access road is better left unsealed - it feels wilder as soon as you enter the gates " There should be NO formalized walking tracks (eg. The large Loop track on the plan) that have a graveled surface - leave it as a paddock with a few mowed paths as it has been for many years - it allows one to feel free to wander wherever. Ilke being able to feel the grass under bare feet. " NO cafel Absolutely no more buildings for any purpose should be built on this land. Ever There are numerous else in Queenstown. PLEASE PLEASE DONT do this. Council should not build nor trun cafes in my opinion. Nor should a private individual or company be allowed to operate any business on this land. There should be no commercial business on this land ever. The thorgon Dr entrance where it is now. The flying fox destroys the feeling of wildness when standing in the paddock looking at the Remarkables. How planners allowed this to interrupt the skyline. Don't wore thus the situat in the removed to below that skyline." 10 Don't sait the car park. Again it removes any semblance of being in a slightly wild ervironment.	The proposed plan should be abandoned.	I think you're missing the point of this open space. Your plan states: The QLDC Keivin Heights Reserve Management Plan' (1990) document, prepared under the Reserves Management Act of 1977 details policies and objectives specific to Jaciano Park along with concept proposals, which are now outdated." Who has decided the original plant is outdated and what is meant by this exactly? I don't think we should be changing the original aims. Three of the stated aims of that original document are stated as: "To protect and enhance the lakeside and rural character of the Keivin Heights Reserve "To promote retention of open space at the Keivin Heights Reserve " To promote suitable access in a manner which does not detract from the reserve and character of the surrounding areas I believe this new plan counters these aims directly in the following ways 1. I removes the preservation of six function of open space is in a manner which does not detract from the reserve and character of the surrounding areas I believe this new plan counters these aims directly in the following ways 1. I removes the preservation of six funct Anaracter is in a manner which does not detract from the reserve and character of the surrounding areas I does the opposite of "promoting retention of open space" by putting more trees and tracks all over the place 3. I does the opposite of the access in a manner which does not detract from the reserve and characte surrounding areas" - sealing the access or parking detracts from the reserve.
Jason	Yes	Riparian plantings in occasional wet areas Inclusion of area in north-eastern corner (access to Oregon Drive) is great - currently fenced and a no-mans land Secondary playiorud in north-eastern corner is great Replacing exotic species - definitely! We have had a troom problem and would like this to be addressed as well. Bike tracks are great - and a place for bikers/walkers to congregate at start of Jack's Point track	Feature swing at top of hill near tennis court will detract from views around the park Concerned that facilities and car parking could encourage more overnight campers Adding exotic species seems to be at conflict with the cultural integration efforts	The low lying area marked at 12 on the concept plan is subject to flooding at times, and the grass track to south of it is unusable in those periods. Perhaps it can be realigned to go further south on slightly higher ground.	The park is used a lot by dog walkers - this is one of few places where dogs roam freely, and the park should continue this. Like to see little or no change of topography I'd prefer to see the car parking have a limited impact and not take over the central area. The road into the current ten court/croquet area is narrow and could get difficult to move along. Presumably the old shearing shed and internal fences will be removed?
Eden Sloss	No	Positive Aspects of the Consultation I believe the consultation got several things right, particularly the inclusion of a designated dog walking space, picnic benches, additional bins, tolles, and dog waste bags at each bin around the park. These are practical and much- needed amenities that will benefit both dog owners and the wider community.	Preserve Jardine Park as a Dog Walking Space I strongly oppose the inclusion of bike tracks or playgrounds in this area. If such additions are considered, they must be fenced off from the space that the community already uses for dog walking. Every dog owner I know relies on Jardine Park as a safe place to let their dogs run freely. Most of us avoid the area near the current flying fox to keep distance from children, but this section urgently needs to be fenced off to maintain safety for both dogs and children.	Proposal to Establish a Dedicated Dog Park in Queenstown I strongly support the idea of designating this area as a dog park, as it is already widely used for this purpose. Currently, twice a week, we take large dogs to this space to run off-lead because it is the only fully ferced area suitable for them. However, combining this location with a bike track and children's playsround is not appropriate. Queenstown is in desperate need of a dedicated dog park for many reasons, and it would be a missed opportunity to repurpose the only suitable space for large dogs into recreational uses that could be placed elsewhere. For instance, areas such as Ladies Mile, which was previously suggested as a location for a dog park, are now being designated for recreational activities. It would be beneficial if one of the few remaining spaces could be reserved for a proper dog park. A suitable dog park must include: -::Separate areas for large and small dogs::Separate areas for large descriptions. Our dogs previously benefited from daily visits to a dog park in Christchurch, where every suburb had a dedicated dog area. Now, their only chance to run freely in Queenstown is when we visit Jardine Park. Removing this space for playrounds and bke tracks will significantly reduce the quality of life or dogs and their owners. This location has become the go-to spot for walking larger dogs, and its removal would have a negative impact on the community. If simportant to recognise that mixing dogs with a bike track and playround creates unnecessary risks. Children running around near dogs can lead to accident to encognise with that these	PLEASE DESIGNATE THIS SPACE AS A DOG PARK I strongly urge the Council to make this a dedicated dog park. It cannot serve as both a children's play area and a dog simultaneously. These purposes are incompatible, and it is crucial to prioritise the needs of dog owners in our district. I am happy to discuss my submission further if needed.
Sarah Stepher	s Neutral	Nature playgrounds, upgrading the existing playground, upgrading the pump track for older kids.	Adding in an asphalt path - the beauty of Jardine park is its lack of man made additions. From what I can tell the "destination swing" is for one person? - Very impractical and no doubt expensive. The potential cafe/community hub - again just detracting from the beautiful	spaces are not intended for play as they would be in a playground. Advertising the space specifically as a dog park would help manage expectations and reduce potential safety concerns. I urge the Council to prioritise this space as a dog park, with proper fencing to ensure it is separate from other recreational activities like the flying fox. This area is ideal for dog owners and their pets, and it is critical that Queenstown has at least one designated dog park. Please reconsider the proposal to transform this location into a multi-use space and instead focus on providing a safe, secure environment for dogs and their owners.	Please don't take away from the natural beauty of this area with asphalt and buildings. There's plenty of that everywh town. Nature is what draws locals and visitors here. People should be using this space to pionic in the grasses and st
Ruby Bain	No	The consultation successfully included practical amenities such as a designated dog walking space, picnic benches, additional bins, toilets, and dog waste bags. These additions will benefit both dog owners and the wider community.		I support establishing a dedicated dog park in Queenstown. The current space is widely used for off-leash dog activities and should not be repurposed for other recreational uses. A suitable dog park should have separate areas for large and small dogs, secure fencing, waste bins, and agility equipment. Mixing dogs with a bike track and playground reates unnecessary risks. It is important to prioritize this space as a dog	lake and mountains rather than sitting under a man made structure and lining up for a swing. PLEASE DESIGNATE THIS SPACE AS A DOG PARK I strongly urge the Council to make this a dedicated dog park. I as both a childrer's play area and a dog park simultaneously. These purposes are in compatible, and it is crucial to pri needs of dog owners in our district. I am happy to discuss my submission further if needed.
AlexPenney	Yes			park and provide a safe environment for dogs and their owners.	I strongly support the idea of designating this area as a dog park, as it is already widely used for this purpose. Curren week, we take large dogs to this space to run off-lead because it is the only fully fenced area suitable for them. Hower this location with a bke track and children's playground is not appropriate. Queenstown is in desperate need of a ded for mary reasons, and it would be a missed opportunity to repurpose the only suitable space for large dogs into recreit that could be placed elsewhere. For instance, area such as Ladies Mile, which was previously suggested as a location for a dog park, are now being recreational activities. It would be beneficial if one of the few remaining spaces could be reserved for a proper dog park as suitable dogs dark must include:Secure fending. Jeakly deer fendingSecure fending. Jeakly sequences for the optimal worksAglity equipment for training and exercise purposes. Our dogs previously benefitted from daily visits to a dog park in Christchurch, where every suburb had a dedicated do their only challes location has become the go-to spot for walking la its removal would have a negative impact on the community. It's important to recognize that thinking dogs with a bike track and playground creates unnecessary risks. Children runn dogs can lead to accidents, and it's unsafe to encourage such interaction. While children are welcome in dog parks, th understand that these spaces are not intended for plays as the would be in
D & L	Neutral	Preserving open space in the eastern side of the park. Encouraging use through sports field, bike trails, walking and playgrounds.	Commercial venue and the hub building. This is part of the 'open space' zone of the park and away from the existing building at the croquet/tennis court area. It would be preferable to cluster buildings in this location, but course of the existing building at the Croquet club build build build the standard building to the standard building at the standard building at the course of the existing building at the Croquet club build build building to the standard building building at the standard building at the stand		Thank you for your work on this treasured community asset.
Cruickshank		More use in the fields which are currently just used as a place for people to let their dogs roam free and crap. I also	available on the peninsula at the Golf club or Hilton.	Installation of a post and bollard fence on Oregon Drive to enhance this area as a safe crossing point to/from the park.	Thank you for working hard on this it's wonderful to see.
Gregory Miller	Yes	feel you got more playgrounds as a win. Multiple playground spread out gives kids something to go between and Explore. It provides an opportunity for them to take risks and have freedom in a controlled manner.		I think the plan is good. I think a more older children oriented area at the top of the hill where the big slide is suggested would be a treat. Up above the flying fox. Things like large spiderwebs for climbing, an obstacle course, and such.	
Murray David Bennett	No	Nothing! Leave the park as a natural, native area without formalizing the park. I have lived probably 30 years about 200m away from the park. My familyichildren and friends have used the park on a regular basis. Yes, the pine tees had to be removed and replaced. Remove the remainder. Don drawe it a formal place. Local children including my own loved climbing the trees/making tree huts, digging holes etc and I now take other family members children to Jardines to explore and play. The part they like about it is - it is natural and slightly on the wild side.	Please upgrade the Cedar Drive lake track. It is a great track but dangerous and ankle damaging and unsuitable to bke	I like the tennis courts. Locals drove that addition. Croquet - great - locals drove that. DO NOT do anything else. TOTAL waste of	Save the money and pay down council debt. Why create mountents to council managers to feed their ego at ratepayers expense. Locals do not want it formalized Make It a dog free zone! Numerous times I and others have been confronted by dogs off lead. Council do not care abo Dog shit everywhere. I live 2 doors away from Jardine Park entry and comtemplating moving because of dogs. I have dogs on my property - no one cares a about that do they?
Martin Perry	No	Less things to be added than in the original plan	No rationale provided or statement of what assumptions underlie the creation of the plan. No explanation of why the park cannot be left as It is - a much appreciated informal, unplanned open space. The plan designates parts of the park for dog walking without mentioning a need for improved perimeter fencing (the park's perimeter fence is not dog proof as I have discovered on several occasions small dogs of no problem entering the deer park).	Leave the park as is - an informal, open space with no more things added.	The plan envisages converting something unique into a suburban park while all the evidence is that people favour the recreation and it is in the lakefront that needs planning attention. While Jardine Park is under no user pressure, aside individuals pursuing pet projects, the nearby lakefront is under severe user pressure including more and more cars int on the lake front. There is no evidence that congestion at Kelvin Grove encourages people to consider Jardine Park a atternative, rather they move into other parts of the lake front. During the summer months, with increasing numbers setting up encampments on the beaches away from the Kelvin G block the obvious impacts occur. People clearly favour recreation by the lake and this is where QLDC might best direc

Monica Theriaut	Yes	The plan is highly commendable, with a diverse range of recreational activities, including unque offerings such as croque that are not available esswhere in the divisit. The park's strategic location provides excellent transport, cycling, and waiking access. We are particularly pleased with the educational and resilience-building opportunities, notable upgrades to the nursery and a community orchard. NPHS is also encouraged by the thoughthur indegration of kai Tahu values in both the spatial design and materials used throughout the park, along with the commitment to restoring displaced and lost native plant species.	NPHS highlights the importance of publicly accessible and inclusive amenilies for all community members, including people with limited mobility, and families with young children. Incorporating wheelchair-friendly pathways, accessible toilets, and baby-changing facilities are supported. Close to 25% of the New Zealand population identity as disable and over half of them have more than one type of impairment. (1). The PARCs tool can be used when planning to ensure the accessibility and usability of community parks and playgrounds (2). Next Yes	NA	Thank you for the opportunity to comment on the Jardine Park Development Plan.
Lauren Prebble	No	Look I love the vision of building on the native planting and supporting the nursery - they've done a great job with replanting the pine forest and I would love to see the rest of those pines taken out.	I'm super opposed the cafe. When you have takeaway coffee cups you have rubbish. We don't need that facility.	In my view to improve on this area would be to keep it the same! Don't fix something that isn't broke! Jardine Park is perfect as is. Area to dog walk, native bush, orchard, croquet, tennis court, playground - living in the area this park is used and loved daily. Residents love this park. Sealing roads - adding cafes is going to turn this residential park into a tourist attraction. Can we stop thinking about the visitor needs and leave this as a beautifu park for the Kernin heights community.	Please don't fuck this up council. Jardine Park is sacred. Please make this area dog friendly. There's a lot of pet owners in this hood.
Elisabeth Smith	No	Native planting	At the moment Jardine Park is a breathatingly beautiful UNSPOILT area that is available to everyone Please retain this beauty whilst Queenstown is being buildozed for residential building. We don't want a city park with a "MAIN PATHWAY GRADE 2" circling IL. We like grass tracks. We like that it is a "DOG WALKING PARK" which is FENCED. Dogs and high speed bikes and joggers do not interact well. Why spend money on an unwanted project when Council claims it is short of money for necessary infrastructure in Queenstown. LEAVE IT ALONE!	The dog walking area must be separated from pathways for high speed bikes and should be fenced off, as it is currently. Bikes would also be dangerous for a high proportion of elderly residents who walk regularly in Jardine, many of whom use walking sticks. There is already the bike track and running tracks which start in Jardine, go through the recently planted woodland area to Jacks Point.	I believe this attempt to improve Jardine Park is the opposite. Instead, the most beautiful, UNSPOILT area for everyon relax will be transformed into a city park. No chance to quietly stop and enjoy birdsongs and the breathtaking views of Coronet Peak and Lake Whakapitu
David Smith	No	Native planting	Multi use track. Vehicular road would destroy current peaceful aspect	Preserve existing use	A wasteful use of scarce financial resources
Ross Bolus	Yes	Sealing the entrance way will be a huge improvement, but I don't think it is necessary to seal the whole road to the main carpark. I think it would be a great asset to the area to have a cafe and a new car park. That said it would be a difficult business to run as patronage could be sporadic. The expansion of the main pathway would be an asset too.	We visit the park several times a week and have never seen children on the playground, so a costly upgrade of the equipment could be a waste of money. That said, at some stage we will have grandchildren and could take them to use the equipment. Playgrounds are an integral part of a community but I struggle to see the value of the investment		Jardine Park is a hidden gem and should be promoted as a destination for visitors and tourists. We love it and visit daily.
Suzanne Rose	Neutral			WCG is pleased to see the plan specifies wilding conifer removal around the Nursery area, however there are other wilding conifer species located in Jardine Park that WCG would also like to see removed. Some photos and waypoints have already been sent to the Parks team locating some of these. It would be ideal if the plan mentioned the removal of all wilding conifer species within the Park which includes Douglas fir, Larch, Contorta, Scots pine and Corsican pine	
Brian Sharpe	Yes	1 think the whole thing is really good. 1 like - The community hub (#15), as it provides a central facilities point for anyone entering the park - The natural playgrounds - The wetlands area (great to see the natural swamp transformed to something more useful) - The main pathway (great for jogging) - extended carperk area (#2) - everything! :)	Iwould like to see a BBQ area (like what they have on the beachfront in Frankton). Will that be part of #15?	Utlimately I think the walking track along the southern side of the park could be made better. eg - clear the scrub between the path and the lake to have a clear view of the lake - an improved flonce put up along the bank - improved lookout points I'm not sure if this is covered in your current proposal, or if it's possibly outside of the scope (eg the walking track might fall under another jurisdiction/project). Just saying is all :)	I think you've done a really good job. A lot of the community is excited. Thank you very much for all you're doing.
Kate Pirovano	Neutral	I think as much of the natural landscape should be preserved with wide open spaces because these are getting less and less around the area.	Too much fencing and blocking access. If you wanted to catch vehicles ripping up the paddock then put cameras in	Again, more multiuse trails to include horse riding. This can be done very successfully and is being done successfully around the country and overseas. All you need is proper signage and trail etiquete. Once it is common place then people become more accepting and enjoy the whole experience of sharing and inclusiveness adding to the overall positive experience and community spirit.	This area was given as an area to ride horses and somehow this has been forgotten over the years and us riders hav been ignored and pushed aside. Have the existing trails designated multiuse bridle trails. They can also link to the L (which allows horses) that runs through to Jack's Point. To allow horses to ride around the open spaces and not exclu most other trails at the moment. The trails will not be unindated by horse riders as it does not suit every horse rider.
Jon Gunn	Neutral	Leaving open spaces and ability to appreciate viewa	Too much planting of scrubby "native" plants which block views and are not deciduous. Preferred would be trees which have seasonal interest, especially autumn colour and then let in winter sun. Acer (maple) varieties for instance. Your concept of a 'native' tree is political rather than scientific and the lost aesthetic opportunity relying on this wrong assumption is problematic.		
Sarry Wright	Neutral	Not really. Leave the open spaces and do not develop any further! NO CAFE OR HUB!!! Cafe is down the road soon and the golf course has one	No to the CAFE. Too much fencing	Leave Jardine park. There is enough there for everyone and it is a place that is nice for peace and quiet and the views	QLDC needs to put money in must have infrastructure not making these parks pretty and unusable

		its total overkill for this space i would love to know why this project has been generated - at a time when the council has no spare cash. I feel it is both wasteful of		
	Open space network for passive recreation and dog walking	council's time and money developing this plan and wasteful of our beautiful local open space if it is to be developed in such a way. Why do we need such a big change to this space?		
		One of your council representatives said that the need for more playgrounds was due to an under representation of playgrounds for the		
	park Retain open space for field sports Picnic area (tables, hard surfacing, BBQ and shelter)	KH population. If this is the case please upgrade the two existing playgrounds first - they both have exisiting parking and toilet facilities. These should be a priority - Replace existing playground before equipment reaches end of life'		
	Sheffield cycle stands (8no.)	The worst aspect to this is to develop a future community hub development with cafe, toilets etc. Please tell me who and what the	Either remove the plan or reduce the plan By creating another destination event area, this plan will create additional traffic on the road ( can we have the traffic lights or roundabout at the	
igie Jackson No	Replace existing playground before equipment reaches end of life	community hub is for? We can hire the golf club room or the bowls club if we need a 'community space'	intersection of Peninsula Road and Kingston Road first?), plus additional litter- we know playgrounds are high litter areas and generally of light soft plastics for primary school kids. Secondary school kids tend to leave plastic bottles and McDonalds debris. What is the council's plan for the additional litter parts of the language that better litter and was the biggest the biggest that the school kids.	
		Why do we need more 2m wide sealed pathways? why can't the track be grass pathways as current? bikes and walkers are very able to use and most prams also.	additional litter created / Also being very aware that not all litter ends up in the bins, so that can t be the only solution.	
		For those of you who have children who like to ride the dirt jumps- you will know that half of the fun is the building and repairing of the jumps. Please don't create a prescriptive space for secondary aged children to ride the dirt jumps- leave it as is where some can build,		
		some can ride and all can enjoy a creative, independent play space. Please don't try and tell teenagers who to do and how to play-leave it to their invention.		
ael Carty No	I honesity think it's such a nice space as it is! Maybe update the sports and playground area but leave the natural bits as they are! We love walking our dog around there or going from kelvin heights to jacks on bikes Native plantings.		Keep more natural and don't over do it Update the current croquet club to suit the needs of the community if required but please leave the surrounding area as is. No new buildings,	Keep it undeveloped.
or No		No to the cafe, development and sealed roads. Jardine park is a tranquil area that is beautiful as is. Less is more. Keep it natural!	paths through the park or sealed roads. The grass tracks are fine! We have so many developed areas and parks already in the basin. Jardine Park is perfect as is.	
n Pvke Neutral			Kelvin Heights desperately needs a cafe, but Jardine is the wrong spot. It should be at Bayview as a central point to KH and accessible with	
m Pyke Neutral		a destination and cafe would only rely on park users. Carparking is best left and extended at existing location.	existing carparking, public transport (bus stops and ferry) and playground, track etc. Jardine is the end of the road and is too much of a destination and cafe would only rely on park users.	
	So much. I think that the upgrade to the entrance, to the designated areas for public use and planting areas clearly identified, the keeping of the view points, the use of the 'hill' to encourage people to go up and swing/silde and see	Three things I've thought of but I'm sure you will have these covered.		Well done on a clear, informative plan that is meeting the needs of many, if not all groups
Hodgson Yes	the views. The Community Hub is a great addition as it will become a destination point and allow visitors to spend longer in the park. (I'd suggest that takeaway coffees are not to be in disposable cups as this equals rubbish.).	<ol> <li>Signage at the entrances included a map of the area so that people know where things are and arrows pointing users to the areas</li> <li>Seating at the view points.</li> <li>Wheelchair / Walker / Pram accessible 'walking' tracks.</li> </ol>		
	There is nothing that we see as contentious for us. Proposing to improve /provide car parking at the nursery will be great. We also like the central car-parking area which groups who come to visit the Jean Malpas Nursery and/or			Actually what you are proposing to do with Jardine Park is to make it a destination, like the Queenstown Gardens, with
Hodason Yes	Welcome Forest will be able to use.	Our only add an yourd in to have allow allow allows of arrays at the extreme	Keen us in the leas	compromising those who use the existing facilities. This is a definite win for the Kelvin Heights Community. Thank you for the opportunity to be involved with this development/improvement of Jardine Park. Looking forward to
Hodgson Yes	The future community hub facilities will be an asset to those groups and our volunteers as well as the general public	Our only add on would be to have clear signage / arrows at the entrance.	Keep us in the loop.	come to life.
	and encourage people to stay longer in the park - utilising the park more fully. Looks great! Having a community hub and cafe will be very cool.			Will the tennis courts still be there?
McLachlan Yes		I think a half basketball court and/or pickleball courts would be really beneficial.	Having drinking fountains and rubbish bins around would be great.	I couldn't see them on the concept plan but it would be a real shame if they were gone. We have really enjoyed playing tennis there.
	- retain open space for field sports	A strong NO to: - Sealed vehicle access		We are concerned that a substancial part of the current open space will be lost to widening of roads, 65 carparks, a Discourage private vehicle access to minimise travel from afar, which could also minimise party behaviour etc. Locals
Peter Muff No	<ul> <li>retain open space network for passive recreation</li> <li>expand mtb bike tracks only in area indicated on map</li> </ul>	- Main carpark - Secondary carpark	<ul> <li>Have a public transport/bus stop close by</li> <li>retain as much open space as possible</li> </ul>	to make use of it by accessing it on foot, bike or public transport
	- deciduous trees planting - upgrade existing toilet facilities	Future community hub development ie NO cafe, toilets car parking, street furniture     Main pathway doesn't need to be Grade 2, width 2-2.5mm wide	- the less development of the existing park the better (whilst continuously upgrading and maintaining park to current standards)	
		In general I think the park is perfect as it is. I don't want to see another manicured "park" that has lost all it's nature feel. I don't see a		HANDS OFF JARDINE PARK
ina ergerber No	being planted.	reason why we need a sealed access road and we also don't need more parking. In times where climate change should be our focus we need to get people out of cars and into public transport or onto bikes. The feature swing and slide at the lookout point is a disgrace and we used to be using the access the provide a control the access the lookout point is a disgrace and access the provide access the the access the provide a control the access the lookout point is a disgrace and access the provide access the access the access the provide a control the access the lookout point is a disgrace and access the provide access the provide access the access the provide a control the access the lookout point is a disgrace and access the provide access the pro	Leave it as it is would be the biggest improvement with the toilets and playground being upgraded. Planting of deciduous trees would be nice too	
	Making use of the space	would stick out like a sore thumb. The main pathway is far too wide. Anything that reduces the area of natural land is a bad idea. And we certainly don't need a cafe that will attract even more cars.		
rgia Brown Yes		I think having more recreational facilities for sports and a gym would be amazing for the Kelvin Heights community. Even if it is a simple outdoor public gym, that would be very handy since there are no gyms nearby The wranchit can subject to the second of the one access billock choice for the destructed. The Kawaray Demarkable mountain cance is the		There is restricted (no) access to the road/track that runs alongside the back of the properties (as you enter the pop
	As a long lime local resident living in the area since 1992, I am very invested in Jaroine Park and protecting its open spaces.	The wrought iron swing proposed on the open space hillock should not be constructed. The Kawarau Remarkable mountain range is the destination feature here, not a swing that is incongruent and unsympathetic to the natural environment. I strongly open sets as don't believe it is fitting with the cultural or environmental values of this landscape – there should be nothing bould be nothing accudes the spectacular vista the strong str	No more beech trees planted. This species has been overplanted in the area and there needs to be a more varied foliage and colour in a	Take a right at (1) marked on map) as has a padlocked bollard. This needs to be addressed to support neighbouring require occasion access to their properties and importantly to address the health and safety issue of inaccessibility to
	should be left as it is. The open space network is hugely important for passive recreation and vistas. It doesn't need	believe it is inting with the cultural or environmental values or this landscape – there should be nonling that occludes the spectacular vista of the mountain range in this park.	planung plan.	and accidents. Ambulance and fire services can not access this area without a key and there is not a place that thi It should be kept with the KPCA or a local resident or onsite in a lock box so in the event of a fire or personal accide
y Butler Yes	any further development. Please leave well alone and let nature declare itself.	The café should be sited to near the nursey not in the current area (15). The proposed area on the draft plan is not sheltered at all and extremely windy and very cold so not conducive to a café and outside dining etc. It should be positioned near the nursery behind (2)	Up Popular Drive avenue there needs to be speed bumps, signage and the road needs to be graded.	etc emergency services can unlock the bollard and access this pathway. Can this be resolved with some urgency. I contacted to have a key entrusted to me or support the facilitation of this issue.
		and many minute of your or how on a construction of a case and output and and a standard many sector to the existing stand of trees which act as a shelter belt.	Kennedy seat is full of gorse, broom and long grass and it's getting progressively worse and occluding the views. The fence needs to be fixed here too as it is by a cliff face and is a health and safety issue especially to bikers who travel at speed and can't stop in time.	
		No to the extension of disco golf area.		
Counsell No		I don't support further development of Jardine Park in any form. I love the current, low key state of the park and do not support changes it this.	Keep the park as it currently is.	There are not many natural undeveloped areas in the urban areas of Queenstown and we need to retain these for fur generations. The surgest except plan is great well done. Conditioner to the community is in accommon for what we work
	Love the dirt bike track for older kids and adultslike to see smaller rollers included for little kids. My son has been constructing bike jumps with friends in Jardine park, the community feedback has all be super positive, and has brought people together (kids & adults) to plan and work together on this - loving a good project.	Enclosed dog walking area with improved fencing along Oregon drive boundary. No cafe needed	Stargazing opportunities, keep skyline clear to lake and Remarkables, no lights, keep dark sky area.	The current concept plan is great, well done. Good to see most of the community is in agreement for what we want a be like in the future.
Langford Neutral	brought people together (kids & aduits) to plan and work together on this - loving a good project. Like improved car parking around croquet/tennis club - don't think we need more parking.	No cafe needed	Stargazing opportunities, keep skyline clear to lake and Remarkables, no lights, keep dark sky area.	
	Open space, country feel, peace sign, love up there just how it is.	No more buildings, keep the land natural how it is - too many paths, leave them grass how they are already.	Allow a food cart on a Friday/weekends/ coffee carts - use the great food carts already in the region.	
	Love the wetland planting and improvements, desperately needed	Don't like the swing location - put below the flying fox - and maybe put the playground in there too.		
igie Neutral	Tarseal road entering Jardien park Additional seating	Keep the grass walking track Keep the peace sign	Designated dog walking area, no playgrounds	Keep the grass, keep it simple just needs small updates
ford	wore jump rack Simple	Maybe too many playgrounds, add them together?	Designated uog waiking atea, no payglourus	
	Dirt jump trail - love to add to what's already there and make another trail as I'm the one currently constructing it. I want to add in some mini rollers and table top jumps for the little kids.	More jump trails		Maybe could consider a wooden roll in to the jumps.
	I like the cafe idea - because people can dog walk and have breakfast or lunch or a coffee and dogs can have water.	Downhill technical mountain bike trail - it's the perfect location. Hose to water jumps	Tarseal pump track Keel the grass track the same as they are now	
n Langford Neutral				
	I like the swing but in another location	Compost for greenwaste at the nursery for local kelvin heights locals to use.	A better trail from Jardine down to the lake	
	like the swing but in another location like wetland planting, maybe direct water to construct a nice steam going through the park.	Compost for greenwaste at the nursery for local kelvin heights locals to use.	A better trail from Jardine down to the lake	
vid Butt Yes	like wetland planting, maybe direct water to construct a nice steam going through the park.	Compost for greenwaste at the nursery for local kelvin heights locals to use.	A better trail from Jardine down to the lake	
vid Butt Yes	-	Compost for greenwaste at the nursery for local kelvin heights locals to use.	A better trail from Jardine down to the lake	
id Butt Yes	Ilike wetland planting, maybe direct water to construct a nice steam going through the park. Still a great public area I like the idea of natural playgrounds I like the tirk sceping a lot of the existing facilities exit a tollets is a good thing expansion of the orchard		A better trail from Jardine down to the lake	
hie Neutral	Ilike wetland planting, maybe direct water to construct a nice steam going through the park.         Still a great public area         '- Ilike the tirk skeping a lot of the existing facilities         - arkat tollets is a good thing         - expansion of the orchard         - pincin and BBQ area         Keeping this as a recreational space with wide open areas where locals can play and be in nature. I use this space	<ul> <li>I don't think we need another carpark. I like where the carpark is currently</li> <li>I don't think this spot needs a cafe. I think Kelvin Heights needs a cafe but this should be at Bayview not Jardine Park</li> <li>sort the flying fox out. I don't think it needs a feature swing</li> </ul>	Hope you will be keeping Pin Oak trees on driveway into park. Beautiful autumn colour and would be terrible to lose aged trees for no good	I believe there will eventually be housing next to park area and see paper road joining it on plan. Will this encroach or
hie Neutral	Ilike wetland planting, maybe direct water to construct a nice steam going through the park.         Still a great public area         '- like the idea of natural playgrounds         - like the if's keeping a lot of the existing facilities         - extra toilets is a good thing         - extra toilets is a good thing         - expansion of the orchard         - pincin and BBQ area         Keeping this as a recreational space with wide open areas where locals can play and be in nature. I use this space daily for my morning walk - I love it!	- I don't think we need another carpark. I like where the carpark is currently - I don't think this spot needs a cafe. I think Kelvin Heights needs a cafe but this should be at Bayview not Jardine Park	Hope you will be keeping Pin Oak trees on driveway into park. Beautiful autumn colour and would be terrible to lose aged trees for no good reason. At one stage there were frisbee golf goals on top hill-they did not remain. This was a good thing as a) they were an eyesore and b) don't want to be watking and having to watch out for flying frisbees.	
hie Neutral	Ilike wetland planting, maybe direct water to construct a nice steam going through the park.         Still a great public area         '- Ilike the tirk skeping a lot of the existing facilities         - arkat tollets is a good thing         - expansion of the orchard         - pincin and BBQ area         Keeping this as a recreational space with wide open areas where locals can play and be in nature. I use this space	<ul> <li>I don't think we need another carpark. I like where the carpark is currently</li> <li>I don't think this spot needs a cafe. I think Kelvin Heights needs a cafe but this should be at Bayview not Jardine Park</li> <li>sort the flying fox out. I don't think it needs a feature swing</li> </ul>	Hope you will be keeping Pin Oak trees on driveway into park. Beautiful autumn colour and would be terrible to lose aged trees for no good reason. At one stage there were frisbee golf goals on top hill-they did not remain. This was a good thing as a) they were an eyesore and b) don't want to be watking and having to watch out for flying frisbees. My family and I have been living in Oregon Drive for 20yrs and have used the park near enough on a daily basis. We use it to walk dogs, run, bike and more fivrughout the year.	Disc golf already takes up a huge amount of land. We don't see many playing disc golf. We feel the area can be
phie Neutral	Ilike wetland planting, maybe direct water to construct a nice steam going through the park.         Still a great public area         '- like the idea of natural playgrounds         - like the if's keeping a lot of the existing facilities         - extra toilets is a good thing         - extra toilets is a good thing         - expansion of the orchard         - pincin and BBQ area         Keeping this as a recreational space with wide open areas where locals can play and be in nature. I use this space daily for my morning walk - I love it!	- I don't think we need another carpark. I like where the carpark is currently - I don't think this spot needs a cafe. It hink Kelvin Heights needs a cafe but this should be at Bayview not Jardine Park - sort the flying fox out. I don't think it needs a feature swing Nothing I could see.	Hope you will be keeping Pin Oak trees on driveway into park. Beautiful autumn colour and would be terrible to lose aged trees for no good reason. At one stage there were frisbee golf goals on top hill- they did not remain. This was a good thing as a) they were an eyesore and b) don't want to be walking and having to watch out for flying frisbees.	Disc golf already takes up a huge amount of land. We don't see many playing disc golf. We feel the area can be and be enyoyed by many without having to think that I flying plastic objects. We certainly do not see the need to e
sch Inder Yes	Ilike wetland planting, maybe direct water to construct a nice steam going through the park.         Still a great public area         'like the tirk skeping a lot of the existing failtes         - strata toilets is a good thing         - expansion of the orchard         - pinnic and BBQ area         Keeping this as a recreational space with wide open areas where locals can play and be in nature. I use this space daily for my morning walk - I love it!         Mostly	<ul> <li>I don't think we need another carpark. I like where the carpark is currently</li> <li>I don't think this spot needs a cafe. I think Kelvin Heights needs a cafe but this should be at Bayview not Jardine Park</li> <li>sort the flying fox out. I don't think it needs a feature swing</li> </ul>	Hope you will be keeping Pin Oak trees on driveway into park. Beautiful autumn colour and would be terrible to lose aged trees for no good reason. At one stage there were frisbee golf poals on top hill. They did not remain. This was a good thing as a) they were an eyesore and b) don't want to be waking and having to watch out for flying frisbees. My family and I have been living in Oregon Dirvis for 20yrs and have used the park near enough on a daily basis. We use it to walk dogs, run, bike and more throughout the year. We agree with aid of the comments from the last 2 drops ins. We definitely would like to see it keep its natural state as much as possible with grass paths and more native planting. We feel less is more. We would like to see brown and gores controlled which the council has deft with well over the last few years. Basic strong wooden structures for rhildrans play areas. A good example of this is the play ground at Queenstom Bay which was constructed a few years ago. Other examples would be in Thefford Forest in the UK which has even basic, robust, Jutu the rhildrens areas.	Disc golf already takes up a huge amount of land. We don't see many playing disc golf. We feel the area can be and be enyoyed by many without having to think that I flying plastic objects. We certainly do not see the need to e
h Inder Yes	Ilike wetland planting, maybe direct water to construct a nice steam going through the park.         Still a great public area         'like the tirk skeping a lot of the existing failtes         - strata toilets is a good thing         - expansion of the orchard         - pinnic and BBQ area         Keeping this as a recreational space with wide open areas where locals can play and be in nature. I use this space daily for my morning walk - I love it!         Mostly	- I don't think we need another carpark. I like where the carpark is currently - I don't think this spot needs a cate. I think Kelvin Heights needs a cate but this should be at Bayview not Jardine Park - sort the flying fox out. I don't think it needs a feature swing Nothing I could see. The Riparlan planting in the Wetland area. This area is mostly dry. Over the last 20 years I have only seen this area pool into a pond 3	Hope you will be keeping Pin Oak trees on driveway into park. Beautiful autumn colour and would be terrible to lose aged trees for no good reason. At one stage there were frisbee golf goals on top hill- they did not remain. This was a good thing as a) they were an eyesore and b) don't want to be waking and having to watch out for flying frisbees. My family and I have been living in Oregon Drive for 20yrs and have used the park near enough on a daily basis. We use it to walk dogs, run, bike and more throughout the year. We agree with aid of the comments from the last 2 drops ins. We definitely would like to see it keep its natural state as much as possible with grass paths and more native planting. We feel less is more. We would like to see broom and goes controlled which the council has det with well over the last few years. Basic strong wooden structures for childrens play areas. A good example of this is the play ground at Queenstown Bay which was constructed a few years ago. Other examples would be in Theterd Forest in the UK which has very basis, robust, but fur childrens areas. Bike tracks can definitely be improved. The bike that was rebuilt just after covid is shocking. At present we have kisb building large jumps which is fine build dangerous for many. These jumps can be turned into table tops which are much safer. A skils park where were children and	Disc golf already takes up a huge amount of land. We don't see many playing disc golf. We feel the area can be and be enyoyed by many without having to think that I flying plastic objects. We certainly do not see the need to
ie Neutral Neutral h Inder Yes	Ilike wetland planting, maybe direct water to construct a nice steam going through the park.         Still a great public area         - Ilike the tirk seeping a lot of the existing facilities         - strata toilets is a good thing         - expansion of the orchard         - pinnic and BBQ area         Keeping this as a recreational space with wide open areas where locals can play and be in nature. I use this space daily for my morning walk - I love it!         Mos8y	- I don't think we need another carpark. I like where the carpark is currently - I don't think this spot needs a cate. I think Kelvin Heights needs a cate but this should be at Bayview not Jardine Park - sort the flying fox out. I don't think it needs a feature swing Nothing I could see. The Riparlan planting in the Wetland area. This area is mostly dry. Over the last 20 years I have only seen this area pool into a pond 3	Hope you will be keeping Pin Oak trees on driveway into park. Beautiful autumn colour and would be terrible to lose aged trees for no good reason. At one stage there were frisbee golf goals on top hilt-they did not remain. This was a good thing as a) they were an eyesore and b) don't want to be watking and having to watch out for flying frisbees. My family and I have been living in Oregon Drive for 20yrs and have used the park near enough on a daily basis. We use it to walk dogs, run, bike and more throughout the year. We agree with all of the comments from the last 2 drops ins. We definitely would like to see the keep its natural state as much as possible with yrass paths and more native planting. We feel less is more. We would like to see broom and gorse controlled which the council has delt with well over the last few years. Basic strong wooden structures or childrens play areas. A good example of this is the play ground at Queenstown Bay which was constructed a few years ago. Other examples would be in Thetford Forest in the UK which has very basic, robust, but fur childrens areas. Basic Basic strong work of hinkey basic and the was rebuilt just after covid is shorking. At present we have kids building large jumps	Disc golf already takes up a huge amount of land. We don't see many playing disc golf. We feel the area can be and be enyroyed by many without having to think that I flying plastic objects. We certainly do not see the need to e minority when there is already ample to play with.
ie Neutral	Ilike wetland planting, maybe direct water to construct a nice steam going through the park.         Still a great public area         · Ilike the tiles de and natural playgrounds         · Ilike the tiles keeping a to the existing facilities         · expansion of the orchand         · plonic and BBQ area         Keeping this as a recreational space with wide open areas where locals can play and be in nature. I use this space daily for my morning waik - I fove it!         Mostly         Different play spaces. Parking. Ages considered	I don't think we need another carpark. I like where the carpark is currently     I don't think this spot needs a cafe. I think Kelvin Heights needs a cafe but this should be at Bayview not Jardine Park     Sort the Rying fox out. I don't think it needs a feature swing Nothing I could see.  The Riparian planting in the Wetland area. This area is mostly dry. Over the last 20 years I have only seen this area pool into a pond 3 times after long periods of rain. Its can go many years with no pooling and can be very dry.  Do not need sealed road. leave car park where it is now - leave paths as grass paths, no need to tell us where to walk - do not need	Hope you will be keeping Pin Oak trees on driveway into park. Beautiful autumn colour and would be terrible to lose aged trees for no good reason. At one stage there were frisbee golf goals on top hill- they did not remain. This was a good thing as a) they were an eyesore and b) don't want to be waiking and having to watch out for flying frisbees. My family and Have been living in Oregon Drive for 20yrs and have used the park near enough on a daily basis. We use it to waik dogs, run, blike and more throughbut the year. We agree with ald of the comments from the last 2 drops ins. We definitely would like to see the keep its natural state as much as possible with grass paths and more native planting. We feel less is more. We would like to see broom and gorse controlled which the council has del with well over the last few years. Basic storing wooden structures for childrens play areas. A good example of this is the play ground a Queenstown Bay which was constructed a few years ago. Other examples would be in Thetford Forest in the UK which has very basic, robust, but fun childrens areas. Bike tracks can definitely be improved. The like that was rebuilt just after covid is shocking. At present we have kids building large jumps which is fine build dangrous for may. These jumps can be turned into table tops which are much safer. A skills park where where children and adults can slowly build confidence *.	Disc golf already takes up a huge amount of land. We don't see many playing disc golf. We feel the area can be and be enyoyed by many without having to think that I flying plastic objects. We certainly do not see the need to e
ie Neutral h Inder Yes ard Lambert Yes da gatward- Neutral	Ilike wetland planting, maybe direct water to construct a nice steam going through the park.         Still a great public area         · Ilike the tirk seeping a lot of the existing facilities         • actual tirk seeping a lot of the existing facilities         • actual tirk seeping a lot of the existing facilities         • actual tirk seeping a lot of the existing facilities         • actual tirk seeping a lot of the existing facilities         • actual tirk seeping a lot of the existing facilities         • actual tirk is a a recreational space with wide open areas where locals can play and be in nature. I use this space daily for my morning walk - I love it!         Mostly         Different play spaces. Parking, Ages considered         like Wetland' idee, although it is not wet'year round so not sure if it will work.	I don't think we need another carpark. Ilike where the carpark is currently     I don't think this spot needs a cafe. It think Kelvin Heights needs a cafe but this should be at Bayview not Jardine Park     sort the flying fox out. I don't think it needs a feature awing Nothing I could see. The Riparian planting in the Wetland area. This area is mostly dry. Over the last 20 years I have only seen this area pool into a pond 3 times after long periods of rain. Its can go many years with no pooling and can be very dry.	Hope you will be keeping Pin Oak trees on driveway into park. Beautiful autumn colour and would be terrible to lose aged trees for no good reason. At one stage there were frisbee golf goals on top hill- they did not remain. This was a good thing as a) they were an eyesore and b) don't want to be waking and having to watch out for flying frisbees. My family and I have been living in Oregon Drive for 20yrs and have used the park near enough on a daily basis. We use it to walk dogs, run, bike and more throughout the year. We agree with aid of the comments from the last 2 drops ins. We definitely would like to see it keep its natural state as much as possible with grass paths and more native planting. We feel less is more. We would like to see broom and goes controlled which the council has det with well over the last few years. Basic strong wooden structures for childrens play areas. A good example of this is the play ground at Queenstown Bay which was constructed a few years ago. Other examples would be in Theterd Forest in the UK which has very basis, robust, but fur childrens areas. Bike tracks can definitely be improved. The bike that was rebuilt just after covid is shocking. At present we have kisb building large jumps which is fine build dangerous for many. These jumps can be turned into table tops which are much safer. A skils park where were children and	Disc golf already takes up a huge amount of land. We don't see many playing disc golf. We feel the area can be and be enyroyed by many without having to think that I flying plastic objects. We certainly do not see the need to e minority when there is already ample to play with.
e Yes Kilscher Yes	Ilike wetland planting, maybe direct water to construct a nice steam going through the park.         Still a great public area         · Ilike the tiles de and natural playgrounds         · Ilike the tiles keeping a to the existing facilities         · expansion of the orchand         · plonic and BBQ area         Keeping this as a recreational space with wide open areas where locals can play and be in nature. I use this space daily for my morning waik - I fove it!         Mostly         Different play spaces. Parking. Ages considered	I don't think we need another carpark. Ilike where the carpark is currently     I don't think this spot needs a cafe. I think Kelvin Heights needs a cafe but this should be at Bayview not Jardine Park     Sort the flying fox out. I don't think it needs a feature swing  Nothing I could see.  The Riparian planting in the Wetland area. This area is mostly dry. Over the last 20 years I have only seen this area pool into a pond 3 times after long periods of rain. Its can go many years with no pooling and can be very dry.  Do not need sealed road. leave car park where it is now - leave paths as grass paths, no need to tell us where to walk - do not need main/secondary paths - no dog park - more benches to sit and admine views - pic 4 is of a seat we put out and many people use it.	Hope you will be keeping Pin Oak trees on driveway into park. Beautiful autumn colour and would be terrible to lose aged trees for no good reason. At one stage there were frisbee golf goals on top hill- they did not remain. This was a good thing as a) they were an eyesore and b) don't want to be waiking and having to watch out for flying frisbees. My family and Have been living in Oregon Drive for 20yrs and have used the park near enough on a daily basis. We use it to waik dogs, run, blike and more throughbut the year. We agree with ald of the comments from the last 2 drops ins. We definitely would like to see the keep its natural state as much as possible with grass paths and more native planting. We feel less is more. We would like to see broom and gorse controlled which the council has del with well over the last few years. Basic storing wooden structures for childrens play areas. A good example of this is the play ground a Queenstown Bay which was constructed a few years ago. Other examples would be in Thetford Forest in the UK which has very basic, robust, but fun childrens areas. Bike tracks can definitely be improved. The like that was rebuilt just after covid is shocking. At present we have kids building large jumps which is fine build dangrous for may. These jumps can be turned into table tops which are much safer. A skills park where where children and adults can slowly build confidence *.	Disc golf already takes up a huge amount of land. We don't see many playing disc golf. We feel the area can be and be enyedyd by many without having to think that I flying plastic objects. We certainly do not see the need to e minority when there is already ample to play with.
e Yes and gatward killscher Yes eigh hill Yes	Ilike wetland planting, maybe direct water to construct a nice steam going through the park.         Still a great public area         · Ilike the idea of natural playgrounds         · Ilike the it's keeping a lot of the existing facilities         • extra toilets is a good thing         • pinci and BBQ area         Keeping this as a recreational space with wide open areas where locals can play and be in nature. I use this space daily for my morning wak - I love it!         Mostly         Different play spaces. Parking. Ages considered         like wetland idea, although it is not 'wet' year round so not sure if it will work.         Yes, keep it as a green, natural space that is accessible to all for the purpose of leisure and fitness         MDB trais	I don't think we need another carpark. I like where the carpark is currently     - I don't think this spot needs a cafe. I think Kelvin Heights needs a cafe but this should be at Bayview not Jardine Park     - sort the flying fox out. I don't think it needs a feature swing Nothing I could see.  The Riparian planting in the Wetland area. This area is mostly dry. Over the last 20 years I have only seen this area pool into a pond 3 times after long periods of rain. Its can go many years with no pooling and can be very dry.  Do not need sealed read. leave car park where it is now - leave paths as grass paths, no need to tell us where to walk - do not need main/secondary paths - nor dog park - more benches to sit and admire views - pic 4 is of a seat we put out and many people use it. Decent track down to beach on south side at eastern end.	Hope you will be keeping Pin Oak trees on driveway into park. Beautiful autumn colour and would be terrible to lose aged trees for no good reason. At one stage there were frisbee golf goals on top hilt-they did not remain. This was a good thing as a) they were an eyesore and b) don't want to be walking and having to watch out for flying frisbees. My family and I have been living in Oregon Drive for 20yrs and have used the park near enough on a daily basis. We use it to walk dogs, run, blike and more throughout the year. How go not have been living in Oregon Drive for 20yrs and have used the park near enough on a daily basis. We use it to walk dogs, run, blike and more throughout the year. How go not live for 20yrs and have used the park near enough on a daily basis. We use it to walk dogs, run, blike and more thoughout the year. How the go its natural state as much as possible with grass paths and more native planting. We feel less is more. We would like to see broom and gorse controlled which the councel has det with well over the last few years. Basic stong wooden structures for childrens play reas. A good example of this is the play ground a Queenstown Bay which was construided a few years ago. Other examples would be in Theford Forest in the UK which has very basic, robust, but fun childrens areas. Bisk tracks can definely be improved. The like that ware robuilt give thas a show the werk we have kids building large jumps which is fine but dangerous for many. These jumps can be turned into table tops which are much safer. A skills park where where children and adults can slowly build confidence the current area is great as it is untamed and not manicured. leave it natural.	Disc golf already takes up a huge amount of land. We don't see many playing disc golf. We feel the area can be and be enyoyed by many without having to think that I flying plastic objects. We certainly do not see the need to es minority when there is already ample to play with.
hie Neutral ch Inder Yes ch Inder Yes re Yes anda gelward- uson Yes teigh hill Yes	Ilike wetland planting, maybe direct water to construct a nice steam going through the park.         Still a great public area         · Ilike the idea of natural playgrounds         · Ilike the it's keeping a lot of the existing facilities         • extra toilets is a good thing         • expansion of the orchard         • plinic and BBQ area         Keeping this as a recreational space with wide open areas where locals can play and be in nature. I use this space daily for my morning walk - I love It!         Mostly         Different play spaces. Parking. Ages considered         like the vetland' idea, although it is not 'wet' year round so not sure if it will work         Yes, keep it as a green, natural space that is accessible to all for the purpose of leisure and fitness         MTB tails         Keeping the disk of course         Keeping the disk of course         Keeping the disk of course         Keeping the disk of tocurse         Keeping the disk of tocurse input from the local kids oth accel kids with avare already put in some honey bee hives?	I don't think the need another carpark. Ilike where the carpark is currently     I don't think this spot needs a cafe. It hink Kelvin Heights needs a cafe but this should be at Bayview not Jardine Park     Sort the flying fox out. I don't think it needs a feature swing Nothing I could see. The Riparian planting in the Wetland area. This area is mostly dry. Over the last 20 years I have only seen this area pool into a pond 3 times after long periods of rain. Its can go many years with no pooling and can be very dry. To not need sealed road. leave car park where it is now - leave paths as grass paths, no need to tell us where to walk - do not need main/secondray paths - no do go ark - more benches to sit and admire views - pic 4 is of a seat we put out and many people use it. Decent track down to beach on south side at eastern end More dog poo bins would be great! And maybe a watering station for fhem Nothing I can think of.	Hope you will be keeping Pin Oak trees on driveway into park. Beautiful autumn colour and would be terrible to lose aged trees for no good reason. At one stage there were frisbee golf goals on top hill- they did not remain. This was a good thing as a) they were an eyesore and b) don't want to be walking and having to watch out for flying frisbees. My family and I have been living in Oregon Drive for 20yrs and have used the park near enough on a daily basis. We use it to walk dogs, run, blike and more throughtout the year. We agree with ald of the comments from the last 2 drops ins. We definitely would like to see they in stratural state as much as possible with years paths and more native planting. We feel less is more. Basic stong wooden structures for childrens play areas. A good example of this is the play ground at Queenstown Bay which was construided a few years ago. Other examples would be in Thetford Forest in the UK which has very basic, robust, but fur childrens areas. Bilke tracks can definely be improved. The kilke that ware robuilt gut after covid is showing. A present we have kids building large jumps which is fine but dangerous for mary. These jumps can be turned into table tops which are much safer. A skills park where where children and adults can slowly build confidence	Disc golf already takes up a huge amount of land. We don't see many playing disc golf. We feel the area can be and be enyoped by many without having to think that I flying plastic objects. We certainly do not see the need to e minority when there is already ample to play with. It's good thanks for taking the time. Big project. Gem of a place
e Yes and gatward killscher Yes eigh hill Yes	Ilike wetland planting, maybe direct water to construct a nice steam going through the park.         Still a great public area         · Ilike the tifs keeping a lot of the existing facilities         • actual tifs keeping a lot of the existing facilities         • actual tifs keeping a lot of the existing facilities         • actual to the orchard         • pinci and BBQ area         Keeping this as a recreational space with wide open areas where locals can play and be in nature. I use this space daily for my morning walk - I love it!         Mostly         Different play spaces. Parking. Ages considered         like wetland idea, although it is not wet year round so not sure if it will work.         Yes, keep it as a green, natural space that is accessible to all for the purpose of leisure and fitness         MTB trails         Keeping the disk off course         Keeping the disk off course </td <td>- I don't think we need another carpark. I like where the carpark is currently - I don't think this spot needs a cafe. I think Kalvin Heights needs a cafe but this should be at Bayview not Jardine Park - sort the flying fox out. I don't think it needs a feature swing Nothing I could see. The Riparian planting in the Wetland area. This area is mostly dry. Over the last 20 years I have only seen this area pool into a pond 3 times after long periods of rain. Its can go many years with no pooling and can be very dry Do not need sealed road. leave car park where it is now - leave paths as grass paths, no need to tell us where to walk - do not need main/secondary paths - no dog park - more benches to sit and admire views - pic 4 is of a seat we put out and many people use it. Decent track down to beach on south side at eastern end. More dog poo bins would be great! And maybe a watering station for them Nothing I can think of.</td> <td>Hope you will be keeping Pin Oak trees on driveway into park. Beautiful autumn colour and would be terrible to lose aged trees for no good reason. At one stage there were frisbee golf goals on top hill- they did not remain. This was a good thing as a) they were an eyesore and b) don't want to be walking and having to watch out for flying frisbees. My family and I have been living in Oregon Drive for 20yrs and have used the park near enough on a daily basis. We use it to walk dogs, run, blike and more throughtout the year. We agree with ald of the comments from the last 2 drops ins. We definitely would like to see they in stratural state as much as possible with years paths and more native planting. We feel less is more. Basic stong wooden structures for childrens play areas. A good example of this is the play ground at Queenstown Bay which was construided a few years ago. Other examples would be in Thetford Forest in the UK which has very basic, robust, but fur childrens areas. Bilke tracks can definely be improved. The kilke that ware robuilt gut after covid is showing. A present we have kids building large jumps which is fine but dangerous for mary. These jumps can be turned into table tops which are much safer. A skills park where where children and adults can slowly build confidence</td> <td>Disc goff already takes up a huge amount of land. We don't see many playing disc goff. We feel the area can be and be enyoped by many without having to think that I flying plastic objects. We certainly do not see the need to e minority when there is already ample to play with. It's good thanks for taking the time. Big project. Gem of a place</td>	- I don't think we need another carpark. I like where the carpark is currently - I don't think this spot needs a cafe. I think Kalvin Heights needs a cafe but this should be at Bayview not Jardine Park - sort the flying fox out. I don't think it needs a feature swing Nothing I could see. The Riparian planting in the Wetland area. This area is mostly dry. Over the last 20 years I have only seen this area pool into a pond 3 times after long periods of rain. Its can go many years with no pooling and can be very dry Do not need sealed road. leave car park where it is now - leave paths as grass paths, no need to tell us where to walk - do not need main/secondary paths - no dog park - more benches to sit and admire views - pic 4 is of a seat we put out and many people use it. Decent track down to beach on south side at eastern end. More dog poo bins would be great! And maybe a watering station for them Nothing I can think of.	Hope you will be keeping Pin Oak trees on driveway into park. Beautiful autumn colour and would be terrible to lose aged trees for no good reason. At one stage there were frisbee golf goals on top hill- they did not remain. This was a good thing as a) they were an eyesore and b) don't want to be walking and having to watch out for flying frisbees. My family and I have been living in Oregon Drive for 20yrs and have used the park near enough on a daily basis. We use it to walk dogs, run, blike and more throughtout the year. We agree with ald of the comments from the last 2 drops ins. We definitely would like to see they in stratural state as much as possible with years paths and more native planting. We feel less is more. Basic stong wooden structures for childrens play areas. A good example of this is the play ground at Queenstown Bay which was construided a few years ago. Other examples would be in Thetford Forest in the UK which has very basic, robust, but fur childrens areas. Bilke tracks can definely be improved. The kilke that ware robuilt gut after covid is showing. A present we have kids building large jumps which is fine but dangerous for mary. These jumps can be turned into table tops which are much safer. A skills park where where children and adults can slowly build confidence	Disc goff already takes up a huge amount of land. We don't see many playing disc goff. We feel the area can be and be enyoped by many without having to think that I flying plastic objects. We certainly do not see the need to e minority when there is already ample to play with. It's good thanks for taking the time. Big project. Gem of a place
e Yes eigh hill Yes	Ilike wetland planting, maybe direct water to construct a nice steam going through the park.         Still a great public area         Ilike the tits keeping at to the existing facilities         • variation of the orchand         • pinci and BBQ area         Reeping this as a recreational space with wide open areas where locals can play and be in nature. I use this space daily for my morning walk - I love it!         Mostly         Different play spaces. Parking, Ages considered         like wetland idea, although it is not wet year round so not sure if it will work         Yes, keep it as a green, natural space that is accessible to all for the purpose of leisure and fitness         MTB trais         Keeping the disk goff coruse         Keeping the disk goff fourdy         Expansion of the existing fuil there are a number of dedicated blie jump parks in the basin, and the track does not need to acknowledge that there are a number of dedicated blie jump parks in the basin, and the track does not need do acknowledge that there are a number of dedicated blie jump parks in the basin, and the track does not need to be acknowledge that there are a number of dedicated blie jump parks in the basin, and the track does not n	I don't think we need another carpark. I like where the carpark is currently     - I don't think this spot needs a cafe. I think Kelvin Heights needs a cafe but this should be at Bayview not Jardine Park     - sort the flying fox out. I don't think it needs a feature swing     Nothing I could see.     The Riparian planting in the Wetland area. This area is mostly dry. Over the last 20 years I have only seen this area pool into a pond 3     times after long periods of rain. Its can go many years with no pooling and can be very dry.     Do not need sealed road. I leave car park where it is now - leave paths as grass paths, no need to tell us where to walk - do not need     main/secondary paths - no dog park - more benches to sit and admire views - pic 4 is of a seat we put out and many people use It.     Decent track down to beach on south side at eastern end.     More dog poo bins would be great! And maybe a watering station for them     Nothing I can think of.     The one fields at the eastern side of the park have been used for years as an unofficial dog park. The area is becoming increasingly     popular with dog owners using the paddocks to allow their dogs to run off-lead, chase rabibis and learn to socialise. Putting a children's     playground it the dog walking area would be a mistake. Dogs off lead with kids and bikes et aren't always a good mix. Can we get rid of     playground # 97     You have a wetland area noted at #12. This area is only a wetland area in the spring, and the rest of the year is dry and filed with rabbit	Hope you will be keeping Pin Oak trees on driveway into park. Beautiful autumn colour and would be terrible to lose aged trees for no good reason. At one stage there were frisbee golf goals on top hill- they did not remain. This was a good thing as a) they were an eyesore and b) don't want to be walking and having to watch out for flying frisbees. My family and I have been living in Oregon Drive for 20yrs and have used the park near enough on a daily basis. We use it to walk dogs, run, blike and more throughtout the year. We agree with ald of the comments from the last 2 drops ins. We definitely would like to see they in stratural state as much as possible with years paths and more native planting. We feel less is more. Basic stong wooden structures for childrens play areas. A good example of this is the play ground at Queenstown Bay which was construided a few years ago. Other examples would be in Thetford Forest in the UK which has very basic, robust, but fur childrens areas. Bilke tracks can definely be improved. The kilke that ware robuilt gut after covid is showing. A present we have kids building large jumps which is fine but dangerous for mary. These jumps can be turned into table tops which are much safer. A skills park where where children and adults can slowly build confidence	Disc goff already takes up a huge amount of land. We don't see many playing disc goff. We feel the area can be and be enyoped by many without having to think that I flying plastic objects. We certainly do not see the need to e minority when there is already ample to play with. It's good thanks for taking the time. Big project. Gem of a place
ie Neutral h Inder Yes ard Lambert Yes vda gatward, Neutral Klitscher Yes sigh hill Yes	Ilike wetland planting, maybe direct water to construct a nice steam going through the park.         Still a great public area         Ilike the tits keeping at to the existing facilities         • variation of the orchand         • pinci and BBQ area         Reeping this as a recreational space with wide open areas where locals can play and be in nature. I use this space daily for my morning walk - I love it!         Mostly         Different play spaces. Parking, Ages considered         like wetland idea, although it is not wet year round so not sure if it will work         Yes, keep it as a green, natural space that is accessible to all for the purpose of leisure and fitness         MTB trais         Keeping the disk goff coruse         Keeping the disk goff fourdy         Expansion of the existing fuil there are a number of dedicated blie jump parks in the basin, and the track does not need to acknowledge that there are a number of dedicated blie jump parks in the basin, and the track does not need do acknowledge that there are a number of dedicated blie jump parks in the basin, and the track does not need to be acknowledge that there are a number of dedicated blie jump parks in the basin, and the track does not n	I don't think the need another carpark. like where the carpark is currently I don't think this spot needs a cafe. I think Kelvin Heights needs a cafe but this should be at Bayview not Jardine Park Soft the flying fox out. I don't think it needs a feature swing Nothing I could see. The Riparian planting in the Wetland area. This area is mostly dry. Over the last 20 years I have only seen this area pool into a pond 3 times after long periods of rain. Its can go many years with no pooling and can be very dry. Do not need sealed road. Leave car park where it is now - leave paths as grass paths, no need to tell us where to walk - do not need main/secondary paths - no do go ark - more benches to sit and admite views - pic 4 is of a seat we put out and many people use it. Decent track down to beach on south side at eastern end. More dog poo bins would be great! And maybe a watering station for them Nothing I can think of. The open fields at the eastem side of the park have been used for years as an unofficial dog park. The area is becoming increasingly popular with dog owners using the paddocks to allow their dogs to run off-lead, chase rabbils and learn to socialise. Putting a children's playground if the dog walking area would be a mistake. Dogs off lead with kids and bikes et caren't always a good mic. Can we get rid of playground # 9?	Hope you will be keeping Pin Oak trees on driveway into park. Beautiful autumn colour and would be terrible to lose aged trees for no good reason. At one stage there were frisbee golf goals on top hill- they did not remain. This was a good thing as a) they were an eyesore and b) don't want to be walking and having to watch out for flying frisbees. My family and have been living in Oregon Drive for 20yrs and have used the park near enough on a daily basis. We use it to walk dogs, run, blike and more throughout the year. We agree with ald of the comments from the last 2 drops ins. We definitely would like to see through they lave print. The was a good bing as a print was the set in structural state as much as possible with years they definitely would like to see through they area. A good example of this is the puly ground a Cuenstrom Bay which was constructed a few years ago. Other examples would be in Thetford Forest in the UK which has very basis, robust, but fur childrens area. Biske tracks can definely be improved. The like that ware should pather work after could is house. We would confidence areas a specific the UK which has very basis, robust, but fur childrens areas. Biske tracks can definely be improved. The like that was robuilt path after covid is housed, may have where children and adults can slowly build confidence. The current area is great as it is untamed and not manicured. Leave it natural. It was a built be able to be current plan [I dog friendly area would be amazing as my whippet loves coming here for walks I really like the current plan [I dog friendly area would be amazing as my whippet loves coming here for walks I really like the current plan [I dog friendly area would be amazing as my whippet loves coming here for walks I really like the current plan [I dog friendly area would be amazing as my whippet loves coming here for walks [I really like the current plan [I dog friendly area would be amazing as my whippet loves coming here for walks [I really like the current plan [I dog friendly ar	Disc goff already takes up a huge amount of land. We don't see many playing disc goff. We feel the area can be and be enyoyed by many without hwing to think that I flying plastic objects. We certainly do not see the need to eminority when there is already ample to play with. It's good thanks for taking the time. Big project. Gem of a place
ie Neutral i Neu	Ilike wetland planting, maybe direct water to construct a nice steam going through the park.         Still a great public area         · link that life keeping a lot of the existing facilities         · ack to tolets is a good thing         · spansion of the orchard         · pincic and BBQ area         Reeping this is a a recreational space with wide open areas where locals can play and be in nature. I use this space daily for my morning wak - I love it!         Mostly         Different play spaces. Parking. Ages considered         like twelland idea, although I is not 'wet' year round so not sure if it will work.         Yes, keep I as a green, natural space that is accessible to all for the purpose of leisure and fitness         MTB trails         Meeping the disk golf course         Keeping the disk golf course         <	I don't think we need another carpark. like where the carpark is currently     I don't think this spot needs a cafe. It think Kelvin Heights needs a cafe but this should be at Bayview not Jardine Park     Sort the flying fox out. I don't think it needs a feature swing     Nothing I could see.     The Riparian planting in the Wetland area. This area is mostly dry. Over the last 20 years I have only seen this area pool into a pond 3     times after long periods of rain. Its can go many years with no pooling and can be very dry.     Do not need sealed road. I leave car park where it is now - leave paths as grass paths, no need to tell us where to walk - do not need     main/secondary paths - no do go are to sol at an damite views - pic 4 is of a seat we put out and many people use it.     Decent track down to beach on south side at eastern end.     More dog poo bins would be great! And maybe a watering station for them     Nothing I can think of.     The open fields at the eastem side of the park have been used for years as an unofficial dog park. The area is becoming increasingly     poylar with dog owners using the paddocks to allow their dogs to run off-lead, chase rabbits and learn to socialise. Putting a children's     playround in the dog walking area would be a mistake. Dogs off lead with kids and bikes et aren't always a good mik. Can we get rid of     playround # 9?     You have a vetland area noted at #12. This area is only a wetland area in the spring, and the rest of the year is dry and filed with rabbit     turrows. How are you propsing to change this to a permanent wetland? I'm not sure that riparing planting alone will change it. The     water needs to come from somewhere.     Jardine swing and slide #0. It's a push to say that the swing gives the impression of flying out over the lake. Its positioned on a hill by a     disc goff tee. I feel like a swing and slide would be better positioned by the nature playround # 1. The like are bester solitoned by the nature playround # 1. The     water mee	Hope you will be keeping Pin Oak trees on driveway into park. Beautiful autumn colour and would be terrible to lose aged trees for no good reason. At one stage there were frisbee golf goals on top hill- they did not remain. This was a good thing as a) they were an eyesore and b) don't want to be walking and having to watch out for flying frisbees.         My family and have been living in Oregon Drive for 20yrs and have used the park near enough on a daily basis. We use it to walk dogs, run, bike and more throughbut the year.         We definitely would like to see through the last 2 drops ins.         We definitely would like to see they first and taste as much as possible with grass paths and more native planting. We feel less is more.         We wood structures for children play areas. A good example of this is the play ground 2 dueenstown Bay which was constructed a few years ago. Other examples would be in Thetford Forest in the UK which has very basic, robust, but fun childrens areas.         Bike tracks can definetly be improved. The kike that was robuilt path after covid is shorking. At present we have kids building large jumps which is fine but dangerous for mary. These jumps can be turned into table tops which are much safer. A skills park where where children and adults can slowly build confidence         -       -         the current area is great as it is untamed and not manicured. leave it natural.         -       -         It hink you say it quite well in your proposal "Jardine Park is classified as a community park. An area of open space that provides a variety of informal necreation experiences." The emphasis should be on INFORMAL I would had to see the park become overedeveloped. A huge part of its papel is its	Disc goff already takes up a huge amount of land. We don't see many playing disc goff. We feel the area can be and be enyoyed by many without having to think that I flying plastic objects. We certainly do not see the need to e minority when there is already ample to play with. It's good thanks for taking the time. Big project. Gem of a place
ie Neutral ie Neutral i hInder Yes ard Lambert Yes vason	Ilike wetland planting, maybe direct water to construct a nice steam going through the park.         Still a great public area         · link that life keeping a lot of the existing facilities         · ack to tolets is a good thing         · spansion of the orchard         · pincic and BBQ area         Reeping this is a a recreational space with wide open areas where locals can play and be in nature. I use this space daily for my morning wak - I love it!         Mostly         Different play spaces. Parking. Ages considered         like twelland idea, although I is not 'wet' year round so not sure if it will work.         Yes, keep I as a green, natural space that is accessible to all for the purpose of leisure and fitness         MTB trails         Meeping the disk golf course         Keeping the disk golf course         <	I don't think the need another carpark. like where the carpark is currently     I don't think this spot needs a cafe. Ithink Kelvin Heights needs a cafe but this should be at Bayview not Jardine Park     soft the flying fox out. I don't think it needs a feature swing     Nothing I could see.     The Riparian planting in the Wetland area. This area is mostly dry. Over the last 20 years I have only seen this area pool into a pond 3     times after long periods of rain. Its can go many years with no pooling and can be very dry.     Do not need sealed road. I leave carp ark where it is now - leave paths as grass paths, no need to tell us where to walk - do not need     main/secondary paths - no do go ark - more benches to sit and admite views - pic 4 is of a seat we put out and many people use it.     Decent track down to beach on south side at eastern end.     More dog poo bins would be great! And maybe a watering station for them     Nothing I can think of.     The open fields at the eastem side of the park have been used for years as an unofficial dog park. The area is becoming increasingly     poylar with dog owners using the paddocks to allow their dogs to run off-lead, chase rabbits and learn to socialise. Putting a children's     playround in the dog walking area would be a mistake. Dogs off lead with kids and bikes et arent always a good mic. Can we get rid of     playround # 9?     You have a vetland area noted at #12. This area is only a wetland area in the spring, and the rest of the year is dry and filled with rabbit     turrows. How are you proposing to change this to a permanent wetland? I'm not sure that riparing planting alone will change it. The     water needs to come from somewhere.     Jardine swing and slide exit be better positioned by the nature playround # 10. It is a push to be ay that the swing gives the impression of flying out over the lake. Is positioned on a hill by a     disc goff tee. I real its area is only a wetland area in the spring, and the rest of the ges is dry and filled	Hope you will be keeping Pin Oak trees on driveway into park. Beautiful autumn colour and would be terrible to lose aged trees for no good reason. At one stage there were frisbee golf goals on top hilt-they did not remain. This was a good thing as a) they were an eyesore and b) don't want to be walking and having to watch out for flying frisbees. My family and have been living in Oregon Drive for 20yrs and have used the park near enough on a daily basis. We use it to walk dogs, run, bike and more throughout the year. We definitely would like to see through the year. We definitely would like to see they fin stratus that as much as possible with grass paths and more native planting. We feel less is more. We would like to see broom and gorse controlled which the council has delt with well over the last few years. Basic strong wood is structures of rolliders play areas. A good example of this is the play ground 12 dueenstown Bay which was constructed a few years ago. Other examples would be in Thetford Forest in the UK which has very basic, robust, but fun childrens areas. Bilke tracks can definely be improved. The kike that was rebuilt griat der coid is shorking. At present we have kids building large jumps which is fine but dangerous for many. These jumps can be turned into table tops which are much safer. A skills park where where children and adults can slowly build confidence	Disc goff already takes up a huge amount of land. We don't see many playing disc goff. We feel the area can be and be enyoyed by many without having to think that I flying plastic objects. We certainly do not see the need to exmininoitly when there is already ample to play with. It's good thanks for taking the time. Big project. Gem of a place It's good thanks for taking the time. Big project. Gem of a place No No The Peace sign was shown on some proposals but not on the current one. It's become a bit of a local icon, and I the great to retain it. Penhaps there could be an information panel at the gate that accesses that paddock explaining the times bit of guerilla gardening? Carparking is already used as parking space by Jardine Park users. There is an information panel the sense to be able to park at the entrance.
ie Neutral i  Neutral	Ilike wetland planting, maybe direct water to construct a nice steam going through the park.         Still a great public area         Ilike the idea of natural playgrounds         Ilike the it's keeping a lot the existing facilities         extra toilets is a good thing         expansion of the orchang         pinnic and BBQ area         Keeping this as a recreational space with wide open areas where locals can play and be in nature. I use this space daily for my morning waik - I love it!         Mostly         Different play spaces. Parking, Ages considered         Ike Vetland' idea, although it is not wet' year round so not sure if it will work.         Yes, keep it as a green, natural space that is accessible to all for the purpose of leisure and fitness         MTB trais         Keeping the disk goff course Keeping it dog friendly         Expansion of the existing rule recorach-Prahags a herry patch and some honey be hives?         Bike jump area – leis get some input from the local kids who have already put in some hard mahi buking it. But we also need to acknowledge that there are a number of dedicated bike jump parks in the basin, and the track does not need to be extensive.         Covered BBQ/Picnic areas would be great and I think you have them in the right spots.	<ul> <li>I don't think we need another carpark. If ke where the carpark is currently         <ul> <li>I don't think this spot needs a cafe. It think Kelvin Heights needs a cafe but this should be at Bayview not Jardine Park             <ul> <li>soft the flying fox out. I don't think it needs a feature swing</li> </ul> </li> </ul> </li> <li>Nothing I could see.         <ul> <li>The Riparian planting in the Welland area. This area is mostly dry. Over the last 20 years I have only seen this area pool into a pond 3 times after long periods of rain. Its can go many years with no pooling and can be very dry.</li> </ul> </li> <li>To not need sealed road. I leave car park where it is now - leave paths as grass paths, no need to tell us where to walk - do not need main/secondray paths - no do go path - more benches to sil and admire views - pic 4 is of a seat we put out and many people use it. Decent track down to beach on south side at eastern end.</li> </ul> <li>More dog poo bins would be great! And maybe a watering station for them</li> <li>Nothing I can think of.</li> <li>The open fields at the eastem side of the park have been used for years as an unofficial dog park. The area is becoming increasingly popular with dog owners using the paddocks to allow their dogs to run off-lead, chase rabbits and learn to socialise. Putting a children's playround if the dog walking area would be a mistake. Dogs off lead with kids and bikes et aren't always a good mic. Can we get rid of playround # 9?</li> <li>You have a vetland area noted at #12. This area is only a wetland area in the spring, and the rest of the year is dry and filled with rabbit parware your propsing to change this to a permanent wetland? I'm not sure that riparing plannum in the dow and line and alide would be better positioned by the nature playround # 10?</li> <li>You have a vetland area noted at #12. This area is only</li>	Hope you will be keeping Pin Oak trees on driveway into park. Beautiful autumn colour and would be terrible to lose aged trees for no good reason. At one stage there were frisbee golf goals on top hilt-they did not remain. This was a good thing as a) they were an eyesore and b) don't want to be walking and having to watch out for flying frisbees. My family and have been living in Oregon Drive for 20yrs and have used the park near enough on a daily basis. We use it to walk dogs, run, bike and more throughout the year. We definitely would like to see through the year. We definitely would like to see they fin stratus that as much as possible with grass paths and more native planting. We feel less is more. We would like to see broom and gorse controlled which the council has delt with well over the last few years. Basic strong wood is structures of rolliders play areas. A good example of this is the play ground 12 dueenstown Bay which was constructed a few years ago. Other examples would be in Thetford Forest in the UK which has very basic, robust, but fun childrens areas. Bilke tracks can definely be improved. The kike that was rebuilt griat der coid is shorking. At present we have kids building large jumps which is fine but dangerous for many. These jumps can be turned into table tops which are much safer. A skills park where where children and adults can slowly build confidence	Disc goff already takes up a huge amount of land. We don't see many playing disc goff. We feel the area can be and be enyoyed by many without having to link that I flying plastic objects. We certainly do not see the need to eminionity when there is already ample to play with. It's good thanks for taking the time. Big project. Gem of a place It's good thanks for taking the time. Big project. Gem of a place No No The Peace sign was shown on some proposals but not on the current one. It's become a bit of a local icon, and I ti great to retain it. Perhaps there could be an information panel at the gate that packock explaining the times bit of guerilla gardening? Carparking is already running out on sumy days by the termis court. There could be additional parking formalised I tel of the entrance. This is already used as parking space by Jardine Park users. There is an information panel th sense to be able to park at the entrance.
e Neutral Neut	Ilike wetland planting, maybe direct water to construct a nice steam going through the park.         Still a great public area         1 like the idea of natural playgrounds         1 like the idea of natural playgrounds         1 like the iffs keeping a lot of the existing facilities         expansion of the orchard         Bill is a a recreational space with wide open areas where locals can play and be in nature. I use this space daily for my morning wak - I love it!         Mostly         Different play spaces. Parking. Ages considered         Ike Vetland Idea, although It is not 'wet' year round so not sure if it will work.         Yes, keeping the did gol course         Keeping the did gol findly         Think the overall plan is really god. I 100% support.         Expansion of the orchard. Perhaps a berry patch and some honey bee hives?         Bike Jump area – lets get some input from the local kids who have already put in some hard mahi building it. But we also need to acknowledge that there are a number of dedicated bike jump parks in the basin, and the track does not need to be extensive.         Covered BBQ/Picnic ar	I don't think we need another carpark. I like where the carpark is currently     - I don't think this spot needs a cafe. I think Kelvin Heights needs a cafe but this should be at Bayview not Jardine Park     - sort the flying fox out. I don't think it needs a feature swing     Nothing I could see.     The Riparian planting in the Wetland area. This area is mostly dry. Over the last 20 years I have only seen this area pool into a pond 3     times after long periods of rain. Its can go many years with no pooling and can be very dry.     Do not need sealed read. leave car park where it is now - leave paths as grass paths, no need to tell us where to walk - do not need     maintisecondary paths - no dog park - more benches to sit and admite views - pic 4 is of a seat we put out and many people use it.     Decent track down to beach on south side at eastern end.     More dog poo bins would be great! And maybe a watering station for them     Nothing I can think of.     The opin fields at the eastern side of the park have been used for years as an unofficial dog park. The area is becoming increasingly     popular with dog owners using the paddocks to allow their dogs to run off-lead, chase rabits and learn to socialise. Putting a children's     playground if 9?     You have a wetland area noted at #12. This area is only a wetland area in the spring, and the rest of the year is dry and filled with rabbit     burrows. How are you proposing to change this to a permanent wetland? I'm not sure that riparian planting alone will change it. The     water meeds to come form somewhere.     Jardine swing and silde #10. It's a push to say that the swing gives the impression of flying out over the lake. Its positioned on a hill by a     disc golf tee. I feel like a swing and silde better positioned by the nature playground #8, where the kids are going to be. Easier     access as well of a cafe, perhaps a grassed area or hub with seating and with power access that could be used by a coffee cart or food trucks? It	Hope you will be keeping Pin Oak trees on driveway into park. Beautiful autumn colour and would be terrible to lose aged trees for no good reason. At one stage there were frisbee golf goals on top hilt-they did not remain. This was a good thing as a) they were an eyesore and b) don't want to be walking and having to watch out for flying frisbees. My family and have been living in Oregon Drive for 20yrs and have used the park near enough on a daily basis. We use it to walk dogs, run, bike and more throughout the year. We definitely would like to see through the year. We definitely would like to see they fin stratus that as much as possible with grass paths and more native planting. We feel less is more. We would like to see broom and gorse controlled which the council has delt with well over the last few years. Basic strong wood is structures of rolliders play areas. A good example of this is the play ground 12 dueenstown Bay which was constructed a few years ago. Other examples would be in Thetford Forest in the UK which has very basic, robust, but fun childrens areas. Bilke tracks can definely be improved. The kike that was rebuilt griat der coid is shorking. At present we have kids building large jumps which is fine but dangerous for many. These jumps can be turned into table tops which are much safer. A skills park where where children and adults can slowly build confidence	Disc goff already takes up a huge amount of land. We don't see many playing disc goff. We feel the area can be and be enyoyed by many without having to think that I flying plastic objects. We certainly do not see the need to eminority when there is already ample to play with. It's good thanks for taking the time. Big project. Gem of a place
ie Neutral iii Neutral iii Neutral iii Neutral iii Neutral ard Lambert Yes e Yes e Yes eigh hill Yes Appleby Yes	Ilike wetland planting, maybe direct water to construct a nice steam going through the park.         Still a great public area         · link the idea of natural playgrounds         · link the idea of natural playgrounds         · scansion of the orchard         · picnic and BBQ area         Reeping this is a recreational space with wide open areas where locals can play and be in nature. I use this space daily for my morning wak - I low it!         Mostly         Different play spaces. Parking. Ages considered         Ike Vetland' idea, although it is not 'wet' year round so not sure if it will work.         Yes, keep it as a green, natural space that is accessible to all for the purpose of leisure and fitness         MTB trais         Keeping the disk golf course         Keeping the	<ul> <li>I don't think we need another carpark. like where the carpark is currently</li> <li>I don't think this spot needs a cafe. I think Kelvin Heights needs a cafe but this should be at Bayview not Jardine Park</li> <li>Sort the flying fox out. I don't think it needs a feature swing</li> </ul> Nothing I could see. The Riparian planting in the Wetland area. This area is mostly dry. Over the last 20 years I have only seen this area pool into a pond 3 times after long periods of rain. Its can go many years with no pooling and can be very dry. To not need sealed road. Leave car park where it is now - leave paths as grass paths, no need to tell us where to walk - do not need main/secondary paths - no do go park - more benches to sit and admire views - pic 4 is of a seat we put out and many people use it. Decent track down to beach on south side at eastern end. More dog poo bins would be great! And maybe a watering station for them Nothing I can think of. The open fields at the eastem side of the park have been used for years as an unofficial dog park. The area is becoming increasingly popular with dog owners using the paddocks to allow their dogs to run off-lead, chase rabbits and learn to socialise. Putting a children's playround in the dog walking area would be a mistake. Dogs off lead with kids and bikes et aren't always a good mic. Can we get rid of playround # 9? You have a veeland area noted at #12. This area is only a wetland area in the spring, and the rest of the year is dry and filled with rabbit horrows. How are you proposing to change this to a permanent wetland? I'm not sure that riparing planding in due with rabbit barrows. How are you proposing a lide with is to a permanent wetland? I'm not sure that riparing planding and will change it. The water needs to come from somewhere. Jardine swing and silde #0. It's a push to say that the swing gives the impression of flying out over the lake. Its positioned on a hill by a disc opting the to thorm. <	Hope you will be keeping Pin Oak trees on driveway into park. Beautiful autumn colour and would be terrible to lose aged trees for no good reason. At one stage there were frisbee golf goals on top hilt-they did not remain. This was a good thing as a) they were an eyesore and b) don't want to be walking and having to watch out for flying frisbees. My family and have been living in Oregon Drive for 20yrs and have used the park near enough on a daily basis. We use it to walk dogs, run, bike and more throughout the year. We definitely would like to see through the year. We definitely would like to see they fin stratus that as much as possible with grass paths and more native planting. We feel less is more. We would like to see broom and gorse controlled which the council has delt with well over the last few years. Basic strong wood is structures of rolliders play areas. A good example of this is the play ground 12 dueenstown Bay which was constructed a few years ago. Other examples would be in Thetford Forest in the UK which has very basic, robust, but fun childrens areas. Bilke tracks can definely be improved. The kike that was rebuilt griat der coid is shorking. At present we have kids building large jumps which is fine but dangerous for many. These jumps can be turned into table tops which are much safer. A skills park where where children and adults can slowly build confidence	Disc goff already takes up a huge amount of land. We don't see many playing disc goff. We feel the area can be and be enyoyed by many without having to think that I flying plastic objects. We certainly do not see the need to eminority when there is already ample to play with. It's good thanks for taking the time. Big project. Gem of a place
hie kutral hie kutral ch Inder Yes anard Lambert Yes anard Lambert Yes anda gatWar kutral yapabeby Yes Yes Yes Yes	Ilike wetland planting, maybe direct water to construct a nice steam going through the park.         Still a great public area         · Ilike the lide of natural playgrounds         · Ilike the lide of natural playgrounds         · Ilike the life Skeping at lot the existing facilities         · expansion of the orchand         Mostly         Different play spaces. Parking. Ages considered         like Verstand idea, although it is not 'wet' year round so not sure if it will work.         Yes, keep it as a green, natural space that is accessible to all for the purpose of leisure and fitness         MTB brails         Kreeping the disk polf course         Kreeping the disk polf course <tr< td=""><td>I don't think we need another carpark. like where the carpark is currently I don't think this spot needs a cafe. I think Kelvin Heights needs a cafe but this should be at Bayview not Jardine Park - sort the flying fox out. I don't think it needs a feature awing Nothing I could see. The Riparian planting in the Wetland area. This area is mostly dry. Over the last 20 years I have only seen this area pool into a pond 3 times after long periods of rain. Its can go many years with no pooling and can be very dry. Do not need sealed road. Leave car park where it is now - leave paths as grass paths, no need to tell us where to walk - do not need main/secondary paths - no dog park - nore benches to sit and admire views - pic 4 is of a seat we put out and many people use it. Decent track down to beach on south side at eastern end. More dog poo bins would be great! And maybe a watering station for them Nothing I can think of. The eqn fields at the eastem side of the park have been used for years as an unofficial dog park. The area is becoming increasingly popular with dog owners using the paddocks to allow their dogs to run off-lead, chase rabbits and learn to sociales. Can we get rid of playorouni the dog walking area would be a mistake. Dogs off lead with kids and bikes et arent always a good mix. Can we get rid of playorouni # 97 You have a wetland area noted at #12. This area is only a wetland area in the spring, and the rest of the year is dry and filled with rabbit tarrows. How are you orposing to change this to a permanent wetland? I'm not sure that riparian planting alone will change it. The water needs to come form somewhere. Jardine awing and side #142. This area is only a wetland area in the spring, and the rest of the year is dry and filled with rabbit tarrows. How are you orposing to change this to a permanent wetland? I'm not sure that riparian planting alone will change it. The water needs to come form somewhere. Jardine awing and side #1610. Its a push to say that the exing gives the inspression of flying</td><td>Hope you will be keeping Pin Oak trees on driveway into park. Beauliful autumn colour and would be terrible to lose apad trees for no good reason. At one stage there were frisbes golf goals on top hill-they did not remain. This was a good thing as a) they were an eyesore and b) don't want to be walking and having to watch out for flying frisbees. My family and I have been living in Oregon Drive for 20yrs and have used the park near enough on a daily basis. We use it to walk dogs, run, takks and more throughout the year. We agree with alot of the comments from the last 2 drops ins. We definitely would like to see through they is natural state as much as possible with grass paths and more native planting. We feel less is more. We definitely would like to see through and they are as. Agood example of this is the play ground 1 Cueenstown Bay which was constructed a few years ago. Other examples would be in Theford Forest in the UK which has very basic, robust, but fun childrens areas. Bible tracks can definely be improved. The kike that was rebuilt gata fare corid is shored, a Lesenstown Bay which was constructed a few years ago. Other examples would be in Theford Forest in the UK which has very basic, robust, but fun childrens areas. Bible tracks can definely be improved. The kike that was rebuilt gata fare corid is shored, a Lesenst we have kids building large jumps which is the but diangerous for many. These jumps can be turned into table tops which are much safer. A skits park where where children and adults can slowly build confidence *. the current area is great as it is untamed and not manicured. leave it natural. Just keeping a big dog friendly area would be amazing as my whippet loves coming here for walks I really like the current plan I think you say it quite well in your proposal <sup>*</sup> Jardine Park is classified as a community park. An area of open space that provides a variety of informal recreation experiences<sup>*</sup>. The emphasis should be on INFORMAL. Iwould hate to see the park become</td><td>Disc goff already takes up a huge amount of land. We don't see many playing disc goff. We feel the area can be and be enyoyed by many without having to think that I flying plastic objects. We certainly do not see the need to e minority when there is already ample to play with. It's good thanks for taking the time. Big project. Gem of a place</td></tr<>	I don't think we need another carpark. like where the carpark is currently I don't think this spot needs a cafe. I think Kelvin Heights needs a cafe but this should be at Bayview not Jardine Park - sort the flying fox out. I don't think it needs a feature awing Nothing I could see. The Riparian planting in the Wetland area. This area is mostly dry. Over the last 20 years I have only seen this area pool into a pond 3 times after long periods of rain. Its can go many years with no pooling and can be very dry. Do not need sealed road. Leave car park where it is now - leave paths as grass paths, no need to tell us where to walk - do not need main/secondary paths - no dog park - nore benches to sit and admire views - pic 4 is of a seat we put out and many people use it. Decent track down to beach on south side at eastern end. More dog poo bins would be great! And maybe a watering station for them Nothing I can think of. The eqn fields at the eastem side of the park have been used for years as an unofficial dog park. The area is becoming increasingly popular with dog owners using the paddocks to allow their dogs to run off-lead, chase rabbits and learn to sociales. Can we get rid of playorouni the dog walking area would be a mistake. Dogs off lead with kids and bikes et arent always a good mix. Can we get rid of playorouni # 97 You have a wetland area noted at #12. This area is only a wetland area in the spring, and the rest of the year is dry and filled with rabbit tarrows. How are you orposing to change this to a permanent wetland? I'm not sure that riparian planting alone will change it. The water needs to come form somewhere. Jardine awing and side #142. This area is only a wetland area in the spring, and the rest of the year is dry and filled with rabbit tarrows. How are you orposing to change this to a permanent wetland? I'm not sure that riparian planting alone will change it. The water needs to come form somewhere. Jardine awing and side #1610. Its a push to say that the exing gives the inspression of flying	Hope you will be keeping Pin Oak trees on driveway into park. Beauliful autumn colour and would be terrible to lose apad trees for no good reason. At one stage there were frisbes golf goals on top hill-they did not remain. This was a good thing as a) they were an eyesore and b) don't want to be walking and having to watch out for flying frisbees. My family and I have been living in Oregon Drive for 20yrs and have used the park near enough on a daily basis. We use it to walk dogs, run, takks and more throughout the year. We agree with alot of the comments from the last 2 drops ins. We definitely would like to see through they is natural state as much as possible with grass paths and more native planting. We feel less is more. We definitely would like to see through and they are as. Agood example of this is the play ground 1 Cueenstown Bay which was constructed a few years ago. Other examples would be in Theford Forest in the UK which has very basic, robust, but fun childrens areas. Bible tracks can definely be improved. The kike that was rebuilt gata fare corid is shored, a Lesenstown Bay which was constructed a few years ago. Other examples would be in Theford Forest in the UK which has very basic, robust, but fun childrens areas. Bible tracks can definely be improved. The kike that was rebuilt gata fare corid is shored, a Lesenst we have kids building large jumps which is the but diangerous for many. These jumps can be turned into table tops which are much safer. A skits park where where children and adults can slowly build confidence *. the current area is great as it is untamed and not manicured. leave it natural. Just keeping a big dog friendly area would be amazing as my whippet loves coming here for walks I really like the current plan I think you say it quite well in your proposal <sup>*</sup> Jardine Park is classified as a community park. An area of open space that provides a variety of informal recreation experiences <sup>*</sup> . The emphasis should be on INFORMAL. Iwould hate to see the park become	Disc goff already takes up a huge amount of land. We don't see many playing disc goff. We feel the area can be and be enyoyed by many without having to think that I flying plastic objects. We certainly do not see the need to e minority when there is already ample to play with. It's good thanks for taking the time. Big project. Gem of a place
hie kural ku	Ilike welland planting, maybe direct water to construct a nice steam going through the park.         Still a great public area         1 like the idea of natural playgrounds         1 like the iffs keeping a lot the existing facilities         extra tollets is a good thing         expansion of the orchang         Reeping this as a recreational space with wide open areas where locals can play and be in nature. Luse this space daily for my morning wak - 1 love it!         Mostly         Different play spaces. Parking, Ages considered         like welland idea, although it is not Wel year round so not sure if it will work.         Yes, keep it as a green, natural space that is accessible to all for the purpose of leisure and fitness         MTB trails         Keeping the disk gof course	<ul> <li>I don't think we need another carpark. Like where the carpark is currently.</li> <li>I don't think this spot needs a cafe. I think Kalvin Heights needs a cafe but this should be at Bayview not Jardine Park</li> <li>sort the flying fox out. I don't think it needs a feature swing</li> <li>Nothing I could see.</li> </ul> The Riparian planting in the Wetland area. This area is mostly dry. Over the last 20 years I have only seen this area pool into a pond 3 times after long periods of rain. Its can go many years with no pooling and can be very dry. Do not need sealed road. I leave car park where it is now - leave paths as grass paths, no need to tell us where to walk - do not need main/secondary paths - no dog park - more benches to sit and admite views - pic 4 is of a seat we put out and many people use it. Decent track down to beach on south side at eastern end. More dog poo bins would be great! And maybe a watering station for them Nothing I can think of. The opin fields at the eastern side of the park have been used for years as an unofficial dog park. The area is becoming increasingly paylary and owners using the paddocks to allow their dogs tor onf-tead share ablis and leave. Put anys a good mic. Can we get if of playground it the dog waking area would be a mistake. Dogs off lead with kids and bikes etc aren't always a good mic. Can we get if of playground if # 9? You have a wetland area noted at #12. This area is only a wetland area in the spring, and the rest of the year is dry and filled with rabbit burrows. How are you proposing to change this to a permanent wetland? I'm not sure that inparing planting alone will change it. The water meets to come from somewhere. Jardine swing and slide #10. It's a push to say that the swing gives the impression of flying out over the lake. Its positioned on a hill by a disc golf tee. I feel like a awing and slide would be better positioned by the nature playground #8, where the kids are going to be. Eas	Hope you will be keeping Pin Oak trees on driveway into park. Beautiful autumn colour and would be terrible to lose aged trees for no good reason. At one stage there were frisbee golf goals on top hilt-they did not remain. This was a good thing as a) they were an eyesore and b) don't want to be walking and having to watch out for flying frisbees. My family and have been living in Oregon Drive for 20yrs and have used the park near enough on a daily basis. We use it to walk dogs, run, bike and more throughout the year. We definitely would like to see through the year. We definitely would like to see they fin stratus that as much as possible with grass paths and more native planting. We feel less is more. We would like to see broom and gorse controlled which the council has delt with well over the last few years. Basic strong wood is structures of rolliders play areas. A good example of this is the play ground 12 dueenstown Bay which was constructed a few years ago. Other examples would be in Thetford Forest in the UK which has very basic, robust, but fun childrens areas. Bilke tracks can definely be improved. The kike that was rebuilt griat der coid is shorking. At present we have kids building large jumps which is fine but dangerous for many. These jumps can be turned into table tops which are much safer. A skills park where where children and adults can slowly build confidence	Disc goff already takes up a huge amount of land. We don't see many playing disc goff. We feel the area can be and be enyoyed by many without having to think that I flying plastic objects. We certainly do not see the need to e minority when there is already ample to play with. It's good thanks for taking the time. Big project. Gem of a place
hie kutral hie kutral ch Inder Yes anard Lambert Yes anard Lambert Yes anda gatWar kutral yapabeby Yes Yes Yes Yes	Ille wetland planting, maybe direct water to construct a nice steam going through the park.         Still a great public area         · Ille the lides of natural playgrounds         · Ille the lides of play statural playgrounds         · Ille the life keeping at cold thing         · expansion of the orchand         Keeping this as a recreational space with wide open areas where locals can play and be in nature. I use this space data to the space of list orchand be accompared with wet open areas where locals can play and be in nature. I use this space that is accessible to all for the purpose of leisure and fitness         MTB trais         Kreeping the disk poli course         Kreeping the play space. Play the orchan	I don't think this spot needs a cafe. I think Kelvin Heights needs a cafe but this should be at Bayview not Jardine Park - I don't think this spot needs a cafe. I think Kelvin Heights needs a cafe but this should be at Bayview not Jardine Park - sort the flying fox out. I don't think it needs a feature awing Nothing I could see. The Riparian planting in the Wetland area. This area is mostly dry. Over the last 20 years I have only seen this area pool into a pond 3 times after long periods of rain. Its can go many years with no pooling and can be very dry. Do not need sealed road. Leave car park where it is now - leave paths as grass paths, no need to tell us where to walk - do not need main/secondary paths - no dog park - more benches to sit and admine views - pic 4 is of a seat we put out and many people use it. Decent track down to beach on south side at eastern end. More dog poo bins would be great! And maybe a watering station for them Nothing I can think d. The opn fields at the eastem side of the park have been used for years as an unofficial dog park. The area is becoming increasingly paparound in the dog walking area would be a mistake. Dogs of lead with kids and blexe to sort always a good mic. Can we get if d playoround # 9? You have a wetland area noted at #12. This area is only a wetland area in the spring, and the rest of the year is dry and filled with rabbit barrows. How are you proposing to change this to a permanent wetland? I'm not sure that riparian planting alone will change it. The water needs to come form somewhere. Jardine awing and side of the Dark have been used for years as an unofficial dog park. The area is becoming increasingly popular with dog owners using the paddocks to allow their dogs to run off-lead, chase rabbits and learn to socialise. Can we get it of playground if the dog walking area would be a missiake. Dogs off lead with kids and blexe et zerr I always a good mic. Can we get it of playground # 6? You have a wetland area noted at #12. This area is only a wetland area in	Hope you will be keeping Pin Oak trees on driveway into park. Beauliful autumn colour and would be terrible to lose apad trees for no good reason. At one stage there were frisbes golf goals on top hill-they did not remain. This was a good thing as a) they were an eyesore and b) don't want to be walking and having to watch out for flying frisbees. My family and I have been living in Oregon Drive for 20yrs and have used the park near enough on a daily basis. We use it to walk dogs, run, takks and more throughout the year. We agree with alot of the comments from the last 2 drops ins. We definitely would like to see through they is natural state as much as possible with grass paths and more native planting. We feel less is more. We definitely would like to see through and they are as. Agood example of this is the play ground 1 Cueenstown Bay which was constructed a few years ago. Other examples would be in Theford Forest in the UK which has very basic, robust, but fun childrens areas. Bible tracks can definely be improved. The kike that was rebuilt gata fare corid is shored, a Lesenstown Bay which was constructed a few years ago. Other examples would be in Theford Forest in the UK which has very basic, robust, but fun childrens areas. Bible tracks can definely be improved. The kike that was rebuilt gata fare corid is shored, a Lesenst we have kids building large jumps which is the but diangerous for many. These jumps can be turned into table tops which are much safer. A skits park where where children and adults can slowly build confidence *. the current area is great as it is untamed and not manicured. leave it natural. Just keeping a big dog friendly area would be amazing as my whippet loves coming here for walks I really like the current plan I think you say it quite well in your proposal <sup>*</sup> Jardine Park is classified as a community park. An area of open space that provides a variety of informal recreation experiences <sup>*</sup> . The emphasis should be on INFORMAL. Iwould hate to see the park become	Disc goff already takes up a huge amount of land. We don't see many playing disc goff. We feel the area can be and be enyoped by many without having to think that I flying plastic objects. We certainly do not see the need to eminority when there is already ample to play with. It's good thanks for taking the time. Big project. Gem of a place No No The Peace sign was shown on some proposals but not on the current one. It's become a bit of a local icon, and 1 ti great to retain It. Perhaps there could be an information panel at the gate that accesses that paddock explaining the tibs bit of guerila gardening? Carparking is already maxing out on sunny days by the tennis court. There could be additional parking formalised I left of the entrance. This is already used as parking space by Jardine Park users. There is an information panel the sense to be able to park at the entrance.
hie Vestor hard Lambert Ves hard Lambert Ves vestor s Kilscher Ves vestor s Kilscher Ves vestor vest	Ille wetland planting, maybe direct water to construct a nice steam going through the park.         Still a great public area         1. like the life scening al of the existing facilities         • stat totlets is a good thing         • princi and BBQ area         Reeping this a a recreational space with wide open areas where locals can play and be in nature. I use this space daily for my morning wak I low it!         Mosty         Inferent play spaces. Parking. Ages considered         Ike vetland'idea, although it is not 'wet' year round so not sure if it will work.         Yes, keep it as a green, natural space that is accessible to all for the purpose of leisure and fitness         MTB trais         Kreeping it dog fitned/)         Ithink the care lips of the orbad.         Covered BBQ.Picinic areas would be great and I think you have them in the right spots.         Covered BBQ.Picinic areas would be great and I think you have them in the right spots.         Covered BBQ.Picinic areas would be great and I think you have them in the right spots.         Covered BBQ.Picinic areas would be great and I think you have them in the right spots.         Covered BBQ.Picinic areas would be great and I think you have them in the right spots.         Covered BBQ.Picinic areas would be great and I think you have them in the right spots.         Covered BBQ.Picinic areas would be great and I think you have them in the right spots.         Covered BBQ.Picinic areas would be gre	<ul> <li>I don't think we need another carpark. Like where the carpark is currently.</li> <li>I don't think this spot needs a cafe. I think Kalvin Heights needs a cafe but this should be at Bayview not Jardine Park</li> <li>sort the flying fox out. I don't think it needs a feature swing</li> <li>Nothing I could see.</li> </ul> The Riparian planting in the Wetland area. This area is mostly dry. Over the last 20 years I have only seen this area pool into a pond 3 times after long periods of rain. Its can go many years with no pooling and can be very dry. Do not need sealed road. I leave car park where it is now - leave paths as grass paths, no need to tell us where to walk - do not need main/secondary paths - no dog park - more benches to sit and admite views - pic 4 is of a seat we put out and many people use it. Decent track down to beach on south side at eastern end. More dog poo bins would be great! And maybe a watering station for them Nothing I can think of. The opin fields at the eastern side of the park have been used for years as an unofficial dog park. The area is becoming increasingly paylary and owners using the paddocks to allow their dogs tor onf-tead share ablis and leave. Put anys a good mic. Can we get if of playground it the dog waking area would be a mistake. Dogs off lead with kids and bikes etc aren't always a good mic. Can we get if of playground if # 9? You have a wetland area noted at #12. This area is only a wetland area in the spring, and the rest of the year is dry and filled with rabbit burrows. How are you proposing to change this to a permanent wetland? I'm not sure that inparing planting alone will change it. The water meets to come from somewhere. Jardine swing and slide #10. It's a push to say that the swing gives the impression of flying out over the lake. Its positioned on a hill by a disc golf tee. I feel like a awing and slide would be better positioned by the nature playground #8, where the kids are going to be. Eas	Hope you will be keeping Pin Oak trees on driveway into park. Beauliful autumn colour and would be terrible to lose apad trees for no good reason. At one stage there were frisbes golf goals on top hill-they did not remain. This was a good thing as a) they were an eyesore and b) don't want to be walking and having to watch out for flying frisbees. My family and I have been living in Oregon Drive for 20yrs and have used the park near enough on a daily basis. We use it to walk dogs, run, takks and more throughout the year. We agree with alot of the comments from the last 2 drops ins. We definitely would like to see through they is natural state as much as possible with grass paths and more native planting. We feel less is more. We definitely would like to see through and they are as. Agood example of this is the play ground 1 Cueenstown Bay which was constructed a few years ago. Other examples would be in Theford Forest in the UK which has very basic, robust, but fun childrens areas. Bible tracks can definely be improved. The kike that was rebuilt gata fare corid is shored, a Lesenstown Bay which was constructed a few years ago. Other examples would be in Theford Forest in the UK which has very basic, robust, but fun childrens areas. Bible tracks can definely be improved. The kike that was rebuilt gata fare corid is shored, a Lesenst we have kids building large jumps which is the but diangerous for many. These jumps can be turned into table tops which are much safer. A skits park where where children and adults can slowly build confidence *. the current area is great as it is untamed and not manicured. leave it natural. Just keeping a big dog friendly area would be amazing as my whippet loves coming here for walks I really like the current plan I think you say it quite well in your proposal * Jardine Park is classified as a community park. An area of open space that provides a variety of informal recreation experiences*. The emphasis should be on INFORMAL. Iwould hate to see the park become over	Disc goff already takes up a huge amount of land. We don't see many playing disc goff. We feel the area can be and be enyoped by many without having to think that I flying plastic objects. We certainly do not see the need to eminority when there is already ample to play with. It's good thanks for taking the time. Big project. Gem of a place No No No The Peace sign was shown on some proposals but not on the current one. It's become a bit of a local icon, and I ti great to retain I. Perhaps there could be an information panel at the gate that accesses that paddock explaining the tibs bit of guerilla gardening? Carparking is already maxing out on sunny days by the tennis court. There is an information panel to sense to be able to park at the entrance. Can we have a more consultation with the Kelvin Peninsula Community Association? And perhaps with those volut Orchard Group for example) who have put a lot of time and thought into the existing Park? Jardine park is the greatest dog walking park that I know of. In its current state - i.e. undeveloped paddocks - it is frammaming here volum.
phe Neural sch Inder Ves chard Lamber Ves are Ves are Ves sklitscher Ves versphelby Ves kleyensie Neural statischer Ves versphelby Ves kleyensie Neural schlitscher Ves versphelby	Ilke welland planting, maybe direct water to construct a nice steam going through the park.         Still a great public area         1 like the like scenging al for the existing facilities         • avia to toletis is a good thing         • pinci and BBQ area         Reeping this as a recreational space with wide open areas where locals can play and be in nature. I use this space daily for my morning wak. • I lowe it!         Mostly         Different play spaces. Parking. Ages considered         Ike veeland idea, although it is not Veel year round so not sure if it will work.         Yes, keep it as a green, natural space that is accessible to all for the purpose of leisure and fitness         MTB trails         Keeping the disk off course         Keeping the di	- I don't think we need another carpark. I like where the carpark is currently - I don't think this spot needs a cale. I think Kelvin Heighs needs a cale but this should be at Bayview not Jardine Pak - sort the flying fox out. I don't think it needs a feature swing Nothing I could see. The Riparian planting in the Wetland area. This area is mostly dry. Over the last 20 years I have only seen this area pool into a pond 3 times after long partods of rain. Its can go many years with no pooling and can be very dry. To Do not need sealed road. I leave car park where it is now - leave paths as grass paths, no need to tell us where to waik - do not need mainbecordary paths - no dog park more benches to at and admine views - pic 4 is of a seat we put out and many people use it. Decent taxd. down to beach on south side at eastern ed. More dog pools would be great! And maybe a watering station for them Nothing I could set. The open fields at the eastern side of the park have been used for years as an undificial dog park. The area is becoming increasingly popular with dog corress using the paddocks to allow their dogs to run off-lead, chase rank lawe area lawe and dimerseling? You have a welland area noted at #12. This area is only a welland area in the spring, and the rest of the year is dry and filled with rabbit baryound in the dog walks, gare area only be ay on south as enterned. Instead to come them eastern side of the park have been used for years as an undificial dog park. The area is becoming increasingly popular with dog corress using the paddocks to allow their dogs to run off-lead, chase rank lawe addo mic. Can we get ind of playyound it the dog walking area area out be as instake. Dogs of flead with kids and blave et arent laways a good mic. Can we get ind of playyound #27 You have a welland area noted at #12. This area is only a welland area in the spring, and the rest of the year is dry and filled with rabbit barrene from somewhere. Instate of cared, penthaps agrassed area or hub with seating and with ho	Hope you will be keeping Pin Oak trees on driveway into park. Beauliful autumn colour and would be terrible to lose apad trees for no good reason. At one stage there were frisbes golf goals on top hill-they did not remain. This was a good thing as a) they were an eyesore and b) don't want to be walking and having to watch out for flying frisbees. My family and I have been living in Oregon Drive for 20yrs and have used the park near enough on a daily basis. We use it to walk dogs, run, takks and more throughout the year. We agree with alot of the comments from the last 2 drops ins. We definitely would like to see through they is natural state as much as possible with grass paths and more native planting. We feel less is more. We definitely would like to see through and they are as. Agood example of this is the play ground 1 Cueenstown Bay which was constructed a few years ago. Other examples would be in Theford Forest in the UK which has very basic, robust, but fun childrens areas. Bible tracks can definely be improved. The kike that was rebuilt gata fare corid is shored, a Lesenstown Bay which was constructed a few years ago. Other examples would be in Theford Forest in the UK which has very basic, robust, but fun childrens areas. Bible tracks can definely be improved. The kike that was rebuilt gata fare corid is shored, a Lesenst we have kids building large jumps which is the but diangerous for many. These jumps can be turned into table tops which are much safer. A skits park where where children and adults can slowly build confidence *. the current area is great as it is untamed and not manicured. leave it natural. Just keeping a big dog friendly area would be amazing as my whippet loves coming here for walks I really like the current plan I think you say it quite well in your proposal * Jardine Park is classified as a community park. An area of open space that provides a variety of informal recreation experiences*. The emphasis should be on INFORMAL. Iwould hate to see the park become over	Disc goff already takes up a huge amount of land. We don't see many playing disc goff. We feel the area can be grant be encycled by many without having to think that If flying plastic objects. We certainly do not see the need to enminority when there is already ample to play with. It's good thanks for taking the time. Big project. Gem of a place No No The Peace sign was shown on some proposals but not on the current one. It's become a bit of a local icon, and 1 th great to retain It. Perhaps there could be an information panel at the gate that accesses that paddock explaining the this bit of guerills gardening? Carparking is already maxing out on sumy days by the tennis court. There is an information panel the sense to be able to park at the entrance. Can we have a more consultation with the Kelvin Peninsula Community Association? And perhaps with those volun Orchard Group for example) who have put a lot of time and thought into the existing Park? Jardine park is the greatest dog waiking park that I know of. In its current state - i.e. undeveloped paddocks - it is fan animals love the freedom, and the kids objoacy love the opportunity to build their own jumps and bike tracks. It cos as is, although maybe the access read and ac park could do with a tidy up. As they get pot heled and muddy often.
phie Nutral phie Nutral sch Inder Yes chard Lambert chard	Ille wetland planting, maybe direct water to construct a nice steam going through the park.         Stille is direct public area         'Ille is direct for direct and planting is planting facilities         'Ille is direct for dore of and is a recreational space with wide open areas where locals can play and be in nature. I use this space direct water to considered         Resping this as a recreational space with wide open areas where locals can play and be in nature. I use this space dialy for my moning wak. I fow it!         Mody         Interventing the direct water open areas where locals can play and be in nature. I use this space dialy for my moning wak. I fow it!         Mody         Yes, keep it as a green, natural space that is accessible to all for the purpose of leisure and fitness         MTB table         Keeping it dog fitned)         This bar meet is a green in plat the excernal. Perhaps a barry patch and some honey be hives?         Bid purpose of the excelling full tree orchard. Perhaps a barry patch and some honey be hives?         Bid purpose is a spece in plat form the calk kids with avae already put in some hard main bubbling it. But we already put in some hard main bubbling it. But we alrea the dist order output the excelleng kids area and the track does not need to be acknowledge that there are a number of decicated bike jump parks in the basin, and the track does not need to be acknowledge that there are a number of decicated bike jump parks in the basin, and the track does not need to be acknowledge that there are a number of decicated bike jump parks in the basin, and the track does not nered to be acknowledge that there	I don't think we need another carpark. Ilike where the carpark is currently     - I don't think this spot needs a cafe. I think Kelvin Heights needs a cafe but this should be at Bayview not Jardine Park     - soft the flying for out. I don't think it needs a feature awing     Nothing I could see.     The Riparian planting in the Wetland area. This area is mostly dry. Over the last 20 years I have only seen this area pool into a pond 3     times after long periods of nain. Its can go many years with no pooling and can be very dry.     To not need sealed road. I leave car park where it is now - leave paths as grass paths, no need to tell us where to waik - do not need     main/secondary paths - no dog park - more benches to at and admire views - pic 4 is of a seat we put out and many people use it.     Decent tack town to beach on south side at eastern end.     More dog poo bins would be great! And maybe a watering station for fhem     Nothing I can think of.     The open fields at the eastern side of the park have been used for years as an unofficial dog park. The area is becoming increasingly     payarount #??     You have a welland area noted at #12. This area is only a welland area in the spring, and the rest of the year is dry and filled with rabbit     parkrows. How are you proposing to charge this to a permanent welland? I'm not sure that inparing planting along well charge it. The     water needs to come from somewhere.     Jardine eaving and side word be better position with pression of lying out over the lake. Its positioned is     law and side word be better position with pression flying out over the lake. Its positioned is     law and the dry analytic source is an early box with with ower events? I'm not sure that inparian planting along well charge it. The     water needs to come from somewhere.     Jardine eaving and side #10. I's a pash to say that the swing show the words that eaving that shows are going to be.     Easier loca cone from somewhere.     Jardine eaving and be well down in the us	Hope you will be keeping Pin Oak trees on driveway into park. Beauliful autumn colour and would be terrible to lose apad trees for no good reason. At one stage there were frisbes golf goals on top hill-they did not remain. This was a good thing as a) they were an eyesore and b) don't want to be walking and having to watch out for flying frisbees. My family and I have been living in Oregon Drive for 20yrs and have used the park near enough on a daily basis. We use it to walk dogs, run, takks and more throughout the year. We agree with alot of the comments from the last 2 drops ins. We definitely would like to see through they is natural state as much as possible with grass paths and more native planting. We feel less is more. We definitely would like to see through and they are as. Agood example of this is the play ground 1 Cueenstown Bay which was constructed a few years ago. Other examples would be in Theford Forest in the UK which has very basic, robust, but fun childrens areas. Bible tracks can definely be improved. The kike that was rebuilt gata fare corid is shored, a Lesenstown Bay which was constructed a few years ago. Other examples would be in Theford Forest in the UK which has very basic, robust, but fun childrens areas. Bible tracks can definely be improved. The kike that was rebuilt gata fare corid is shored, a Lesenst we have kids building large jumps which is the but diangerous for many. These jumps can be turned into table tops which are much safer. A skits park where where children and adults can slowly build confidence *. the current area is great as it is untamed and not manicured. leave it natural. Just keeping a big dog friendly area would be amazing as my whippet loves coming here for walks I really like the current plan I think you say it quite well in your proposal * Jardine Park is classified as a community park. An area of open space that provides a variety of informal recreation experiences*. The emphasis should be on INFORMAL. Iwould hate to see the park become over	Disc golf already takes up a huge amount of land. We don't see many playing disc golf. We feel the area can be p and be enyoyed by many without having to think that I flying plastic objects. We certainly do not see the need to ex- minority when there is already ample to play with. It's good thanks for taking the time. Big project. Gem of a place It's good thanks for taking the time. Big project. Gem of a place No The Peace sign was shown on some proposals but not on the current one. It's become a bit of a local loon, and I the great to retain I. Perhaps there could be an information panel at the gate that accesses that paddock explaining the this bit of guerilla gardening? Carparking is already maxing out on sunny days by the tennis court. There could be additional parking formalised to some consultation. This is already used as parking space by Jardine Park users. There is an information panel the sense to be able to park at the enfance. Can we have a nore consultation with the Kelvin Peninsula Community Association? And perhaps with those volun Orchard Group for example) who have put a lot of time and thought into the existing Park?
elicitation of the sector of t	Ille wetland planting, maybe direct water to construct a nice steam going through the park.         Stille is direct public area         'Ille is direct for direct and planting is planting facilities         'Ille is direct for dore of and is a recreational space with wide open areas where locals can play and be in nature. I use this space direct water to considered         Resping this as a recreational space with wide open areas where locals can play and be in nature. I use this space dialy for my moning wak. I fow it!         Mody         Interventing the direct water open areas where locals can play and be in nature. I use this space dialy for my moning wak. I fow it!         Mody         Yes, keep it as a green, natural space that is accessible to all for the purpose of leisure and fitness         MTB table         Keeping it dog fitned)         This bar meet is a green in plat the excernal. Perhaps a barry patch and some honey be hives?         Bid purpose of the excelling full tree orchard. Perhaps a barry patch and some honey be hives?         Bid purpose is a spece in plat form the calk kids with avae already put in some hard main bubbling it. But we already put in some hard main bubbling it. But we alrea the dist order output the excelleng kids area and the track does not need to be acknowledge that there are a number of decicated bike jump parks in the basin, and the track does not need to be acknowledge that there are a number of decicated bike jump parks in the basin, and the track does not need to be acknowledge that there are a number of decicated bike jump parks in the basin, and the track does not nered to be acknowledge that there	- I don't think we need another carpark. I like where the carpark is currently - I don't hink this spot needs a cafe. I think Kelvin Heights needs a cafe but this should be at Bayview not Jardine Park - soft the flying for out. I don't think it needs a feature awing Nothing I could see. The Riparian planting in the Wetland area. This area is mostly dry. Over the last 20 years I have only seen this area pool into a pond 3 times after long periods of rain. Its can go many years with no pooling and can be very dry. To not need sealed road. I leave car park where it is now - leave paths as grass paths, no need to tell us where to walk - do not need main/secondary paths - no dog park - more benches to sit and admire views - pic 4 is of a seat we put out and many people use it. Decent tack down to beach on south side at eastern erd. More dog poo bins would be great! And maybe a watering station for them Nothing I can think of. The open fields at the eastern side of the park have been used for years as an undficial dog park. The area is becoming increasingly papular with dog wares using the packots to all whe ther dogs to run of-lead; chase rabible. Putting a children's playyound #?? You have a welland area noted at #12. This area is not a wellar darea in the goring, and the rest of the year is dry and filled with rabible water needs to come from somewhere. Jardine eaving and side #10. It's a push to say that the eaving when the using the south area in blacoming increasingly payayound #?? You have a welland rarea noted at #12. This area is only a wellaed area in the goring, and the rest of the year is dry and filled with rabible water needs to come from somewhere. Jardine eaving and side #10. It's a push to say that the eaving when eavies that rights planting alone will change it. The water needs to come from somewhere. To commany weakers when the to be a permanent welland? I'm not sure that rights planting alone will change it. The water needs to come from somewhere. Jardine eaving and side #10. It's a push to say t	Hope you will be keeping Pin Oak trees on driveway into park. Beautiful autumn colour and would be terrible to lose aged trees for no good reason. At one stage there were fisible ogdi paals on top Nill- Hey did not remain. This was a good thing as a) they were an eyesore and b) dont vart to be wark too tor fifting frightees.         My family and I harop town living in Cregon Drive for 20yrs and have used the park near enough on a daily basis. We use it to wark dogs, run, likes and more trongohout the year.         We definitely word like to see the comments from the list 2 crogs ins.         We definitely word like to see the list of the park is a much as possible with grass paths and more native planting. We feel less is more.         We definitely word like to see the list is the park is a much as possible with grass paths and more native planting. We feel less is more.         We definitely word like to see the list is the park of the iso the park ground a Queenstom Bay which was constructed a few years.         Basic storing words.       The befinitely be improved.         We definitely words.       The befinitely be improved.         Basic storing words.       The befinitely be improved.         We adding a many of the mark states.       Appresent the have table basis.         It is the but dangeroud for many.       These them bar should be on mark state.         A state storing words.       The befinitely be improved.       The current area is great as it is untamed and not manicured.         It is the current plan.       The line park.       A area of open space	It's good thanks for taking the time. Big project. Gem of a place No No The Peace sign was shown on some proposals but not on the current one. It's become a bit of a local icon, and it th this bit of guerilla gardening? Camparking is already maxing out on sumy days by the tennis court. There could be additional parking formalised to left of the entrance. This is already used as parking space by Jardine Park users. There is an information panel at the existing is already maxing out on sumy days by the tennis court. There could be additional parking formalised to left of the entrance. This is already used as parking space by Jardine Park users. There is an information panel th tase to be able to park at the entrance. Can we have a more consultation with the Kelvin Peninsula Community Association? And perhaps with those volunt Orchard Group for example) who have put a lot of time and thought into the existing Park? Jardine park is the greatest dog walking park that I know of. In its current state - i.e. undeveloped paddocks - it is fant animals love the freedom, and the kids obviously love the opportunity to build their own jumps and blek tracks. It does an mande interventon. It is an anazing asset in the current user, and it will be set to think that it may be 'upgraded as is, although maybe the access read and car park could do with a lidy up. As they get pot holed and muddy often.
hie kara kara kara kara kara kara kara kar	Ille wetland planting, maybe direct water to construct a nice steam going through the park.         Stille is direct public area         'Ille is direct for direct and planting is planting facilities         'Ille is direct for dore of and is a recreational space with wide open areas where locals can play and be in nature. I use this space direct water to considered         Resping this as a recreational space with wide open areas where locals can play and be in nature. I use this space dialy for my moning wak. I fow it!         Mody         Interventing the direct water open areas where locals can play and be in nature. I use this space dialy for my moning wak. I fow it!         Mody         Yes, keep it as a green, natural space that is accessible to all for the purpose of leisure and fitness         MTB table         Keeping it dog fitned)         This bar meet is a green in plat the excernal. Perhaps a barry patch and some honey be hives?         Bid purpose of the excelling full tree orchard. Perhaps a barry patch and some honey be hives?         Bid purpose is a spece in plat form the calk kids with avae already put in some hard main bubbling it. But we already put in some hard main bubbling it. But we alrea the dist order output the excelleng kids area and the track does not need to be acknowledge that there are a number of decicated bike jump parks in the basin, and the track does not need to be acknowledge that there are a number of decicated bike jump parks in the basin, and the track does not need to be acknowledge that there are a number of decicated bike jump parks in the basin, and the track does not nered to be acknowledge that there	- I don't think we need another carpark. I like where the carpark is currently - I don't think this spot needs a cate. I think Kelvin Heights needs a cate but this should be at Bayview not Jardine Pak - sort the flying for out. I don't think it needs a feature swing Nothing I could see. The Riparian planting in the Wetland area. This area is mostly dry. Over the last 20 years I have only seen this area pool into a pond 3 times after long periods of rain. Its can go many years with no pooling and can be very dry.  - Do not need sealed road. I leave car park where it is now - leave paths as grass paths, no need to fall us where to waik - do not need main/secondrap years - nodo parks - nodo parks - noor benches to sit and admite views - pic 4 is of a seat we put out and many people use It. Decent track down to beach on south side at eastern end. More dog poo bins would be great! And maybe a watering station for them Nothing i can think of. The open fields at the eastem side of the park have been used for years as an unofficial dog park. The area is becoming increasingly popular with dog owners using the parkedoxto to allow there dogs to un official dog park. The area is becoming increasingly payorund in the dog watering area would be a mistake. Dogs off lead with kids and bikes etc aren't always a good mix. Can we get rid of playground if 9? You have a welland area noted at #12. This area is only a wetland area in the spring, and the rest of the year is dry and filled with rabbit burrows. How are you proposing to change this to a permanent wetland? I'm not sure that riparian planting alone will change it. The water needs to come from somewhere. Jardine swing and slide #10. It's a pash to say that the swing gives the impression of flying out over the lake. Its positioned on a hill by a disc got flead with rabbit burrows. How are you proposing to change the site a permanent wetland? I'm not sure that inparian planting alone will change it. The water needs to come from somewhere. Jardine swing and slide #10. It's a	Hope you will be keeping Pin Oak frees on driveway into park. Beautiful autumn colour and would be terrible to lose aged frees for no good meason. At one stage there were fitible ool for 20 yrs and have used the park near mough on a daily basis. We use it to walk dogs, run, bake and mone frundy jourd to the Ywight Beess.         My lamly and like been inknip in Oregon Drive for 20 yrs and have used the park near mough on a daily basis. We use it to walk dogs, run, bake and mone frundy jourd the year.         We word like to be been inknip in Oregon Drive for 20 yrs and have used the park near mough on a daily basis. We use it to walk dogs, run, bake and mone first possible with jeass path and more matre planting. We feel less is more.         We word like to be boron and gores controlled which the council has def with well over the last wells, but in halferd 20 ore in.         We word like to are controlled which the council has def which were were are developed and accouncil and dwin well over the submit and more matrep planting. We feel less is more.         Base torong wooden structures for childrens play areas. A good example of this is the play ground at Queeratown Bay which ware constructed a few years ago. Childrens play areas and be turned into table tops which are much safer. A skills park where where children and adults can aborly build confideree         It the current area is great as it is untamed and not manicured. I leave it natural.         Just keeping a big dog friendly areas would be amazing as my whippet loves coming here for walks.         I thrike you is yit quite well in your proposal. <sup>1</sup> Jardine Park is classified as a community park. An area of open space that provides a variety of informal recreation experiences'. The emphasis should be on INFORM	Disc goff already takes up a huge amount of land. We don't see many playing disc goff. We feel the area can be p and be enyoped by many without having to think that I (fying plastic objects. We certainly do not see the need to ex- minority when there is already ample to play with.
hie kara kara kara kara kara kara kara kar	Illee wetland planting, maybe direct water to construct a nice steam going through the park.         Still a great public area         Illes the tirs keeping a lot of the existing facilies         • exists in BBQ-area         Resping this as a recatational space with wide open areas where locats can play and be in nature. Luse this space daily for my moning walk - I love it         Mosiy         Different play spaces. Parking. Ages considered         Ike Wetland' idea, atthough it is not wet year round so not sure if it will work.         Yes, keep it as a green, natural space that is accessible to all for the purpose of leisure and fitness         MTB trais         Keeping the dis gol course         Keeping the dis gol forourse         Keeping the dis gol course	<ul> <li>L don't think this spot needs a cale. It think Kelvin Heights needs a cale but this should be at Bayview not Jardine Park</li> <li>- sort the flying fox cut. I don't think it needs a leature swing</li> <li>Nothing I could see.</li> <li>The Riparian planting in the Wetland area. This area is mostly dry. Over the last 20 years I have only seen this area pool into a pond 3 times after long particles of rain. Its can go many years with no pooling and can be very dry.</li> <li>c. Do not need sealed road. I save car park where it is now - Isave paths as grass paths, no need to fall us where to walk- do not need main/secondary paths - no dog park. There were the intervent of the save and the save of the save paths as grass paths, no need to fall us where to walk - do not need main/secondary paths - no dog park. There were the save paths as grass paths, no need to fall us where to walk - do not need main/secondary paths - no dog park. There were the save save put out and many people use It. Decent track down to beach on south side at eastern end.</li> <li>More dog poo bins would be great! And maybe a watering station for them</li> <li>Nothing I can think d.</li> <li>The open fields at the eastern side of the park have been used for years as an undificial dog park. The area is becoming increasingly popular with dog owners using the paddocks to allow their dogs to run off-lead, chase rabbits and leasn to socialise. Putting a lottifter's playround in the dog walking area would be a sittle. Dogs of field with this dan oblikes the area have ago don thic. Can we get rid of playroond # 97</li> <li>You have a walend area noted at #12. This area sin dy a wetland area in the spring, and the rest of the year is dry and filled with rabbit burrows. How area you procosing to change this to a permanent wetland? I'm not sure that appropring alone will change I. The water needs to come from somewhate a dress only a wetland area in the spring, and the rest of the year is dry and filled with rabbit burrows. How area you procosin</li></ul>	Hope you will be keeping Pin Oak trees on driveway into park. Beautiful autumn colour and would be terrible to lose aged trees for no good reason. At one stage there were fisible ogdi paals on top Nill- Hey did not remain. This was a good thing as a) they were an eyesore and b) dont vart to be wark too tor fifting frightees.         My family and I harop town living in Cregon Drive for 20yrs and have used the park near enough on a daily basis. We use it to wark dogs, run, likes and more trongohout the year.         We definitely word like to see the comments from the list 2 crogs ins.         We definitely word like to see the list of the park is a much as possible with grass paths and more native planting. We feel less is more.         We definitely word like to see the list is the park is a much as possible with grass paths and more native planting. We feel less is more.         We definitely word like to see the list is the park of the iso the park ground a Queenstom Bay which was constructed a few years.         Basic storing words.       The befinitely be improved.         We definitely words.       The befinitely be improved.         Basic storing words.       The befinitely be improved.         We adding a many of the mark states.       Appresent the have table basis.         It is the but dangeroud for many.       These them bar should be on mark state.         A state storing words.       The befinitely be improved.       The current area is great as it is untamed and not manicured.         It is the current plan.       The line park.       A area of open space	Disc goff already takes up a huge amount of land. We don't see many playing disc goff. We feel the area can be p and be enyoped by many without having to think that I (fying plastic objects. We certainly do not see the need to ex- minority when there is already ample to play with.

			If you are now designating the park as an official dog walking park, don't you also need to improve the perimeter fencing which is not dog proof? The frisbee golf area has a bike track - enhance that biking area rather than take more open space for an already provisioned activity and it helps keep the bikes away from the dogs (not a good mix).	unare is no need to any soundona receives, or ninesunent in an accepting the requires ongoing management.	
Tracy Smith	No	Natural plantings and green space activities	Do not want a stage for events. Keep as a quite space.		
Reuben Butler		The planting philosophy is great. Would like to see more of it delivered across the site, including shrubs & grassland. Too much of the site is uncared for at present and fill with broom and weeds.     Preservation of open grasslands.     Concept of a natural playground – but not as proposed with street furniture, shelter and drinking fountains, it just commodifies it. Check out Things to see and do - The Ian Potter Children's WILD PLAY Garden - Centennial Parklands	Community gareen / archard expansion. What I don't like     Overdeveloped, erodes the value of an accessible exceptional natural space.     Caté/Hub, completely unnecessary - work on getting better use of the bowls dub and nursery facilities.     Stotenest unique faces the houseful dublication gallies bits as a charged as the second provide a suries exercises within the actural.	Hi, thank you for the opportunity to provide input to this very special space. What makes it so special is it's not like a "park". The space provides a unique opportunity to conveniently be in a natural environment with stunning visitas, free of development, interference or commodification. It's near perfect the way it is, I question why it requires this level of development over a more modest approach that commits to retaining its untouched vibe, enhanced with further planting, proper maintenance and consideration of transport access requirements. There are other areas of the Watatup basin, with less natural beauty and greater numbers of people mear-by that could benefit much more from this type of built infrastructure. Equally the money could instead be invested in protecting the wider basin, such as lake, rivers and high-country.	Thank you for your efforts to consult.
leff	Yes	Must things!	I don't like the Idea of a cafe, or similar commercial development anywhere on the land.	I think gldc should look at how to better connect with the lakefront land and environment by Jardine park and in front of the houses alongside cedar drive. This land is Grown land administered by LINZ_QLDC could explore a management agreement or similar over this land as it would be very complementary to the landscape, community use and enjownent of Jardine park.	